

Lower Thames Crossing Accompanied Site Inspections

12, 13 & 14 September 2023

Contents

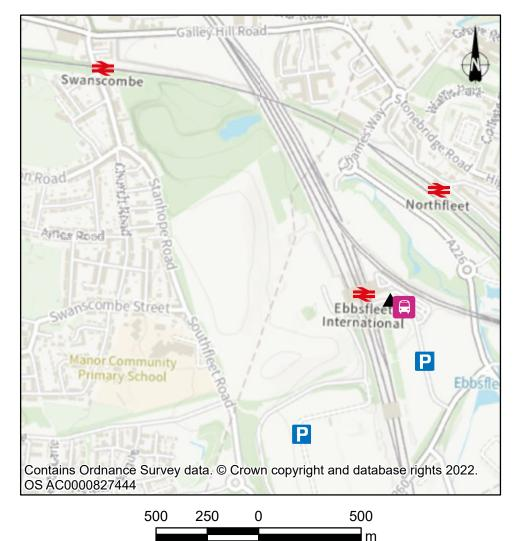
Day 1	
itinerary and observation points	4
map	8
closer look maps	9
Day 2	
itinerary and observation points	14
map	18
closer look maps	19
Day 3	
itinerary and observation points	22
map	26
closer look maps	27

Day 1 - Tuesday 12, South of the River Thames, Kent

Time	Location	Observation / notes
08:45	Ebbsfleet International train station What 3 words location ///pads.stove.march Meeting points, page 6	 Start location: Participants wishing to join assemble at 09:00. Briefing from the Examining Authority (ExA) and driver team to cover safety in vehicles and conduct of the accompanied site inspections (ASI). Buses depart at 09:05.
09:05 – 09:20	Travel by bus to Shorne Woods	Observations of: A2/M2 corridor.
09:20 – 09:30	Shorne Woods Country Park Visitors Centre DA12 3HX <i>Meeting points, page 7</i>	 Optional starting location: Participants wishing to join assemble at 09:20. Briefing from the ExA and driver team to cover safety in vehicles. Buses depart at 09:30.
09:35 – 11:00	Park Pale and A2/M2 Corridor	Observations of: 1/A - Park Pale overbridge,
	Locations labelled: 1 on Day 1 map, page 8	 1/B - Ancient woodland compensation near Park Pale/Great Crabbles Wood/Brewers Wood (soils interest). 1/C - Brewers Road overbridge, notable features from a landscape and visual perspective. 1/D - Northern edge of Cobham Hall Registered Park and Garden, 1/E - M2 (air quality interest). 1/F - A2 London Road and Elaine Avenue Strood (population and human health and air quality interest). 1/G - Site of former petrol filling station north of the A2 1/H - Petrol filling station (Esso) south of A2 (geology interest). 1/I - Henhurst Road/Jeskyns Road (noise and vibration interest). 1/J - Ancient woodland compensation, Church Road (soils interest). 1/K - Henhurst Road contractor's depot, south of A2 (geology). Observations will be made from the bus. Specific locations will be viewed on foot via Public Rights of Way (PRoWs).
11:00 – 12:05	Shorne Woods Country Park area <i>Locations labelled</i> 2 on <i>Day 1 Map, page</i> 8	 Observations of: 2/L - Ancient woodland compensation north of Brummelhill Wood. 2/M - Ancient woodland compensation north of Randall Wood (soils interest). PRoWs will be used to access this area on foot, which is bordered by NS355 and NS167. Access to the area north of Brummelhill Wood is subject to landowner permission. The extent to which this area will be accessible on the day and whether access will be available to the full party is still subject to negotiation by the Applicant. If access cannot be obtained for the full party, those needing to wait can shelter at the Shorne Woods Country Park Visitor Centre.

Time	Location	Observation / notes
12:05 – 12:45	Shorne Woods Country Park Visitor Centre <i>Meeting points, page 7</i>	 Comfort break Optional end location: Participants wishing to leave can arrange transport back to Ebbsfleet International train station. Please make yourself known to the driver no later than the start of the break. Participants wishing to join please assemble at 12:35 Briefing from the ExA and driver team to cover safety in vehicles Buses depart at 12:45
12:45 – 14:30	Higham/Gad's Hill, Shorne and Chalk (including requests from Higham Parish Council and Shorne Parish Council) <i>Locations labelled</i> <i>3 on Day 1 Map, page 8</i>	 Observations of: Brewers Road/The Ridgeway/Peartree Lane to Higham traffic lights, turn left. 3/N - Turn left at Forge Lane into Shorne, then back through Shorne Village to Brewers Road, over bridge and take newly renamed Darnley Lodge Lane, Thong Lane down to turn right at Shorne Ifield Road. At end of Shorne Ifield Road turn right into Crown Lane then left into Forge Lane heading downhill (north). Continue north via Forge Lane, across Shorne Crossroads, take Green Farm Lane to Lower Higham Road. Left to Chalk. 3/O - At Lion Roundabout, turn left onto Gravesend Road to Higham. Pass Gad's Hill School and Gad's Hill Farm on right and Forge Lane on left. 3/P - After Gad's Hill farm, go all the way around the roundabout to double back, passing Gad's Hill Farm and Gad's Hill School on left before turning left into Crutches Lane. At the end of Crutches Lane, turn left onto Old Watling Street and then turn right to join the westbound A2.
14:30 – 14:50	Drop off Ebbsfleet International train station for all attendees (apart from restricted group for Dartford Control Centre) <i>Meeting points, page 6</i>	 Comfort break Optional end location: Assemble on bus at 14:55 Briefing from the Control Centre Operator and ExA to cover conduct of the ASI and access to secure facility. Bus departs at 15:00.
15:00 – 16:30	Visit Dartford Crossing Control Centre and return to Ebbsfleet International train station	Observations of: 4/Q - Operations and challenges associated with Dartford Crossing.

Day 1 meeting points



Ebbsfleet International Railway Station

Start location and end location

Meeting location

Bus stops at:

Ebbsfleet International Railway Station, International Way, Ebbsfleet, Gravesend, DA11 8HN

What 3 Words pads.stove.march

Latitude/Longitude 51.442588, 0.322805

Food and drink:

Available to purchase on station concourse:

- Café Ritazza (Opening hours unknown)
- Café Nero
 (9:30 13:15)
- Urban Express Convenience Store (07:00 -18:00)

Toilets:

Male and female on station concourse (05:35 - 22:00).

For mobility and assistance at the stations please contact Southeastern Railway 48 hours in advance on 0800 783 4524.

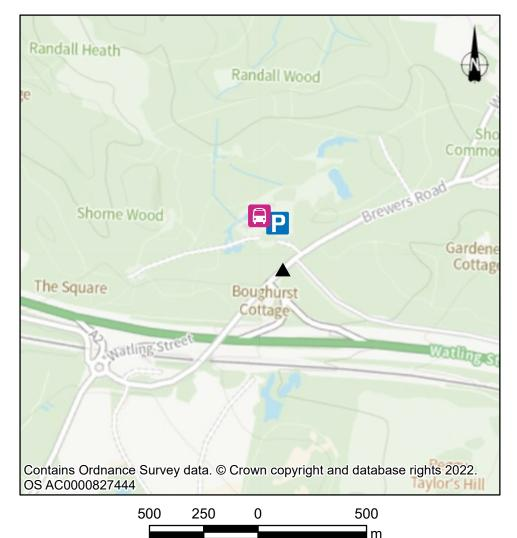
P Car parking

Available at Shorne Country Park. Charges payable. Please refer to https://ebbsfleetintl.co.uk/parking

Access by bus: Ebbsfleet International Railway Station.

Access by rail: Ebbsfleet International, Northfleet or Swanscombe stations.

Day 1 Meeting points



Shorne Woods Country Park

Optional Start Location and Optional End Location

B Meeting location

In car park adjacent to east end of visitor centre building:

Shorne Woods Country Park Visitor Centre Brewers Rd, Shorne, Gravesend , DA12 3HX

What 3 Words flat.grab.steep

Latitude/Longitude 51.404068, 0.419238

Food and drink:

Available to purchase at

- Visitor centre (10:00 – 17:00)
- Eco-kitchen
 (12:00 17:00).

Toilets:

Visitor centre (9:00 – dusk).

Toilets and café are accessible.

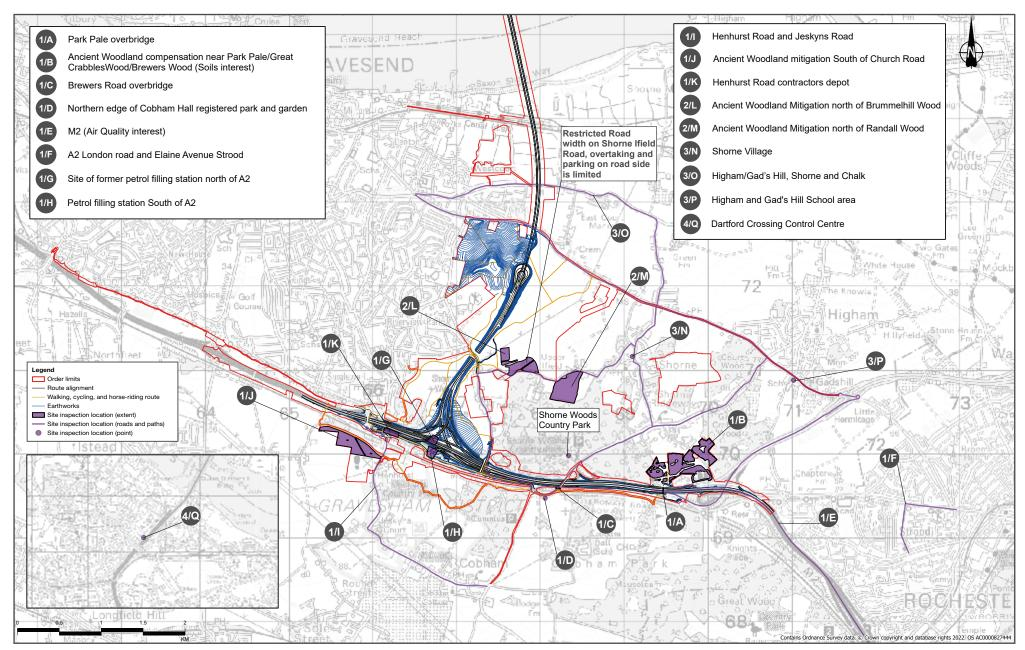
P Car parking

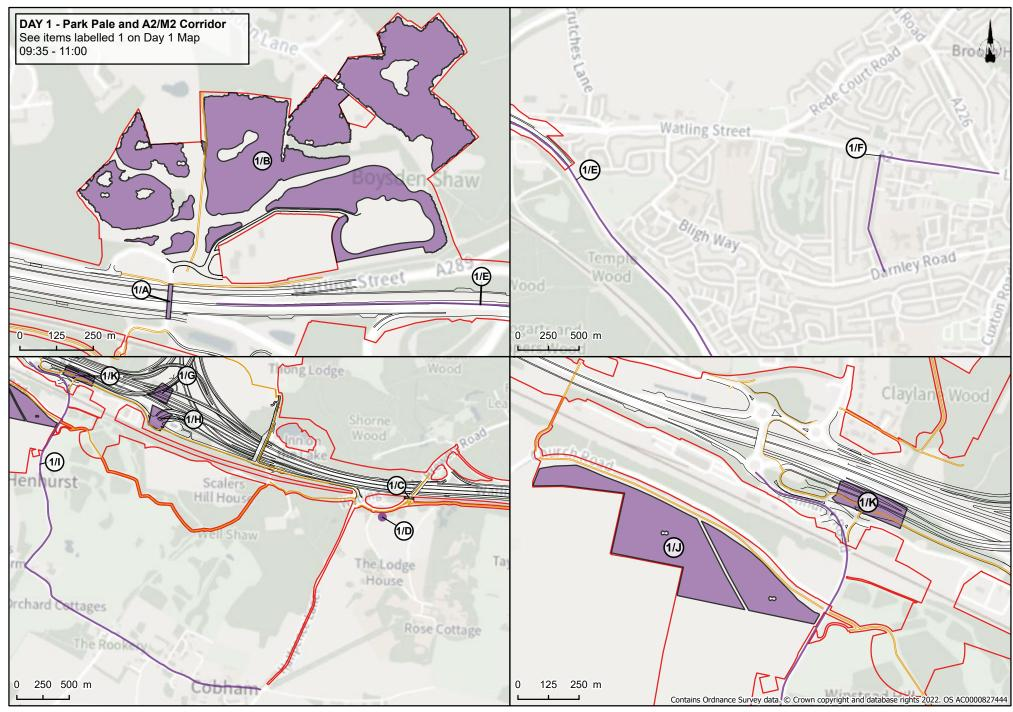
Available at Shorne Country Park. Charges payable. Please refer to https://www.kent.gov.uk/leisureand-community/kent-countryparks/find-a-kent-country-park/ shorne-woods-country-park/ parking

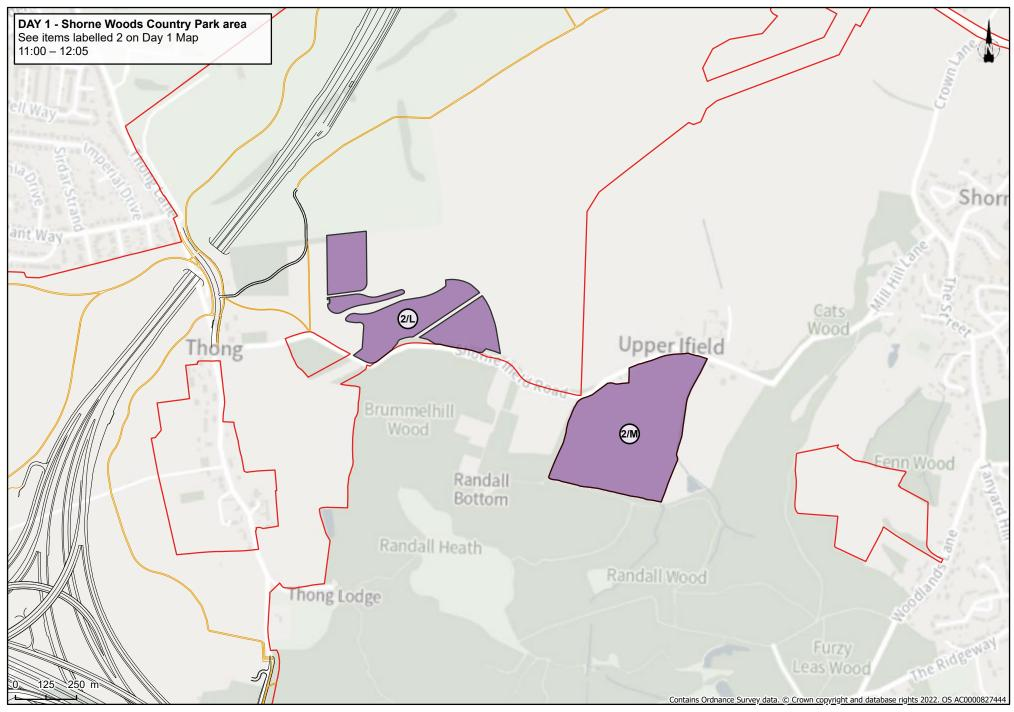
Access by bus:

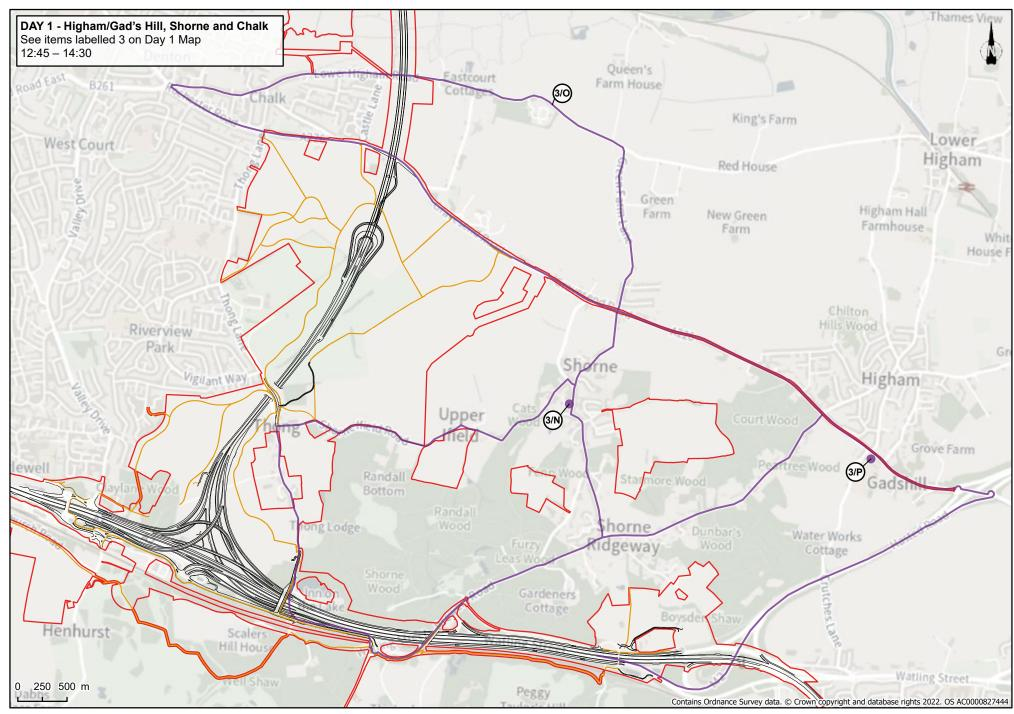
Available at Shorne Country Park. Charges

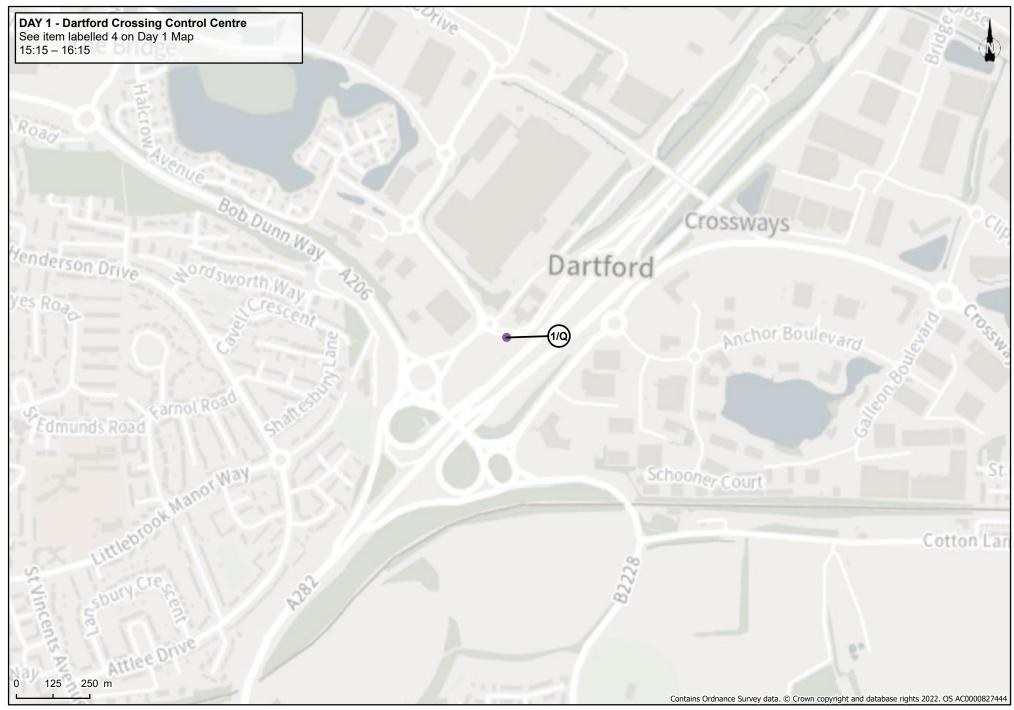
Day 1 map









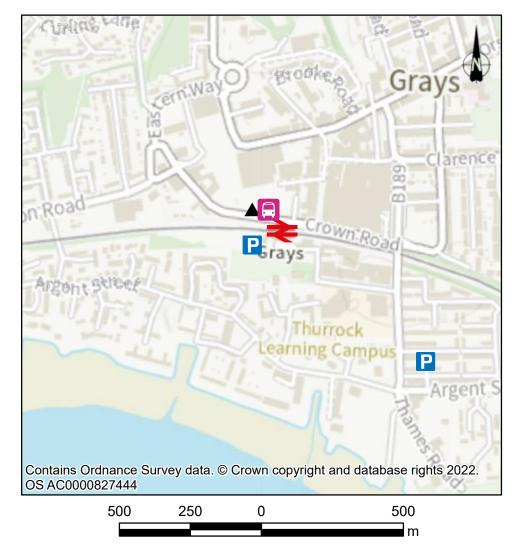


Day 2 - Wednesday 13, North of the River Thames, Thurrock

Time	Location	Observation / notes
09:00	Grays Station <i>Meeting points, page 16</i>	 Start location: Participants wishing to join assemble at 09:00 Briefing from the ExA and driver team to cover safety in vehicles and conduct of the ASI. Buses depart at 09:20.
09:20 – 09:35	Travel to Mick's Tyres, Station Road, East Tilbury	Observations of: Transfer to: 4x4 vehicles for offroad access. Specific safety requirements for entry into Ingrebourne Valley Ltd (IVL) land remediation operational area will apply.
09:35 – 11:30	Proposed Tunnel North Portal, West Tilbury Marshes (Examining Authority Guidance Annex A Map 2 area [PD-019]) Locations labelled:	 Observations of: 1/A - Proposed Tunnel North Portal area and IVL Goshems Farm /Mott Farm 1/B - Tilbury Fields. 1/C - Condover and Station Marsh. Cole Land. (Proposed East Anglia Green crossing point and potential route of Tilbury Link Road are in the west of this area – they are heat viewed from DD-1/(2).
	1 on Day 2 map, page 18	are best viewed from PRoWs). The inspection will include access on foot via PRoWs. In principle access has been negotiated for the ExA accompanied by the Applicant and ASI attendees to private land. Reasonable directions from landowners relating to access and safety must be followed at all times.
11:30 – 12:45	Proposed LTC alignment between East Tilbury and West Tilbury, travelling towards Chadwell St Mary	 Observation of: 2/D - Muckingford Road infilled pit (geology interest). 2/E - Hoford Road (landscape interest). 2/F - Ancient woodland compensation near Rainbow Wood (soils interest).
	Locations labelled: 2 on Day 2 map, page 18	Mott land north-west of Coalhouse Fort is the subject of an inspection request from Linford Land Group and Holland Land & Property to see a proposed residential development site (planning reference 16/01232/OUT). The inspection will include access to the IVL operational area. This is a private facility with limited access. Access has been negotiated for the ExA accompanied by the Applicant and ASI attendees. Reasonable directions from the site operator relating to access and safety must be followed at all times.

Time	Location	Observation / notes
12:45 – 13:30	Coalhouse Fort <i>Meeting points, page 17</i>	 Comfort break Optional start and end location post A: Participants wishing to join or leave may do so here. Participants remaining Assemble on bus at 13:25. Briefing from the ExA to cover conduct of the ASI (if required). Bus departs at 13:30.
13:30 – 16:30	Proposed LTC alignment (Examining Authority Guidance Annex A Map 3 & 4 areas) [PD-019]) Ockendon Orsett Mardyke Valley	 Observation of: 3/G - North of Stifford Clays Road / south of Mardyke (ExA Guidance Annex A Map 3 – Cole land). 3/H - To include location of representative viewpoint N29a – View from bridleway 219 located on the Mardyke Way in Orsett Fen, common land. 3/I - Medebridge Rd and Ockendon landfill site (Veolia land). 3/J - Medebridge solar scheme (Benton land). 3/K - The Wilderness (Mee land). 3/L - Land between North Ockendon and South Ockendon (ExA Guidance Annex A Map 4 – Mee and Padfield land).
	Locations labelled: 3 on Day 2 map, page 18	The inspection will include access on foot via PRoWs. In principle access has been negotiated for the ExA accompanied by the Applicant and ASI attendees to private land. Reasonable directions from landowners relating to access and safety must be followed at all times.
16:30 – 17:00	Drop-off at Grays Station. Final stop and drop-off at Coalhouse Fort if there are any attendees who need to return there.	

Day 2 meeting points



Grays Railway Station

Start Location and Optional End Location

Meeting location

Bus stops at:

Grays Railway Station, Crown Road Grays RM17 6NF

What 3 Words improving.abode.papers

Latitude/Longitude 51.476732, 0.321224

Food and drink:

Available to purchase on station concourse:

 Grays Coffee Station (04:30 - 18:00 weekdays) Available nearby:

- Gurkha Cookhouse Café (08:00 - 14:00)
- Curry Station
 (16:30 23:30)
- Costcutter (unknown opening hours).Grays Shopping Centre
- Grays Shopping Centre (07:00 18:00)

Toilets:

Male and female on station concourse (05:30 -18:00).

Grays station has step free access to all platforms.

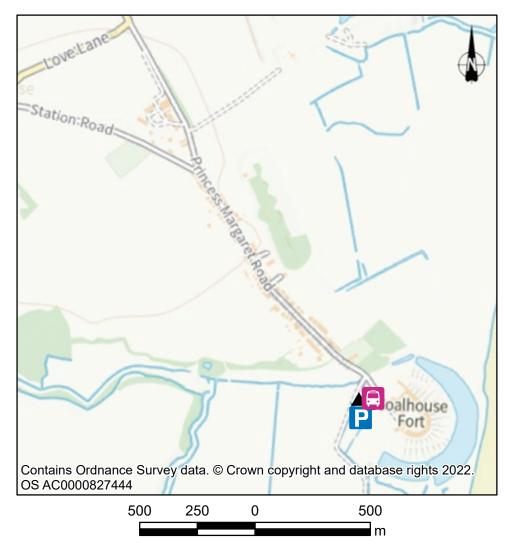
P Car parking

Available at Grays station. Charges payable on the day by pay and display, RingGo app or text. Automatic number plate recognition camera (ANPR) in operation. Please refer to https://www.c2c-online.co.uk/ stations-and-services/at-the-

stations-and-services/at-tl station/car-parking/ for more information.

- Access by bus: Grays Railway Station.
- Access by rail: Grays Railway Station.

Day 2 meeting points



Coalhouse Fort

Optional Start Location and Optional End Location

Meeting location

In car park northwest of:

Coalhouse Fort, Princess Margaret Road, East Tilbury, Tilbury RM18 8QD

What 3 Words half.gazed.poet

Latitude/Longitude 51.465462, 0.431072

Toilets: At Fort (10:00 – 16:00).

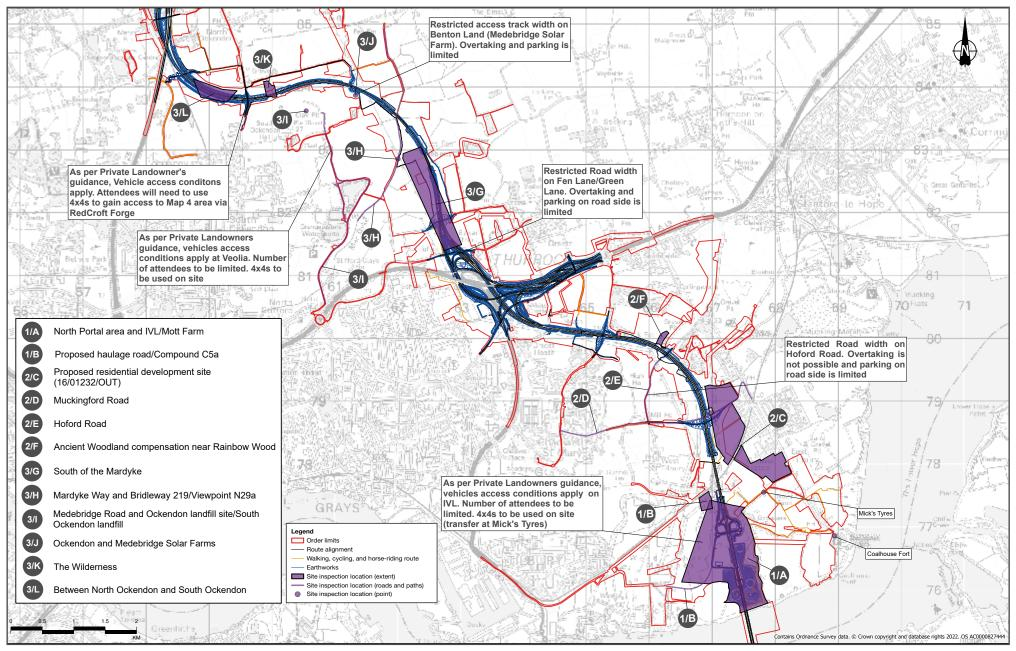
Ϋ́

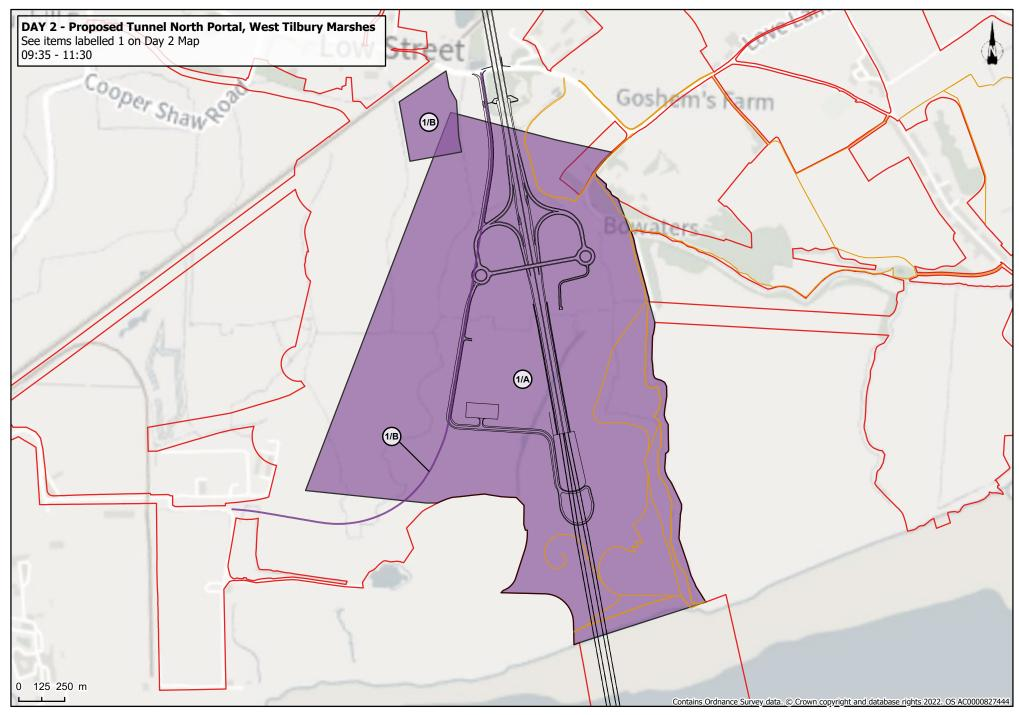
P Car parking

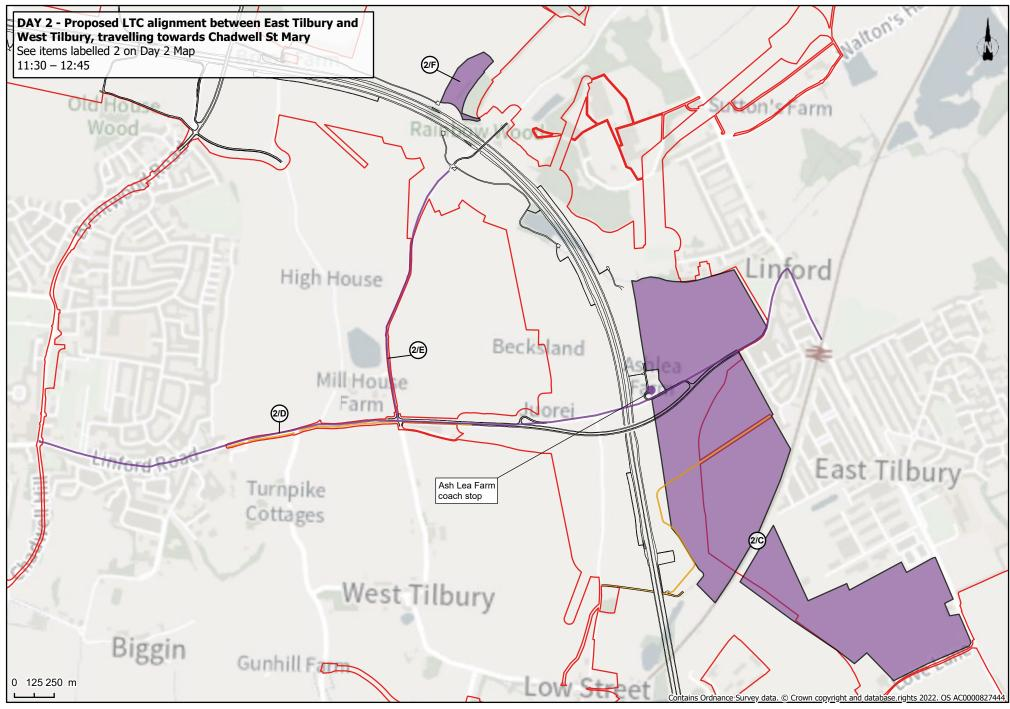
Available (free of charge). Please refer to https://www.thurrock.gov.uk/ coalhouse-fort-park/overview

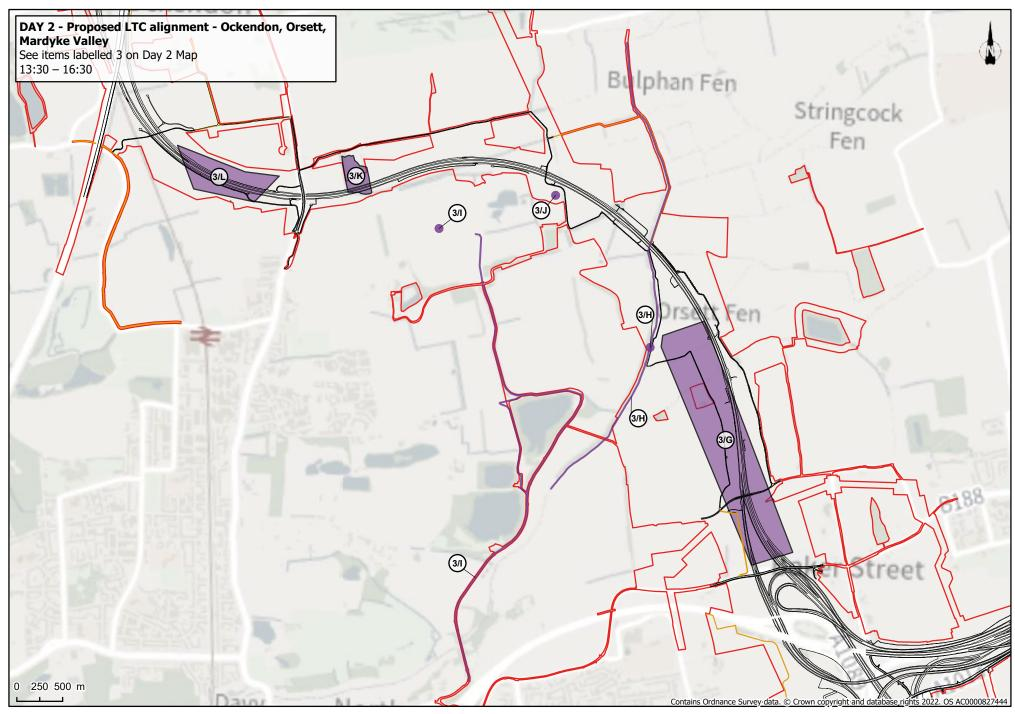
Access by bus: Bus services currently unavailable

Day 2 map










Day 3 - Thursday 14, North of the River Thames, Thurrock, London Borough of Havering and Brentwood (Essex)

Time	Location	Observation / notes
09:45	Grays Station	Start location:
	Meeting points, page 24	 Participants invited to join Assemble at 09:45 (location shown as Day 3 Inset 5). Briefing from the ExA and driver team to cover conduct of the ASI to Whitecroft Care Home. Buses depart at 09:55.
		The first site inspection in this itinerary is to an access-limited private location, an aged car facility. The operator has requested that access is limited to their management team, a representative of the Applicant and a representative of the relevant LPA. All other ASI attendees are requested to join at the start location at 11:15.
09:55 – 10:10	Travel to Whitecroft Care Home	
10:10 – 11:00	Whitecroft Care Home	Observation of:
Location labelled: 1 on Day 3 map, page 26	1/A - Aged care facility.	
	Access to this private and operational facility is strictly limited (see above).	
11:00 - 11:15	Return to Grays Station	
11:15 – 11:45	Grays Station	Comfort break
	Meeting points, page 24	Start location and optional end location:
		 Participants wishing to join or leave may do so here. Participants not invited to the Whitecroft Care Home but wishing to attend inspections at Cranham and Codham Hall are invited to join the ASI here. Participants arriving and remaining assemble on bus at 11:40 Briefing from the ExA to cover conduct of the ASI (if required). Bus departs at 11:45.

Time	Location	Observation / notes
11:45 – 12:30	Proposed Brentwood Enterprise Park site, Codham Hall (proposed by Gateley Legal)	 Observation of: 2/B - Brentwood Enterprise Park site 2/C - Franks Farm.
	Franks Farm, Cranham (proposed by Lawson Planning Partnership)	Understand relationship between the Proposed LTC and landholdings associated with the Brentwood Enterprise Park proposals. Understand the environmental impacts of the Project in this area.
	Locations labelled 2 on Day 3 Map	The applicant has negotiated access for ASI participants to this private land. Reasonable directions from landowners relating to access and safety must be followed at all times.
12:45 – 13:05	Travel to Thames Chase Forest Visitor Centre	
13:05 - 13:45	Thames Chase Forest	Comfort break
	Visitor Centre	Optional start location and optional end location:
	Meeting points, page 25	Participants wishing to join or leave may do so here but should note limited public transport options.
		Participants arriving and remaining Assemble on bus at 13:40
		Briefing from the ExA to cover conduct of the ASI (if required).Bus departs at 13:45.
13:45 – 15:10	Thames Chase then Manor Farm (proposed by Gateley	Observation of:
		3/D - Manor Farm,
	Legal)	3/H - irrigation reservoirs (water environment interest).
	Locations labelled	3/F - Utility Diversions.
	3 on Day 3 Map	 Proposed LTC/ M25 cutting location – taking in the 3/D - Manor Farm / the Farm Shop,
		 3/E - Land at Hobbs Hole.
		3/G -The Lakes at the top of Church Lane.
		Private land access has been agreed in principle for the ASI participants and public rights of way (PRoWs) will also be used.
15:10 – 15:35	Return to Grays Station	Optional end location Grays station
	or Thames Chase Forest Visitor Centre	Optional end location Thames Chase
		Participants are requested to make the bus driver(s) aware of their preferred destination.

Day 3 meeting points



Grays Railway Station

Start Location and Optional End Location

Meeting location

Bus stops at:

Grays Railway Station, Crown Road Grays RM17 6NF

What 3 Words improving.abode.papers

Latitude/Longitude 51.476732, 0.321224

Food and drink:

Available to purchase on station concourse:

 Grays Coffee Station (04:30 - 18:00 weekdays) Available nearby:

- Gurkha Cookhouse Café (08:00 - 14:00)
- Curry Station
 (16:30 23:30)
- Costcutter (unknown opening hours).Grays Shopping Centre
- Grays Shopping Centre (07:00 18:00)

Toilets:

Male and female on station concourse (05:30 -18:00).

Grays station has step free access to all platforms.

P Car parking

Available at Grays station. Charges payable on the day by pay and display, RingGo app or text. Automatic number plate recognition camera (ANPR) in operation. Please refer to https://www.c2c-online.co.uk/ stations-and-services/at-the-

stations-and-services/at-tl station/car-parking/ for more information.

Access by bus: Grays Railway Station.

Access by rail: Grays Railway Station.

Day 3 meeting points



Thames Chase Forest Visitor Centre

Optional Start Location and Optional End Location

Meeting location

In car park adjacent to west end of visitor centre building:

Thames Chase Forest Visitor Centre Broadfields Farm, Pike Lane, Upminster RM14 3NS

What 3 Words stars.smiles.lime

Latitude/Longitude 51.552192, 0.281763

Food and drink:

available to purchase in

Tea Room
 (10:00 – 16:00).

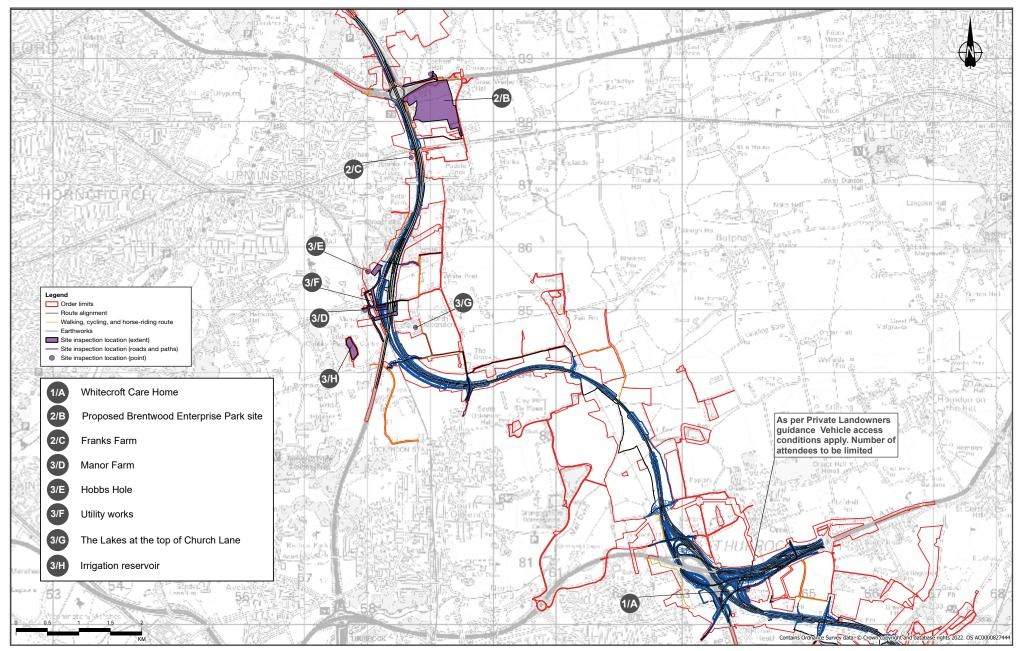
P Car parking

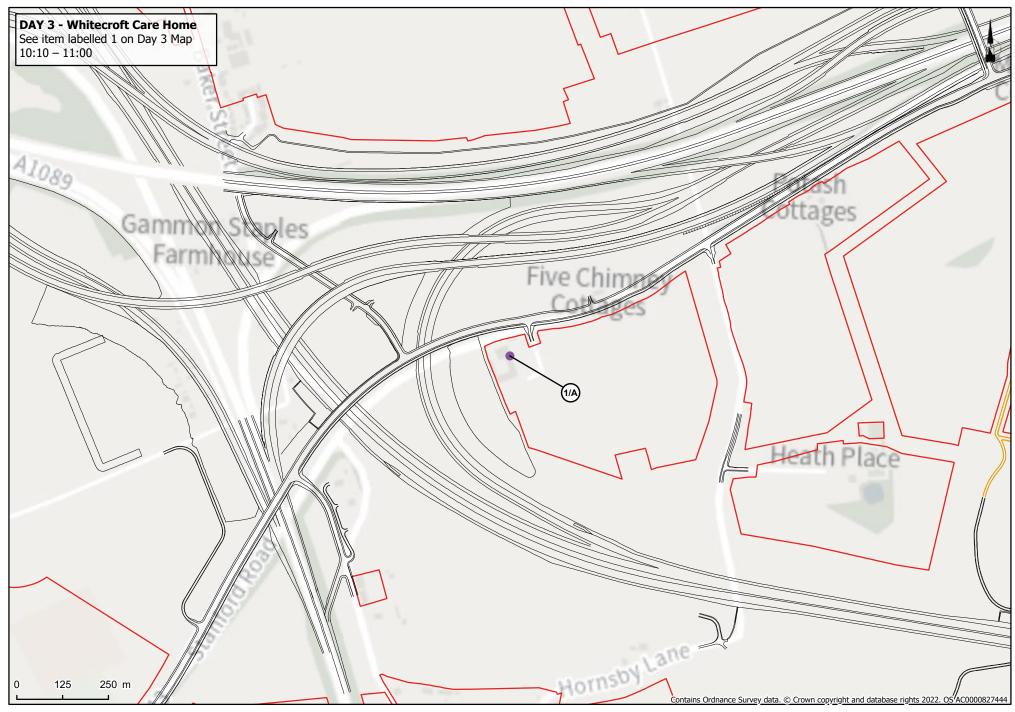
Available £2-00 all day, pay and display.

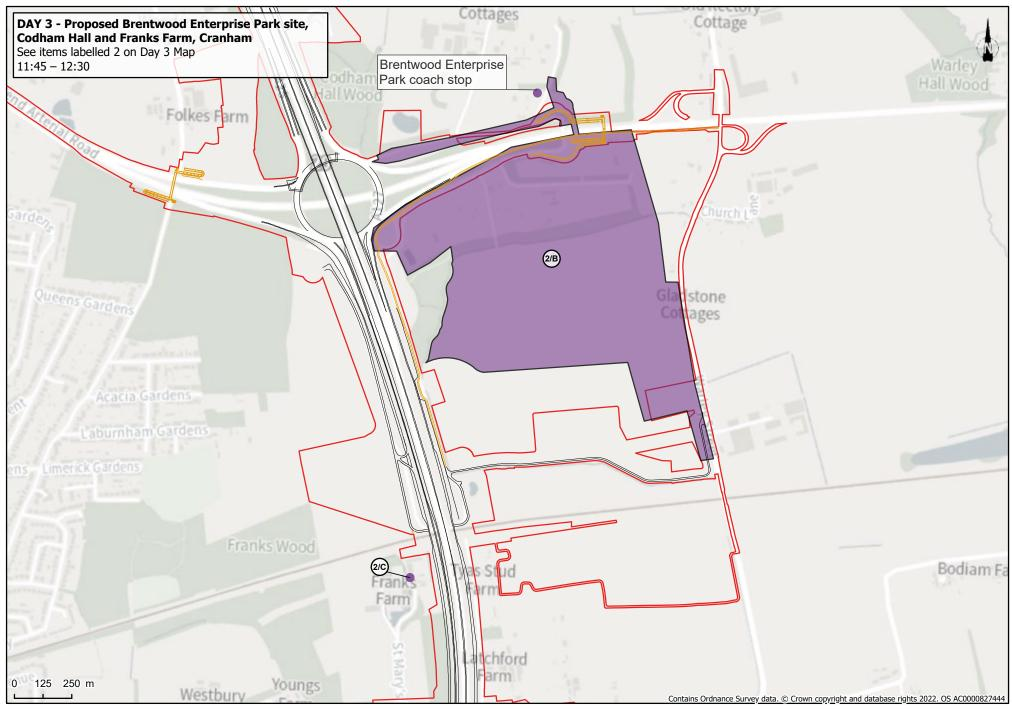
No public transport to site:

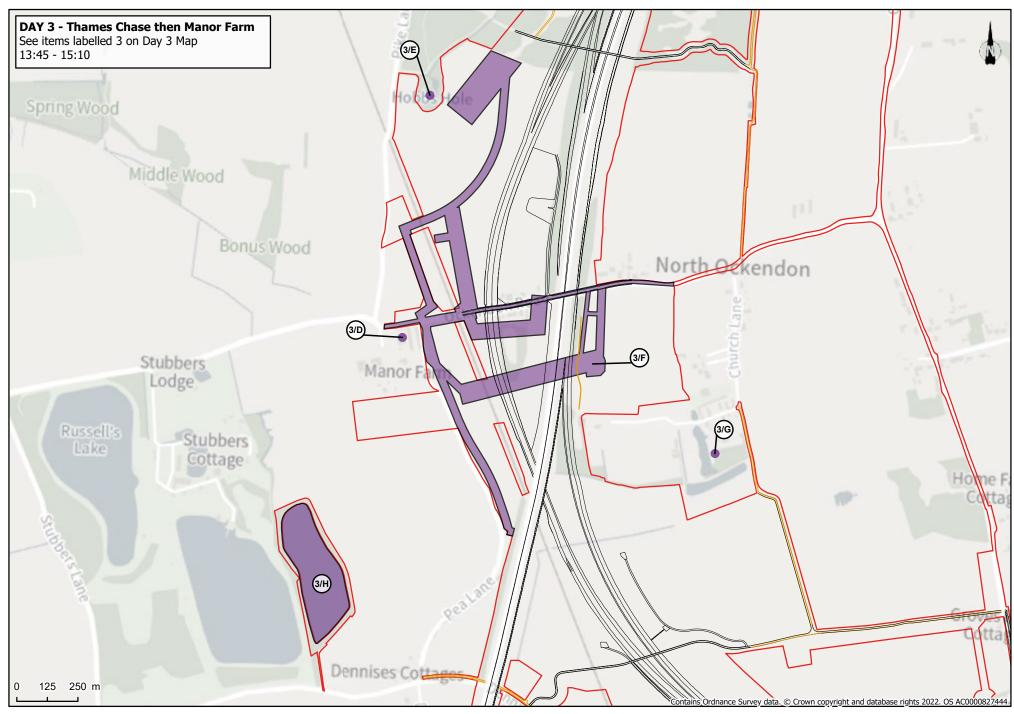
limited access via B187 to Winchester Avenue, Upminster and then on foot via Pike Line (15 minutes walk); or 346 from Upminster Station / St Lawrence Road to Pond Walk (20 minutes' walk).

Day 3 map









If you need help accessing this or any other National Highways information, please call **0300 123 5000** and we will help you.

© Crown copyright 2023.

You may re-use this information (not including logos) free of charge in any format or medium, under the terms of the Open Government Licence. To view this licence:

visit www.nationalarchives.gov.uk/doc/ open-government-licence/

write to the Information Policy Team, The National Archives, Kew, London TW9 4DU, or email psi@nationalarchives.gsi.gov.uk.

Mapping (where present): © Crown copyright and database rights 2023 OS AC0000827444. You are permitted to use this data solely to enable you to respond to, or interact with, the organisation that provided you with the data. You are not permitted to copy, sub-licence, distribute or sell any of this data to third parties in any form.

This document is also available on our website at www.nationalhighways.co.uk

For an accessible version of this publication please call **0300 123 5000** and we will help you.

If you have any enquiries about this publication email info@nationalhighways.co.uk or call 0300 123 5000⁺. Please quote the National Highways publications code **PR67/23**.

National Highways creative job number CRE23_0416

*Calls to 03 numbers cost no more than a national rate call to an 01 or 02 number and must count towards any inclusive minutes in the same way as 01 and 02 calls.

These rules apply to calls from any type of line including mobile, BT, other fixed line or payphone. Calls may be recorded or monitored.

Printed on paper from well-managed forests and other controlled sources when issued directly by National Highways.

Registered office Bridge House, 1 Walnut Tree Close Guildford GU1 4LZ

National Highways Limited registered in England and Wales number 09346363