

# Lower Thames Crossing 6.2 Environmental Statement Figures

Figure 7.17 - Representative Viewpoints - Winter and Summer

APFP Regulation 5(2)(a) Infrastructure Planning (Applications: Prescribed Forms and Procedure) Regulations 2009 Volume 6

> Planning Inspectorate Scheme Ref: TR010032 Application Document Ref: TR010032/APP/6.2

## Winter and Summer Views (7 of 8)

DATE: October 2022

VERSION: 1.0



	Approved	SK	Date - 05/08/2022	Application Document No. TR0100	)32/APP/6.2						
NS	Drawing number										
	HE54	40039-CJV-ELS-SZ	P ZZ000000 Z-D	R-LV-00095							

HE540039-CJV-ELS-SZP\_ZZ000000\_Z-DR-LV-00095.dwg





Sheet 2 of 2

HE540039-CJV-ELS-SZP\_ZZ000000\_Z-DR-LV-00096.dwg



							Viewpoint Locations		Date and Time: 19/02/2019 11:50			Date and Time:	
							Camera:	Canon EOS 6D MkII	FL. Max Aperture:	50mm. 1.75	Distance to Order Limits:	0m	FL, Max Aperture:
P01	S8	05/08/2022	First Issued	BB	HP	SK	Lens: Equipment:	Canon EF 50mm f/1.8 STM Manfrotto MA 454 Micro Positioning Plate	Tripod Height: Viewpoint Ground Height:	1.5m 26.7m AOD	View Direction (Centre of View):	9	Tripod Height: Viewpoint Ground Heigh
Rev	Status	Rev. Date	Purpose of revision	Drawn	Chck'd	Apprv'd		Manfrotto SBH-100 Ball Head		558480E, 185160N	( -	5m	Viewpoint Grid Reference

50mm, 1.75Distance to Order Limits:1.5mView Directionleight:26.7m AOD(Centre of View):rence:558480E, 185160NGPS Accuracy:




15 St Botolph Street London EC3A 7DT

Representative Viewpoints - Winter and Summer Views Viewpoint N-41 Sheet 1 of 2

Drawing number HE540039-CJV-ELS-SZP\_ZZ000000\_Z-DR-LV-00099

HE540039-CJV-ELS-SZP\_ZZ000000\_Z-DR-LV-00099.dwg



HE540039-CJV-ELS-SZP\_ZZ000000\_Z-DR-LV-00100.dwg




HE540039-CJV-ELS-SZP\_ZZ000000\_Z-DR-LV-00101.dwg




HE540039-CJV-ELS-SZP\_ZZ000000\_Z-DR-LV-00102.dwg




HE540039-CJV-ELS-SZP\_ZZ000000\_Z-DR-LV-00103.dwg



HE540039-CJV-ELS-SZP\_ZZ000000\_Z-DR-LV-00104.dwg



HE540039-CJV-ELS-SZP\_ZZ000000\_Z-DR-LV-00105.dwg



HE540039-CJV-ELS-SZP\_ZZ000000\_Z-DR-LV-00106.dwg



							For location see Viewpoint Locati	Figure 7.16 - Visual Effects Drawing with Representative ons	Winter Viewpoint (Top): Date and Time:	N-46 19/02/2019 12:48			Summer Viewpoint: Date and Time:
P01	S8	05/08/2022	First Issued	BB	HP	SK	Camera: Lens: Equipment:	Canon EOS 6D MkII Canon EF 50mm f/1.8 STM Manfrotto MA 454 Micro Positioning Plate	FL, Max Aperture: Tripod Height: Viewpoint Ground Height:	50mm, 1.75 1.5m 74.5m AOD	Distance to Order Limits: View Direction (Centre of View):	2303m SW	FL, Max Aperture: Tripod Height: Viewpoint Ground Heig
Rev	Status	Rev. Date	Purpose of revision	Drawn	Chck'd	Apprv'd		Manfrotto SBH-100 Ball Head	Viewpoint Grid Reference:		GPS Accuracy:	5m	Viewpoint Grid Referer

 1.5m
 View Direction

 eight:
 74.5m AOD
 (Centre of View):

 rence:
 561871E, 189392N
 GPS Accuracy:




5m

London EC3A 7DT

Viewpoint N-46 Sheet 2 of 2

HE540039-CJV-ELS-SZP\_ZZ000000\_Z-DR-LV-00107.dwg



HE540039-CJV-ELS-SZP\_ZZ000000\_Z-DR-LV-00108.dwg

If you need help accessing this or any other National Highways information, please call **0300 123 5000** and we will help you.

### © Crown copyright 2022.

You may re-use this information (not including logos) free of charge in any format or medium, under the terms of the Open Government Licence. To view this licence:

visit www.nationalarchives.gov.uk/doc/open-governmentlicence/

write to the **Information Policy Team**, **The National Archives, Kew, London TW9 4DU**, or email **psi@nationalarchives.gsi.gov.uk**.

Mapping (where present): © Crown copyright and database rights 2022 OS 100030649. You are permitted to use this data solely to enable you to respond to, or interact with, the organisation that provided you with the data. You are not permitted to copy, sub-license, distribute or sell any of this data to third parties in any form.

### If you have any enquiries about this publication email info@nationalhighways.co.uk or call 0300 123 5000\*.

\*Calls to 03 numbers cost no more than a national rate call to an 01 or 02 number and must count towards any inclusive minutes in the same way as 01 and 02 calls. These rules apply to calls from any type of line including mobile, BT, other fixed line or payphone. Calls may be recorded or monitored.

Printed on paper from well-managed forests and other controlled sources when issued directly by National Highways.

Registered office Bridge House, 1 Walnut Tree Close, Guildford GU1 4LZ

National Highways Company Limited registered in England and Wales number 09346363