

Lower Thames Crossing

6.2 Environmental Statement Figures

Figure 7.17 - Representative Viewpoints - Winter and Summer Views (6 of 8)

APFP Regulation 5(2)(a)

Infrastructure Planning

(Applications: Prescribed Forms and Procedure)

Regulations 2009


Volume 6

DATE: October 2022

Planning Inspectorate Scheme Ref: TR010032 Application Document Ref: TR010032/APP/6.2

VERSION: 1.0





Approximate location Steen Lane green bridge Approximate extent of Stifford	Clays Road compound East	
Appliestmate extent of Order Limiter		

BB HP SK P01 S8 05/08/2022 First Issued Drawn Chck'd Appro Rev Status Rev. Date Purpose of revision

or location see Figure 7.16 - Visual Effects Drawing with Representative

Camera: Canon EOS 6D MkII
Lens: Canon EF 50mm f/1.8 STM
Equipment: Manfrotto MA 454 Micro Positioning Plate
Manfrotto SBH-100 Ball Head

Winter Viewpoint (Top): N-27

Tripod Height: 1.5m
Viewpoint Ground Height: 20.6m AOD

Distance to Order Limits: View Direction (Centre of View): Viewpoint Grid Reference: 562184E, 181202N GPS Accuracy:

N-27 06/06/2019 10:23 FL, Max Aperture: 50mm, 1.75 Distance to Order
Tripod Height: 1.5m Viewpoint Ground Height: 20.6m AOD (Centre of View):
Viewpoint Grid Reference: 562184E, 181202N GPS Accuracy:

Distance to Order Limits: 0m View Direction (Centre of View):

national highways

LOWER THAMES CROSSING

5th Floor Beaufort House 15 St Botolph Street London EC3A 7DT

LOWER THAMES CROSSING

Figure 7.17 Representative Viewpoints - Winter and Summer Views Viewpoint N-27

Sheet 2 of 2

The Property of the		《沙克·沙克》	的情况的 1000 1000 1000 1000 1000 1000 1000 10	DESTRUCTION OF THE PARTY OF THE			
Drawn	ВВ	Date - 05/08/2022	Status	Revision			
Checked	HP	Date - 05/08/2022	S8	P01			
Approved	SK	Date - 05/08/2022	Application Document No. TR0100	32/APP/6			
Drawing number							
HE540039-CJV-ELS-SZP ZZ000000 Z-DR-LV-00068							

HE540039-CJV-ELS-SZP_ZZ000000_Z-DR-LV-00068.dwg





Date - 05/08/2022 Winter Viewpoint (Top): N-28
Date and Time: 20/02/2 LOWER THAMES CROSSING LOWER THAMES CROSSING 06/06/2019 10:48 Date - 05/08/2022 Figure 7.17 Camera: Canon EOS 6D MkII
Lens: Canon EF 50mm f/1.8 STM
Equipment: Manfrotto MA 454 Micro Positioning Plate
Manfrotto SBH-100 Ball Head 5th Floor Beaufort House Approved SK Application Document No. TR010032/APP/6.2 FL, Max Aperture: 50mm, 1.75 Distance to Order
Tripod Height: 1.5m View Direction
Viewpoint Ground Height: 6.9m AOD (Centre of View):
Viewpoint Grid Reference: 563262E, 182018N GPS Accuracy: Date - 05/08/2022 Distance to Order Limits: View Direction (Centre of View): Representative Viewpoints - Winter and Summer Views Tripod Height: 1.5m View Direction
Viewpoint Ground Height: 6.9m AOD (Centre of View):
Viewpoint Grid Reference: 563262E, 182018N GPS Accuracy: View Direction (Centre of View): P01 S8 05/08/2022 First Issued BB HP SK 15 St Botolph Street Viewpoint N-28 Drawn Chck'd Apprv HE540039-CJV-ELS-SZP_ZZ000000_Z-DR-LV-00071 Rev Status Rev. Date Purpose of revision London EC3A 7DT Sheet 1 of 1

HE540039-CJV-ELS-SZP_ZZ000000_Z-DR-LV-00071.dwg













HE540039-CJV-ELS-SZP_ZZ000000_Z-DR-LV-00076.dwg




HE540039-CJV-ELS-SZP_ZZ000000_Z-DR-LV-00077.dwg
















图 医原则 \$250年 2011年 2011年 11 500年	MANGER WHAT IN THE STATE OF THE SECRET STATES AND	医塞利氏测定性的复数医康曼斯德氏病 動門的是其為 古巴人士语的特别的对外			學作。(C): [1]: [2]: [2]: [2]: [2]: [2]: [2]: [2]: [2	A A A A SEE A A A A A A A A A A A A A A	CHARLOWN BY LATER A VIOLEN VIOLEN VIOLENT TO AN ACCURAGE UNION HOLD AND RECORD AND	用扩充的位置,在2016年的数据11年的内部。2016年,2016年的基础的企业。12年中最后在2016年,12年的
	For location see Figure 7.16 - Visual Effects Drawing with Represental Viewpoint Locations	Winter Viewpoint (Top): N-34	Summer Viewpoint: N-34	Client	LOWER THAMES CROSSING	Project LOWER THAMES CROSSING	Drawn BB Date - 05/08/2022	Status Revision
		Date and Time: 21/02/2019 16:11	Date and Time: 05/06/2019 09:37	📤 national		Drawing title Figure 7.17	Checked HP Date - 05/08/2022	S8 P01
	Camera: Canon EOS 6D MkII	FL, Max Aperture: 50mm, 1.75 Distance to Order Li	imits: 1600m FL, Max Aperture: 50mm, 1.75 Distance to Order Limits: 1600m		5th Floor Beaufort House	i v	Approved SK Date - 05/08/2022	Application Document No. TR010032/APP/6.2
P01 S8 05/08/2022 First Issued BB	HP SK Lens: Canon EF 50mm f/1.8 STM	Tripod Height: 1.5m View Direction	Tripod Height: 1.5m View Direction	highways	15 St Botolph Street	Representative Viewpoints - Winter and Summer Views	Drawing number	•
Rev Status Rev. Date Purpose of revision Drawn	Chck'd Apprv'd Equipment: Manfrotto MA 454 Micro Positioning P Manfrotto SBH-100 Ball Head	late Viewpoint Ground Height: 17.8m AOD (Centre of View): Viewpoint Grid Reference: 563363E, 185699N GPS Accuracy:	SW Viewpoint Ground Height: 17.8m AOD (Centre of View): SW 5m Viewpoint Grid Reference: 563363E, 185699N GPS Accuracy: 5m		London EC3A 7DT	Viewpoint N-34 Sheet 1 of 1	HE540039-CJV-ELS-SZP_ZZ000000_	_Z-DR-LV-00083
							LIE 40000 O	V.E.O.OZD. 77000000 7 DD I.V.00000 I

HE540039-CJV-ELS-SZP_ZZ000000_Z-DR-LV-00083.dwg























LOWER THAMES CROSSING Date - 05/08/2022 LOWER THAMES CROSSING Winter Viewpoint (Top): N-39 national highways hecked HP Date - 05/08/2022 Figure 7.17 Camera: Canon EOS 6D MkII
Lens: Canon EF 50mm f/1.8 STM
Equipment: Manfrotto MA 454 Micro Positioning Plate
Vid Manfrotto SBH-100 Ball Head

Canon EF 50mm f/1.8 STM
Tripod Height: 1.5m
Viewpoint Ground Height: 26.9m AOD
Viewpoint Grid Reference: 558690E, 184852N

GPS Accuracy: 5th Floor Beaufort House Application Document No. TR010032/APP/6.2 Date - 05/08/2022 Approved SK Representative Viewpoints - Winter and Summer Views Tripod Height: 1.5m View Direction (Centre of View): Viewpoint Grid Reference: 558690E, 184852N GPS Accuracy: View Direction (Centre of View): P01 S8 05/08/2022 First Issued BB HP SK 15 St Botolph Street Drawing number Viewpoint N-39 Drawn Chck'd Apprv HE540039-CJV-ELS-SZP_ZZ000000_Z-DR-LV-00093 Rev Status Rev. Date Purpose of revision London EC3A 7DT Sheet 1 of 2 HE540039-CJV-ELS-SZP_ZZ000000_Z-DR-LV-00093.dwg



If you need help accessing this or any other National Highways information, please call **0300 123 5000** and we will help you.

© Crown copyright 2022.

You may re-use this information (not including logos) free of charge in any format or medium, under the terms of the Open Government Licence. To view this licence:

visit www.nationalarchives.gov.uk/doc/open-government-licence/

write to the Information Policy Team,
The National Archives, Kew, London TW9 4DU,
or email psi@nationalarchives.gsi.gov.uk.

Mapping (where present): © Crown copyright and database rights 2022 OS 100030649. You are permitted to use this data solely to enable you to respond to, or interact with, the organisation that provided you with the data. You are not permitted to copy, sub-license, distribute or sell any of this data to third parties in any form.

If you have any enquiries about this publication email info@nationalhighways.co.uk or call 0300 123 5000*.

*Calls to 03 numbers cost no more than a national rate call to an 01 or 02 number and must count towards any inclusive minutes in the same way as 01 and 02 calls. These rules apply to calls from any type of line including mobile, BT, other fixed line or payphone. Calls may be recorded or monitored.

Printed on paper from well-managed forests and other controlled sources when issued directly by National Highways.

Registered office Bridge House, 1 Walnut Tree Close, Guildford GU1 4LZ

National Highways Company Limited registered in England and Wales number 09346363