

Lower Thames Crossing **6.2 Environmental Statement Figures**

Figure 13.4 - Population and Human Health Assessment -

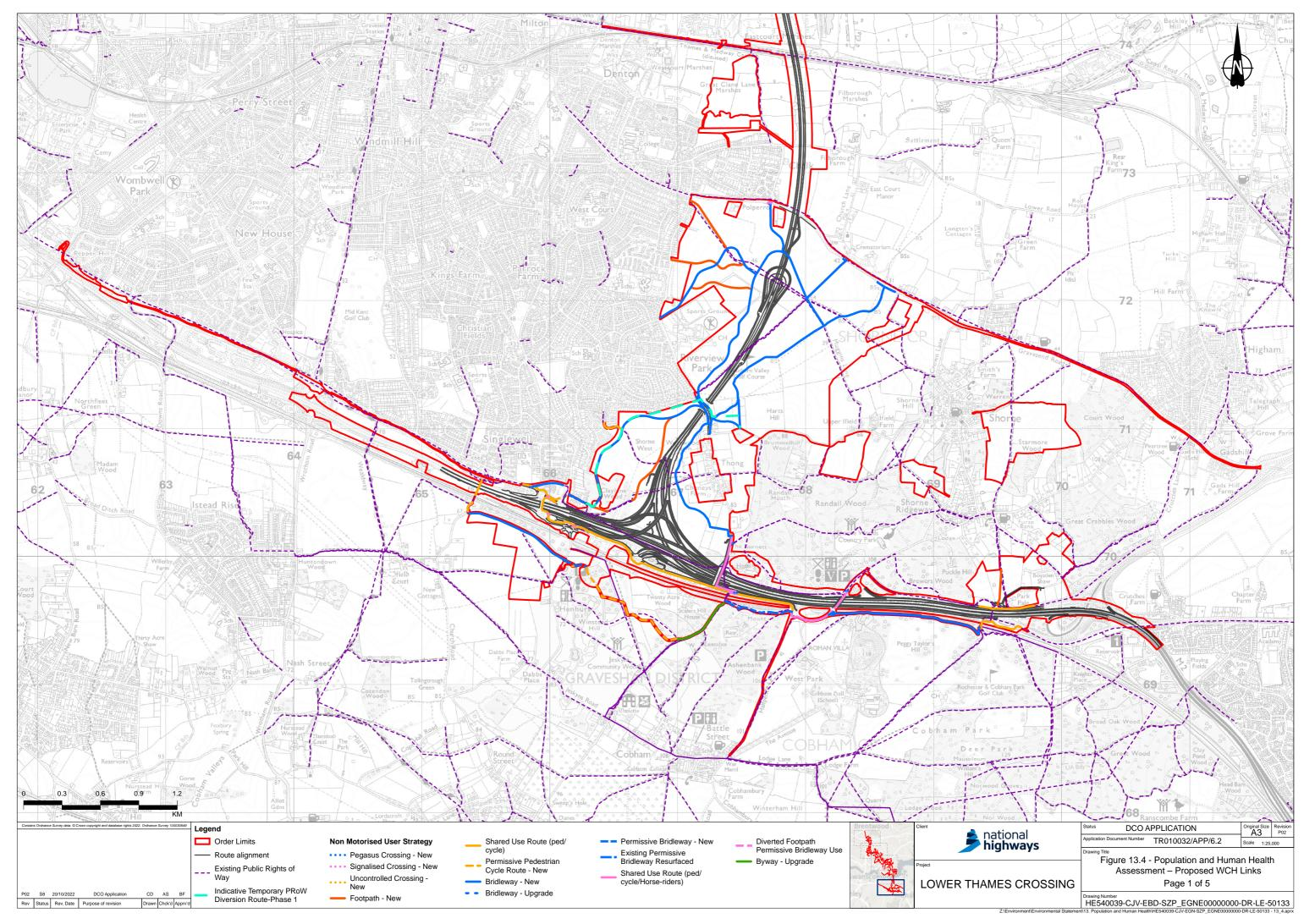
APFP Regulation 5(2)(a) Infrastructure Planning (Applications: Prescribed Forms and Procedure) **Regulations 2009** Volume 6

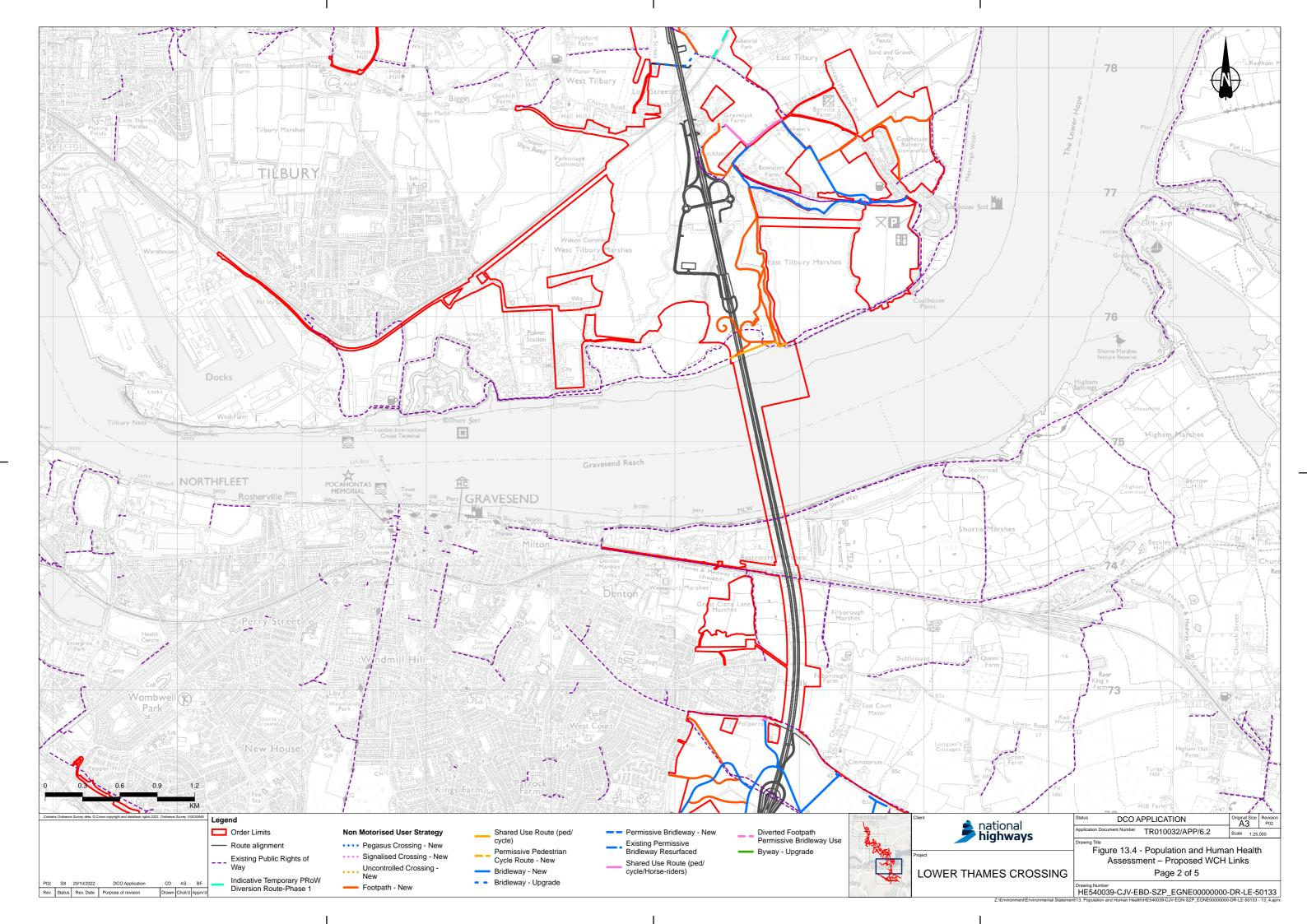
> Planning Inspectorate Scheme Ref: TR010032 Application Document Ref: TR010032/APP/6.2

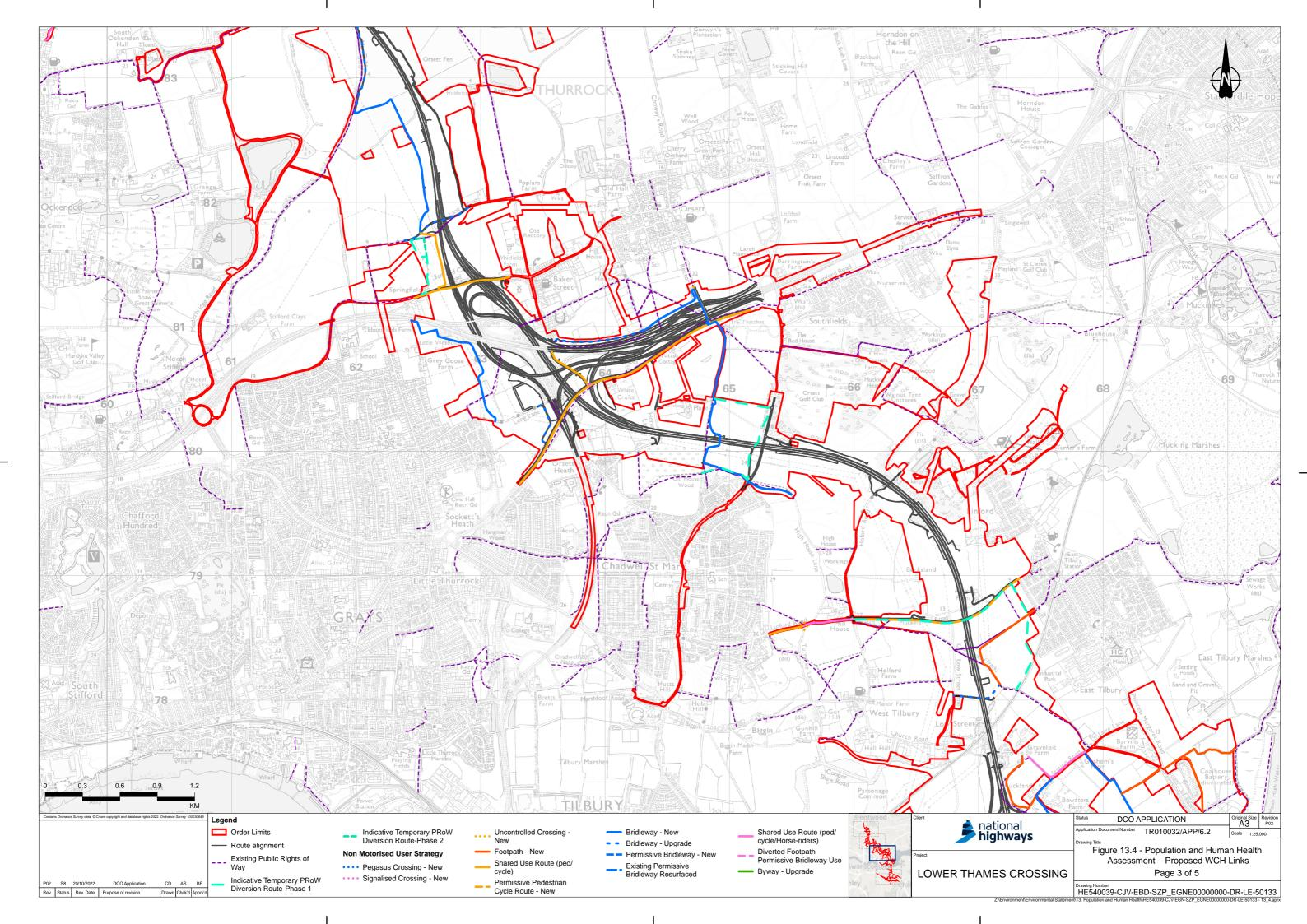
Proposed WCH Links

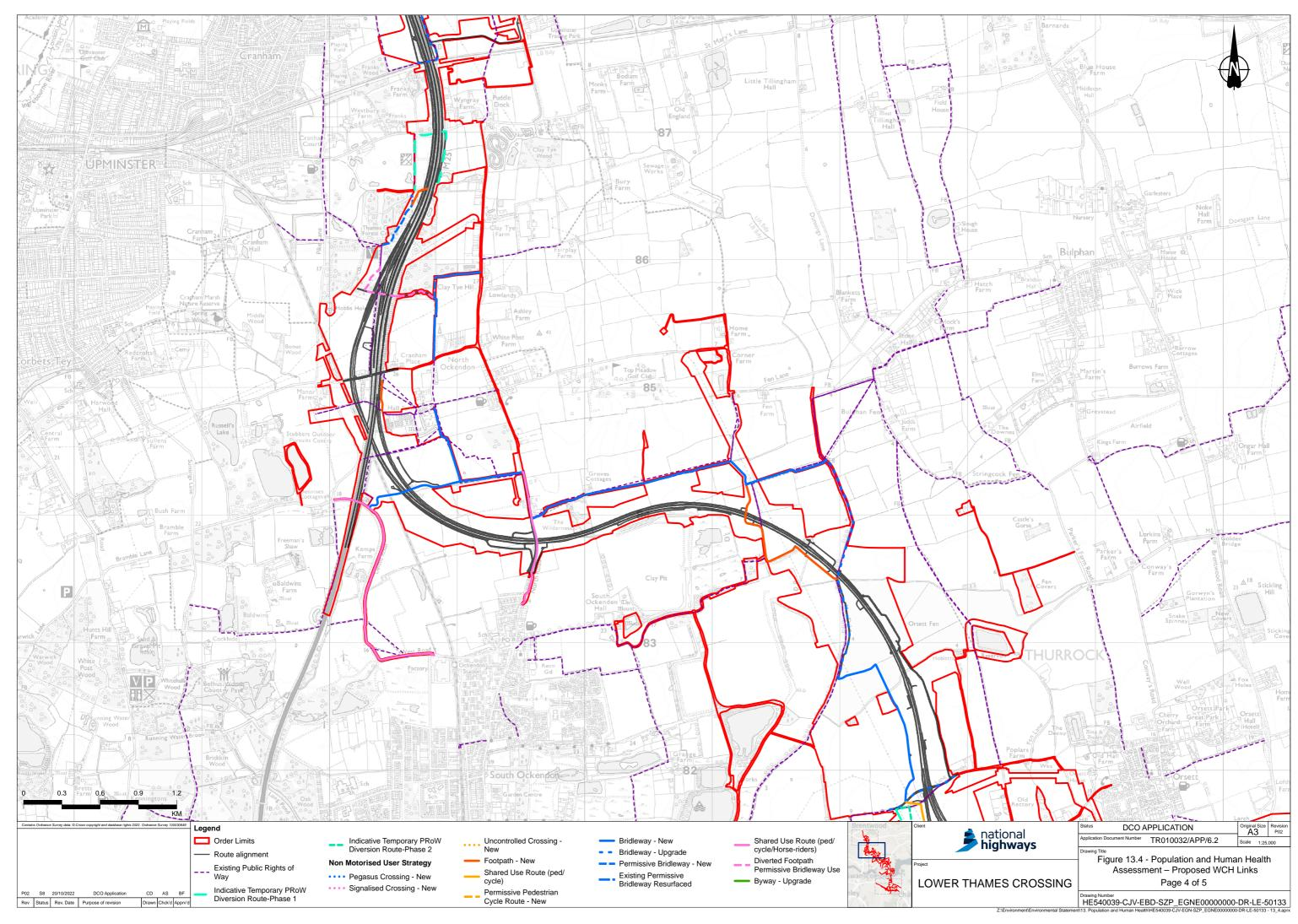
DATE: October 2022

VERSION: 1.0



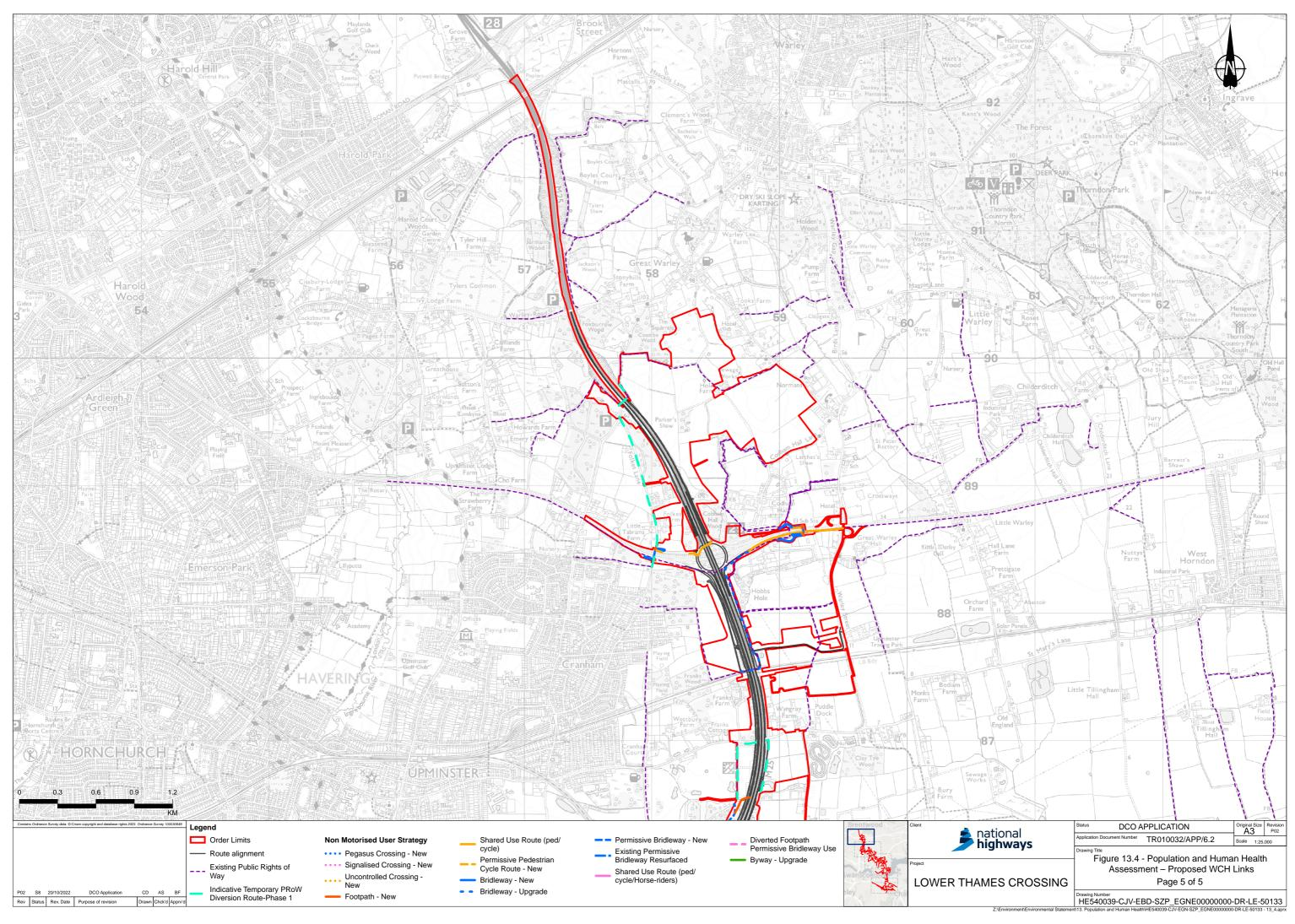






1

_____I



____I

If you need help accessing this or any other National Highways information, please call **0300 123 5000** and we will help you.

© Crown copyright 2022.

You may re-use this information (not including logos) free of charge in any format or medium, under the terms of the Open Government Licence. To view this licence:

visit www.nationalarchives.gov.uk/doc/open-governmentlicence/

write to the **Information Policy Team**, **The National Archives, Kew, London TW9 4DU**, or email **psi@nationalarchives.gsi.gov.uk**.

Mapping (where present): © Crown copyright and database rights 2022 OS 100030649. You are permitted to use this data solely to enable you to respond to, or interact with, the organisation that provided you with the data. You are not permitted to copy, sub-license, distribute or sell any of this data to third parties in any form.

If you have any enquiries about this publication email info@nationalhighways.co.uk or call 0300 123 5000*.

*Calls to 03 numbers cost no more than a national rate call to an 01 or 02 number and must count towards any inclusive minutes in the same way as 01 and 02 calls. These rules apply to calls from any type of line including mobile, BT, other fixed line or payphone. Calls may be recorded or monitored.

Printed on paper from well-managed forests and other controlled sources when issued directly by National Highways.

Registered office Bridge House, 1 Walnut Tree Close, Guildford GU1 4LZ

National Highways Company Limited registered in England and Wales number 09346363