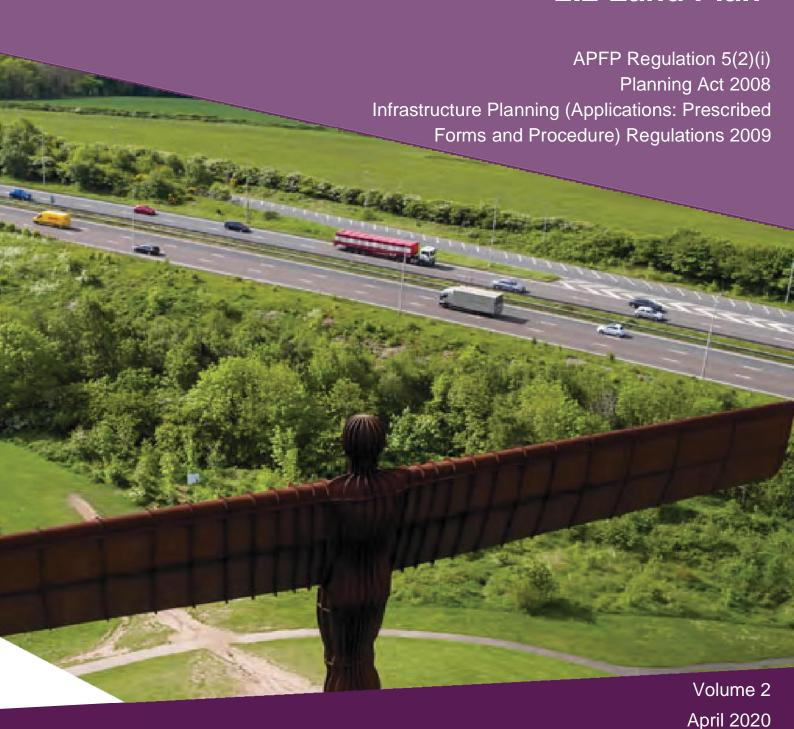


A1 Birtley to Coal House

Scheme Number: TR010031

2.2 Land Plan





Infrastructure Planning

Planning Act 2008

The Infrastructure Planning (Applications: Prescribed Forms and Procedure - APFP) Regulations 2009

The A1 Birtley to Coal House Development Consent Order 20[xx]

LAND PLAN

Regulation Reference:	APFP Regulation 5(2)(i)		
Planning Inspectorate Scheme Reference	TR010031		
Application Document Reference	TR010031/APP/2.2		
Author:	A1 Birtley to Coal House Project Team, Highways England		

Version	Date	Status of Version		
Rev 3	09/04/2020	For Examination Deadline 4		



CONTENTS

1	INTRODUCTION	.4
1.1	Purpose of this Document	.4
2	SCHEDULE OF PLANS INCLUDED IN THIS APPLICATION DOCUMENT	.5



1 INTRODUCTION

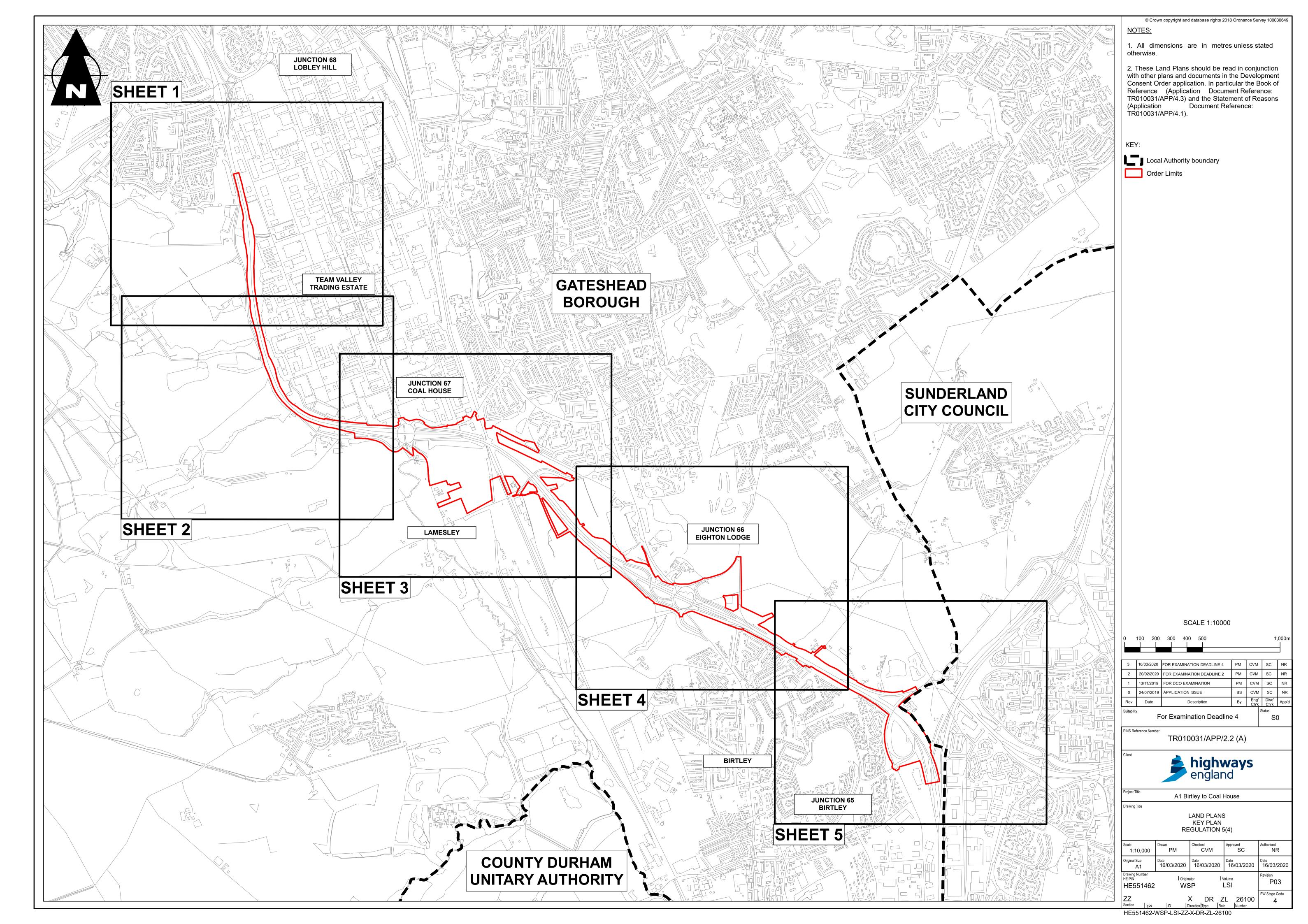
1.1 Purpose of this Document

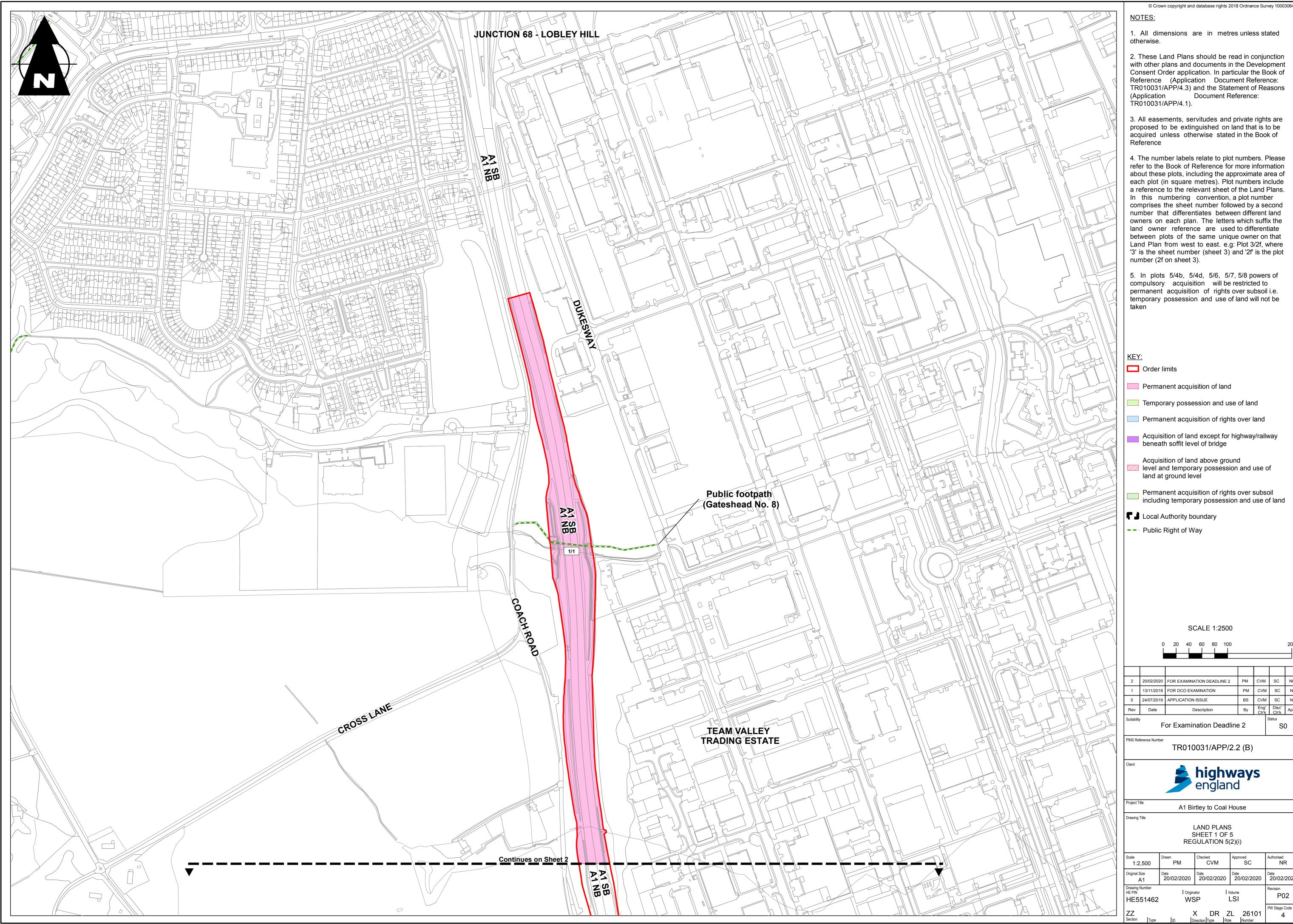
- 1.1.1 This Land Plan (this "Plan") relates to an application made by Highways England (the "Applicant") to the Secretary of State for Transport under the Planning Act 2008 (the "2008 Act") for a Development Consent Order (DCO). If made, the DCO would grant consent for the A1 Birtley to Coal House (the "Scheme"). A detailed description of the Scheme can be found in **Chapter 2** of the Environmental Statement (ES) (**Application Document Reference: TR010031/APP/6.1**).
- 1.1.2 This plan has been amended since the previous version (REP2-037) submitted at examination deadline 2 by the inclusion of additional land within the Order limits as shown on the drawing to the South of Allerdene Railway Bridge. The Applicant has submitted a request to the Examining Authority (EXA/D4/002) to amend the Order limits to include additional land to be subject to powers of temporary possession that is required for a construction compound and materials stockpile. Should the amendments to the application be admitted by the Examining Authority these drawings should be substituted for those shown in the table in section 2 of this document.
- 1.1.3 This Plan comprises part of the suite of Application documentation and is included in the Application in compliance with Regulation 5(2)(i), of the Infrastructure Planning (Applications: Prescribed Forms and Procedure) Regulations 2009 (the "2009 Regulations"), which requires:
 - "5(2)(i) a land plan identifying:-
 - (i) the land required for, or affected by, the proposed development;
 - (ii) where applicable, any land over which it is proposed to exercise powers of compulsory acquisition or any right to use land;
 - (iii) any land in relation to which it is proposed to extinguish easements, servitudes and other private rights; and
 - (iv) where the land includes special category land and replacement land, that special category and replacement land."
- 1.1.4 This Plan is also being submitted under Regulation 5(4) of the 2009 Regulations which states:
 - "Where a plan comprises three or more separate sheets a key plan must be provided showing the relationship between the different sheets."
- 1.1.5 As this Plan is part of the Application documentation, it should be read alongside and is informed by the other Application documents. In particular, the Plan should be read alongside Schedule 1 of the draft DCO (Application Document Reference: TR010031/APP/3.1) and the Book of Reference (Application Document Reference: TR010031/APP/4.3).



2 SCHEDULE OF PLANS INCLUDED IN THIS APPLICATION DOCUMENT

Document Title	Document Number	Current Revision	Previous Revision	Changes
Land Plan - Regulation 5(2)(i) & 5(4) - Key Plan	TR010031/APP/2.2(A)	Rev 3	Rev 2	Amendment to the Order limits
Land Plan - Regulation 5(2)(i) - Sheet 1 of 5	TR010031/APP/2.2(B)	Rev 2	Rev 2	N/A
Land Plan - Regulation 5(2)(i) -Sheet 2 of 5	TR010031/APP/2.2(C)	Rev 2	Rev 2	N/A
Land Plan - Regulation 5(2)(i) - Sheet 3 of 5	TR010031/APP/2.2(D)	Rev 3	Rev 2	Amendment to the Order limits and addition of temporary possession plot 3/13a
Land Plan - Regulation 5(2)(i) -Sheet 4 of 5	TR010031/APP/2.2(E)	Rev 2	Rev 2	N/A
Land Plan - Regulation 5(2)(i) - Sheet 5 of 5	TR010031/APP/2.2(F)	Rev 2	Rev 2	N/A





© Crown copyright and database rights 2018 Ordnance Survey 100030649

Date 20/02/2020 Date 20/02/2020 Date 20/02/2020 20/02/2020 20/02/2020

HE551462-WSP-LSI-ZZ-X-DR-ZL-26101

