



A1 Birtley to Coal House Scheme

Not representative of scale and distance

Figure 7.7.7 Sheet 1 of 8 Viewpoint 30 - Kibblesworth Summer Existing View

PO2 6.2 LE HE PIN HE551462

OS Reference : Direction of View: NORTH EAST Distance to Scheme: 1.7Km

NZ 24782 56873

Horizontal Field of View: Vertical Field of View: Camera:

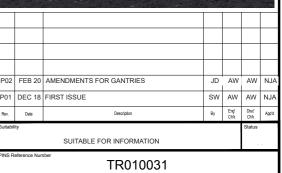
100° 39.6° CANON EOS 5DS

Lens: Camera Height: 1.5m Date & Time:

Sigma 50mm f1.4 DG HSM | A (Canon)

1/8/18 15:34







A1 Birtley to Coal House Scheme

Figure 7.7.7 Sheet 2 of 8 Viewpoint 30 - Kibblesworth Summer Year of Opening

Drawing Number HE PIN HE551462 PO2 6.2 LE

OS Reference : Direction of View: NORTH EAST Distance to Scheme: 1.7Km

NZ 24782 56873

Horizontal Field of View: Vertical Field of View: Camera:

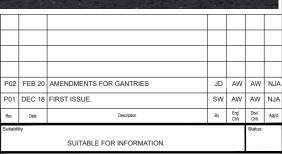
100° 39.6° CANON EOS 5DS

Lens: Camera Height: 1.5m Date & Time: 1/8/18 15:34

Sigma 50mm f1.4 DG HSM | A (Canon)

Not representative of scale and distance





TR010031

highways england

A1 Birtley to Coal House Scheme

Figure 7.7.7 Sheet 3 of 8 Viewpoint 30 - Kibblesworth Summer Design Year

PO2

Drawing Number HE PIN HE551462 6.2 LE

Not representative of scale and distance

OS Reference : Direction of View: NORTH EAST Distance to Scheme: 1.7Km

NZ 24782 56873

Horizontal Field of View: Vertical Field of View: Camera:

100° 39.6° CANON EOS 5DS

Lens: Camera Height: 1.5m

Date & Time:

Sigma 50mm f1.4 DG HSM | A (Canon) 1/8/18 15:34



Direction of View: Distance to Scheme: 1.7Km

NORTH EAST

Horizontal Field of View: Vertical Field of View: Camera:

39.6° CANON EOS 5DS


Lens: Camera Height: 1.5m Date & Time:

1/8/18 15:34

View flat at comfortable arm's length. If viewing this image on a screen, enlarge to full screen height.

Figure 7.7.7 Sheet 4 of 8 Viewpoint 30 - Kibblesworth Summer 40° Single Frame HE551462-WSP-6.2-ZZ-PH-LE-003





highways england

A1 Birtley to Coal House Scheme

Figure 7.7.7 Sheet 5 of 8 Viewpoint 30 - Kibblesworth Winter Existing View

	Drawn	Eng. Check	Approved	Authorised
NTS	SW	AW	AW	NJA
Size A3	Date APRIL 19	Date APRIL 19	Date APRIL 19	Date APRIL 19
Number 51462		Originator WSP	Volume E6.2	PO2
Type	ID	PH Direction Type	LE 003 Role Number	PW Stage Code Stage 3

OS Reference: Direction of View: NORTH EAST Distance to Scheme: 1.7Km

NZ 24782 56873

Horizontal Field of View: Vertical Field of View: Camera:


100° 39.6° CANON EOS 5DS

Lens: Camera Height: Date & Time:

Sigma 50mm f1.4 DG HSM | A (Canon) 1.5m 13/11/18 15:04

Not representative of scale and distance





TR010031

highways england

A1 Birtley to Coal House Scheme

Figure 7.7.7 Sheet 6 of 8 Viewpoint 30 - Kibblesworth Winter Year of Opening

Drawing Number HE PIN HE551462 PO2 6.2

OS Reference: Direction of View: NORTH EAST Distance to Scheme: 1.7Km

NZ 24782 56873

Horizontal Field of View: Vertical Field of View: Camera:


100° 39.6° CANON EOS 5DS

Lens: Camera Height: Date & Time: 13/11/18 15:04

Sigma 50mm f1.4 DG HSM | A (Canon) 1.5m

Not representative of scale and distance





highways england

A1 Birtley to Coal House Scheme

Figure 7.7.7 Sheet 7 of 8 Viewpoint 30 - Kibblesworth Winter Design Year

Drawing Number HE PIN HE551462 PO2 6.2

OS Reference: Direction of View: NORTH EAST Distance to Scheme: 1.7Km

NZ 24782 56873

Horizontal Field of View: Vertical Field of View: Camera:

100° 39.6° CANON EOS 5DS

Lens: Camera Height:

Date & Time:

Sigma 50mm f1.4 DG HSM | A (Canon) 1.5m 13/11/18 15:04



Distance to Scheme: 1.7Km

CANON EOS 5DS

Camera:

Date & Time:

13/11/18 15:04