

## A1 Birtley to Coal House

## Scheme Number: TR010031

## 2.2 Land Plan

APFP Regulation 5(2)(i) Planning Act 2008 Infrastructure Planning (Applications: Prescribed Forms and Procedure) Regulations 2009

> Volume 2 November 2019



Infrastructure Planning

Planning Act 2008

The Infrastructure Planning (Applications: Prescribed Forms and Procedure - APFP) Regulations 2009

### **The A1 Birtley to Coal House** Development Consent Order 20[xx]

#### LAND PLAN

Regulation Reference:	APFP Regulation 5(2)(i)
Planning Inspectorate Scheme Reference	TR010031
Application Document Reference	TR010031/APP/2.2
Author:	A1 Birtley to Coal House Project Team, Highways England

Version	Date	Status of Version		
Rev P01	15/11/2019	For DCO Examination		



#### CONTENTS

	SCHEDULE OF PLANS INCLUDED IN THIS APPLICATION DOCUMENT	
1.1	Purpose of this Document	4
1	INTRODUCTION	4



#### 1 INTRODUCTION

#### 1.1 Purpose of this Document

- 1.1.1 This Land Plan (this "Plan") relates to an application made by Highways England (the "Applicant") to the Planning Inspectorate (the "Inspectorate") under the Planning Act 2008 (the "2008 Act") for a Development Consent Order (DCO). If made, the DCO would grant consent for the Applicant to undertake the A1 Birtley to Coal House (the "Scheme"). A detailed description of the Scheme can be found in **Chapter 2** of the Environmental Statement (ES) (**Application Document Reference: TR010031/APP/6.1**).
- 1.1.2 This Plan comprises part of the suite of Application documentation and is included in the Application in compliance with Regulation 5(2)(i), of the Infrastructure Planning (Applications: Prescribed Forms and Procedure) Regulations 2009 (the "2009 Regulations"), which requires:

"5(2)(i) a land plan identifying:-

- (i) the land required for, or affected by, the proposed development;
- (ii) where applicable, any land over which it is proposed to exercise powers of compulsory acquisition or any right to use land;
- (iii) any land in relation to which it is proposed to extinguish easements, servitudes and other private rights; and
- *(iv)* where the land includes special category land and replacement land, that special category and replacement land."
- 1.1.3 This Plan is also being submitted under Regulation 5(4) of the 2009 Regulations which states:

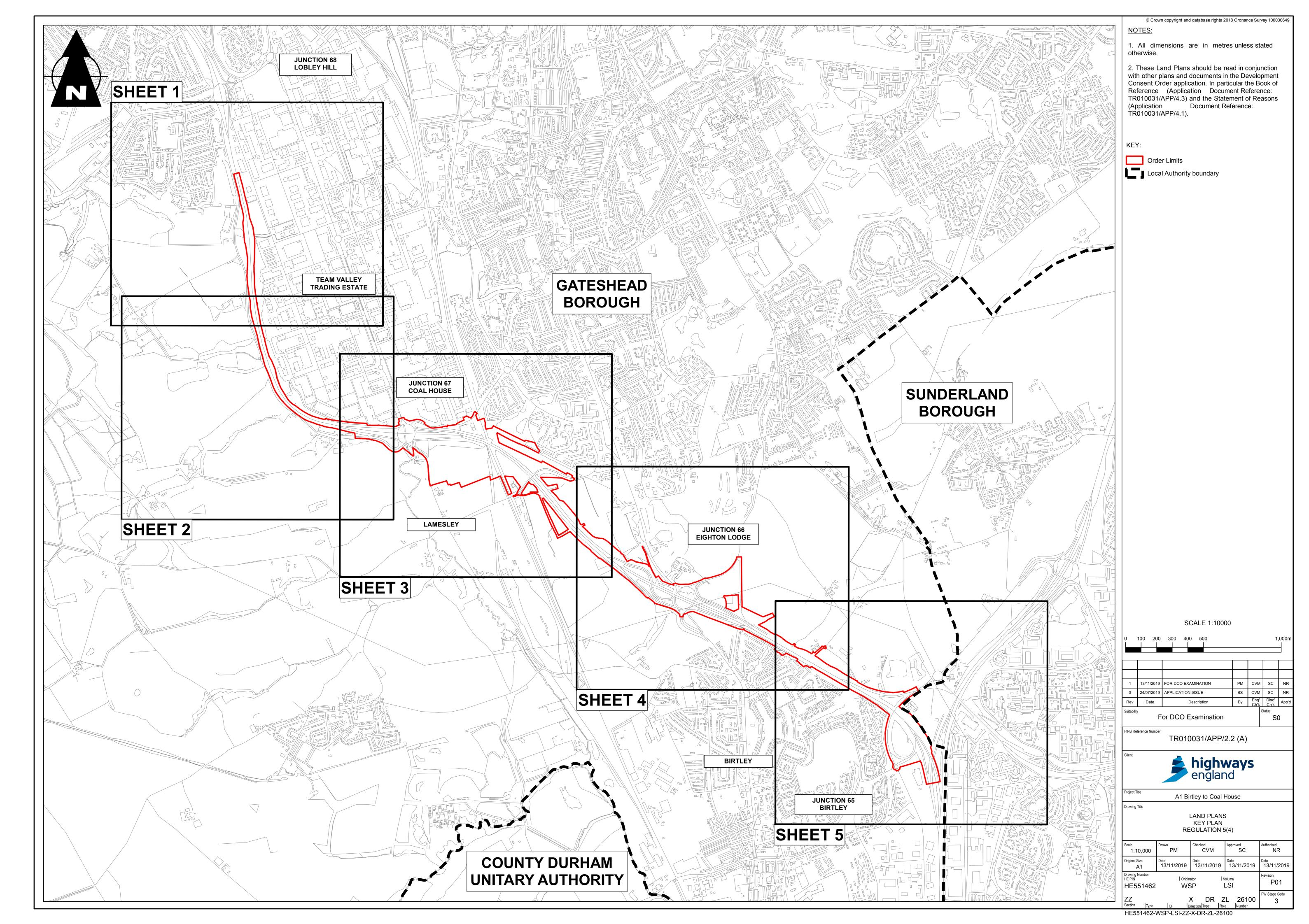
"Where a plan comprises three or more separate sheets a key plan must be provided showing the relationship between the different sheets."

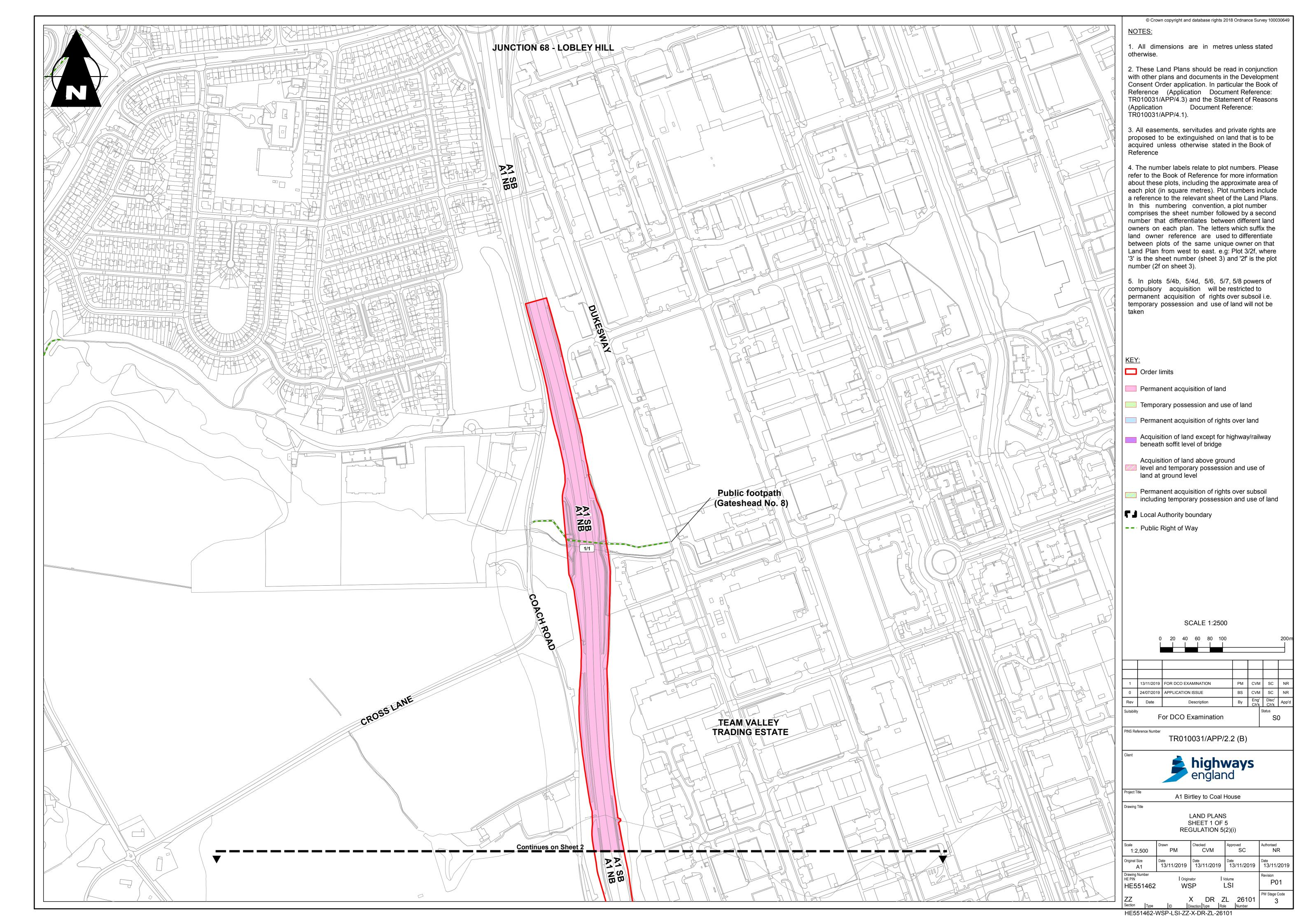
1.1.4 As this Plan is part of the Application documentation, it should be read alongside and is informed by the other Application documents. In particular, the Plan should be read alongside Schedule 1 of the draft DCO (**Application Document Reference: TR010031/APP/3.1**) and the Book of Reference (**Application Document Reference: TR010031/APP/4.3**).

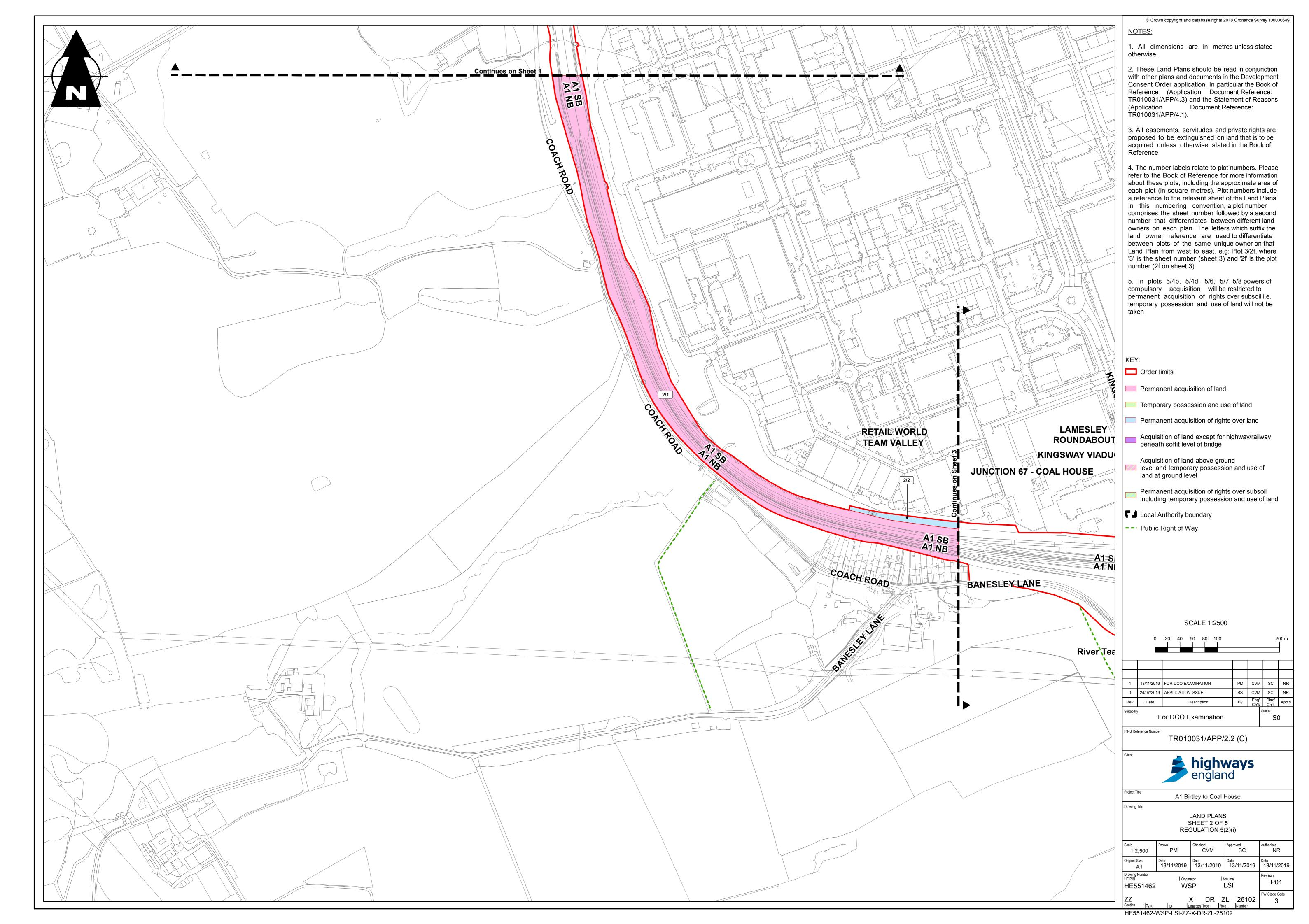


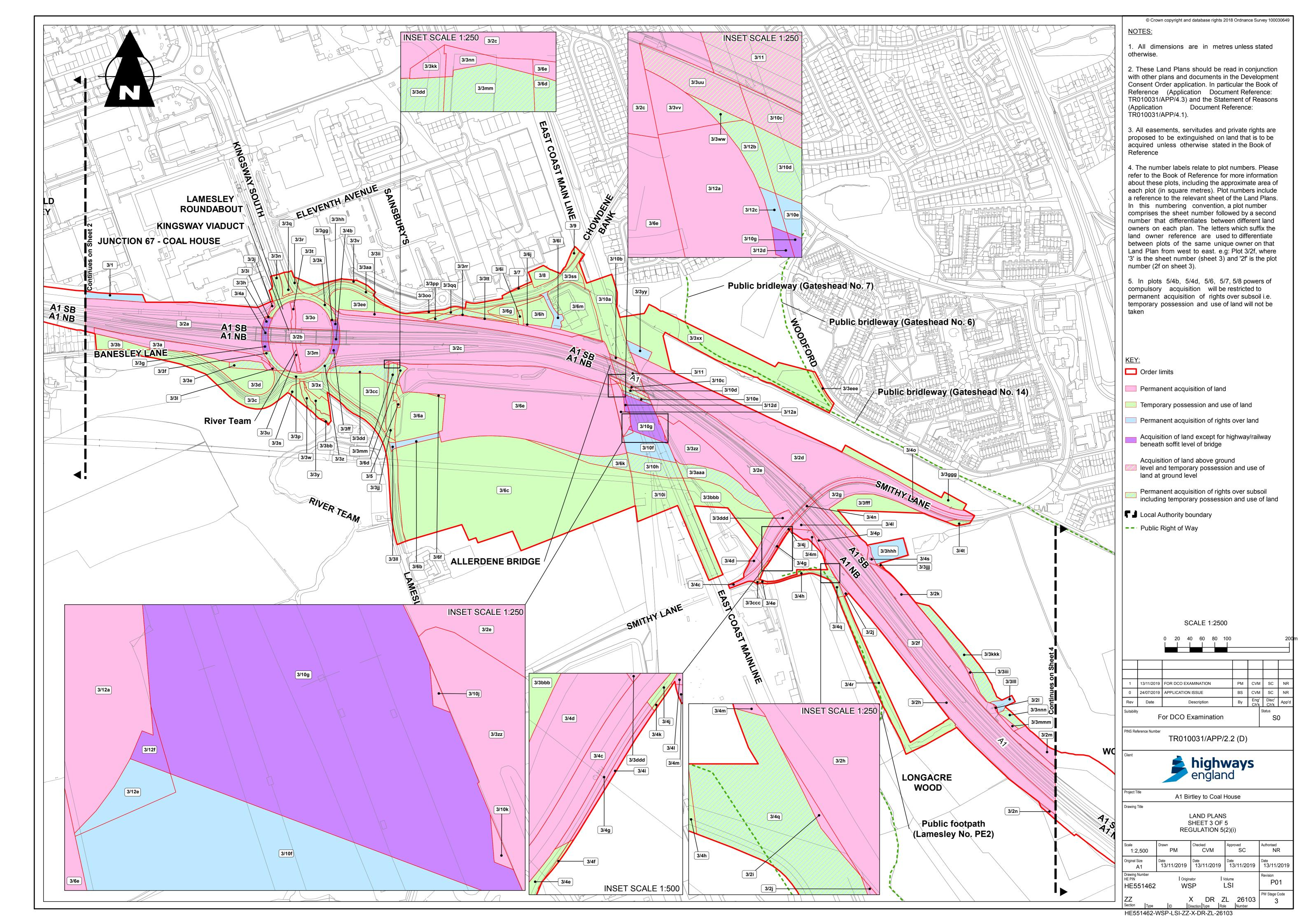
#### 2 SCHEDULE OF PLANS INCLUDED IN THIS APPLICATION DOCUMENT

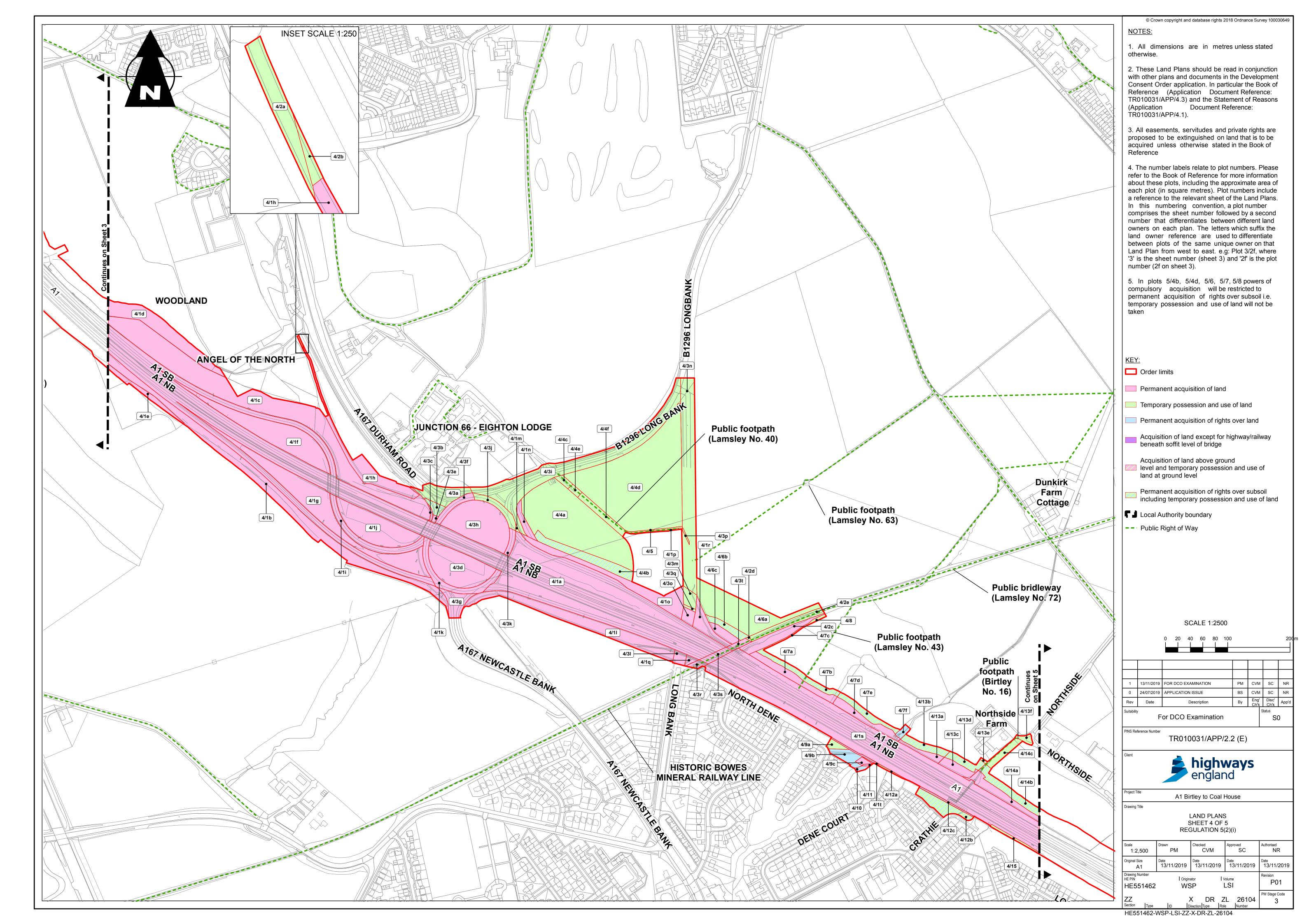
Document Title	Document Number	Revision	
Land Plan - Regulation 5(2)(i) & 5(4) - Key Plan	TR010031/APP/2.2(A)	Rev P01	
Land Plan - Regulation 5(2)(i) - Sheet 1 of 5	TR010031/APP/2.2(B)	Rev P01	
Land Plan - Regulation 5(2)(i) -Sheet 2 of 5	TR010031/APP/2.2(C)	Rev P01	
Land Plan - Regulation 5(2)(i) - Sheet 3 of 5	TR010031/APP/2.2(D)	Rev P01	
Land Plan - Regulation 5(2)(i) -Sheet 4 of 5	TR010031/APP/2.2(E)	Rev P01	
Land Plan - Regulation 5(2)(i) - Sheet 5 of 5	TR010031/APP/2.2(F)	Rev P01	

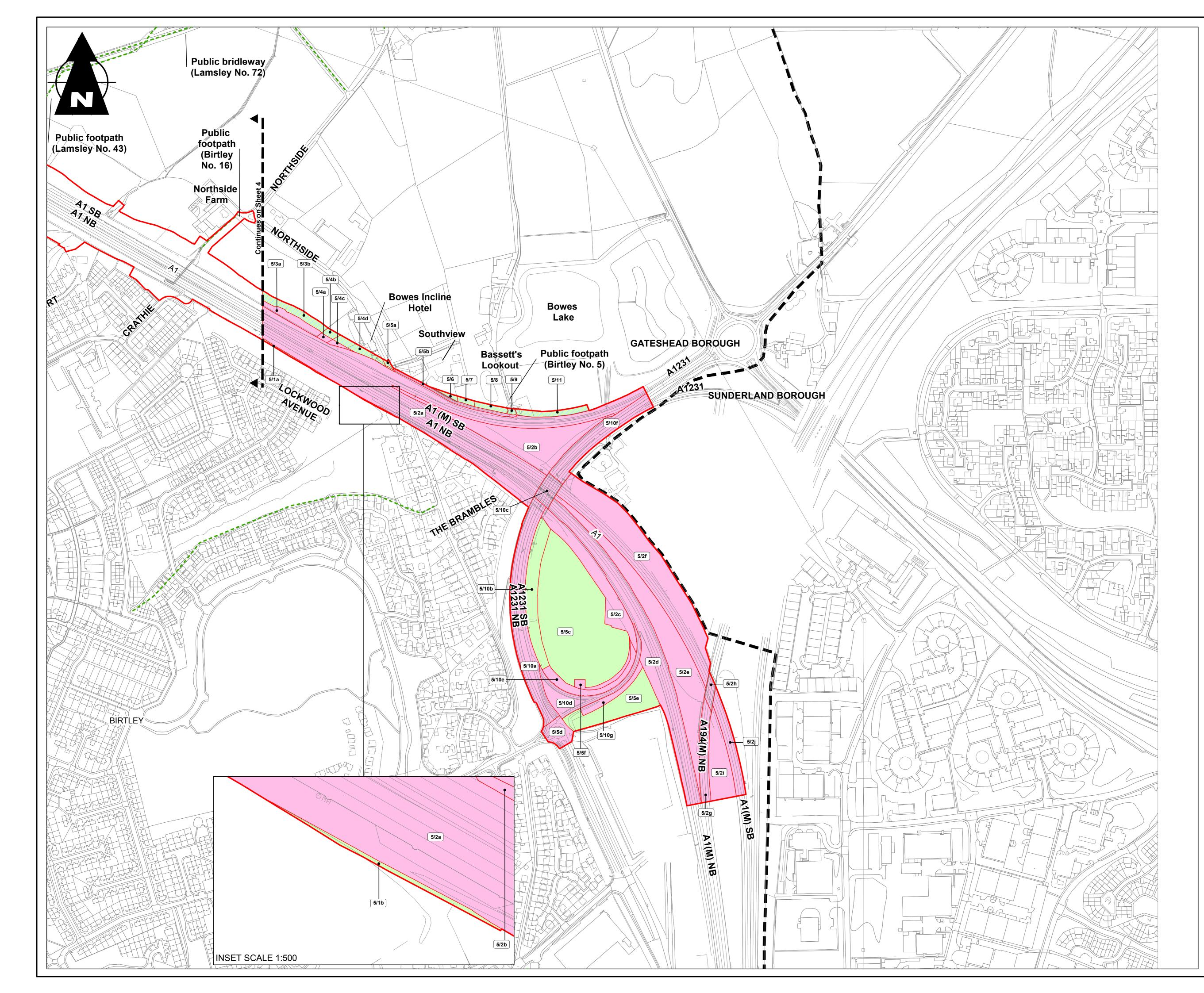












# © Crown copyright and database rights 2018 Ordnance Survey 100030649 <u>NOTES:</u>

1. All dimensions are in metres unless stated otherwise.

2. These Land Plans should be read in conjunction with other plans and documents in the Development Consent Order application. In particular the Book of Reference (Application Document Reference: TR010031/APP/4.3) and the Statement of Reasons (Application Document Reference: TR010031/APP/4.1).

3. All easements, servitudes and private rights are proposed to be extinguished on land that is to be acquired unless otherwise stated in the Book of Reference

4. The number labels relate to plot numbers. Please refer to the Book of Reference for more information about these plots, including the approximate area of each plot (in square metres). Plot numbers include a reference to the relevant sheet of the Land Plans. In this numbering convention, a plot number comprises the sheet number followed by a second number that differentiates between different land owners on each plan. The letters which suffix the land owner reference are used to differentiate between plots of the same unique owner on that Land Plan from west to east. e.g: Plot 3/2f, where '3' is the sheet number (sheet 3) and '2f' is the plot number (2f on sheet 3).

5. In plots 5/4b, 5/4d, 5/6, 5/7, 5/8 powers of compulsory acquisition will be restricted to permanent acquisition of rights over subsoil i.e. temporary possession and use of land will not be taken

KEY	<i>.</i>							
	<u>.</u> Order	limits						
Permanent acquisition of land								
	Tempo	orary posse	ssion and u	se of	f lan	d		
	Perma	anent acqui	sition of righ	its ov	ver l	and		
		sition of lan ith soffit lev	d except for el of bridge	high	nway	/rail	way	
Acquisition of land above ground level and temporary possession and use of land at ground level								
		•	sition of righ ary possessi					
۲٦	Local	Authority bo	oundary					
	Public	Right of W	ay					
		S	CALE 1:250	0				
	0	20 40 0	60 80 100				2	00m
								]
1	13/11/201	9 FOR DCO EXA		_	PM	CVM	SC	NR
0	24/07/201		-		BS	CVM	sc	NR
Rev	Date	C	Description		Ву	Eng' Ch'k	Disc' Ch'k	App'd
Suitabilit		For DCO E	xamination	•			Status Status	)
PINS Re	ference Numb		)031/APP/	2.2	(F)			
Client highways england								
Project T	itle	A1 Bi	rtley to Coal I	Hous	e			
Drawing Title LAND PLANS SHEET 5 OF 5 REGULATION 5(2)(i)								
Scale 1:2	Scale         Drawn         Checked         Approved         Authorised           1:2,500         PM         CVM         SC         NR							
-	Original Size         Date         Date         Date         Date         13/11/2019         Date         13/11/2019         Date         13/11/2019         Date					2019		
HE PIN	Drawing Number HE PIN I Originator I Volume HE551462 WSP LSI P01						1	
ZZ Section								
HE551462-WSP-LSI-ZZ-X-DR-ZL-26105								