

### **A1 Birtley to Coal House**

Scheme Number: TR010031


6.2 Environmental Statement - Figures Figure 7.7 Viewpoint Photomontages

- Viewpoint 30

APFP Regulation 5(2)(a)

Planning Act 2008

Infrastructure Planning (Applications: Prescribed Forms and Procedure) Regulations 2009



Volume 6



#### Infrastructure Planning

Planning Act 2008

# The Infrastructure Planning (Applications: Prescribed Forms and Procedures) Regulations 2009

### **A1** Birtley to Coal House


Development Consent Order 20[xx]

## **Environmental Statement - Figures**

Regulation Reference:	APFP Regulation 5(2)(a)
Planning Inspectorate Scheme Reference	TR010031
Application Document Reference	TR010031/APP/6.2
Author:	A1 Birtley to Coal House Project Team, Highways England

Version	Date	Status of Version
Rev 0	14 August 2019	Application Issue





highways england

A1 Birtley to Coal House Scheme

Not representative of scale and distance

Figure 7.7.7 Sheet 1 of 8 Viewpoint 30 - Kibblesworth Summer Existing View

Drawing Number HE PIN HE551462 6.2 LE 003

OS Reference: Direction of View: NORTH EAST Distance to Scheme: 1.7Km

NZ 24782 56873


Horizontal Field of View: Vertical Field of View: Camera:

100° 39.6° CANON EOS 5DS

Lens: Camera Height: 1.5m Date & Time:

Sigma 50mm f1.4 DG HSM | A (Canon)





TR010031

Not representative of scale and distance

highways england

A1 Birtley to Coal House Scheme

Figure 7.7.7 Sheet 2 of 8 Viewpoint 30 - Kibblesworth Summer Year of Opening

PO1 6.2 HE PIN HE551462

OS Reference: Direction of View: NORTH EAST Distance to Scheme: 1.7Km

NZ 24782 56873


Horizontal Field of View: Vertical Field of View: Camera:

100° 39.6° CANON EOS 5DS

Lens: Camera Height: 1.5m Date & Time: 1/8/18 15:34

Sigma 50mm f1.4 DG HSM | A (Canon)





TR010031

HE PIN HE551462

highways england

A1 Birtley to Coal House Scheme

Figure 7.7.7 Sheet 3 of 8 Viewpoint 30 - Kibblesworth Summer Design Year

PO1 6.2

OS Reference: Direction of View: NORTH EAST Distance to Scheme: 1.7Km

NZ 24782 56873

Horizontal Field of View: Vertical Field of View: Camera:

100° 39.6° CANON EOS 5DS

Lens: Camera Height: 1.5m Date & Time:

Sigma 50mm f1.4 DG HSM | A (Canon) 1/8/18 15:34

Not representative of scale and distance



OS Reference: Direction of View: Distance to Scheme: 1.7Km

NORTH EAST

Horizontal Field of View: Vertical Field of View: Camera:

39.6° CANON EOS 5DS


Camera Height: 1.5m Date & Time:

Sigma 50mm f1.4 DG HSM | A (Canon) 1/8/18 15:34

View flat at comfortable arm's length. If viewing this image on a screen, enlarge to full screen height.

Figure 7.7.7 Sheet 4 of 8 Viewpoint 30 - Kibblesworth Summer 40° Single Frame HE551462-WSP-6.2-ZZ-PH-LE-003





highways england

A1 Birtley to Coal House Scheme

Not representative of scale and distance

Figure 7.7.7 Sheet 5 of 8 Viewpoint 30 - Kibblesworth Winter Existing View

Drawing Number HE PIN HE551462 6.2 LE 003

OS Reference: Direction of View: NORTH EAST Distance to Scheme: 1.7Km

NZ 24782 56873


Horizontal Field of View: Vertical Field of View: Camera:

100° 39.6° CANON EOS 5DS

Lens: Camera Height: Date & Time: 13/11/18 15:04

Sigma 50mm f1.4 DG HSM | A (Canon) 1.5m





HE PIN HE551462

Not representative of scale and distance

TR010031

highways england

A1 Birtley to Coal House Scheme

Figure 7.7.7 Sheet 6 of 8 Viewpoint 30 - Kibblesworth Winter Year of Opening

PO1 6.2

OS Reference: Direction of View: NORTH EAST Distance to Scheme: 1.7Km

NZ 24782 56873

Horizontal Field of View: Vertical Field of View:

Camera:


100° 39.6° CANON EOS 5DS

Lens: Camera Height: 1.5m Date & Time:

Sigma 50mm f1.4 DG HSM | A (Canon)

13/11/18 15:04





TR010031

highways england

A1 Birtley to Coal House Scheme

Figure 7.7.7 Sheet 7 of 8 Viewpoint 30 - Kibblesworth Winter Design Year

OS Reference: Direction of View: NORTH EAST Distance to Scheme: 1.7Km

NZ 24782 56873

Horizontal Field of View: Vertical Field of View:

Camera:

100° 39.6° CANON EOS 5DS

Lens: Camera Height: Date & Time: 13/11/18 15:04

Sigma 50mm f1.4 DG HSM | A (Canon) 1.5m

Not representative of scale and distance



OS Reference : NZ 247
Direction of View: NORTH
Distance to Scheme: 1.7Km

NZ 24782 56873 NORTH EAST 1 7Km Horizontal Field of View: Vertical Field of View: Camera: 40° 39.6° CANON EOS 5DS

Lens: Sigma
Camera Height: 1.5m
Date & Time: 13/11/

Sigma 50mm f1.4 DG HSM | A (Canon) 1.5m 13/11/18 15:04 View flat at comfortable arm's length. If viewing this image on a screen, enlarge to full screen height.

Figure 7.7.7 Sheet 8 of 8 Viewpoint 30 - Kibblesworth Winter 40° Single Frame HE551462-WSP-6.2-ZZ-PH-LE-003 If you need help accessing this or any other Highways England information, please call **0300 470 4580** and we will help you.

© Crown copyright 2019.

You may re-use this information (not including logos) free of charge in any format or medium, under the terms of the Open Government Licence. To view this licence:

visit www.nationalarchives.gov.uk /doc/open-government-licence/write to the Information Policy Team, The National Archives, Kew, London TW9 4DU, or email psi@nationalarchives.gsi.gov.uk.

This document is also available on our website at www.gov.uk /highways

If you have any enquiries about this document A1BirtleytoCoalhouse@highwaysengland.co.uk or call **0300 470 4580\***.

\*Calls to 03 numbers cost no more than a national rate call to an 01 or 02 number and must count towards any inclusive minutes in the same way as 01 and 02 calls.

These rules apply to calls from any type of line including mobile, BT, other fixed line or payphone. Calls may be recorded or monitored.

Registered office Bridge House, 1 Walnut Tree Close, Guildford GU1 4LZ Highways England Company Limited registered in England and Wales number 09346363