

A1 Birtley to Coal House

Scheme Number: TR010031

6.2 Environmental Statement - Figures Figure 7.7 Viewpoint Photomontages - Viewpoint 28 - A

APFP Regulation 5(2)(a)

Planning Act 2008

Infrastructure Planning (Applications: Prescribed Forms and Procedure) Regulations 2009



Volume 6



Infrastructure Planning

Planning Act 2008

The Infrastructure Planning (Applications: Prescribed Forms and Procedures) Regulations 2009

A1 Birtley to Coal House


Development Consent Order 20[xx]

Environmental Statement - Figures

Regulation Reference:	APFP Regulation 5(2)(a)
Planning Inspectorate Scheme Reference	TR010031
Application Document Reference	TR010031/APP/6.2
Author:	A1 Birtley to Coal House Project Team, Highways England

Version	Date	Status of Version
Rev 0	14 August 2019	Application Issue





Not representative of scale and distance

highways england

A1 Birtley to Coal House Scheme

Figure 7.7.6 Sheet 1 of 20 Viewpoint 28 - Chowdene Bank Summer Existing View

Drawing Number HE PIN HE551462 PO1 6.2 LE

OS Reference: Direction of View: SOUTH Distance to Scheme: 230m

NZ 25410 58701

Horizontal Field of View: Vertical Field of View: Camera:


100° 39.6° CANON EOS 5DS

Lens: Camera Height: 1.5m Date & Time: 2/8/18 10:05

Sigma 50mm f1.4 DG HSM | A (Canon)

WSP Project Number: 70041947





Not representative of scale and distance

highways england

A1 Birtley to Coal House Scheme

Figure 7.7.6 Sheet 2 of 20
Viewpoint 28 - Chowdene Bank
Embankment Option Summer Year of Opening

Drawing Number HE PIN HE551462 PO1 6.2 LE

OS Reference: Direction of View: SOUTH Distance to Scheme: 230m

NZ 25410 58701

Horizontal Field of View: Vertical Field of View:


Camera:

100° 39.6° CANON EOS 5DS

Lens: Camera Height: 1.5m Date & Time:

Sigma 50mm f1.4 DG HSM | A (Canon) 2/8/18 10:05





Not representative of scale and distance

highways england

A1 Birtley to Coal House Scheme

Figure 7.7.6 Sheet 3 of 20 Viewpoint 28 - Chowdene Bank Embankment Option Summer Design Year

OS Reference: Direction of View: SOUTH Distance to Scheme: 230m

NZ 25410 58701

Horizontal Field of View: Vertical Field of View:

Camera:

100° 39.6° CANON EOS 5DS

Lens: Camera Height: 1.5m Date & Time: 2/8/18 10:05

Sigma 50mm f1.4 DG HSM | A (Canon)

WSP Project Number: 70041947



OS Reference: Direction of View: SOUTH Distance to Scheme: 230m

Horizontal Field of View: Vertical Field of View: Camera:


39.6° CANON EOS 5DS

Camera Height: Date & Time:

1.5m 2/8/18 10:05 View flat at comfortable arm's length. If viewing this image on a screen, enlarge to full screen height.

Figure 7.7.6 Sheet 4 of 20 Viewpoint 28 - Chowdene Bank Embankment Option Summer 40° Single Frame HE551462-WSP-6.2-ZZ-PH-LE-003





Not representative of scale and distance



A1 Birtley to Coal House Scheme

Figure 7.7.6 Sheet 5 of 20
Viewpoint 28 - Chowdene Bank
Viaduct Option (6 Span) Summer Year of Opening

Drawing Number HE PIN HE551462 PO1 6.2 LE

OS Reference: Direction of View: SOUTH Distance to Scheme: 230m

NZ 25410 58701

Horizontal Field of View: Vertical Field of View:


Camera:

100° 39.6° CANON EOS 5DS

Sigma 50mm f1.4 DG HSM | A (Canon) Lens: Camera Height: 1.5m Date & Time: 2/8/18 10:05

WSP Project Number: 70041947





Not representative of scale and distance

TR010031

highways england

A1 Birtley to Coal House Scheme

Figure 7.7.6 Sheet 6 of 20 Viewpoint 28 - Chowdene Bank Viaduct Option (6 Span) Summer Design Year

Drawing Number HE PIN HE551462 PO1 6.2 LE

OS Reference: Direction of View: SOUTH Distance to Scheme: 230m

NZ 25410 58701

Horizontal Field of View: Vertical Field of View:

Camera:

100° 39.6° CANON EOS 5DS

Lens: Camera Height: 1.5m Date & Time:

Sigma 50mm f1.4 DG HSM | A (Canon)

2/8/18 10:05



OS Reference: Direction of View: SOUTH Distance to Scheme: 230m

Horizontal Field of View: Vertical Field of View: Camera:

39.6° CANON EOS 5DS


Camera Height: Date & Time:

Sigma 50mm f1.4 DG HSM | A (Canon) 1.5m 2/8/18 10:05

View flat at comfortable arm's length. If viewing this image on a screen, enlarge to full screen height.

Figure 7.7.6 Sheet 7 of 20 Viewpoint 28 - Chowdene Bank Viaduct Option (6 Span) Summer 40° Single Frame HE551462-WSP-6.2-ZZ-PH-LE-003





Not representative of scale and distance

TR010031

highways england

A1 Birtley to Coal House Scheme

Figure 7.7.6 Sheet 8 of 20
Viewpoint 28 - Chowdene Bank
Viaduct Option (7 Span) Summer Year of Opening

Drawing Number HE PIN HE551462 PO1 6.2 LE

OS Reference: Direction of View: SOUTH Distance to Scheme: 230m

NZ 25410 58701

Horizontal Field of View: Vertical Field of View:


Camera:

100° 39.6° CANON EOS 5DS

Lens: Camera Height: 1.5m Date & Time:

Sigma 50mm f1.4 DG HSM | A (Canon) 2/8/18 10:05





highways england

A1 Birtley to Coal House Scheme

Figure 7.7.6 Sheet 9 of 20 Viewpoint 28 - Chowdene Bank Viaduct Option (7 Span) Summer Design Year

Drawing Number HE PIN HE551462 PO1 6.2 LE

OS Reference: Direction of View: SOUTH Distance to Scheme: 230m

NZ 25410 58701

Horizontal Field of View: Vertical Field of View:

Camera:

100° 39.6° CANON EOS 5DS

Sigma 50mm f1.4 DG HSM | A (Canon) Lens: Camera Height: 1.5m

2/8/18 10:05

Date & Time:

Not representative of scale and distance



OS Reference : NZ 2541
Direction of View: SOUTH
Distance to Scheme: 230m

3701

Horizontal Field of View: Vertical Field of View: Camera: 40° 39.6° CANON EOS 5DS

Lens: Camera Height: Date & Time: Sigma 50mm f1.4 DG HSM | A (Canon) 1.5m 2/8/18 10:05 View flat at comfortable arm's length. If viewing this image on a screen, enlarge to full screen height.

Figure 7.7.6 Sheet 10 of 20 Viewpoint 28 - Chowdene Bank Viaduct Option (7 Span) Summer 40° Single Frame HE551462-WSP-6.2-ZZ-PH-LE-003 If you need help accessing this or any other Highways England information, please call **0300 470 4580** and we will help you.

© Crown copyright 2019.

You may re-use this information (not including logos) free of charge in any format or medium, under the terms of the Open Government Licence. To view this licence:

visit www.nationalarchives.gov.uk /doc/open-government-licence/write to the Information Policy Team, The National Archives, Kew, London TW9 4DU, or email psi@nationalarchives.gsi.gov.uk.

This document is also available on our website at www.gov.uk /highways

If you have any enquiries about this document A1BirtleytoCoalhouse@highwaysengland.co.uk or call **0300 470 4580***.

*Calls to 03 numbers cost no more than a national rate call to an 01 or 02 number and must count towards any inclusive minutes in the same way as 01 and 02 calls.

These rules apply to calls from any type of line including mobile, BT, other fixed line or payphone. Calls may be recorded or monitored.

Registered office Bridge House, 1 Walnut Tree Close, Guildford GU1 4LZ Highways England Company Limited registered in England and Wales number 09346363