

A1 Birtley to Coal House

Scheme Number: TR010031

6.2 Environmental Statement – Figures Figure 7.5 Viewpoint Photos – B

APFP Regulation 5(2)(a)

Planning Act 2008

Infrastructure Planning (Applications: Prescribed Forms and Procedure) Regulations 2009

Volume 6

August 2019



Infrastructure Planning

Planning Act 2008

The Infrastructure Planning (Applications: Prescribed Forms and Procedures) Regulations 2009

A1 Birtley to Coal House Development Consent Order 20[xx]

Environmental Statement -Figures

Regulation Reference:	APFP Regulation 5(2)(a)
Planning Inspectorate Scheme Reference	TR010031
Application Document Reference	TR010031/APP/6.2
Author:	A1 Birtley to Coal House Project Team, Highways England

Version	Date	Status of Version
Rev 0	14 August 2019	Application Issue



Viewpoint 11 - View north from Newcastle Bank Nikon D3200 - 50mm equivalent focal length - 120° horizontal field of view 20/03/2018 - 11:01 - clear, scattered cloud & sun 1.5m above ground level - NZ 26916 57202

P01	DEC 18	FIRST ISSUE			SW	AW	AW	NJA
Rev.	Date		Description		Ву	Eng' Ch'k	Disc' Ch'k	App'd
Suitabili	ty						Status	
PINS R	eference Nurr		TR010031	1				
Client				-				
		h e	ighwa ngland	ys				
Project	Title	A1 Birtley	to Coal House	e Scheme	1			
Drawing	g Title	:	Figure 7.5 Sheet 14 of 40 Viewpoint 11)				
Scale	NTS	Drawn	Eng. Check AW	Approved AW		Authori	sed NJA	
Original	-	Date Dec 18	Date Dec 18	Date Dec 18		Date Dec 18	-	
Drawing HE PIN HE55	Number 1462	•	Originator WSP	Volume 6.2			Revision PO	
ZZ Section	Ty	e ID	PH Direction Type		002 Number	F	W Stage	Code



Viewpoint 12 - View north from Long Bank Nikon D3200 - 50mm equivalent focal length - 100° horizontal field of view Day - 20/03/2018 - 11:43 - clear, scattered cloud & sun 1.5m above ground level - NZ 27086 57282

P01	DEC 18	FIRST ISSUE			SW	AW	AW	NJA
Rev.	Date		Description		By	Eng' Ch'k	Disc' Ch'k	App'd
Suitabili	ity						Status	
PINS R	eference Nurr		TR010031					
			1 KU 1003					
Client		_						
		h e	ighwa n ngland	ys				
Project	Title	A1 Birtley	to Coal House	e Scheme	1			
Drawing	g Title		Figure 7.5					
		:	Sheet 15 of 40)				
			Viewpoint 12					
Scale		Drawn	Eng. Check	Approved		Autho	rised	
	NTS	SW	AW	AW			NJA	
Original	A3	Date Dec 18	Date Dec 18	Date Dec 18		Date Dec 1	8	
	g Number						Revision	
HE PIN HE55			Originator WSP	6.2			PO)1
ZZ			PH		002	ſ	PW Stage	Code



Viewpoint 12 - View north from Long Bank Nikon D3200 - 50mm equivalent focal length - 100° horizontal field of view Night - 20/03/2018 - 21:43 - clear sky 1.5m above ground level - NZ 27086 57282

P01	DEC 18	FIRST ISSUE			SW	AW	AW	NJA		
Rev.	Date		Description		Ву	Eng' Ch'k	Disc' Ch'k	App'd		
Suitabili	ity						Status			
PINS R	eference Nurr		TR010031	I						
Chent										
Project	Title	A1 Birtley	to Coal House	e Scheme	1					
Drawing	g Title		Figure 7.5 Sheet 16 of 40 Viewpoint 12)						
Scale	NTS	Drawn SW	Eng. Check AW	Approved AW		Author	ised NJA			
Original	A3	Date Dec 18	Date Dec 18	Date Dec 18		Date Dec 18	3			
Drawing HE PIN HE55			Originator WSP	Volume 6.2		ľ	Revision PO	1		
ZZ Section	l Tv	pe ID	PH Direction Type	LL ÷	002	ſ	PW Stage	Code		



Viewpoint 13 - View north east from North Dene Nikon D3200 - 50mm equivalent focal length - 150° horizontal field of view 20/03/2018 - 12:16 - clear, scattered cloud & sun 1.5m above ground level - NZ 27246 57202

P01	DEC 18	FIRST ISSUE			SW	AW	AW	NJA
Rev.	Date		Description		Ву	Eng' Ch'k	Disc' Ch'k	App'd
Suitabili	ity						Status	
DIN (7.1								
PINS R	eference Nurr		TR010031	ļ 				
		h er	ighwa ngland	ys				
Project	Title	A1 Birtley	to Coal House	e Scheme	•			
Drawing	g Title	:	Figure 7.5 Sheet 17 of 40 Viewpoint 13)				
Scale	NTS	Drawn SW	Eng. Check AW	Approved AW		Author	ised NJA	
Original		Date Dec 18	Date Dec 18	Date Dec 18		Date Dec 1	-	
Drawing	A3 g Number	Dec 16					8 Revision	
HE PIN	Ī		Originator WSP	Volume 6.2			PO	1
ZZ			PH		002	ſ	PW Stage	Code



Viewpoint 14 - View north west from Pedestrian footbridge Nikon D3200 - 50mm equivalent focal length - 75° horizontal field of view 20/03/2018 - 16:02 - clear, scattered cloud & sun 1.5m above ground level - NZ 27537 57093

							1	
P01	DEC 18	FIRST ISSUE			SW	AW	AW	NJA
Rev.	Date		Description		Ву	Eng' Ch'k	Disc' Ch'k	App'd
Suitabili	ity						Status	
PINS R	eference Nurr		TR010031					
Client				·				
		h ei	ighwa n ngland	ys				
Project	Title	A1 Birtley	to Coal House	e Scheme)			
Drawing	g Title	:	Figure 7.5 Sheet 18 of 40 Viewpoint 14)				
Scale	NTS	Drawn SW	Eng. Check AW	Approved AW		Author	ised NJA	
Original	A3	Date Dec 18	Date Dec 18	Date Dec 18		Date Dec 1	8	
HE PIN				Volume		ľ	Revision PO)1
HE55	51462		WSP	6.2		ŀ	F U PW Stage	
ZZ	1.7		PH	LE 0	002			




Viewpoint 14 - View south east from Pedestrian footbridge Nikon D3200 - 50mm equivalent focal length - 75° horizontal field of view 20/03/2018 - 16:02 - clear, scattered cloud & sun 1.5m above ground level - NZ 27537 57093

P01	DEC 18	FIRST ISSUE			sw	AW	AW	NJA
Rev.	Date		Description		By	Eng' Ch'k	Disc' Ch'k	App'd
Suitabil	ity						Status	
PINS R	eference Nurr		TR010031					
			112010031	I				
Client		— –						
		🚽 🖻 h	ighwa ngland	VS				
			ngland	-				
		e	iyial iu					
Project	Title	A4 D:	te Ceel II	Cak				
		AT BIRTIEY	to Coal House	e Scheme				
Drawing	g Title		Figure 7.5					
		:	Sheet 19 of 40)				
			Viewpoint 14					
Scale		Drawn	Eng. Check	Approved		Author	ised	
	NTS	SW	AW	AW			NJA	
Original	A3	Date Dec 18	Date Dec 18	Date Dec 18		Date Dec 18	3	
	g Number	•	lesson -				Revision	
HE PIN			Originator WSP	6.2			PC)1
ZZ			PH	LE 0	002	ſ	PW Stage	Code



Viewpoint 15 - View north east from Crathie Nikon D3200 - 50mm equivalent focal length - 150° horizontal field of view 20/03/2018 - 16:39 - clear, scattered cloud & sun 1.5m above ground level - NZ 27517 57054

P01	DEC 18	FIRST ISSUE			SW	AW	AW	NJA
Rev.	Date		Description		Ву	Eng' Ch'k	Disc' Ch'k	App'd
Suitabili	ity					UIK	Status	
PINS R	eference Nurr							
			TR010031					
Client		× -						
		🚽 🖻 h	ighwa ngland	VS				
			ngland	-				
			gala					
Project	Title	A1 Dirtlay	ta Caal Have	Cabama				
		AT birtiey	to Coal House	Scheme				
Drawing	g Title		Figure 7.5					
		:	Sheet 20 of 40)				
			Viewpoint 15					
Scale		Drawn	Eng. Check	Approved		Autho		
Original	NTS	SW	AW	AW		Date	NJA	
	A3	Dec 18	Dec 18	Dec 18		Dec 1		
Drawing HE PIN	g Number		Originator	Volume			Revision	
HE55	51462		WSP	6.2		ļ	PO	
ZZ			PH		002		PW Stage	Lode
Section	Tv	pe ID	Direction Type	Role I	lumber			




Viewpoint 16 - View north west from A1231 overbridge Nikon D3200 - 50mm equivalent focal length - 120° horizontal field of view 20/03/2018 - 16:11 - clear, scattered cloud & sun 1.5m above ground level - NZ 28077 56777

P01	DEC 18	FIRST ISSUE			SW	AW	AW	NJA
Rev.	Date		Description		Ву	Eng' Ch'k	Disc' Ch'k	App'd
Suitabili	ity						Status	
PINS R	eference Nun		TR010031					
		h e	i ghwa ngland	ys				
Project	Title	A1 Birtley	to Coal House	Scheme				
Drawing	g Title		Figure 7.5 Sheet 21 of 40 Viewpoint 16)				
Scale	NTS	Drawn SW	Eng. Check AW	Approved AW		Author	ised NJA	
Original		Date Dec 18	Date Dec 18	Date Dec 18		Date Dec 1		
Drawing HE PIN	g Number	20010		Volume 6.2			Revision PO	1
ZZ		pe ID	PH Direction Type	LE OC)02 umber		PW Stage	Code



Viewpoint 17 - View north from A1231 Nikon D3200 - 50mm equivalent focal length - 150° horizontal field of view Day - 22/03/2018 - 16:03 - clear, scattered cloud & sun 1.5m above ground level - NZ 28102 56381

P01	DEC 18	FIRST ISSUE			SW	AW	AW	NJA		
Rev.	Date		Description		Ву	Eng' Ch'k	Disc' Ch'k	App'd		
Suitabil	ity						Status			
PINS R	eference Nun		TR010031							
Project	Title	A1 Birtley	to Coal House	e Scheme	!					
Drawing	g Title	:	Figure 7.5 Sheet 22 of 40 Viewpoint 17)						
Scale	NTS	Drawn SW	Eng. Check AW	Approved AW		Author	ised NJA			
Original	I Size A3	Date Dec 18	Date Dec 18	Date Dec 18		Date Dec 18	3			
HE PIN	^{g Number} 51462		Originator WSP	Volume 6.2			Revision PO	1		
ZZ Section	ITv	pe ID	PH Direction		002 Number		PW Stage	Code		



Viewpoint 17 - View north from A1231 Nikon D3200 - 50mm equivalent focal length - 150° horizontal field of view Night - 22/03/2018 - 21:20 - clear sky 1.5m above ground level - NZ 28102 56381

P01	DEC 18	FIRST ISSUE			SW	AW	AW	NJA		
Rev.	Date		Description		By	Eng' Ch'k	Disc' Ch'k	App'd		
Suitabili	ity						Status			
PINS R	eference Nurr		TR010031							
Client	highways england									
Project	Title	A1 Birtley	to Coal House	e Scheme						
Drawing	g Title	:	Figure 7.5 Sheet 23 of 40 Viewpoint 17)						
Scale	NTS	Drawn SW	Eng. Check AW	Approved AW		Author	ised NJA			
Original	A3	Date Dec 18	Date Dec 18	Date Dec 18		Date Dec 1	в			
Drawing HE PIN HE55			Originator WSP	Volume 6.2			Revision PO			
ZZ	1.7.4		PH Firm		002	ľ	PW Stage	Lode		




Viewpoint 18 - View south west from Angel of the North fishing lake/PRoW Birtley 7 Nikon D3200 - 50mm equivalent focal length - 120° horizontal field of view 21/03/2018 - 17:24 - clear, scattered cloud & sun 1.5m above ground level - NZ 28190 57057

P01	DEC 18	FIRST ISSUE			SW	AW	AW	NJA	
Rev.	Date		Description		Ву	Eng' Ch'k	Disc' Ch'k	App'd	
Suitabili	ity						Status		
PINS R	eference Nurr		TR010031	l					
Project Title A1 Birtley to Coal House Scheme									
Drawing Title Figure 7.5 Sheet 24 of 40 Viewpoint 18									
Scale	NTS	Drawn SW	Eng. Check AW	Approved Av		Author	Authorised NJA		
Original	Size A3	Date Dec 18	Date Dec 18	Date Dec 18		Date Dec 18			
Drawing HE PIN HE55			Originator WSP	Volume 6.2			Revision PO	01	
ZZ			PH	LE 0	002	ſ	PW Stage	Code	



Viewpoint 19 - View south from PRoW Birtley 16 Nikon D3200 - 50mm equivalent focal length - 100° horizontal field of view 21/03/2018 - 09:59 - clear, scattered cloud & sun 1.5m above ground level - NZ 27618 57175




P01	DEC 18	FIRST ISSUE			SW	AW	AW	NJA		
Rev.	Date		Description		By	Eng' Ch'k	Disc' Ch'k	App'd		
Suitabil	ity						Status			
PINS R	eference Nurr		TR010031	l						
highways england										
Project	Project Title A1 Birtley to Coal House Scheme									
Drawing Title Figure 7.5 Sheet 25 of 40 Viewpoint 19										
Scale		Drawn SW	Eng. Check	Approved		Author				
Original	NTS	Date	AW	AW Date		NJA Date				
	A3	Dec 18	Dec 18			Dec 18				
Drawing HE PIN HE55	Number		Originator WSP	Volume 6.2			Revision PO	1		
ZZ		De ID	PH	LE OC)02 ^{umber}		PW Stage	Code		



Viewpoint 20 - View south west from Great North Forest Heritage Trail/Dunkirk Farm Cottage Nikon D3200 - 50mm equivalent focal length - 120° horizontal field of view 22/03/2018 - 09:49 - clear, scattered cloud & sun 1.5m above ground level - NZ 27677 57501

P01	DEC 18	FIRST ISSUE			SW	AW	AW	NJA		
Rev.	Date		Description		Ву	Eng' Ch'k	Disc' Ch'k	App'd		
Suitabil	ity						Status			
PINS R	PINS Reference Number TR010031									
Project Tile A1 Birtley to Coal House Scheme										
Drawing Title Figure 7.5 Sheet 26 of 40 Viewpoint 20										
Scale	NTS	Drawn Eng. Check Approved Authori SW AW AW		rised NJA						
Original	A3	Date Dec 18	Date Dec 18	Date Dec 18		Date Dec 18				
Drawing HE PIN	9 Number 51462		Originator WSP	Volume 6.2			Revision PO	1		
ZZ Section	lTv	ne LID	PH Direction Type		002	[PW Stage	Code		



Viewpoint 21 - View south west from PRoW Lamesley 46/63 Nikon D3200 - 50mm equivalent focal length - 150° horizontal field of view 22/03/2018 - 09:55 - clear, scattered cloud & sun 1.5m above ground level - NZ 27494 57732

P01	DEC 18	FIRST ISSUE			SW	AW	AW	NJA		
Rev.	Date		Description		By	Eng' Ch'k	Disc' Ch'k	App'd		
Suitabili	ity						Status			
PINS R	PINS Reference Number									
highways england										
Project Title A1 Birtley to Coal House Scheme										
Drawing Title Figure 7.5 Sheet 27 of 40 Viewpoint 21										
Scale	NTS	Drawn SW	Eng. Check AW	Approved AW		Authorised NJA				
Original	Size A3	Date Dec 18	Date Dec 18	Date Dec 18		Date Dec 18				
Drawing HE PIN HE55			Originator WSP	Volume 6.2			Revision PC	01		
ZZ	.		PH Direction	LE 0	002	Ī	PW Stage	Code		

If you need help accessing this or any other Highways England information, please call **0300 470 4580** and we will help you.

© Crown copyright 2019. You may re-use this information (not including logos) free of charge in any format or medium, under the terms of the Open Government Licence. To view this licence: visit www.nationalarchives.gov.uk /doc/open-government-licence/ write to the Information Policy Team, The National Archives, Kew, London TW9 4DU, or email psi@nationalarchives.gsi.gov.uk.

This document is also available on our website at www.gov.uk /highways

If you have any enquiries about this document A1BirtleytoCoalhouse@highwaysengland.co.uk or call **0300 470 4580***.

*Calls to 03 numbers cost no more than a national rate call to an 01 or 02 number and must count towards any inclusive minutes in the same way as 01 and 02 calls. These rules apply to calls from any type of line including mobile, BT, other fixed line or payphone. Calls may be recorded or monitored.

Registered office Bridge House, 1 Walnut Tree Close, Guildford GU1 4LZ Highways England Company Limited registered in England and Wales number 09346363