


## A1 Birtley to Coal House

**Scheme Number: TR010031** 

**6.2 Environmental Statement – Figures Figure 7.5 Viewpoint Photos – A** 

APFP Regulation 5(2)(a)

Planning Act 2008



Volume 6



#### Infrastructure Planning

Planning Act 2008

# The Infrastructure Planning (Applications: Prescribed Forms and Procedures) Regulations 2009

#### **A1** Birtley to Coal House

Development Consent Order 20[xx]

# **Environmental Statement - Figures**

Regulation Reference:	APFP Regulation 5(2)(a)
Planning Inspectorate Scheme	TR010031
Reference	
Application Document Reference	TR010031/APP/6.2
Author:	A1 Birtley to Coal House Project Team,
	Highways England

Version	Date	Status of Version
Rev 0	14 August 2019	Application Issue



### Viewpoint 1 - View east from Robin's Wood/PRoW Lamesley 2


Nikon D3200 - 50mm equivalent focal length - 120° horizontal field of view 20/03/2018 - 17:47 - clear, scattered cloud & sun 1.5m above ground level - NZ 24145 58583





### Viewpoint 2 - View north from Banesley Lane/Coach Road

Nikon D3200 - 50mm equivalent focal length - 50° horizontal field of view 22/03/2018 - 12:42 - clear, scattered cloud & sun 1.5m above ground level - NZ 24515 58522






Haggs Lane

### Viewpoint 3 - View north east from Haggs Lane/Garden Centre

Nikon D3200 - 50mm equivalent focal length - 75° horizontal field of view 22/03/2018 - 12:23 - clear, scattered cloud & sun 1.5m above ground level - NZ NZ 24069 57738





Viewpoint 4 - View north east from Lamesley Road/PRoW Lamesley
1Nikon D3200 - 50mm equivalent focal length - 120° horizontal field of view
22/03/2018 - 12:08 - clear, scattered cloud & sun
1.5m above ground level - NZ 25096 58252

PO1 DEC 18 FIRST ISSUE

Rev. Date Description

Project Title

A1 Birtley to Coal House Scheme

Project Title

A2 Birtley to Coal House Scheme

Project Title

A3 Birtley to Coal House Scheme

Project Title

A6 Birtley to Coal House Scheme

Project Title

A7 Birtley to Coal House Scheme

Project Title

A6 Birtley to Coal House Scheme

Project Title

A7 Birtley to Coal House Scheme

Project Title

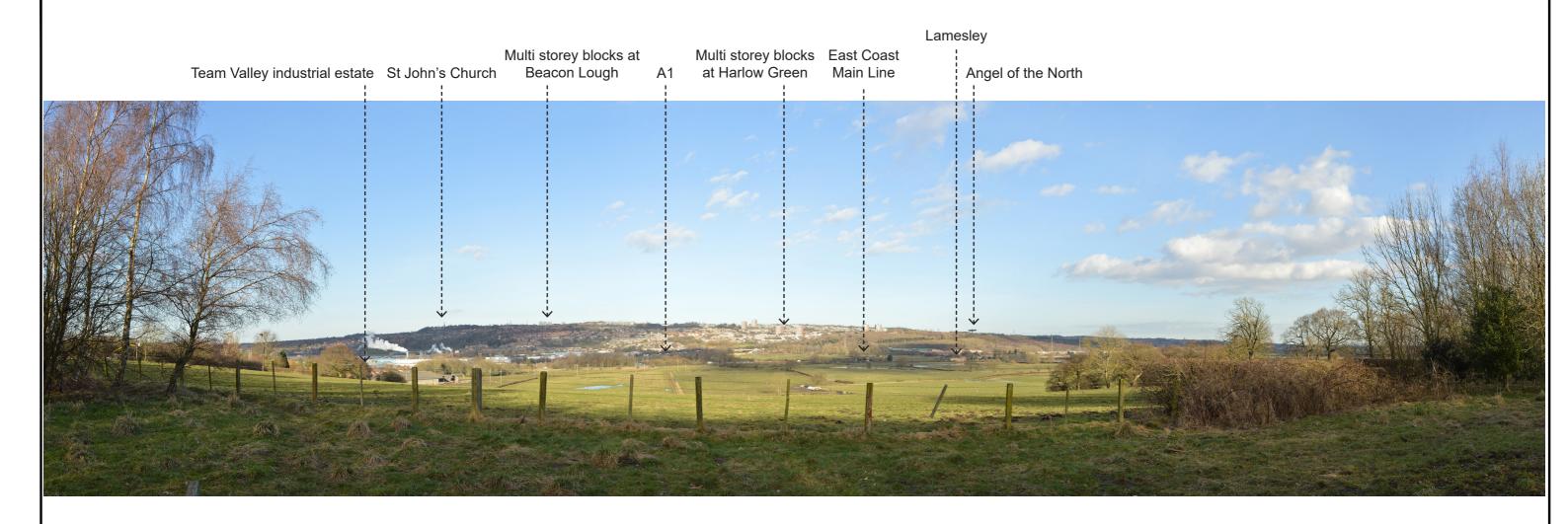
A8 Birtley to Coal House Scheme

Project Title

A9 Birtley to Coal House Scheme

Project Titley to Coal House Scheme

P



Viewpoint 5 - View east from Banesley Lane Woodland
Nikon D3200 - 50mm equivalent focal length - 150° horizontal field of view 20/03/2018 - 17:36 - clear, scattered cloud & sun 1.5m above ground level - NZ 24290 58167

P01	DEC 18	FIRST ISSUE		SV	w aw	AW
Rev.	Date	T INOT IOOUL	Description	В)	-	Disc' Ch'k
Suitabili	ty				UIK	Status
INS R	eference Num	iber	TR01003	1		
			<b>nighwa</b> england	lys		
Project '	Title	A1 Birtle	y to Coal Hous	se Scheme		
Drawing	Title		Figure 7.5			
			Sheet 5 of 4	-		
			Viewpoint 5			
Scale	1.70	Drawn SW	Eng. Check AW	Approved AW	Autho	orised N.IA
Original	NTS Size A3	Date APRIL 19	Date APRIL 19	Date APRIL 19	Date	APRIL 19
	Number	AI KIL 19				Revision
HE PIN	1462		VSP Originator	6.2		PO
ZZ			PH	LE 0002	2	PW Stage Stag
Section	Typ	oe ID	Direction Type	Role Numb	er	Olag



Viewpoint 6 - View north east from Lamesley Road
Nikon D3200 - 50mm equivalent focal length - 150° horizontal field of view
Day - 22/03/2018 - 11:58 - clear, scattered cloud & sun
1.5m above ground level - NZ 25165 58076

P01	DEC 18	FIRST ISSUE				SW	AW	ΑW
Rev.	Date		Desc	ription		Ву	Eng' Ch'k	Disc Ch'i
Suitabi	lity							Statu
PINS R	teference Nun	nber						_
			TR	01003	31			
Client								
Client			hig	hwa	ays			
Client	Title		hig					
	Title		hig eng			eme		
			irtley to (		se Sch	eme		
Project			irtley to (	Coal Hou	ise Sch	eme		
Project			irtley to ( F Sh	Coal Houigure 7.5	se Scho	eme		
Project			irtley to ( F Sh	Coal Hou	se Scho	eme		
Project		A1 Bi	irtley to ( F Sh	Coal Houigure 7.5 eet 6 of 4 ewpoint	se Scho	i	Author	
Project Drawin	g Title	A1 Bi	F She Vi	igure 7.5 eet 6 of 4 ewpoint	ise Scho			
Project	g Title	A1 Bi	F Sho Vi	igure 7.5 eet 6 of 4 ewpoint	Se School 10 Approved Date	i	Date	NJ/
Project  Drawin  Scale  Origina	g Title  NTS I Size A3 g Number	A1 Bi	F She Vi	igure 7.5 eet 6 of 4 ewpoint	5 40 6 Approved	d AW	Date	NJ/ APRIL Revisio
Project  Drawin  Scale  Origina  DrawinHE PIN	g Title  NTS I Size A3 g Number	A1 Bi	F Sho Vi	igure 7.5 eet 6 of 4 ewpoint  Check AW  APRIL 19	Se School 10 Approved Date	d AW	Date	APRIL Revisio
Project  Drawin  Scale  Origina  DrawinHE PIN	g Title  NTS  I Size  A3  g Number	A1 Bi	F Shi Vi	igure 7.5 eet 6 of 4 ewpoint  Check AW  APRIL 19	5 40 6 Approved	d AW	Date	NJA APRIL Revisio P PW Sta



Viewpoint 6 - View north east from Lamesley Road
Nikon D3200 - 50mm equivalent focal length - 150° horizontal field of view
Night - 20/03/2018 - 22:16 - clear sky
1.5m above ground level - NZ 25165 58076

P01	DE0.40	FIRST ISSUE			sw	AV
		FIRST ISSUE	Description		_	Er
Rev. Suitab	Date		Description		Ву	Ch1
PINS I	Reference Num	nber	TR01003	1		
Client		i	h i a lha a a	We		
				14.3		
			<b>highwa</b> england	lys		
Projec	t Title		england ey to Coal Hous		ne	
			ey to Coal Hous		ne	
			ey to Coal Hous Figure 7.5 Sheet 7 of 4	se Schen	ne	
Projec			ey to Coal Hous	se Schen	ne	
	ng Title	A1 Birtle	Figure 7.5 Sheet 7 of 4 Viewpoint 6	se Schen		Auf
Drawin	ng Title  NTS al Size	A1 Birtle	Figure 7.5 Sheet 7 of 4 Viewpoint 6	Approved AV	V	Aut
Drawin Scale Origina Drawin	NTS  NTS  SI Size  A3  Ng Number	A1 Birtle	Figure 7.5 Sheet 7 of 4 Viewpoint 6	Approved AV Date APRIL	V	
Drawir Scale Origina Drawir HE PII	NTS  NTS  SI Size  A3  Ng Number	A1 Birtle	Figure 7.5 Sheet 7 of 4 Viewpoint 6	Approved AV	V	






Viewpoint 7 - View north from Smithy Lane railway bridge
Nikon D3200 - 50mm equivalent focal length - 150° horizontal field of view
22/03/2018 - 11:48 - clear, scattered cloud & sun
1.5m above ground level - NZ 25610 58138

								L
l								
-								
<u> </u>								
P01	DEC 18	FIRST ISSUE			SW	AW	AW	N,
Rev.	Date		Description		Ву	Eng' Ch'k	Disc' Ch'k	Ap
Suitabi	lity						Status	
PINS R	Reference Nun	nber						
			TR010031	l				
Client								
		<u> </u>	highwa	VC				
			<b>nighwa</b> england	ys				
		*	engiano					
Project	Title	A1 Birtle	y to Coal House	e Scheme				
		A1 Birtle	y to Coal House	Scheme	!			
Project		A1 Birtle	y to Coal House	e Scheme	!			
		A1 Birtle	Figure 7.5 Sheet 8 of 40		!			
		A1 Birtle	Figure 7.5		!			
		A1 Birtle	Figure 7.5 Sheet 8 of 40					
		Drawn	Figure 7.5 Sheet 8 of 40 Viewpoint 7	Approved		Authori		
Drawin	g Title	Drawn SW	Figure 7.5 Sheet 8 of 40 Viewpoint 7	Approved AW			ised NJA	
Drawin	g Title	Drawn	Figure 7.5 Sheet 8 of 40 Viewpoint 7	Approved		Date		9
Drawin Scale Origina Drawin	g Title  NTS  NTS  Il Size  A3  g Number	Drawn SW Date	Figure 7.5 Sheet 8 of 40 Viewpoint 7	Approved  AW  Date  APRIL 18		Date	NJA APRIL 1 Revision	
Drawin Scale Origina Drawin HE PIN	g Title  NTS  NTS  Il Size  A3  g Number	Drawn SW Date	Figure 7.5 Sheet 8 of 40 Viewpoint 7	Approved AW Date		Date	NJA APRIL 1 Revision	)1
Drawin Scale Origina Drawin HE PIN	g Title  NTS  I Size  A3  g Number	Drawn SW Date	Figure 7.5 Sheet 8 of 40 Viewpoint 7  Eng. Check AW Date APRIL 19	Approved AW Date APRIL 19 Volume 6.2		Date	NJA APRIL 1 Revision	)1 Cod



Viewpoint 8 - View east from Longacre Wood
Nikon D3200 - 50mm equivalent focal length - 150° horizontal field of view
22/03/2018 - 11:43 - clear, scattered cloud & sun 1.5m above ground level - NZ 25804 58160

								Г
								T
H								t
H								$\vdash$
P01	DEC 18	FIRST ISSUE			SW	AW	AW	N.
Rev.	Date	1 1101 10002	Description		By	Eng'	Disc'	Ap
Suitabil	ity		-			Ch'k	Ch/k Status	
PINS R	eference Nun	nber	TD04000					_
			TR01003	1				
Client		<b>j</b> h	<b>nighwa</b> england	ys				
Project	Title	A1 Birtley	to Coal Hous	e Scheme	•			
Drawing	g Title		Figure 7.5 Sheet 9 of 40 Viewpoint 8	)				
Scale	NTS	Drawn SW	Eng. Check AW	Approved AW		Author	ised NJA	
Original	I Size A3	Date APRIL 19	Date APRIL 19	Date APRIL 1:	9	Date	APRIL 1	9
HE PIN	Number 51462	1	l Originator WSP	Volume 6.2			Revision PC	
ZZ Section	Ту	pe  ID	PH   Direction Type		002 Number	Ī	Pw Stage Stag	



Viewpoint 9 - View north west from Smithy Lane road bridge
Nikon D3200 - 50mm equivalent focal length - 150° horizontal field of view
22/03/2018 - 11:37 - clear, scattered cloud & sun 1.5m above ground level - NZ 25764 58276

P01	DEC 18	FIRST ISSUE			SW	AW	A
Rev.	Date		Description		Ву	Eng' Ch'k	(
Suitabi	ity						S
PINS R	eference Nun	ber	TR010	031			
			<b>highw</b> englan	d			
Project	Title		englan		eme		
Project				ouse Sch 7.5 of 40	eme		
			ey to Coal H Figure i	ouse Sch 7.5 of 40		Autho	
Drawin	g Title	A1 Birtle	Figure Sheet 10 Viewpoil	7.5 of 40 nt 9	ıd	Autho Date	
Drawin Scale Origina Drawin HE PIN	g Title  NTS  I Size  A3 g Number	A1 Birtle	ey to Coal H Figure Sheet 10 Viewpoil	Ouse Sch 7.5 of 40 nt 9  Approve  Approve  I Volume 6.2	id AW	Date	APP Revi



Viewpoint 9 - View south east from Smithy Lane road bridge
Nikon D3200 - 50mm equivalent focal length - 150° horizontal field of view
22/03/2018 - 11:37 - clear, scattered cloud & sun 1.5m above ground level - NZ 25764 58276

P01		FIRST ISSUE			SW	AW Eng'
Rev. Suitabi	Date		Description		Ву	Ch'k
PINS F	Reference Nur	nber	TR01003	1		
Project	t Title		highwa england		ıe	
Project Drawin			ey to Coal Hous Figure 7.5 Sheet 11 of 4	se Schem	le	
-			ey to Coal Hous Figure 7.5	se Schem		Authori
Drawin	ng Title	A1 Birtle	Figure 7.5 Sheet 11 of 4 Viewpoint 9	se Schem		Author



Viewpoint 10 - View north from Great North Forest Heritage Trail/Lamesley Road
Nikon D3200 - 50mm equivalent focal length - 120° horizontal field of view (Day)
Day - 20/03/2018 - 10:18 - clear, scattered cloud & sun
1.5m above ground level - NZ 26642 57070

PO1 DEC 18 FIRST ISSUE

Rev. Date

Description

Project Title

A1 Birtley to Coal House Scheme

TR010031

Client

Figure 7.5
Sheet 12 of 40
Viewpoint 10

Scale

NTS

SW

AW

AW

Approved

AUthorised

NIA

Original Size

Dec 18

Dec 18

Date

Dec 18

Date

Dec 18

Date

Dec 18

Date

Dec 18

Revision

PO1

PW Stage C

PO1

PW Stage C

PO2

PW Stage C

PV Stage C

P



Viewpoint 10 - View north from Great North Forest Heritage Trail/Lamesley Road
Nikon D3200 - 50mm equivalent focal length - 100° horizontal field of view (Night)
Night - 20/03/2018 - 22:00 - clear sky
1.5m above ground level - NZ 26642 57070

POI DEC 18 FIRST ISSUE

Rev. Date

Description

TR010031

Client

Indicated the project Title and the project

If you need help accessing this or any other Highways England information, please call **0300 470 4580** and we will help you.

© Crown copyright 2019.

You may re-use this information (not including logos) free of charge in any format or medium, under the terms of the Open Government Licence. To view this licence:

visit www.nationalarchives.gov.uk /doc/open-government-licence/write to the Information Policy Team, The National Archives, Kew, London TW9 4DU, or email psi@nationalarchives.gsi.gov.uk.

This document is also available on our website at www.gov.uk /highways

If you have any enquiries about this document A1BirtleytoCoalhouse@highwaysengland.co.uk or call **0300 470 4580**\*.

\*Calls to 03 numbers cost no more than a national rate call to an 01 or 02 number and must count towards any inclusive minutes in the same way as 01 and 02 calls.

These rules apply to calls from any type of line including mobile, BT, other fixed line or payphone. Calls may be recorded or monitored.

Registered office Bridge House, 1 Walnut Tree Close, Guildford GU1 4LZ Highways England Company Limited registered in England and Wales number 09346363