

M25 junction 10/A3 Wisley interchange TR010030 4.3 Book of Reference

Regulation 5(2)(d)
Planning Act 2008

Infrastructure Planning (Applications: Prescribed Forms and Procedure) Regulations 2009





Infrastructure Planning

Planning Act 2008

The Infrastructure Planning (Applications: Prescribed Forms and Procedure) Regulations 2009

M25 junction 10/A3 Wisley interchange

Development Consent Order 202[x]

4.3 Book of Reference

Regulation Number:	Regulation 5(2)(d)	
Planning Inspectorate Scheme Reference	TR010030	
Application Document Reference	TR010030/APP/4.3	
Author:	M25 junction 10/A3 Wisley interchange Project Team, Highways England	

Version	Date	Status of Version
Rev 4	12 March 2021	Response to Secretary of State's letter of 15 February 2021
Rev 3	3 July 2020	Submitted for Deadline 11
Rev 2	8 May 2020	Submitted for Deadline 8
Rev 1	13 March 2020	Deadline 5a
Rev 0	June 2019	Submission



Table of contents

1.	In	troduction	4	
1.1	Рι	rpose of this document	4	
2.	В	ook of Reference Description	5	
2.1	Pa	art 1 Description	5	
2.2	Pa	art 2 Description	6	
2.3	Part 3 Description			
2.4	Pa	art 4 Description	7	
2.5	Pa	art 5 Description	7	
3.	В	ook of Reference Notes	8	
PART 1	:	Names and addresses for service of each person within Categories 1 and 2 as defined in Section 57 of the 2008 Act	11	
PART 2	A:	Category 3: Section 10 Compulsory Purchase Act 1965 (or Section 152(3) Planning Act 2008)	4 9 0 <u>429</u>	
PART 2	B:	Category 3: Part 1 Land Compensation Act 1973 (or Section 152(3) Planning Act 2008)	680 <u>567</u>	
PART 3	:	Names and addresses of those persons whose entitlement to enjoy private easements or rights may be extinguished, suspended or interfered with	683 569	
PART 4	:	Common Land Interests	872 707	
PART 5	:	Special Parliamentary Procedure, Special Category or Replacement Land	875 709	



1. Introduction

1.1 Purpose of this document

- 1.1.1 This Book of Reference relates to an application made by Highways England (the "Applicant") to the Planning Inspectorate under the Planning Act 2008 (the "2008 Act") for a Development Consent Order ("DCO"). If made, the DCO would grant consent for the Applicant to undertake the M25 junction 10/A3 Wisley interchange (the "Scheme").
- 1.1.2 This Book of Reference lists the plots of land over which the Applicant is seeking powers of compulsory acquisition (articles 22 and 25) and powers of temporary possession (articles 32 and 33) in the DCO for the purposes of the Scheme. For each plot it identifies whether the Applicant is seeking the power to acquire that plot outright, the power to create and/or acquire permanent rights, or the power to create and/or acquire temporary rights of possession and use. It also lists the persons who may be entitled to make a relevant claim for compensation as explained in paragraph 2.2 below.
- 1.1.3 This Book of Reference has been prepared and submitted in compliance with Regulation 5(2)(d) of the Infrastructure Planning (Applications: Prescribed Forms and Procedure) Regulations 2009 (the "2009 Regulations"), as amended, and in accordance with the Department for Communities and Local Government guidance 'Planning Act 2008: Guidance related to procedures for compulsory acquisition' (September 2013).
- 1.1.4 As this Book of Reference is part of the application documents it should be read in conjunction with the following plans:
 - Land Plans (TR010030/APP/2.2 (43))
 - the Crown Land Plans (TR010030/APP/2.6 (43), and
 - Special Category Land Plans (TR010030/APP/2.5 (<u>32</u>)).
- 1.1.5 It should also be read in conjunction with the Statement of Reasons [REP11-004] [APP-022], and the Statement of Reasons Appendix C: Common land and open space report [REP12-004REP8-015], as well as the reconstruction of the reconstruction of the reconstruction of the reconstruction of the reasons [REP1-004] (TR010030/APP/3.1 (7)).
- 1.1.6 This Book of Reference is divided into five parts as prescribed by Regulation 7(1) of the 2009 Regulations. Each of the five parts are summarised in the next chapter, together with a brief commentary on how the requirements of the 2009 Regulations have been interpreted and applied to the collation of each part of the Book of Reference.
- 1.1.7 A detailed description of the Scheme can be found in the 'Introduction to the Application' [APP-002].



- 1.1.8 The description of each plot also includes the reference to the principal land use power(s) sought in the draft DCO in respect of that plot:
 - In respect of plots shaded pink on the Land Plans, where Highways England proposes to acquire the land (on an outright and permanent basis), the plot description includes this wording: "All interests and rights in...";
 - In respect of plots shaded blue on the Land Plans, where Highways England proposes to create and acquire new rights over land (including the right to impose restrictive covenants) and take temporary possession, the plot description includes this wording: "Acquisition of rights over and temporary possession and use of..."; and
 - In respect of plots shaded green on the Land Plans, where Highways England proposes to possess and use land temporarily only, the plot description includes this wording: "Temporary possession and use of...".
- 1.1.9 The four categories of wording described above cross-refer to articles in the draft DCO as follows:
- 1.1.10 "All interests and rights in..." the compulsory acquisition of land pursuant to article 22 of the draft DCO.
- 1.1.11 "Acquisition of rights over..." the creation and compulsory acquisition of new rights over land pursuant to article 25 of the draft DCO.
- 1.1.12 "Temporary possession and use of..." the temporary possession and use of land for the purposes of constructing the authorised development pursuant to article 32, and for the purposes of maintaining the authorised development pursuant to article 33 of the draft DCO.
- 1.1.13 In respect of the plots shaded orange on the Land Plans, neither compulsory purchase nor temporary possession powers are sought. The plot description includes this wording: "No interests or rights to be acquired in...".

2. Book of Reference Description

2.1 Part 1 Description

2.1.1 Part 1 of the Book of Reference is described in Regulation 7(1)(a) of the 2009 Regulations, as follows:

Part 1 contains the names and addresses for service of each person within Categories 1 and 2 as set out in section 57 (categories for purposes of section 56(2)(d)) in respect of any land which it is proposed shall be subject to –

- I. powers of compulsory acquisition;
- II. rights to use land, including the right to attach brackets or other equipment to buildings; or



- III. rights to carry out protective works to buildings
- 2.1.2 Part 1 of this Book of Reference contains the names and addresses of each person within Categories 1 and 2, as set out in Section 57 of the 2008 Act, along with the area of each plot of land in which the development will be carried out.
- 2.1.3 A person is within Category 1 if the Applicant after making diligent inquiry, knows that they are an owner, lessee, tenant, or occupier of the land. A person is within Category 2 if they are interested in the land or have the power to sell and convey or release the land.
- 2.1.4 The Applicant has taken the cautious approach of seeking powers of compulsory acquisition (or rights of use) in respect of all plots of land required for the Scheme even where it already holds an interest or presumes it holds an interest in the land, save as referred to in paragraph 3 below. This approach has been taken to ensure that it has the right to acquire the interests it needs in the Order limits even where an unidentified owner later asserts an interest in land which the Applicant believes it owns.
- 2.1.5 Where the occupation of a plot of land is unknown the Book of Reference notes this accordingly, however where utilities information has been obtained and on the basis of diligent inquiry there may be minor occupational interests noted in respect of utilities apparatus within that plot.

2.2 Part 2 Description

- 2.2.1 Part 2 of the Book of Reference is described in Regulation 7(1)(b) of the 2009 Regulations, as follows:
 - Part 2 contains the names and addresses for service of each person within Category 3 as set out in section 57.
- 2.2.2 Part 2 of this Book of Reference contains the names and addresses (if known by the Applicant) of each person within Category 3, as defined by Section 57 of the 2008 Act. A person is within Category 3 if the Applicant believes that, if the DCO were to be made and fully implemented, they would or might be entitled to make a relevant claim as defined in section 57(6) of the 2008 Act. A relevant claim is a claim under section 10 of the Compulsory Acquisition Act 1965, a claim under part 1 of the Land Compensation Act 1973, or a claim under section 152(3) of the 2008 Act.
- 2.2.3 Category 3 also includes:
 - Certain Category 1 'Owners';
 - All Category 1 'Lessees and Tenants'; and
 - Any Category 2 interests for land within the DCO boundary.



2.3 Part 3 Description

2.3.1 Part 3 of the Book of Reference is described in Regulation 7(1)(c) of the 2009 Regulations, as follows:

Part 3 contains the names of all those entitled to enjoy easements or other private rights over land (including private rights of navigation over water) which it is proposed shall be extinguished, suspended or interfered with.

2.3.2 Part 3 of this Book of Reference contains the names of all those with easements or other private rights over land which it is proposed shall be extinguished, suspended or interfered with as part of the DCO.

2.4 Part 4 Description

2.4.1 Part 4 of the Book of Reference is described in Regulation 7(1)(d) of the 2009 Regulations, as follows:

Part 4 specifies the owner of any Crown interest in the land which is proposed to be used for the purposes of the order for which application is being made.

2.4.2 For the avoidance of doubt, any land held by the Applicant no longer constitutes Crown Land. A transfer scheme made pursuant to the Infrastructure Act 2015 states that the "Highways Agency Designated Undertaking" which is defined as the property and rights which were held for the purposes of Relevant Highway Agency Purposes (activities carried out by the Highways Agency or those which concerned functions relating to the highways) is transferred to the Applicant. This includes, for example, all highways in England previously under the jurisdiction of the Highways Agency unless they have been specifically excluded. As the Applicant is not a government department nor does it hold said interests on trust, these plots are not Crown Land (as per section 227 of the 2008 Act).

2.5 Part 5 Description

2.5.1 Part 5 of the Book of Reference is described in Regulation 7(1)(e) of the 2009 Regulations, as follows:

Part 5 specifies land -

- i. the acquisition of which is subject to special parliamentary procedure;
- ii. which is special category land; and
- iii. which is replacement land.
- 2.5.2 Part 5 of this Book of Reference specifies land that as part of the DCO is acquired subject to special parliamentary procedure, is special category land or is replacement land.



3. Book of Reference Notes

- 3.1.1 Part 1 of this Book of Reference provides the area in square metres of all land included in the DCO.
- 3.1.2 The term 'or thereabouts' is used after all plot area measurements as these measurements are given in square metres and each measurement is rounded to the nearest whole square metre.
- 3.1.3 Each plot of land shown in this Book of Reference has been given a unique reference. The first number relates to the Land Plans sheet on which the plot is located. The second number differentiates between different land parcels on that sheet which are split down based on requirements (i.e. what is being sought from the land) and ownership/interest boundaries.
- 3.1.4 Highways England has taken into account some historic anomalies in the registration of common land, in that some transfers of land which should have been made on account of compulsory purchase orders dating back to the construction of the M25 have not been made and nor have adjustments to the common land register which should have followed.
- 3.1.5 As a result, some land now occupied by the M25 as well as some land occupied by the A3 is still registered as common land (the Historic Common Land). The Historic Common Land is not subject to compulsory acquisition powers in the DCO and is identified as such in part 5 of the Book of Reference.
- 3.1.6 Additionally, some of the exchange land which was to be provided by the Minister for Transport and/or the Secretary of State for Transport (as predecessors to Highways England) (Historic Exchange Land) in exchange for the Historic Common Land has yet to be vested in the owners of the Historic Common Land and registered as common land. Highways England has proceeded on the basis that the Historic Exchange Land has been treated as if it were common land, even though the Historic Exchange Land is not shown as such on the commons register.
- 3.1.7 Highways England is engaged in negotiations with Surrey County Council to effect voluntary transfers of the Historic Common Land and Historic Exchange Land so that the intention of the original compulsory purchase orders is implemented. As this process requires third party involvement, it is outwith the immediate control of Highways England despite its best efforts to resolve this matter prior to the making of the DCO application. In any event good progress has been made on agreeing the terms of the relevant land transfers but as at the date of the submission of the DCO application, the transfers have not completed.
- These anomalies are picked up in the Book of Reference tables, the Land Plans (TR010030/APP/2.2 (4)) [REP8-003], the Crown Land Plans (TR010030/APP/2.6 (4), TR010030/APP/2.6 Rev 3, submitted at Deadline 11), Special Category Land Plans (TR010030/APP/2.5 (3)) [REP8-006], and Orange Land Plans [REP5a-006].
- 3.1.9 This version of the Book of Reference consolidates changes <u>resulting from the Secretary of State's revised replacement plan proposals.</u>

M25 junction 10/A3 Wisley interchange TR010030 4.3 Book of Reference



This page has intentionally been left blank

M25 junction 10/A3 Wisley interchange TR010030 4.3 Book of Reference



This page has intentionally been left blank



PART 1: Names and addresses for service of each person within Categories 1 and 2 as defined in Section 57 of the 2008 Act

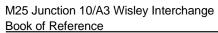
		CATEGORY 1			CATEGORY 2
(1) Number on Plan	(2) Extent, description and situation of land or right to be acquired	(3) Owners or reputed owners	(4) Lessees, tenants, reputed lessees or reputed tenants	(5) Occupiers	(6) Other persons with interests
1/1	All interests and rights in 7,449 square metres, or thereabouts, of public adopted highway situated to the south west of Stratford Bridge (Ripley By-Pass (A3)) and to the south east of Nutberry Fruit Farm, in the Borough of Guildford Appears on Sheet 1	Highways England Company Limited Bridge House 1 Walnut Tree Close Guildford GU1 4LZ	NONE	British Telecommunications plc 81 Newgate Street London EC1A 7AJ (in respect of underground telecommunications cables) South Eastern Power Networks plc Newington House 237 Southwark Bridge Road London SE1 6NP (in respect of underground electricity distribution cables) Mark Jeremy Orton KPMG LLP One Snowhill Snow Hill Queensway Birmingham B4 6GH (in respect of national roads telecommunications services) (as liquidator to GeneSYS Telecommunications Limited) Nicholas James Timpson KPMG LLP One Snowhill Snow Hill Queensway Birmingham B4 6GH (in respect of national roads telecommunications Limited) Nicholas James Timpson KPMG LLP One Snowhill Snow Hill Queensway Birmingham B4 6GH (in respect of national roads telecommunications services) (as liquidator to GeneSYS Telecommunications Limited) Highways England Company Limited Bridge House 1 Walnut Tree Close Guildford GU1 4LZ (as highway authority)	Thames Water Utilities Limited Clearwater Court Vastern Road Reading RG1 8DB (see Part 2 for a description)



		CATEGORY 1 CATEGORY 2			CATEGORY 2
(1)	(2)	(3)	(4)	(5)	(6)
Number on Plan	Extent, description and situation of land or right to be acquired	Owners or reputed owners	Lessees, tenants, reputed lessees or reputed tenants	Occupiers	Other persons with interests
1/2	All interests and rights in 3,135 square metres, or thereabouts, of public adopted highway (Ripley By-Pass (A3)) situated to the south west of Stratford Bridge and to the east of Nutberry Fruit Farm, in the Borough of Guildford Appears on Sheet 1	Highways England Company Limited Bridge House 1 Walnut Tree Close Guildford GU1 4LZ (in respect of unregistered highway land)	NONE NONE	British Telecommunications plc 81 Newgate Street London EC1A 7AJ (in respect of underground telecommunications cables) South Eastern Power Networks plc Newington House 237 Southwark Bridge Road London SE1 6NP (in respect of underground electricity distribution cables) Mark Jeremy Orton KPMG LLP One Snowhill Snow Hill Queensway Birmingham B4 6GH (in respect of national roads telecommunications services) (as liquidator to GeneSYS Telecommunications Limited) Nicholas James Timpson KPMG LLP One Snowhill Snow Hill Queensway Birmingham B4 6GH (in respect of national roads telecommunications Limited) Nicholas James Timpson KPMG LLP One Snowhill Snow Hill Queensway Birmingham B4 6GH (in respect of national roads telecommunications services) (as liquidator to GeneSYS Telecommunications Limited) Highways England Company Limited Bridge House 1 Walnut Tree Close Guildford GU1 4LZ (as highway authority)	NONE



			CATEGORY 1		CATEGORY 2
(1) Number on Plan	(2) Extent, description and situation of land or right to be acquired	(3) Owners or reputed owners	(4) Lessees, tenants, reputed lessees or reputed tenants	(5) Occupiers	(6) Other persons with interests
1/3	All interests and rights in 7,239 square metres, or thereabouts, of public adopted highway (Ripley By-Pass (A3)) situated to the south west of Stratford Bridge and to the east of Nutberry Fruit Farm, in the Borough of Guildford Appears on Sheet 1	Highways England Company Limited Bridge House 1 Walnut Tree Close Guildford GU1 4LZ	NONE	Affinity Water Limited Tamblin Way Hatfield AL10 9EZ (in respect of underground water mains) South Eastern Power Networks plc Newington House 237 Southwark Bridge Road London SE1 6NP (in respect of underground electricity distribution cables) Southern Gas Networks plc St. Lawrence House Station Approach Horley RH6 9HJ (in respect of underground gas mains) Mark Jeremy Orton KPMG LLP One Snowhill Snow Hill Queensway Birmingham B4 6GH (in respect of national roads telecommunications services) (as liquidator to GeneSYS Telecommunications Limited)	Emmanuel Nicholas Coccolios 2 Norwood Road Effingham Leatherhead KT24 5NT (see Part 2 for a description) Maria Nicholas Coccolios 2 Norwood Road Effingham Leatherhead KT24 5NT (see Part 2 for a description) Southern Gas Networks plc St. Lawrence House Station Approach Horley RH6 9HJ (see Part 2 for a description) Unknown (see Part 2 for a description)





			CATEGORY 1		CATEGORY 2
(1) Number on Plan	(2) Extent, description and situation of land or right to be acquired	(3) Owners or reputed owners	(4) Lessees, tenants, reputed lessees or reputed tenants	(5) Occupiers	(6) Other persons with interests
1/3 (cont'd)				Nicholas James Timpson KPMG LLP One Snowhill Snow Hill Queensway Birmingham B4 6GH (in respect of national roads telecommunications services) (as liquidator to GeneSYS Telecommunications Limited) Highways England Company Limited Bridge House 1 Walnut Tree Close Guildford GU1 4LZ (as highway authority)	
1/4	NUMBER NOT USED	NUMBER NOT USED	NUMBER NOT USED	NUMBER NOT USED	NUMBER NOT USED



			CATEGORY 1		CATEGORY 2
(1) Number on Plan	(2) Extent, description and situation of land or right to be acquired	(3) Owners or reputed owners	(4) Lessees, tenants, reputed lessees or reputed tenants	(5) Occupiers	(6) Other persons with interests
1/5	All interests and rights in 5,161 square metres, or thereabouts, of public adopted highway (Portsmouth Road (B2215)) and overhead telecommunication lines situated to the south west of Stratford Bridge and to the east of Nutberry Fruit Farm, in the Borough of Guildford Appears on Sheet 1	Highways England Company Limited Bridge House 1 Walnut Tree Close Guildford GU1 4LZ Surrey County Council c/o Head of Legal Services County Hall Penrhyn Road Kingston upon Thames KT1 2DN (as highway authority)	NONE	Affinity Water Limited Tamblin Way Hatfield AL10 9EZ (in respect of underground water mains) South Eastern Power Networks plc Newington House 237 Southwark Bridge Road London SE1 6NP (in respect of underground electricity distribution cables) Southern Gas Networks plc St. Lawrence House Station Approach Horley RH6 9HJ (in respect of underground gas mains) British Telecommunications plc 81 Newgate Street London EC1A 7AJ (in respect of overhead telecommunication lines) Surrey County Council c/o Head of Legal Services County Hall Penrhyn Road Kingston upon Thames KT1 2DN (as highway authority)	Emmanuel Nicholas Coccolios 2 Norwood Road Effingham Leatherhead KT24 5NT (see Part 2 for a description) Maria Nicholas Coccolios 2 Norwood Road Effingham Leatherhead KT24 5NT (see Part 2 for a description) Southern Gas Networks plc St. Lawrence House Station Approach Horley RH6 9HJ (see Part 2 for a description) Unknown (see Part 2 for a description)





			CATEGORY 1			
(1) Number on Plan	(2) Extent, description and situation of land or right to be acquired	(3) Owners or reputed owners	(4) Lessees, tenants, reputed lessees or reputed tenants	(5) Occupiers	(6) Other persons with interests	
1/6	Temporary possession and use of 56,342 square metres, or thereabouts, of agricultural land, scrubland, private tracks and overhead telecommunication lines situated to the north of Nutberry Fruit Farm and to the west of Stratford Bridge, in the Borough of Guildford Appears on Sheets 1 and 19	Emmanuel Nicholas Coccolios 2 Norwood Road Effingham Leatherhead KT24 5NT Maria Nicholas Coccolios 2 Norwood Road Effingham Leatherhead KT24 5NT	NONE	David Beeks Flat 35 Timothy Place West Molesey KT8 2HR South Eastern Power Networks plc Newington House 237 Southwark Bridge Road London SE1 6NP (in respect of underground electricity distribution cables) British Telecommunications plc 81 Newgate Street London EC1A 7AJ (in respect of overhead telecommunication lines)	Unknown (see Part 2 for a description)	



		CATEGORY 1			CATEGORY 2
(1) Number on Plan	(2) Extent, description and situation of land or right to be acquired	(3) Owners or reputed owners	(4) Lessees, tenants, reputed lessees or reputed tenants	(5) Occupiers	(6) Other persons with interests
1/7	All interests and rights in 3,429 square metres, or thereabouts, of roundabout and overhead telecommunication lines situated to the west of Stratford Bridge and to the north east of Nutberry Fruit Farm, in the Borough of Guildford Appears on Sheet 1	Highways England Company Limited Bridge House 1 Walnut Tree Close Guildford GU1 4LZ Surrey County Council c/o Head of Legal Services County Hall Penrhyn Road Kingston upon Thames KT1 2DN (as highway authority)	NONE	Affinity Water Limited Tamblin Way Hatfield AL10 9EZ (in respect of underground water mains) South Eastern Power Networks plc Newington House 237 Southwark Bridge Road London SE1 6NP (in respect of underground electricity distribution cables) Southern Gas Networks plc St. Lawrence House Station Approach Horley RH6 9HJ (in respect of underground gas mains) British Telecommunications plc 81 Newgate Street London EC1A 7AJ (in respect of overhead telecommunication lines) Surrey County Council c/o Head of Legal Services County Hall Penrhyn Road Kingston upon Thames KT1 2DN (as highway authority)	Emmanuel Nicholas Coccolios 2 Norwood Road Effingham Leatherhead KT24 5NT (see Part 2 for a description) Maria Nicholas Coccolios 2 Norwood Road Effingham Leatherhead KT24 5NT (see Part 2 for a description) Unknown (see Part 2 for a description)



		CATEGORY 1			CATEGORY 2
(1) Number on Plan	(2) Extent, description and situation of land or right to be acquired	(3) Owners or reputed owners	(4) Lessees, tenants, reputed lessees or reputed tenants	(5) Occupiers	(6) Other persons with interests
1/8	All interests and rights in 462 square metres, or thereabouts, of roundabout under bridge carrying public adopted highway (Ripley By-Pass (A3)) situated to the south west of Stratford Bridge and to the north east of Nutberry Fruit Farm, in the Borough of Guildford Appears on Sheet 1	Highways England Company Limited Bridge House 1 Walnut Tree Close Guildford GU1 4LZ Surrey County Council c/o Head of Legal Services County Hall Penrhyn Road Kingston upon Thames KT1 2DN (as highway authority)	NONE	Affinity Water Limited Tamblin Way Hatfield AL10 9EZ (in respect of underground water mains) Mark Jeremy Orton KPMG LLP One Snowhill Snow Hill Queensway Birmingham B4 6GH (in respect of national roads telecommunications services) (as liquidator to GeneSYS Telecommunications Limited) Nicholas James Timpson KPMG LLP One Snowhill Snow Hill Queensway Birmingham B4 6GH (in respect of national roads telecommunications services) (as liquidator to GeneSYS Telecommunications services) (as liquidator to GeneSYS Telecommunications Limited) Highways England Company Limited Bridge House 1 Walnut Tree Close Guildford GU1 4LZ (as highway authority) Surrey County Council c/o Head of Legal Services County Hall Penrhyn Road Kingston upon Thames KT1 2DN (as highway authority)	Emmanuel Nicholas Coccolios 2 Norwood Road Effingham Leatherhead KT24 5NT (see Part 2 for a description) Maria Nicholas Coccolios 2 Norwood Road Effingham Leatherhead KT24 5NT (see Part 2 for a description) Southern Gas Networks plc St. Lawrence House Station Approach Horley RH6 9HJ (see Part 2 for a description) Unknown (see Part 2 for a description)



			CATEGORY 1		CATEGORY 2
(1) Number on Plan	(2) Extent, description and situation of land or right to be acquired	(3) Owners or reputed owners	(4) Lessees, tenants, reputed lessees or reputed tenants	(5) Occupiers	(6) Other persons with interests
1/9	All interests and rights in 6,893 square metres, or thereabouts, of public adopted highway (Ripley By-Pass (A3)) situated to the south west of Stratford Bridge and to the north east of Nutberry Fruit Farm, in the Borough of Guildford Appears on Sheet 1	Highways England Company Limited Bridge House 1 Walnut Tree Close Guildford GU1 4LZ	NONE	Southern Gas Networks plc St. Lawrence House Station Approach Horley RH6 9HJ (in respect of underground gas mains) Mark Jeremy Orton KPMG LLP One Snowhill Snow Hill Queensway Birmingham B4 6GH (in respect of national roads telecommunications services) (as liquidator to GeneSYS Telecommunications Limited) Nicholas James Timpson KPMG LLP One Snowhill Snow Hill Queensway Birmingham B4 6GH (in respect of national roads telecommunications services) (as liquidator to GeneSYS Telecommunications services) (as liquidator to GeneSYS Telecommunications Limited) Highways England Company Limited Bridge House 1 Walnut Tree Close Guildford GU1 4LZ (as highway authority)	Emmanuel Nicholas Coccolios 2 Norwood Road Effingham Leatherhead KT24 5NT (see Part 2 for a description) Maria Nicholas Coccolios 2 Norwood Road Effingham Leatherhead KT24 5NT (see Part 2 for a description) Southern Gas Networks plc St. Lawrence House Station Approach Horley RH6 9HJ (see Part 2 for a description) Unknown (see Part 2 for a description)



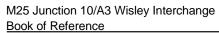
			CATEGORY 1		CATEGORY 2
(1) Number on Plan	(2) Extent, description and situation of land or right to be acquired	(3) Owners or reputed owners	(4) Lessees, tenants, reputed lessees or reputed tenants	(5) Occupiers	(6) Other persons with interests
1/10	All interests and rights in 2,399 square metres, or thereabouts, of roundabout situated to the south west of Stratford Bridge and to the north east of Nutberry Fruit Farm, in the Borough of Guildford Appears on Sheet 1	Highways England Company Limited Bridge House 1 Walnut Tree Close Guildford GU1 4LZ Surrey County Council c/o Head of Legal Services County Hall Penrhyn Road Kingston upon Thames KT1 2DN (as highway authority)	NONE	Affinity Water Limited Tamblin Way Hatfield AL10 9EZ (in respect of underground water mains) Southern Gas Networks plc St. Lawrence House Station Approach Horley RH6 9HJ (in respect of underground gas mains) Surrey County Council c/o Head of Legal Services County Hall Penrhyn Road Kingston upon Thames KT1 2DN (as highway authority)	Emmanuel Nicholas Coccolios 2 Norwood Road Effingham Leatherhead KT24 5NT (see Part 2 for a description) Maria Nicholas Coccolios 2 Norwood Road Effingham Leatherhead KT24 5NT (see Part 2 for a description) Southern Gas Networks plc St. Lawrence House Station Approach Horley RH6 9HJ (see Part 2 for a description) Unknown (see Part 2 for a description)
1/11	All interests and rights in 990 square metres, or thereabouts, of grassland and electricity substation situated to the south west of Stratford Bridge and to the north east of Nutberry Fruit Farm, in the Borough of Guildford Appears on Sheet 1	Unknown	Unknown	Unknown South Eastern Power Networks plc Newington House 237 Southwark Bridge Road London SE1 6NP (in respect of electricity substation) British Telecommunications plc 81 Newgate Street London EC1A 7AJ (in respect of underground telecommunications cables) South Eastern Power Networks plc Newington House 237 Southwark Bridge Road London SE1 6NP (in respect of underground electricity distribution cables)	Unknown (see Part 2 for a description)



			CATEGORY 1		CATEGORY 2
(1) Number on Plan	(2) Extent, description and situation of land or right to be acquired	(3) Owners or reputed owners	(4) Lessees, tenants, reputed lessees or reputed tenants	(5) Occupiers	(6) Other persons with interests
1/12	All interests and rights in 97 square metres, or thereabouts, of wooded area situated to the south west of Stratford Bridge and to the north east of Nutberry Fruit Farm, in the Borough of Guildford Appears on Sheet 1	Highways England Company Limited Bridge House 1 Walnut Tree Close Guildford GU1 4LZ	NONE	Unoccupied	Unknown (see Part 2 for a description)
1/13	All interests and rights in 388 square metres, or thereabouts, of agricultural land and wooded area situated to the south west of Stratford Bridge and to the north east of Nutberry Fruit Farm, in the Borough of Guildford Appears on Sheet 1	Margaret Anne Greta Griffiths Ockham Park Ockham Road North Ockham Woking GU23 6NQ	Peter J Howitt Fairview The Green Woking GU23 6BX Mrs Mufid Buckingham Lodge Ockham Road North Ockham Woking GU23 6NQ Mr D Mufid Buckingham Lodge Ockham Road North Ockham Woking GU23 6NQ Alan George Taylor Ripley Lodge Portsmouth Road Woking GU23 6BA	Margaret Anne Greta Griffiths Ockham Park Ockham Road North Ockham Woking GU23 6NQ British Telecommunications plc 81 Newgate Street London EC1A 7AJ (in respect of underground telecommunications cables) South Eastern Power Networks plc Newington House 237 Southwark Bridge Road London SE1 6NP (in respect of underground electricity distribution cables)	Carol Elizabeth Hughesdon 27 Abbey Mews Amesbury Salisbury SP4 7EX (see Part 2 for a description) Felicia Donovan Fenston Morris Ockham Park Ockham Road North Ockham Woking GU23 6NQ (see Part 2 for a description) South Eastern Power Networks plc Newington House 237 Southwark Bridge Road London SE1 6NP (see Part 2 for a description) The Guildford Diocesan Board of Finance 20 Alan Turing Road Surrey Research Park Guildford GU2 7YF (see Part 2 for a description) Unknown (see Part 2 for a description) Unknown (see Part 2 for a description)



		CATEGORY 1 CATEGORY 2				
(1) Number on Plan	(2) Extent, description and situation of land or right to be acquired	(3) Owners or reputed owners	(4) Lessees, tenants, reputed lessees or reputed tenants	(5) Occupiers	(6) Other persons with interests	
1/14	Temporary possession and use of 1,404 square metres, or thereabouts, of public adopted highway (Ockham Road North (B2039)) situated to the south west of Stratford Bridge and to the east of Nutberry Fruit Farm, in the Borough of Guildford Appears on Sheet 1	Unknown Margaret Anne Greta Griffiths Ockham Park Ockham Road North Ockham Woking GU23 6NQ (in respect of subsoil fronting land situated to the north east of Nutberry Fruit Farm and to the south west of Stratford Bridge, Woking) Highways England Company Limited Bridge House 1 Walnut Tree Close Guildford GU1 4LZ (in respect of subsoil fronting land situated to the north east of Nutberry Fruit Farm and to the south west of Stratford Bridge, Woking) Secretary of State for Environment, Food and Rural Affairs Department for Environment, Food & Rural Affairs Seacole Building 2 Marsham Street London SW1P 4DF (in respect of subsoil fronting land situated to the north east of Nutberry Fruit Farm and to the south west of Stratford Bridge, Woking)	NONE	Affinity Water Limited Tamblin Way Hatfield AL10 9EZ (in respect of underground water mains) British Telecommunications plc 81 Newgate Street London EC1A 7AJ (in respect of underground telecommunications cables) South Eastern Power Networks plc Newington House 237 Southwark Bridge Road London SE1 6NP (in respect of underground electricity distribution cables) Surrey County Council c/o Head of Legal Services County Hall Penrhyn Road Kingston upon Thames KT1 2DN (as highway authority)	NONE	

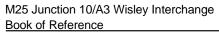




			CATEGORY 1		CATEGORY 2
(1) Number on Plan	(2) Extent, description and situation of land or right to be acquired	(3) Owners or reputed owners	(4) Lessees, tenants, reputed lessees or reputed tenants	(5) Occupiers	(6) Other persons with interests
1/14 (cont'd)		Unknown (in respect of subsoil fronting land situated to the north east of Nutberry Fruit Farm and to the south west of Stratford Bridge, Woking) Surrey County Council c/o Head of Legal Services County Hall Penrhyn Road Kingston upon Thames KT1 2DN (as highway authority)			
1/15	All interests and rights in 2,024 square metres, or thereabouts, of agricultural land situated to the south of Stratford Bridge and to the north east of Nutberry Fruit Farm, in the Borough of Guildford Appears on Sheet 1	Secretary of State for Environment, Food and Rural Affairs Department for Environment, Food & Rural Affairs Seacole Building 2 Marsham Street London SW1P 4DF	NONE	Animal & Plant Health Agency Central Veterinary Laboratory Woodham Lane Addlestone KT15 3NB Southern Gas Networks plc St. Lawrence House Station Approach Horley RH6 9HJ (in respect of underground gas mains)	Southern Gas Networks plc St. Lawrence House Station Approach Horley RH6 9HJ (see Part 2 for a description)



		CATEGORY 1 CATEGORY 2				
(1) Number on Plan	(2) Extent, description and situation of land or right to be acquired	(3) Owners or reputed owners	(4) Lessees, tenants, reputed	(5) Occupiers	(6) Other persons with interests	
1/16	All interests and rights in 2,245 square metres, or thereabouts, of roundabout situated to the south west of Stratford Bridge and to the north east of Nutberry Fruit Farm, in the Borough of Guildford Appears on Sheet 1	Unknown Highways England Company Limited Bridge House 1 Walnut Tree Close Guildford GU1 4LZ (in respect of subsoil fronting land situated to the north east of Nutberry Fruit Farm and to the south west of Stratford Bridge, Woking) Surrey County Council c/o Head of Legal Services County Hall Penrhyn Road Kingston upon Thames KT1 2DN (in respect of subsoil fronting land situated to the north east of Nutberry Fruit Farm and to the south west of Stratford Bridge, Woking) Unknown (in respect of subsoil fronting land situated to the north east of Nutberry Fruit Farm and to the south west of Stratford Bridge, Woking) Surrey County Council c/o Head of Legal Services County Hall Penrhyn Road Kingston upon Thames KT1 2DN (as highway authority)	NONE NONE	Affinity Water Limited Tamblin Way Hatfield AL10 9EZ (in respect of underground water mains) British Telecommunications plc 81 Newgate Street London EC1A 7AJ (in respect of underground telecommunications cables) South Eastern Power Networks plc Newington House 237 Southwark Bridge Road London SE1 6NP (in respect of underground electricity distribution cables) Southern Gas Networks plc St. Lawrence House Station Approach Horley RH6 9HJ (in respect of underground gas mains) Surrey County Council c/o Head of Legal Services County Hall Penrhyn Road Kingston upon Thames KT1 2DN (as highway authority)	NONE	





				CATEGORY 2	
(1) Number on Plan	(2) Extent, description and situation of land or right to be acquired	(3) Owners or reputed owners	(4) Lessees, tenants, reputed lessees or reputed tenants	(5) Occupiers	(6) Other persons with interests
1/17	All interests and rights in 478 square metres, or thereabouts, of scrubland and footpath situated to the south west of Stratford Bridge and to the north east of Nutberry Fruit Farm, in the Borough of Guildford Appears on Sheet 1	Highways England Company Limited Bridge House 1 Walnut Tree Close Guildford GU1 4LZ Surrey County Council c/o Head of Legal Services County Hall Penrhyn Road Kingston upon Thames KT1 2DN (as highway authority)	NONE	British Telecommunications plc 81 Newgate Street London EC1A 7AJ (in respect of underground telecommunications cables) Southern Gas Networks plc St. Lawrence House Station Approach Horley RH6 9HJ (in respect of underground gas mains) Surrey County Council c/o Head of Legal Services County Hall Penrhyn Road Kingston upon Thames KT1 2DN (as highway authority)	NONE



			CATEGORY 1		CATEGORY 2
(1)	(2)	(3)	(4)	(5)	(6)
Number on Plan	Extent, description and situation of land or right to be acquired	Owners or reputed owners	Lessees, tenants, reputed lessees or reputed tenants	Occupiers	Other persons with interests
1/18	All interests and rights in 32,557 square metres, or thereabouts, of abandoned airfield, private tracks, stream, pond, agricultural land, public footpaths (FP 13 and FP 13a), grassland, wooded area and an advertisement sign situated to the north east of Ockham Road North (B2039) and to the south of Battleston Hill, in the Borough of Guildford Appears on Sheets 1 and 2	Wisley Property Investments Limited c/o Walkers Corporate Limited Cayman Corporate Centre 27 Hospital Road George Town Grand Cayman KY1-9008 Cayman Islands	NONE	Unoccupied Greene King Brewing and Retailing Limited Westgate Brewery Westgate Street Bury St. Edmunds IP33 1QT (in respect of an advertisement sign) (trading as The Black Swan at Ockham) Surrey County Council c/o Head of Legal Services County Hall Penrhyn Road Kingston upon Thames KT1 2DN (in respect of public footpath (FP 13)) Surrey County Council c/o Head of Legal Services County Hall Penrhyn Road Kingston upon Thames KT1 2DN (in respect of public footpath (FP 13a)) South Eastern Power Networks plc Newington House 237 Southwark Bridge Road London SE1 6NP (in respect of underground electricity distribution cables) Southern Gas Networks plc St. Lawrence House Station Approach Horley RH6 9HJ (in respect of underground gas mains)	Secretary of State for Environment, Food and Rural Affairs Department for Environment, Food & Rural Affairs Seacole Building 2 Marsham Street London SW1P 4DF (see Part 2 for a description) Surrey County Council c/o Head of Legal Services County Hall Penrhyn Road Kingston upon Thames KT1 2DN (see Part 2 for a description) Unknown (see Part 2 for a description)



			CATEGORY 1		CATEGORY 2
(1) Number on Plan	(2) Extent, description and situation of land or right to be acquired	(3) Owners or reputed owners	(4) Lessees, tenants, reputed lessees or reputed tenants	(5) Occupiers	(6) Other persons with interests
1/18a	Acquisition of rights over and temporary possession and use of 2,770 square metres, or thereabouts, of woodland, stream and drain situated to the north east of Ockham Road North (B2039) and to the south east of Battleston Hill, in the Borough of Guildford Appears on Sheet 1	Wisley Property Investments Limited c/o Walkers Corporate Limited Cayman Corporate Centre 27 Hospital Road George Town Grand Cayman KY1-9008 Cayman Islands	NONE	Unknown	Secretary of State for Environment, Food and Rural Affairs Department for Environment, Food & Rural Affairs Seacole Building 2 Marsham Street London SW1P 4DF (see Part 2 for a description) Unknown (see Part 2 for a description)
1/19	All interests and rights in 66 square metres, or thereabouts, of roundabout situated to the south west of Stratford Bridge and to the north east of Nutberry Fruit Farm, in the Borough of Guildford Appears on Sheet 1	Surrey County Council c/o Head of Legal Services County Hall Penrhyn Road Kingston upon Thames KT1 2DN	NONE	South Eastern Power Networks plc Newington House 237 Southwark Bridge Road London SE1 6NP (in respect of underground electricity distribution cables) Surrey County Council c/o Head of Legal Services County Hall Penrhyn Road Kingston upon Thames KT1 2DN (as highway authority)	NONE
1/20	All interests and rights in 77 square metres, or thereabouts, of roundabout situated to the south west of Stratford Bridge and to the north east of Nutberry Fruit Farm, in the Borough of Guildford Appears on Sheet 1	Surrey County Council c/o Head of Legal Services County Hall Penrhyn Road Kingston upon Thames KT1 2DN	NONE	Southern Gas Networks plc St. Lawrence House Station Approach Horley RH6 9HJ (in respect of underground gas mains) Surrey County Council c/o Head of Legal Services County Hall Penrhyn Road Kingston upon Thames KT1 2DN (as highway authority)	NONE



	I		CATEGORY 1		CATEGORY 2
(1) Number on Plan	(2) Extent, description and situation of land or right to be acquired	(3) Owners or reputed owners	(4) Lessees, tenants, reputed lessees or reputed tenants	(5) Occupiers	(6) Other persons with interests
1/21	All interests and rights in 12 square metres, or thereabouts, of wooded area situated to the south west of Stratford Bridge and to the north east of Nutberry Fruit Farm, in the Borough of Guildford Appears on Sheet 1	Secretary of State for Environment, Food and Rural Affairs Department for Environment, Food & Rural Affairs Seacole Building 2 Marsham Street London SW1P 4DF	NONE	Unoccupied	Southern Gas Networks plc St. Lawrence House Station Approach Horley RH6 9HJ (see Part 2 for a description)
1/22	All interests and rights in 2,486 square metres, or thereabouts, of abandoned airfield, electricity substation, private tracks, hardstanding, stream, public footpaths (FP 13 and FP 13a), grassland and wooded area situated to the north of Ockham Road North (B2039) and to the north east of Nutberry Fruit Farm, in the Borough of Guildford Appears on Sheet 1	Wisley Property Investments Limited c/o Walkers Corporate Limited Cayman Corporate Centre 27 Hospital Road George Town Grand Cayman KY1-9008 Cayman Islands	NONE	Unoccupied South Eastern Power Networks plc Newington House 237 Southwark Bridge Road London SE1 6NP (in respect of electrical apparatus) South Eastern Power Networks plc Newington House 237 Southwark Bridge Road London SE1 6NP (in respect of electricity substation) Surrey County Council c/o Head of Legal Services County Hall Penrhyn Road Kingston upon Thames KT1 2DN (in respect of public footpath (FP 13)) Surrey County Council c/o Head of Legal Services County Hall Penrhyn Road Kingston upon Thames KT1 2DN (in respect of public footpath (FP 13)) (in respect of public footpath (FP 13a))	Secretary of State for Environment, Food and Rural Affairs Department for Environment, Food & Rural Affairs Seacole Building 2 Marsham Street London SW1P 4DF (see Part 2 for a description) Southern Gas Networks plc St. Lawrence House Station Approach Horley RH6 9HJ (see Part 2 for a description) Surrey County Council c/o Head of Legal Services County Hall Penrhyn Road Kingston upon Thames KT1 2DN (see Part 2 for a description) Unknown (see Part 2 for a description)



		CATEGORY 1			CATEGORY 2
(1) Number on Plan	(2) Extent, description and situation of land or right to be acquired	(3) Owners or reputed owners	(4) Lessees, tenants, reputed lessees or reputed tenants	(5) Occupiers	(6) Other persons with interests
1/22 (cont'd)				British Telecommunications plc 81 Newgate Street London EC1A 7AJ (in respect of underground telecommunications cables) South Eastern Power Networks plc Newington House 237 Southwark Bridge Road London SE1 6NP (in respect of underground electricity distribution cables) Southern Gas Networks plc St. Lawrence House Station Approach Horley RH6 9HJ (in respect of underground gas mains)	
1/22a	No interests or rights to be acquired in 417 square metres, or thereabouts, of abandoned airfield, track, public footpaths (FP 13 and FP 13a) and wooded area situated to the north east of Stratford Bridge and to the south west of Orchard Cottage, in the Borough of Guildford Appears on Sheet 1	Wisley Property Investments Limited c/o Walkers Corporate Limited Cayman Corporate Centre 27 Hospital Road George Town Grand Cayman KY1-9008 Cayman Islands	NONE	Unknown Surrey County Council c/o Head of Legal Services County Hall Penrhyn Road Kingston upon Thames KT1 2DN (in respect of public footpath (FP 13)) Surrey County Council c/o Head of Legal Services County Hall Penrhyn Road Kingston upon Thames KT1 2DN (in respect of public footpath (FP 13a))	Unknown (see Part 2 for a description)



		CATEGORY 1 CATEGORY 2				
(1)	(2)	(3)	(4)	(5)	(6)	
Number on Plan	Extent, description and situation of land or right to be acquired	Owners or reputed owners	Lessees, tenants, reputed lessees or reputed tenants	Occupiers	Other persons with interests	
1/23	All interests and rights in 438 square metres, or thereabouts, of roundabout under bridge carrying public adopted highway (Ripley By-Pass (A3)) situated to the west of Stratford Bridge and to the north east of Nutberry Fruit Farm, in the Borough of Guildford Appears on Sheet 1	Highways England Company Limited Bridge House 1 Walnut Tree Close Guildford GU1 4LZ Surrey County Council c/o Head of Legal Services County Hall Penrhyn Road Kingston upon Thames KT1 2DN (as highway authority)	NONE	Southern Gas Networks plc St. Lawrence House Station Approach Horley RH6 9HJ (in respect of underground gas mains) Mark Jeremy Orton KPMG LLP One Snowhill Snow Hill Queensway Birmingham B4 6GH (in respect of national roads telecommunications services) (as liquidator to GeneSYS Telecommunications Limited) Nicholas James Timpson KPMG LLP One Snowhill Snow Hill Queensway Birmingham B4 6GH (in respect of national roads telecommunications services) (as liquidator to GeneSYS Telecommunications services) (as liquidator to GeneSYS Telecommunications Limited) Highways England Company Limited Bridge House 1 Walnut Tree Close Guildford GU1 4LZ (as highway authority) Surrey County Council c/o Head of Legal Services County Hall Penrhyn Road Kingston upon Thames KT1 2DN (as highway authority)	Emmanuel Nicholas Coccolios 2 Norwood Road Effingham Leatherhead KT24 5NT (see Part 2 for a description) Maria Nicholas Coccolios 2 Norwood Road Effingham Leatherhead KT24 5NT (see Part 2 for a description) Unknown (see Part 2 for a description)	



			CATEGORY 1		CATEGORY 2
(1) Number on	(2) Extent, description and situation of	(3)	(4)	(5)	(6)
Plan	land or right to be acquired	Owners or reputed owners	Lessees, tenants, reputed lessees or reputed tenants	Occupiers	Other persons with interests
1/24	All interests and rights in 66 square metres, or thereabouts, of public adopted highway (Portsmouth Road (A3)) situated to the north west of Stratford Bridge and to the north east of Nutberry Fruit Farm, in the Borough of Guildford Appears on Sheet 1	Surrey County Council c/o Head of Legal Services County Hall Penrhyn Road Kingston upon Thames KT1 2DN Highways England Company Limited Bridge House 1 Walnut Tree Close Guildford GU1 4LZ (as highway authority)	NONE NONE	Mark Jeremy Orton KPMG LLP One Snowhill Snow Hill Queensway Birmingham B4 6GH (in respect of national roads telecommunications services) (as liquidator to GeneSYS Telecommunications Limited) Nicholas James Timpson KPMG LLP One Snowhill Snow Hill Queensway Birmingham B4 6GH (in respect of national roads telecommunications services) (as liquidator to GeneSYS Telecommunications Limited) Highways England Company Limited Bridge House 1 Walnut Tree Close Guildford GU1 4LZ (as highway authority)	NONE
1/25	All interests and rights in 43,664 square metres, or thereabouts, of public adopted highway (Portsmouth Road (A3)), footbridges and public footpaths (FP 13 and FP 17) situated to the north east of Nutberry Fruit Farm and to the south west of Red Bottom Hill, in the Borough of Guildford Appears on Sheets 1, 2, 3, 4 and 5	Highways England Company Limited Bridge House 1 Walnut Tree Close Guildford GU1 4LZ (in respect of unregistered highway land)	NONE	South Eastern Power Networks plc Newington House 237 Southwark Bridge Road London SE1 6NP (in respect of electrical apparatus) Surrey County Council c/o Head of Legal Services County Hall Penrhyn Road Kingston upon Thames KT1 2DN (in respect of public footpath (FP 13))	NONE



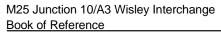
		CATEGORY 1			CATEGORY 2
(1) Number on Plan	(2) Extent, description and situation of land or right to be acquired	(3) Owners or reputed owners	(4) Lessees, tenants, reputed lessees or reputed tenants	(5) Occupiers	(6) Other persons with interests
1/25 (cont'd)				Surrey County Council c/o Head of Legal Services County Hall Penrhyn Road Kingston upon Thames KT1 2DN (in respect of public footpath (FP 17)) Affinity Water Limited Tamblin Way Hatfield AL10 9EZ (in respect of underground water mains) British Telecommunications plc 81 Newgate Street London EC1A 7AJ (in respect of underground telecommunications cables) South Eastern Power Networks plc Newington House 237 Southwark Bridge Road London SE1 6NP (in respect of underground electricity distribution cables) Southern Gas Networks plc St. Lawrence House Station Approach Horley RH6 9HJ (in respect of underground gas mains)	



		CATEGORY 1			CATEGORY 2
(1) Number on Plan	(2) Extent, description and situation of land or right to be acquired	(3) Owners or reputed owners	(4) Lessees, tenants, reputed lessees or reputed tenants	(5) Occupiers	(6) Other persons with interests
1/25 (cont'd)				Mark Jeremy Orton KPMG LLP One Snowhill Snow Hill Queensway Birmingham B4 6GH (in respect of national roads telecommunications services) (as liquidator to GeneSYS Telecommunications Limited) Nicholas James Timpson KPMG LLP One Snowhill Snow Hill Queensway Birmingham B4 6GH (in respect of national roads telecommunications services) (as liquidator to GeneSYS Telecommunications Limited) Highways England Company Limited Bridge House 1 Walnut Tree Close Guildford GU1 4LZ (as highway authority)	
1/26	All interests and rights in 7,376 square metres, or thereabouts, of public adopted highway (Ripley By-Pass (A3)) and overhead telecommunication lines situated to the west of Stratford Bridge and to the north east of Nutberry Fruit Farm, in the Borough of Guildford Appears on Sheet 1	Highways England Company Limited Bridge House 1 Walnut Tree Close Guildford GU1 4LZ	NONE	Affinity Water Limited Tamblin Way Hatfield AL10 9EZ (in respect of underground water mains) South Eastern Power Networks plc Newington House 237 Southwark Bridge Road London SE1 6NP (in respect of underground electricity distribution cables)	Emmanuel Nicholas Coccolios 2 Norwood Road Effingham Leatherhead KT24 5NT (see Part 2 for a description) Maria Nicholas Coccolios 2 Norwood Road Effingham Leatherhead KT24 5NT (see Part 2 for a description)



		CATEGORY 1			CATEGORY 2
(1)	(2)	(3)	(4)	(5)	(6)
Number on Plan	Extent, description and situation of land or right to be acquired	Owners or reputed owners	Lessees, tenants, reputed lessees or reputed tenants	Occupiers	Other persons with interests
1/26 (cont'd)				Southern Gas Networks plc St. Lawrence House Station Approach Horley RH6 9HJ (in respect of underground gas mains) British Telecommunications plc 81 Newgate Street London EC1A 7AJ (in respect of overhead telecommunication lines) Mark Jeremy Orton KPMG LLP One Snowhill Snow Hill Queensway Birmingham B4 6GH (in respect of national roads telecommunications services) (as liquidator to GeneSYS Telecommunications Limited) Nicholas James Timpson KPMG LLP One Snowhill Snow Hill Queensway Birmingham B4 6GH (in respect of national roads telecommunications Limited) Nicholas James Timpson KPMG LLP One Snowhill Snow Hill Queensway Birmingham B4 6GH (in respect of national roads telecommunications services) (as liquidator to GeneSYS Telecommunications Limited) Highways England Company Limited Bridge House 1 Walnut Tree Close Guildford GU1 4LZ (as highway authority)	Unknown (see Part 2 for a description)





	(2) Extent, description and situation of land or right to be acquired	CATEGORY 1			CATEGORY 2
(1) Number on Plan		(3) Owners or reputed owners	(4) Lessees, tenants, reputed lessees or reputed tenants	(5) Occupiers	(6) Other persons with interests
1/27	All interests and rights in 1,506 square metres, or thereabouts, of wooded area and overhead telecommunication lines situated to the north west of Stratford Bridge and to the north east of Nutberry Fruit Farm, in the Borough of Guildford Appears on Sheet 1	Emmanuel Nicholas Coccolios 2 Norwood Road Effingham Leatherhead KT24 5NT Maria Nicholas Coccolios 2 Norwood Road Effingham Leatherhead KT24 5NT	NONE	David Beeks Flat 35 Timothy Place West Molesey KT8 2HR British Telecommunications plc 81 Newgate Street London EC1A 7AJ (in respect of overhead telecommunication lines)	Unknown (see Part 2 for a description)
1/28	NUMBER NOT USED	NUMBER NOT USED	NUMBER NOT USED	NUMBER NOT USED	NUMBER NOT USED



		CATEGORY 1			CATEGORY 2
(1)	(2)	(3)	(4)	(5)	(6)
Number on Plan	Extent, description and situation of land or right to be acquired	Owners or reputed owners	Lessees, tenants, reputed lessees or reputed tenants	Occupiers	Other persons with interests
1/29	All interests and rights in 26 square metres, or thereabouts, of public adopted highway (Mill Lane) and overhead telecommunication lines situated to the north west of Stratford Bridge and to the north east of Nutberry Fruit Farm, in the Borough of Guildford Appears on Sheet 1	Unknown Emmanuel Nicholas Coccolios 2 Norwood Road Effingham Leatherhead KT24 5NT (in respect of subsoil fronting land situated to the north east of Nutberry Fruit Farm and to the south east of Millwater Nursery, Woking) Maria Nicholas Coccolios 2 Norwood Road Effingham Leatherhead KT24 5NT (in respect of subsoil fronting land situated to the north east of Nutberry Fruit Farm and to the south east of Millwater Nursery, Woking) Highways England Company Limited Bridge House 1 Walnut Tree Close Guildford GU1 4LZ (in respect of subsoil fronting land situated to the north east of Nutberry Fruit Farm and to the south east of Millwater Nursery, Woking) Surrey County Council c/o Head of Legal Services County Hall Penrhyn Road Kingston upon Thames KT1 2DN (as highway authority)	NONE	South Eastern Power Networks plc Newington House 237 Southwark Bridge Road London SE1 6NP (in respect of underground electricity distribution cables) British Telecommunications plc 81 Newgate Street London EC1A 7AJ (in respect of overhead telecommunication lines) Surrey County Council c/o Head of Legal Services County Hall Penrhyn Road Kingston upon Thames KT1 2DN (as highway authority)	NONE



			CATEGORY 1		CATEGORY 2
(1)	(2)	(3)	(4)	(5)	(6)
Number on Plan	Extent, description and situation of land or right to be acquired	Owners or reputed owners	Lessees, tenants, reputed lessees or reputed tenants	Occupiers	Other persons with interests
1/30	Temporary possession and use of 563 square metres, or thereabouts, of public adopted highway (Mill Lane) and overhead telecommunication lines situated to the north west of Stratford Bridge and to the north east of Nutberry Fruit Farm, in the Borough of Guildford Appears on Sheet 1	Unknown Emmanuel Nicholas Coccolios 2 Norwood Road Effingham Leatherhead KT24 5NT (in respect of subsoil fronting land situated to the north east of Nutberry Fruit Farm and to the south east of Millwater Nursery, Woking) Maria Nicholas Coccolios 2 Norwood Road Effingham Leatherhead KT24 5NT (in respect of subsoil fronting land situated to the north east of Nutberry Fruit Farm and to the south east of Millwater Nursery, Woking) Highways England Company Limited Bridge House 1 Walnut Tree Close Guildford GU1 4LZ (in respect of subsoil fronting land situated to the north east of Nutberry Fruit Farm and to the south east of Millwater Nursery, Woking) The Royal Horticultural Society 80 Vincent Square London SW1P 2PE (in respect of subsoil fronting land situated to the south east of Millwater Nursery, Woking)	NONE	Affinity Water Limited Tamblin Way Hatfield AL10 9EZ (in respect of underground water mains) British Telecommunications plc 81 Newgate Street London EC1A 7AJ (in respect of underground telecommunications cables) South Eastern Power Networks plc Newington House 237 Southwark Bridge Road London SE1 6NP (in respect of underground electricity distribution cables) Southern Gas Networks plc St. Lawrence House Station Approach Horley RH6 9HJ (in respect of underground gas mains) British Telecommunications plc 81 Newgate Street London EC1A 7AJ (in respect of overhead telecommunication lines) Surrey County Council c/o Head of Legal Services County Hall Penrhyn Road Kingston upon Thames KT1 2DN (as highway authority)	NONE



			CATEGORY 1		CATEGORY 2
(1) Number on Plan	(2) Extent, description and situation of land or right to be acquired	(3) Owners or reputed owners	(4) Lessees, tenants, reputed lessees or reputed tenants	(5) Occupiers	(6) Other persons with interests
1/30 (cont'd)		Surrey County Council c/o Head of Legal Services County Hall Penrhyn Road Kingston upon Thames KT1 2DN (as highway authority)			
1/31	Temporary possession and use of 6 square metres, or thereabouts, of public adopted highway (Mill Lane) situated to the north west of Stratford Bridge and to the north east of Nutberry Fruit Farm, in the Borough of Guildford Appears on Sheet 1	Highways England Company Limited Bridge House 1 Walnut Tree Close Guildford GU1 4LZ	NONE	Mark Jeremy Orton KPMG LLP One Snowhill Snow Hill Queensway Birmingham B4 6GH (in respect of national roads telecommunications services) (as liquidator to GeneSYS Telecommunications Limited) Nicholas James Timpson KPMG LLP One Snowhill Snow Hill Queensway Birmingham B4 6GH (in respect of national roads telecommunications services) (as liquidator to GeneSYS Telecommunications Limited) Highways England Company Limited Bridge House 1 Walnut Tree Close Guildford GU1 4LZ (as highway authority)	Emmanuel Nicholas Coccolios 2 Norwood Road Effingham Leatherhead KT24 5NT (see Part 2 for a description) Maria Nicholas Coccolios 2 Norwood Road Effingham Leatherhead KT24 5NT (see Part 2 for a description) Unknown (see Part 2 for a description)



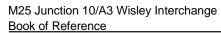
			CATEGORY 1		CATEGORY 2
(1) Number on Plan	(2) Extent, description and situation of land or right to be acquired	(3) Owners or reputed owners	(4) Lessees, tenants, reputed lessees or reputed tenants	(5) Occupiers	(6) Other persons with interests
1/32	All interests and rights in 1,316 square metres, or thereabouts, of public adopted highway (Portsmouth Road (A3)) situated to the north west of Stratford Bridge and to the north east of Nutberry Fruit Farm, in the Borough of Guildford Appears on Sheet 1	Highways England Company Limited Bridge House 1 Walnut Tree Close Guildford GU1 4LZ (in respect of unregistered highway land)	NONE	Affinity Water Limited Tamblin Way Hatfield AL10 9EZ (in respect of underground water mains) British Telecommunications plc 81 Newgate Street London EC1A 7AJ (in respect of underground telecommunications cables) South Eastern Power Networks plc Newington House 237 Southwark Bridge Road London SE1 6NP (in respect of underground electricity distribution cables) Southern Gas Networks plc St. Lawrence House Station Approach Horley RH6 9HJ (in respect of underground gas mains) Mark Jeremy Orton KPMG LLP One Snowhill Snow Hill Queensway Birmingham B4 6GH (in respect of national roads telecommunications services) (as liquidator to GeneSYS Telecommunications Limited)	NONE



			CATEGORY 1		CATEGORY 2
(1) Number on Plan	(2) Extent, description and situation of land or right to be acquired	(3) Owners or reputed owners	(4) Lessees, tenants, reputed lessees or reputed tenants	(5) Occupiers	(6) Other persons with interests
1/32 (cont'd)				Nicholas James Timpson KPMG LLP One Snowhill Snow Hill Queensway Birmingham B4 6GH (in respect of national roads telecommunications services) (as liquidator to GeneSYS Telecommunications Limited) Highways England Company Limited Bridge House 1 Walnut Tree Close Guildford GU1 4LZ (as highway authority)	
1/33	All interests and rights in 43,204 square metres, or thereabouts, of public adopted highway (Portsmouth Road (A3)) and footbridge situated to the north east of Stratford Bridge and to the south west of Battleston Hill, in the Borough of Guildford Appears on Sheets 1 and 2	Highways England Company Limited Bridge House 1 Walnut Tree Close Guildford GU1 4LZ	NONE	Affinity Water Limited Tamblin Way Hatfield AL10 9EZ (in respect of underground water mains) British Telecommunications plc 81 Newgate Street London EC1A 7AJ (in respect of underground telecommunications cables) South Eastern Power Networks plc Newington House 237 Southwark Bridge Road London SE1 6NP (in respect of underground electricity distribution cables)	The Royal Horticultural Society 80 Vincent Square London SW1P 2PE (see Part 2 for a description) Unknown (see Part 2 for a description)



		CATEGORY 1 CATEGORY 2				
(1) Number on Plan	(2) Extent, description and situation of land or right to be acquired	(3) Owners or reputed owners	(4) Lessees, tenants, reputed lessees or reputed tenants	(5) Occupiers	(6) Other persons with interests	
1/33 (cont'd)			ressees of reputed tentants	Mark Jeremy Orton KPMG LLP One Snowhill Snow Hill Queensway Birmingham B4 6GH (in respect of national roads telecommunications services) (as liquidator to GeneSYS Telecommunications Limited) Nicholas James Timpson KPMG LLP One Snowhill Snow Hill Queensway Birmingham B4 6GH (in respect of national roads telecommunications services) (as liquidator to GeneSYS Telecommunications Limited) Highways England Company Limited Bridge House 1 Walnut Tree Close Guildford GU1 4LZ (as highway authority)		
1/34	NUMBER NOT USED	NUMBER NOT USED	NUMBER NOT USED	NUMBER NOT USED	NUMBER NOT USED	
1/35	NUMBER NOT USED	NUMBER NOT USED	NUMBER NOT USED	NUMBER NOT USED	NUMBER NOT USED	
1/36	NUMBER NOT USED	NUMBER NOT USED	NUMBER NOT USED	NUMBER NOT USED	NUMBER NOT USED	
1/37	NUMBER NOT USED	NUMBER NOT USED	NUMBER NOT USED	NUMBER NOT USED	NUMBER NOT USED	
1/38	NUMBER NOT USED	NUMBER NOT USED	NUMBER NOT USED	NUMBER NOT USED	NUMBER NOT USED	
1/39	NUMBER NOT USED	NUMBER NOT USED	NUMBER NOT USED	NUMBER NOT USED	NUMBER NOT USED	





			CATEGORY 1		CATEGORY 2
(1) Number on Plan	(2) Extent, description and situation of land or right to be acquired	(3) Owners or reputed owners	(4) Lessees, tenants, reputed lessees or reputed tenants	(5) Occupiers	(6) Other persons with interests
1/40	Acquisition of rights over and temporary possession and use of 1,139 square metres, or thereabouts, of wooded area, grassed area and private track situated to the north east of Stratford Bridge and to the south west of Battleston Hill, in the Borough of Guildford Appears on Sheets 1 and 2	Wisley Property Investments Limited c/o Walkers Corporate Limited Cayman Corporate Centre 27 Hospital Road George Town Grand Cayman KY1-9008 Cayman Islands	NONE	Unoccupied	Surrey County Council c/o Head of Legal Services County Hall Penrhyn Road Kingston upon Thames KT1 2DN (see Part 2 for a description) Unknown (see Part 2 for a description)
1/41	All interest and rights in 971 square metres, or thereabouts, of grassland and wooded area situated to the north east of Stratford Bridge and to the south west of Battleston Hill, in the Borough of Guildford, designated as Open Space Appears on Sheets 1 and 2	Surrey County Council c/o Head of Legal Services County Hall Penrhyn Road Kingston upon Thames KT1 2DN	Surrey Wildlife Trust School Lane Pirbright Woking GU24 0JN (as reputed leaseholder)	Surrey Wildlife Trust School Lane Pirbright Woking GU24 0JN British Telecommunications plc 81 Newgate Street London EC1A 7AJ (in respect of underground telecommunications cables) South Eastern Power Networks plc Newington House 237 Southwark Bridge Road London SE1 6NP (in respect of underground electricity distribution cables)	NONE
1/42	NUMBER NOT USED	NUMBER NOT USED	NUMBER NOT USED	NUMBER NOT USED	NUMBER NOT USED



		CATEGORY 1 CATEGORY 2			
(1) Number on	(2) Extent, description and situation of	(3) Owners or reputed owners	(4) Lessees, tenants, reputed	(5) Occupiers	(6) Other persons with interests
Plan	land or right to be acquired	Owners or reputed owners	lessees or reputed tenants	Occupiers	Other persons with interests
1/43	All interest and rights in 469 square metres, or thereabouts, of scrubland situated to the north of Stratford Bridge and to the south west of Battleston Hill, in the Borough of Guildford, designated as Open Space Appears on Sheets 1 and 2	Highways England Company Limited Bridge House 1 Walnut Tree Close Guildford GU1 4LZ (in respect of unregistered highway land)	NONE	British Telecommunications plc 81 Newgate Street London EC1A 7AJ (in respect of underground telecommunications cables) South Eastern Power Networks plc Newington House 237 Southwark Bridge Road London SE1 6NP (in respect of underground electricity distribution cables) Southern Gas Networks plc St. Lawrence House Station Approach Horley RH6 9HJ (in respect of underground gas mains) Mark Jeremy Orton KPMG LLP One Snowhill Snow Hill Queensway Birmingham B4 6GH (in respect of national roads telecommunications Limited) Nicholas James Timpson KPMG LLP One Snowhill Snow Hill Queensway Birmingham B4 6GH (in respect of national roads telecommunications Limited) Nicholas James Timpson KPMG LLP One Snowhill Snow Hill Queensway Birmingham B4 6GH (in respect of national roads telecommunications services) (as liquidator to GeneSYS Telecommunications services)	NONE



			CATEGORY 1		CATEGORY 2
(1) Number on Plan	(2) Extent, description and situation of land or right to be acquired	(3) Owners or reputed owners	(4) Lessees, tenants, reputed lessees or reputed tenants	(5) Occupiers	(6) Other persons with interests
1/43 (cont'd)				Highways England Company Limited Bridge House 1 Walnut Tree Close Guildford GU1 4LZ (as highway authority)	
2/1	Temporary possession and use of 59,489 square metres, or thereabouts, of abandoned airfield, hardstanding and wooded area situated to the west of Mount Pleasant Cottages and to the south of Battleston Hill, in the Borough of Guildford Appears on Sheets 2 and 23	Wisley Property Investments Limited c/o Walkers Corporate Limited Cayman Corporate Centre 27 Hospital Road George Town Grand Cayman KY1-9008 Cayman Islands	NONE	Unoccupied South Eastern Power Networks plc Newington House 237 Southwark Bridge Road London SE1 6NP (in respect of underground electricity distribution cables)	Unknown (see Part 2 for a description)
2/1a	Temporary possession and use of 200 square metres, or thereabouts, of abandoned airfield, grassland and wooded area situated to the north east of Stratford Bridge and to the south west of Battleston Hill, in the Borough of Guildford Appears on Sheet 2	Wisley Property Investments Limited c/o Walkers Corporate Limited Cayman Corporate Centre 27 Hospital Road George Town Grand Cayman KY1-9008 Cayman Islands	NONE	Unoccupied	Unknown (see Part 2 for a description)
2/1b	Temporary possession and use of 1,198 square metres, or thereabouts, of abandoned airfield, wooded area, grassed area and private track situated to the north east of Stratford Bridge and to the south of Battleston Hill, in the Borough of Guildford Appears on Sheet 2	Wisley Property Investments Limited c/o Walkers Corporate Limited Cayman Corporate Centre 27 Hospital Road George Town Grand Cayman KY1-9008 Cayman Islands	NONE	Unoccupied South Eastern Power Networks plc Newington House 237 Southwark Bridge Road London SE1 6NP (in respect of underground electricity distribution cables)	Unknown (see Part 2 for a description)



			CATEGORY 1		CATEGORY 2
(1)	(2)	(3)	(4)	(5)	(6)
Number on Plan	Extent, description and situation of land or right to be acquired	Owners or reputed owners	Lessees, tenants, reputed lessees or reputed tenants	Occupiers	Other persons with interests
2/2	Temporary possession and use of 2,248 square metres, or thereabouts, of abandoned airfield, public bridleway (BW 544) and hardstanding situated to the west of Mount Pleasant Cottages and to the south east of Battleston Hill, in the Borough of Guildford Appears on Sheets 2 and 23	Unknown Noel Anthony Scawen Keeper Knights Copthorne Road Crawley RH10 3PB (in respect of a caution against first registration)	Unknown	Unoccupied Surrey County Council c/o Head of Legal Services County Hall Penrhyn Road Kingston upon Thames KT1 2DN (in respect of public bridleway (BW 544)) South Eastern Power Networks plc Newington House 237 Southwark Bridge Road London SE1 6NP (in respect of underground electricity distribution cables)	Unknown (see Part 2 for a description)
2/3	Temporary possession and use of 15,272 square metres, or thereabouts, of abandoned airfield, hardstanding, public bridleway (BW 544) and wooded area situated to the west of Mount Pleasant Cottages and to the south east of Battleston Hill, in the Borough of Guildford Appears on Sheets 2 and 23	Wisley Property Investments Limited c/o Walkers Corporate Limited Cayman Corporate Centre 27 Hospital Road George Town Grand Cayman KY1-9008 Cayman Islands	NONE	Unoccupied Surrey County Council c/o Head of Legal Services County Hall Penrhyn Road Kingston upon Thames KT1 2DN (in respect of public bridleway (BW 544)) British Telecommunications plc 81 Newgate Street London EC1A 7AJ (in respect of underground telecommunications cables) South Eastern Power Networks plc Newington House 237 Southwark Bridge Road London SE1 6NP (in respect of underground electricity distribution cables)	Unknown (see Part 2 for a description)




			CATEGORY 1		CATEGORY 2
(1)	(2)	(3)	(4)	(5)	(6)
Number on Plan	Extent, description and situation of land or right to be acquired	Owners or reputed owners	Lessees, tenants, reputed lessees or reputed tenants	Occupiers	Other persons with interests
2/4	Temporary possession and use of 33 square metres, or thereabouts, of abandoned airfield, public bridleway (BW 544) and hardstanding situated to the north west of Mount Pleasant Cottages and to the south east of Battleston Hill, in the Borough of Guildford Appears on Sheet 2	Unknown	Unknown	Unoccupied Surrey County Council c/o Head of Legal Services County Hall Penrhyn Road Kingston upon Thames KT1 2DN (in respect of public bridleway (BW 544)) South Eastern Power Networks plc Newington House 237 Southwark Bridge Road London SE1 6NP (in respect of underground electricity distribution cables)	Unknown (see Part 2 for a description)
2/5	NUMBER NOT USED	NUMBER NOT USED	NUMBER NOT USED	NUMBER NOT USED	NUMBER NOT USED
2/5a	Temporary possession and use of 13 square metres, or thereabouts, of abandoned airfield and wooded area situated to the west of Orchard Cottage and to the south of Battleston Hill, in the Borough of Guildford, designated as Common Land Appears on Sheet 2	Wisley Property Investments Limited c/o Walkers Corporate Limited Cayman Corporate Centre 27 Hospital Road George Town Grand Cayman KY1-9008 Cayman Islands	NONE	Unoccupied	Unknown (see Part 2 for a description)
2/5b	All interests and rights in 167 square metres, or thereabouts, of abandoned airfield and wooded area situated to the west of Orchard Cottage and to the south east of Battleston Hill, in the Borough of Guildford, designated as Common Land Appears on Sheet 2	Wisley Property Investments Limited c/o Walkers Corporate Limited Cayman Corporate Centre 27 Hospital Road George Town Grand Cayman KY1-9008 Cayman Islands	NONE	Unoccupied	Unknown (see Part 2 for a description)





			CATEGORY 1		CATEGORY 2
(1) Number on Plan	(2) Extent, description and situation of land or right to be acquired	(3) Owners or reputed owners	(4) Lessees, tenants, reputed lessees or reputed tenants	(5) Occupiers	(6) Other persons with interests
2/5c	Temporary possession and use of 373 square metres, or thereabouts, of wooded area situated to the west of Orchard Cottage and to the south east of Battleston Hill, in the Borough of Guildford, designated as Common Land Appears on Sheet 2	Wisley Property Investments Limited c/o Walkers Corporate Limited Cayman Corporate Centre 27 Hospital Road George Town Grand Cayman KY1-9008 Cayman Islands	NONE	Unoccupied South Eastern Power Networks plc Newington House 237 Southwark Bridge Road London SE1 6NP (in respect of underground electricity distribution cables)	Unknown (see Part 2 for a description)
2/6	Temporary possession and use of 31 square metres, or thereabouts, of abandoned airfield and hardstanding situated to the west of Orchard Cottage and to the south east of Battleston Hill, in the Borough of Guildford Appears on Sheet 2	Unknown	Unknown	Unoccupied South Eastern Power Networks plc Newington House 237 Southwark Bridge Road London SE1 6NP (in respect of underground electricity distribution cables)	Unknown (see Part 2 for a description)
2/7	NUMBER NOT USED	NUMBER NOT USED	NUMBER NOT USED	NUMBER NOT USED	NUMBER NOT USED





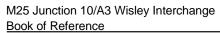
			CATEGORY 1		CATEGORY 2
(1) Number on Plan	(2) Extent, description and situation of land or right to be acquired	(3) Owners or reputed owners	(4) Lessees, tenants, reputed lessees or reputed tenants	(5) Occupiers	(6) Other persons with interests
2/8	Acquisition of rights over and temporary possession and use of 785 square metres, or thereabouts, of public adopted highway (Elm Lane) and overhead telecommunications lines situated to the north west of Orchard Cottage and to the south east of Battleston Hill, in the Borough of Guildford Appears on Sheets 2, 3 and 23	Surrey County Council c/o Head of Legal Services County Hall Penrhyn Road Kingston upon Thames KT1 2DN	Surrey Wildlife Trust School Lane Pirbright Woking GU24 0JN (as reputed leaseholder)	British Telecommunications plc 81 Newgate Street London EC1A 7AJ (in respect of underground telecommunications cables) South Eastern Power Networks plc Newington House 237 Southwark Bridge Road London SE1 6NP (in respect of underground electricity distribution cables) British Telecommunications plc 81 Newgate Street London EC1A 7AJ (in respect of overhead telecommunication lines) Surrey County Council c/o Head of Legal Services County Hall Penrhyn Road Kingston upon Thames KT1 2DN (as highway authority)	NONE



			CATEGORY 1		CATEGORY 2
(1) Number on Plan	(2) Extent, description and situation of land or right to be acquired	(3) Owners or reputed owners	(4) Lessees, tenants, reputed lessees or reputed tenants	(5) Occupiers	(6) Other persons with interests
2/9	Acquisition of rights over and temporary possession and use of 33 square metres, or thereabouts, of public adopted highway (Elm Lane) situated to the west of Orchard Cottage and to the south east of Battleston Hill, in the Borough of Guildford Appears on Sheet 2	Unknown Surrey County Council c/o Head of Legal Services County Hall Penrhyn Road Kingston upon Thames KT1 2DN (in respect of subsoil fronting land situated to the south east of Battleston Hill and to the west of Orchard Cottage, Woking) Surrey County Council c/o Head of Legal Services County Hall Penrhyn Road Kingston upon Thames KT1 2DN (as highway authority)	NONE	Surrey County Council c/o Head of Legal Services County Hall Penrhyn Road Kingston upon Thames KT1 2DN (as highway authority)	NONE
2/10	Acquisition of rights over and temporary possession and use of 664 square metres, or thereabouts, of public adopted highway (Elm Lane) situated to the north west of Orchard Cottage and to the south east of Battleston Hill, in the Borough of Guildford Appears on Sheet 2	Surrey County Council c/o Head of Legal Services County Hall Penrhyn Road Kingston upon Thames KT1 2DN	NONE	British Telecommunications plc 81 Newgate Street London EC1A 7AJ (in respect of underground telecommunications cables) South Eastern Power Networks plc Newington House 237 Southwark Bridge Road London SE1 6NP (in respect of underground electricity distribution cables) Surrey County Council c/o Head of Legal Services County Hall Penrhyn Road Kingston upon Thames KT1 2DN (as highway authority)	NONE



			CATEGORY 1		CATEGORY 2
(1) Number on Plan	(2) Extent, description and situation of land or right to be acquired	(3) Owners or reputed owners	(4) Lessees, tenants, reputed lessees or reputed tenants	(5) Occupiers	(6) Other persons with interests
2/11	Temporary possession and use of 554 square metres, or thereabouts, of woodland situated to the west of Orchard Cottage and to the south east of Battleston Hill, in the Borough of Guildford, designated as Common Land Appears on Sheet 2	Surrey County Council c/o Head of Legal Services County Hall Penrhyn Road Kingston upon Thames KT1 2DN	Surrey Wildlife Trust School Lane Pirbright Woking GU24 0JN (as reputed leaseholder)	Surrey Wildlife Trust School Lane Pirbright Woking GU24 0JN	NONE
2/12	Acquisition of rights over and temporary possession and use of 1,307 square metres, or thereabouts, of woodland situated to the west of Orchard Cottage and to the south east of Battleston Hill, in the Borough of Guildford, designated as Common Land Appears on Sheet 2	Surrey County Council c/o Head of Legal Services County Hall Penrhyn Road Kingston upon Thames KT1 2DN	Surrey Wildlife Trust School Lane Pirbright Woking GU24 0JN (as reputed leaseholder)	Surrey Wildlife Trust School Lane Pirbright Woking GU24 0JN British Telecommunications plc 81 Newgate Street London EC1A 7AJ (in respect of underground telecommunications cables)	NONE
2/12a	Acquisition of rights over and temporary possession and use of 45 square metres, or thereabouts, of woodland situated to the west of Orchard Cottage and to the south east of Battleston Hill, in the Borough of Guildford, designated as Common Land Appears on Sheet 2	Surrey County Council c/o Head of Legal Services County Hall Penrhyn Road Kingston upon Thames KT1 2DN	Surrey Wildlife Trust School Lane Pirbright Woking GU24 0JN (as reputed leaseholder)	Surrey Wildlife Trust School Lane Pirbright Woking GU24 0JN British Telecommunications plc 81 Newgate Street London EC1A 7AJ (in respect of underground telecommunications cables)	NONE
2/13	Temporary possession and use of 7,811 square metres, or thereabouts, of woodland situated to the west of Orchard Cottage and to the south east of Battleston Hill, in the Borough of Guildford, designated as Common Land Appears on Sheet 2	Surrey County Council c/o Head of Legal Services County Hall Penrhyn Road Kingston upon Thames KT1 2DN	Surrey Wildlife Trust School Lane Pirbright Woking GU24 0JN (as reputed leaseholder)	Surrey Wildlife Trust School Lane Pirbright Woking GU24 0JN	NONE





			CATEGORY 1		CATEGORY 2
(1) Number on Plan	(2) Extent, description and situation of land or right to be acquired	(3) Owners or reputed owners	(4) Lessees, tenants, reputed lessees or reputed tenants	(5) Occupiers	(6) Other persons with interests
2/13a	Acquisition of rights over and temporary possession and use of 664 square metres, or thereabouts, of woodland situated to the west of Orchard Cottage and to the south east of Battleston Hill, in the Borough of Guildford, designated as Common Land Appears on Sheet 2	Surrey County Council c/o Head of Legal Services County Hall Penrhyn Road Kingston upon Thames KT1 2DN	Surrey Wildlife Trust School Lane Pirbright Woking GU24 0JN (as reputed leaseholder)	Surrey Wildlife Trust School Lane Pirbright Woking GU24 0JN	NONE
2/14	Acquisition of rights over and temporary possession and use of 11 square metres, or thereabouts, of public adopted highway (Elm Lane) situated to the south east of Battleston Hill and to the west of Ockham Village Green, in the Borough of Guildford Appears on Sheet 2	Unknown Surrey County Council c/o Head of Legal Services County Hall Penrhyn Road Kingston upon Thames KT1 2DN (in respect of subsoil fronting land situated to the south east of Battleston Hill and to the west of Orchard Cottage, Woking) Surrey County Council c/o Head of Legal Services County Hall Penrhyn Road Kingston upon Thames KT1 2DN (as highway authority)	NONE	British Telecommunications plc 81 Newgate Street London EC1A 7AJ (in respect of underground telecommunications cables) Surrey County Council c/o Head of Legal Services County Hall Penrhyn Road Kingston upon Thames KT1 2DN (as highway authority)	NONE



			CATEGORY 1		CATEGORY 2
(1) Number on Plan	(2) Extent, description and situation of land or right to be acquired	(3) Owners or reputed owners	(4) Lessees, tenants, reputed lessees or reputed tenants	(5) Occupiers	(6) Other persons with interests
2/14a	Acquisition of rights over and temporary possession and use of 27 square metres, or thereabouts, of public adopted highway (Elm Lane) situated to the south east of Battleston Hill and to the west of Ockham Village Green, in the Borough of Guildford Appears on Sheet 2	Unknown Surrey County Council c/o Head of Legal Services County Hall Penrhyn Road Kingston upon Thames KT1 2DN (in respect of subsoil fronting land situated to the south east of Battleston Hill and to the west of Orchard Cottage, Woking) Surrey County Council c/o Head of Legal Services County Hall Penrhyn Road Kingston upon Thames KT1 2DN (as highway authority)	NONE	British Telecommunications plc 81 Newgate Street London EC1A 7AJ (in respect of underground telecommunications cables) Surrey County Council c/o Head of Legal Services County Hall Penrhyn Road Kingston upon Thames KT1 2DN (as highway authority)	NONE
2/14b	Acquisition of rights over and temporary possession and use of 100 square metres, or thereabouts, of public adopted highway (Elm Lane) situated to the south east of Battleston Hill and to the west of Ockham Village Green, in the Borough of Guildford Appears on Sheet 2	Unknown Surrey County Council c/o Head of Legal Services County Hall Penrhyn Road Kingston upon Thames KT1 2DN (in respect of subsoil fronting land situated to the south east of Battleston Hill and to the west of Orchard Cottage, Woking) Surrey County Council c/o Head of Legal Services County Hall Penrhyn Road Kingston upon Thames KT1 2DN (as highway authority)	NONE	British Telecommunications plc 81 Newgate Street London EC1A 7AJ (in respect of underground telecommunications cables) Surrey County Council c/o Head of Legal Services County Hall Penrhyn Road Kingston upon Thames KT1 2DN (as highway authority)	NONE
2/15	NUMBER NOT USED	NUMBER NOT USED	NUMBER NOT USED	NUMBER NOT USED	NUMBER NOT USED



			CATEGORY 1		CATEGORY 2
(1) Number on Plan	(2) Extent, description and situation of land or right to be acquired	(3) Owners or reputed owners	(4) Lessees, tenants, reputed lessees or reputed tenants	(5) Occupiers	(6) Other persons with interests
2/16	All interests and rights in 161 square metres, or thereabouts, of public adopted highway (Elm Lane) situated to the south east of Battleston Hill and to the west of Ockham Village Green, in the Borough of Guildford Appears on Sheet 2	Unknown Highways England Company Limited Bridge House 1 Walnut Tree Close Guildford GU1 4LZ (in respect of subsoil fronting land situated to the east of Battleston Hill and to the west of Ockham Village Green) Surrey County Council c/o Head of Legal Services County Hall Penrhyn Road Kingston upon Thames KT1 2DN (in respect of subsoil fronting land situated to the south east of Battleston Hill and to the west of Orchard Cottage, Woking) Surrey County Council c/o Head of Legal Services County Hall Penrhyn Road Kingston upon Thames KT1 2DN (as highway authority)	NONE	British Telecommunications plc 81 Newgate Street London EC1A 7AJ (in respect of underground telecommunications cables) Surrey County Council c/o Head of Legal Services County Hall Penrhyn Road Kingston upon Thames KT1 2DN (as highway authority)	NONE





			CATEGORY 1		CATEGORY 2
(1) Number on Plan	(2) Extent, description and situation of land or right to be acquired	(3) Owners or reputed owners	(4) Lessees, tenants, reputed lessees or reputed tenants	(5) Occupiers	(6) Other persons with interests
2/17	All interests and rights in 8,177 square metres, or thereabouts, of woodland situated to the west of Orchard Cottage and to the south of Battleston Hill, in the Borough of Guildford, designated as Common Land Appears on Sheet 2	Surrey County Council c/o Head of Legal Services County Hall Penrhyn Road Kingston upon Thames KT1 2DN	Surrey Wildlife Trust School Lane Pirbright Woking GU24 0JN (as reputed leaseholder)	Surrey Wildlife Trust School Lane Pirbright Woking GU24 0JN Affinity Water Limited Tamblin Way Hatfield AL10 9EZ (in respect of underground water mains) British Telecommunications plc 81 Newgate Street London EC1A 7AJ (in respect of underground telecommunications cables)	NONE



		CATEGORY 1 CATEGORY 2				
(1) Number on Plan	(2) Extent, description and situation of land or right to be acquired	(3) Owners or reputed owners	(4) Lessees, tenants, reputed lessees or reputed tenants	(5) Occupiers	(6) Other persons with interests	
2/17a	All interests and rights in 4 square metres, or thereabouts, of woodland situated to the west of Orchard Cottage and to the south west of Battleston Hill, in the Borough of Guildford, designated as Common Land Appears on Sheet 2	Highways England Company Limited Bridge House 1 Walnut Tree Close Guildford GU1 4LZ (in respect of unregistered highway land)	NONE	British Telecommunications plc 81 Newgate Street London EC1A 7AJ (in respect of underground telecommunications cables) Mark Jeremy Orton KPMG LLP One Snowhill Snow Hill Queensway Birmingham B4 6GH (in respect of national roads telecommunications services) (as liquidator to GeneSYS Telecommunications Limited) Nicholas James Timpson KPMG LLP One Snowhill Snow Hill Queensway Birmingham B4 6GH (in respect of national roads telecommunications services) (as liquidator to GeneSYS Telecommunications services) (as liquidator to GeneSYS Telecommunications Limited) Highways England Company Limited Bridge House 1 Walnut Tree Close Guildford GU1 4LZ (as highway authority)	NONE	



		CATEGORY 1 CATEGORY 2				
(1) Number on Plan	(2) Extent, description and situation of land or right to be acquired	(3) Owners or reputed owners	(4) Lessees, tenants, reputed lessees or reputed tenants	(5) Occupiers	(6) Other persons with interests	
2/17b	All interests and rights in 2 square metres, or thereabouts, of woodland situated to the west of Orchard Cottage and to the south west of Battleston Hill, in the Borough of Guildford, designated as Open Space Appears on Sheet 2	Highways England Company Limited Bridge House 1 Walnut Tree Close Guildford GU1 4LZ (in respect of unregistered highway land)	NONE	British Telecommunications plc 81 Newgate Street London EC1A 7AJ (in respect of underground telecommunications cables) Mark Jeremy Orton KPMG LLP One Snowhill Snow Hill Queensway Birmingham B4 6GH (in respect of national roads telecommunications services) (as liquidator to GeneSYS Telecommunications Limited) Nicholas James Timpson KPMG LLP One Snowhill Snow Hill Queensway Birmingham B4 6GH (in respect of national roads telecommunications services) (as liquidator to GeneSYS Telecommunications services) (as liquidator to GeneSYS Telecommunications Limited) Highways England Company Limited Bridge House 1 Walnut Tree Close Guildford GU1 4LZ (as highway authority)	NONE	



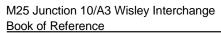
			CATEGORY 2		
(1) Number on Plan	(2) Extent, description and situation of land or right to be acquired	(3) Owners or reputed owners	(4) Lessees, tenants, reputed lessees or reputed tenants	(5) Occupiers	(6) Other persons with interests
2/18	All interest and rights in 254 square metres, or thereabouts, of scrubland under footbridge situated to the north west of Orchard Cottage and to the south east of Battleston Hill, in the Borough of Guildford, designated as Common Land Appears on Sheet 2	Highways England Company Limited Bridge House 1 Walnut Tree Close Guildford GU1 4LZ	NONE	British Telecommunications plc 81 Newgate Street London EC1A 7AJ (in respect of underground telecommunications cables) Mark Jeremy Orton KPMG LLP One Snowhill Snow Hill Queensway Birmingham B4 6GH (in respect of national roads telecommunications services) (as liquidator to GeneSYS Telecommunications Limited) Nicholas James Timpson KPMG LLP One Snowhill Snow Hill Queensway Birmingham B4 6GH (in respect of national roads telecommunications services) (as liquidator to GeneSYS Telecommunications services) (as liquidator to GeneSYS Telecommunications Limited) Highways England Company Limited Bridge House 1 Walnut Tree Close Guildford GU1 4LZ (as highway authority)	NONE



			CATEGORY 2		
(1) Number on Plan	(2) Extent, description and situation of land or right to be acquired	(3) Owners or reputed owners	(4) Lessees, tenants, reputed lessees or reputed tenants	(5) Occupiers	(6) Other persons with interests
2/19	All interests and rights in 72 square metres, or thereabouts, of scrubland under footbridge situated to the north west of Orchard Cottage and to the south east of Battleston Hill, in the Borough of Guildford Appears on Sheet 2	Highways England Company Limited Bridge House 1 Walnut Tree Close Guildford GU1 4LZ	NONE	British Telecommunications plc 81 Newgate Street London EC1A 7AJ (in respect of underground telecommunications cables) Mark Jeremy Orton KPMG LLP One Snowhill Snow Hill Queensway Birmingham B4 6GH (in respect of national roads telecommunications services) (as liquidator to GeneSYS Telecommunications Limited) Nicholas James Timpson KPMG LLP One Snowhill Snow Hill Queensway Birmingham B4 6GH (in respect of national roads telecommunications services) (as liquidator to GeneSYS Telecommunications services) (as liquidator to GeneSYS Telecommunications Limited) Highways England Company Limited Bridge House 1 Walnut Tree Close Guildford GU1 4LZ (as highway authority)	NONE



			CATEGORY 1		CATEGORY 2
(1) Number on Plan	(2) Extent, description and situation of land or right to be acquired	(3) Owners or reputed owners	(4) Lessees, tenants, reputed lessees or reputed tenants	(5) Occupiers	(6) Other persons with interests
2/20	All interests and rights in 6,613 square metres, or thereabouts, of woodland and drain situated to the south east of Battleston Hill and to the west of Ockham Village Green, in the Borough of Guildford, designated as Common Land Appears on Sheets 2 and 3	Surrey County Council c/o Head of Legal Services County Hall Penrhyn Road Kingston upon Thames KT1 2DN	Surrey Wildlife Trust School Lane Pirbright Woking GU24 0JN (as reputed leaseholder)	Surrey Wildlife Trust School Lane Pirbright Woking GU24 0JN South Eastern Power Networks plc Newington House 237 Southwark Bridge Road London SE1 6NP (in respect of underground electricity distribution cables)	NONE
2/20a	All interests and rights in 354 square metres, or thereabouts, of woodland and drain situated to the east of Battleston Hill and to the west of Ockham Village Green, in the Borough of Guildford Appears on Sheets 2 and 3	Surrey County Council c/o Head of Legal Services County Hall Penrhyn Road Kingston upon Thames KT1 2DN	Surrey Wildlife Trust School Lane Pirbright Woking GU24 0JN (as reputed leaseholder)	Surrey Wildlife Trust School Lane Pirbright Woking GU24 0JN South Eastern Power Networks plc Newington House 237 Southwark Bridge Road London SE1 6NP (in respect of underground electricity distribution cables) Southern Gas Networks plc St. Lawrence House Station Approach Horley RH6 9HJ (in respect of underground gas mains)	NONE





			CATEGORY 2		
(1) Number on Plan	(2) Extent, description and situation of land or right to be acquired	(3) Owners or reputed owners	(4) Lessees, tenants, reputed lessees or reputed tenants	(5) Occupiers	(6) Other persons with interests
2/21	Temporary possession and use of 54 square metres, or thereabouts, of woodland situated to the south of Battleston Hill and to the north west of Orchard Cottage, in the Borough of Guildford, designated as a registered park and garden and Common Land Appears on Sheet 2	The Royal Horticultural Society 80 Vincent Square London SW1P 2PE	NONE	The Royal Horticultural Society 80 Vincent Square London SW1P 2PE Affinity Water Limited Tamblin Way Hatfield AL10 9EZ (in respect of underground water mains)	Unknown (see Part 2 for a description) Unknown (see Part 2 for a description)
2/21a	Temporary possession and use of 12 square metres, or thereabouts, of woodland situated to the south of Battleston Hill and to the north west of Orchard Cottage, in the Borough of Guildford, designated as a registered park and garden and Common Land Appears on Sheet 2	Highways England Company Limited Bridge House 1 Walnut Tree Close Guildford GU1 4LZ	NONE	Highways England Company Limited Bridge House 1 Walnut Tree Close Guildford GU1 4LZ	The Royal Horticultural Society 80 Vincent Square London SW1P 2PE (see Part 2 for a description) Unknown (see Part 2 for a description)
2/22	NUMBER NOT USED	NUMBER NOT USED	NUMBER NOT USED	NUMBER NOT USED	NUMBER NOT USED
2/23	NUMBER NOT USED	NUMBER NOT USED	NUMBER NOT USED	NUMBER NOT USED	NUMBER NOT USED
2/24	NUMBER NOT USED	NUMBER NOT USED	NUMBER NOT USED	NUMBER NOT USED	NUMBER NOT USED
2/25	NUMBER NOT USED	NUMBER NOT USED	NUMBER NOT USED	NUMBER NOT USED	NUMBER NOT USED



			CATEGORY 1		CATEGORY 2
(1) Number on Plan	(2) Extent, description and situation of land or right to be acquired	(3) Owners or reputed owners	(4) Lessees, tenants, reputed lessees or reputed tenants	(5) Occupiers	(6) Other persons with interests
2/26	Temporary possession and use of 55 square metres, or thereabouts, of public adopted highway (Wisley Lane) situated to the east of Battleston Hill and to the north west of Orchard Cottage, in the Borough of Guildford Appears on Sheet 2	Highways England Company Limited Bridge House 1 Walnut Tree Close Guildford GU1 4LZ Surrey County Council c/o Head of Legal Services County Hall Penrhyn Road Kingston upon Thames KT1 2DN (as highway authority)	NONE	British Telecommunications plc 81 Newgate Street London EC1A 7AJ (in respect of underground telecommunications cables) Surrey County Council c/o Head of Legal Services County Hall Penrhyn Road Kingston upon Thames KT1 2DN (as highway authority)	The Royal Horticultural Society 80 Vincent Square London SW1P 2PE (see Part 2 for a description)
2/27	All interests and rights in 7,871 square metres, or thereabouts, of private road, public footbridge, public footpath (FP 7) and woodland situated to the east of Battleston Hill and to the north west of Orchard Cottage, in the Borough of Guildford Appears on Sheets 2 and 20	The Royal Horticultural Society 80 Vincent Square London SW1P 2PE	NONE	The Royal Horticultural Society 80 Vincent Square London SW1P 2PE Surrey County Council c/o Head of Legal Services County Hall Penrhyn Road Kingston upon Thames KT1 2DN (in respect of public footpath (FP 7)) British Telecommunications plc 81 Newgate Street London EC1A 7AJ (in respect of underground telecommunications cables) South Eastern Power Networks plc Newington House 237 Southwark Bridge Road London SE1 6NP (in respect of underground electricity distribution cables)	South Eastern Power Networks plc Newington House 237 Southwark Bridge Road London SE1 6NP (see Part 2 for a description) Unknown (see Part 2 for a description)



			CATEGORY 1		CATEGORY 2
(1) Number on Plan	(2) Extent, description and situation of land or right to be acquired	(3) Owners or reputed owners	(4) Lessees, tenants, reputed lessees or reputed tenants	(5) Occupiers	(6) Other persons with interests
2/27a	Temporary possession and use of 558 square metres, or thereabouts, of private road, woodland, public footpath (FP 7) and overhead telecommunications lines situated to the east of Battleston Hill and to the north west of Orchard Cottage, in the Borough of Guildford Appears on Sheet 2	The Royal Horticultural Society 80 Vincent Square London SW1P 2PE	NONE	The Royal Horticultural Society 80 Vincent Square London SW1P 2PE Surrey County Council c/o Head of Legal Services County Hall Penrhyn Road Kingston upon Thames KT1 2DN (in respect of public footpath (FP 7)) British Telecommunications plc 81 Newgate Street London EC1A 7AJ (in respect of underground telecommunications cables) South Eastern Power Networks plc Newington House 237 Southwark Bridge Road London SE1 6NP (in respect of underground electricity distribution cables) British Telecommunications plc 81 Newgate Street London EC1A 7AJ (in respect of overhead telecommunication lines)	South Eastern Power Networks plc Newington House 237 Southwark Bridge Road London SE1 6NP (see Part 2 for a description) Unknown (see Part 2 for a description)
2/27b	All interests and rights in 606 square metres, or thereabouts, of public footbridge and woodland situated to the east of Battleston Hill and to the north west of Orchard Cottage, in the Borough of Guildford Appears on Sheet 2	The Royal Horticultural Society 80 Vincent Square London SW1P 2PE	NONE	The Royal Horticultural Society 80 Vincent Square London SW1P 2PE	Unknown (see Part 2 for a description) Unknown (see Part 2 for a description)



			CATEGORY 2		
(1) Number on Plan	(2) Extent, description and situation of land or right to be acquired	(3) Owners or reputed owners	(4) Lessees, tenants, reputed lessees or reputed tenants	(5) Occupiers	(6) Other persons with interests
2/28	Temporary possession and use of 6,424 square metres, or thereabouts, of private road, public footpath (FP 7), woodland and overhead telecommunication lines situated to the north east of Battleston Hill and to the east of Aberconway Cottage, in the Borough of Guildford Appears on Sheets 2 and 20	The Royal Horticultural Society 80 Vincent Square London SW1P 2PE	NONE	The Royal Horticultural Society 80 Vincent Square London SW1P 2PE Surrey County Council c/o Head of Legal Services County Hall Penrhyn Road Kingston upon Thames KT1 2DN (in respect of public footpath (FP 7)) British Telecommunications plc 81 Newgate Street London EC1A 7AJ (in respect of underground telecommunications cables) South Eastern Power Networks plc Newington House 237 Southwark Bridge Road London SE1 6NP (in respect of underground electricity distribution cables) British Telecommunications plc 81 Newgate Street London EC1A 7AJ (in respect of overhead telecommunication lines)	South Eastern Power Networks plc Newington House 237 Southwark Bridge Road London SE1 6NP (see Part 2 for a description) Unknown (see Part 2 for a description)



			CATEGORY 1		CATEGORY 2
(1) Number on Plan	(2) Extent, description and situation of land or right to be acquired	(3) Owners or reputed owners	(4) Lessees, tenants, reputed lessees or reputed tenants	(5) Occupiers	(6) Other persons with interests
2/28a	Acquisition of rights over and temporary possession and use of 380 square metres, or thereabouts, of woodland situated to the north of Battleston Hill and to the south east of Aberconway Cottage, in the Borough of Guildford Appears on Sheets 2 and 20	The Royal Horticultural Society 80 Vincent Square London SW1P 2PE	NONE	The Royal Horticultural Society 80 Vincent Square London SW1P 2PE British Telecommunications plc 81 Newgate Street London EC1A 7AJ (in respect of underground telecommunications cables) South Eastern Power Networks plc Newington House 237 Southwark Bridge Road London SE1 6NP (in respect of underground electricity distribution cables)	South Eastern Power Networks plc Newington House 237 Southwark Bridge Road London SE1 6NP (see Part 2 for a description) Unknown (see Part 2 for a description)
2/28b	Temporary possession and use of 458 square metres, or thereabouts, of woodland situated to the north of Battleston Hill and to the south east of Aberconway Cottage, in the Borough of Guildford Appears on Sheets 2 and 20	The Royal Horticultural Society 80 Vincent Square London SW1P 2PE	NONE	The Royal Horticultural Society 80 Vincent Square London SW1P 2PE South Eastern Power Networks plc Newington House 237 Southwark Bridge Road London SE1 6NP (in respect of underground electricity distribution cables)	South Eastern Power Networks plc Newington House 237 Southwark Bridge Road London SE1 6NP (see Part 2 for a description) Unknown (see Part 2 for a description) Unknown (see Part 2 for a description) Unknown (see Part 2 for a description)



			CATEGORY 1		CATEGORY 2
(1) Number on Plan	(2) Extent, description and situation of land or right to be acquired	(3) Owners or reputed owners	(4) Lessees, tenants, reputed lessees or reputed tenants	(5) Occupiers	(6) Other persons with interests
2/28c	Acquisition of rights over and temporary possession and use of 536 square metres, or thereabouts, of woodland and public footpath (FP 7) situated to the north of Battleston Hill and to the south east of Aberconway Cottage, in the Borough of Guildford Appears on Sheets 2 and 20	The Royal Horticultural Society 80 Vincent Square London SW1P 2PE	NONE	The Royal Horticultural Society 80 Vincent Square London SW1P 2PE Surrey County Council c/o Head of Legal Services County Hall Penrhyn Road Kingston upon Thames KT1 2DN (in respect of public footpath (FP 7)) British Telecommunications plc 81 Newgate Street London EC1A 7AJ (in respect of underground telecommunications cables) South Eastern Power Networks plc Newington House 237 Southwark Bridge Road London SE1 6NP (in respect of underground electricity distribution cables)	South Eastern Power Networks plc Newington House 237 Southwark Bridge Road London SE1 6NP (see Part 2 for a description) Unknown (see Part 2 for a description)
2/29	All interests and rights in 373 square metres, or thereabouts, of woodland and public bridleway (BW 8) situated to the north of Battleston Hill and to the south east of Aberconway House, in the Borough of Guildford, designated as a Site of Special Scientific Interest and Common Land Appears on Sheets 2 and 20	Surrey County Council c/o Head of Legal Services County Hall Penrhyn Road Kingston upon Thames KT1 2DN	Surrey Wildlife Trust School Lane Pirbright Woking GU24 0JN (as reputed leaseholder)	Surrey Wildlife Trust School Lane Pirbright Woking GU24 0JN (as reputed occupier) Surrey County Council c/o Head of Legal Services County Hall Penrhyn Road Kingston upon Thames KT1 2DN (in respect of public bridleway (BW 8))	Unknown (see Part 2 for a description)



		CATEGORY 1			CATEGORY 2
(1) Number on Plan	(2) Extent, description and situation of land or right to be acquired	(3) Owners or reputed owners	(4) Lessees, tenants, reputed lessees or reputed tenants	(5) Occupiers	(6) Other persons with interests
2/30	Temporary possession and use of 834 square metres, or thereabouts, of public adopted highway (Wisley Lane) and overhead telecommunication lines situated to the east of Battleston Hill and to the north west of Ockham Village Green, in the Borough of Guildford Appears on Sheet 2	Unknown Surrey County Council c/o Head of Legal Services County Hall Penrhyn Road Kingston upon Thames KT1 2DN (in respect of subsoil fronting land situated to the east of Battleston Hill and to the west of Ockham Village Green) The Royal Horticultural Society 80 Vincent Square London SW1P 2PE (in respect of subsoil fronting land situated to the east of The Royal Horticultural Society's Gardens and to the north west of Ockham Village Green, Woking) Surrey County Council c/o Head of Legal Services County Hall Penrhyn Road Kingston upon Thames KT1 2DN (as highway authority)	NONE	British Telecommunications plc 81 Newgate Street London EC1A 7AJ (in respect of underground telecommunications cables) South Eastern Power Networks plc Newington House 237 Southwark Bridge Road London SE1 6NP (in respect of underground electricity distribution cables) British Telecommunications plc 81 Newgate Street London EC1A 7AJ (in respect of overhead telecommunication lines) Surrey County Council c/o Head of Legal Services County Hall Penrhyn Road Kingston upon Thames KT1 2DN (as highway authority)	NONE



			CATEGORY 1		CATEGORY 2
(1) Number on Plan	(2) Extent, description and situation of land or right to be acquired	(3) Owners or reputed owners	(4) Lessees, tenants, reputed lessees or reputed tenants	(5) Occupiers	(6) Other persons with interests
2/30a	All interests and rights in 895 square metres, or thereabouts, of public adopted highway (Wisley Lane) and public bridleway (BW 8) situated to the north east of Battleston Hill and to the north west of Ockham Village Green, in the Borough of Guildford Appears on Sheets 2 and 20	Unknown Surrey County Council c/o Head of Legal Services County Hall Penrhyn Road Kingston upon Thames KT1 2DN (in respect of subsoil fronting land situated to the east of Battleston Hill and to the west of Ockham Village Green) The Royal Horticultural Society 80 Vincent Square London SW1P 2PE (in respect of subsoil fronting land situated to the east of The Royal Horticultural Society's Gardens and to the north west of Ockham Village Green, Woking) Surrey County Council c/o Head of Legal Services County Hall Penrhyn Road Kingston upon Thames KT1 2DN (as highway authority)	NONE	Surrey County Council c/o Head of Legal Services County Hall Penrhyn Road Kingston upon Thames KT1 2DN (in respect of public bridleway (BW 8)) Surrey County Council c/o Head of Legal Services County Hall Penrhyn Road Kingston upon Thames KT1 2DN (as highway authority)	NONE



			CATEGORY 1	CATEGORY 1	
(1) Number on Plan	(2) Extent, description and situation of land or right to be acquired	(3) Owners or reputed owners	(4) Lessees, tenants, reputed lessees or reputed tenants	(5) Occupiers	(6) Other persons with interests
2/31	Temporary possession and use of 14 square metres, or thereabouts, of public adopted highway (Wisley Lane) situated to the east of Battleston Hill and to the west of Ockham Village Green, in the Borough of Guildford Appears on Sheet 2	Unknown Surrey County Council c/o Head of Legal Services County Hall Penrhyn Road Kingston upon Thames KT1 2DN (in respect of subsoil fronting land situated to the east of Battleston Hill and to the west of Ockham Village Green) Surrey County Council c/o Head of Legal Services County Hall Penrhyn Road Kingston upon Thames KT1 2DN (as highway authority)	NONE	Surrey County Council c/o Head of Legal Services County Hall Penrhyn Road Kingston upon Thames KT1 2DN (as highway authority)	NONE
2/32	Temporary possession and use of 3 square metres, or thereabouts, of public adopted highway (Wisley Lane) situated to the east of Battleston Hill and to the north west of Ockham Village Green, in the Borough of Guildford Appears on Sheet 2	Surrey County Council c/o Head of Legal Services County Hall Penrhyn Road Kingston upon Thames KT1 2DN	NONE	Surrey County Council c/o Head of Legal Services County Hall Penrhyn Road Kingston upon Thames KT1 2DN (as highway authority)	Unknown (see Part 2 for a description)



			CATEGORY 1		CATEGORY 2
(1) Number on Plan	(2) Extent, description and situation of land or right to be acquired	(3) Owners or reputed owners	(4) Lessees, tenants, reputed lessees or reputed tenants	(5) Occupiers	(6) Other persons with interests
2/33	Temporary possession and use of 249 square metres, or thereabouts, of woodland situated to the east of Battleston Hill and to the north west of Ockham Village Green, in the Borough of Guildford, designated as a Site of Special Scientific Interest and Common Land Appears on Sheets 2 and 3	Surrey County Council c/o Head of Legal Services County Hall Penrhyn Road Kingston upon Thames KT1 2DN	Surrey Wildlife Trust School Lane Pirbright Woking GU24 0JN (as reputed leaseholder)	Surrey Wildlife Trust School Lane Pirbright Woking GU24 0JN (as reputed occupier) British Telecommunications plc 81 Newgate Street London EC1A 7AJ (in respect of underground telecommunications cables) South Eastern Power Networks plc Newington House 237 Southwark Bridge Road London SE1 6NP (in respect of underground electricity distribution cables)	Unknown (see Part 2 for a description)
2/34	NUMBER NOT USED	NUMBER NOT USED	NUMBER NOT USED	NUMBER NOT USED	NUMBER NOT USED
2/35	All interest and rights in 4,614 square metres, or thereabouts, of public adopted highway (Portsmouth Road (A3)), telecommunications mast, electricity substation, public footpath (FP 9) and shelter situated to the north of Orchard Cottage and to the east of Battleston Hill, in the Borough of Guildford, designated as a Site of Special Scientific Interest and Common Land Appears on Sheets 2 and 3	Highways England Company Limited Bridge House 1 Walnut Tree Close Guildford GU1 4LZ (excluding mines and minerals) Unknown (in respect of mines and minerals)	Surrey Wildlife Trust School Lane Pirbright Woking GU24 0JN (as reputed leaseholder)	Cornerstone Telecommunications Infrastructure Limited Hive 2 1530 Arlington Business Park Theale Reading RG7 4SA (in respect of telecommunications mast) Mobile Broadband Network Limited Sixth Floor Thames Tower Station Road Reading RG1 1LX (in respect of telecommunications mast)	Unknown (see Part 2 for a description)



			CATEGORY 2		
(1) Number on Plan	(2) Extent, description and situation of land or right to be acquired	(3) Owners or reputed owners	(4) Lessees, tenants, reputed lessees or reputed tenants	(5) Occupiers	(6) Other persons with interests
2/35 (cont'd)				South Eastern Power Networks plc Newington House 237 Southwark Bridge Road London SE1 6NP (in respect of electrical apparatus) South Eastern Power Networks plc Newington House 237 Southwark Bridge Road London SE1 6NP (in respect of electricity substation) Surrey County Council c/o Head of Legal Services County Hall Penrhyn Road Kingston upon Thames KT1 2DN (in respect of public footpath (FP 9)) Vodafone Limited Vodafone House The Connection Newbury RG14 2FN (in respect of telecommunications mast) Affinity Water Limited Tamblin Way Hatfield AL10 9EZ (in respect of underground water mains) British Telecommunications plc 81 Newgate Street London EC1A 7AJ (in respect of underground telecommunications cables)	



		CATEGORY 1 CATEGORY 2				
(1) Number on Plan	(2) Extent, description and situation of land or right to be acquired	(3) Owners or reputed owners	(4) Lessees, tenants, reputed lessees or reputed tenants	(5) Occupiers	(6) Other persons with interests	
2/35 (cont'd)				South Eastern Power Networks plc Newington House 237 Southwark Bridge Road London SE1 6NP (in respect of underground electricity distribution cables) Mark Jeremy Orton KPMG LLP One Snowhill Snow Hill Queensway Birmingham B4 6GH (in respect of national roads telecommunications services) (as liquidator to GeneSYS Telecommunications Limited) Nicholas James Timpson KPMG LLP One Snowhill Snow Hill Queensway Birmingham B4 6GH (in respect of national roads telecommunications services) (as liquidator to GeneSYS Telecommunications Limited) Highways England Company Limited Bridge House 1 Walnut Tree Close Guildford GU1 4LZ (as highway authority)		



		CATEGORY 1 CATEGORY 2				
(1) Number on Plan	(2) Extent, description and situation of land or right to be acquired	(3) Owners or reputed owners	(4) Lessees, tenants, reputed lessees or reputed tenants	(5) Occupiers	(6) Other persons with interests	
2/36	Acquisition of rights over and temporary possession and use of 6,908 square metres, or thereabouts, of woodland, public footpath (FP 9), public bridleway (BW 8) and overhead telecommunication lines situated to the to the north of Ockham Village Green, in the Borough of Guildford, designated as a Site of Special Scientific Interest and Common Land Appears on Sheets 2, 3 and 20	Surrey County Council c/o Head of Legal Services County Hall Penrhyn Road Kingston upon Thames KT1 2DN	Surrey Wildlife Trust School Lane Pirbright Woking GU24 0JN (as reputed leaseholder)	Surrey County Council c/o Head of Legal Services County Hall Penrhyn Road Kingston upon Thames KT1 2DN (in respect of public footpath (FP 9)) Surrey Wildlife Trust School Lane Pirbright Woking GU24 0JN (as reputed occupier) British Telecommunications plc 81 Newgate Street London EC1A 7AJ (in respect of overhead telecommunication lines) Surrey County Council c/o Head of Legal Services County Hall Penrhyn Road Kingston upon Thames KT1 2DN (in respect of public bridleway (BW 8))	Unknown (see Part 2 for a description)	
2/37	NUMBER NOT USED	NUMBER NOT USED	NUMBER NOT USED	NUMBER NOT USED	NUMBER NOT USED	
2/38	All interests and rights in 15,122 square metres, or thereabouts, of public adopted highway (Portsmouth Road (A3)), public footpath (FP 9) and drain situated to the east of Battleston Hill and to the north west of Ockham Village Green, in the Borough of Guildford Appears on Sheets 2 and 3	Highways England Company Limited Bridge House 1 Walnut Tree Close Guildford GU1 4LZ (excluding mines and minerals)	NONE	Surrey County Council c/o Head of Legal Services County Hall Penrhyn Road Kingston upon Thames KT1 2DN (in respect of public footpath (FP 9))	Unknown (see Part 2 for a description)	



			CATEGORY 1		CATEGORY 2
(1) Number on Plan	(2) Extent, description and situation of land or right to be acquired	(3) Owners or reputed owners	(4) Lessees, tenants, reputed lessees or reputed tenants	(5) Occupiers	(6) Other persons with interests
2/38 (cont'd)		Unknown (in respect of mines and minerals)		Affinity Water Limited Tamblin Way Hatfield AL10 9EZ (in respect of underground water mains) British Telecommunications plc 81 Newgate Street London EC1A 7AJ (in respect of underground telecommunications cables) South Eastern Power Networks plc Newington House 237 Southwark Bridge Road London SE1 6NP (in respect of underground electricity distribution cables) Mark Jeremy Orton KPMG LLP One Snowhill Snow Hill Queensway Birmingham B4 6GH (in respect of national roads telecommunications services) (as liquidator to GeneSYS Telecommunications Limited) Nicholas James Timpson KPMG LLP One Snowhill Snow Hill Queensway Birmingham B4 6GH (in respect of national roads telecommunications Limited)	



		CATEGORY 1 CATEGORY 2			
(1) Number on Plan	(2) Extent, description and situation of land or right to be acquired	(3) Owners or reputed owners	(4) Lessees, tenants, reputed lessees or reputed tenants	(5) Occupiers	(6) Other persons with interests
2/38 (cont'd)				Highways England Company Limited Bridge House 1 Walnut Tree Close Guildford GU1 4LZ (as highway authority)	
3/1	NUMBER NOT USED	NUMBER NOT USED	NUMBER NOT USED	NUMBER NOT USED	NUMBER NOT USED
3/2	NUMBER NOT USED	NUMBER NOT USED	NUMBER NOT USED	NUMBER NOT USED	NUMBER NOT USED
3/3	Temporary possession and use of 277 square metres, or thereabouts, of woodland situated to the north west of Ockham Village Green and to the south west of Bolder Mere, in the Borough of Guildford, designated as a Site of Special Scientific Interest and Common Land Appears on Sheet 3	Surrey County Council c/o Head of Legal Services County Hall Penrhyn Road Kingston upon Thames KT1 2DN	Surrey Wildlife Trust School Lane Pirbright Woking GU24 0JN (as reputed leaseholder)	Surrey Wildlife Trust School Lane Pirbright Woking GU24 0JN (as reputed occupier) South Eastern Power Networks plc Newington House 237 Southwark Bridge Road London SE1 6NP (in respect of underground electricity distribution cables)	Unknown (see Part 2 for a description)
3/3a	Acquisition of rights over and temporary possession and use of 13 square metres, or thereabouts, of woodland situated to the north west of Ockham Village Green and to the west of Bolder Mere, in the Borough of Guildford, designated as a Site of Special Scientific Interest and Common Land Appears on Sheet 3	Surrey County Council c/o Head of Legal Services County Hall Penrhyn Road Kingston upon Thames KT1 2DN	Surrey Wildlife Trust School Lane Pirbright Woking GU24 0JN (as reputed leaseholder)	Surrey Wildlife Trust School Lane Pirbright Woking GU24 0JN (as reputed occupier)	Unknown (see Part 2 for a description)




			CATEGORY 1		CATEGORY 2
(1) Number on Plan	(2) Extent, description and situation of land or right to be acquired	(3) Owners or reputed owners	(4) Lessees, tenants, reputed lessees or reputed tenants	(5) Occupiers	(6) Other persons with interests
3/3b	Acquisition of rights over and temporary possession and use of 44 square metres, or thereabouts, of woodland situated to the north west of Ockham Village Green and to the west of Bolder Mere, in the Borough of Guildford, designated as a Site of Special Scientific Interest and Common Land Appears on Sheet 3	Surrey County Council c/o Head of Legal Services County Hall Penrhyn Road Kingston upon Thames KT1 2DN	Surrey Wildlife Trust School Lane Pirbright Woking GU24 0JN (as reputed leaseholder)	Surrey Wildlife Trust School Lane Pirbright Woking GU24 0JN (as reputed occupier) South Eastern Power Networks plc Newington House 237 Southwark Bridge Road London SE1 6NP (in respect of underground electricity distribution cables)	Unknown (see Part 2 for a description)
3/3c	Temporary possession and use of 65 square metres, or thereabouts, of woodland situated to the east of Battleston Hill and to the north west of Ockham Village Green, in the Borough of Guildford, designated as a Site of Special Scientific Interest and Common Land Appears on Sheet 3	Surrey County Council c/o Head of Legal Services County Hall Penrhyn Road Kingston upon Thames KT1 2DN	Surrey Wildlife Trust School Lane Pirbright Woking GU24 0JN (as reputed leaseholder)	Surrey Wildlife Trust School Lane Pirbright Woking GU24 0JN (as reputed occupier) South Eastern Power Networks plc Newington House 237 Southwark Bridge Road London SE1 6NP (in respect of underground electricity distribution cables)	Unknown (see Part 2 for a description)
3/3d	Acquisition of rights over and temporary possession and use of 43 square metres, or thereabouts, of woodland situated to the north of Ockham Village Green and to the south west of Hut Hill Cottage, in the Borough of Guildford, designated as a Site of Special Scientific Interest and Common Land Appears on Sheet 3	Surrey County Council c/o Head of Legal Services County Hall Penrhyn Road Kingston upon Thames KT1 2DN	Surrey Wildlife Trust School Lane Pirbright Woking GU24 0JN (as reputed leaseholder)	Surrey Wildlife Trust School Lane Pirbright Woking GU24 0JN (as reputed occupier)	Unknown (see Part 2 for a description)
3/4	NUMBER NOT USED	NUMBER NOT USED	NUMBER NOT USED	NUMBER NOT USED	NUMBER NOT USED
3/5	NUMBER NOT USED	NUMBER NOT USED	NUMBER NOT USED	NUMBER NOT USED	NUMBER NOT USED



			CATEGORY 1		CATEGORY 2
(1) Number on Plan	(2) Extent, description and situation of land or right to be acquired	(3) Owners or reputed owners	(4) Lessees, tenants, reputed lessees or reputed tenants	(5) Occupiers	(6) Other persons with interests
3/6	NUMBER NOT USED	NUMBER NOT USED	NUMBER NOT USED	NUMBER NOT USED	NUMBER NOT USED
3/7	Temporary possession and use of 1,353 square metres, or thereabouts, of woodland situated to the north west of Ockham Village Green and to the south west of Bolder Mere, in the Borough of Guildford, designated as a Site of Special Scientific Interest and Common Land Appears on Sheet 3	Surrey County Council c/o Head of Legal Services County Hall Penrhyn Road Kingston upon Thames KT1 2DN	Surrey Wildlife Trust School Lane Pirbright Woking GU24 0JN (as reputed leaseholder)	Surrey Wildlife Trust School Lane Pirbright Woking GU24 0JN (as reputed occupier) South Eastern Power Networks plc Newington House 237 Southwark Bridge Road London SE1 6NP (in respect of underground electricity distribution cables)	Unknown (see Part 2 for a description)
3/8	All interests and rights in 551 square metres, or thereabouts, of grassland, woodland and public footpath (FP 9) situated to the north west of Ockham Village Green and to the west of Bolder Mere, in the Borough of Guildford, designated as a Site of Special Scientific Interest and Common Land Appears on Sheet 3	Surrey County Council c/o Head of Legal Services County Hall Penrhyn Road Kingston upon Thames KT1 2DN	Surrey Wildlife Trust School Lane Pirbright Woking GU24 0JN (as reputed leaseholder)	Surrey County Council c/o Head of Legal Services County Hall Penrhyn Road Kingston upon Thames KT1 2DN (in respect of public footpath (FP 9)) Surrey Wildlife Trust School Lane Pirbright Woking GU24 0JN (as reputed occupier) South Eastern Power Networks plc Newington House 237 Southwark Bridge Road London SE1 6NP (in respect of underground electricity distribution cables)	Unknown (see Part 2 for a description)



			CATEGORY 1		CATEGORY 2
(1) Number on	(2) Extent, description and situation of	(3) Owners or reputed owners	(4) Lessees, tenants, reputed	(5) Occupiers	(6) Other persons with interests
Plan	land or right to be acquired	•	lessees or reputed tenants	·	•
3/9	Acquisition of rights over and temporary possession and use of 44,615 square metres, or thereabouts, of woodland, public footpath (FP 9), drains and private track situated to the north west of Ockham Village Green and to the south west of Hut Hill Cottage, in the Borough of Guildford, designated as a Site of Special Scientific Interest and Common Land Appears on Sheets 3 and 20	Surrey County Council c/o Head of Legal Services County Hall Penrhyn Road Kingston upon Thames KT1 2DN	Surrey Wildlife Trust School Lane Pirbright Woking GU24 0JN (as reputed leaseholder)	Surrey County Council c/o Head of Legal Services County Hall Penrhyn Road Kingston upon Thames KT1 2DN (in respect of public footpath (FP 9)) Surrey Wildlife Trust School Lane Pirbright Woking GU24 0JN (as reputed occupier)	Unknown (see Part 2 for a description)
3/10	All interests and rights in 13,447 square metres, or thereabouts, of public adopted highway (Portsmouth Road (A3)) and woodland situated to the north of Ockham Village Green and to the west of Bolder Mere, in the Borough of Guildford Appears on Sheets 3 and 4	Highways England Company Limited Bridge House 1 Walnut Tree Close Guildford GU1 4LZ	NONE	South Eastern Power Networks plc Newington House 237 Southwark Bridge Road London SE1 6NP (in respect of electrical apparatus) British Telecommunications plc 81 Newgate Street London EC1A 7AJ (in respect of underground telecommunications cables) South Eastern Power Networks plc Newington House 237 Southwark Bridge Road London SE1 6NP (in respect of underground electricity distribution cables) Southern Gas Networks plc St. Lawrence House Station Approach Horley RH6 9HJ (in respect of underground gas mains)	Unknown (see Part 2 for a description)





		CATEGORY 1			CATEGORY 2
(1) Number on Plan	(2) Extent, description and situation of land or right to be acquired	(3) Owners or reputed owners	(4) Lessees, tenants, reputed lessees or reputed tenants	(5) Occupiers	(6) Other persons with interests
3/10 (cont'd)				Mark Jeremy Orton KPMG LLP One Snowhill Snow Hill Queensway Birmingham B4 6GH (in respect of national roads telecommunications services) (as liquidator to GeneSYS Telecommunications Limited) Nicholas James Timpson KPMG LLP One Snowhill Snow Hill Queensway Birmingham B4 6GH (in respect of national roads telecommunications services) (as liquidator to GeneSYS Telecommunications Limited) Highways England Company Limited Bridge House 1 Walnut Tree Close Guildford GU1 4LZ (as highway authority)	



			CATEGORY 1		CATEGORY 2
(1) Number on Plan	(2) Extent, description and situation of land or right to be acquired	(3) Owners or reputed owners	(4) Lessees, tenants, reputed lessees or reputed tenants	(5) Occupiers	(6) Other persons with interests
3/11	All interests and rights in 858 square metres, or thereabouts, of woodland situated to the north west of Ockham Village Green and to the south west of Bolder Mere, in the Borough of Guildford, designated as a Site of Special Scientific Interest and Open Space Appears on Sheet 3	Highways England Company Limited Bridge House 1 Walnut Tree Close Guildford GU1 4LZ	NONE	Mark Jeremy Orton KPMG LLP One Snowhill Snow Hill Queensway Birmingham B4 6GH (in respect of national roads telecommunications services) (as liquidator to GeneSYS Telecommunications Limited) Nicholas James Timpson KPMG LLP One Snowhill Snow Hill Queensway Birmingham B4 6GH (in respect of national roads telecommunications services) (as liquidator to GeneSYS Telecommunications Limited) Highways England Company Limited Bridge House 1 Walnut Tree Close Guildford GU1 4LZ (as highway authority)	Unknown (see Part 2 for a description)
3/12	All interests and rights in 2,241 square metres, or thereabouts, of woodland and track situated to the north west of Ockham Village Green and to the south west of Bolder Mere, in the Borough of Guildford, designated as a Site of Special Scientific Interest and Open Space Appears on Sheet 3	Surrey County Council c/o Head of Legal Services County Hall Penrhyn Road Kingston upon Thames KT1 2DN	Surrey Wildlife Trust School Lane Pirbright Woking GU24 0JN (as reputed leaseholder)	Surrey Wildlife Trust School Lane Pirbright Woking GU24 0JN	NONE





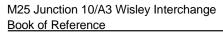
			CATEGORY 1		CATEGORY 2
(1) Number on Plan	(2) Extent, description and situation of land or right to be acquired	(3) Owners or reputed owners	(4) Lessees, tenants, reputed lessees or reputed tenants	(5) Occupiers	(6) Other persons with interests
3/13	Acquisition of rights over and temporary possession and use of 112,855 square metres, or thereabouts, of woodland, public footpath (FP 14), track and drain situated to the north of Ockham Village Green and to the south of Bolder Mere, in the Borough of Guildford, designated as a Site of Special Scientific Interest and Open Space Appears on Sheets 3, 4, 24 and 25	Surrey County Council c/o Head of Legal Services County Hall Penrhyn Road Kingston upon Thames KT1 2DN	Surrey Wildlife Trust School Lane Pirbright Woking GU24 0JN (as reputed leaseholder)	Surrey Wildlife Trust School Lane Pirbright Woking GU24 0JN Surrey County Council c/o Head of Legal Services County Hall Penrhyn Road Kingston upon Thames KT1 2DN (in respect of public footpath (FP 14))	NONE
3/13a	Temporary possession and use of 204 square metres, or thereabouts, of woodland situated to the north of Elm Lane and to the north west of Ockham Village Green, in the Borough of Guildford, designated as Common Land Appears on Sheet 3	Surrey County Council c/o Head of Legal Services County Hall Penrhyn Road Kingston upon Thames KT1 2DN	Surrey Wildlife Trust School Lane Pirbright Woking GU24 0JN (as reputed leaseholder)	Surrey Wildlife Trust School Lane Pirbright Woking GU24 0JN	NONE
3/14	NUMBER NOT USED	NUMBER NOT USED	NUMBER NOT USED	NUMBER NOT USED	NUMBER NOT USED



		CATEGORY 1			CATEGORY 2
(1) Number on Plan	(2) Extent, description and situation of land or right to be acquired	(3) Owners or reputed owners	(4) Lessees, tenants, reputed lessees or reputed tenants	(5) Occupiers	(6) Other persons with interests
3/15	All interests and rights in 122 square metres, or thereabouts, of woodland situated to the north of Ockham Village Green and to the south west of Bolder Mere, in the Borough of Guildford Appears on Sheet 3	Highways England Company Limited Bridge House 1 Walnut Tree Close Guildford GU1 4LZ	NONE	Mark Jeremy Orton KPMG LLP One Snowhill Snow Hill Queensway Birmingham B4 6GH (in respect of national roads telecommunications services) (as liquidator to GeneSYS Telecommunications Limited) Nicholas James Timpson KPMG LLP One Snowhill Snow Hill Queensway Birmingham B4 6GH (in respect of national roads telecommunications services) (as liquidator to GeneSYS Telecommunications Limited) Highways England Company Limited Bridge House 1 Walnut Tree Close Guildford GU1 4LZ (as highway authority)	Unknown (see Part 2 for a description)
3/16	Acquisition of rights over and temporary possession and use of 822 square metres, or thereabouts, of woodland and public footpath (FP 14) situated to the north of Ockham Village Green and to the south west of Bolder Mere, in the Borough of Guildford designated as a Site of Special Scientific Interest and Open Space Appears on Sheet 3	Surrey County Council c/o Head of Legal Services County Hall Penrhyn Road Kingston upon Thames KT1 2DN	Surrey Wildlife Trust School Lane Pirbright Woking GU24 0JN (as reputed leaseholder)	Surrey Wildlife Trust School Lane Pirbright Woking GU24 0JN Surrey County Council c/o Head of Legal Services County Hall Penrhyn Road Kingston upon Thames KT1 2DN (in respect of public footpath (FP 14))	NONE



			CATEGORY 1		CATEGORY 2
(1) Number on Plan	(2) Extent, description and situation of land or right to be acquired	(3) Owners or reputed owners	(4) Lessees, tenants, reputed lessees or reputed tenants	(5) Occupiers	(6) Other persons with interests
3/17	All interests and rights in 101 square metres, or thereabouts, of woodland situated to the north of Ockham Village Green and to the south west of Bolder Mere, in the Borough of Guildford designated as a Site of Special Scientific Interest and Open Space Appears on Sheet 3	Surrey County Council c/o Head of Legal Services County Hall Penrhyn Road Kingston upon Thames KT1 2DN	Surrey Wildlife Trust School Lane Pirbright Woking GU24 0JN (as reputed leaseholder)	Surrey Wildlife Trust School Lane Pirbright Woking GU24 0JN	NONE
3/18	NUMBER NOT USED	NUMBER NOT USED	NUMBER NOT USED	NUMBER NOT USED	NUMBER NOT USED
3/19	Acquisition of rights over and temporary possession and use of 1,380 square metres, or thereabouts, of woodland, footbridge, public footpath (FP 14) and lake (Bolder Mere) situated to the north east of Ockham Village Green and to the south of Hut Hill Cottage, in the Borough of Guildford, designated as a Site of Special Scientific Interest and public Open Space Appears on Sheets 3 and 4	Surrey County Council c/o Head of Legal Services County Hall Penrhyn Road Kingston upon Thames KT1 2DN	Surrey Wildlife Trust School Lane Pirbright Woking GU24 0JN (as reputed leaseholder)	Surrey County Council c/o Head of Legal Services County Hall Penrhyn Road Kingston upon Thames KT1 2DN (in respect of public footpath (FP 14)) Surrey Wildlife Trust School Lane Pirbright Woking GU24 0JN (as reputed occupier)	NONE
3/19a	Acquisition of rights over and temporary possession and use of 13,335 square metres, or thereabouts, of woodland and lake (Bolder Mere) situated to the north east of Ockham Village Green and to the south of Hut Hill Cottage, in the Borough of Guildford, designated as a Site of Special Scientific Interest and Open Space Appears on Sheets 3, 4, 24 and 25	Surrey County Council c/o Head of Legal Services County Hall Penrhyn Road Kingston upon Thames KT1 2DN	Surrey Wildlife Trust School Lane Pirbright Woking GU24 0JN (as reputed leaseholder)	Surrey Wildlife Trust School Lane Pirbright Woking GU24 0JN	NONE





			CATEGORY 1		CATEGORY 2
(1) Number on Plan	(2) Extent, description and situation of land or right to be acquired	(3) Owners or reputed owners	(4) Lessees, tenants, reputed lessees or reputed tenants	(5) Occupiers	(6) Other persons with interests
3/19b	Temporary possession and use of 2,488 square metres, or thereabouts, of woodland, footbridge, public footpath (FP 14) and lake (Bolder Mere) situated to the north east of Ockham Village Green and to the south west of Hut Hill Cottage, in the Borough of Guildford, designated as a Site of Special Scientific Interest and Open Space Appears on Sheet 3	Surrey County Council c/o Head of Legal Services County Hall Penrhyn Road Kingston upon Thames KT1 2DN	Surrey Wildlife Trust School Lane Pirbright Woking GU24 0JN (as reputed leaseholder)	Surrey Wildlife Trust School Lane Pirbright Woking GU24 0JN Surrey County Council c/o Head of Legal Services County Hall Penrhyn Road Kingston upon Thames KT1 2DN (in respect of public footpath (FP 14))	NONE
3/20	NUMBER NOT USED	NUMBER NOT USED	NUMBER NOT USED	NUMBER NOT USED	NUMBER NOT USED
3/21	All interests and rights in 794 square metres, or thereabouts, of wooded area, lake (Bolder Mere) and public footpath (FP 14) situated to the south west of Hut Hill and to the north east of Ockham Village Green, in the Borough of Guildford, designated as a Site of Special Scientific Interest and Open Space Appears on Sheets 3 and 4	Surrey County Council c/o Head of Legal Services County Hall Penrhyn Road Kingston upon Thames KT1 2DN	Surrey Wildlife Trust School Lane Pirbright Woking GU24 0JN (as reputed leaseholder)	Surrey Wildlife Trust School Lane Pirbright Woking GU24 0JN Surrey County Council c/o Head of Legal Services County Hall Penrhyn Road Kingston upon Thames KT1 2DN (in respect of public footpath (FP 14))	NONE



			CATEGORY 1		CATEGORY 2
(1) Number on Plan	(2) Extent, description and situation of land or right to be acquired	(3) Owners or reputed owners	(4) Lessees, tenants, reputed lessees or reputed tenants	(5) Occupiers	(6) Other persons with interests
3/22	All interests and rights in 644 square metres, or thereabouts, of wooded area, lake (Bolder Mere) and public footpath (FP 14) situated to the south west of Hut Hill and to the north east of Ockham Village Green, in the Borough of Guildford, designated as a Site of Special Scientific Interest and Open Space Appears on Sheets 3 and 4	Highways England Company Limited Bridge House 1 Walnut Tree Close Guildford GU1 4LZ	NONE	Surrey Wildlife Trust School Lane Pirbright Woking GU24 0JN Surrey County Council c/o Head of Legal Services County Hall Penrhyn Road Kingston upon Thames KT1 2DN (in respect of public footpath (FP 14)) Mark Jeremy Orton KPMG LLP One Snowhill Snow Hill Queensway Birmingham B4 6GH (in respect of national roads telecommunications services) (as liquidator to GeneSYS Telecommunications Limited) Nicholas James Timpson KPMG LLP One Snowhill Snow Hill Queensway Birmingham B4 6GH (in respect of national roads telecommunications Limited) Richolas James Timpson KPMG LLP One Snowhill Snow Hill Queensway Birmingham B4 6GH (in respect of national roads telecommunications services) (as liquidator to GeneSYS Telecommunications Limited)	Unknown (see Part 2 for a description)



			CATEGORY 1		CATEGORY 2
(1) Number on	(2) Extent, description and situation of	(3)	(4)	(5)	(6)
Plan	land or right to be acquired	Owners or reputed owners	Lessees, tenants, reputed lessees or reputed tenants	Occupiers	Other persons with interests
3/23	All interests and rights in 5,309 square metres, or thereabouts, of woodland situated to the south west of Hut Hill Cottage and to the north west of Bolder Mere, in the Borough of Guildford, designated as a Site of Special Scientific Interest and Common Land Appears on Sheets 3 and 4	Surrey County Council c/o Head of Legal Services County Hall Penrhyn Road Kingston upon Thames KT1 2DN	NONE	Unknown Affinity Water Limited Tamblin Way Hatfield AL10 9EZ (in respect of underground water mains) British Telecommunications plc 81 Newgate Street London EC1A 7AJ (in respect of underground telecommunications cables) South Eastern Power Networks plc Newington House 237 Southwark Bridge Road London SE1 6NP (in respect of underground electricity distribution cables) Mark Jeremy Orton KPMG LLP One Snowhill Snow Hill Queensway Birmingham B4 6GH (in respect of national roads telecommunications Limited) Nicholas James Timpson KPMG LLP One Snowhill Snow Hill Queensway Birmingham B4 6GH (in respect of national roads telecommunications Limited) Nicholas James Timpson KPMG LLP One Snowhill Snow Hill Queensway Birmingham B4 6GH (in respect of national roads telecommunications services) (as liquidator to GeneSYS Telecommunications services) (as liquidator to GeneSYS Telecommunications Limited)	South Eastern Power Networks plc Newington House 237 Southwark Bridge Road London SE1 6NP (see Part 2 for a description) Unknown (see Part 2 for a description)

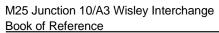


			CATEGORY 1		CATEGORY 2
(1) Number on Plan	(2) Extent, description and situation of land or right to be acquired	(3) Owners or reputed owners	(4) Lessees, tenants, reputed lessees or reputed tenants	(5) Occupiers	(6) Other persons with interests
3/24	Temporary possession and use of 483 square metres, or thereabouts, of woodland and public footpath (FP 9) situated to the west of Bolder Mere and to the north of Ockham Village Green, in the Borough of Guildford, designated as a Site of Special Scientific Interest and Common Land Appears on Sheet 3	Surrey County Council c/o Head of Legal Services County Hall Penrhyn Road Kingston upon Thames KT1 2DN	Surrey Wildlife Trust School Lane Pirbright Woking GU24 0JN (as reputed leaseholder)	Surrey County Council c/o Head of Legal Services County Hall Penrhyn Road Kingston upon Thames KT1 2DN (in respect of public footpath (FP 9)) Surrey Wildlife Trust School Lane Pirbright Woking GU24 0JN (as reputed occupier)	Unknown (see Part 2 for a description)
3/25	Acquisition of rights over and temporary possession and use of 16 square metres, or thereabouts, of woodland and drain situated to the west of Bolder Mere and to the north of Ockham Village Green, in the Borough of Guildford, designated as a Site of Special Scientific Interest and Common Land Appears on Sheet 3	Highways England Company Limited Bridge House 1 Walnut Tree Close Guildford GU1 4LZ (in respect of unregistered highway land)	NONE	Highways England Company Limited Bridge House 1 Walnut Tree Close Guildford GU1 4LZ	NONE
3/26	NUMBER NOT USED	NUMBER NOT USED	NUMBER NOT USED	NUMBER NOT USED	NUMBER NOT USED
3/26a	Acquisition of rights over and temporary possession and use of 61 square metres, or thereabouts, of woodland situated to the west of Bolder Mere and to the north of Ockham Village Green, in the Borough of Guildford, designated as a Site of Special Scientific Interest and Common Land Appears on Sheet 3	Surrey County Council c/o Head of Legal Services County Hall Penrhyn Road Kingston upon Thames KT1 2DN	Surrey Wildlife Trust School Lane Pirbright Woking GU24 0JN (as reputed leaseholder)	Surrey Wildlife Trust School Lane Pirbright Woking GU24 0JN (as reputed occupier)	Unknown (see Part 2 for a description)



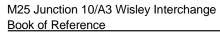


			CATEGORY 1		CATEGORY 2
(1) Number on Plan		(3) Owners or reputed owners	(4) Lessees, tenants, reputed lessees or reputed tenants	(5) Occupiers	(6) Other persons with interests
3/27	Acquisition of rights over and temporary possession and use of 47 square metres, or thereabouts, of woodland situated to the west of Bolder Mere and to the north of Ockham Village Green, in the Borough of Guildford, designated as a Site of Special Scientific Interest and Common Land Appears on Sheet 3	Highways England Company Limited Bridge House 1 Walnut Tree Close Guildford GU1 4LZ (in respect of unregistered highway land)	NONE	Highways England Company Limited Bridge House 1 Walnut Tree Close Guildford GU1 4LZ Mark Jeremy Orton KPMG LLP One Snowhill Snow Hill Queensway Birmingham B4 6GH (in respect of national roads telecommunications services) (as liquidator to GeneSYS Telecommunications Limited) Nicholas James Timpson KPMG LLP One Snowhill Snow Hill Queensway Birmingham B4 6GH (in respect of national roads telecommunications services) (as liquidator to GeneSYS Telecommunications Limited)	NONE





			CATEGORY 1		CATEGORY 2
(1) Number on Plan	(2) Extent, description and situation of land or right to be acquired	(3) Owners or reputed owners	(4) Lessees, tenants, reputed lessees or reputed tenants	(5) Occupiers	(6) Other persons with interests
3/28	All interest and rights in 19 square metres, or thereabouts, of woodland and drain situated to the west of Bolder Mere and to the north of Ockham Village Green, in the Borough of Guildford, designated as a Site of Special Scientific Interest and Common Land Appears on Sheet 3	Highways England Company Limited Bridge House 1 Walnut Tree Close Guildford GU1 4LZ (in respect of unregistered highway land)	NONE	Highways England Company Limited Bridge House 1 Walnut Tree Close Guildford GU1 4LZ Mark Jeremy Orton KPMG LLP One Snowhill Snow Hill Queensway Birmingham B4 6GH (in respect of national roads telecommunications services) (as liquidator to GeneSYS Telecommunications Limited) Nicholas James Timpson KPMG LLP One Snowhill Snow Hill Queensway Birmingham B4 6GH (in respect of national roads telecommunications services) (as liquidator to GeneSYS Telecommunications services) (as liquidator to GeneSYS Telecommunications Limited)	NONE





			CATEGORY 1		CATEGORY 2
(1) Number on Plan	(2) Extent, description and situation of land or right to be acquired	(3) Owners or reputed owners	(4) Lessees, tenants, reputed lessees or reputed tenants	(5) Occupiers	(6) Other persons with interests
3/29	All interests and rights in 18 square metres, or thereabouts, of woodland situated to the west of Bolder Mere and to the north of Ockham Village Green, in the Borough of Guildford, designated as a Site of Special Scientific Interest Appears on Sheet 3	Highways England Company Limited Bridge House 1 Walnut Tree Close Guildford GU1 4LZ (in respect of unregistered highway land)	NONE	Mark Jeremy Orton KPMG LLP One Snowhill Snow Hill Queensway Birmingham B4 6GH (in respect of national roads telecommunications services) (as liquidator to GeneSYS Telecommunications Limited) Nicholas James Timpson KPMG LLP One Snowhill Snow Hill Queensway Birmingham B4 6GH (in respect of national roads telecommunications services) (as liquidator to GeneSYS Telecommunications Limited) Highways England Company Limited Bridge House 1 Walnut Tree Close Guildford GU1 4LZ (as highway authority)	NONE





			CATEGORY 1		CATEGORY 2
(1) Number on Plan		(3) Owners or reputed owners	(4) Lessees, tenants, reputed lessees or reputed tenants	(5) Occupiers	(6) Other persons with interests
3/30	All interest and rights in 733 square metres, or thereabouts, of woodland situated to the north west of Bolder Mere and to the north of Ockham Village Green, in the Borough of Guildford, designated as a Site of Special Scientific Interest and Common Land Appears on Sheets 3 and 4	Highways England Company Limited Bridge House 1 Walnut Tree Close Guildford GU1 4LZ (in respect of unregistered highway land)	NONE	Highways England Company Limited Bridge House 1 Walnut Tree Close Guildford GU1 4LZ Affinity Water Limited Tamblin Way Hatfield AL10 9EZ (in respect of underground water mains) British Telecommunications plc 81 Newgate Street London EC1A 7AJ (in respect of underground telecommunications cables) South Eastern Power Networks plc Newington House 237 Southwark Bridge Road London SE1 6NP (in respect of underground electricity distribution cables)	NONE



		CATEGORY 1			CATEGORY 2
(1) Number on Plan	(2) Extent, description and situation of land or right to be acquired	(3) Owners or reputed owners	(4) Lessees, tenants, reputed lessees or reputed tenants	(5) Occupiers	(6) Other persons with interests
3/31	Acquisition of rights over and temporary possession and use of 13,411 square metres, or thereabouts, of woodland, scrubland, track, footbridge, public bridleway (BW 8) and public footpath (FP 4) situated to the east of Orchard Cottage and to the west of Hut Hill Cottage, in the Borough of Guildford, designated as a Site of Special Scientific Interest and Common Land Appears on Sheets 3, 4, 11, 20, 21 and 22	Surrey County Council c/o Head of Legal Services County Hall Penrhyn Road Kingston upon Thames KT1 2DN	Surrey Wildlife Trust School Lane Pirbright Woking GU24 0JN (as reputed leaseholder)	Surrey Wildlife Trust School Lane Pirbright Woking GU24 0JN (as reputed occupier) British Telecommunications plc 81 Newgate Street London EC1A 7AJ (in respect of underground telecommunications cables) Surrey County Council c/o Head of Legal Services County Hall Penrhyn Road Kingston upon Thames KT1 2DN (in respect of public bridleway (BW 8)) Surrey County Council c/o Head of Legal Services County Hall Penrhyn Road Kingston upon Thames KT1 2DN (in respect of public footpath (FP 4))	Unknown (see Part 2 for a description)
3/32	Acquisition of rights over and temporary possession and use of 1,456 square metres, or thereabouts, of woodland situated to the north west of Bolder Mere and to the south of Hut Hill Cottage, in the Borough of Guildford, designated as a Site of Special Scientific Interest and Common Land Appears on Sheets 3 and 4	Surrey County Council c/o Head of Legal Services County Hall Penrhyn Road Kingston upon Thames KT1 2DN	NONE	Unknown	South Eastern Power Networks plc Newington House 237 Southwark Bridge Road London SE1 6NP (see Part 2 for a description) Unknown (see Part 2 for a description)



			CATEGORY 1		CATEGORY 2
(1) Number on Plan	(2) Extent, description and situation of land or right to be acquired	(3) Owners or reputed owners	(4) Lessees, tenants, reputed lessees or reputed tenants	(5) Occupiers	(6) Other persons with interests
3/33	Temporary possession and use of 1,240 square metres, or thereabouts, of woodland situated to the north west of Bolder Mere and to the south west of Hut Hill Cottage, in the Borough of Guildford, designated as a Site of Special Scientific Interest and Common Land Appears on Sheets 3 and 4	Surrey County Council c/o Head of Legal Services County Hall Penrhyn Road Kingston upon Thames KT1 2DN	NONE	Unknown Mark Jeremy Orton KPMG LLP One Snowhill Snow Hill Queensway Birmingham B4 6GH (in respect of national roads telecommunications services) (as liquidator to GeneSYS Telecommunications Limited) Nicholas James Timpson KPMG LLP One Snowhill Snow Hill Queensway Birmingham B4 6GH (in respect of national roads telecommunications services) (as liquidator to GeneSYS Telecommunications Limited)	South Eastern Power Networks plc Newington House 237 Southwark Bridge Road London SE1 6NP (see Part 2 for a description) Unknown (see Part 2 for a description)
3/34	Temporary possession and use of 117 square metres, or thereabouts, of woodland situated to the north west of Bolder Mere and to the south west of Hut Hill Cottage, in the Borough of Guildford, designated as a Site of Special Scientific Interest and Common Land Appears on Sheets 3 and 4	Surrey County Council c/o Head of Legal Services County Hall Penrhyn Road Kingston upon Thames KT1 2DN	NONE	Unknown	South Eastern Power Networks plc Newington House 237 Southwark Bridge Road London SE1 6NP (see Part 2 for a description) Unknown (see Part 2 for a description)
3/35	NUMBER NOT USED	NUMBER NOT USED	NUMBER NOT USED	NUMBER NOT USED	NUMBER NOT USED
3/36	NUMBER NOT USED	NUMBER NOT USED	NUMBER NOT USED	NUMBER NOT USED	NUMBER NOT USED




			CATEGORY 1		CATEGORY 2
(1)	(2)	(3)	(4)	(5)	(6)
Number on Plan	Extent, description and situation of land or right to be acquired	Owners or reputed owners	Lessees, tenants, reputed lessees or reputed tenants	Occupiers	Other persons with interests
3/37	Acquisition of rights over and temporary possession and use of 43 square metres, or thereabouts, of woodland situated to the west of Bolder Mere and to the north of Ockham Village Green, in the Borough of Guildford, designated as a Site of Special Scientific Interest and Common Land Appears on Sheet 3	Surrey County Council c/o Head of Legal Services County Hall Penrhyn Road Kingston upon Thames KT1 2DN	NONE	Unknown Mark Jeremy Orton KPMG LLP One Snowhill Snow Hill Queensway Birmingham B4 6GH (in respect of national roads telecommunications services) (as liquidator to GeneSYS Telecommunications Limited) Nicholas James Timpson KPMG LLP One Snowhill Snow Hill Queensway Birmingham B4 6GH (in respect of national roads telecommunications services) (as liquidator to GeneSYS Telecommunications Limited)	South Eastern Power Networks plc Newington House 237 Southwark Bridge Road London SE1 6NP (see Part 2 for a description)
3/37a	Temporary possession and use of 32 square metres, or thereabouts, of woodland situated to the west of Bolder Mere and to the north of Ockham Village Green, in the Borough of Guildford, designated as a Site of Special Scientific Interest and Common Land Appears on Sheet 3	Surrey County Council c/o Head of Legal Services County Hall Penrhyn Road Kingston upon Thames KT1 2DN	NONE	Unknown Mark Jeremy Orton KPMG LLP One Snowhill Snow Hill Queensway Birmingham B4 6GH (in respect of national roads telecommunications services) (as liquidator to GeneSYS Telecommunications Limited) Nicholas James Timpson KPMG LLP One Snowhill Snow Hill Queensway Birmingham B4 6GH (in respect of national roads telecommunications services) (as liquidator to GeneSYS Telecommunications Limited)	South Eastern Power Networks plc Newington House 237 Southwark Bridge Road London SE1 6NP (see Part 2 for a description)



			CATEGORY 1		CATEGORY 2
(1) Number on Plan	(2) Extent, description and situation of land or right to be acquired	(3) Owners or reputed owners	(4) Lessees, tenants, reputed lessees or reputed tenants	(5) Occupiers	(6) Other persons with interests
4/1	Acquisition of rights over and temporary possession and use of 1,385 square metres, or thereabouts, of track and woodland situated to the west of Hut Hill and to the south of Pond Farm, in the Borough of Guildford, designated as a Site of Special Scientific Interest and Open Space Appears on Sheets 4 and 21	Surrey County Council c/o Head of Legal Services County Hall Penrhyn Road Kingston upon Thames KT1 2DN	Surrey Wildlife Trust School Lane Pirbright Woking GU24 0JN (as reputed leaseholder)	Surrey Wildlife Trust School Lane Pirbright Woking GU24 0JN	NONE
4/1a	All interests and rights in 14,902 square metres, or thereabouts, of public adopted highway (Portsmouth Road (A3)), wooded area and footbridge carrying public footpath (FP 17) situated to the east of Hut Hill and to the west of Currie's Clump, in the Borough of Guildford Appears on Sheet 4	Highways England Company Limited Bridge House 1 Walnut Tree Close Guildford GU1 4LZ	NONE	Surrey County Council c/o Head of Legal Services County Hall Penrhyn Road Kingston upon Thames KT1 2DN (in respect of public footpath (FP 17)) Affinity Water Limited Tamblin Way Hatfield AL10 9EZ (in respect of underground water mains) British Telecommunications plc 81 Newgate Street London EC1A 7AJ (in respect of underground telecommunications cables) South Eastern Power Networks plc Newington House 237 Southwark Bridge Road London SE1 6NP (in respect of underground electricity distribution cables)	Surrey County Council c/o Head of Legal Services County Hall Penrhyn Road Kingston upon Thames KT1 2DN (see Part 2 for a description) Unknown (see Part 2 for a description) Unknown (see Part 2 for a description)



		CATEGORY 1			CATEGORY 2
(1)	(2)	(3)	(4)	(5)	(6)
Number on Plan	Extent, description and situation of land or right to be acquired	Owners or reputed owners	Lessees, tenants, reputed	Occupiers	Other persons with interests
4/1a (cont'd)	and or right to be acquired		lessees or reputed tenants	Southern Gas Networks plc St. Lawrence House Station Approach Horley RH6 9HJ (in respect of underground gas mains) Mark Jeremy Orton KPMG LLP One Snowhill Snow Hill Queensway Birmingham B4 6GH (in respect of national roads telecommunications services) (as liquidator to GeneSYS Telecommunications Limited) Nicholas James Timpson KPMG LLP One Snowhill Snow Hill Queensway Birmingham B4 6GH (in respect of national roads telecommunications services) (as liquidator to GeneSYS Telecommunications services) (as liquidator to GeneSYS Telecommunications Limited) Highways England Company Limited Bridge House 1 Walnut Tree Close Guildford GU1 4LZ (as highway authority)	
4/2	NUMBER NOT USED	NUMBER NOT USED	NUMBER NOT USED	NUMBER NOT USED	NUMBER NOT USED

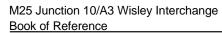




			CATEGORY 1		CATEGORY 2
(1) Number on Plan	(2) Extent, description and situation of land or right to be acquired	(3) Owners or reputed owners	(4) Lessees, tenants, reputed lessees or reputed tenants	(5) Occupiers	(6) Other persons with interests
4/3	Temporary possession and use of 1,295 square metres, or thereabouts, of wooded area situated to the south east of Hut Hill Cottage and to the north of Bolder Mere, in the Borough of Guildford, designated as a Site of Special Scientific Interest and Open Space Appears on Sheet 4	Surrey County Council c/o Head of Legal Services County Hall Penrhyn Road Kingston upon Thames KT1 2DN	Surrey Wildlife Trust School Lane Pirbright Woking GU24 0JN (as reputed leaseholder)	Surrey Wildlife Trust School Lane Pirbright Woking GU24 0JN	NONE
4/3a	Temporary possession and use of 98 square metres, or thereabouts, of wooded area situated to the south east of Hut Hill Cottage and to the south west of Currie's Clump, in the Borough of Guildford, designated as a Site of Special Scientific Interest and Common Land Appears on Sheet 4	Surrey County Council c/o Head of Legal Services County Hall Penrhyn Road Kingston upon Thames KT1 2DN	Surrey Wildlife Trust School Lane Pirbright Woking GU24 0JN (as reputed leaseholder)	Surrey Wildlife Trust School Lane Pirbright Woking GU24 0JN (as reputed occupier)	Unknown (see Part 2 for a description)
4/3b	Temporary possession and use of 437 square metres, or thereabouts, of wooded area situated to the south of Hut Hill Cottage and to the north west of Bolder Mere, in the Borough of Guildford, designated as a Site of Special Scientific Interest and Common Land Appears on Sheet 4	Surrey County Council c/o Head of Legal Services County Hall Penrhyn Road Kingston upon Thames KT1 2DN	NONE	Surrey Wildlife Trust School Lane Pirbright Woking GU24 0JN	NONE



			CATEGORY 1		CATEGORY 2
(1) Number on Plan	(2) Extent, description and situation of land or right to be acquired	(3) Owners or reputed owners	(4) Lessees, tenants, reputed lessees or reputed tenants	(5) Occupiers	(6) Other persons with interests
4/3c	Acquisition of rights over and temporary possession and use of 747 square metres, or thereabouts, of wooded area situated to the south of Hut Hill Cottage and to the north west of Bolder Mere, in the Borough of Guildford, designated as a Site of Special Scientific Interest and Common Land Appears on Sheet 4	Surrey County Council c/o Head of Legal Services County Hall Penrhyn Road Kingston upon Thames KT1 2DN	NONE	Unknown Mark Jeremy Orton KPMG LLP One Snowhill Snow Hill Queensway Birmingham B4 6GH (in respect of national roads telecommunications services) (as liquidator to GeneSYS Telecommunications Limited) Nicholas James Timpson KPMG LLP One Snowhill Snow Hill Queensway Birmingham B4 6GH (in respect of national roads telecommunications services) (as liquidator to GeneSYS Telecommunications Limited)	South Eastern Power Networks plc Newington House 237 Southwark Bridge Road London SE1 6NP (see Part 2 for a description) Unknown (see Part 2 for a description)
4/3d	Acquisition of rights over and temporary possession and use of 69 square metres, or thereabouts, of woodland situated to the south west of Hut Hill Cottage and to the north west of Bolder Mere, in the Borough of Guildford, designated as a Site of Special Scientific Interest and Common Land Appears on Sheet 4	Surrey County Council c/o Head of Legal Services County Hall Penrhyn Road Kingston upon Thames KT1 2DN	NONE	Unknown	South Eastern Power Networks plc Newington House 237 Southwark Bridge Road London SE1 6NP (see Part 2 for a description) Unknown (see Part 2 for a description)
4/4	Acquisition of rights over and temporary possession and use of 1,352 square metres, or thereabouts, of woodland situated to the south east of Hut Hill Cottage and to the north of Bolder Mere, in the Borough of Guildford, designated as a Site of Special Scientific Interest and Open Space Appears on Sheet 4	Surrey County Council c/o Head of Legal Services County Hall Penrhyn Road Kingston upon Thames KT1 2DN	Surrey Wildlife Trust School Lane Pirbright Woking GU24 0JN (as reputed leaseholder)	Surrey Wildlife Trust School Lane Pirbright Woking GU24 0JN	NONE





			CATEGORY 1		CATEGORY 2
(1) Number on Plan	(2) Extent, description and situation of land or right to be acquired	(3) Owners or reputed owners	(4) Lessees, tenants, reputed lessees or reputed tenants	(5) Occupiers	(6) Other persons with interests
4/4a	Acquisition of rights over and temporary possession and use of 152 square metres, or thereabouts, of wooded area situated to the south of Hut Hill Cottage and to the north west of Bolder Mere, in the Borough of Guildford, designated as a Site of Special Scientific Interest and Common Land Appears on Sheet 4	Surrey County Council c/o Head of Legal Services County Hall Penrhyn Road Kingston upon Thames KT1 2DN	NONE	Surrey Wildlife Trust School Lane Pirbright Woking GU24 0JN	NONE
4/4b	Acquisition of rights over and temporary possession and use of 44 square metres, or thereabouts, of woodland situated to the south west of Hut Hill Cottage and to the north west of Bolder Mere, in the Borough of Guildford, designated as a Site of Special Scientific Interest and Common Land Appears on Sheet 4	Surrey County Council c/o Head of Legal Services County Hall Penrhyn Road Kingston upon Thames KT1 2DN	NONE	Unknown	South Eastern Power Networks plc Newington House 237 Southwark Bridge Road London SE1 6NP (see Part 2 for a description) Unknown (see Part 2 for a description)
4/4c	Temporary possession and use of 477 square metres, or thereabouts, of woodland situated to the south west of Hut Hill Cottage and to the north west of Bolder Mere, in the Borough of Guildford, designated as a Site of Special Scientific Interest and Common Land Appears on Sheet 4	Surrey County Council c/o Head of Legal Services County Hall Penrhyn Road Kingston upon Thames KT1 2DN	NONE	Unknown	South Eastern Power Networks plc Newington House 237 Southwark Bridge Road London SE1 6NP (see Part 2 for a description) Unknown (see Part 2 for a description)




			CATEGORY 1		CATEGORY 2
(1) Number on Plan	(2) Extent, description and situation of land or right to be acquired	(3) Owners or reputed owners	(4) Lessees, tenants, reputed lessees or reputed tenants	(5) Occupiers	(6) Other persons with interests
4/5	All interests and rights in 291 square metres, or thereabouts, of wooded area situated to the south east of Hut Hill Cottage and to the north of Bolder Mere, in the Borough of Guildford, designated as a Site of Special Scientific Interest and Open Space Appears on Sheet 4	Surrey County Council c/o Head of Legal Services County Hall Penrhyn Road Kingston upon Thames KT1 2DN	Surrey Wildlife Trust School Lane Pirbright Woking GU24 0JN (as reputed leaseholder)	Surrey Wildlife Trust School Lane Pirbright Woking GU24 0JN Affinity Water Limited Tamblin Way Hatfield AL10 9EZ (in respect of underground water mains) South Eastern Power Networks plc Newington House 237 Southwark Bridge Road London SE1 6NP (in respect of underground electricity distribution cables)	NONE
4/5a	All interests and rights in 99 square metres, or thereabouts, of wooded area situated to the south of Hut Hill Cottage and to the north west of Bolder Mere, in the Borough of Guildford, designated as a Site of Special Scientific Interest and Common Land Appears on Sheet 4	Surrey County Council c/o Head of Legal Services County Hall Penrhyn Road Kingston upon Thames KT1 2DN	NONE	Surrey Wildlife Trust School Lane Pirbright Woking GU24 0JN Affinity Water Limited Tamblin Way Hatfield AL10 9EZ (in respect of underground water mains) South Eastern Power Networks plc Newington House 237 Southwark Bridge Road London SE1 6NP (in respect of underground electricity distribution cables)	NONE



		CATEGORY 1 CATEGORY 2			
(1) Number on Plan	(2) Extent, description and situation of land or right to be acquired	(3) Owners or reputed owners	(4) Lessees, tenants, reputed lessees or reputed tenants	(5) Occupiers	(6) Other persons with interests
4/6	All interests and rights in 522 square metres, or thereabouts, of woodland situated to the south east of Hut Hill Cottage and to the north of Bolder Mere, in the Borough of Guildford, designated as a Site of Special Scientific Interest and Open Space Appears on Sheet 4	Highways England Company Limited Bridge House 1 Walnut Tree Close Guildford GU1 4LZ	NONE	Affinity Water Limited Tamblin Way Hatfield AL10 9EZ (in respect of underground water mains) South Eastern Power Networks plc Newington House 237 Southwark Bridge Road London SE1 6NP (in respect of underground electricity distribution cables) Mark Jeremy Orton KPMG LLP One Snowhill Snow Hill Queensway Birmingham B4 6GH (in respect of national roads telecommunications services) (as liquidator to GeneSYS Telecommunications Limited) Nicholas James Timpson KPMG LLP One Snowhill Snow Hill Queensway Birmingham B4 6GH (in respect of national roads telecommunications services) (as liquidator to GeneSYS Telecommunications services) (as liquidator to GeneSYS Telecommunications Limited) Highways England Company Limited Bridge House 1 Walnut Tree Close Guildford GU1 4LZ (as highway authority)	Unknown (see Part 2 for a description)
4/7	NUMBER NOT USED	NUMBER NOT USED	NUMBER NOT USED	NUMBER NOT USED	NUMBER NOT USED



			CATEGORY 1		CATEGORY 2
(1)	(2)	(3)	(4)	(5)	(6)
Number on Plan	Extent, description and situation of land or right to be acquired	Owners or reputed owners	Lessees, tenants, reputed lessees or reputed tenants	Occupiers	Other persons with interests
4/8	All interests and rights in 602 square metres, or thereabouts, of woodland situated to the south east of Hut Hill Cottage and to the south west of Currie's Clump, in the Borough of Guildford, designated as a Site of Special Scientific Interest and Open Space Appears on Sheet 4	Surrey County Council c/o Head of Legal Services County Hall Penrhyn Road Kingston upon Thames KT1 2DN	Surrey Wildlife Trust School Lane Pirbright Woking GU24 0JN (as reputed leaseholder)	Surrey Wildlife Trust School Lane Pirbright Woking GU24 0JN Affinity Water Limited Tamblin Way Hatfield AL10 9EZ (in respect of underground water mains) South Eastern Power Networks plc Newington House 237 Southwark Bridge Road London SE1 6NP (in respect of underground electricity distribution cables)	NONE
4/9	All interests and rights in 138 square metres, or thereabouts, of woodland situated to the south east of Hut Hill Cottage and to the south west of Currie's Clump, in the Borough of Guildford, designated as a Site of Special Scientific Interest and Common Land Appears on Sheet 4	Surrey County Council c/o Head of Legal Services County Hall Penrhyn Road Kingston upon Thames KT1 2DN	Surrey Wildlife Trust School Lane Pirbright Woking GU24 0JN (as reputed leaseholder)	Surrey Wildlife Trust School Lane Pirbright Woking GU24 0JN Affinity Water Limited Tamblin Way Hatfield AL10 9EZ (in respect of underground water mains) South Eastern Power Networks plc Newington House 237 Southwark Bridge Road London SE1 6NP (in respect of underground electricity distribution cables)	Unknown (see Part 2 for a description)





			CATEGORY 1		CATEGORY 2
(1) Number on Plan	(2) Extent, description and situation of land or right to be acquired	(3) Owners or reputed owners	(4) Lessees, tenants, reputed lessees or reputed tenants	(5) Occupiers	(6) Other persons with interests
4/10	Acquisition of rights over and temporary possession and use of 221 square metres, or thereabouts, of woodland situated to the south east of Hut Hill and to the south west of Currie's Clump, in the Borough of Guildford, designated as a Site of Special Scientific Interest and Common Land Appears on Sheet 4	Surrey County Council c/o Head of Legal Services County Hall Penrhyn Road Kingston upon Thames KT1 2DN	Surrey Wildlife Trust School Lane Pirbright Woking GU24 0JN (as reputed leaseholder)	Surrey Wildlife Trust School Lane Pirbright Woking GU24 0JN (as reputed occupier)	Unknown (see Part 2 for a description)
4/11	NUMBER NOT USED	NUMBER NOT USED	NUMBER NOT USED	NUMBER NOT USED	NUMBER NOT USED
4/12	NUMBER NOT USED	NUMBER NOT USED	NUMBER NOT USED	NUMBER NOT USED	NUMBER NOT USED
4/13	All interests and rights in 1,336 square metres, or thereabouts, of woodland situated to the north of Bolder Mere and to the south east of Hut Hill, in the Borough of Guildford Appears on Sheet 4	Highways England Company Limited Bridge House 1 Walnut Tree Close Guildford GU1 4LZ (in respect of unregistered highway land)	NONE	British Telecommunications plc 81 Newgate Street London EC1A 7AJ (in respect of underground telecommunications cables) Highways England Company Limited Bridge House 1 Walnut Tree Close Guildford GU1 4LZ (as highway authority)	NONE
4/14	NUMBER NOT USED	NUMBER NOT USED	NUMBER NOT USED	NUMBER NOT USED	NUMBER NOT USED



			CATEGORY 1		CATEGORY 2
(1) Number on Plan	(2) Extent, description and situation of land or right to be acquired	(3) Owners or reputed owners	(4) Lessees, tenants, reputed lessees or reputed tenants	(5) Occupiers	(6) Other persons with interests
4/15	All interests and rights in 108 square metres, or thereabouts, of woodland situated to the north east of Bolder Mere and to the south east of Hut Hill, in the Borough of Guildford, designated as a Site of Special Scientific Interest and Open Space Appears on Sheet 4	Surrey County Council c/o Head of Legal Services County Hall Penrhyn Road Kingston upon Thames KT1 2DN	Surrey Wildlife Trust School Lane Pirbright Woking GU24 0JN (as reputed leaseholder)	Surrey Wildlife Trust School Lane Pirbright Woking GU24 0JN (as reputed occupier) British Telecommunications plc 81 Newgate Street London EC1A 7AJ (in respect of underground telecommunications cables)	NONE
4/15a	Acquisition of rights over and temporary possession and use of 2,055 square metres, or thereabouts, of woodland situated to the north east of Bolder Mere and to the south east of Hut Hill, in the Borough of Guildford, designated as a Site of Special Scientific Interest and Open Space Appears on Sheet 4	Surrey County Council c/o Head of Legal Services County Hall Penrhyn Road Kingston upon Thames KT1 2DN	Surrey Wildlife Trust School Lane Pirbright Woking GU24 0JN (as reputed leaseholder)	Surrey Wildlife Trust School Lane Pirbright Woking GU24 0JN (as reputed occupier)	NONE
4/15b	Temporary possession and use of 1,626 square metres, or thereabouts, of woodland situated to the north east of Ockham Village Green and to the south west of Currie's Clump, in the Borough of Guildford, designated as a Site of Special Scientific Interest and Open Space Appears on Sheet 4	Surrey County Council c/o Head of Legal Services County Hall Penrhyn Road Kingston upon Thames KT1 2DN	Surrey Wildlife Trust School Lane Pirbright Woking GU24 0JN (as reputed leaseholder)	Surrey Wildlife Trust School Lane Pirbright Woking GU24 0JN (as reputed occupier) British Telecommunications plc 81 Newgate Street London EC1A 7AJ (in respect of underground telecommunications cables)	NONE
4/16	NUMBER NOT USED	NUMBER NOT USED	NUMBER NOT USED	NUMBER NOT USED	NUMBER NOT USED



		CATEGORY 1 CATEGORY 2				
(1) Number on Plan	(2) Extent, description and situation of land or right to be acquired	(3) Owners or reputed owners	(4) Lessees, tenants, reputed lessees or reputed tenants	(5) Occupiers	(6) Other persons with interests	
4/17	All interests and rights in 506 square metres, or thereabouts, of woodland situated to the north east of Bolder Mere and to the south east of Hut Hill, in the Borough of Guildford, designated as a Site of Special Scientific Interest and Open Space Appears on Sheet 4	Surrey County Council c/o Head of Legal Services County Hall Penrhyn Road Kingston upon Thames KT1 2DN	Surrey Wildlife Trust School Lane Pirbright Woking GU24 0JN (as reputed leaseholder)	Surrey Wildlife Trust School Lane Pirbright Woking GU24 0JN (as reputed occupier) British Telecommunications plc 81 Newgate Street London EC1A 7AJ (in respect of underground telecommunications cables)	NONE	
4/18	All interests and rights in 87 square metres, or thereabouts, of public adopted highway (Old Lane) situated to the north east of Bolder Mere and to the south east of Hut Hill, in the Borough of Guildford, designated as a Site of Special Scientific Interest and Open Space Appears on Sheet 4	Unknown (in respect of subsoil fronting land situated to the north of Wilderness Cottage and to the east of Bolder Mere, Cobham) Surrey County Council c/o Head of Legal Services County Hall Penrhyn Road Kingston upon Thames KT1 2DN (as highway authority)	Surrey Wildlife Trust School Lane Pirbright Woking GU24 0JN (as reputed leaseholder)	Affinity Water Limited Tamblin Way Hatfield AL10 9EZ (in respect of underground water mains) Greene King Brewing and Retailing Limited Westgate Brewery Westgate Street Bury St. Edmunds IP33 1QT (in respect of an advertisement sign) (trading as The Black Swan at Ockham) Surrey County Council c/o Head of Legal Services County Hall Penrhyn Road Kingston upon Thames KT1 2DN (as highway authority)	NONE	



			CATEGORY 1		CATEGORY 2
(1) Number on Plan	(2) Extent, description and situation of land or right to be acquired	(3) Owners or reputed owners	(4) Lessees, tenants, reputed lessees or reputed tenants	(5) Occupiers	(6) Other persons with interests
4/18a	All interests and rights in 154 square metres, or thereabouts, of public adopted highway (Old Lane) situated to the north east of Bolder Mere and to the south east of Hut Hill, in the Borough of Guildford Appears on Sheet 4	Unknown (in respect of subsoil fronting land situated to the north of Wilderness Cottage and to the east of Bolder Mere, Cobham) Surrey County Council c/o Head of Legal Services County Hall Penrhyn Road Kingston upon Thames KT1 2DN (as highway authority)	NONE	Surrey County Council c/o Head of Legal Services County Hall Penrhyn Road Kingston upon Thames KT1 2DN (as highway authority)	NONE
4/19	Temporary possession and use of 464 square metres, or thereabouts, of public adopted highway (Old Lane) situated to the south west of Currie's Clump and to the south east of Hut Hill, in the Borough of Guildford Appears on Sheet 4	Unknown (in respect of subsoil fronting land situated to the north of Wilderness Cottage and to the east of Bolder Mere, Cobham) Surrey County Council c/o Head of Legal Services County Hall Penrhyn Road Kingston upon Thames KT1 2DN (as highway authority)	NONE	Affinity Water Limited Tamblin Way Hatfield AL10 9EZ (in respect of underground water mains) Surrey County Council c/o Head of Legal Services County Hall Penrhyn Road Kingston upon Thames KT1 2DN (as highway authority)	NONE



			CATEGORY 1		CATEGORY 2
(1) Number on Plan	(2) Extent, description and situation of land or right to be acquired	(3) Owners or reputed owners	(4) Lessees, tenants, reputed lessees or reputed tenants	(5) Occupiers	(6) Other persons with interests
4/20	Acquisition of rights over and temporary possession and use of 43 square metres, or thereabouts, of public adopted highway (Old Lane) situated to the south west of Currie's Clump and to the south east of Hut Hill, in the Borough of Guildford Appears on Sheet 4	Unknown (in respect of subsoil fronting land situated to the north of Wilderness Cottage and to the east of Bolder Mere, Cobham) Surrey County Council c/o Head of Legal Services County Hall Penrhyn Road Kingston upon Thames KT1 2DN (as highway authority)	NONE	Surrey County Council c/o Head of Legal Services County Hall Penrhyn Road Kingston upon Thames KT1 2DN (as highway authority)	NONE
4/21	Acquisition of rights over and temporary possession and use of 138,487 square metres, or thereabouts, of woodland, paths, private track, drain and public footpath (FP 17) situated to the north east of Bolder Mere and to the south west of breach Hill Wood, in the Borough of Guildford, designated as a Site of Special Scientific Interest and Open Space Appears on Sheets 4, 5, 13 and 25	Surrey County Council c/o Head of Legal Services County Hall Penrhyn Road Kingston upon Thames KT1 2DN	Surrey Wildlife Trust School Lane Pirbright Woking GU24 0JN (as reputed leaseholder)	Surrey County Council c/o Head of Legal Services County Hall Penrhyn Road Kingston upon Thames KT1 2DN (in respect of public footpath (FP 17)) Surrey Wildlife Trust School Lane Pirbright Woking GU24 0JN (as reputed occupier)	NONE
4/22	Temporary possession and use of 448 square metres, or thereabouts, of woodland situated to the west of Currie's Clump and to the east of Hut Hill, in the Borough of Guildford, designated as a Site of Special Scientific Interest and Open Space Appears on Sheet 4	Surrey County Council c/o Head of Legal Services County Hall Penrhyn Road Kingston upon Thames KT1 2DN	Surrey Wildlife Trust School Lane Pirbright Woking GU24 0JN (as reputed leaseholder)	Surrey Wildlife Trust School Lane Pirbright Woking GU24 0JN (as reputed occupier)	NONE



			CATEGORY 1		CATEGORY 2
(1) Number on Plan	(2) Extent, description and situation of land or right to be acquired	(3) Owners or reputed owners	(4) Lessees, tenants, reputed lessees or reputed tenants	(5) Occupiers	(6) Other persons with interests
4/22a	Temporary possession and use of 1,910 square metres, or thereabouts, of woodland and path situated to the south west of Currie's Clump and to the east of Hut Hill, in the Borough of Guildford, designated as a Site of Special Scientific Interest and Open Space Appears on Sheet 4	Surrey County Council c/o Head of Legal Services County Hall Penrhyn Road Kingston upon Thames KT1 2DN	Surrey Wildlife Trust School Lane Pirbright Woking GU24 0JN (as reputed leaseholder)	Surrey Wildlife Trust School Lane Pirbright Woking GU24 0JN (as reputed occupier)	NONE
4/22b	Acquisition of rights over and temporary possession and use 39 square metres, or thereabouts, of woodland situated to the south west of Currie's Clump and to the east of Hut Hill, in the Borough of Guildford, designated as a Site of Special Scientific Interest and Open Space Appears on Sheet 4	Surrey County Council c/o Head of Legal Services County Hall Penrhyn Road Kingston upon Thames KT1 2DN	Surrey Wildlife Trust School Lane Pirbright Woking GU24 0JN (as reputed leaseholder)	Surrey Wildlife Trust School Lane Pirbright Woking GU24 0JN (as reputed occupier)	NONE
4/23	Acquisition of rights over and temporary possession and use of 2,395 square metres, or thereabouts, of woodland, path and car park situated to the west of Currie's Clump and the east of Hut Hill, in the Borough of Guildford, designated as a Site of Special Scientific Interest and Open Space Appears on Sheet 4	Surrey County Council c/o Head of Legal Services County Hall Penrhyn Road Kingston upon Thames KT1 2DN	Surrey Wildlife Trust School Lane Pirbright Woking GU24 0JN (as reputed leaseholder)	Surrey Wildlife Trust School Lane Pirbright Woking GU24 0JN (as reputed occupier) British Telecommunications plc 81 Newgate Street London EC1A 7AJ (in respect of underground telecommunications cables) South Eastern Power Networks plc Newington House 237 Southwark Bridge Road London SE1 6NP (in respect of underground electricity distribution cables)	Ockham Bites Limited Ockham Bites Old Lane Cobham KT11 1NA (see Part 2 for a description)



			CATEGORY 1		CATEGORY 2
(1) Number on Plan	(2) Extent, description and situation of land or right to be acquired	(3) Owners or reputed owners	(4) Lessees, tenants, reputed lessees or reputed tenants	(5) Occupiers	(6) Other persons with interests
4/24	Temporary possession and use of 2,237 square metres, or thereabouts, of woodland, paths and car park situated to the south west of Currie's Clump and to the east of Hut Hill, in the Borough of Guildford, designated as Open Space Appears on Sheet 4	Surrey County Council c/o Head of Legal Services County Hall Penrhyn Road Kingston upon Thames KT1 2DN	Surrey Wildlife Trust School Lane Pirbright Woking GU24 0JN (as reputed leaseholder)	Surrey Wildlife Trust School Lane Pirbright Woking GU24 0JN (as reputed occupier)	Ockham Bites Limited Ockham Bites Old Lane Cobham KT11 1NA (see Part 2 for a description)
4/25	Temporary possession and use of 269 square metres, or thereabouts, of scrubland, disused accessway and telecommunications mast situated to the south west of Currie's Clump and to the east of Hut Hill, in the Borough of Guildford, designated as Open Space Appears on Sheet 4	Surrey County Council c/o Head of Legal Services County Hall Penrhyn Road Kingston upon Thames KT1 2DN	Surrey Wildlife Trust School Lane Pirbright Woking GU24 0JN (as reputed leaseholder) Cornerstone Telecommunications Infrastructure Limited Hive 2 1530 Arlington Business Park Theale Reading RG7 4SA (in respect of telecommunications mast) Vodafone Limited Vodafone House The Connection Newbury RG14 2FN (in respect of telecommunications mast)	Cornerstone Telecommunications Infrastructure Limited Hive 2 1530 Arlington Business Park Theale Reading RG7 4SA (in respect of telecommunications mast) Vodafone Limited Vodafone House The Connection Newbury RG14 2FN (in respect of telecommunications mast) Surrey Wildlife Trust School Lane Pirbright Woking GU24 0JN (as reputed occupier) British Telecommunications plc 81 Newgate Street London EC1A 7AJ (in respect of underground telecommunications cables) South Eastern Power Networks plc Newington House 237 Southwark Bridge Road London SE1 6NP (in respect of underground electricity distribution cables)	NONE



		CATEGORY 1 CATEGORY 2				
(1)	(2)	(3)	(4)	(5)	(6)	
Number on	Extent, description and situation of	Owners or reputed owners	Lessees, tenants, reputed	Occupiers	Other persons with interests	
Plan	land or right to be acquired		lessees or reputed tenants			
4/26	All interests and rights in 2,182 square metres, or thereabouts, of woodland, path, disused accessway and telecommunications mast situated to the west of Currie's Clump and to the east of Hut Hill Cottage, in the Borough of Guildford, designated as a Site of Special Scientific Interest and Open Space Appears on Sheet 4	Surrey County Council c/o Head of Legal Services County Hall Penrhyn Road Kingston upon Thames KT1 2DN	Surrey Wildlife Trust School Lane Pirbright Woking GU24 0JN (as reputed leaseholder) Cornerstone Telecommunications Infrastructure Limited Hive 2 1530 Arlington Business Park Theale Reading RG7 4SA (in respect of telecommunications mast) Vodafone Limited Vodafone House The Connection Newbury RG14 2FN (in respect of telecommunications mast)	Cornerstone Telecommunications Infrastructure Limited Hive 2 1530 Arlington Business Park Theale Reading RG7 4SA (in respect of telecommunications mast) Vodafone Limited Vodafone House The Connection Newbury RG14 2FN (in respect of telecommunications mast) Surrey Wildlife Trust School Lane Pirbright Woking GU24 0JN (as reputed occupier) British Telecommunications plc 81 Newgate Street London EC1A 7AJ (in respect of underground telecommunications cables) South Eastern Power Networks plc Newington House 237 Southwark Bridge Road London SE1 6NP (in respect of underground electricity distribution cables) Southern Gas Networks plc St. Lawrence House Station Approach Horley RH6 9HJ (in respect of underground gas mains)	NONE	



			CATEGORY 1		CATEGORY 2
(1) Number on Plan	(2) Extent, description and situation of land or right to be acquired	(3) Owners or reputed owners	(4) Lessees, tenants, reputed lessees or reputed tenants	(5) Occupiers	(6) Other persons with interests
4/27	Temporary possession and use of 38 square metres, or thereabouts, of woodland and premises situated to the south west of Currie's Clump and to the east of Hut Hill Cottage, in the Borough of Guildford, designated as Open Space Appears on Sheet 4	Surrey County Council c/o Head of Legal Services County Hall Penrhyn Road Kingston upon Thames KT1 2DN	Surrey Wildlife Trust School Lane Pirbright Woking GU24 0JN Ockham Bites Limited Ockham Bites Old Lane Cobham KT11 1NA	Surrey Wildlife Trust School Lane Pirbright Woking GU24 0JN	NONE
4/28	NUMBER NOT USED	NUMBER NOT USED	NUMBER NOT USED	NUMBER NOT USED	NUMBER NOT USED
4/29	All interests and rights in 12,703 square metres, or thereabouts, of public adopted highway (Portsmouth Road (A3)) and footbridge carrying public footpath (FP 17) situated to the south east of Cockcrow Hill and to the north of Currie's Clump, in the Borough of Guildford Appears on Sheets 4 and 5	Highways England Company Limited Bridge House 1 Walnut Tree Close Guildford GU1 4LZ	NONE	Surrey County Council c/o Head of Legal Services County Hall Penrhyn Road Kingston upon Thames KT1 2DN (in respect of public footpath (FP 17)) British Telecommunications plc 81 Newgate Street London EC1A 7AJ (in respect of underground telecommunications cables) South Eastern Power Networks plc Newington House 237 Southwark Bridge Road London SE1 6NP (in respect of underground electricity distribution cables)	Unknown (see Part 2 for a description)



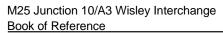
		CATEGORY 1 CATEGORY 2			
(1) Number on Plan	(2) Extent, description and situation of land or right to be acquired	(3) Owners or reputed owners	(4) Lessees, tenants, reputed lessees or reputed tenants	(5) Occupiers	(6) Other persons with interests
4/29 (cont'd)				Southern Gas Networks plc St. Lawrence House Station Approach Horley RH6 9HJ (in respect of underground gas mains) Mark Jeremy Orton KPMG LLP One Snowhill Snow Hill Queensway Birmingham B4 6GH (in respect of national roads telecommunications services) (as liquidator to GeneSYS Telecommunications Limited) Nicholas James Timpson KPMG LLP One Snowhill Snow Hill Queensway Birmingham B4 6GH (in respect of national roads telecommunications services) (as liquidator to GeneSYS Telecommunications services) (as liquidator to GeneSYS Telecommunications Limited) Highways England Company Limited Bridge House 1 Walnut Tree Close Guildford GU1 4LZ (as highway authority)	
4/30	Acquisition of rights over and temporary possession and use of 2 square metres, or thereabouts, of private track situated to the east of Hut Hill Cottage and to the west of Currie's Clump, in the Borough of Guildford, designated as a Site of Special Scientific Interest and Common Land Appears on Sheet 4	Surrey County Council c/o Head of Legal Services County Hall Penrhyn Road Kingston upon Thames KT1 2DN	Surrey Wildlife Trust School Lane Pirbright Woking GU24 0JN (as reputed leaseholder)	Surrey Wildlife Trust School Lane Pirbright Woking GU24 0JN	NONE



			CATEGORY 1		CATEGORY 2
(1) Number on Plan	(2) Extent, description and situation of land or right to be acquired	(3) Owners or reputed owners	(4) Lessees, tenants, reputed lessees or reputed tenants	(5) Occupiers	(6) Other persons with interests
4/30a	Temporary possession and use of 625 square metres, or thereabouts, of woodland and path situated to the east of Hut Hill Cottage and to the north west of Currie's Clump, in the Borough of Guildford, designated as a Site of Special Scientific Interest and Open Space Appears on Sheet 4	Surrey County Council c/o Head of Legal Services County Hall Penrhyn Road Kingston upon Thames KT1 2DN	Surrey Wildlife Trust School Lane Pirbright Woking GU24 0JN (as reputed leaseholder)	Surrey Wildlife Trust School Lane Pirbright Woking GU24 0JN (as reputed occupier) British Telecommunications plc 81 Newgate Street London EC1A 7AJ (in respect of underground telecommunications cables)	NONE
4/31	Acquisition of rights over and temporary possession and use of 465 square metres, or thereabouts, of woodland and path situated to the east of Hut Hill Cottage and to the north east of Currie's Clump, in the Borough of Guildford, designated as a Site of Special Scientific Interest and Open Space Appears on Sheet 4	Surrey County Council c/o Head of Legal Services County Hall Penrhyn Road Kingston upon Thames KT1 2DN	Surrey Wildlife Trust School Lane Pirbright Woking GU24 0JN (as reputed leaseholder)	Surrey Wildlife Trust School Lane Pirbright Woking GU24 0JN (as reputed occupier) South Eastern Power Networks plc Newington House 237 Southwark Bridge Road London SE1 6NP (in respect of underground electricity distribution cables)	NONE
4/32	Temporary possession and use of 3,178 square metres, or thereabouts, of woodland, track and public footpath (FP 17) situated to the south east of Cockcrow Hill and to the north of Currie's Clump, in the Borough of Guildford, designated as a Site of Special Scientific Interest and Open Space Appears on Sheets 4 and 5	Surrey County Council c/o Head of Legal Services County Hall Penrhyn Road Kingston upon Thames KT1 2DN	Surrey Wildlife Trust School Lane Pirbright Woking GU24 0JN (as reputed leaseholder)	Surrey County Council c/o Head of Legal Services County Hall Penrhyn Road Kingston upon Thames KT1 2DN (in respect of public footpath (FP 17)) Surrey Wildlife Trust School Lane Pirbright Woking GU24 0JN (as reputed occupier)	NONE



			CATEGORY 1		CATEGORY 2
(1) Number on Plan	(2) Extent, description and situation of land or right to be acquired	(3) Owners or reputed owners	(4) Lessees, tenants, reputed lessees or reputed tenants	(5) Occupiers	(6) Other persons with interests
4/33	Temporary possession and use of 10 square metres, or thereabouts, of path and woodland situated to the south east of Cockcrow Hill and to the north of Currie's Clump, in the Borough of Guildford, designated as a Site of Special Scientific Interest and Open Space Appears on Sheet 4	Highways England Company Limited Bridge House 1 Walnut Tree Close Guildford GU1 4LZ (in respect of unregistered highway land)	NONE	Highways England Company Limited Bridge House 1 Walnut Tree Close Guildford GU1 4LZ	NONE
4/34	Acquisition of rights over and temporary possession and use of 117 square metres, or thereabouts, of woodland, track and public footpath (FP 17) situated to the south of Cockcrow Hill and to the north of Currie's Clump, in the Borough of Guildford, designated as a Site of Special Scientific Interest and Open Space Appears on Sheet 4	Highways England Company Limited Bridge House 1 Walnut Tree Close Guildford GU1 4LZ (in respect of unregistered highway land)	NONE	Highways England Company Limited Bridge House 1 Walnut Tree Close Guildford GU1 4LZ Surrey County Council c/o Head of Legal Services County Hall Penrhyn Road Kingston upon Thames KT1 2DN (in respect of public footpath (FP 17))	NONE
4/35	Temporary possession and use of 458 square metres, or thereabouts, of woodland, track and public footpath (FP 17) situated to the south of Cockcrow Hill and to the north of Currie's Clump, in the Borough of Guildford, designated as a Site of Special Scientific Interest and Open Space Appears on Sheet 4	Highways England Company Limited Bridge House 1 Walnut Tree Close Guildford GU1 4LZ (in respect of unregistered highway land)	NONE	Highways England Company Limited Bridge House 1 Walnut Tree Close Guildford GU1 4LZ Surrey County Council c/o Head of Legal Services County Hall Penrhyn Road Kingston upon Thames KT1 2DN (in respect of public footpath (FP 17))	NONE





		CATEGORY 1			CATEGORY 2
(1) Number on Plan	(2) Extent, description and situation of land or right to be acquired	(3) Owners or reputed owners	(4) Lessees, tenants, reputed lessees or reputed tenants	(5) Occupiers	(6) Other persons with interests
4/36	All interest and rights in 202 square metres, or thereabouts, of public adopted highway (Portsmouth Road (A3)), woodland and footbridge carrying public footpath (FP 17) situated to the south of Cockcrow Hill and to the north east of Currie's Clump, in the Borough of Guildford, designated as a Site of Special Scientific Interest and Open Space Appears on Sheet 4	Highways England Company Limited Bridge House 1 Walnut Tree Close Guildford GU1 4LZ (in respect of unregistered highway land)	NONE	Highways England Company Limited Bridge House 1 Walnut Tree Close Guildford GU1 4LZ Surrey County Council c/o Head of Legal Services County Hall Penrhyn Road Kingston upon Thames KT1 2DN (in respect of public footpath (FP 17)) British Telecommunications plc 81 Newgate Street London EC1A 7AJ (in respect of underground telecommunications cables) South Eastern Power Networks plc Newington House 237 Southwark Bridge Road London SE1 6NP (in respect of underground electricity distribution cables)	NONE



		CATEGORY 1 CATEGORY 2				
(1)	(2)	(3)	(4)	(5)	(6)	
Number on Plan	Extent, description and situation of land or right to be acquired	Owners or reputed owners	Lessees, tenants, reputed lessees or reputed tenants	Occupiers	Other persons with interests	
4/36a	All interests and rights in 5,057 square metres, or thereabouts, of public adopted highway (Portsmouth Road (A3)), woodland, public footpath (FP 17) and overhead electricity distribution lines situated to the east of Cockcrow Hill and to the north of Currie's Clump, in the Borough of Guildford, designated as a Site of Special Scientific Interest Appears on Sheets 4 and 5	Highways England Company Limited Bridge House 1 Walnut Tree Close Guildford GU1 4LZ (in respect of unregistered highway land)	NONE	Surrey County Council c/o Head of Legal Services County Hall Penrhyn Road Kingston upon Thames KT1 2DN (in respect of public footpath (FP 17)) British Telecommunications plc 81 Newgate Street London EC1A 7AJ (in respect of underground telecommunications cables) South Eastern Power Networks plc Newington House 237 Southwark Bridge Road London SE1 6NP (in respect of underground electricity distribution cables) Mark Jeremy Orton KPMG LLP One Snowhill Snow Hill Queensway Birmingham B4 6GH (in respect of national roads telecommunications services) (as liquidator to GeneSYS Telecommunications Limited) South Eastern Power Networks plc Newington House 237 Southwark Bridge Road London SE1 6NP (in respect of overhead electricity distribution lines)	NONE	



			CATEGORY 1		CATEGORY 2
(1)	(2)	(3)	(4)	(5)	(6)
Number on Plan	Extent, description and situation of land or right to be acquired	Owners or reputed owners	Lessees, tenants, reputed lessees or reputed tenants	Occupiers	Other persons with interests
4/36a (cont'd)				Nicholas James Timpson KPMG LLP One Snowhill Snow Hill Queensway Birmingham B4 6GH (in respect of national roads telecommunications services) (as liquidator to GeneSYS Telecommunications Limited) Highways England Company Limited Bridge House 1 Walnut Tree Close Guildford GU1 4LZ (as highway authority)	
4/37	Acquisition of rights over and temporary possession and use of 95 square metres, or thereabouts, of woodland situated to the south east of Cockcrow Hill and to the north west of Currie's Clump, in the Borough of Guildford, designated as a Site of Special Scientific Interest and Open Space Appears on Sheet 4	Highways England Company Limited Bridge House 1 Walnut Tree Close Guildford GU1 4LZ (in respect of unregistered highway land)	NONE	Highways England Company Limited Bridge House 1 Walnut Tree Close Guildford GU1 4LZ	NONE
4/38	Acquisition of rights over and temporary possession and use of 281 square metres, or thereabouts, of woodland and path situated to the south east of Cockcrow Hill and to the north west of Currie's Clump, in the Borough of Guildford, designated as a Site of Special Scientific Interest and Open Space Appears on Sheet 4	Surrey County Council c/o Head of Legal Services County Hall Penrhyn Road Kingston upon Thames KT1 2DN	Surrey Wildlife Trust School Lane Pirbright Woking GU24 0JN (as reputed leaseholder)	Surrey Wildlife Trust School Lane Pirbright Woking GU24 0JN (as reputed occupier)	NONE



			CATEGORY 1		CATEGORY 2
(1)	(2)	(3)	(4)	(5)	(6)
Number on Plan	Extent, description and situation of land or right to be acquired	Owners or reputed owners	Lessees, tenants, reputed lessees or reputed tenants	Occupiers	Other persons with interests
4/39	All interests and rights in 13,749 square metres, or thereabouts, of woodland, paths and private track situated to the east of Cockcrow Hill and to the north of Currie's Clump, in the Borough of Guildford, designated as a Site of Special Scientific Interest and Open Space Appears on Sheets 4, 5 and 13	Surrey County Council c/o Head of Legal Services County Hall Penrhyn Road Kingston upon Thames KT1 2DN	Surrey Wildlife Trust School Lane Pirbright Woking GU24 0JN (as reputed leaseholder)	Surrey Wildlife Trust School Lane Pirbright Woking GU24 0JN (as reputed occupier) British Telecommunications plc 81 Newgate Street London EC1A 7AJ (in respect of underground telecommunications cables) South Eastern Power Networks plc Newington House 237 Southwark Bridge Road London SE1 6NP (in respect of underground electricity distribution cables)	NONE
4/40	Temporary possession and use of 697 square metres, or thereabouts, of wooded area, private track and paths situated to the north east of Hut Hill Cottage and to the west of Currie's Clump, in the Borough of Guildford, designated as a Site of Special Scientific Interest and Common Land Appears on Sheet 4	Surrey County Council c/o Head of Legal Services County Hall Penrhyn Road Kingston upon Thames KT1 2DN	Surrey Wildlife Trust School Lane Pirbright Woking GU24 0JN (as reputed leaseholder)	Surrey Wildlife Trust School Lane Pirbright Woking GU24 0JN (as reputed occupier)	Ronald George Alderson Park Barn Farm Wisley Common Woking GU23 6QS (see Part 2 for a description) Unknown (see Part 2 for a description)
4/40a	Temporary possession and use of 301 square metres, or thereabouts, of path and wooded area situated to the north east of Hut Hill Cottage and to the west of Currie's Clump, in the Borough of Guildford, designated as a Site of Special Scientific Interest and Common Land Appears on Sheet 4	Surrey County Council c/o Head of Legal Services County Hall Penrhyn Road Kingston upon Thames KT1 2DN	Surrey Wildlife Trust School Lane Pirbright Woking GU24 0JN (as reputed leaseholder)	Surrey Wildlife Trust School Lane Pirbright Woking GU24 0JN (as reputed occupier)	Unknown (see Part 2 for a description)



			CATEGORY 2		
(1) Number on Plan	(2) Extent, description and situation of land or right to be acquired	(3) Owners or reputed owners	(4) Lessees, tenants, reputed lessees or reputed tenants	(5) Occupiers	(6) Other persons with interests
4/41	Acquisition of rights over and temporary possession and use of 6,749 square metres, or thereabouts, of woodland, paths, private track and public footpath (FP 17) situated to the south east of Cockcrow Hill and to the north of Currie's Clump, in the Borough of Guildford, designated as a Site of Special Scientific Interest and Open Space Appears on Sheets 4, 5 and 13	Surrey County Council c/o Head of Legal Services County Hall Penrhyn Road Kingston upon Thames KT1 2DN	Surrey Wildlife Trust School Lane Pirbright Woking GU24 0JN (as reputed leaseholder)	Surrey County Council c/o Head of Legal Services County Hall Penrhyn Road Kingston upon Thames KT1 2DN (in respect of public footpath (FP 17)) Surrey Wildlife Trust School Lane Pirbright Woking GU24 0JN (as reputed occupier)	NONE
4/42	Temporary possession and use of 777 square metres, or thereabouts, of woodland and paths situated to the south east of Cockcrow Hill and to the north of Currie's Clump, in the Borough of Guildford, designated as a Site of Special Scientific Interest and Open Space Appears on Sheet 4	Surrey County Council c/o Head of Legal Services County Hall Penrhyn Road Kingston upon Thames KT1 2DN	Surrey Wildlife Trust School Lane Pirbright Woking GU24 0JN (as reputed leaseholder)	Surrey Wildlife Trust School Lane Pirbright Woking GU24 0JN (as reputed occupier)	NONE
4/43	Acquisition of rights over and temporary possession and use of 727 square metres, or thereabouts, of woodland and path situated to the north east of Hut Hill Cottage and to the west of Currie's Clump, in the Borough of Guildford, designated as a Site of Special Scientific Interest and Open Space Appears on Sheet 4	Surrey County Council c/o Head of Legal Services County Hall Penrhyn Road Kingston upon Thames KT1 2DN	Surrey Wildlife Trust School Lane Pirbright Woking GU24 0JN (as reputed leaseholder)	Surrey Wildlife Trust School Lane Pirbright Woking GU24 0JN British Telecommunications plc 81 Newgate Street London EC1A 7AJ (in respect of underground telecommunications cables)	NONE



			CATEGORY 1		CATEGORY 2
(1) Number on Plan	(2) Extent, description and situation of land or right to be acquired	(3) Owners or reputed owners	(4) Lessees, tenants, reputed lessees or reputed tenants	(5) Occupiers	(6) Other persons with interests
4/43a	Acquisition of rights over and temporary possession and use of 200 square metres, or thereabouts, of woodland situated to the south east of Hut Hill Cottage and to the west of Currie's Clump, in the Borough of Guildford, designated as a Site of Special Scientific Interest and Common Land Appears on Sheet 4	Surrey County Council c/o Head of Legal Services County Hall Penrhyn Road Kingston upon Thames KT1 2DN	Surrey Wildlife Trust School Lane Pirbright Woking GU24 0JN (as reputed leaseholder)	Surrey Wildlife Trust School Lane Pirbright Woking GU24 0JN (as reputed occupier)	Unknown (see Part 2 for a description)
4/43b	Acquisition of rights over and temporary possession and use of 319 square metres, or thereabouts, of woodland, track and public footpath (FP 10) situated to the east of Hut Hill Cottage and to the west of Currie's Clump, in the Borough of Guildford, designated as a Site of Special Scientific Interest and Open Space Appears on Sheet 4	Surrey County Council c/o Head of Legal Services County Hall Penrhyn Road Kingston upon Thames KT1 2DN	Surrey Wildlife Trust School Lane Pirbright Woking GU24 0JN (as reputed leaseholder)	Surrey County Council c/o Head of Legal Services County Hall Penrhyn Road Kingston upon Thames KT1 2DN (in respect of public footpath (FP 10)) Surrey Wildlife Trust School Lane Pirbright Woking GU24 0JN British Telecommunications plc 81 Newgate Street London EC1A 7AJ (in respect of underground telecommunications cables)	NONE
4/43c	Acquisition of rights over and temporary possession and use of 105 square metres, or thereabouts, of woodland situated to the south east of Hut Hill Cottage and to the south west of Currie's Clump, in the Borough of Guildford, designated as a Site of Special Scientific Interest and Open Space Appears on Sheet 4	Surrey County Council c/o Head of Legal Services County Hall Penrhyn Road Kingston upon Thames KT1 2DN	Surrey Wildlife Trust School Lane Pirbright Woking GU24 0JN (as reputed leaseholder)	Surrey Wildlife Trust School Lane Pirbright Woking GU24 0JN	NONE



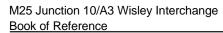
			CATEGORY 1		CATEGORY 2
(1) Number on Plan	(2) Extent, description and situation of land or right to be acquired	(3) Owners or reputed owners	(4) Lessees, tenants, reputed lessees or reputed tenants	(5) Occupiers	(6) Other persons with interests
4/43d	Acquisition of rights over and temporary possession and use of 104 square metres, or thereabouts, of woodland situated to the south east of Hut Hill Cottage and to the south west of Currie's Clump, in the Borough of Guildford, designated as a Site of Special Scientific Interest and Open Space Appears on Sheet 4	Surrey County Council c/o Head of Legal Services County Hall Penrhyn Road Kingston upon Thames KT1 2DN	Surrey Wildlife Trust School Lane Pirbright Woking GU24 0JN (as reputed leaseholder)	Surrey Wildlife Trust School Lane Pirbright Woking GU24 0JN	NONE
4/44	NUMBER NOT USED	NUMBER NOT USED	NUMBER NOT USED	NUMBER NOT USED	NUMBER NOT USED
4/45	Temporary possession and use of 366 square metres, or thereabouts, of woodland, track and public footpath (FP 10) situated to the east of Hut Hill Cottage and to the west of Currie's Clump, in the Borough of Guildford, designated as a Site of Special Scientific Interest and Open Space Appears on Sheet 4	Surrey County Council c/o Head of Legal Services County Hall Penrhyn Road Kingston upon Thames KT1 2DN	Surrey Wildlife Trust School Lane Pirbright Woking GU24 0JN (as reputed leaseholder)	Surrey County Council c/o Head of Legal Services County Hall Penrhyn Road Kingston upon Thames KT1 2DN (in respect of public footpath (FP 10)) Surrey Wildlife Trust School Lane Pirbright Woking GU24 0JN British Telecommunications plc 81 Newgate Street London EC1A 7AJ (in respect of underground telecommunications cables)	NONE
4/45a	Acquisition of rights over and temporary possession and use of 34 square metres, or thereabouts, of wooded area situated to the east of Hut Hill Cottage and to the west of Currie's Clump, in the Borough of Guildford, designated as a Site of Special Scientific Interest and Common Land Appears on Sheet 4	Surrey County Council c/o Head of Legal Services County Hall Penrhyn Road Kingston upon Thames KT1 2DN	Surrey Wildlife Trust School Lane Pirbright Woking GU24 0JN (as reputed leaseholder)	Surrey Wildlife Trust School Lane Pirbright Woking GU24 0JN (as reputed occupier)	Unknown (see Part 2 for a description)



			CATEGORY 1		CATEGORY 2
(1) Number on Plan	(2) Extent, description and situation of land or right to be acquired	(3) Owners or reputed owners	(4) Lessees, tenants, reputed lessees or reputed tenants	(5) Occupiers	(6) Other persons with interests
4/46	Acquisition of rights over and temporary possession and use of 101 square metres, or thereabouts, of track and public footpath (FP 17) situated to the north east of Hut Hill Cottage and to the north west of Currie's Clump, in the Borough of Guildford, designated as a Site of Special Scientific Interest and Common Land Appears on Sheet 4	Surrey County Council c/o Head of Legal Services County Hall Penrhyn Road Kingston upon Thames KT1 2DN Highways England Company Limited Bridge House 1 Walnut Tree Close Guildford GU1 4LZ (in respect of unregistered highway land)	NONE	Highways England Company Limited Bridge House 1 Walnut Tree Close Guildford GU1 4LZ Surrey County Council c/o Head of Legal Services County Hall Penrhyn Road Kingston upon Thames KT1 2DN (in respect of public footpath (FP 17))	NONE
4/46a	Temporary possession and use of 307 square metres, or thereabouts, of woodland, track and public footpath (FP 10) situated to the east of Hut Hill Cottage and to the west of Currie's Clump, in the Borough of Guildford, designated as a Site of Special Scientific Interest and Open Space Appears on Sheet 4	Surrey County Council c/o Head of Legal Services County Hall Penrhyn Road Kingston upon Thames KT1 2DN	Surrey Wildlife Trust School Lane Pirbright Woking GU24 0JN (as reputed leaseholder)	Surrey County Council c/o Head of Legal Services County Hall Penrhyn Road Kingston upon Thames KT1 2DN (in respect of public footpath (FP 10)) Surrey Wildlife Trust School Lane Pirbright Woking GU24 0JN British Telecommunications plc 81 Newgate Street London EC1A 7AJ (in respect of underground telecommunications cables)	NONE



			CATEGORY 1		CATEGORY 2
(1) Number on Plan	(2) Extent, description and situation of land or right to be acquired	(3) Owners or reputed owners	(4) Lessees, tenants, reputed lessees or reputed tenants	(5) Occupiers	(6) Other persons with interests
4/46b	Temporary possession and use of 54 square metres, or thereabouts, of woodland, track and public footpath (FP 10) situated to the east of Hut Hill Cottage and to the west of Currie's Clump, in the Borough of Guildford, designated as a Site of Special Scientific Interest and Common Land Appears on Sheet 4	Surrey County Council c/o Head of Legal Services County Hall Penrhyn Road Kingston upon Thames KT1 2DN	Surrey Wildlife Trust School Lane Pirbright Woking GU24 OJN (as reputed leaseholder)	Surrey County Council c/o Head of Legal Services County Hall Penrhyn Road Kingston upon Thames KT1 2DN (in respect of public footpath (FP 10)) Surrey Wildlife Trust School Lane Pirbright Woking GU24 0JN (as reputed occupier) British Telecommunications plc 81 Newgate Street London EC1A 7AJ (in respect of underground telecommunications cables)	Unknown (see Part 2 for a description)
4/46c	NUMBER NOT USED	NUMBER NOT USED	NUMBER NOT USED	NUMBER NOT USED	NUMBER NOT USED
4/47	Acquisition of rights over and temporary possession and use of 511 square metres, or thereabouts, of path and wooded area situated to the north east of Hut Hill Cottage and to the west of Currie's Clump, in the Borough of Guildford, designated as a Site of Special Scientific Interest and Common Land Appears on Sheet 4	Surrey County Council c/o Head of Legal Services County Hall Penrhyn Road Kingston upon Thames KT1 2DN	Surrey Wildlife Trust School Lane Pirbright Woking GU24 0JN (as reputed leaseholder)	Surrey Wildlife Trust School Lane Pirbright Woking GU24 0JN (as reputed occupier)	Ronald George Alderson Park Barn Farm Wisley Common Woking GU23 6QS (see Part 2 for a description) Unknown (see Part 2 for a description)





			CATEGORY 1		CATEGORY 2
(1) Number on Plan	(2) Extent, description and situation of land or right to be acquired	(3) Owners or reputed owners	(4) Lessees, tenants, reputed lessees or reputed tenants	(5) Occupiers	(6) Other persons with interests
4/47a	Acquisition of rights over and temporary possession and use of 5 square metres, or thereabouts, of wooded area situated to the east of Hut Hill Cottage and to the west of Currie's Clump, in the Borough of Guildford, designated as a Site of Special Scientific Interest and Open Space Appears on Sheet 4	Surrey County Council c/o Head of Legal Services County Hall Penrhyn Road Kingston upon Thames KT1 2DN	Surrey Wildlife Trust School Lane Pirbright Woking GU24 0JN (as reputed leaseholder)	Surrey Wildlife Trust School Lane Pirbright Woking GU24 0JN	NONE
4/47b	Acquisition of rights over and temporary possession and use of 49 square metres, or thereabouts, of wooded area situated to the east of Hut Hill Cottage and to the west of Currie's Clump, in the Borough of Guildford, designated as a Site of Special Scientific Interest and Common Land Appears on Sheet 4	Surrey County Council c/o Head of Legal Services County Hall Penrhyn Road Kingston upon Thames KT1 2DN	Surrey Wildlife Trust School Lane Pirbright Woking GU24 0JN (as reputed leaseholder)	Surrey Wildlife Trust School Lane Pirbright Woking GU24 0JN (as reputed occupier)	Unknown (see Part 2 for a description)
4/47c	NUMBER NOT USED	NUMBER NOT USED	NUMBER NOT USED	NUMBER NOT USED	NUMBER NOT USED
4/47d	Acquisition of rights over and temporary possession and use of 3 square metres, or thereabouts, of wooded area situated to the east of Hut Hill Cottage and to the west of Currie's Clump, in the Borough of Guildford, designated as a Site of Special Scientific Interest and Common Land Appears on Sheet 4	Surrey County Council c/o Head of Legal Services County Hall Penrhyn Road Kingston upon Thames KT1 2DN	Surrey Wildlife Trust School Lane Pirbright Woking GU24 0JN (as reputed leaseholder)	Surrey Wildlife Trust School Lane Pirbright Woking GU24 0JN (as reputed occupier)	NONE



			CATEGORY 1		CATEGORY 2
(1) Number on Plan	(2) Extent, description and situation of land or right to be acquired	(3) Owners or reputed owners	(4) Lessees, tenants, reputed lessees or reputed tenants	(5) Occupiers	(6) Other persons with interests
4/48	Temporary possession and use of 996 square metres, or thereabouts, of woodland situated to the east of Hut Hill Cottage and to the west of Currie's Clump, in the Borough of Guildford, designated as a Site of Special Scientific Interest and Common Land Appears on Sheet 4	Surrey County Council c/o Head of Legal Services County Hall Penrhyn Road Kingston upon Thames KT1 2DN	Surrey Wildlife Trust School Lane Pirbright Woking GU24 0JN (as reputed leaseholder)	Surrey Wildlife Trust School Lane Pirbright Woking GU24 0JN (as reputed occupier) British Telecommunications plc 81 Newgate Street London EC1A 7AJ (in respect of underground telecommunications cables)	Unknown (see Part 2 for a description)
4/48a	Acquisition of rights over and temporary possession and use of 224 square metres, or thereabouts, of private track, woodland and public footpath (FP 10) situated to the east of Hut Hill Cottage and to the west of Currie's Clump, in the Borough of Guildford, designated as a Site of Special Scientific Interest and Common Land Appears on Sheet 4	Surrey County Council c/o Head of Legal Services County Hall Penrhyn Road Kingston upon Thames KT1 2DN	Surrey Wildlife Trust School Lane Pirbright Woking GU24 0JN (as reputed leaseholder)	Surrey County Council c/o Head of Legal Services County Hall Penrhyn Road Kingston upon Thames KT1 2DN (in respect of public footpath (FP 10)) Surrey Wildlife Trust School Lane Pirbright Woking GU24 0JN (as reputed occupier) British Telecommunications plc 81 Newgate Street London EC1A 7AJ (in respect of underground telecommunications cables)	Unknown (see Part 2 for a description)



			CATEGORY 1		CATEGORY 2
(1)	(2)	(3)	(4)	(5)	(6)
Number on Plan	Extent, description and situation of land or right to be acquired	Owners or reputed owners	Lessees, tenants, reputed lessees or reputed tenants	Occupiers	Other persons with interests
4/48b	Temporary possession and use of 925 square metres, or thereabouts, of woodland, track and public footpath (FP 10) situated to the east of Hut Hill Cottage and to the west of Currie's Clump, in the Borough of Guildford, designated as a Site of Special Scientific Interest and Common Land Appears on Sheet 4	Surrey County Council c/o Head of Legal Services County Hall Penrhyn Road Kingston upon Thames KT1 2DN	Surrey Wildlife Trust School Lane Pirbright Woking GU24 0JN (as reputed leaseholder)	Surrey County Council c/o Head of Legal Services County Hall Penrhyn Road Kingston upon Thames KT1 2DN (in respect of public footpath (FP 10)) Surrey Wildlife Trust School Lane Pirbright Woking GU24 0JN (as reputed occupier) British Telecommunications plc 81 Newgate Street London EC1A 7AJ (in respect of underground telecommunications cables)	Unknown (see Part 2 for a description)
4/49	Temporary possession and use of 142 square metres, or thereabouts, of woodland situated to the east of Hut Hill Cottage and to the west of Currie's Clump, in the Borough of Guildford, designated as a Site of Special Scientific Interest and Open Space Appears on Sheet 4	Surrey County Council c/o Head of Legal Services County Hall Penrhyn Road Kingston upon Thames KT1 2DN	Surrey Wildlife Trust School Lane Pirbright Woking GU24 0JN (as reputed leaseholder)	Surrey Wildlife Trust School Lane Pirbright Woking GU24 0JN	NONE
4/49a	Acquisition of rights over and temporary possession and use of 78 square metres, or thereabouts, of private track and woodland situated to the east of Hut Hill Cottage and to the west of Currie's Clump, in the Borough of Guildford, designated as a Site of Special Scientific Interest and Open Space Appears on Sheet 4	Surrey County Council c/o Head of Legal Services County Hall Penrhyn Road Kingston upon Thames KT1 2DN	Surrey Wildlife Trust School Lane Pirbright Woking GU24 0JN (as reputed leaseholder)	Surrey Wildlife Trust School Lane Pirbright Woking GU24 0JN British Telecommunications plc 81 Newgate Street London EC1A 7AJ (in respect of underground telecommunications cables)	NONE



			CATEGORY 1		CATEGORY 2
(1) Number on Plan	(2) Extent, description and situation of land or right to be acquired	(3) Owners or reputed owners	(4) Lessees, tenants, reputed lessees or reputed tenants	(5) Occupiers	(6) Other persons with interests
4/49b	Temporary possession and use of 214 square metres, or thereabouts, of woodland situated to the east of Hut Hill Cottage and to the west of Currie's Clump, in the Borough of Guildford, designated as a Site of Special Scientific Interest and Open Space Appears on Sheet 4	Surrey County Council c/o Head of Legal Services County Hall Penrhyn Road Kingston upon Thames KT1 2DN	Surrey Wildlife Trust School Lane Pirbright Woking GU24 0JN (as reputed leaseholder)	Surrey Wildlife Trust School Lane Pirbright Woking GU24 0JN British Telecommunications plc 81 Newgate Street London EC1A 7AJ (in respect of underground telecommunications cables)	NONE
4/50	NUMBER NOT USED	NUMBER NOT USED	NUMBER NOT USED	NUMBER NOT USED	NUMBER NOT USED
4/51	Acquisition of rights over and temporary possession and use of 2,983 square metres, or thereabouts, of track, wooded area and public footpath (FP 10) situated to the north east of Hut Hill Cottage and to the south west of Cockcrow Hill, in the Borough of Guildford, designated as a Site of Special Scientific Interest and Common Land Appears on Sheets 4, 12 and 21	Surrey County Council c/o Head of Legal Services County Hall Penrhyn Road Kingston upon Thames KT1 2DN	Surrey Wildlife Trust School Lane Pirbright Woking GU24 0JN (as reputed leaseholder)	Surrey County Council c/o Head of Legal Services County Hall Penrhyn Road Kingston upon Thames KT1 2DN (in respect of public footpath (FP 10)) Surrey Wildlife Trust School Lane Pirbright Woking GU24 0JN British Telecommunications plc 81 Newgate Street London EC1A 7AJ (in respect of underground telecommunications cables)	Ronald George Alderson Park Barn Farm Wisley Common Woking GU23 6QS (see Part 2 for a description) Unknown (see Part 2 for a description)



			CATEGORY 1		CATEGORY 2
(1) Number on Plan	(2) Extent, description and situation of land or right to be acquired	(3) Owners or reputed owners	(4) Lessees, tenants, reputed lessees or reputed tenants	(5) Occupiers	(6) Other persons with interests
4/51a	Acquisition of rights over and temporary possession and use of 496 square metres, or thereabouts, of track, wooded area and public footpath (FP 10) situated to the east of Hut Hill Cottage and to the west of Currie's Clump, in the Borough of Guildford, designated as a Site of Special Scientific Interest and Common Land Appears on Sheet 4	Surrey County Council c/o Head of Legal Services County Hall Penrhyn Road Kingston upon Thames KT1 2DN	Surrey Wildlife Trust School Lane Pirbright Woking GU24 0JN (as reputed leaseholder)	Surrey County Council c/o Head of Legal Services County Hall Penrhyn Road Kingston upon Thames KT1 2DN (in respect of public footpath (FP 10)) Surrey Wildlife Trust School Lane Pirbright Woking GU24 0JN (as reputed occupier) British Telecommunications plc 81 Newgate Street London EC1A 7AJ (in respect of underground telecommunications cables)	Unknown (see Part 2 for a description)
4/52	Acquisition of rights over and temporary possession and use of 16,126 square metres, or thereabouts, of woodland and path situated to the north east of Hut Hill Cottage and to the north west of Currie's Clump, in the Borough of Guildford, designated as a Site of Special Scientific Interest and Common Land Appears on Sheets 4 and 21	Surrey County Council c/o Head of Legal Services County Hall Penrhyn Road Kingston upon Thames KT1 2DN	Surrey Wildlife Trust School Lane Pirbright Woking GU24 0JN (as reputed leaseholder)	Surrey Wildlife Trust School Lane Pirbright Woking GU24 0JN (as reputed occupier)	Unknown (see Part 2 for a description)



			CATEGORY 1		CATEGORY 2
(1) Number on Plan	(2) Extent, description and situation of land or right to be acquired	(3) Owners or reputed owners	(4) Lessees, tenants, reputed lessees or reputed tenants	(5) Occupiers	(6) Other persons with interests
4/52a	Temporary possession and use of 1,331 square metres, or thereabouts, of private track and woodland situated to the north east of Hut Hill Cottage and to the north west of Currie's Clump, in the Borough of Guildford, designated as a Site of Special Scientific Interest and Common Land Appears on Sheet 4, 5, 12 and 21	Surrey County Council c/o Head of Legal Services County Hall Penrhyn Road Kingston upon Thames KT1 2DN	Surrey Wildlife Trust School Lane Pirbright Woking GU24 0JN (as reputed leaseholder)	Surrey Wildlife Trust School Lane Pirbright Woking GU24 0JN (as reputed occupier) Southern Gas Networks plc St. Lawrence House Station Approach Horley RH6 9HJ (in respect of underground gas mains)	Ronald George Alderson Park Barn Farm Wisley Common Woking GU23 6QS (see Part 2 for a description) Southern Gas Networks plc St. Lawrence House Station Approach Horley RH6 9HJ (see Part 2 for a description) Unknown (see Part 2 for a description)
4/53	NUMBER NOT USED	NUMBER NOT USED	NUMBER NOT USED	NUMBER NOT USED	NUMBER NOT USED
4/54	Acquisition of rights over and temporary possession and use of 2,557 square metres, or thereabouts, of woodland, path and private track situated to the north east of Hut Hill Cottage and to the south west of Cockcrow Hill, in the Borough of Guildford, designated as a Site of Special Scientific Interest and Common Land Appears on Sheet 4	Surrey County Council c/o Head of Legal Services County Hall Penrhyn Road Kingston upon Thames KT1 2DN	Surrey Wildlife Trust School Lane Pirbright Woking GU24 0JN (as reputed leaseholder)	Surrey Wildlife Trust School Lane Pirbright Woking GU24 0JN (as reputed occupier)	Ronald George Alderson Park Barn Farm Wisley Common Woking GU23 6QS (see Part 2 for a description) Unknown (see Part 2 for a description)
4/55	NUMBER NOT USED	NUMBER NOT USED	NUMBER NOT USED	NUMBER NOT USED	NUMBER NOT USED
4/56	NUMBER NOT USED	NUMBER NOT USED	NUMBER NOT USED	NUMBER NOT USED	NUMBER NOT USED






			CATEGORY 1		CATEGORY 2
(1) Number on Plan	(2) Extent, description and situation of land or right to be acquired	(3) Owners or reputed owners	(4) Lessees, tenants, reputed lessees or reputed tenants	(5) Occupiers	(6) Other persons with interests
4/57	Temporary possession and use of 755 square metres, or thereabouts, of woodland and path situated to the north east of Hut Hill Cottage and to the west of Currie's Clump, in the Borough of Guildford, designated as a Site of Special Scientific Interest and Common Land Appears on Sheet 4	Surrey County Council c/o Head of Legal Services County Hall Penrhyn Road Kingston upon Thames KT1 2DN	Surrey Wildlife Trust School Lane Pirbright Woking GU24 0JN (as reputed leaseholder)	Surrey Wildlife Trust School Lane Pirbright Woking GU24 0JN (as reputed occupier)	Ronald George Alderson Park Barn Farm Wisley Common Woking GU23 6QS (see Part 2 for a description) Unknown (see Part 2 for a description)
4/58	Temporary possession and use of 1,057 square metres, or thereabouts, of woodland and path situated to the north east of Hut Hill Cottage and to the west of Currie's Clump, in the Borough of Guildford, designated as a Site of Special Scientific Interest and Open Space Appears on Sheet 4	Surrey County Council c/o Head of Legal Services County Hall Penrhyn Road Kingston upon Thames KT1 2DN	Surrey Wildlife Trust School Lane Pirbright Woking GU24 0JN (as reputed leaseholder)	Surrey Wildlife Trust School Lane Pirbright Woking GU24 0JN British Telecommunications plc 81 Newgate Street London EC1A 7AJ (in respect of underground telecommunications cables)	NONE



		CATEGORY 1 CATEGORY 2			
(1) Number on Plan	(2) Extent, description and situation of land or right to be acquired	(3) Owners or reputed owners	(4) Lessees, tenants, reputed lessees or reputed tenants	(5) Occupiers	(6) Other persons with interests
4/59	All interests and rights in 4,015 square metres, or thereabouts, of woodland and public footpath (FP 10) situated to the east of Hut Hill Cottage and to the west of Currie's Clump, in the Borough of Guildford, designated as a Site of Special Scientific Interest and Open Space Appears on Sheet 4	Surrey County Council c/o Head of Legal Services County Hall Penrhyn Road Kingston upon Thames KT1 2DN	Surrey Wildlife Trust School Lane Pirbright Woking GU24 0JN (as reputed leaseholder)	Surrey County Council c/o Head of Legal Services County Hall Penrhyn Road Kingston upon Thames KT1 2DN (in respect of public footpath (FP 10)) Surrey Wildlife Trust School Lane Pirbright Woking GU24 0JN Affinity Water Limited Tamblin Way Hatfield AL10 9EZ (in respect of underground water mains) British Telecommunications plc 81 Newgate Street London EC1A 7AJ (in respect of underground telecommunications cables) South Eastern Power Networks plc Newington House 237 Southwark Bridge Road London SE1 6NP (in respect of underground electricity distribution cables)	NONE
4/60	NUMBER NOT USED	NUMBER NOT USED	NUMBER NOT USED	NUMBER NOT USED	NUMBER NOT USED






			CATEGORY 1		CATEGORY 2
(1) Number on Plan	(2) Extent, description and situation of land or right to be acquired	(3) Owners or reputed owners	(4) Lessees, tenants, reputed lessees or reputed tenants	(5) Occupiers	(6) Other persons with interests
4/61	Acquisition of rights over and temporary possession and use of 133 square metres, or thereabouts, of woodland and path situated to the south west of Cockcrow Hill and to the north east of Hut Hill Cottage, in the Borough of Guildford, designated as a Site of Special Scientific Interest and Open Space Appears on Sheet 4	Surrey County Council c/o Head of Legal Services County Hall Penrhyn Road Kingston upon Thames KT1 2DN	Surrey Wildlife Trust School Lane Pirbright Woking GU24 0JN (as reputed leaseholder)	Surrey Wildlife Trust School Lane Pirbright Woking GU24 0JN	NONE
4/62	Temporary possession and use of 55 square metres, or thereabouts, of woodland situated to the north east of Hut Hill Cottage and to the south west of Cockcrow Hill, in the Borough of Guildford, designated as a Site of Special Scientific Interest and Open Space Appears on Sheet 4	Surrey County Council c/o Head of Legal Services County Hall Penrhyn Road Kingston upon Thames KT1 2DN	Highways England Company Limited Bridge House 1 Walnut Tree Close Guildford GU1 4LZ	Surrey County Council c/o Head of Legal Services County Hall Penrhyn Road Kingston upon Thames KT1 2DN British Telecommunications plc 81 Newgate Street London EC1A 7AJ (in respect of underground telecommunications cables)	NONE
4/63	Acquisition of rights over and temporary possession and use of 51 square metres, or thereabouts, of woodland situated to the north east of Hut Hill Cottage and to the south west of Cockcrow Hill, in the Borough of Guildford, designated as a Site of Special Scientific Interest and Open Space Appears on Sheet 4	Surrey County Council c/o Head of Legal Services County Hall Penrhyn Road Kingston upon Thames KT1 2DN	Highways England Company Limited Bridge House 1 Walnut Tree Close Guildford GU1 4LZ	Surrey County Council c/o Head of Legal Services County Hall Penrhyn Road Kingston upon Thames KT1 2DN	NONE



			CATEGORY 1		CATEGORY 2
(1) Number on Plan	(2) Extent, description and situation of land or right to be acquired	(3) Owners or reputed owners	(4) Lessees, tenants, reputed lessees or reputed tenants	(5) Occupiers	(6) Other persons with interests
4/64	Temporary possession and use of 100 square metres, or thereabouts, of woodland situated to the north east of Hut Hill Cottage and to the north west of Currie's Clump, in the Borough of Guildford, designated as a Site of Special Scientific Interest and Open Space Appears on Sheet 4	Surrey County Council c/o Head of Legal Services County Hall Penrhyn Road Kingston upon Thames KT1 2DN	Highways England Company Limited Bridge House 1 Walnut Tree Close Guildford GU1 4LZ	Surrey County Council c/o Head of Legal Services County Hall Penrhyn Road Kingston upon Thames KT1 2DN	NONE
4/65	Temporary possession and use of 85 square metres, or thereabouts, of woodland and path situated to north east of Hut Hill and to the north west of Currie's Clump, in the Borough of Guildford, designated as a Site of Special Scientific Interest and Open Space Appears on Sheet 4	Surrey County Council c/o Head of Legal Services County Hall Penrhyn Road Kingston upon Thames KT1 2DN	Surrey Wildlife Trust School Lane Pirbright Woking GU24 0JN (as reputed leaseholder)	Surrey Wildlife Trust School Lane Pirbright Woking GU24 0JN	NONE
4/66	Temporary possession and use of 59 square metres, or thereabouts, of woodland situated to the north east of Hut Hill Cottage and to the north west of Currie's Clump, in the Borough of Guildford, designated as a Site of Special Scientific Interest and Common Land Appears on Sheet 4	Highways England Company Limited Bridge House 1 Walnut Tree Close Guildford GU1 4LZ	NONE	Surrey County Council c/o Head of Legal Services County Hall Penrhyn Road Kingston upon Thames KT1 2DN	NONE
4/66a	Temporary possession and use of 9 square metres, or thereabouts, of woodland situated to the north east of Hut Hill Cottage and to the north west of Currie's Clump, in the Borough of Guildford, designated as a Site of Special Scientific Interest and Common Land Appears on Sheet 4	Surrey County Council c/o Head of Legal Services County Hall Penrhyn Road Kingston upon Thames KT1 2DN	Highways England Company Limited Bridge House 1 Walnut Tree Close Guildford GU1 4LZ	Surrey County Council c/o Head of Legal Services County Hall Penrhyn Road Kingston upon Thames KT1 2DN	NONE

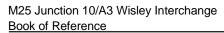




			CATEGORY 1		CATEGORY 2
(1) Number on Plan	(2) Extent, description and situation of land or right to be acquired	(3) Owners or reputed owners	(4) Lessees, tenants, reputed lessees or reputed tenants	(5) Occupiers	(6) Other persons with interests
4/67	Acquisition of rights over and temporary possession and use of 6 square metres, or thereabouts, of woodland situated to the north east of Hut Hill Cottage and to the north west of Currie's Clump, in the Borough of Guildford, designated as a Site of Special Scientific Interest and Common Land Appears on Sheet 4	Highways England Company Limited Bridge House 1 Walnut Tree Close Guildford GU1 4LZ	NONE	Surrey County Council c/o Head of Legal Services County Hall Penrhyn Road Kingston upon Thames KT1 2DN	NONE
4/68	NUMBER NOT USED	NUMBER NOT USED	NUMBER NOT USED	NUMBER NOT USED	NUMBER NOT USED
4/69	Temporary possession and use of 2,018 square metres, or thereabouts, of car park, wooded area and logging compound situated to the north east of Hut Hill Cottage and to the north west of Currie's Clump, in the Borough of Guildford, designated as a Site of Special Scientific Interest and Common Land Appears on Sheets 4 and 21	Surrey County Council c/o Head of Legal Services County Hall Penrhyn Road Kingston upon Thames KT1 2DN	Surrey Wildlife Trust School Lane Pirbright Woking GU24 0JN (as reputed leaseholder) Euroforest Limited Karlstad House 3 Merchants Drive Parkhouse Carlisle CA3 0JW	Euroforest Limited Karlstad House 3 Merchants Drive Parkhouse Carlisle CA3 0JW	Ronald George Alderson Park Barn Farm Wisley Common Woking GU23 6QS (see Part 2 for a description) Unknown (see Part 2 for a description)
4/70	NUMBER NOT USED	NUMBER NOT USED	NUMBER NOT USED	NUMBER NOT USED	NUMBER NOT USED
4/71	NUMBER NOT USED	NUMBER NOT USED	NUMBER NOT USED	NUMBER NOT USED	NUMBER NOT USED



			CATEGORY 1		CATEGORY 2
(1)	(2)	(3)	(4)	(5)	(6)
Number on Plan	Extent, description and situation of land or right to be acquired	Owners or reputed owners	Lessees, tenants, reputed lessees or reputed tenants	Occupiers	Other persons with interests
4/72	Acquisition of rights over and temporary possession and use of 4,416 square metres, or thereabouts, of private tracks, car park, woodland and logging compound situated to the north east of Hut Hill Cottage and to the south west of Cockcrow Hill, in the Borough of Guildford, designated as a Site of Special Scientific Interest and Common Land Appears on Sheets 4 and 21	Surrey County Council c/o Head of Legal Services County Hall Penrhyn Road Kingston upon Thames KT1 2DN	Surrey Wildlife Trust School Lane Pirbright Woking GU24 0JN (as reputed leaseholder) Euroforest Limited Karlstad House 3 Merchants Drive Parkhouse Carlisle CA3 0JW	Euroforest Limited Karlstad House 3 Merchants Drive Parkhouse Carlisle CA3 0JW	Ronald George Alderson Park Barn Farm Wisley Common Woking GU23 6QS (see Part 2 for a description) Unknown (see Part 2 for a description)
4/73	Acquisition of rights over and temporary possession and use of 21 square metres, or thereabouts, of woodland situated to the north east of Hut Hill Cottage and to the north west of Currie's Clump, in the Borough of Guildford, designated as a Site of Special Scientific Interest and Common Land Appears on Sheet 4	Highways England Company Limited Bridge House 1 Walnut Tree Close Guildford GU1 4LZ	NONE	Surrey County Council c/o Head of Legal Services County Hall Penrhyn Road Kingston upon Thames KT1 2DN	NONE
4/74	Temporary possession and use of 41 square metres, or thereabouts, of woodland and track situated to the north east of Hut Hill Cottage and to the south west of Cockcrow Hill, in the Borough of Guildford, designated as a Site of Special Scientific Interest and Common Land Appears on Sheet 4	Surrey County Council c/o Head of Legal Services County Hall Penrhyn Road Kingston upon Thames KT1 2DN	Surrey Wildlife Trust School Lane Pirbright Woking GU24 0JN (as reputed leaseholder)	Surrey Wildlife Trust School Lane Pirbright Woking GU24 0JN (as reputed occupier)	Unknown (see Part 2 for a description)
4/75	Acquisition of rights over and temporary possession and use of 7 square metres, or thereabouts, of woodland situated to the north east of Hut Hill Cottage and to the north west of Currie's Clump, in the Borough of Guildford, designated as a Site of Special Scientific Interest and Common Land Appears on Sheet 4	Highways England Company Limited Bridge House 1 Walnut Tree Close Guildford GU1 4LZ	NONE	Surrey County Council c/o Head of Legal Services County Hall Penrhyn Road Kingston upon Thames KT1 2DN	NONE






			CATEGORY 1		CATEGORY 2
(1) Number on Plan	(2) Extent, description and situation of land or right to be acquired	(3) Owners or reputed owners	(4) Lessees, tenants, reputed lessees or reputed tenants	(5) Occupiers	(6) Other persons with interests
4/76	Temporary possession and use of 31 square metres, or thereabouts, of wooded area situated to the north east of Hut Hill Cottage and to the north west of Currie's Clump, in the Borough of Guildford, designated as a Site of Special Scientific Interest and Common Land Appears on Sheet 4	Highways England Company Limited Bridge House 1 Walnut Tree Close Guildford GU1 4LZ	NONE	Surrey County Council c/o Head of Legal Services County Hall Penrhyn Road Kingston upon Thames KT1 2DN	NONE
4/77	NUMBER NOT USED	NUMBER NOT USED	NUMBER NOT USED	NUMBER NOT USED	NUMBER NOT USED
4/78	Temporary possession and use of 9 square metres, or thereabouts, of woodland situated to the north east of Hut Hill Cottage and to the north west of Currie's Clump, in the Borough of Guildford, designated as a Site of Special Scientific Interest and Common Land Appears on Sheet 4	Surrey County Council c/o Head of Legal Services County Hall Penrhyn Road Kingston upon Thames KT1 2DN	Highways England Company Limited Bridge House 1 Walnut Tree Close Guildford GU1 4LZ	Surrey County Council c/o Head of Legal Services County Hall Penrhyn Road Kingston upon Thames KT1 2DN	NONE
4/78a	Temporary possession and use of 47 square metres, or thereabouts, of woodland situated to the north east of Hut Hill Cottage and to the north west of Currie's Clump, in the Borough of Guildford, designated as a Site of Special Scientific Interest and Open Space Appears on Sheet 4	Surrey County Council c/o Head of Legal Services County Hall Penrhyn Road Kingston upon Thames KT1 2DN	Highways England Company Limited Bridge House 1 Walnut Tree Close Guildford GU1 4LZ	Surrey County Council c/o Head of Legal Services County Hall Penrhyn Road Kingston upon Thames KT1 2DN	NONE





			CATEGORY 1		CATEGORY 2
(1) Number on Plan	(2) Extent, description and situation of land or right to be acquired	(3) Owners or reputed owners	(4) Lessees, tenants, reputed lessees or reputed tenants	(5) Occupiers	(6) Other persons with interests
4/79	Temporary possession and use of 17 square metres, or thereabouts, of woodland situated to the north east of Hut Hill Cottage and to the north west of Currie's Clump, in the Borough of Guildford, designated as a Site of Special Scientific Interest and Open Space Appears on Sheet 4	Surrey County Council c/o Head of Legal Services County Hall Penrhyn Road Kingston upon Thames KT1 2DN Highways England Company Limited Bridge House 1 Walnut Tree Close Guildford GU1 4LZ (in respect of unregistered highway land)	NONE	Highways England Company Limited Bridge House 1 Walnut Tree Close Guildford GU1 4LZ	NONE
4/79a	Acquisition of rights over and temporary possession and use of 1 square metres, or thereabouts, of woodland situated to the north east of Hut Hill Cottage and to the north west of Currie's Clump, in the Borough of Guildford, designated as a Site of Special Scientific Interest and Common Land Appears on Sheet 4	Surrey County Council c/o Head of Legal Services County Hall Penrhyn Road Kingston upon Thames KT1 2DN	Highways England Company Limited Bridge House 1 Walnut Tree Close Guildford GU1 4LZ	Surrey County Council c/o Head of Legal Services County Hall Penrhyn Road Kingston upon Thames KT1 2DN	NONE
4/80	Temporary possession and use of 7 square metres, or thereabouts, of woodland situated to the north east of Hut Hill Cottage and to the north west of Currie's Clump, in the Borough of Guildford, designated as a Site of Special Scientific Interest and Open Space Appears on Sheet 4	Surrey County Council c/o Head of Legal Services County Hall Penrhyn Road Kingston upon Thames KT1 2DN	Surrey Wildlife Trust School Lane Pirbright Woking GU24 0JN	Surrey Wildlife Trust School Lane Pirbright Woking GU24 0JN	NONE





		CATEGORY 1			CATEGORY 2
(1) Number on Plan	(2) Extent, description and situation of land or right to be acquired	(3) Owners or reputed owners	(4) Lessees, tenants, reputed lessees or reputed tenants	(5) Occupiers	(6) Other persons with interests
4/81	Temporary possession and use of 49 square metres, or thereabouts, of woodland situated to the north east of Hut Hill Cottage and to the north west of Currie's Clump, in the Borough of Guildford, designated as a Site of Special Scientific Interest and Open Space Appears on Sheet 4	Surrey County Council c/o Head of Legal Services County Hall Penrhyn Road Kingston upon Thames KT1 2DN Highways England Company Limited Bridge House 1 Walnut Tree Close Guildford GU1 4LZ (in respect of unregistered highway land)	NONE	Highways England Company Limited Bridge House 1 Walnut Tree Close Guildford GU1 4LZ	NONE
4/81a	Temporary possession and use of 3 square metres, or thereabouts, of woodland situated to the north east of Hut Hill Cottage and to the north west of Currie's Clump, in the Borough of Guildford, designated as a Site of Special Scientific Interest and Common Land Appears on Sheet 4	Surrey County Council c/o Head of Legal Services County Hall Penrhyn Road Kingston upon Thames KT1 2DN Highways England Company Limited Bridge House 1 Walnut Tree Close Guildford GU1 4LZ (in respect of unregistered highway land)	NONE	Highways England Company Limited Bridge House 1 Walnut Tree Close Guildford GU1 4LZ	NONE





			CATEGORY 1		CATEGORY 2
(1) Number on Plan	(2) Extent, description and situation of land or right to be acquired	(3) Owners or reputed owners	(4) Lessees, tenants, reputed lessees or reputed tenants	(5) Occupiers	(6) Other persons with interests
4/82	Acquisition of rights over and temporary possession and use of 95 square metres, or thereabouts, of woodland and public footpath (FP 17) situated to the north east of Hut Hill Cottage and to the north west of Currie's Clump, in the Borough of Guildford, designated as a Site of Special Scientific Interest and Open Space Appears on Sheet 4	Surrey County Council c/o Head of Legal Services County Hall Penrhyn Road Kingston upon Thames KT1 2DN Highways England Company Limited Bridge House 1 Walnut Tree Close Guildford GU1 4LZ (in respect of unregistered highway land)	NONE	Highways England Company Limited Bridge House 1 Walnut Tree Close Guildford GU1 4LZ Surrey County Council c/o Head of Legal Services County Hall Penrhyn Road Kingston upon Thames KT1 2DN (in respect of public footpath (FP 17))	NONE
4/83	All interest and rights in 24 square metres, or thereabouts, of woodland situated to the north east of Hut Hill Cottage and to the north west of Currie's Clump, in the Borough of Guildford, designated as a Site of Special Scientific Interest and Open Space Appears on Sheet 4	Surrey County Council c/o Head of Legal Services County Hall Penrhyn Road Kingston upon Thames KT1 2DN	Highways England Company Limited Bridge House 1 Walnut Tree Close Guildford GU1 4LZ	Surrey County Council c/o Head of Legal Services County Hall Penrhyn Road Kingston upon Thames KT1 2DN	NONE



			CATEGORY 1		CATEGORY 2
(1) Number on	(2) Extent, description and situation of	(3)	(4)	(5)	(6)
Plan	land or right to be acquired	Owners or reputed owners	Lessees, tenants, reputed lessees or reputed tenants	Occupiers	Other persons with interests
4/84	Temporary possession and use of 377 square metres, or thereabouts, of woodland and public footpath (FP 17) situated to the north east of Hut Hill Cottage and to the north west of Currie's Clump, in the Borough of Guildford, designated as a Site of Special Scientific Interest and Open Space Appears on Sheet 4	Surrey County Council c/o Head of Legal Services County Hall Penrhyn Road Kingston upon Thames KT1 2DN Highways England Company Limited Bridge House 1 Walnut Tree Close Guildford GU1 4LZ (in respect of unregistered highway land)	NONE	Highways England Company Limited Bridge House 1 Walnut Tree Close Guildford GU1 4LZ Surrey County Council c/o Head of Legal Services County Hall Penrhyn Road Kingston upon Thames KT1 2DN (in respect of public footpath (FP 17)) British Telecommunications plc 81 Newgate Street London EC1A 7AJ (in respect of underground telecommunications cables)	NONE
4/85	All interests and rights in 81 square metres, or thereabouts, of woodland situated to the north east of Hut Hill Cottage and to the north west of Currie's Clump, in the Borough of Guildford, designated as a Site of Special Scientific Interest and Open Space Appears on Sheet 4	Surrey County Council c/o Head of Legal Services County Hall Penrhyn Road Kingston upon Thames KT1 2DN	Highways England Company Limited Bridge House 1 Walnut Tree Close Guildford GU1 4LZ	Surrey County Council c/o Head of Legal Services County Hall Penrhyn Road Kingston upon Thames KT1 2DN Affinity Water Limited Tamblin Way Hatfield AL10 9EZ (in respect of underground water mains) South Eastern Power Networks plc Newington House 237 Southwark Bridge Road London SE1 6NP (in respect of underground electricity distribution cables)	NONE



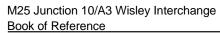
			CATEGORY 1		CATEGORY 2
(1) Number on Plan	(2) Extent, description and situation of land or right to be acquired	(3) Owners or reputed owners	(4) Lessees, tenants, reputed	(5) Occupiers	(6) Other persons with interests
4/86	All interests and rights in 553 square metres, or thereabouts, of woodland and public footpath (FP 17) situated to the north east of Hut Hill Cottage and to the north west of Currie's Clump, in the Borough of Guildford, designated as a Site of Special Scientific Interest and Open Space Appears on Sheet 4	Surrey County Council c/o Head of Legal Services County Hall Penrhyn Road Kingston upon Thames KT1 2DN Highways England Company Limited Bridge House 1 Walnut Tree Close Guildford GU1 4LZ (in respect of unregistered highway land)	NONE	Highways England Company Limited Bridge House 1 Walnut Tree Close Guildford GU1 4LZ Surrey County Council c/o Head of Legal Services County Hall Penrhyn Road Kingston upon Thames KT1 2DN (in respect of public footpath (FP 17)) British Telecommunications plc 81 Newgate Street London EC1A 7AJ (in respect of underground telecommunications cables) South Eastern Power Networks plc Newington House 237 Southwark Bridge Road London SE1 6NP (in respect of underground electricity distribution cables)	NONE
4/86a	Acquisition of rights over and temporary possession and use of 73 square metres, or thereabouts, of woodland and public footpath (FP 17) situated to the north east of Hut Hill Cottage and to the north west of Currie's Clump, in the Borough of Guildford, designated as a Site of Special Scientific Interest and Open Space Appears on Sheet 4	Surrey County Council c/o Head of Legal Services County Hall Penrhyn Road Kingston upon Thames KT1 2DN Highways England Company Limited Bridge House 1 Walnut Tree Close Guildford GU1 4LZ (in respect of unregistered highway land)	NONE	Highways England Company Limited Bridge House 1 Walnut Tree Close Guildford GU1 4LZ Surrey County Council c/o Head of Legal Services County Hall Penrhyn Road Kingston upon Thames KT1 2DN (in respect of public footpath (FP 17))	NONE



			CATEGORY 1		
(1) Number on Plan	(2) Extent, description and situation of land or right to be acquired	(3) Owners or reputed owners	(4) Lessees, tenants, reputed lessees or reputed tenants	(5) Occupiers	(6) Other persons with interests
4/87	All interests and rights in 8,352 square metres, or thereabouts, of private accessway, woodland, path and overhead electricity distribution lines situated to the east of Pond Farm and to the north of Currie's Clump, in the Borough of Guildford, designated as a Site of Special Scientific Interest and Open Space Appears on Sheets 4 and 5	Surrey County Council c/o Head of Legal Services County Hall Penrhyn Road Kingston upon Thames KT1 2DN	Surrey Wildlife Trust School Lane Pirbright Woking GU24 0JN (as reputed leaseholder)	Surrey Wildlife Trust School Lane Pirbright Woking GU24 0JN British Telecommunications plc 81 Newgate Street London EC1A 7AJ (in respect of underground telecommunications cables) Southern Gas Networks plc St. Lawrence House Station Approach Horley RH6 9HJ (in respect of underground gas mains) South Eastern Power Networks plc Newington House 237 Southwark Bridge Road London SE1 6NP (in respect of overhead electricity distribution lines)	NONE
4/88	Temporary possession and use of 4,845 square metres, or thereabouts, of private accessway, woodland and path situated to the south of Cockcrow Hill and to the north of Currie's Clump, in the Borough of Guildford, designated as a Site of Special Scientific Interest and Open Space Appears on Sheets 4 and 5	Surrey County Council c/o Head of Legal Services County Hall Penrhyn Road Kingston upon Thames KT1 2DN	Surrey Wildlife Trust School Lane Pirbright Woking GU24 0JN (as reputed leaseholder)	Surrey Wildlife Trust School Lane Pirbright Woking GU24 0JN	NONE




		CATEGORY 1 CATEGORY 2			
(1)	(2)	(3)	(4)	(5)	(6)
Number on Plan	Extent, description and situation of land or right to be acquired	Owners or reputed owners	Lessees, tenants, reputed lessees or reputed tenants	Occupiers	Other persons with interests
5/1	Temporary possession and use of 2,881 square metres, or thereabouts, of woodland, private track and path situated to the south east of Cockcrow Hill and to the south of Redhill Bottom, in the Borough of Guildford, designated as a Site of Special Scientific Interest and Open Space Appears on Sheets 5 and 13	Surrey County Council c/o Head of Legal Services County Hall Penrhyn Road Kingston upon Thames KT1 2DN	Surrey Wildlife Trust School Lane Pirbright Woking GU24 0JN (as reputed leaseholder)	Surrey Wildlife Trust School Lane Pirbright Woking GU24 0JN (as reputed occupier)	NONE
5/1a	All interests and rights in 2,910 square metres, or thereabouts, of woodland and private track situated to the east of Cockcrow Hill and to the south west of Redhill Bottom, in the Borough of Guildford, designated as a Site of Special Scientific Interest and Open Space Appears on Sheet 5	Surrey County Council c/o Head of Legal Services County Hall Penrhyn Road Kingston upon Thames KT1 2DN	Surrey Wildlife Trust School Lane Pirbright Woking GU24 0JN (as reputed leaseholder)	Surrey Wildlife Trust School Lane Pirbright Woking GU24 0JN (as reputed occupier)	NONE
5/1b	No interests or rights to be acquired in 716 square metres, or thereabouts, of private track situated to the south east of Sandpit Hill and to the south west of Breach Hill Wood, in the Borough of Guildford, designated as a Site of Special Scientific Interest and Open Space Appears on Sheets 5 and 13	Surrey County Council c/o Head of Legal Services County Hall Penrhyn Road Kingston upon Thames KT1 2DN	Surrey Wildlife Trust School Lane Pirbright Woking GU24 0JN (as reputed leaseholder)	Surrey Wildlife Trust School Lane Pirbright Woking GU24 0JN (as reputed occupier)	NONE
5/1c	Acquisition of rights over and temporary possession and use of 932 square metres, or thereabouts, of woodland and drain situated to the south east of Sandpit Hill and to the west of Breach Hill Wood, in the Borough of Guildford, designated as a Site of Special Scientific Interest and Open Space Appears on Sheet 5	Surrey County Council c/o Head of Legal Services County Hall Penrhyn Road Kingston upon Thames KT1 2DN	Surrey Wildlife Trust School Lane Pirbright Woking GU24 0JN (as reputed leaseholder)	Surrey Wildlife Trust School Lane Pirbright Woking GU24 0JN (as reputed occupier)	NONE





			CATEGORY 1		CATEGORY 2
(1) Number on Plan	(2) Extent, description and situation of land or right to be acquired	(3) Owners or reputed owners	(4) Lessees, tenants, reputed lessees or reputed tenants	(5) Occupiers	(6) Other persons with interests
5/1d	Acquisition of rights over and temporary possession and use of 1,800 square metres, or thereabouts, of woodland and private track situated to the south east of Sandpit Hill and to the west of Breach Hill Wood, in the Borough of Guildford, designated as a Site of Special Scientific Interest and Open Space Appears on Sheets 5 and 13	Surrey County Council c/o Head of Legal Services County Hall Penrhyn Road Kingston upon Thames KT1 2DN	Surrey Wildlife Trust School Lane Pirbright Woking GU24 0JN (as reputed leaseholder)	Surrey Wildlife Trust School Lane Pirbright Woking GU24 0JN (as reputed occupier)	NONE
5/2	Temporary possession and use of 1,404 square metres, or thereabouts, of woodland, drain and private track situated to the east of Sandpit Hill and to the west of Breach Hill Wood, in the Borough of Guildford, designated as a Site of Special Scientific Interest and Open Space Appears on Sheets 5 and 13	Surrey County Council c/o Head of Legal Services County Hall Penrhyn Road Kingston upon Thames KT1 2DN	Surrey Wildlife Trust School Lane Pirbright Woking GU24 0JN (as reputed leaseholder)	Surrey Wildlife Trust School Lane Pirbright Woking GU24 0JN (as reputed occupier)	NONE
5/2a	Temporary possession and use of 41 square metres, or thereabouts, of woodland situated to the east of Sandpit Hill and to the west of Breach Hill Wood, in the Borough of Guildford, designated as a Site of Special Scientific Interest and Open Space Appears on Sheet 5	Surrey County Council c/o Head of Legal Services County Hall Penrhyn Road Kingston upon Thames KT1 2DN	Surrey Wildlife Trust School Lane Pirbright Woking GU24 0JN (as reputed leaseholder)	Surrey Wildlife Trust School Lane Pirbright Woking GU24 0JN (as reputed occupier)	NONE





		CATEGORY 1			CATEGORY 2
(1) Number on Plan	(2) Extent, description and situation of land or right to be acquired	(3) Owners or reputed owners	(4) Lessees, tenants, reputed lessees or reputed tenants	(5) Occupiers	(6) Other persons with interests
5/3	All interests and rights in 27,170 square metres, or thereabouts, of motorway (London Orbital Motorway (M25)) situated to the south of Redhill Bottom and to the north east of Cockcrow Hill, in the Borough of Guildford Appears on Sheets 5 and 13	Highways England Company Limited Bridge House 1 Walnut Tree Close Guildford GU1 4LZ (in respect of unregistered highway land)	NONE	Mark Jeremy Orton KPMG LLP One Snowhill Snow Hill Queensway Birmingham B4 6GH (in respect of national roads telecommunications services) (as liquidator to GeneSYS Telecommunications Limited) Nicholas James Timpson KPMG LLP One Snowhill Snow Hill Queensway Birmingham B4 6GH (in respect of national roads telecommunications services) (as liquidator to GeneSYS Telecommunications Limited) Highways England Company Limited Bridge House 1 Walnut Tree Close Guildford GU1 4LZ (as highway authority)	NONE



			CATEGORY 1		CATEGORY 2
(1) Number on Plan	(2) Extent, description and situation of land or right to be acquired	(3) Owners or reputed owners	(4) Lessees, tenants, reputed lessees or reputed tenants	(5) Occupiers	(6) Other persons with interests
5/4	All interests and rights in 7,181 square metres, or thereabouts, of motorway (London Orbital Motorway (M25)) and roundabout under bridge carrying public adopted highway (Portsmouth Road (A3)) situated to the south west of Redhill Bottom and to the north of Sandpit Hill, in the Borough of Guildford Appears on Sheet 5	Highways England Company Limited Bridge House 1 Walnut Tree Close Guildford GU1 4LZ (in respect of unregistered highway land)	NONE	British Telecommunications plc 81 Newgate Street London EC1A 7AJ (in respect of underground telecommunications cables) Mark Jeremy Orton KPMG LLP One Snowhill Snow Hill Queensway Birmingham B4 6GH (in respect of national roads telecommunications services) (as liquidator to GeneSYS Telecommunications Limited) Nicholas James Timpson KPMG LLP One Snowhill Snow Hill Queensway Birmingham B4 6GH (in respect of national roads telecommunications services) (as liquidator to GeneSYS Telecommunications services) (as liquidator to GeneSYS Telecommunications Limited) Highways England Company Limited Bridge House 1 Walnut Tree Close Guildford GU1 4LZ (as highway authority)	NONE






			CATEGORY 1		CATEGORY 2
(1) Number on Plan	(2) Extent, description and situation of land or right to be acquired	(3) Owners or reputed owners	(4) Lessees, tenants, reputed lessees or reputed tenants	(5) Occupiers	(6) Other persons with interests
5/5	All interests and rights in 14,834 square metres, or thereabouts, of woodland, drains and public bridleway (BW 12) situated to the north west of Breach Hill Wood and to the south east of Foxwarren Park, in the Borough of Guildford, designated as a Site of Special Scientific Interest and Open Space Appears on Sheets 5, 6 and 13	Surrey County Council c/o Head of Legal Services County Hall Penrhyn Road Kingston upon Thames KT1 2DN	Surrey Wildlife Trust School Lane Pirbright Woking GU24 0JN	Surrey County Council c/o Head of Legal Services County Hall Penrhyn Road Kingston upon Thames KT1 2DN (in respect of public bridleway (BW 12)) Surrey Wildlife Trust School Lane Pirbright Woking GU24 0JN Affinity Water Limited Tamblin Way Hatfield AL10 9EZ (in respect of underground water mains) British Telecommunications plc 81 Newgate Street London EC1A 7AJ (in respect of underground telecommunications cables)	NONE



		CATEGORY 1		CATEGORY 2
	(3)	(4)	(5)	(6)
ent, description and situation of	Owners or reputed owners	Lessees, tenants, reputed	Occupiers	Other persons with interests
d or right to be acquired		lessees or reputed tenants		
interests and rights in 1,933 square etres, or thereabouts, of public opted highway (Portsmouth Road 3)) and public bridleway (BW 12) uated to the west of Redhill Bottom d to the north east of Cockcrow Hill, in a Borough of Guildford pears on Sheet 5	Highways England Company Limited Bridge House 1 Walnut Tree Close Guildford GU1 4LZ (in respect of unregistered highway land)	NONE NONE	Surrey County Council c/o Head of Legal Services County Hall Penrhyn Road Kingston upon Thames KT1 2DN (in respect of public bridleway (BW 12)) British Telecommunications plc 81 Newgate Street London EC1A 7AJ (in respect of underground telecommunications cables) Mark Jeremy Orton KPMG LLP One Snowhill Snow Hill Queensway Birmingham B4 6GH (in respect of national roads telecommunications services) (as liquidator to GeneSYS Telecommunications Limited) Nicholas James Timpson KPMG LLP One Snowhill Snow Hill Queensway Birmingham B4 6GH (in respect of national roads telecommunications Limited) Nicholas James Timpson KPMG LLP One Snowhill Snow Hill Queensway Birmingham B4 6GH (in respect of national roads telecommunications services) (as liquidator to GeneSYS Telecommunications Limited) Highways England Company Limited Bridge House 1 Walnut Tree Close Guildford GU1 4LZ	NONE
ii et ua d	nt, description and situation of or right to be acquired Interests and rights in 1,933 square res, or thereabouts, of public pted highway (Portsmouth Road and public bridleway (BW 12) ated to the west of Redhill Bottom to the north east of Cockcrow Hill, in Borough of Guildford	or right to be acquired Interests and rights in 1,933 square res, or thereabouts, of public pred highway (Portsmouth Road of an apublic bridleway (BW 12) ated to the west of Redhill Bottom to the north east of Cockcrow Hill, in Borough of Guildford Highways England Company Limited Bridge House 1 Walnut Tree Close Guildford GUI 4LZ (in respect of unregistered highway)	nt, description and situation of or right to be acquired Company	nt, description and situation of or right to be acquired Interests and rights in 1,33 square res, or thereabouts, of public active dilighway Portsmoll Wood, protecting the west of Redhill Bottom to the north east of Cockcrow Hill, in Borough of Guildford ears on Sheet 5 Highways England Company Limited Lessees, tenants, reputed lessees or reputed tenants NONE NONE NONE Surrey County Council of Dead of Legal Services County Hill in Borough of Guildford (St. 14.2 (In respect of Individual Ports of Mark Jeremy On Thames (T. 12.2)) (In respect of Jublic bridleway (BW 12.2)) British Telecommunications pic 81 Newgate Street London EC1A 7AJ (In respect of Individual Ports of Interespect of Interespect of I



			CATEGORY 2		
(1) Number on	(2) Extent, description and situation of	(3) Owners or reputed owners	(4) Lessees, tenants, reputed	(5) Occupiers	(6) Other persons with interests
Plan 5/7	Acquisition of rights over and temporary possession and use of 809 square metres, or thereabouts, of woodland and drain situated to the north of Redhill Bottom and to the north east of Cockcrow Hill, in the Borough of Guildford, designated as a Site of Special Scientific Interest and Open Space Appears on Sheet 5	Surrey County Council c/o Head of Legal Services County Hall Penrhyn Road Kingston upon Thames KT1 2DN	Surrey Wildlife Trust School Lane Pirbright Woking GU24 0JN	Surrey Wildlife Trust School Lane Pirbright Woking GU24 0JN Affinity Water Limited Tamblin Way Hatfield AL10 9EZ (in respect of underground water mains)	NONE
5/7a	Acquisition of rights over and temporary possession and use of 2,592 square metres, or thereabouts, of woodland, drain and public bridleway (BW 12) situated to the north east of Sandpit Hill and to the west of Chatley Wood, in the Borough of Guildford, designated as a Site of Special Scientific Interest and Open Space Appears on Sheets 5 and 13	Surrey County Council c/o Head of Legal Services County Hall Penrhyn Road Kingston upon Thames KT1 2DN	Surrey Wildlife Trust School Lane Pirbright Woking GU24 0JN	Surrey County Council c/o Head of Legal Services County Hall Penrhyn Road Kingston upon Thames KT1 2DN (in respect of public bridleway (BW 12)) Surrey Wildlife Trust School Lane Pirbright Woking GU24 0JN British Telecommunications plc 81 Newgate Street London EC1A 7AJ (in respect of underground telecommunications cables)	NONE
5/7b	Temporary possession and use of 1,468 square metres, or thereabouts, of woodland and drain situated to the south east of Redhill Bottom and to the south west of Chatley Wood, in the Borough of Guildford, designated as a Site of Special Scientific Interest and Open Space Appears on Sheets 5 and 13	Surrey County Council c/o Head of Legal Services County Hall Penrhyn Road Kingston upon Thames KT1 2DN	Surrey Wildlife Trust School Lane Pirbright Woking GU24 0JN	Surrey Wildlife Trust School Lane Pirbright Woking GU24 0JN	NONE





		CATEGORY 1			CATEGORY 2
(1) Number on Plan	(2) Extent, description and situation of land or right to be acquired	(3) Owners or reputed owners	(4) Lessees, tenants, reputed lessees or reputed tenants	(5) Occupiers	(6) Other persons with interests
5/7c	Acquisition of rights over and temporary possession and use of 1,976 square metres, or thereabouts, of woodland situated to the south of Foxwarren Cottage and to the north of Redhill Bottom, in the Borough of Guildford, designated as a Site of Special Scientific Interest and Open Space Appears on Sheets 5 and 6	Surrey County Council c/o Head of Legal Services County Hall Penrhyn Road Kingston upon Thames KT1 2DN	Surrey Wildlife Trust School Lane Pirbright Woking GU24 0JN	Surrey Wildlife Trust School Lane Pirbright Woking GU24 0JN	NONE
5/7d	Acquisition of rights over and temporary possession and use of 139 square metres, or thereabouts, of woodland and public bridleway (BW 12) situated to the north east of Cockcrow Hill and to the west of Chatley Wood, in the Borough of Guildford, designated as a Site of Special Scientific Interest and Open Space Appears on Sheet 5	Surrey County Council c/o Head of Legal Services County Hall Penrhyn Road Kingston upon Thames KT1 2DN	Surrey Wildlife Trust School Lane Pirbright Woking GU24 0JN	Surrey County Council c/o Head of Legal Services County Hall Penrhyn Road Kingston upon Thames KT1 2DN (in respect of public bridleway (BW 12)) Surrey Wildlife Trust School Lane Pirbright Woking GU24 0JN British Telecommunications plc 81 Newgate Street London EC1A 7AJ (in respect of underground telecommunications cables)	NONE





		CATEGORY 1			CATEGORY 2
(1) Number on Plan	(2) Extent, description and situation of land or right to be acquired	(3) Owners or reputed owners	(4) Lessees, tenants, reputed lessees or reputed tenants	(5) Occupiers	(6) Other persons with interests
5/7e	Acquisition of rights over and temporary possession and use of 65 square metres, or thereabouts, of woodland and public bridleway (BW 12) situated to the north east of Cockcrow Hill and to the west of Chatley Wood, in the Borough of Guildford, designated as a Site of Special Scientific Interest and Open Space Appears on Sheet 5	Surrey County Council c/o Head of Legal Services County Hall Penrhyn Road Kingston upon Thames KT1 2DN	Surrey Wildlife Trust School Lane Pirbright Woking GU24 0JN	Surrey County Council c/o Head of Legal Services County Hall Penrhyn Road Kingston upon Thames KT1 2DN (in respect of public bridleway (BW 12)) Surrey Wildlife Trust School Lane Pirbright Woking GU24 0JN British Telecommunications plc 81 Newgate Street London EC1A 7AJ (in respect of underground telecommunications cables)	NONE



			CATEGORY 1		CATEGORY 2
(1)	(2)	(3)	(4)	(5)	(6)
Number on Plan	Extent, description and situation of land or right to be acquired	Owners or reputed owners	Lessees, tenants, reputed lessees or reputed tenants	Occupiers	Other persons with interests
5/8	Acquisition of rights over and temporary possession and use of 1,314 square metres, or thereabouts, of woodland, drain and public bridleway (BW 12) situated to the north east of Redhill Bottom and to the west of Chatley Wood, in the Borough of Guildford, designated as a Site of Special Scientific Interest and Open Space Appears on Sheets 5 and 13	Surrey County Council c/o Head of Legal Services County Hall Penrhyn Road Kingston upon Thames KT1 2DN	Surrey Wildlife Trust School Lane Pirbright Woking GU24 0JN	Surrey County Council c/o Head of Legal Services County Hall Penrhyn Road Kingston upon Thames KT1 2DN (in respect of public bridleway (BW 12)) Surrey Wildlife Trust School Lane Pirbright Woking GU24 0JN Affinity Water Limited Tamblin Way Hatfield AL10 9EZ (in respect of underground water mains) British Telecommunications plc 81 Newgate Street London EC1A 7AJ (in respect of underground telecommunications cables)	NONE
5/8a	Acquisition of rights over and temporary possession and use of 73 square metres, or thereabouts, of woodland and drain situated to the north east of Cockcrow Hill and to the west of Chatley Wood, in the Borough of Guildford, designated as a Site of Special Scientific Interest and Open Space Appears on Sheet 5	Surrey County Council c/o Head of Legal Services County Hall Penrhyn Road Kingston upon Thames KT1 2DN	Surrey Wildlife Trust School Lane Pirbright Woking GU24 0JN	Surrey Wildlife Trust School Lane Pirbright Woking GU24 0JN Affinity Water Limited Tamblin Way Hatfield AL10 9EZ (in respect of underground water mains)	NONE



			CATEGORY 1		CATEGORY 2
(1) Number on Plan	(2) Extent, description and situation of land or right to be acquired	(3) Owners or reputed owners	(4) Lessees, tenants, reputed lessees or reputed tenants	(5) Occupiers	(6) Other persons with interests
5/8b	Acquisition of rights over and temporary possession and use of 82 square metres, or thereabouts, of drain and woodland situated to the west of Chatley Wood and to the north of Redhill Bottom, in the Borough of Guildford, designated as a Site of Special Scientific Interest and Open Space Appears on Sheet 5	Surrey County Council c/o Head of Legal Services County Hall Penrhyn Road Kingston upon Thames KT1 2DN	Surrey Wildlife Trust School Lane Pirbright Woking GU24 0JN	Surrey Wildlife Trust School Lane Pirbright Woking GU24 0JN Affinity Water Limited Tamblin Way Hatfield AL10 9EZ (in respect of underground water mains)	NONE
5/9	Temporary possession and use of 1,673 square metres, or thereabouts, of woodland and drain situated to the north east of Cockcrow Hill and to the south west of Chatley Wood, in the Borough of Guildford, designated as a Site of Special Scientific Interest and Open Space Appears on Sheets 5 and 13	Surrey County Council c/o Head of Legal Services County Hall Penrhyn Road Kingston upon Thames KT1 2DN	Surrey Wildlife Trust School Lane Pirbright Woking GU24 0JN	Surrey Wildlife Trust School Lane Pirbright Woking GU24 0JN	NONE
5/10	All interests and rights in 6,222 square metres, or thereabouts, of woodland and drain situated to the north east of Cockcrow Hill and to the west of Chatley Wood, in the Borough of Guildford, designated as a Site of Special Scientific Interest and Open Space Appears on Sheets 5 and 13	Surrey County Council c/o Head of Legal Services County Hall Penrhyn Road Kingston upon Thames KT1 2DN	Surrey Wildlife Trust School Lane Pirbright Woking GU24 0JN	Surrey Wildlife Trust School Lane Pirbright Woking GU24 0JN	NONE
5/11	Temporary possession and use of 202 square metres, or thereabouts, of private track situated to the south east of Cockcrow Hill and to the south west of Sandpit Hill, in the Borough of Guildford, designated as a Site of Special Scientific Interest and Open Space Appears on Sheet 5	Surrey County Council c/o Head of Legal Services County Hall Penrhyn Road Kingston upon Thames KT1 2DN	Surrey Wildlife Trust School Lane Pirbright Woking GU24 0JN (as reputed leaseholder)	Surrey Wildlife Trust School Lane Pirbright Woking GU24 0JN	NONE



			CATEGORY 1		CATEGORY 2
(1) Number on Plan	(2) Extent, description and situation of land or right to be acquired	(3) Owners or reputed owners	(4) Lessees, tenants, reputed lessees or reputed tenants	(5) Occupiers	(6) Other persons with interests
5/12	Temporary possession and use of 1,620 square metres, or thereabouts, of wooded area and overhead electricity distribution lines situated to the north of Cockcrow Hill and to the north west of Sandpit Hill, in the Borough of Guildford, designated as a Site of Special Scientific Interest and Common Land Appears on Sheets 5 and 12	Surrey County Council c/o Head of Legal Services County Hall Penrhyn Road Kingston upon Thames KT1 2DN	Surrey Wildlife Trust School Lane Pirbright Woking GU24 0JN (as reputed leaseholder)	Surrey Wildlife Trust School Lane Pirbright Woking GU24 0JN South Eastern Power Networks plc Newington House 237 Southwark Bridge Road London SE1 6NP (in respect of overhead electricity distribution lines)	Unknown (see Part 2 for a description)
5/12a	Acquisition of rights over and temporary possession and use of 83 square metres, or thereabouts, of woodland and overhead electricity distribution lines situated to the north east of Cockcrow Hill and to the south west of Redhill Bottom, in the Borough of Guildford, designated as a Site of Special Scientific Interest and Common Land Appears on Sheet 5	Surrey County Council c/o Head of Legal Services County Hall Penrhyn Road Kingston upon Thames KT1 2DN	Surrey Wildlife Trust School Lane Pirbright Woking GU24 0JN (as reputed leaseholder)	Surrey Wildlife Trust School Lane Pirbright Woking GU24 0JN South Eastern Power Networks plc Newington House 237 Southwark Bridge Road London SE1 6NP (in respect of overhead electricity distribution lines)	Unknown (see Part 2 for a description)
5/12b	Acquisition of rights over and temporary possession and use of 27 square metres, or thereabouts, of woodland and overhead electricity distribution lines situated to the north east of Cockcrow Hill and to the south west of Redhill Bottom, in the Borough of Guildford, designated as a Site of Special Scientific Interest and Common Land Appears on Sheet 5	Surrey County Council c/o Head of Legal Services County Hall Penrhyn Road Kingston upon Thames KT1 2DN	Surrey Wildlife Trust School Lane Pirbright Woking GU24 0JN (as reputed leaseholder)	Surrey Wildlife Trust School Lane Pirbright Woking GU24 0JN South Eastern Power Networks plc Newington House 237 Southwark Bridge Road London SE1 6NP (in respect of overhead electricity distribution lines)	Unknown (see Part 2 for a description)



		CATEGORY 1 CATEGORY 2			
(1) Number on	(2) Extent, description and situation of	(3) Owners or reputed owners	(4)	(5) Occupiers	(6)
Plan	land or right to be acquired	Owners or reputed owners	Lessees, tenants, reputed lessees or reputed tenants	Occupiers	Other persons with interests
5/12c	Acquisition of rights over and temporary possession and use of 2,693 square metres, or thereabouts, of woodland and overhead electricity distribution lines situated to the north of Cockcrow Hill and to the south west of Clearmount Bridge, in the Borough of Guildford, designated as a Site of Special Scientific Interest and Common Land Appears on Sheets 5 and 12	Surrey County Council c/o Head of Legal Services County Hall Penrhyn Road Kingston upon Thames KT1 2DN	Surrey Wildlife Trust School Lane Pirbright Woking GU24 0JN (as reputed leaseholder)	Surrey Wildlife Trust School Lane Pirbright Woking GU24 0JN South Eastern Power Networks plc Newington House 237 Southwark Bridge Road London SE1 6NP (in respect of overhead electricity distribution lines)	Southern Gas Networks plc St. Lawrence House Station Approach Horley RH6 9HJ (see Part 2 for a description) Unknown (see Part 2 for a description)
5/13	Temporary possession and use of 1,117 square metres, or thereabouts, of woodland situated to the north east of Cockcrow Hill and to the west of Sandpit Hill, in the Borough of Guildford, designated as a Site of Special Scientific Interest and Open Space Appears on Sheet 5	Surrey County Council c/o Head of Legal Services County Hall Penrhyn Road Kingston upon Thames KT1 2DN	Surrey Wildlife Trust School Lane Pirbright Woking GU24 0JN (as reputed leaseholder)	Surrey Wildlife Trust School Lane Pirbright Woking GU24 0JN	NONE
5/13a	Acquisition of rights over and temporary possession and use of 90 square metres, or thereabouts, of woodland situated to the south west of Redhill Bottom and to the north east of Cockcrow Hill, in the Borough of Guildford, designated as a Site of Special Scientific Interest and Open Space Appears on Sheet 5	Surrey County Council c/o Head of Legal Services County Hall Penrhyn Road Kingston upon Thames KT1 2DN	Surrey Wildlife Trust School Lane Pirbright Woking GU24 0JN (as reputed leaseholder)	Surrey Wildlife Trust School Lane Pirbright Woking GU24 0JN	NONE
5/13b	Acquisition of rights over and temporary possession and use of 54 square metres, or thereabouts, of woodland situated to the south west of Redhill Bottom and to the north east of Cockcrow Hill, in the Borough of Guildford, designated as a Site of Special Scientific Interest and Open Space Appears on Sheet 5	Surrey County Council c/o Head of Legal Services County Hall Penrhyn Road Kingston upon Thames KT1 2DN	Surrey Wildlife Trust School Lane Pirbright Woking GU24 0JN (as reputed leaseholder)	Surrey Wildlife Trust School Lane Pirbright Woking GU24 0JN	NONE



			CATEGORY 1		CATEGORY 2
(1) Number on Plan	(2) Extent, description and situation of land or right to be acquired	(3) Owners or reputed owners	(4) Lessees, tenants, reputed lessees or reputed tenants	(5) Occupiers	(6) Other persons with interests
5/13c	Acquisition of rights over and temporary possession and use of 59 square metres, or thereabouts, of woodland situated to the south west of Redhill Bottom and to the north east of Cockcrow Hill, in the Borough of Guildford, designated as a Site of Special Scientific Interest and Open Space Appears on Sheet 5	Surrey County Council c/o Head of Legal Services County Hall Penrhyn Road Kingston upon Thames KT1 2DN	Surrey Wildlife Trust School Lane Pirbright Woking GU24 0JN (as reputed leaseholder)	Surrey Wildlife Trust School Lane Pirbright Woking GU24 0JN	NONE
5/14	All interests and rights in 6,545 square metres, or thereabouts, of woodland, drain and overhead electricity distribution lines situated to the north west of Cockcrow Hill and to the north east of Birchmere Scout Camp Site, in the Borough of Guildford, designated as a Site of Special Scientific Interest and Common Land Appears on Sheets 5 and 12	Surrey County Council c/o Head of Legal Services County Hall Penrhyn Road Kingston upon Thames KT1 2DN	Surrey Wildlife Trust School Lane Pirbright Woking GU24 0JN (as reputed leaseholder)	Surrey Wildlife Trust School Lane Pirbright Woking GU24 0JN Southern Gas Networks plc St. Lawrence House Station Approach Horley RH6 9HJ (in respect of underground gas mains) South Eastern Power Networks plc Newington House 237 Southwark Bridge Road London SE1 6NP (in respect of overhead electricity distribution lines)	Southern Gas Networks plc St. Lawrence House Station Approach Horley RH6 9HJ (see Part 2 for a description) Unknown (see Part 2 for a description)



		CATEGORY 1 CATEGORY 2				
(1) Number on Plan	(2) Extent, description and situation of land or right to be acquired	(3) Owners or reputed owners	(4) Lessees, tenants, reputed lessees or reputed tenants	(5) Occupiers	(6) Other persons with interests	
5/15	All interests and rights in 5,968 square metres, or thereabouts, of motorway (London Orbital Motorway (M25)) and roundabout under bridge carrying public adopted highway (Portsmouth Road (A3)) situated to the south west of Redhill Bottom and to the north of Sandpit Hill, in the Borough of Guildford Appears on Sheet 5	Highways England Company Limited Bridge House 1 Walnut Tree Close Guildford GU1 4LZ	NONE	British Telecommunications plc 81 Newgate Street London EC1A 7AJ (in respect of underground telecommunications cables) Mark Jeremy Orton KPMG LLP One Snowhill Snow Hill Queensway Birmingham B4 6GH (in respect of national roads telecommunications services) (as liquidator to GeneSYS Telecommunications Limited) Nicholas James Timpson KPMG LLP One Snowhill Snow Hill Queensway Birmingham B4 6GH (in respect of national roads telecommunications services) (as liquidator to GeneSYS Telecommunications services) (as liquidator to GeneSYS Telecommunications Limited) Highways England Company Limited Bridge House 1 Walnut Tree Close Guildford GU1 4LZ (as highway authority)	Unknown (see Part 2 for a description)	



			CATEGORY 1			
(1) Number on Plan	(2) Extent, description and situation of land or right to be acquired	(3) Owners or reputed owners	(4) Lessees, tenants, reputed lessees or reputed tenants	(5) Occupiers	(6) Other persons with interests	
5/16	All interests and rights in 11,294 square metres, or thereabouts, of motorway (London Orbital Motorway (M25)) and roundabout under bridge carrying public adopted highway (Portsmouth Road (A3)) situated to the south west of Redhill Bottom and to the north of Sandpit Hill, in the Borough of Guildford Appears on Sheet 5	Highways England Company Limited Bridge House 1 Walnut Tree Close Guildford GU1 4LZ (in respect of unregistered highway land)	NONE	Affinity Water Limited Tamblin Way Hatfield AL10 9EZ (in respect of underground water mains) Mark Jeremy Orton KPMG LLP One Snowhill Snow Hill Queensway Birmingham B4 6GH (in respect of national roads telecommunications services) (as liquidator to GeneSYS Telecommunications Limited) Nicholas James Timpson KPMG LLP One Snowhill Snow Hill Queensway Birmingham B4 6GH (in respect of national roads telecommunications services) (as liquidator to GeneSYS Telecommunications services) (as liquidator to GeneSYS Telecommunications Limited) Highways England Company Limited Bridge House 1 Walnut Tree Close Guildford GU1 4LZ (as highway authority)	NONE	



			CATEGORY 1		
(1) Number on Plan	(2) Extent, description and situation of land or right to be acquired	(3) Owners or reputed owners	(4) Lessees, tenants, reputed lessees or reputed tenants	(5) Occupiers	(6) Other persons with interests
5/17	All interests and rights in 3,249 square metres, or thereabouts, of motorway (London Orbital Motorway (M25)) situated to the north west of Cockcrow Hill and to the west of Redhill Bottom, in the Borough of Guildford Appears on Sheet 5	Highways England Company Limited Bridge House 1 Walnut Tree Close Guildford GU1 4LZ (in respect of unregistered highway land)	NONE	Mark Jeremy Orton KPMG LLP One Snowhill Snow Hill Queensway Birmingham B4 6GH (in respect of national roads telecommunications services) (as liquidator to GeneSYS Telecommunications Limited) Nicholas James Timpson KPMG LLP One Snowhill Snow Hill Queensway Birmingham B4 6GH (in respect of national roads telecommunications services) (as liquidator to GeneSYS Telecommunications Limited) Highways England Company Limited Bridge House 1 Walnut Tree Close Guildford GU1 4LZ (as highway authority)	NONE
5/18	NUMBER NOT USED	NUMBER NOT USED	NUMBER NOT USED	NUMBER NOT USED	NUMBER NOT USED



		CATEGORY 1 C			CATEGORY 2
(1)	(2)	(3)	(4)	(5)	(6)
Number on Plan	Extent, description and situation of land or right to be acquired	Owners or reputed owners	Lessees, tenants, reputed lessees or reputed tenants	Occupiers	Other persons with interests
5/18a	No interests or rights to be acquired in 43,195 square metres, or thereabouts, of motorway (London Orbital Motorway (M25)) under bridge carrying track and public bridleway (BW 8) situated to the north of Birchmere Scout Campsite and to the south of Clearmount, in the Borough of Guildford which remains as Historic Common Land Appears on Sheets 5 and 12	Highways England Company Limited Bridge House 1 Walnut Tree Close Guildford GU1 4LZ	Highways England Company Limited Bridge House 1 Walnut Tree Close Guildford GU1 4LZ	Southern Gas Networks plc St. Lawrence House Station Approach Horley RH6 9HJ (in respect of underground gas mains) Mark Jeremy Orton KPMG LLP One Snowhill Snow Hill Queensway Birmingham B4 6GH (in respect of national roads telecommunications services) (as liquidator to GeneSYS Telecommunications Limited) Surrey County Council c/o Head of Legal Services County Hall Penrhyn Road Kingston upon Thames KT1 2DN (in respect of public bridleway (BW 8)) Nicholas James Timpson KPMG LLP One Snowhill Snow Hill Queensway Birmingham B4 6GH (in respect of national roads telecommunications services) (as liquidator to GeneSYS Telecommunications Limited) Highways England Company Limited Bridge House 1 Walnut Tree Close Guildford GU1 4LZ (as highway authority)	Broadland Properties Limited 137 Scalby Road Scarborough YO12 6TB (see Part 2 for a description) Unknown (see Part 2 for a description)



			CATEGORY 1		CATEGORY 2
(1) Number on Plan	(2) Extent, description and situation of land or right to be acquired	(3) Owners or reputed owners	(4) Lessees, tenants, reputed lessees or reputed tenants	(5) Occupiers	(6) Other persons with interests
5/19	All interests and rights in 13,281 square metres, or thereabouts, of woodland and paths situated to the south east of Clearmount and to the north of Cockcrow Hill, in the Borough of Guildford, designated as a Site of Special Scientific Interest and Common Land Appears on Sheets 5 and 12	Surrey County Council c/o Head of Legal Services County Hall Penrhyn Road Kingston upon Thames KT1 2DN	Surrey Wildlife Trust School Lane Pirbright Woking GU24 0JN (as reputed leaseholder)	Surrey Wildlife Trust School Lane Pirbright Woking GU24 0JN Southern Gas Networks plc St. Lawrence House Station Approach Horley RH6 9HJ (in respect of underground gas mains)	Southern Gas Networks plc St. Lawrence House Station Approach Horley RH6 9HJ (see Part 2 for a description) Unknown (see Part 2 for a description)
5/20	All interests and rights in 3,735 square metres, or thereabouts, of woodland, track and public bridleway (BW 12) situated to the north east of Cockcrow Hill and to the north of Sandpit Hill, in the Borough of Guildford, designated as a Site of Special Scientific Interest and Open Space Appears on Sheet 5	Surrey County Council c/o Head of Legal Services County Hall Penrhyn Road Kingston upon Thames KT1 2DN	Surrey Wildlife Trust School Lane Pirbright Woking GU24 0JN (as reputed leaseholder)	Surrey County Council c/o Head of Legal Services County Hall Penrhyn Road Kingston upon Thames KT1 2DN (in respect of public bridleway (BW 12)) Surrey Wildlife Trust School Lane Pirbright Woking GU24 0JN Affinity Water Limited Tamblin Way Hatfield AL10 9EZ (in respect of underground water mains)	NONE



		CATEGORY 1 CATEGORY 2				
(1)	(2)	(3)	(4)	(5)	(6)	
Number on Plan	Extent, description and situation of land or right to be acquired	Owners or reputed owners	Lessees, tenants, reputed lessees or reputed tenants	Occupiers	Other persons with interests	
5/21	Acquisition of rights over and temporary possession and use of 4,320 square metres, or thereabouts, of paths, woodland and public footpath (FP 11) situated to the north of Cockcrow Hill and to the south east of Clearmount, in the Borough of Guildford, designated as a Site of Special Scientific Interest and Common Land Appears on Sheets 5 and 12	Surrey County Council c/o Head of Legal Services County Hall Penrhyn Road Kingston upon Thames KT1 2DN	Surrey Wildlife Trust School Lane Pirbright Woking GU24 0JN (as reputed leaseholder)	Surrey Wildlife Trust School Lane Pirbright Woking GU24 0JN Southern Gas Networks plc St. Lawrence House Station Approach Horley RH6 9HJ (in respect of underground gas mains) Surrey County Council c/o Head of Legal Services County Hall Penrhyn Road Kingston upon Thames KT1 2DN (in respect of public footpath (FP 11)) Mark Jeremy Orton KPMG LLP One Snowhill Snow Hill Queensway Birmingham B4 6GH (in respect of national roads telecommunications Limited) Nicholas James Timpson KPMG LLP One Snowhill Snow Hill Queensway Birmingham B4 6GH (in respect of national roads telecommunications services) (as liquidator to GeneSYS Telecommunications Limited)	Southern Gas Networks plc St. Lawrence House Station Approach Horley RH6 9HJ (see Part 2 for a description) Unknown (see Part 2 for a description) Unknown (see Part 2 for a description) Unknown (see Part 2 for a description)	



			CATEGORY 1		CATEGORY 2
(1) Number on Plan	(2) Extent, description and situation of land or right to be acquired	(3) Owners or reputed owners	(4) Lessees, tenants, reputed lessees or reputed tenants	(5) Occupiers	(6) Other persons with interests
5/21a	Acquisition of rights over and temporary possession and use of 1,767 square metres, or thereabouts, of woodland and paths situated to the north of Cockcrow Hill and to the south east of Clearmount, in the Borough of Guildford, designated as a Site of Special Scientific Interest and Common Land Appears on Sheets 5 and 12	Surrey County Council c/o Head of Legal Services County Hall Penrhyn Road Kingston upon Thames KT1 2DN	Surrey Wildlife Trust School Lane Pirbright Woking GU24 0JN (as reputed leaseholder)	Surrey Wildlife Trust School Lane Pirbright Woking GU24 0JN Southern Gas Networks plc St. Lawrence House Station Approach Horley RH6 9HJ (in respect of underground gas mains)	Southern Gas Networks plc St. Lawrence House Station Approach Horley RH6 9HJ (see Part 2 for a description) Unknown (see Part 2 for a description)
5/22	Temporary possession and use of 886 square metres, or thereabouts, of woodland situated to the north east of Cockcrow Hill and to the north west of Redhill Bottom, in the Borough of Guildford, designated as a Site of Special Scientific Interest and Common Land Appears on Sheet 5	Surrey County Council c/o Head of Legal Services County Hall Penrhyn Road Kingston upon Thames KT1 2DN	Surrey Wildlife Trust School Lane Pirbright Woking GU24 0JN (as reputed leaseholder)	Surrey Wildlife Trust School Lane Pirbright Woking GU24 0JN	Unknown (see Part 2 for a description)
5/23	Temporary possession and use of 1,375 square metres, or thereabouts, of wooded area, track and public bridleway (BW 12) situated to the north east of Cockcrow Hill and to the north west of Redhill Bottom, in the Borough of Guildford, designated as a Site of Special Scientific Interest and Open Space Appears on Sheet 5	Surrey County Council c/o Head of Legal Services County Hall Penrhyn Road Kingston upon Thames KT1 2DN	Surrey Wildlife Trust School Lane Pirbright Woking GU24 0JN (as reputed leaseholder)	Surrey County Council c/o Head of Legal Services County Hall Penrhyn Road Kingston upon Thames KT1 2DN (in respect of public bridleway (BW 12)) Surrey Wildlife Trust School Lane Pirbright Woking GU24 0JN	NONE



		CATEGORY 1			CATEGORY 2
(1) Number on Plan	(2) Extent, description and situation of land or right to be acquired	(3) Owners or reputed owners	(4) Lessees, tenants, reputed lessees or reputed tenants	(5) Occupiers	(6) Other persons with interests
5/24	Acquisition of rights over and temporary possession and use of 1,111 square metres, or thereabouts, of wooded area, track and public bridleway (BW 12) situated to the north east of Cockcrow Hill and to the north west of Redhill Bottom, in the Borough of Guildford, designated as a Site of Special Scientific Interest and Open Space Appears on Sheet 5	Surrey County Council c/o Head of Legal Services County Hall Penrhyn Road Kingston upon Thames KT1 2DN	Surrey Wildlife Trust School Lane Pirbright Woking GU24 0JN (as reputed leaseholder)	Surrey County Council c/o Head of Legal Services County Hall Penrhyn Road Kingston upon Thames KT1 2DN (in respect of public bridleway (BW 12)) Surrey Wildlife Trust School Lane Pirbright Woking GU24 0JN Affinity Water Limited Tamblin Way Hatfield AL10 9EZ (in respect of underground water mains)	NONE
5/24a	Acquisition of rights over and temporary possession and use of 1,193 square metres, or thereabouts, of wooded area, track and public bridleway (BW 12) situated to the north east of Cockcrow Hill and to the north west of Redhill Bottom, in the Borough of Guildford, designated as a Site of Special Scientific Interest and Open Space Appears on Sheet 5	Surrey County Council c/o Head of Legal Services County Hall Penrhyn Road Kingston upon Thames KT1 2DN	Surrey Wildlife Trust School Lane Pirbright Woking GU24 0JN (as reputed leaseholder)	Surrey County Council c/o Head of Legal Services County Hall Penrhyn Road Kingston upon Thames KT1 2DN (in respect of public bridleway (BW 12)) Surrey Wildlife Trust School Lane Pirbright Woking GU24 0JN Affinity Water Limited Tamblin Way Hatfield AL10 9EZ (in respect of underground water mains)	NONE



		CATEGORY 1 CATEGORY 2			
(1)	(2)	(3)	(4)	(5)	(6)
Number on Plan	Extent, description and situation of land or right to be acquired	Owners or reputed owners	Lessees, tenants, reputed lessees or reputed tenants	Occupiers	Other persons with interests
5/25	All interests and rights in 13,293 square metres, or thereabouts, of public adopted highway (Portsmouth Road (A3)) and public bridleway (BW 12) situated to the north east of Cockcrow Hill and to the south of Red Hill, in the Borough of Guildford, designated as a Site of Special Scientific Interest Appears on Sheets 5 and 6	Highways England Company Limited Bridge House 1 Walnut Tree Close Guildford GU1 4LZ (in respect of unregistered highway land)	NONE	Surrey County Council c/o Head of Legal Services County Hall Penrhyn Road Kingston upon Thames KT1 2DN (in respect of public bridleway (BW 12)) Affinity Water Limited Tamblin Way Hatfield AL10 9EZ (in respect of underground water mains) Mark Jeremy Orton KPMG LLP One Snowhill Snow Hill Queensway Birmingham B4 6GH (in respect of national roads telecommunications services) (as liquidator to GeneSYS Telecommunications Limited) Nicholas James Timpson KPMG LLP One Snowhill Snow Hill Queensway Birmingham B4 6GH (in respect of national roads telecommunications Limited) Nicholas James Timpson KPMG LLP One Snowhill Snow Hill Queensway Birmingham B4 6GH (in respect of national roads telecommunications services) (as liquidator to GeneSYS Telecommunications Limited) Highways England Company Limited Bridge House 1 Walnut Tree Close Guildford GU1 4LZ (as highway authority)	NONE



		CATEGORY 1			CATEGORY 2
(1) Number on Plan	(2) Extent, description and situation of land or right to be acquired	(3) Owners or reputed owners	(4) Lessees, tenants, reputed lessees or reputed tenants	(5) Occupiers	(6) Other persons with interests
5/26	All interests and rights in 21,826 square metres, or thereabouts, of public adopted highway (Portsmouth Road (A3)), public bridleway (BW 12) and wooded area situated to the north east of Cockcrow Hill and to the north west of Redhill Bottom, in the Borough of Guildford Appears on Sheets 5 and 6	Highways England Company Limited Bridge House 1 Walnut Tree Close Guildford GU1 4LZ	NONE	Surrey County Council c/o Head of Legal Services County Hall Penrhyn Road Kingston upon Thames KT1 2DN (in respect of public bridleway (BW 12)) Affinity Water Limited Tamblin Way Hatfield AL10 9EZ (in respect of underground water mains) British Telecommunications plc 81 Newgate Street London EC1A 7AJ (in respect of underground telecommunications cables) Mark Jeremy Orton KPMG LLP One Snowhill Snow Hill Queensway Birmingham B4 6GH (in respect of national roads telecommunications Limited) Nicholas James Timpson KPMG LLP One Snowhill Snow Hill Queensway Birmingham B4 6GH (in respect of national roads telecommunications Limited) Nicholas James Timpson KPMG LLP One Snowhill Snow Hill Queensway Birmingham B4 6GH (in respect of national roads telecommunications services) (as liquidator to GeneSYS Telecommunications services) (as liquidator to GeneSYS Telecommunications Limited)	Unknown (see Part 2 for a description)



			CATEGORY 1		CATEGORY 2
(1) Number on Plan	(2) Extent, description and situation of land or right to be acquired	(3) Owners or reputed owners	(4) Lessees, tenants, reputed lessees or reputed tenants	(5) Occupiers	(6) Other persons with interests
5/26 (cont'd)				Highways England Company Limited Bridge House 1 Walnut Tree Close Guildford GU1 4LZ (as highway authority)	
5/26a	All interest and rights in 33 square metres, or thereabouts, of woodland and drain situated to the north east of Cockcrow Hill and to the north west of Redhill Bottom, in the Borough of Guildford, designated as a Site of Special Scientific Interest and Open Space Appears on Sheet 5	Highways England Company Limited Bridge House 1 Walnut Tree Close Guildford GU1 4LZ	NONE	Affinity Water Limited Tamblin Way Hatfield AL10 9EZ (in respect of underground water mains) Mark Jeremy Orton KPMG LLP One Snowhill Snow Hill Queensway Birmingham B4 6GH (in respect of national roads telecommunications services) (as liquidator to GeneSYS Telecommunications Limited) Nicholas James Timpson KPMG LLP One Snowhill Snow Hill Queensway Birmingham B4 6GH (in respect of national roads telecommunications services) (as liquidator to GeneSYS Telecommunications services) (as liquidator to GeneSYS Telecommunications Limited) Highways England Company Limited Bridge House 1 Walnut Tree Close Guildford GU1 4LZ (as highway authority)	Unknown (see Part 2 for a description)





			CATEGORY 1			
(1) Number on Plan	(2) Extent, description and situation of land or right to be acquired	(3) Owners or reputed owners	(4) Lessees, tenants, reputed lessees or reputed tenants	(5) Occupiers	(6) Other persons with interests	
5/27	No interests or rights to be acquired in 111 square metres, or thereabouts, of woodland and public bridleway (BW 12) situated to the north east of Cockcrow Hill and to the north west of Redhill Bottom, in the Borough of Guildford, designated as a Site of Special Scientific Interest and Open Space Appears on Sheet 5	Surrey County Council c/o Head of Legal Services County Hall Penrhyn Road Kingston upon Thames KT1 2DN	Surrey Wildlife Trust School Lane Pirbright Woking GU24 0JN (as reputed leaseholder)	Surrey County Council c/o Head of Legal Services County Hall Penrhyn Road Kingston upon Thames KT1 2DN (in respect of public bridleway (BW 12)) Surrey Wildlife Trust School Lane Pirbright Woking GU24 0JN	NONE	



			CATEGORY 1		CATEGORY 2
(1) Number on Plan	(2) Extent, description and situation of land or right to be acquired	(3) Owners or reputed owners	(4) Lessees, tenants, reputed lessees or reputed tenants	(5) Occupiers	(6) Other persons with interests
5/28	No interests or rights to be acquired in 8,671 square metres, or thereabouts, of paths, woodland and public footpaths (FP 11 and FP 12) situated to the south of Foxwarren Park and to the north Cockcrow Hill, in the Borough of Guildford, designated as a Site of Special Scientific Interest and Common Land Appears on Sheets 5, 6, 12 and 28	Surrey County Council c/o Head of Legal Services County Hall Penrhyn Road Kingston upon Thames KT1 2DN	Surrey Wildlife Trust School Lane Pirbright Woking GU24 OJN (as reputed leaseholder)	Surrey Wildlife Trust School Lane Pirbright Woking GU24 0JN Affinity Water Limited Tamblin Way Hatfield AL10 9EZ (in respect of underground water mains) Southern Gas Networks plc St. Lawrence House Station Approach Horley RH6 9HJ (in respect of underground gas mains) Surrey County Council c/o Head of Legal Services County Hall Penrhyn Road Kingston upon Thames KT1 2DN (in respect of public footpath (FP 11)) Surrey County Council c/o Head of Legal Services County Hall Penrhyn Road Kingston upon Thames KT1 2DN (in respect of public footpath (FP 11)) Surrey County Council c/o Head of Legal Services County Hall Penrhyn Road Kingston upon Thames KT1 2DN (in respect of public footpath (FP 12))	Benjamin Ernest Ruddock Foxwarren Park Redhill Road Cobham KT11 1EG (see Part 2 for a description) Carol Mary Ruddock Foxwarren Park Redhill Road Cobham KT11 1EG (see Part 2 for a description) Southern Gas Networks plc St. Lawrence House Station Approach Horley RH6 9HJ (see Part 2 for a description) Unknown (see Part 2 for a description)



			CATEGORY 1		CATEGORY 2
(1) Number on Plan	(2) Extent, description and situation of land or right to be acquired	(3) Owners or reputed owners	(4) Lessees, tenants, reputed lessees or reputed tenants	(5) Occupiers	(6) Other persons with interests
5/29	All interests and rights in 1,767 square metres, or thereabouts, of public adopted highway (Portsmouth Road (A3)) situated to the east of Clearmount and to the north west of Chatley Wood, in the Borough of Guildford, designated as a Site of Special Scientific Interest Appears on Sheets 5 and 6	Highways England Company Limited Bridge House 1 Walnut Tree Close Guildford GU1 4LZ (in respect of unregistered highway land)	NONE	British Telecommunications plc 81 Newgate Street London EC1A 7AJ (in respect of underground telecommunications cables) Mark Jeremy Orton KPMG LLP One Snowhill Snow Hill Queensway Birmingham B4 6GH (in respect of national roads telecommunications services) (as liquidator to GeneSYS Telecommunications Limited) Nicholas James Timpson KPMG LLP One Snowhill Snow Hill Queensway Birmingham B4 6GH (in respect of national roads telecommunications services) (as liquidator to GeneSYS Telecommunications services) (as liquidator to GeneSYS Telecommunications Limited) Highways England Company Limited Bridge House 1 Walnut Tree Close Guildford GU1 4LZ (as highway authority)	NONE
5/30	Acquisition of rights over and temporary possession and use of 2,172 square metres, or thereabouts, of woodland situated to the south of Foxwarren Cottage and to the north of Redhill Bottom, in the Borough of Guildford, designated as a Site of Special Scientific Interest and Open Space Appears on Sheets 5 and 6	Surrey County Council c/o Head of Legal Services County Hall Penrhyn Road Kingston upon Thames KT1 2DN	Surrey Wildlife Trust School Lane Pirbright Woking GU24 0JN	Surrey Wildlife Trust School Lane Pirbright Woking GU24 0JN	NONE



			CATEGORY 1		CATEGORY 2
(1) Number on Plan	(2) Extent, description and situation of land or right to be acquired	(3) Owners or reputed owners	(4) Lessees, tenants, reputed lessees or reputed tenants	(5) Occupiers	(6) Other persons with interests
5/31	Temporary possession and use of 298 square metres, or thereabouts, of woodland situated to the south east of Foxwarren Park and to the north west of Redhill Bottom, in the Borough of Guildford, designated as a Site of Special Scientific Interest and Open Space Appears on Sheets 5 and 6	Surrey County Council c/o Head of Legal Services County Hall Penrhyn Road Kingston upon Thames KT1 2DN	Surrey Wildlife Trust School Lane Pirbright Woking GU24 0JN (as reputed leaseholder)	Surrey Wildlife Trust School Lane Pirbright Woking GU24 0JN	NONE
6/1	All interest and rights in 1,060 square metres, or thereabouts, of woodland situated to the south of Foxwarren Cottage and to the west of Red Hill, in the Borough of Guildford, designated as Common Land Appears on Sheet 6	Highways England Company Limited Bridge House 1 Walnut Tree Close Guildford GU1 4LZ	NONE	Mark Jeremy Orton KPMG LLP One Snowhill Snow Hill Queensway Birmingham B4 6GH (in respect of national roads telecommunications services) (as liquidator to GeneSYS Telecommunications Limited) Nicholas James Timpson KPMG LLP One Snowhill Snow Hill Queensway Birmingham B4 6GH (in respect of national roads telecommunications services) (as liquidator to GeneSYS Telecommunications Limited) Highways England Company Limited Bridge House 1 Walnut Tree Close Guildford GU1 4LZ (as highway authority)	NONE




			CATEGORY 1		CATEGORY 2
(1) Number on Plan	(2) Extent, description and situation of land or right to be acquired	(3) Owners or reputed owners	(4) Lessees, tenants, reputed lessees or reputed tenants	(5) Occupiers	(6) Other persons with interests
6/1a	All interest and rights in 9 square metres, or thereabouts, of woodland situated to the south east of Foxwarren Cottage and to the south west of The Gothic Tower, in the Borough of Guildford, designated as Open Space Appears on Sheet 6	Highways England Company Limited Bridge House 1 Walnut Tree Close Guildford GU1 4LZ	NONE	Mark Jeremy Orton KPMG LLP One Snowhill Snow Hill Queensway Birmingham B4 6GH (in respect of national roads telecommunications services) (as liquidator to GeneSYS Telecommunications Limited) Nicholas James Timpson KPMG LLP One Snowhill Snow Hill Queensway Birmingham B4 6GH (in respect of national roads telecommunications services) (as liquidator to GeneSYS Telecommunications Limited) Highways England Company Limited Bridge House 1 Walnut Tree Close Guildford GU1 4LZ (as highway authority)	NONE
6/1b	Acquisition of rights over and temporary possession and use of 1,058 square metres, or thereabouts, of woodland situated to the south of Foxwarren Cottage and to the west of Red Hill, in the Borough of Guildford, designated as Common Land Appears on Sheet 6	Surrey County Council c/o Head of Legal Services County Hall Penrhyn Road Kingston upon Thames KT1 2DN (excluding mines and minerals) Unknown (in respect of mines and minerals)	Surrey Wildlife Trust School Lane Pirbright Woking GU24 0JN (as reputed leaseholder)	Surrey Wildlife Trust School Lane Pirbright Woking GU24 0JN	NONE



			CATEGORY 1		CATEGORY 2
(1) Number on	(2) Extent, description and situation of	(3) Owners or reputed owners	(4) Lessees, tenants, reputed	(5) Occupiers	(6) Other persons with interests
Plan	land or right to be acquired		lessees or reputed tenants		
6/2	Acquisition of rights over and temporary possession and use of 2,271 square metres, or thereabouts, of woodland situated to the south of Foxwarren Cottage and to the west of Red Hill, in the Borough of Guildford, designated as Common Land Appears on Sheet 6	Surrey County Council c/o Head of Legal Services County Hall Penrhyn Road Kingston upon Thames KT1 2DN (excluding mines and minerals) Unknown (in respect of mines and minerals)	Surrey Wildlife Trust School Lane Pirbright Woking GU24 0JN (as reputed leaseholder)	Surrey Wildlife Trust School Lane Pirbright Woking GU24 0JN	NONE
6/2a	Temporary possession and use of 18 square metres, or thereabouts, of woodland situated to the south east of Foxwarren Cottage and to the south west of The Gothic Tower, designated as Common Land Appears on Sheet 6	Surrey County Council c/o Head of Legal Services County Hall Penrhyn Road Kingston upon Thames KT1 2DN (excluding mines and minerals) Unknown (in respect of mines and minerals)	Surrey Wildlife Trust School Lane Pirbright Woking GU24 0JN (as reputed leaseholder)	Surrey Wildlife Trust School Lane Pirbright Woking GU24 0JN	NONE
6/2b	Acquisition of rights over and temporary possession and use of 90 square metres, or thereabouts, of woodland situated to the south of Foxwarren Cottage and to the south west of The Gothic Tower, in the Borough of Guildford, designated as Common Land Appears on Sheet 6	Surrey County Council c/o Head of Legal Services County Hall Penrhyn Road Kingston upon Thames KT1 2DN (excluding mines and minerals) Unknown (in respect of mines and minerals)	Surrey Wildlife Trust School Lane Pirbright Woking GU24 0JN (as reputed leaseholder)	Surrey Wildlife Trust School Lane Pirbright Woking GU24 0JN	NONE
6/3	All interests and rights in 4 square metres, or thereabouts, of woodland situated to the north of Redhill Bottom and to the south west of Red Hill, in the Borough of Guildford, designated as Common Land Appears on Sheet 6	Surrey County Council c/o Head of Legal Services County Hall Penrhyn Road Kingston upon Thames KT1 2DN (excluding mines and minerals) Unknown (in respect of mines and minerals)	Surrey Wildlife Trust School Lane Pirbright Woking GU24 0JN (as reputed leaseholder)	Surrey Wildlife Trust School Lane Pirbright Woking GU24 0JN	NONE




			CATEGORY 1		CATEGORY 2
(1) Number on Plan	(2) Extent, description and situation of land or right to be acquired	(3) Owners or reputed owners	(4) Lessees, tenants, reputed lessees or reputed tenants	(5) Occupiers	(6) Other persons with interests
6/3a	Acquisition of rights over and temporary possession and use of 72 square metres, or thereabouts, of woodland situated to the north of Redhill Bottom and to the south west of Red Hill, in the Borough of Guildford, designated as a Site of Special Scientific Interest and Open Space Appears on Sheet 6	Surrey County Council c/o Head of Legal Services County Hall Penrhyn Road Kingston upon Thames KT1 2DN	Surrey Wildlife Trust School Lane Pirbright Woking GU24 0JN	Surrey Wildlife Trust School Lane Pirbright Woking GU24 0JN	NONE
6/4	Acquisition of rights over and temporary possession and use of 141 square metres, or thereabouts, of woodland situated to the south of Foxwarren Cottage and to the south west of Red Hill, in the Borough of Guildford, designated as Common Land Appears on Sheet 6	Highways England Company Limited Bridge House 1 Walnut Tree Close Guildford GU1 4LZ	NONE	Mark Jeremy Orton KPMG LLP One Snowhill Snow Hill Queensway Birmingham B4 6GH (in respect of national roads telecommunications services) (as liquidator to GeneSYS Telecommunications Limited) Nicholas James Timpson KPMG LLP One Snowhill Snow Hill Queensway Birmingham B4 6GH (in respect of national roads telecommunications services) (as liquidator to GeneSYS Telecommunications Limited) Highways England Company Limited Bridge House 1 Walnut Tree Close Guildford GU1 4LZ (as highway authority)	NONE





		CATEGORY 1			CATEGORY 2
(1) Number on Plan	(2) Extent, description and situation of land or right to be acquired	(3) Owners or reputed owners	(4) Lessees, tenants, reputed lessees or reputed tenants	(5) Occupiers	(6) Other persons with interests
6/4a	Acquisition of rights over and temporary possession and use of 26 square metres, or thereabouts, of woodland situated to the south of Foxwarren Cottage and to the west of Red Hill, in the Borough of Guildford, designated as Common Land Appears on Sheet 6	Highways England Company Limited Bridge House 1 Walnut Tree Close Guildford GU1 4LZ	NONE	Mark Jeremy Orton KPMG LLP One Snowhill Snow Hill Queensway Birmingham B4 6GH (in respect of national roads telecommunications services) (as liquidator to GeneSYS Telecommunications Limited) Nicholas James Timpson KPMG LLP One Snowhill Snow Hill Queensway Birmingham B4 6GH (in respect of national roads telecommunications services) (as liquidator to GeneSYS Telecommunications Limited) Highways England Company Limited Bridge House 1 Walnut Tree Close Guildford GU1 4LZ (as highway authority)	NONE

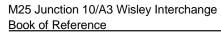




			CATEGORY 1		
(1) Number on Plan	(2) Extent, description and situation of land or right to be acquired	(3) Owners or reputed owners	(4) Lessees, tenants, reputed lessees or reputed tenants	(5) Occupiers	(6) Other persons with interests
6/4b	Acquisition of rights over and temporary possession and use of 8 square metres, or thereabouts, of woodland situated to the south of Foxwarren Cottage and to the west of Red Hill, in the Borough of Guildford, designated as Common Land Appears on Sheet 6	Highways England Company Limited Bridge House 1 Walnut Tree Close Guildford GU1 4LZ	NONE	Mark Jeremy Orton KPMG LLP One Snowhill Snow Hill Queensway Birmingham B4 6GH (in respect of national roads telecommunications services) (as liquidator to GeneSYS Telecommunications Limited) Nicholas James Timpson KPMG LLP One Snowhill Snow Hill Queensway Birmingham B4 6GH (in respect of national roads telecommunications services) (as liquidator to GeneSYS Telecommunications Limited) Highways England Company Limited Bridge House 1 Walnut Tree Close Guildford GU1 4LZ (as highway authority)	NONE



			CATEGORY 1		CATEGORY 2
(1) Number on Plan	(2) Extent, description and situation of land or right to be acquired	(3) Owners or reputed owners	(4) Lessees, tenants, reputed lessees or reputed tenants	(5) Occupiers	(6) Other persons with interests
6/4c	No interests or rights to be acquired in 668 square metres, or thereabouts, of public adopted highway (Portsmouth Road (A3)), private accessway and wooded area situated to the south of Foxwarren Cottage and to the west of Red Hill, in the Borough of Guildford which remains as Historic Common Land Appears on Sheet 6	Highways England Company Limited Bridge House 1 Walnut Tree Close Guildford GU1 4LZ	NONE	British Telecommunications plc 81 Newgate Street London EC1A 7AJ (in respect of underground telecommunications cables) Mark Jeremy Orton KPMG LLP One Snowhill Snow Hill Queensway Birmingham B4 6GH (in respect of national roads telecommunications services) (as liquidator to GeneSYS Telecommunications Limited) Nicholas James Timpson KPMG LLP One Snowhill Snow Hill Queensway Birmingham B4 6GH (in respect of national roads telecommunications services) (as liquidator to GeneSYS Telecommunications services) (as liquidator to GeneSYS Telecommunications Limited) Highways England Company Limited Bridge House 1 Walnut Tree Close Guildford GU1 4LZ (as highway authority)	NONE






			CATEGORY 1		CATEGORY 2
(1) Number on Plan	(2) Extent, description and situation of land or right to be acquired	(3) Owners or reputed owners	(4) Lessees, tenants, reputed lessees or reputed tenants	(5) Occupiers	(6) Other persons with interests
6/5	Temporary possession and use of 2,976 square metres, or thereabouts, of woodland and path situated to the south of Foxwarren Cottage and to the west of Red Hill, in the Borough of Guildford, designated as a Site of Special Scientific Interest and Common Land Appears on Sheet 6	Surrey County Council c/o Head of Legal Services County Hall Penrhyn Road Kingston upon Thames KT1 2DN	Surrey Wildlife Trust School Lane Pirbright Woking GU24 0JN (as reputed leaseholder)	Surrey Wildlife Trust School Lane Pirbright Woking GU24 0JN Southern Gas Networks plc St. Lawrence House Station Approach Horley RH6 9HJ (in respect of underground gas mains)	Southern Gas Networks plc St. Lawrence House Station Approach Horley RH6 9HJ (see Part 2 for a description) Unknown (see Part 2 for a description)
6/5a	Temporary possession and use of 19 square metres, or thereabouts, of woodland situated to the south east of Foxwarren Park and to the south west of The Gothic Tower, in the Borough of Guildford, designated as a Site of Special Scientific Interest and Common Land Appears on Sheet 6	Surrey County Council c/o Head of Legal Services County Hall Penrhyn Road Kingston upon Thames KT1 2DN	Surrey Wildlife Trust School Lane Pirbright Woking GU24 0JN (as reputed leaseholder)	Surrey Wildlife Trust School Lane Pirbright Woking GU24 0JN	NONE



			CATEGORY 1		CATEGORY 2
(1) Number on Plan	(2) Extent, description and situation of land or right to be acquired	(3) Owners or reputed owners	(4) Lessees, tenants, reputed lessees or reputed tenants	(5) Occupiers	(6) Other persons with interests
6/6	All interests and rights in 8,347 square metres, or thereabouts, of former public adopted highway (Portsmouth Road (A3)), private road, paths, woodland and overhead electricity distribution lines situated to the east of Foxwarren Cottage and to the north of The Gothic Tower, in the Borough of Elmbridge Appears on Sheet 6	Unknown	Unknown	Unknown Affinity Water Limited Tamblin Way Hatfield AL10 9EZ (in respect of underground water mains) South Eastern Power Networks plc Newington House 237 Southwark Bridge Road London SE1 6NP (in respect of underground electricity distribution cables) Southern Gas Networks plc St. Lawrence House Station Approach Horley RH6 9HJ (in respect of underground gas mains) National Grid Electricity Transmission plc Grand Buildings 1-3 Strand London WC2N 5EH (in respect of overhead electricity distribution lines)	Unknown (see Part 2 for a description)





		CATEGORY 1			CATEGORY 2
(1) Number on Plan	(2) Extent, description and situation of land or right to be acquired	(3) Owners or reputed owners	(4) Lessees, tenants, reputed lessees or reputed tenants	(5) Occupiers	(6) Other persons with interests
6/6a	All interests and rights in 1,116 square metres, or thereabouts, of former public adopted highway (Portsmouth Road (A3)), paths and woodland situated to the to the south of Foxwarren Cottage and to the north of Oak Pollard, in the Borough of Guildford, designated as a Site of Special Scientific Interest Appears on Sheet 6	Unknown	Unknown	Unknown Affinity Water Limited Tamblin Way Hatfield AL10 9EZ (in respect of underground water mains) South Eastern Power Networks plc Newington House 237 Southwark Bridge Road London SE1 6NP (in respect of underground electricity distribution cables) Southern Gas Networks plc St. Lawrence House Station Approach Horley RH6 9HJ (in respect of underground gas mains)	Unknown (see Part 2 for a description)



			CATEGORY 1		CATEGORY 2
(1) Number on Plan	(2) Extent, description and situation of land or right to be acquired	(3) Owners or reputed owners	(4) Lessees, tenants, reputed lessees or reputed tenants	(5) Occupiers	(6) Other persons with interests
6/6b	All interests and rights in 121 square metres, or thereabouts, of former public adopted highway (Portsmouth Road (A3)), public footpath (FP 11) and woodland situated to the south of Foxwarren Cottage and to the north of Oak Pollard, in the Borough of Guildford Appears on Sheet 6	Unknown	Unknown	Unknown Affinity Water Limited Tamblin Way Hatfield AL10 9EZ (in respect of underground water mains) South Eastern Power Networks plc Newington House 237 Southwark Bridge Road London SE1 6NP (in respect of underground electricity distribution cables) Southern Gas Networks plc St. Lawrence House Station Approach Horley RH6 9HJ (in respect of underground gas mains) Surrey County Council c/o Head of Legal Services County Hall Penrhyn Road Kingston upon Thames KT1 2DN (in respect of public footpath (FP 11))	Unknown (see Part 2 for a description)



			CATEGORY 1		CATEGORY 2
(1) Number on Plan	(2) Extent, description and situation of land or right to be acquired	(3) Owners or reputed owners	(4) Lessees, tenants, reputed lessees or reputed tenants	(5) Occupiers	(6) Other persons with interests
6/6c	No interests or rights to be acquired in 1,180 square metres, or thereabouts, of former public adopted highway (Portsmouth Road (A3)), path and woodland situated to the south of Foxwarren Cottage and to the north of Oak Pollard, in the Borough of Guildford which remains as Historic Common Land Appears on Sheet 6	Unknown	Unknown	Unknown Affinity Water Limited Tamblin Way Hatfield AL10 9EZ (in respect of underground water mains) South Eastern Power Networks plc Newington House 237 Southwark Bridge Road London SE1 6NP (in respect of underground electricity distribution cables) Southern Gas Networks plc St. Lawrence House Station Approach Horley RH6 9HJ (in respect of underground gas mains)	Unknown (see Part 2 for a description)
6/6d	No interests or rights to be acquired in 1,948 square metres, or thereabouts, of public adopted highway (Portsmouth Road (A3)) situated to the south east of Foxwarren Park and to the west of Red Hill, in the Borough of Guildford, designated as a Site of Special Scientific Interest which remains as Historic Common Land Appears on Sheet 6	Highways England Company Limited Bridge House 1 Walnut Tree Close Guildford GU1 4LZ (in respect of unregistered highway land)	NONE	Affinity Water Limited Tamblin Way Hatfield AL10 9EZ (in respect of underground water mains) South Eastern Power Networks plc Newington House 237 Southwark Bridge Road London SE1 6NP (in respect of underground electricity distribution cables)	NONE



		CATEGORY 1 CATEGORY 2			
(1) Number on Plan	(2) Extent, description and situation of land or right to be acquired	(3) Owners or reputed owners	(4) Lessees, tenants, reputed lessees or reputed tenants	(5) Occupiers	(6) Other persons with interests
6/6d (cont'd)				Southern Gas Networks plc St. Lawrence House Station Approach Horley RH6 9HJ (in respect of underground gas mains) Mark Jeremy Orton KPMG LLP One Snowhill Snow Hill Queensway Birmingham B4 6GH (in respect of national roads telecommunications services) (as liquidator to GeneSYS Telecommunications Limited) Nicholas James Timpson KPMG LLP One Snowhill Snow Hill Queensway Birmingham B4 6GH (in respect of national roads telecommunications services) (as liquidator to GeneSYS Telecommunications services) (as liquidator to GeneSYS Telecommunications Limited) Highways England Company Limited Bridge House 1 Walnut Tree Close Guildford GU1 4LZ (as highway authority)	
6/7	All interests and rights in 442 square metres, or thereabouts, of woodland situated to the south of Foxwarren Cottage and to the north east of Red Hill, in the Borough of Guildford, designated as a Site of Special Scientific Interest and Common Land Appears on Sheet 6	Surrey County Council c/o Head of Legal Services County Hall Penrhyn Road Kingston upon Thames KT1 2DN	Surrey Wildlife Trust School Lane Pirbright Woking GU24 0JN (as reputed leaseholder)	Surrey Wildlife Trust School Lane Pirbright Woking GU24 0JN	Unknown (see Part 2 for a description)






			CATEGORY 1		CATEGORY 2
(1) Number on Plan	(2) Extent, description and situation of land or right to be acquired	(3) Owners or reputed owners	(4) Lessees, tenants, reputed lessees or reputed tenants	(5) Occupiers	(6) Other persons with interests
6/8	All interests and rights in 389 square metres, or thereabouts, of woodland situated to the south west of The Gothic Tower and to the south east of Foxwarren Cottage, in the Borough of Guildford, designated as Common Land Appears on Sheet 6	Surrey County Council c/o Head of Legal Services County Hall Penrhyn Road Kingston upon Thames KT1 2DN (excluding mines and minerals) Unknown (in respect of mines and minerals)	Surrey Wildlife Trust School Lane Pirbright Woking GU24 0JN (as reputed leaseholder)	Surrey Wildlife Trust School Lane Pirbright Woking GU24 0JN	NONE
6/9	Acquisition of rights over and temporary possession and use of 198 square metres, or thereabouts, of woodland situated to the south west of The Gothic Tower and to the south east of Foxwarren Cottage, in the Borough of Guildford, designated as Open Space Appears on Sheet 6	Surrey County Council c/o Head of Legal Services County Hall Penrhyn Road Kingston upon Thames KT1 2DN (excluding mines and minerals) Unknown (in respect of mines and minerals)	Surrey Wildlife Trust School Lane Pirbright Woking GU24 0JN (as reputed leaseholder)	Surrey Wildlife Trust School Lane Pirbright Woking GU24 0JN	NONE

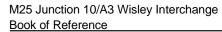


			CATEGORY 1		
(1) Number on Plan	(2) Extent, description and situation of land or right to be acquired	(3) Owners or reputed owners	(4) Lessees, tenants, reputed lessees or reputed tenants	(5) Occupiers	(6) Other persons with interests
6/10	Acquisition of rights over and temporary possession and use of 216 square metres, or thereabouts, of woodland situated to the south east of Foxwarren Cottage and to the south west of The Gothic Tower, in the Borough of Guildford, designated as Open Space Appears on Sheet 6	Highways England Company Limited Bridge House 1 Walnut Tree Close Guildford GU1 4LZ	NONE	Mark Jeremy Orton KPMG LLP One Snowhill Snow Hill Queensway Birmingham B4 6GH (in respect of national roads telecommunications services) (as liquidator to GeneSYS Telecommunications Limited) Nicholas James Timpson KPMG LLP One Snowhill Snow Hill Queensway Birmingham B4 6GH (in respect of national roads telecommunications services) (as liquidator to GeneSYS Telecommunications Limited) Highways England Company Limited Bridge House 1 Walnut Tree Close Guildford GU1 4LZ (as highway authority)	NONE
6/11	NUMBER NOT USED	NUMBER NOT USED	NUMBER NOT USED	NUMBER NOT USED	NUMBER NOT USED






			CATEGORY 1		CATEGORY 2
(1) Number on Plan	(2) Extent, description and situation of land or right to be acquired	(3) Owners or reputed owners	(4) Lessees, tenants, reputed lessees or reputed tenants	(5) Occupiers	(6) Other persons with interests
6/12	Temporary possession and use of 40 square metres, or thereabouts, of woodland situated to the south east of Foxwarren Cottage and to the south west of The Gothic Tower, in the Borough of Guildford, designated as Open Space Appears on Sheet 6	Highways England Company Limited Bridge House 1 Walnut Tree Close Guildford GU1 4LZ	NONE	Mark Jeremy Orton KPMG LLP One Snowhill Snow Hill Queensway Birmingham B4 6GH (in respect of national roads telecommunications services) (as liquidator to GeneSYS Telecommunications Limited) Nicholas James Timpson KPMG LLP One Snowhill Snow Hill Queensway Birmingham B4 6GH (in respect of national roads telecommunications services) (as liquidator to GeneSYS Telecommunications Limited) Highways England Company Limited Bridge House 1 Walnut Tree Close Guildford GU1 4LZ (as highway authority)	NONE





			CATEGORY 1		
(1) Number on Plan	(2) Extent, description and situation of land or right to be acquired	(3) Owners or reputed owners	(4) Lessees, tenants, reputed lessees or reputed tenants	(5) Occupiers	(6) Other persons with interests
6/12a	Temporary possession and use of 2 square metres, or thereabouts, of woodland situated to the south east of Foxwarren Cottage and to the south west of The Gothic Tower, in the Borough of Guildford, designated as Common Land Appears on Sheet 6	Highways England Company Limited Bridge House 1 Walnut Tree Close Guildford GU1 4LZ	NONE	Mark Jeremy Orton KPMG LLP One Snowhill Snow Hill Queensway Birmingham B4 6GH (in respect of national roads telecommunications services) (as liquidator to GeneSYS Telecommunications Limited) Nicholas James Timpson KPMG LLP One Snowhill Snow Hill Queensway Birmingham B4 6GH (in respect of national roads telecommunications services) (as liquidator to GeneSYS Telecommunications Limited) Highways England Company Limited Bridge House 1 Walnut Tree Close Guildford GU1 4LZ (as highway authority)	NONE
6/13	NUMBER NOT USED	NUMBER NOT USED	NUMBER NOT USED	NUMBER NOT USED	NUMBER NOT USED
6/14	NUMBER NOT USED	NUMBER NOT USED	NUMBER NOT USED	NUMBER NOT USED	NUMBER NOT USED





			CATEGORY 1		CATEGORY 2
(1) Number on Plan	(2) Extent, description and situation of land or right to be acquired	(3) Owners or reputed owners	(4) Lessees, tenants, reputed lessees or reputed tenants	(5) Occupiers	(6) Other persons with interests
6/15	All interests and rights in 19 square metres, or thereabouts, of public adopted highway (Portsmouth Road (A3)) situated to the south east of Foxwarren Cottage and to the west of The Gothic Tower, in the Borough of Elmbridge Appears on Sheet 6	Highways England Company Limited Bridge House 1 Walnut Tree Close Guildford GU1 4LZ (in respect of unregistered highway land)	NONE	Mark Jeremy Orton KPMG LLP One Snowhill Snow Hill Queensway Birmingham B4 6GH (in respect of national roads telecommunications services) (as liquidator to GeneSYS Telecommunications Limited) Nicholas James Timpson KPMG LLP One Snowhill Snow Hill Queensway Birmingham B4 6GH (in respect of national roads telecommunications services) (as liquidator to GeneSYS Telecommunications Limited) Highways England Company Limited Bridge House 1 Walnut Tree Close Guildford GU1 4LZ (as highway authority)	NONE
6/16	NUMBER NOT USED	NUMBER NOT USED	NUMBER NOT USED	NUMBER NOT USED	NUMBER NOT USED
6/17	NUMBER NOT USED	NUMBER NOT USED	NUMBER NOT USED	NUMBER NOT USED	NUMBER NOT USED



		CATEGORY 1 CATEGORY 2			
(1)	(2)	(3)	(4)	(5)	(6)
Number on Plan	Extent, description and situation of land or right to be acquired	Owners or reputed owners	Lessees, tenants, reputed lessees or reputed tenants	Occupiers	Other persons with interests
6/18	Temporary possession and use of 72 square metres, or thereabouts, of private track and wooded area situated to the north of The Gothic Tower and to the east of Foxwarren Cottage, in the Borough of Elmbridge, designated as a registered park and garden Appears on Sheet 6	Elmbridge Borough Council Civic Centre High Street Esher KT10 9SD	Painshill Park Trust Limited Painshill Park Portsmouth Road Cobham KT11 1JE	Painshill Park Trust Limited Painshill Park Portsmouth Road Cobham KT11 1JE	Jane Barraclough Round House Pains Hill Portsmouth Road Cobham KT11 1DL (see Part 2 for a description) Pearl Edith Brown Fox House 6 Pains Hill Portsmouth Road Cobham KT11 1DL (see Part 2 for a description) Robert James Brown 23 Meadow Way Chigwell IG7 6LR (see Part 2 for a description) Highways England Company Limited Bridge House 1 Walnut Tree Close Guildford GU1 4LZ (see Part 2 for a description) Karuna Frances Lawrence 5 Pains Hill Portsmouth Road Cobham KT11 1DL (see Part 2 for a description) Roger Andrew Lawrence 5 Pains Hill Portsmouth Road Cobham KT11 1DL (see Part 2 for a description) Roger Andrew Lawrence 5 Pains Hill Portsmouth Road Cobham KT11 1DL (see Part 2 for a description)



					CATEGORY 2
(1)	(2)	(3)	(4)	(5)	(6)
Number on	Extent, description and situation of	Owners or reputed owners	Lessees, tenants, reputed	Occupiers	Other persons with interests
Plan	land or right to be acquired		lessees or reputed tenants		
6/18 (cont'd)					Andrew James Lloyd-Eley 2 Pains Hill House Pains Hill House Pains Hill Portsmouth Road Cobham KT11 1DL (see Part 2 for a description) Lesley Lloyd-Eley 2 Pains Hill House Pains Hill Portsmouth Road Cobham KT11 1DL (see Part 2 for a description) Gustav Sameul Mauer 3 Pains Hill House Pains Hill Portsmouth Road Cobham KT11 1DL (see Part 2 for a description) National Grid Electricity Transmission plc Grand Buildings 1-3 Strand London WC2N 5EH (see Part 2 for a description) Painshill Park Trust Limited Painshill Park Portsmouth Road Cobham KT11 1JE (see Part 2 for a description) Brigitte Agnes Tiller 4 Pains Hill House Pains Hill Portsmouth Road Cobham KT11 1DL (see Part 2 for a description)



		CATEGORY 1			CATEGORY 2
(1) Number on Plan	(2) Extent, description and situation of land or right to be acquired	(3) Owners or reputed owners	(4) Lessees, tenants, reputed lessees or reputed tenants	(5) Occupiers	(6) Other persons with interests
6/18 (cont'd)					Paul John Tiller 4 Pains Hill House Pains Hill Portsmouth Road Cobham KT11 1DL (see Part 2 for a description) Peter John Edward Trew 1 Pains Hill House Pains Hill Portsmouth Road Cobham KT11 1DL (see Part 2 for a description) Unknown (see Part 2 for a description) Diana Andreea Varbanescu 3 Pains Hill Portsmouth Road Cobham KT11 1DL (see Part 2 for a description)
6/18a	All interests and rights in 28 square metres, or thereabouts, of private track and wooded area situated to the north of The Gothic Tower and to the east of Foxwarren Cottage, in the Borough of Elmbridge, designated as a registered park and garden Appears on Sheet 6	Elmbridge Borough Council Civic Centre High Street Esher KT10 9SD	Painshill Park Trust Limited Painshill Park Portsmouth Road Cobham KT11 1JE	Painshill Park Trust Limited Painshill Park Portsmouth Road Cobham KT11 1JE	Jane Barraclough Round House Pains Hill Portsmouth Road Cobham KT11 1DL (see Part 2 for a description) Pearl Edith Brown Fox House 6 Pains Hill House Pains Hill Portsmouth Road Cobham KT11 1DL (see Part 2 for a description)



			CATEGORY 1		CATEGORY 2
(1)	(2)	(3)	(4)	(5)	(6)
Number on	Extent, description and situation of	Owners or reputed owners	Lessees, tenants, reputed	Occupiers	Other persons with interests
Plan	land or right to be acquired		lessees or reputed tenants		
Plan 6/18a (cont'd)	land or right to be acquired		lessees or reputed tenants		Robert James Brown 23 Meadow Way Chigwell IG7 6LR (see Part 2 for a description) Highways England Company Limited Bridge House 1 Walnut Tree Close Guildford GU1 4LZ (see Part 2 for a description) Karuna Frances Lawrence 5 Pains Hill House Pains Hill Portsmouth Road Cobham KT11 1DL (see Part 2 for a description) Roger Andrew Lawrence 5 Pains Hill Portsmouth Road Cobham KT11 1DL (see Part 2 for a description) Andrew James Lloyd-Eley 2 Pains Hill Portsmouth Road Cobham KT11 1DL (see Part 2 for a description) Andrew James Lloyd-Eley 2 Pains Hill Portsmouth Road Cobham KT11 1DL (see Part 2 for a description) Lesley Lloyd-Eley 2 Pains Hill House Pains Hill Portsmouth Road Cobham KT11 1DL (see Part 2 for a description)
					Lesley Lloyd-Eley 2 Pains Hill House Pains Hill Portsmouth Road
					Cobham KT11 1DL (see Part 2 for a description)



			CATEGORY 1		CATEGORY 2
(1) Number on Plan	(2) Extent, description and situation of land or right to be acquired	(3) Owners or reputed owners	(4) Lessees, tenants, reputed lessees or reputed tenants	(5) Occupiers	(6) Other persons with interests
6/18a (cont'd)					Gustav Sameul Mauer 3 Pains Hill House Pains Hill Portsmouth Road Cobham KT11 1DL (see Part 2 for a description) Painshill Park Trust Limited Painshill Park Portsmouth Road Cobham KT11 1JE (see Part 2 for a description) Brigitte Agnes Tiller 4 Pains Hill House Pains Hill Portsmouth Road Cobham KT11 1DL (see Part 2 for a description) Paul John Tiller 4 Pains Hill House Pains Hill Portsmouth Road Cobham KT11 1DL (see Part 2 for a description) Peter John Edward Trew 1 Pains Hill Portsmouth Road Cobham KT11 1DL (see Part 2 for a description) Peter John Edward Trew 1 Pains Hill Portsmouth Road Cobham KT11 1DL (see Part 2 for a description) Unknown (see Part 2 for a description)



		CATEGORY 1			CATEGORY 2
(1) Number on Plan	(2) Extent, description and situation of land or right to be acquired	(3) Owners or reputed owners	(4) Lessees, tenants, reputed lessees or reputed tenants	(5) Occupiers	(6) Other persons with interests
6/18a (cont'd)					Diana Andreea Varbanescu 3 Pains Hill House Pains Hill Portsmouth Road Cobham KT11 1DL (see Part 2 for a description)
6/19	NUMBER NOT USED	NUMBER NOT USED	NUMBER NOT USED	NUMBER NOT USED	NUMBER NOT USED
6/20	NUMBER NOT USED	NUMBER NOT USED	NUMBER NOT USED	NUMBER NOT USED	NUMBER NOT USED
6/21	All interests and rights in 471 square metres, or thereabouts, of wooded area situated to the south of Long Orchard Farm and to the north east of The Gothic Tower, in the Borough of Elmbridge, designated as a registered park and garden Appears on Sheet 6	Elmbridge Borough Council Civic Centre High Street Esher KT10 9SD	Painshill Park Trust Limited Painshill Park Portsmouth Road Cobham KT11 1JE	Painshill Park Trust Limited Painshill Park Portsmouth Road Cobham KT11 1JE	Jane Barraclough Round House Pains Hill Portsmouth Road Cobham KT11 1DL (see Part 2 for a description) Pearl Edith Brown Fox House 6 Pains Hill House Pains Hill Portsmouth Road Cobham KT11 1DL (see Part 2 for a description) Robert James Brown 23 Meadow Way Chigwell IG7 6LR (see Part 2 for a description)



		CATEGORY 1			CATEGORY 2
(1) Number on Plan	(2) Extent, description and situation of land or right to be acquired	(3) Owners or reputed owners	(4) Lessees, tenants, reputed lessees or reputed tenants	(5) Occupiers	(6) Other persons with interests
6/21 (cont'd)					Highways England Company Limited Bridge House 1 Walnut Tree Close Guildford GU1 4LZ (see Part 2 for a description) Karuna Frances Lawrence 5 Pains Hill House Pains Hill Portsmouth Road Cobham KT11 1DL (see Part 2 for a description) Roger Andrew Lawrence 5 Pains Hill Portsmouth Road Cobham KT11 1DL (see Part 2 for a description) Andrew James Lloyd-Eley 2 Pains Hill Portsmouth Road Cobham KT11 1DL (see Part 2 for a description) Andrew James Lloyd-Eley 2 Pains Hill Portsmouth Road Cobham KT11 1DL (see Part 2 for a description) Lesley Lloyd-Eley 2 Pains Hill House Pains Hill Portsmouth Road Cobham KT11 1DL (see Part 2 for a description)



		CATEGORY 1 CATEGORY 2			
(1) Number on Plan	(2) Extent, description and situation of land or right to be acquired	(3) Owners or reputed owners	(4) Lessees, tenants, reputed lessees or reputed tenants	(5) Occupiers	(6) Other persons with interests
6/21 (cont'd)					Gustav Sameul Mauer 3 Pains Hill House Pains Hill Portsmouth Road Cobham KT11 1DL (see Part 2 for a description) Painshill Park Trust Limited Painshill Park Portsmouth Road Cobham KT11 1JE (see Part 2 for a description) Brigitte Agnes Tiller 4 Pains Hill House Pains Hill Portsmouth Road Cobham KT11 1DL (see Part 2 for a description) Paul John Tiller 4 Pains Hill House Pains Hill Portsmouth Road Cobham KT11 1DL (see Part 2 for a description) Peter John Edward Trew 1 Pains Hill Portsmouth Road Cobham KT11 1DL (see Part 2 for a description) Peter John Edward Trew 1 Pains Hill Portsmouth Road Cobham KT11 1DL (see Part 2 for a description) Unknown (see Part 2 for a description)



		CATEGORY 1			CATEGORY 2
(1) Number on Plan	(2) Extent, description and situation of land or right to be acquired	(3) Owners or reputed owners	(4) Lessees, tenants, reputed lessees or reputed tenants	(5) Occupiers	(6) Other persons with interests
6/21 (cont'd)					Diana Andreea Varbanescu 3 Pains Hill House Pains Hill Portsmouth Road Cobham KT11 1DL (see Part 2 for a description)
6/21a	Temporary possession and use of 177 square metres, or thereabouts, of wooded area situated to the south of Long Orchard Farm and to the north east of The Gothic Tower, in the Borough of Elmbridge, designated as a registered park and garden Appears on Sheet 6	Elmbridge Borough Council Civic Centre High Street Esher KT10 9SD	Painshill Park Trust Limited Painshill Park Portsmouth Road Cobham KT11 1JE	Painshill Park Trust Limited Painshill Park Portsmouth Road Cobham KT11 1JE	Jane Barraclough Round House Pains Hill Portsmouth Road Cobham KT11 1DL (see Part 2 for a description) Pearl Edith Brown Fox House 6 Pains Hill House Pains Hill Portsmouth Road Cobham KT11 1DL (see Part 2 for a description) Robert James Brown 23 Meadow Way Chigwell IG7 6LR (see Part 2 for a description) Highways England Company Limited Bridge House 1 Walnut Tree Close Guildford GU1 4LZ (see Part 2 for a description)



			CATEGORY 1		CATEGORY 2
(1)	(2)	(3)	(4)	(5)	(6)
Number on	Extent, description and situation of	Owners or reputed owners	Lessees, tenants, reputed	Occupiers	Other persons with interests
Plan	land or right to be acquired		lessees or reputed tenants		
6/21a (cont'd)	Extent, description and situation of land or right to be acquired	(3) Owners or reputed owners	Lessees, tenants, reputed lessees or reputed tenants	Occupiers	Karuna Frances Lawrence 5 Pains Hill House Pains Hill Portsmouth Road Cobham KT11 1DL (see Part 2 for a description) Roger Andrew Lawrence 5 Pains Hill House Pains Hill Portsmouth Road Cobham KT11 1DL (see Part 2 for a description) Lesley Lloyd-Eley 2 Pains Hill House Pains Hill Portsmouth Road Cobham KT11 1DL (see Part 2 for a description) Gustav Sameul Mauer 3 Pains Hill House Pains Hill House Pains Hill House
					Pains Hill Portsmouth Road Cobham KT11 1DL (see Part 2 for a description)
					Painshill Park Trust Limited Painshill Park Portsmouth Road Cobham KT11 1JE (see Part 2 for a description)



		CATEGORY 1			CATEGORY 2
(1) Number on Plan	(2) Extent, description and situation of land or right to be acquired	(3) Owners or reputed owners	(4) Lessees, tenants, reputed lessees or reputed tenants	(5) Occupiers	(6) Other persons with interests
6/21a (cont'd)					Brigitte Agnes Tiller 4 Pains Hill House Pains Hill Portsmouth Road Cobham KT11 1DL (see Part 2 for a description) Paul John Tiller 4 Pains Hill House Pains Hill Portsmouth Road Cobham KT11 1DL (see Part 2 for a description) Peter John Edward Trew 1 Pains Hill Portsmouth Road Cobham KT11 1DL (see Part 2 for a description) Unknown (see Part 2 for a description) Unknown (see Part 2 for a description) Diana Andreea Varbanescu 3 Pains Hill Portsmouth Road Cobham KT11 1DL (see Part 2 for a description)
6/21b	Temporary possession and use of 9 square metres, or thereabouts, of wooded area situated to the south of Long Orchard Farm and to the north east of The Gothic Tower, in the Borough of Elmbridge, designated as a registered park and garden Appears on Sheet 6	Elmbridge Borough Council Civic Centre High Street Esher KT10 9SD	Painshill Park Trust Limited Painshill Park Portsmouth Road Cobham KT11 1JE	Painshill Park Trust Limited Painshill Park Portsmouth Road Cobham KT11 1JE	Jane Barraclough Round House Pains Hill Portsmouth Road Cobham KT11 1DL (see Part 2 for a description)



		CATEGORY 1			CATEGORY 2
(1)	(2)	(3) Owners or reputed owners	(4)	(5)	(6)
	Extent, description and situation of	Owners or reputed owners	Lessees, tenants, reputed	Occupiers	Other persons with interests
Plan	land or right to be acquired		lessees or reputed tenants		
6/21b (cont'd)	land or right to be acquired		lessees or reputed tenants		Pearl Edith Brown Fox House 6 Pains Hill House Pains Hill Portsmouth Road Cobham KT11 1DL (see Part 2 for a description) Robert James Brown 23 Meadow Way Chigwell IG7 6LR (see Part 2 for a description) Highways England Company Limited Bridge House 1 Walnut Tree Close Guildford GU1 4LZ (see Part 2 for a description) Karuna Frances Lawrence 5 Pains Hill House Pains Hill Portsmouth Road Cobham KT11 1DL (see Part 2 for a description) Roger Andrew Lawrence 5 Pains Hill House Pains Hill Portsmouth Road Cobham KT11 1DL (see Part 2 for a description) Andrew James Lloyd-Eley 2 Pains Hill Portsmouth Road Cobham KT11 1DL (see Part 2 for a description) Andrew James Lloyd-Eley 2 Pains Hill Portsmouth Road Cobham KT11 1DL (see Part 2 for a description)



			CATEGORY 1		CATEGORY 2
(1)	(2)	(3) Owners or reputed owners	(4)	(5)	(6)
Number on	Extent, description and situation of	Owners or reputed owners	Lessees, tenants, reputed	Occupiers	Other persons with interests
Plan	land or right to be acquired		lessees or reputed tenants		
Plan 6/21b (cont'd)	land or right to be acquired	Owners or reputed owners	lessees or reputed tenants	Occupiers	Lesley Lloyd-Eley 2 Pains Hill House Pains Hill Portsmouth Road Cobham KT11 1DL (see Part 2 for a description) Gustav Sameul Mauer 3 Pains Hill House Pains Hill Portsmouth Road Cobham KT11 1DL (see Part 2 for a description) Painshill Park Trust Limited Painshill Park Portsmouth Road Cobham KT11 1JE (see Part 2 for a description) Brigitte Agnes Tiller 4 Pains Hill Portsmouth Road Cobham KT11 1DL (see Part 2 for a description) Paul John Tiller 4 Pains Hill Portsmouth Road Cobham KT11 1DL (see Part 2 for a description) Paul John Tiller 4 Pains Hill Portsmouth Road Cobham KT11 1DL (see Part 2 for a description) Peter John Edward Trew 1 Pains Hill Portsmouth Road
					Cobham KT11 1DL (see Part 2 for a description)



			CATEGORY 1		CATEGORY 2
(1) Number on Plan	(2) Extent, description and situation of land or right to be acquired	(3) Owners or reputed owners	(4) Lessees, tenants, reputed lessees or reputed tenants	(5) Occupiers	(6) Other persons with interests
6/21b (cont'd)					Unknown (see Part 2 for a description) Diana Andreea Varbanescu 3 Pains Hill House Pains Hill Portsmouth Road Cobham KT11 1DL (see Part 2 for a description)
6/22	All interests and rights in 34,888 square metres, or thereabouts, of public adopted highway (Portsmouth Road (A3)), wooded area and overhead electricity distribution lines situated to the north of Court Close Farm and to the south of Seven Hills Hotel, in the Borough of Elmbridge Appears on Sheets 6, 7 and 8	Highways England Company Limited Bridge House 1 Walnut Tree Close Guildford GU1 4LZ (in respect of unregistered highway land)	NONE	Affinity Water Limited Tamblin Way Hatfield AL10 9EZ (in respect of underground water mains) British Telecommunications plc 81 Newgate Street London EC1A 7AJ (in respect of underground telecommunications cables) South Eastern Power Networks plc Newington House 237 Southwark Bridge Road London SE1 6NP (in respect of underground electricity distribution cables) Southern Gas Networks plc St. Lawrence House Station Approach Horley RH6 9HJ (in respect of underground gas mains)	NONE



			CATEGORY 1		CATEGORY 2
(1) Number on	Extent, description and situation of	(3) Owners or reputed owners	(4) Lessees, tenants, reputed	(5) Occupiers	(6) Other persons with interests
Plan	land or right to be acquired		lessees or reputed tenants		
6/22 (cont'd)				Mark Jeremy Orton KPMG LLP One Snowhill Snow Hill Queensway Birmingham B4 6GH (in respect of national roads telecommunications services) (as liquidator to GeneSYS Telecommunications Limited) Nicholas James Timpson KPMG LLP One Snowhill Snow Hill Queensway Birmingham B4 6GH (in respect of national roads telecommunications services) (as liquidator to GeneSYS Telecommunications Limited) National Grid Electricity Transmission plc Grand Buildings 1-3 Strand London WC2N 5EH (in respect of overhead electricity distribution lines) Highways England Company Limited Bridge House 1 Walnut Tree Close Guildford GU1 4LZ (as highway authority)	



			CATEGORY 1 CATEGORY 2			
(1) Number on Plan	(2) Extent, description and situation of land or right to be acquired	(3) Owners or reputed owners	(4) Lessees, tenants, reputed lessees or reputed tenants	(5) Occupiers	(6) Other persons with interests	
6/22a	All interests and rights in 10,948 square metres, or thereabouts, of public adopted highway (Portsmouth Road (A3)), private accessway and wooded area situated to the east of Silvermere Lodge and to the west of Tower Hill, in the Borough of Elmbridge Appears on Sheet 6	Highways England Company Limited Bridge House 1 Walnut Tree Close Guildford GU1 4LZ	NONE	Affinity Water Limited Tamblin Way Hatfield AL10 9EZ (in respect of underground water mains) British Telecommunications plc 81 Newgate Street London EC1A 7AJ (in respect of underground telecommunications cables) South Eastern Power Networks plc Newington House 237 Southwark Bridge Road London SE1 6NP (in respect of underground electricity distribution cables) Mark Jeremy Orton KPMG LLP One Snowhill Snow Hill Queensway Birmingham B4 6GH (in respect of national roads telecommunications Limited) Nicholas James Timpson KPMG LLP One Snowhill Snow Hill Queensway Birmingham B4 6GH (in respect of national roads telecommunications services) (as liquidator to GeneSYS Telecommunications services) (as liquidator to GeneSYS Telecommunications services) (as liquidator to GeneSYS Telecommunications services)	National Grid Electricity Transmission plc Grand Buildings 1-3 Strand London WC2N 5EH (see Part 2 for a description)	



			CATEGORY 1		CATEGORY 2
(1) Number on Plan	(2) Extent, description and situation of land or right to be acquired	(3) Owners or reputed owners	(4) Lessees, tenants, reputed lessees or reputed tenants	(5) Occupiers	(6) Other persons with interests
6/22a (cont'd)				Highways England Company Limited Bridge House 1 Walnut Tree Close Guildford GU1 4LZ (as highway authority)	
6/22b	Temporary possession and use of 126 square metres, or thereabouts, of wooded area situated to the east of Silvermere Lodge and to the west of Tower Hill, in the Borough of Elmbridge Appears on Sheet 6	Highways England Company Limited Bridge House 1 Walnut Tree Close Guildford GU1 4LZ	NONE	Mark Jeremy Orton KPMG LLP One Snowhill Snow Hill Queensway Birmingham B4 6GH (in respect of national roads telecommunications services) (as liquidator to GeneSYS Telecommunications Limited) Nicholas James Timpson KPMG LLP One Snowhill Snow Hill Queensway Birmingham B4 6GH (in respect of national roads telecommunications services) (as liquidator to GeneSYS Telecommunications Limited) Highways England Company Limited Bridge House 1 Walnut Tree Close Guildford GU1 4LZ (as highway authority)	National Grid Electricity Transmission plc Grand Buildings 1-3 Strand London WC2N 5EH (see Part 2 for a description)





			CATEGORY 1		CATEGORY 2
(1) Number on Plan		(3) Owners or reputed owners	(4) Lessees, tenants, reputed lessees or reputed tenants	(5) Occupiers	(6) Other persons with interests
6/23	All interests and rights in 2,720 square metres, or thereabouts, of grassland, private accessway and overhead electricity distribution lines situated to the south east of Long Orchard Farm and to the north of Court Close Farm, in the Borough of Elmbridge, designated as a registered park and garden Appears on Sheets 6 and 7	Unknown Agnes Patricia Engelen Court Close Farm Portsmouth Road Cobham KT11 1EN (as reputed freeholder) National Grid Electricity Transmission plc Grand Buildings 1-3 Strand London WC2N 5EH (in respect of a caution against first registration)	Unknown	Unknown British Telecommunications plc 81 Newgate Street London EC1A 7AJ (in respect of underground telecommunications cables) South Eastern Power Networks plc Newington House 237 Southwark Bridge Road London SE1 6NP (in respect of underground electricity distribution cables) National Grid Electricity Transmission plc Grand Buildings 1-3 Strand London WC2N 5EH (in respect of overhead electricity distribution lines)	Unknown (see Part 2 for a description)



			CATEGORY 1		CATEGORY 2
(1) Number on Plan	(2) Extent, description and situation of land or right to be acquired	(3) Owners or reputed owners	(4) Lessees, tenants, reputed lessees or reputed tenants	(5) Occupiers	(6) Other persons with interests
6/23a	Acquisition of rights over and temporary possession and use of 703 square metres, or thereabouts, of grassland, private accessway and overhead electricity distribution lines situated to the south east of Long Orchard Farm and to the north west of Court Close Farm, in the Borough of Elmbridge, designated as a registered park and garden Appears on Sheet 6	Unknown Agnes Patricia Engelen Court Close Farm Portsmouth Road Cobham KT11 1EN (as reputed freeholder) National Grid Electricity Transmission plc Grand Buildings 1-3 Strand London WC2N 5EH (in respect of a caution against first registration)	Unknown	Unknown British Telecommunications plc 81 Newgate Street London EC1A 7AJ (in respect of underground telecommunications cables) South Eastern Power Networks plc Newington House 237 Southwark Bridge Road London SE1 6NP (in respect of underground electricity distribution cables) National Grid Electricity Transmission plc Grand Buildings 1-3 Strand London WC2N 5EH (in respect of overhead electricity distribution lines)	Unknown (see Part 2 for a description)
6/24	All interests and rights in 467 square metres, or thereabouts, of woodland and overhead electricity distribution lines situated to the north east of Silvermere Lodge and to the north west of Court Close Farm, in the Borough of Elmbridge Appears on Sheet 6	Ashley Gurdon Sadlers Vicarage Lane Woking GU23 7JN Eliot Roberts Long Orchard Portsmouth Road Cobham KT11 1EL Simon Roberts Fir Tree Cottage Long Orchard Portsmouth Road Cobham KT11 1EL	Dudley Hewett No 3 Cottage Long Orchard Farm Portsmouth Road Cobham KT11 1EL Johanna Hewett No 3 Cottage Long Orchard Farm Portsmouth Road Cobham KT11 1EL Valderlene Scardua 1 Farm Cottage Long Orchard Farm Portsmouth Road Cobham KT11 1EL	Dudley Hewett No 3 Cottage Long Orchard Farm Portsmouth Road Cobham KT11 1EL Johanna Hewett No 3 Cottage Long Orchard Farm Portsmouth Road Cobham KT11 1EL Valderlene Scardua 1 Farm Cottage Long Orchard Farm Portsmouth Road Cobham KT11 1EL	National Grid Electricity Transmission plc Grand Buildings 1-3 Strand London WC2N 5EH (see Part 2 for a description) South Eastern Power Networks plc Newington House 237 Southwark Bridge Road London SE1 6NP (see Part 2 for a description)



		CATEGORY 1 CATEGORY 2				
(1)	(2)	(3)	(4)	(5)	(6)	
	Extent, description and situation of	Owners or reputed owners	Lessees, tenants, reputed	Occupiers	Other persons with interests	
Plan	land or right to be acquired		lessees or reputed tenants			
(1) Number on Plan 6/24 (cont'd)	(2) Extent, description and situation of land or right to be acquired	(3) Owners or reputed owners	(4)	Anne C Claydon The Coach House Portsmouth Road Cobham KT11 1EL David Mulliner The Coach House Portsmouth Road Cobham KT11 1EL Amy Roberts Long Orchard House Portsmouth Road Cobham KT11 1EL Charmian M Roberts Fir Tree Cottage Long Orchard Farm Portsmouth Road Cobham KT11 1EL Eliot Roberts Long Orchard Portsmouth Road Cobham KT11 1EL Simon Roberts Fir Tree Cottage Long Orchard Portsmouth Road Cobham KT11 1EL		
				KT11 1EL National Grid Electricity Transmission plc Grand Buildings 1-3 Strand London WC2N 5EH (in respect of overhead electricity distribution lines)		



			CATEGORY 2		
(1)	(2)	(3)	(4)	(5)	(6)
Number on Plan	Extent, description and situation of land or right to be acquired	Owners or reputed owners	Lessees, tenants, reputed lessees or reputed tenants	Occupiers	Other persons with interests
6/25	All interests and rights in 4,840 square metres, or thereabouts, of woodland, private accessways, overhead electricity distribution lines and overhead telecommunication lines situated to the north of Court Close Farm and to the south west of Long Orchard Farm, in the Borough of Elmbridge Appears on Sheets 6 and 7	Ashley Gurdon Sadlers Vicarage Lane Woking GU23 7JN Eliot Roberts Long Orchard Portsmouth Road Cobham KT11 1EL Simon Roberts Fir Tree Cottage Long Orchard Portsmouth Road Cobham KT11 1EL	NONE	Anne C Claydon The Coach House Portsmouth Road Cobham KT11 1EL David Mulliner The Coach House Portsmouth Road Cobham KT11 1EL Amy Roberts Long Orchard House Portsmouth Road Cobham KT11 1EL Charmian M Roberts Fir Tree Cottage Long Orchard Farm Portsmouth Road Cobham KT11 1EL Eliot Roberts Long Orchard Portsmouth Road Cobham KT11 1EL Simon Roberts Fir Tree Cottage Long Orchard Portsmouth Road Cobham KT11 1EL Simon Roberts Fir Tree Cottage Long Orchard Portsmouth Road Cobham KT11 1EL Affinity Water Limited Tamblin Way Hatfield AL10 9EZ (in respect of underground water mains)	Susan Price Clock House Silvermere Farm Estate Byfleet Road Cobham KT11 1DZ (see Part 2 for a description) Southern Gas Networks plc St. Lawrence House Station Approach Horley RH6 9HJ (see Part 2 for a description) Alexander Dudley Stewart-Clark Flat 15 Ivory House Clove Hitch Quay London SW11 3TN (see Part 2 for a description)



			CATEGORY 2		
(1) Number on Plan	(2) Extent, description and situation of land or right to be acquired	(3) Owners or reputed owners	(4) Lessees, tenants, reputed lessees or reputed tenants	(5) Occupiers	(6) Other persons with interests
6/25 (cont'd)				British Telecommunications plc 81 Newgate Street London EC1A 7AJ (in respect of underground telecommunications cables) South Eastern Power Networks plc Newington House 237 Southwark Bridge Road London SE1 6NP (in respect of underground electricity distribution cables) Southern Gas Networks plc St. Lawrence House Station Approach Horley RH6 9HJ (in respect of underground gas mains) British Telecommunications plc 81 Newgate Street London EC1A 7AJ (in respect of overhead telecommunication lines) South Eastern Power Networks plc Newington House 237 Southwark Bridge Road London SE1 6NP (in respect of overhead electricity distribution lines)	



			CATEGORY 1		CATEGORY 2
(1) Number on Plan	(2) Extent, description and situation of land or right to be acquired	(3) Owners or reputed owners	(4) Lessees, tenants, reputed lessees or reputed tenants	(5) Occupiers	(6) Other persons with interests
7/1	All interests and rights in 4,849 square metres, or thereabouts, of wooded area, private accessways and overhead electricity distribution lines situated to the south of Seven Hills Hotel and to the west of New Farm House, in the Borough of Elmbridge, designated as a registered park and garden Appears on Sheet 7	The Guide Association Trust Corporation 17-19 Buckingham Palace Road London SW1W 0PT	NONE	The Guide Association Greater London West 16 Kingsmead Avenue Worcester Park KT4 8XB (trading as Girlguiding Greater London West) British Telecommunications plc 81 Newgate Street London EC1A 7AJ (in respect of underground telecommunications cables) National Grid Electricity Transmission plc Grand Buildings 1-3 Strand London WC2N 5EH (in respect of overhead electricity distribution lines)	Agnes Patricia Engelen Court Close Farm Portsmouth Road Cobham KT11 1EN (see Part 2 for a description) Andrew Neal Macateer 22 Knowle Park Cobham KT11 3AB (see Part 2 for a description) Robert David Macateer 92 Pirbright Road London SW18 5NA (see Part 2 for a description) Southern Gas Networks plc St. Lawrence House Station Approach Horley RH6 9HJ (see Part 2 for a description) Unknown (see Part 2 for a description)



		CATEGORY 1			CATEGORY 2
(1) Number on Plan	(2) Extent, description and situation of land or right to be acquired	(3) Owners or reputed owners	(4) Lessees, tenants, reputed lessees or reputed tenants	(5) Occupiers	(6) Other persons with interests
7/2	All interests and rights in 2,319 square metres, or thereabouts, of private accessways and wooded area situated to the south of Seven Hills Hotel and to the west of New Farm House, in the Borough of Elmbridge, designated as a registered park and garden Appears on Sheet 7	The Guide Association Trust Corporation 17-19 Buckingham Palace Road London SW1W OPT (excluding mines and minerals) Unknown (in respect of mines and minerals)	NONE	The Guide Association Greater London West 16 Kingsmead Avenue Worcester Park KT4 8XB (trading as Girlguiding Greater London West) British Telecommunications plc 81 Newgate Street London EC1A 7AJ (in respect of underground telecommunications cables) South Eastern Power Networks plc Newington House 237 Southwark Bridge Road London SE1 6NP (in respect of underground electricity distribution cables)	Elmbridge Borough Council Civic Centre High Street Esher KT10 9SD (see Part 2 for a description) Agnes Patricia Engelen Court Close Farm Portsmouth Road Cobham KT11 1EN (see Part 2 for a description) Painshill Park Trust Limited Painshill Park Portsmouth Road Cobham KT11 1JE (see Part 2 for a description) Southern Gas Networks plc St. Lawrence House Station Approach Horley RH6 9HJ (see Part 2 for a description) Unknown (see Part 2 for a description)
7/3	All interests and rights in 7,578 square metres, or thereabouts, of public adopted highway (Portsmouth Road (A3)) situated to the north of Heyswood Girl Guide Camp and to the south east of Long Orchard Farm, in the Borough of Elmbridge Appears on Sheet 7	Highways England Company Limited Bridge House 1 Walnut Tree Close Guildford GU1 4LZ (excluding mines and minerals) Unknown (in respect of mines and minerals)	NONE	Affinity Water Limited Tamblin Way Hatfield AL10 9EZ (in respect of underground water mains) British Telecommunications plc 81 Newgate Street London EC1A 7AJ (in respect of underground telecommunications cables)	Elmbridge Borough Council Civic Centre High Street Esher KT10 9SD (see Part 2 for a description) Painshill Park Trust Limited Painshill Park Portsmouth Road Cobham KT11 1JE (see Part 2 for a description)



CATEGORY 1 CATEGORY 2 (3) (4) (5) (6)			
(4)	(5)	(6)	
Lessees, tenants, reputed	Occupiers	Other persons with interests	
lessees or reputed tenants			
ressees of reputed terrains	South Eastern Power Networks plc Newington House 237 Southwark Bridge Road London SE1 6NP (in respect of underground electricity distribution cables) Southern Gas Networks plc St. Lawrence House Station Approach Horley RH6 9HJ (in respect of underground gas mains) Mark Jeremy Orton KPMG LLP One Snowhill Snow Hill Queensway Birmingham B4 6GH (in respect of national roads telecommunications services) (as liquidator to GeneSYS Telecommunications Limited) Nicholas James Timpson KPMG LLP One Snowhill Snow Hill Queensway Birmingham B4 6GH (in respect of national roads telecommunications Limited) Highways England Company Limited Bridge House 1 Walnut Tree Close Guildford GU1 4LZ (as highway authority)	The Guide Association Trust Corporation 17-19 Buckingham Palace Road London SW1W 0PT (see Part 2 for a description) Unknown (see Part 2 for a description)	
I	(4)	(4) Lessees, tenants, reputed lessees or reputed tenants South Eastern Power Networks plc Newington House 237 Southwark Bridge Road London SE1 6NP (in respect of underground electricity distribution cables) Southern Gas Networks plc St. Lawrence House Station Approach Horley RH6 9HJ (in respect of underground gas mains) Mark Jeremy Orton KPMG LLP One Snowhill Snow Hill Queensway Birmingham B4 6GH (in respect of national roads telecommunications services) (as liquidator to GeneSYS Telecommunications Limited) Nicholas James Timpson KPMG LLP One Snowhill Snow Hill Queensway Birmingham B4 6GH (in respect of national roads telecommunications Limited) Nicholas James Timpson KPMG LLP One Snowhill Snow Hill Queensway Birmingham B4 6GH (in respect of national roads telecommunications services) (as liquidator to GeneSYS Telecommunications Limited) Highways England Company Limited Bridge House 1 Walnut Tree Close Guildford GU1 4LZ	



			CATEGORY 1		CATEGORY 2
(1)	(2)	(3)	(4)	(5)	(6)
Number on	Extent, description and situation of	Owners or reputed owners	Lessees, tenants, reputed	Occupiers	Other persons with interests
Plan 7/4	All interests and rights in 4,612 square metres, or thereabouts, of private accessway, hardstanding, electric charging station and electricity substation situated to the east of Long Orchard Farm and to the north of Heyswood Girl Guide Camp, in the Borough of Elmbridge Appears on Sheet 7	Monte Blackburn Limited Waterside Head Office Haslingden Road Guide Blackburn BB1 2FA	Euro Garages Limited Waterside Head Office Haslingden Road Guide Blackburn BB1 2FA Starbucks Coffee Company UK Limited Building 4	Starbucks Coffee Company UK Limited Building 4 Chiswick Park 566 Chiswick High Road London W5 5YE Engie EV Solutions Limited Q3	Euro Garages Limited Waterside Head Office Haslingden Road Guide Blackburn BB1 2FA (see Part 2 for a description) Unknown (see Part 2 for a description)
			Chiswick Park 566 Chiswick High Road London W5 5YE	Quorum Business Park Benton Lane Newcastle Upon Tyne NE12 8EX (in respect of electric charging station) South Eastern Power Networks plc Newington House 237 Southwark Bridge Road London SE1 6NP (in respect of electricity substation) British Telecommunications plc 81 Newgate Street London EC1A 7AJ (in respect of underground telecommunications cables) South Eastern Power Networks plc Newington House 237 Southwark Bridge Road London SE1 6NP (in respect of underground electricity distribution cables) Southern Gas Networks plc St. Lawrence House Station Approach Horley RH6 9HJ (in respect of underground gas mains)	Unknown (see Part 2 for a description)



			CATEGORY 2		
(1) Number on Plan	(2) Extent, description and situation of land or right to be acquired	(3) Owners or reputed owners	(4) Lessees, tenants, reputed lessees or reputed tenants	(5) Occupiers	(6) Other persons with interests
7/5	NUMBER NOT USED	NUMBER NOT USED	NUMBER NOT USED	NUMBER NOT USED	NUMBER NOT USED
7/6	Temporary possession and use of 19,294 square metres, or thereabouts, of woodland, grassland, buildings, car park, premises, overhead telecommunication lines and overhead electricity distribution lines situated to the north of Heyswood Girl Guide Camp and to the east of Long Orchard Farm, in the Borough of Elmbridge Appears on Sheet 7	Monte Blackburn Limited Waterside Head Office Haslingden Road Guide Blackburn BB1 2FA	Euro Garages Limited Waterside Head Office Haslingden Road Guide Blackburn BB1 2FA Starbucks Coffee Company UK Limited Building 4 Chiswick Park 566 Chiswick High Road London W5 5YE	Starbucks Coffee Company UK Limited Building 4 Chiswick Park 566 Chiswick High Road London W5 5YE British Telecommunications plc 81 Newgate Street London EC1A 7AJ (in respect of underground telecommunications cables) South Eastern Power Networks plc Newington House 237 Southwark Bridge Road London SE1 6NP (in respect of underground electricity distribution cables) Southern Gas Networks plc St. Lawrence House Station Approach Horley RH6 9HJ (in respect of underground gas mains) British Telecommunications plc 81 Newgate Street London EC1A 7AJ (in respect of overhead telecommunication lines)	Euro Garages Limited Waterside Head Office Haslingden Road Guide Blackburn BB1 2FA (see Part 2 for a description) Unknown (see Part 2 for a description) Unknown (see Part 2 for a description)



			CATEGORY 2		
(1) Number on Plan	(2) Extent, description and situation of land or right to be acquired	(3) Owners or reputed owners	(4) Lessees, tenants, reputed lessees or reputed tenants	(5) Occupiers	(6) Other persons with interests
7/7	All interests and rights in 491 square metres, or thereabouts, of wooded area situated to the south of Seven Hills Hotel and to the north east of Heyswood Girl Guide Camp, in the Borough of Elmbridge, designated as a registered park and garden Appears on Sheet 7	The Guide Association Trust Corporation 17-19 Buckingham Palace Road London SW1W 0PT	NONE	The Guide Association Greater London West 16 Kingsmead Avenue Worcester Park KT4 8XB (trading as Girlguiding Greater London West)	Andrew Neal Macateer 22 Knowle Park Cobham KT11 3AB (see Part 2 for a description) Robert David Macateer 92 Pirbright Road London SW18 5NA (see Part 2 for a description) Unknown (see Part 2 for a description)
7/8	All interests and rights in 109 square metres, or thereabouts, of wooded area and private accessway situated to the south east of Seven Hills Hotel and to the north west of New Farm House, in the Borough of Elmbridge, designated as a registered park and garden Appears on Sheet 7	Andrew Neal Macateer 22 Knowle Park Cobham KT11 3AB (as reputed freeholder) Robert David Macateer 92 Pirbright Road London SW18 5NA (as reputed freeholder) Unknown	Unknown	Unknown South Eastern Power Networks plc Newington House 237 Southwark Bridge Road London SE1 6NP (in respect of underground electricity distribution cables)	Unknown (see Part 2 for a description)
7/9	Acquisition of rights over and temporary possession and use of 348 square metres, or thereabouts, of private track and overhead electricity distribution lines situated to the south east of Seven Hills Hotel and to the north west of New Farm House, in the Borough of Elmbridge, designated as a registered park and garden Appears on Sheet 7	Andrew Neal Macateer 22 Knowle Park Cobham KT11 3AB (as reputed freeholder) Robert David Macateer 92 Pirbright Road London SW18 5NA (as reputed freeholder) Unknown	Unknown	Unknown National Grid Electricity Transmission plc Grand Buildings 1-3 Strand London WC2N 5EH (in respect of overhead electricity distribution lines)	Unknown (see Part 2 for a description)



			CATEGORY 1		CATEGORY 2
(1) Number on Plan	(2) Extent, description and situation of land or right to be acquired	(3) Owners or reputed owners	(4) Lessees, tenants, reputed lessees or reputed tenants	(5) Occupiers	(6) Other persons with interests
7/10	Acquisition of rights over and temporary possession and use of 9 square metres, or thereabouts, of private track and overhead electricity distribution lines situated to the south east of Seven Hills Hotel and to the north west of New Farm House, in the Borough of Elmbridge, designated as a registered park and garden Appears on Sheet 7	Andrew Neal Macateer 22 Knowle Park Cobham KT11 3AB Robert David Macateer 92 Pirbright Road London SW18 5NA	NONE	Unknown National Grid Electricity Transmission plc Grand Buildings 1-3 Strand London WC2N 5EH (in respect of overhead electricity distribution lines)	Highways England Company Limited Bridge House 1 Walnut Tree Close Guildford GU1 4LZ (see Part 2 for a description) Unknown (see Part 2 for a description)
7/11	All interests and rights in 795 square metres, or thereabouts, of woodland situated to the north east of Heyswood Girls Guide Camp and to the south east of Seven Hills Hotel, in the Borough of Elmbridge, designated as a registered park and garden Appears on Sheet 7	Andrew Neal Macateer 22 Knowle Park Cobham KT11 3AB (as reputed freeholder) Robert David Macateer 92 Pirbright Road London SW18 5NA (as reputed freeholder) Unknown	Unknown	Unknown British Telecommunications plc 81 Newgate Street London EC1A 7AJ (in respect of underground telecommunications cables)	Highways England Company Limited Bridge House 1 Walnut Tree Close Guildford GU1 4LZ (see Part 2 for a description)
7/11a	All interests and rights in 8,691 square metres, or thereabouts, of woodland and overhead electricity distribution lines situated to the south east of Seven Hills Hotel and to the north of New Farm House, in the Borough of Elmbridge, designated as a registered park and garden Appears on Sheet 7	Andrew Neal Macateer 22 Knowle Park Cobham KT11 3AB Robert David Macateer 92 Pirbright Road London SW18 5NA	NONE	Unknown Southern Gas Networks plc St. Lawrence House Station Approach Horley RH6 9HJ (in respect of underground gas mains) National Grid Electricity Transmission plc Grand Buildings 1-3 Strand London WC2N 5EH (in respect of overhead electricity distribution lines)	Highways England Company Limited Bridge House 1 Walnut Tree Close Guildford GU1 4LZ (see Part 2 for a description) Southern Gas Networks plc St. Lawrence House Station Approach Horley RH6 9HJ (see Part 2 for a description) Unknown (see Part 2 for a description)



			CATEGORY 1		CATEGORY 2
(1) Number on Plan	(2) Extent, description and situation of land or right to be acquired	(3) Owners or reputed owners	(4) Lessees, tenants, reputed lessees or reputed tenants	(5) Occupiers	(6) Other persons with interests
7/11b	All interests and rights in 608 square metres, or thereabouts, of woodland situated to the south east of Seven Hills Hotel and to the north of New Farm House, in the Borough of Elmbridge, designated as a registered park and garden Appears on Sheet 7	Andrew Neal Macateer 22 Knowle Park Cobham KT11 3AB (as reputed freeholder) Robert David Macateer 92 Pirbright Road London SW18 5NA (as reputed freeholder) Unknown	Unknown	Unknown	Unknown (see Part 2 for a description)
7/12	Temporary possession and use of 17,743 square metres, or thereabouts, of grassland, wooded areas and overhead electricity distribution lines situated to the north of New Farm House and to the south of Wood Court Lodge, in the Borough of Elmbridge, designated as a registered park and garden Appears on Sheet 7	Andrew Neal Macateer 22 Knowle Park Cobham KT11 3AB Robert David Macateer 92 Pirbright Road London SW18 5NA	NONE	Unknown Southern Gas Networks plc St. Lawrence House Station Approach Horley RH6 9HJ (in respect of underground gas mains) National Grid Electricity Transmission plc Grand Buildings 1-3 Strand London WC2N 5EH (in respect of overhead electricity distribution lines)	Highways England Company Limited Bridge House 1 Walnut Tree Close Guildford GU1 4LZ (see Part 2 for a description) Southern Gas Networks plc St. Lawrence House Station Approach Horley RH6 9HJ (see Part 2 for a description) Unknown (see Part 2 for a description)



			CATEGORY 1		CATEGORY 2
(1) Number on Plan	(2) Extent, description and situation of land or right to be acquired	(3) Owners or reputed owners	(4) Lessees, tenants, reputed lessees or reputed tenants	(5) Occupiers	(6) Other persons with interests
7/13	Temporary possession and use of 67 square metres, or thereabouts, of wooded area situated to the south east of Seven Hills Hotel and to the north west of New Farm House, in the Borough of Elmbridge, designated as a registered park and garden Appears on Sheet 7	Andrew Neal Macateer 22 Knowle Park Cobham KT11 3AB (as reputed freeholder) Robert David Macateer 92 Pirbright Road London SW18 5NA (as reputed freeholder) Unknown	Unknown	Unknown	Unknown (see Part 2 for a description)
7/13a	Temporary possession and use of 92 square metres, or thereabouts, of wooded area and overhead electricity distribution lines situated to the south east of Seven Hills Hotel and to the north west of New Farm House, in the Borough of Elmbridge, designated as a registered park and garden Appears on Sheet 7	Andrew Neal Macateer 22 Knowle Park Cobham KT11 3AB Robert David Macateer 92 Pirbright Road London SW18 5NA	NONE	Unknown National Grid Electricity Transmission plc Grand Buildings 1-3 Strand London WC2N 5EH (in respect of overhead electricity distribution lines)	Highways England Company Limited Bridge House 1 Walnut Tree Close Guildford GU1 4LZ (see Part 2 for a description) Unknown (see Part 2 for a description)
7/14	Temporary possession and use of 54 square metres, or thereabouts, of woodland and hardstanding situated to the south east of Seven Hills Hotel and to the north west of New Farm House, in the Borough of Elmbridge, designated as a registered park and garden Appears on Sheet 7	Southern Gas Networks plc St. Lawrence House Station Approach Horley RH6 9HJ	NONE	Southern Gas Networks plc St. Lawrence House Station Approach Horley RH6 9HJ	NONE



			CATEGORY 2		
(1) Number on Plan	(2) Extent, description and situation of land or right to be acquired	(3) Owners or reputed owners	(4) Lessees, tenants, reputed lessees or reputed tenants	(5) Occupiers	(6) Other persons with interests
7/15	Acquisition of rights over and temporary possession and use of 7 square metres, or thereabouts, of woodland situated to the north east of Heyswood Girls Guide Camp and to the south east of Seven Hills Hotel, in the Borough of Elmbridge, designated as a registered park and garden Appears on Sheet 7	Andrew Neal Macateer 22 Knowle Park Cobham KT11 3AB (as reputed freeholder) Robert David Macateer 92 Pirbright Road London SW18 5NA (as reputed freeholder) Unknown	Unknown	Unknown	Unknown (see Part 2 for a description)
7/15a	Acquisition of rights over and temporary possession and use of 33 square metres, or thereabouts, of woodland, private accessway and overhead electricity distribution lines situated to the north east of Heyswood Girls Guide Camp and to the south east of Seven Hills Hotel, in the Borough of Elmbridge, designated as a registered park and garden Appears on Sheet 7	Andrew Neal Macateer 22 Knowle Park Cobham KT11 3AB Robert David Macateer 92 Pirbright Road London SW18 5NA	NONE	Unknown National Grid Electricity Transmission plc Grand Buildings 1-3 Strand London WC2N 5EH (in respect of overhead electricity distribution lines)	Highways England Company Limited Bridge House 1 Walnut Tree Close Guildford GU1 4LZ (see Part 2 for a description) Unknown (see Part 2 for a description)
7/16	Acquisition of rights over and temporary possession and use of 115 square metres, or thereabouts, of hardstanding situated to the south east of Seven Hills Hotel and to the north west of New Farm House, in the Borough of Elmbridge, designated as a registered park and garden Appears on Sheet 7	Southern Gas Networks plc St. Lawrence House Station Approach Horley RH6 9HJ	NONE	Southern Gas Networks plc St. Lawrence House Station Approach Horley RH6 9HJ British Telecommunications plc 81 Newgate Street London EC1A 7AJ (in respect of underground telecommunications cables)	Andrew Neal Macateer 22 Knowle Park Cobham KT11 3AB (see Part 2 for a description) Robert David Macateer 92 Pirbright Road London SW18 5NA (see Part 2 for a description)



			CATEGORY 1		CATEGORY 2
(1) Number on Plan	(2) Extent, description and situation of land or right to be acquired	(3) Owners or reputed owners	(4) Lessees, tenants, reputed lessees or reputed tenants	(5) Occupiers	(6) Other persons with interests
7/17	Acquisition of rights over and temporary possession and use of 434 square metres, or thereabouts, of wooded area situated to the south east of Seven Hills Hotel and to the north west of New Farm House, in the Borough of Elmbridge, designated as a registered park and garden Appears on Sheet 7	Andrew Neal Macateer 22 Knowle Park Cobham KT11 3AB (as reputed freeholder) Robert David Macateer 92 Pirbright Road London SW18 5NA (as reputed freeholder) Unknown	Unknown	Unknown British Telecommunications plc 81 Newgate Street London EC1A 7AJ (in respect of underground telecommunications cables)	Unknown (see Part 2 for a description)
7/18	All interests and rights in 319 square metres, or thereabouts, of wooded area, and hardstanding situated to the north east of Heyswood Girl Guide Camp and to the south east of Seven Hills Hotel, in the Borough of Elmbridge, designated as a registered park and garden Appears on Sheet 7	Southern Gas Networks plc St. Lawrence House Station Approach Horley RH6 9HJ	NONE	Southern Gas Networks plc St. Lawrence House Station Approach Horley RH6 9HJ South Eastern Power Networks plc Newington House 237 Southwark Bridge Road London SE1 6NP (in respect of underground electricity distribution cables) Southern Gas Networks plc St. Lawrence House Station Approach Horley RH6 9HJ (in respect of underground gas mains)	Andrew Neal Macateer 22 Knowle Park Cobham KT11 3AB (see Part 2 for a description) Robert David Macateer 92 Pirbright Road London SW18 5NA (see Part 2 for a description)



			CATEGORY 1		CATEGORY 2
(1)	(2)	(3)	(4)	(5)	(6)
Number on	Extent, description and situation of	Owners or reputed owners	Lessees, tenants, reputed	Occupiers	Other persons with interests
Plan	land or right to be acquired		lessees or reputed tenants		
7/19	All interests and rights in 6,390 square metres, or thereabouts, of woodland, gardens and pond (Seven Hills Hotel) situated to the north west of Heyswood Girl Guide Camp and to the south west of Feltonfleet School, in the Borough of Elmbridge Appears on Sheet 7	Zinc Cobham Hotels Limited 22 Grenville Street St. Helier Jersey JE4 8PX	ADDA Hotels Maple Court Central Park Reeds Crescent Watford WD24 4QQ	ADDA Hotels Maple Court Central Park Reeds Crescent Watford WD24 4QQ Hilton International Hotels (UK) Limited Maple Court Central Park Reeds Crescent Watford WD24 4QQ British Telecommunications plc 81 Newgate Street London EC1A 7AJ (in respect of underground telecommunications cables) South Eastern Power Networks plc Newington House 237 Southwark Bridge Road London SE1 6NP (in respect of underground electricity distribution cables) Southern Gas Networks plc St. Lawrence House Station Approach Horley RH6 9HJ (in respect of underground gas mains)	ADDA Hotels Maple Court Central Park Reeds Crescent Watford WD24 4QQ (Option to take a lease as contained in an Agreement dated 24 February 2006 for the benefit of the former Hilton Hotels Corporation) Hugh Stuart Howat Three Pines Byfleet Road Cobham KT11 1DS (see Part 2 for a description) Joan Sandra Howat Three Pines Byfleet Road Cobham KT11 1DS (see Part 2 for a description) South Eastern Power Networks plc Newington House 237 Southwark Bridge Road London SE1 6NP (see Part 2 for a description) Southern Gas Networks plc St. Lawrence House Station Approach Horley RH6 9HJ (see Part 2 for a description) Unknown (Option to take a lease as contained in an Agreement dated 24 February 2006 for the benefit of the former Hilton Hotels Corporation)



			CATEGORY 1		CATEGORY 2
(1) Number on Plan	(2) Extent, description and situation of land or right to be acquired	(3) Owners or reputed owners	(4) Lessees, tenants, reputed lessees or reputed tenants	(5) Occupiers	(6) Other persons with interests
7/20	All interests and rights in 58 square metres, or thereabouts, of public adopted highway (Portsmouth Road (A3)) situated to the south of Wood Court Lodge and to the north west of New Farm House, in the Borough of Elmbridge Appears on Sheet 7	Highways England Company Limited Bridge House 1 Walnut Tree Close Guildford GU1 4LZ	NONE	South Eastern Power Networks plc Newington House 237 Southwark Bridge Road London SE1 6NP (in respect of underground electricity distribution cables) Southern Gas Networks plc St. Lawrence House Station Approach Horley RH6 9HJ (in respect of underground gas mains) Mark Jeremy Orton KPMG LLP One Snowhill Snow Hill Queensway Birmingham B4 6GH (in respect of national roads telecommunications services) (as liquidator to GeneSYS Telecommunications Limited) Nicholas James Timpson KPMG LLP One Snowhill Snow Hill Queensway Birmingham B4 6GH (in respect of national roads telecommunications Limited) Nicholas James Timpson KPMG LLP One Snowhill Snow Hill Queensway Birmingham B4 6GH (in respect of national roads telecommunications services) (as liquidator to GeneSYS Telecommunications Limited) Highways England Company Limited Bridge House 1 Walnut Tree Close Guildford GU1 4LZ (as highway authority)	Unknown (see Part 2 for a description)
7/21	NUMBER NOT USED	NUMBER NOT USED	NUMBER NOT USED	NUMBER NOT USED	NUMBER NOT USED




			CATEGORY 1		CATEGORY 2
(1) Number on Plan	(2) Extent, description and situation of land or right to be acquired	(3) Owners or reputed owners	(4) Lessees, tenants, reputed lessees or reputed tenants	(5) Occupiers	(6) Other persons with interests
7/22	Temporary possession and use of 5,075 square metres, or thereabouts, of garden (Seven Hills Hotel) situated to the south of Wood Court Lodge and to the north west of New Farm House, in the Borough of Elmbridge Appears on Sheet 7	Zinc Cobham Hotels Limited 22 Grenville Street St. Helier Jersey JE4 8PX	ADDA Hotels Maple Court Central Park Reeds Crescent Watford WD24 4QQ	ADDA Hotels Maple Court Central Park Reeds Crescent Watford WD24 4QQ Hilton International Hotels (UK) Limited Maple Court Central Park Reeds Crescent Watford WD24 4QQ Southern Gas Networks plc St. Lawrence House Station Approach Horley RH6 9HJ (in respect of underground gas mains)	ADDA Hotels Maple Court Central Park Reeds Crescent Watford WD24 4QQ (Option to take a lease as contained in an Agreement dated 24 February 2006 for the benefit of the former Hilton Hotels Corporation) Hugh Stuart Howat Three Pines Byfleet Road Cobham KT11 1DS (see Part 2 for a description) Joan Sandra Howat Three Pines Byfleet Road Cobham KT11 1DS (see Part 2 for a description) South Eastern Power Networks plc Newington House 237 Southwark Bridge Road London SE1 6NP (see Part 2 for a description) Southern Gas Networks plc St. Lawrence House Station Approach Horley RH6 9HJ (see Part 2 for a description) Unknown (Option to take a lease as contained in an Agreement dated 24 February 2006 for the benefit of the former Hilton Hotels Corporation)



			CATEGORY 1		CATEGORY 2
(1) Number on Plan	(2) Extent, description and situation of land or right to be acquired	(3) Owners or reputed owners	(4) Lessees, tenants, reputed lessees or reputed tenants	(5) Occupiers	(6) Other persons with interests
7/22 (cont'd)					Unknown (Option to take a lease as contained in an Agreement dated 24 February 2006 for the benefit of the former Hilton Hotels Corporation)
7/23	Acquisition of rights over and temporary possession and use of 2,312 square metres, or thereabouts, of former public adopted highway (Seven Hills Road South), track and woodland situated to the south east of Wood Court Lodge and to the north west of New Farm House, in the Borough of Elmbridge Appears on Sheet 7	Unknown (in respect of subsoil fronting woodland situated to the west of Feltonfleet School and to the east of Seven Hills Hotel, Cobham) Zinc Cobham Hotels Limited 22 Grenville Street St. Helier Jersey JE4 8PX (in respect of subsoil fronting land situated to the east of Seven Hills Hotel and to the west of Feltonfleet School, Cobham) Zinc Cobham Hotels Limited 22 Grenville Street St. Helier Jersey JE4 8PX (in respect of subsoil fronting Wood Court Lodge, Seven Hills Road, Cobham) Surrey County Council c/o Head of Legal Services County Hall Penrhyn Road Kingston upon Thames KT1 2DN (as highway authority)	NONE	Affinity Water Limited Tamblin Way Hatfield AL10 9EZ (in respect of underground water mains) British Telecommunications plc 81 Newgate Street London EC1A 7AJ (in respect of underground telecommunications cables) South Eastern Power Networks plc Newington House 237 Southwark Bridge Road London SE1 6NP (in respect of underground electricity distribution cables) Southern Gas Networks plc St. Lawrence House Station Approach Horley RH6 9HJ (in respect of underground gas mains) Surrey County Council c/o Head of Legal Services County Hall Penrhyn Road Kingston upon Thames KT1 2DN (as highway authority)	NONE



			CATEGORY 1		CATEGORY 2
(1) Number on Plan	(2) Extent, description and situation of land or right to be acquired	(3) Owners or reputed owners	(4) Lessees, tenants, reputed lessees or reputed tenants	(5) Occupiers	(6) Other persons with interests
7/23a	Temporary possession and use of 153 square metres, or thereabouts, of wooded area situated to the south east of Wood Court Lodge and to the north of New Farm House, in the Borough of Elmbridge Appears on Sheet 7	Unknown	Unknown	Unknown British Telecommunications plc 81 Newgate Street London EC1A 7AJ (in respect of underground telecommunications cables)	Unknown (see Part 2 for a description)
7/24	All interests and rights in 14,074 square metres, or thereabouts, of public adopted highway (Portsmouth Road (A3)) situated to the south of Wood Court Lodge and to the north of New Farm House, in the Borough of Elmbridge Appears on Sheets 7 and 8	Highways England Company Limited Bridge House 1 Walnut Tree Close Guildford GU1 4LZ	NONE	British Telecommunications plc 81 Newgate Street London EC1A 7AJ (in respect of underground telecommunications cables) South Eastern Power Networks plc Newington House 237 Southwark Bridge Road London SE1 6NP (in respect of underground electricity distribution cables) Southern Gas Networks plc St. Lawrence House Station Approach Horley RH6 9HJ (in respect of underground gas mains) Mark Jeremy Orton KPMG LLP One Snowhill Snow Hill Queensway Birmingham B4 6GH (in respect of national roads telecommunications services) (as liquidator to GeneSYS Telecommunications Limited)	NONE





			CATEGORY 1		CATEGORY 2
(1) Number on Plan	(2) Extent, description and situation of land or right to be acquired	(3) Owners or reputed owners	(4) Lessees, tenants, reputed lessees or reputed tenants	(5) Occupiers	(6) Other persons with interests
7/24 (cont'd)				Nicholas James Timpson KPMG LLP One Snowhill Snow Hill Queensway Birmingham B4 6GH (in respect of national roads telecommunications services) (as liquidator to GeneSYS Telecommunications Limited) Highways England Company Limited Bridge House 1 Walnut Tree Close Guildford GU1 4LZ (as highway authority)	
7/25	All interests and rights in 261 square metres, or thereabouts, of woodland situated to the south east of Wood Court Lodge and to the south west of Feltonfleet School, in the Borough of Elmbridge Appears on Sheet 7	Unknown	Unknown	Unknown British Telecommunications plc 81 Newgate Street London EC1A 7AJ (in respect of underground telecommunications cables)	Unknown (see Part 2 for a description)



			CATEGORY 1		CATEGORY 2
(1) Number on Plan	(2) Extent, description and situation of land or right to be acquired	(3) Owners or reputed owners	(4) Lessees, tenants, reputed lessees or reputed tenants	(5) Occupiers	(6) Other persons with interests
7/26	All interests and rights in 167 square metres, or thereabouts, of public adopted highway (Portsmouth Road (A3)) situated to the south east of Wood Court Lodge and to the north of New Farm House, in the Borough of Elmbridge Appears on Sheet 7	Highways England Company Limited Bridge House 1 Walnut Tree Close Guildford GU1 4LZ	NONE	British Telecommunications plc 81 Newgate Street London EC1A 7AJ (in respect of underground telecommunications cables) Mark Jeremy Orton KPMG LLP One Snowhill Snow Hill Queensway Birmingham B4 6GH (in respect of national roads telecommunications services) (as liquidator to GeneSYS Telecommunications Limited) Nicholas James Timpson KPMG LLP One Snowhill Snow Hill Queensway Birmingham B4 6GH (in respect of national roads telecommunications services) (as liquidator to GeneSYS Telecommunications services) (as liquidator to GeneSYS Telecommunications Limited) Highways England Company Limited Bridge House 1 Walnut Tree Close Guildford GU1 4LZ (as highway authority)	Unknown (see Part 2 for a description)



			CATEGORY 1		CATEGORY 2
(1) Number on Plan	(2) Extent, description and situation of land or right to be acquired	(3) Owners or reputed owners	(4) Lessees, tenants, reputed lessees or reputed tenants	(5) Occupiers	(6) Other persons with interests
7/27	All interests and rights in 201 square metres, or thereabouts, of woodland situated to the south east of Wood Court Lodge and to the north of New Farm House, in the Borough of Elmbridge Appears on Sheet 7	Feltonfleet School Trust Limited Feltonfleet School Byfleet Road Cobham KT11 1DR	NONE	Feltonfleet School Trust Limited Feltonfleet School Byfleet Road Cobham KT11 1DR British Telecommunications plc 81 Newgate Street London EC1A 7AJ (in respect of underground telecommunications cables)	NONE
7/28	Temporary possession and use of 229 square metres, or thereabouts, of wooded area situated to the south east of Wood Court Lodge and to the north of New Farm House, in the Borough of Elmbridge Appears on Sheet 7	Feltonfleet School Trust Limited Feltonfleet School Byfleet Road Cobham KT11 1DR	NONE	Feltonfleet School Trust Limited Feltonfleet School Byfleet Road Cobham KT11 1DR British Telecommunications plc 81 Newgate Street London EC1A 7AJ (in respect of underground telecommunications cables)	NONE
7/29	All interests and rights in 4,182 square metres, or thereabouts, of scrubland, wooded area and overhead electricity distribution lines situated to the south west of Stables Cottage and to the south of Feltonfleet School, in the Borough of Elmbridge, designated as a registered park and garden Appears on Sheets 7 and 8	Elmbridge Borough Council Civic Centre High Street Esher KT10 9SD	Painshill Park Trust Limited Painshill Park Portsmouth Road Cobham KT11 1JE	Elmbridge Borough Council Civic Centre High Street Esher KT10 9SD National Grid Electricity Transmission plc Grand Buildings 1-3 Strand London WC2N 5EH (in respect of overhead electricity distribution lines)	Jane Barraclough Round House Pains Hill Portsmouth Road Cobham KT11 1DL (see Part 2 for a description) Pearl Edith Brown Fox House 6 Pains Hill House Pains Hill Portsmouth Road Cobham KT11 1DL (see Part 2 for a description)



Plan land or right to be acquired Plan Robert James Brown 23 Meadow Way Chigwell IG7 6LR (see Part 2 for a description)	(4)		CATEGORY 1		CATEGORY 2
Number on Plan 7/29 (cont'd) 7/29 (cont'd) Robert James Brown 23 Meadow Way Chigwell 167 6LR (see Part 2 for a description) Roger Andrew Lawrence 5 Pains Hill Portsmouth Road Cobham KT11 1DL (see Part 2 for a description) Andrew James Lloyd-Eley 2 Pains Hill Portsmouth Road Cobham KT11 1DL (see Part 2 for a description) Lesley Lloyd-Eley 2 Pains Hill Portsmouth Road Cobham KT11 1DL (see Part 2 for a description) Lesley Lloyd-Eley 2 Pains Hill Portsmouth Road Cobham KT11 1DL (see Part 2 for a description) Lesley Lloyd-Eley 2 Pains Hill Portsmouth Road Cobham KT11 1DL (see Part 2 for a description) Lesley Lloyd-Eley 2 Pains Hill Portsmouth Road Cobham KT11 1DL (see Part 2 for a description) Lesley Lloyd-Eley 2 Pains Hill Portsmouth Road Cobham KT11 1DL (see Part 2 for a description) Lesley Lloyd-Eley 2 Pains Hill House Pains Hill Portsmouth Road Cobham KT11 1DL (see Part 2 for a description) Lesley Lloyd-Eley 2 Pains Hill House	(1) (2)	(3)	(4)	(5)	(6)
Robert James Brown 23 Meadow Way Chigwell IG7 eLI IG7 eLI IG7 eLI IG7 eLI IG7 ell IG7		situation of Owners or reputed owners	Lessees, tenants, reputed	Occupiers	Other persons with interests
(cont'd) 23 Meadow Way Chigwell IG7 GLR (see Part 2 for a description) Karuna Frances Lawrence 5 Pains Hill House Pains Hill Portsmouth Road Cobham KT11 1DL (see Part 2 for a description) Roger Andrew Lawrence 5 Pains Hill House Pains Hill Pottsmouth Road Cobham KT11 1DL (see Part 2 for a description) Andrew James Lloyd-Eley 2 Pains Hill Pottsmouth Road Cobham KT11 1DL (see Part 2 for a description) Andrew James Lloyd-Eley 2 Pains Hill Pottsmouth Road Cobham KT11 1DL (see Part 2 for a description) Lesley Lloyd-Eley 2 Pains Hill House	Plan land or right to be acquired	ed	lessees or reputed tenants		
Pains Hill Portsmouth Road Cobham KT11 1DL (see Part 2 for a description) Gustav Sameul Mauer 3 Pains Hill Portsmouth Road Pains Hill Portsmouth Road Cobham KT11 1DL	7/29	ed	lessees or reputed tenants		Robert James Brown 23 Meadow Way Chigwell IG7 6LR (see Part 2 for a description) Karuna Frances Lawrence 5 Pains Hill House Pains Hill Portsmouth Road Cobham KT11 1DL (see Part 2 for a description) Roger Andrew Lawrence 5 Pains Hill House Pains Hill Portsmouth Road Cobham KT11 1DL (see Part 2 for a description) Andrew James Lloyd-Eley 2 Pains Hill Portsmouth Road Cobham KT11 1DL (see Part 2 for a description) Lesley Lloyd-Eley 2 Pains Hill Portsmouth Road Cobham KT11 1DL (see Part 2 for a description) Lesley Lloyd-Eley 2 Pains Hill Portsmouth Road Cobham KT11 1DL (see Part 2 for a description) Gustav Sameul Mauer 3 Pains Hill Portsmouth Road Cobham KT11 House Pains Hill Portsmouth Road Cobham KT11 1DL (see Part 2 for a description)



					CATEGORY 2
(1) Number on Plan	(2) Extent, description and situation of land or right to be acquired	(3) Owners or reputed owners	(4) Lessees, tenants, reputed lessees or reputed tenants	(5) Occupiers	(6) Other persons with interests
7/29 (cont'd)					Painshill Park Trust Limited Painshill Park Portsmouth Road Cobham KT11 1JE (see Part 2 for a description) Southern Gas Networks plc St. Lawrence House Station Approach Horley RH6 9HJ (see Part 2 for a description) Brigitte Agnes Tiller 4 Pains Hill House Pains Hill Portsmouth Road Cobham KT11 1DL (see Part 2 for a description) Paul John Tiller 4 Pains Hill House Pains Hill Portsmouth Road Cobham KT11 1DL (see Part 2 for a description) Peter John Edward Trew 1 Pains Hill Portsmouth Road Cobham KT11 1DL (see Part 2 for a description) Peter John Edward Trew 1 Pains Hill Portsmouth Road Cobham KT11 1DL (see Part 2 for a description) Unknown (see Part 2 for a description)



		CATEGORY 1			CATEGORY 2
(1) Number on Plan	(2) Extent, description and situation of land or right to be acquired	(3) Owners or reputed owners	(4) Lessees, tenants, reputed lessees or reputed tenants	(5) Occupiers	(6) Other persons with interests
7/29 (cont'd)					Diana Andreea Varbanescu 3 Pains Hill House Pains Hill Portsmouth Road Cobham KT11 1DL (see Part 2 for a description)
7/30	All interests and rights in 4,342 square metres, or thereabouts, of public adopted highway (Portsmouth Road (A3)) and scrubland situated to the west of Stables Cottage and to the south of Feltonfleet School, in the Borough of Elmbridge, designated as a registered park and garden Appears on Sheets 7 and 8	Elmbridge Borough Council Civic Centre High Street Esher KT10 9SD Highways England Company Limited Bridge House 1 Walnut Tree Close Guildford GU1 4LZ (as highway authority)	NONE	Elmbridge Borough Council Civic Centre High Street Esher KT10 9SD British Telecommunications plc 81 Newgate Street London EC1A 7AJ (in respect of underground telecommunications cables) Southern Gas Networks plc St. Lawrence House Station Approach Horley RH6 9HJ (in respect of underground gas mains) Mark Jeremy Orton KPMG LLP One Snowhill Snow Hill Queensway Birmingham B4 6GH (in respect of national roads telecommunications services) (as liquidator to GeneSYS Telecommunications Limited)	Jane Barraclough Round House Pains Hill Portsmouth Road Cobham KT11 1DL (see Part 2 for a description) Pearl Edith Brown Fox House 6 Pains Hill House Pains Hill Portsmouth Road Cobham KT11 1DL (see Part 2 for a description) Robert James Brown 23 Meadow Way Chigwell IG7 6LR (see Part 2 for a description) Karuna Frances Lawrence 5 Pains Hill House Pains Hill Portsmouth Road Cobham KT11 1DL (see Part 2 for a description)



			CATEGORY 1		CATEGORY 2
(1)	(2)	(3)	(4)	(5)	(6)
Number on	Extent, description and situation of	Owners or reputed owners	Lessees, tenants, reputed	Occupiers	Other persons with interests
Plan	land or right to be acquired		lessees or reputed tenants		
7/30 (cont'd)				Nicholas James Timpson KPMG LLP One Snowhill Snow Hill Queensway Birmingham B4 6GH (in respect of national roads telecommunications services) (as liquidator to GeneSYS Telecommunications Limited) Highways England Company Limited Bridge House 1 Walnut Tree Close Guildford GU1 4LZ (as highway authority)	Roger Andrew Lawrence 5 Pains Hill House Pains Hill Portsmouth Road Cobham KT11 1DL (see Part 2 for a description) Andrew James Lloyd-Eley 2 Pains Hill House Pains Hill Portsmouth Road Cobham KT11 1DL (see Part 2 for a description) Lesley Lloyd-Eley 2 Pains Hill House Pains Hill Portsmouth Road Cobham KT11 1DL (see Part 2 for a description) Gustav Sameul Mauer 3 Pains Hill House Pains Hill Portsmouth Road Cobham KT11 1DL (see Part 2 for a description) Gustav Sameul Mauer 3 Pains Hill Portsmouth Road Cobham KT11 1DL (see Part 2 for a description) Painshill Park Portsmouth Road Cobham KT11 1JE (see Part 2 for a description) Brigitte Agnes Tiller 4 Pains Hill Portsmouth Road Cobham KT11 1DL (see Part 2 for a description)



			CATEGORY 1		CATEGORY 2
(1) Number on Plan	(2) Extent, description and situation of land or right to be acquired	(3) Owners or reputed owners	(4) Lessees, tenants, reputed lessees or reputed tenants	(5) Occupiers	(6) Other persons with interests
7/30 (cont'd)					Paul John Tiller 4 Pains Hill House Pains Hill Portsmouth Road Cobham KT11 1DL (see Part 2 for a description) Peter John Edward Trew 1 Pains Hill House Pains Hill Portsmouth Road Cobham KT11 1DL (see Part 2 for a description) Unknown (see Part 2 for a description) Diana Andreea Varbanescu 3 Pains Hill House Pains Hill Portsmouth Road Cobham KT11 1DL (see Part 2 for a description)
8/1	All interests and rights in 398 square metres, or thereabouts, of wooded area situated to the south west of Seven Hills Hotel and to the south west of Feltonfleet School, in the Borough of Elmbridge Appears on Sheet 8	Feltonfleet School Trust Limited Feltonfleet School Byfleet Road Cobham KT11 1DR	NONE	Feltonfleet School Trust Limited Feltonfleet School Byfleet Road Cobham KT11 1DR British Telecommunications plc 81 Newgate Street London EC1A 7AJ (in respect of underground telecommunications cables) South Eastern Power Networks plc Newington House 237 Southwark Bridge Road London SE1 6NP (in respect of underground electricity distribution cables)	NONE



				CATEGORY 2	
(1) Number on Plan	(2) Extent, description and situation of land or right to be acquired	(3) Owners or reputed owners	(4) Lessees, tenants, reputed lessees or reputed tenants	(5) Occupiers	(6) Other persons with interests
8/2	All interests and rights in 61 square metres, or thereabouts, of public adopted highway (Portsmouth Road (A3)) situated to the south east of Feltonfleet School and to the west of Stables Cottage, in the Borough of Elmbridge Appears on Sheet 8	Jane Barraclough Round House Pains Hill Portsmouth Road Cobham KT11 1DL (excluding mines and minerals) Unknown (as executor to the estate of David Henderson Barraclough) (excluding mines and minerals) Unknown (in respect of mines and minerals) Highways England Company Limited Bridge House 1 Walnut Tree Close Guildford GU1 4LZ (as highway authority)	NONE	Mark Jeremy Orton KPMG LLP One Snowhill Snow Hill Queensway Birmingham B4 6GH (in respect of national roads telecommunications services) (as liquidator to GeneSYS Telecommunications Limited) Nicholas James Timpson KPMG LLP One Snowhill Snow Hill Queensway Birmingham B4 6GH (in respect of national roads telecommunications services) (as liquidator to GeneSYS Telecommunications Limited) Highways England Company Limited Bridge House 1 Walnut Tree Close Guildford GU1 4LZ (as highway authority)	Aviva Equity Release UK Limited Wellington Row York YO90 1WR (as mortgagee to David Henderson Barraclough (DECEASED) and Jane Barraclough in respect of a legal charge dated 3 September 2014 registered under title SY502474)
8/3	All interests and rights in 1,985 square metres, or thereabouts, of public adopted highway (Portsmouth Road (A3)) and overhead electricity distribution lines situated to the east of Feltonfleet School and to the west of West Lodge, in the Borough of Elmbridge Appears on Sheet 8	Highways England Company Limited Bridge House 1 Walnut Tree Close Guildford GU1 4LZ	NONE	Affinity Water Limited Tamblin Way Hatfield AL10 9EZ (in respect of underground water mains) British Telecommunications plc 81 Newgate Street London EC1A 7AJ (in respect of underground telecommunications cables)	Unknown (see Part 2 for a description)



		CATEGORY 1			CATEGORY 2
(1)	(2)	(3)	(4)	(5)	(6)
Number on Plan	Extent, description and situation of land or right to be acquired	Owners or reputed owners	Lessees, tenants, reputed lessees or reputed tenants	Occupiers	Other persons with interests
8/3 (cont'd)				Sky Telecommunications Services Limited Grant Way Isleworth TW7 5QD (in respect of underground telecommunications apparatus) South Eastern Power Networks plc Newington House 237 Southwark Bridge Road London SE1 6NP (in respect of underground electricity distribution cables) Southern Gas Networks plc St. Lawrence House Station Approach Horley RH6 9HJ (in respect of underground gas mains) Virgin Media Limited 500 Brook Drive Reading RG2 6UU (in respect of underground telecommunication cables) Mark Jeremy Orton KPMG LLP One Snowhill Snow Hill Queensway Birmingham B4 6GH (in respect of national roads telecommunications services) (as liquidator to GeneSYS Telecommunications Limited)	



			CATEGORY 1		CATEGORY 2
(1) Number on Plan	(2) Extent, description and situation of land or right to be acquired	(3) Owners or reputed owners	(4) Lessees, tenants, reputed lessees or reputed tenants	(5) Occupiers	(6) Other persons with interests
8/3 (cont'd)				Nicholas James Timpson KPMG LLP One Snowhill Snow Hill Queensway Birmingham B4 6GH (in respect of national roads telecommunications services) (as liquidator to GeneSYS Telecommunications Limited) National Grid Electricity Transmission plc Grand Buildings 1-3 Strand London WC2N 5EH (in respect of overhead electricity distribution lines) Highways England Company Limited Bridge House 1 Walnut Tree Close Guildford GU1 4LZ (as highway authority)	
8/4	All interests and rights in 11,831 square metres, or thereabouts, of public adopted highway (Portsmouth Road (A3)) and overhead electricity distribution lines situated to the west of West Lodge and to the south of The Lodge, in the Borough of Elmbridge Appears on Sheet 8	Highways England Company Limited Bridge House 1 Walnut Tree Close Guildford GU1 4LZ (excluding mines and minerals as contained in a Conveyance dated 3 June 1971) Unknown (in respect of mines and minerals as contained in Conveyance dated 3 June 1971)	NONE	Affinity Water Limited Tamblin Way Hatfield AL10 9EZ (in respect of underground water mains) British Telecommunications plc 81 Newgate Street London EC1A 7AJ (in respect of underground telecommunications cables)	Unknown (see Part 2 for a description)



			CATEGORY 2		
(1)	(2)	(3)	CATEGORY 1	(5)	(6)
	Extent, description and situation of	Owners or reputed owners		Occupiers	Other persons with interests
Plan	land or right to be acquired		lessees or reputed tenants		
8/4 (cont'd)	Extent, description and situation of land or right to be acquired	Owners or reputed owners	Lessees, tenants, reputed lessees or reputed tenants	South Eastern Power Networks plc Newington House 237 Southwark Bridge Road London SE1 6NP (in respect of underground electricity distribution cables) Southern Gas Networks plc St. Lawrence House Station Approach Horley RH6 9HJ (in respect of underground gas mains) Mark Jeremy Orton KPMG LLP One Snowhill Snow Hill Queensway Birmingham B4 6GH (in respect of national roads telecommunications services) (as liquidator to GeneSYS Telecommunications Limited) Nicholas James Timpson KPMG LLP One Snowhill Snow Hill Queensway Birmingham B4 6GH (in respect of national roads telecommunications Limited) Nicholas James Timpson KPMG LLP One Snowhill Snow Hill Queensway Birmingham B4 6GH (in respect of national roads telecommunications services) (as liquidator to GeneSYS Telecommunications Limited) National Grid Electricity Transmission plc Grand Buildings	Other persons with interests
				Grand Buildings 1-3 Strand London WC2N 5EH (in respect of overhead electricity distribution lines)	



			CATEGORY 2		
(1) Number on Plan	(2) Extent, description and situation of land or right to be acquired	(3) Owners or reputed owners	(4) Lessees, tenants, reputed lessees or reputed tenants	(5) Occupiers	(6) Other persons with interests
8/4 (cont'd)				Highways England Company Limited Bridge House 1 Walnut Tree Close Guildford GU1 4LZ (as highway authority)	
8/5	All interests and rights in 3,134 square metres, or thereabouts, of woodland, grassland and overhead electricity distribution lines situated to the west of Stables Cottage and to the south of The Lodge, in the Borough of Elmbridge, designated as a registered park and garden Appears on Sheet 8	Jane Barraclough Round House Pains Hill Portsmouth Road Cobham KT11 1DL Unknown (as executor to the estate of David Henderson Barraclough)	On Tower UK 2 Limited Crawley Court Crawley Winchester SO21 2QA	On Tower UK 2 Limited Crawley Court Crawley Winchester SO21 2QA Jane Barraclough Round House Pains Hill Portsmouth Road Cobham KT11 1DL On Tower UK 2 Limited Crawley Court Crawley Winchester SO21 2QA (in respect of telecommunications apparatus) Unknown (as executor to the estate of David Henderson Barraclough) South Eastern Power Networks plc Newington House 237 Southwark Bridge Road London SE1 6NP (in respect of underground electricity distribution cables)	Aviva Equity Release UK Limited Wellington Row York YO90 1WR (as mortgagee to David Henderson Barraclough (DECEASED) and Jane Barraclough in respect of a legal charge dated 3 September 2014 registered under title SY502474) Pearl Edith Brown Fox House 6 Pains Hill House Pains Hill Portsmouth Road Cobham KT11 1DL (see Part 2 for a description) Robert James Brown 23 Meadow Way Chigwell IG7 6LR (see Part 2 for a description) Elmbridge Borough Council Civic Centre High Street Esher KT10 9SD (see Part 2 for a description)



(1) Number on Plan (2) Extent, description and situation of land or right to be acquired (3) Owners or reputed owner (5) Owners or reputed own	(4) Lessees, tenants, reputed lessees or reputed tenants	National Grid Electricity Transmission plc Grand Buildings 1-3 Strand London WC2N 5EH (in respect of overhead electricity distribution lines) Roger And 5 Pains Hill Portsmoutl (see Part 2 Roger And 5 Pains Hill Portsmoutl Cobham KT11 1DL Karuna Fra 5 Pains Hill Portsmoutl Cobham KT11 1DL	h Road ? for a description) Irew Lawrence II House h Road
Number on Plan Extent, description and situation of land or right to be acquired Owners or reputed owner 8/5	ners Lessees, tenants, reputed	National Grid Electricity Transmission plc Grand Buildings 1-3 Strand London WC2N 5EH (in respect of overhead electricity distribution lines) Roger And 5 Pains Hill Portsmoutl (see Part 2	ances Lawrence II House th Road 2 for a description) Irew Lawrence II House th Road
8/5	lessees or reputed tenants	Transmission plc Grand Buildings 1-3 Strand London WC2N 5EH (in respect of overhead electricity distribution lines) Roger And 5 Pains Hill Pains Hill Pains Hill Portsmoutl Cobham KT11 1DL (see Part 2 Cobham KT11 1DL	Il House th Road If for a description) Irew Lawrence Il House th Road
8/5 (cont'd)		Transmission plc Grand Buildings 1-3 Strand London WC2N 5EH (in respect of overhead electricity distribution lines) Roger And 5 Pains Hill Pains Hill Pains Hill Portsmoutl Cobham KT11 1DL (see Part 2 Cobham KT11 1DL	Il House th Road If for a description) Irew Lawrence Il House th Road
		Andrew Ja 2 Pains Hill Pains Hill Portsmoutl Cobham KT11 1DL (see Part 2 Lesley Lloy 2 Pains Hill Portsmoutl Cobham KT11 1DL (see Part 2 Lesley Lloy 2 Pains Hill Pains Hill Portsmoutl Cobham KT11 1DL (see Part 2	er for a description) Immes Lloyd-Eley II House In Road If for a description) If yd-Eley II House In Road If for a description) If we for a description of the control of the contr
		Portsmoutl Cobham KT11 1DL (see Part 2	2 for a description) UK 2 Limited



		CATEGORY 1			CATEGORY 2
(1) Number on Plan	(2) Extent, description and situation of land or right to be acquired	(3) Owners or reputed owners	(4) Lessees, tenants, reputed lessees or reputed tenants	(5) Occupiers	(6) Other persons with interests
8/5 (cont'd)					Painshill Park Trust Limited Painshill Park Portsmouth Road Cobham KT11 1JE (see Part 2 for a description) Brigitte Agnes Tiller 4 Pains Hill House Pains Hill Portsmouth Road Cobham KT11 1DL (see Part 2 for a description) Paul John Tiller 4 Pains Hill Portsmouth Road Cobham KT11 1DL (see Part 2 for a description) Peter John Edward Trew 1 Pains Hill Portsmouth Road Cobham KT11 1DL (see Part 2 for a description) Peter John Edward Trew 1 Pains Hill Portsmouth Road Cobham KT11 1DL (see Part 2 for a description) Diana Andreea Varbanescu 3 Pains Hill Portsmouth Road Cobham KT11 1DL (see Part 2 for a description)



			CATEGORY 1		CATEGORY 2
(1) Number on Plan	(2) Extent, description and situation of land or right to be acquired	(3) Owners or reputed owners	(4) Lessees, tenants, reputed lessees or reputed tenants	(5) Occupiers	(6) Other persons with interests
8/5a	All interests and rights in 7 square metres, or thereabouts, of woodland situated to the north west of Stables Cottage and to the south east of The Lodge, in the Borough of Elmbridge, designated as a registered park and garden Appears on Sheet 8	Jane Barraclough Round House Pains Hill Portsmouth Road Cobham KT11 1DL Unknown (as executor to the estate of David Henderson Barraclough)	NONE	Jane Barraclough Round House Pains Hill Portsmouth Road Cobham KT11 1DL Unknown (as executor to the estate of David Henderson Barraclough) Affinity Water Limited Tamblin Way Hatfield AL10 9EZ (in respect of underground water mains)	Aviva Equity Release UK Limited Wellington Row York YO90 1WR (as mortgagee to David Henderson Barraclough (DECEASED) and Jane Barraclough in respect of a legal charge dated 3 September 2014 registered under title SY502474) Pearl Edith Brown Fox House 6 Pains Hill House Pains Hill Portsmouth Road Cobham KT11 1DL (see Part 2 for a description) Robert James Brown 23 Meadow Way Chigwell IG7 6LR (see Part 2 for a description) Elmbridge Borough Council Civic Centre High Street Esher KT10 9SD (see Part 2 for a description) Karuna Frances Lawrence 5 Pains Hill Portsmouth Road Cobham KT11 1DL (see Part 2 for a description)



		CATEGORY 1		CATEGORY 2	
(1)	(2)	(3)	(4)	(5)	(6)
Number on	Extent, description and situation of	Owners or reputed owners	Lessees, tenants, reputed	Occupiers	Other persons with interests
Plan	land or right to be acquired	Carron	lessees or reputed tenants		The percent min mercen
	i i i i i i i i i i i i i i i i i i i				
8/5a					Roger Andrew Lawrence
(cont'd)					5 Pains Hill House
(cont a)					Pains Hill
					Portsmouth Road
					Cobham
					KT11 1DL
					(see Part 2 for a description)
					(See Fait 2 for a description)
					Andrew James Lloyd-Eley
					2 Pains Hill House
					Pains Hill
					Portsmouth Road
					Cobham
					KT11 1DL
					(see Part 2 for a description)
					(occ r and z ron a accompanion)
					Lesley Lloyd-Eley
					2 Pains Hill House
					Pains Hill
					Portsmouth Road
					Cobham
					KT11 1DL
					(see Part 2 for a description)
					Gustav Sameul Mauer
					3 Pains Hill House
					Pains Hill
					Portsmouth Road
					Cobham
					KT11 1DL
					(see Part 2 for a description)
					Delinebill Deals Torres Mineter d
					Painshill Park Trust Limited
					Painshill Park
					Portsmouth Road
					Cobham KT11 1JE
					(see Part 2 for a description)
					South Eastern Power Networks plc
				1	Newington House
				1	237 Southwark Bridge Road
					London
					SE1 6NP
				1	(see Part 2 for a description)
				1	(300 Fait 2 IOI a description)
			l		



			CATEGORY 2		
(1) Number on Plan	(2) Extent, description and situation of land or right to be acquired	(3) Owners or reputed owners	(4) Lessees, tenants, reputed lessees or reputed tenants	(5) Occupiers	(6) Other persons with interests
8/5a (cont'd)					Brigitte Agnes Tiller 4 Pains Hill House Pains Hill Portsmouth Road Cobham KT11 1DL (see Part 2 for a description) Paul John Tiller 4 Pains Hill House Pains Hill Portsmouth Road Cobham KT11 1DL (see Part 2 for a description) Peter John Edward Trew 1 Pains Hill House Pains Hill Portsmouth Road Cobham KT11 1DL (see Part 2 for a description) Diana Andreea Varbanescu 3 Pains Hill Portsmouth Road Cobham KT11 1DL (see Part 2 for a description)
8/5b	Acquisition of rights over and temporary possession and use of 1,825 square metres, or thereabouts, of woodland, grassland, pylon and overhead electricity distribution lines situated to the south west of Stables Cottage and to the south east of Feltonfleet School, in the Borough of Elmbridge, designated as a registered park and garden Appears on Sheet 8	Jane Barraclough Round House Pains Hill Portsmouth Road Cobham KT11 1DL Unknown (as executor to the estate of David Henderson Barraclough)	On Tower UK 2 Limited Crawley Court Crawley Winchester SO21 2QA	On Tower UK 2 Limited Crawley Court Crawley Winchester SO21 2QA Jane Barraclough Round House Pains Hill Portsmouth Road Cobham KT11 1DL	Aviva Equity Release UK Limited Wellington Row York YO90 1WR (as mortgagee to David Henderson Barraclough (DECEASED) and Jane Barraclough in respect of a legal charge dated 3 September 2014 registered under title SY502474)



		CATEGORY 1			CATEGORY 2
(1)	(2)	(3)	(4)	(5)	(6)
	Extent, description and situation of	Owners or reputed owners	Lessees, tenants, reputed	Occupiers	Other persons with interests
Plan	land or right to be acquired	-	lessees or reputed tenants	-	-
8/5b (cont'd)				On Tower UK 2 Limited Crawley Court Crawley Winchester SO21 2QA (in respect of telecommunications apparatus) Unknown (as executor to the estate of David Henderson Barraclough) South Eastern Power Networks plc Newington House 237 Southwark Bridge Road London SE1 6NP (in respect of underground electricity distribution cables) National Grid Electricity Transmission plc Grand Buildings 1-3 Strand London WC2N 5EH (in respect of overhead electricity distribution lines)	Pearl Edith Brown Fox House 6 Pains Hill House Pains Hill Portsmouth Road Cobham KT11 1DL (see Part 2 for a description) Robert James Brown 23 Meadow Way Chigwell IG7 6LR (see Part 2 for a description) Elmbridge Borough Council Civic Centre High Street Esher KT10 9SD (see Part 2 for a description) Karuna Frances Lawrence 5 Pains Hill Portsmouth Road Cobham KT11 1DL (see Part 2 for a description) Roger Andrew Lawrence 5 Pains Hill Portsmouth Road Cobham KT11 1DL (see Part 2 for a description) Andrew James Lloyd-Eley 2 Pains Hill Portsmouth Road Cobham KT11 1DL (see Part 2 for a description) Andrew James Lloyd-Eley 2 Pains Hill Portsmouth Road Cobham KT11 1DL (see Part 2 for a description)



(1) (2) (3)		CATEGORY 2
(1) (2) (3)	(5)	(6)
Number on Extent, description and situation of Owners or reputed owners Lessees, tenants, repute	ed Occupiers	Other persons with interests
Plan land or right to be acquired lessees or reputed tenar	nts	
8/5b (cont'd)		Lesley Lloyd-Eley 2 Pains Hill House Pains Hill Portsmouth Road Cobham KT11 1DL (see Part 2 for a description) Gustav Sameul Mauer 3 Pains Hill House Pains Hill Portsmouth Road Cobham KT11 1DL (see Part 2 for a description) On Tower UK 2 Limited Crawley Court Crawley Court Crawley Winchester SO21 2QA (see Part 2 for a description) Painshill Park Trust Limited Painshill Park Portsmouth Road Cobham KT11 1JE (see Part 2 for a description) Brigitte Agnes Tiller 4 Pains Hill House Pains Hill Portsmouth Road Cobham KT11 1DL (see Part 2 for a description) Paul John Tiller 4 Pains Hill House Pains Hill Portsmouth Road Cobham KT11 1DL (see Part 2 for a description)



		CATEGORY 1 CATEGORY			
(1) Number on Plan	(2) Extent, description and situation of land or right to be acquired	(3) Owners or reputed owners	(4) Lessees, tenants, reputed lessees or reputed tenants	(5) Occupiers	(6) Other persons with interests
8/5b (cont'd)					Peter John Edward Trew 1 Pains Hill House Pains Hill Portsmouth Road Cobham KT11 1DL (see Part 2 for a description) Diana Andreea Varbanescu 3 Pains Hill House Pains Hill Portsmouth Road Cobham KT11 1DL (see Part 2 for a description)
8/5c	Acquisition of rights over and temporary possession and use of 297 square metres, or thereabouts, of scrubland and overhead electricity distribution lines situated to the south west of Stables Cottage and to the south east of Feltonfleet School, in the Borough of Elmbridge, designated as a registered park and garden Appears on Sheet 8	Elmbridge Borough Council Civic Centre High Street Esher KT10 9SD	Painshill Park Trust Limited Painshill Park Portsmouth Road Cobham KT11 1JE	Elmbridge Borough Council Civic Centre High Street Esher KT10 9SD National Grid Electricity Transmission plc Grand Buildings 1-3 Strand London WC2N 5EH (in respect of overhead electricity distribution lines)	Jane Barraclough Round House Pains Hill Portsmouth Road Cobham KT11 1DL (see Part 2 for a description) Pearl Edith Brown Fox House 6 Pains Hill House Pains Hill Portsmouth Road Cobham KT11 1DL (see Part 2 for a description) Robert James Brown 23 Meadow Way Chigwell IG7 6LR (see Part 2 for a description)



		CATEGORY 1 CA			CATEGORY 2
(1)	(2)	(3)	(4)	(5)	(6)
Number on	Extent, description and situation of	Owners or reputed owners	Lessees, tenants, reputed	Occupiers	Other persons with interests
Plan	land or right to be acquired		lessees or reputed tenants		
Number on Plan 8/5c (cont'd)	Extent, description and situation of land or right to be acquired	(3) Owners or reputed owners	Lessees, tenants, reputed lessees or reputed tenants	Occupiers	Karuna Frances Lawrence 5 Pains Hill House Pains Hill Portsmouth Road Cobham KT11 1DL (see Part 2 for a description) Roger Andrew Lawrence 5 Pains Hill House Pains Hill Portsmouth Road Cobham KT11 1DL (see Part 2 for a description) Andrew James Lloyd-Eley 2 Pains Hill House Pains Hill House Pains Hill Portsmouth Road Cobham KT11 1DL (see Part 2 for a description) Lesley Lloyd-Eley 2 Pains Hill House Pains Hill Portsmouth Road Cobham KT11 1DL (see Part 2 for a description) Lesley Lloyd-Eley 2 Pains Hill House Pains Hill Portsmouth Road Cobham KT11 1DL (see Part 2 for a description) Gustav Sameul Mauer 3 Pains Hill House
					3 Pains Hill House Pains Hill Portsmouth Road Cobham KT11 1DL (see Part 2 for a description)
					Painshill Park Trust Limited Painshill Park Portsmouth Road Cobham KT11 1JE (see Part 2 for a description)



		CATEGORY 1		CATEGORY 2	
(1) Number on Plan	(2) Extent, description and situation of land or right to be acquired	(3) Owners or reputed owners	(4) Lessees, tenants, reputed lessees or reputed tenants	(5) Occupiers	(6) Other persons with interests
8/5c (cont'd)			lessees of reputed tenants		Southern Gas Networks plc St. Lawrence House Station Approach Horley RH6 9HJ (see Part 2 for a description) Brigitte Agnes Tiller 4 Pains Hill House Pains Hill Portsmouth Road Cobham KT11 1DL (see Part 2 for a description) Paul John Tiller 4 Pains Hill House Pains Hill Portsmouth Road Cobham KT11 1DL (see Part 2 for a description) Peter John Edward Trew 1 Pains Hill House Pains Hill House Pains Hill Portsmouth Road Cobham KT11 1DL (see Part 2 for a description) Unknown (see Part 2 for a description) Unknown (see Part 2 for a description) Diana Andreea Varbanescu 3 Pains Hill Portsmouth Road Cobham KT11 1DL (see Part 2 for a description)
8/6	NUMBER NOT USED	NUMBER NOT USED	NUMBER NOT USED	NUMBER NOT USED	NUMBER NOT USED



			CATEGORY 2		
(1) Number on Plan	(2) Extent, description and situation of land or right to be acquired	(3) Owners or reputed owners	(4) Lessees, tenants, reputed lessees or reputed tenants	(5) Occupiers	(6) Other persons with interests
8/7	Acquisition of rights over and temporary possession and use of 748 square metres, or thereabouts, of wooded area situated to the south east of Leighton House and to the south west of Stables Cottage, in the Borough of Elmbridge, designated as a registered park and garden Appears on Sheet 8	Jane Barraclough Round House Pains Hill Portsmouth Road Cobham KT11 1DL Unknown (as executor to the estate of David Henderson Barraclough)	NONE	Jane Barraclough Round House Pains Hill Portsmouth Road Cobham KT11 1DL Unknown (as executor to the estate of David Henderson Barraclough)	Aviva Equity Release UK Limited Wellington Row York YO90 1WR (as mortgagee to David Henderson Barraclough (DECEASED) and Jane Barraclough in respect of a legal charge dated 3 September 2014 registered under title SY502474) Pearl Edith Brown Fox House 6 Pains Hill Portsmouth Road Cobham KT11 1DL (see Part 2 for a description) Robert James Brown 23 Meadow Way Chigwell IG7 6LR (see Part 2 for a description) Elmbridge Borough Council Civic Centre High Street Esher KT10 9SD (see Part 2 for a description) Karuna Frances Lawrence 5 Pains Hill Portsmouth Road Cobham KT11 1DL (see Part 2 for a description)



		CATEGORY 1			CATEGORY 2
(1)	(2)	(3) Owners or reputed owners	(4)	(5)	(6)
Number on	Extent, description and situation of	Owners or reputed owners	Lessees, tenants, reputed	Occupiers	Other persons with interests
Plan	land or right to be acquired		lessees or reputed tenants		
8/7 (cont'd)	land or right to be acquired		lessees or reputed tenants		Roger Andrew Lawrence 5 Pains Hill House Pains Hill Portsmouth Road Cobham KT11 1DL (see Part 2 for a description) Andrew James Lloyd-Eley 2 Pains Hill House Pains Hill Portsmouth Road Cobham KT11 1DL (see Part 2 for a description) Lesley Lloyd-Eley 2 Pains Hill House Pains Hill Portsmouth Road Cobham KT11 1DL (see Part 2 for a description) Gustav Sameul Mauer 3 Pains Hill House Pains Hill Portsmouth Road Cobham KT11 1DL (see Part 2 for a description) Gustav Sameul Mauer 3 Pains Hill Portsmouth Road Cobham KT11 1DL (see Part 2 for a description) Painshill Park Trust Limited Painshill Park Portsmouth Road Cobham KT11 1JE (see Part 2 for a description) Brigitte Agnes Tiller 4 Pains Hill Portsmouth Road
					Cobham KT11 1DL
					(see Part 2 for a description)



		CATEGORY 1			CATEGORY 2
(1) Number on Plan	(2) Extent, description and situation of land or right to be acquired	(3) Owners or reputed owners	(4) Lessees, tenants, reputed lessees or reputed tenants	(5) Occupiers	(6) Other persons with interests
8/7 (cont'd)					Paul John Tiller 4 Pains Hill House Pains Hill Portsmouth Road Cobham KT11 1DL (see Part 2 for a description) Peter John Edward Trew 1 Pains Hill House Pains Hill Portsmouth Road Cobham KT11 1DL (see Part 2 for a description) Diana Andreea Varbanescu 3 Pains Hill House Pains Hill Portsmouth Road Cobham KT11 1DL (see Part 2 for a description)
8/7a	Temporary possession and use of 53 square metres, or thereabouts, of wooded area situated to the east of Leighton House and to the north west of Stables Cottage, in the Borough of Elmbridge, designated as a registered park and garden Appears on Sheet 8	Jane Barraclough Round House Pains Hill Portsmouth Road Cobham KT11 1DL Unknown (as executor to the estate of David Henderson Barraclough)	NONE	Jane Barraclough Round House Pains Hill Portsmouth Road Cobham KT11 1DL Unknown (as executor to the estate of David Henderson Barraclough) Affinity Water Limited Tamblin Way Hatfield AL10 9EZ (in respect of underground water mains)	Aviva Equity Release UK Limited Wellington Row York YO90 1WR (as mortgagee to David Henderson Barraclough (DECEASED) and Jane Barraclough in respect of a legal charge dated 3 September 2014 registered under title SY502474) Pearl Edith Brown Fox House 6 Pains Hill Portsmouth Road Cobham KT11 1DL (see Part 2 for a description)



		CATEGORY 1			CATEGORY 2
(1)	(2)	(3) Owners or reputed owners	(4)	(5)	(6)
Number on Plan	Extent, description and situation of land or right to be acquired	Owners or reputed owners	Lessees, tenants, reputed lessees or reputed tenants	Occupiers	Other persons with interests
Fian	land of right to be acquired		lessees or reputed terrants		
8/7a (cont'd)					Robert James Brown 23 Meadow Way Chigwell IG7 6LR (see Part 2 for a description) Elmbridge Borough Council Civic Centre
					High Street Esher KT10 9SD (see Part 2 for a description)
					Karuna Frances Lawrence 5 Pains Hill House Pains Hill Portsmouth Road Cobham KT11 1DL (see Part 2 for a description)
					Roger Andrew Lawrence 5 Pains Hill House Pains Hill Portsmouth Road Cobham KT11 1DL (see Part 2 for a description)
					Andrew James Lloyd-Eley 2 Pains Hill House Pains Hill Portsmouth Road Cobham KT11 1DL (see Part 2 for a description)
					Lesley Lloyd-Eley 2 Pains Hill House Pains Hill Portsmouth Road Cobham KT11 1DL (see Part 2 for a description)



		CATEGORY 1			CATEGORY 2
(1)	(2)	(3)	(4)	(5)	(6)
	Extent, description and situation of	Owners or reputed owners	Lessees, tenants, reputed	Occupiers	Other persons with interests
Plan	land or right to be acquired		lessees or reputed tenants		
8/7a (cont'd)	Tanu or right to be acquired		ressees or reputed terraints		Gustav Sameul Mauer 3 Pains Hill House Pains Hill Portsmouth Road Cobham KT11 1DL (see Part 2 for a description) Painshill Park Trust Limited Painshill Park Portsmouth Road Cobham KT11 1JE (see Part 2 for a description) South Eastern Power Networks plc Newington House 237 Southwark Bridge Road London SE1 6NP (see Part 2 for a description) Brigitte Agnes Tiller 4 Pains Hill House Pains Hill Portsmouth Road Cobham KT11 1DL (see Part 2 for a description) Paul John Tiller 4 Pains Hill House Pains Hill Portsmouth Road Cobham KT11 1DL (see Part 2 for a description) Peter John Edward Trew 1 Pains Hill Portsmouth Road Cobham KT11 1DL (see Part 2 for a description) Peter John Edward Trew 1 Pains Hill Portsmouth Road Cobham KT11 1DL (see Part 2 for a description)



			CATEGORY 1		CATEGORY 2
(1) Number on Plan	(2) Extent, description and situation of land or right to be acquired	(3) Owners or reputed owners	(4) Lessees, tenants, reputed lessees or reputed tenants	(5) Occupiers	(6) Other persons with interests
8/7a (cont'd)					Diana Andreea Varbanescu 3 Pains Hill House Pains Hill Portsmouth Road Cobham KT11 1DL (see Part 2 for a description)
8/7b	Temporary possession and use of 27 square metres, or thereabouts, of wooded area and shed situated to the east of Leighton House and to the south west of Stables Cottage, in the Borough of Elmbridge, designated as a registered park and garden Appears on Sheet 8	Jane Barraclough Round House Pains Hill Portsmouth Road Cobham KT11 1DL Unknown (as executor to the estate of David Henderson Barraclough)	NONE	Jane Barraclough Round House Pains Hill Portsmouth Road Cobham KT11 1DL Unknown (as executor to the estate of David Henderson Barraclough)	Aviva Equity Release UK Limited Wellington Row York YO90 1WR (as mortgagee to David Henderson Barraclough (DECEASED) and Jane Barraclough in respect of a legal charge dated 3 September 2014 registered under title SY502474) Pearl Edith Brown Fox House 6 Pains Hill House Pains Hill Portsmouth Road Cobham KT11 1DL (see Part 2 for a description) Robert James Brown 23 Meadow Way Chigwell IG7 6LR (see Part 2 for a description) Elmbridge Borough Council Civic Centre High Street Esher KT10 9SD (see Part 2 for a description)



		CATEGORY 1			CATEGORY 2
(1)	(2)	(3) Owners or reputed owners	(4)	(5)	(6)
Number on	Extent, description and situation of	Owners or reputed owners	Lessees, tenants, reputed	Occupiers	Other persons with interests
Plan	land or right to be acquired		lessees or reputed tenants		
8/7b (cont'd)	land or right to be acquired		lessees or reputed tenants		Karuna Frances Lawrence 5 Pains Hill House Pains Hill House Pains Hill Portsmouth Road Cobham KT11 1DL (see Part 2 for a description) Roger Andrew Lawrence 5 Pains Hill House Pains Hill Portsmouth Road Cobham KT11 1DL (see Part 2 for a description) Andrew James Lloyd-Eley 2 Pains Hill House Pains Hill Portsmouth Road Cobham KT11 1DL (see Part 2 for a description) Lesley Lloyd-Eley 2 Pains Hill House Pains Hill Portsmouth Road Cobham KT11 1DL (see Part 2 for a description) Gustav Sameul Mauer 3 Pains Hill Portsmouth Road Cobham KT11 1DL (see Part 2 for a description) Gustav Sameul Mauer 3 Pains Hill Portsmouth Road Cobham KT11 1DL (see Part 2 for a description) Painshill Park Trust Limited Painshill Park Portsmouth Road Cobham
					Portsmouth Road Cobham KT11 1JE (see Part 2 for a description)
					Portsmouth Road Cobham KT11 1JE



		CATEGORY 1			CATEGORY 2
(1) Number on Plan	(2) Extent, description and situation of land or right to be acquired	(3) Owners or reputed owners	(4) Lessees, tenants, reputed lessees or reputed tenants	(5) Occupiers	(6) Other persons with interests
8/7b (cont'd)					Brigitte Agnes Tiller 4 Pains Hill House Pains Hill Portsmouth Road Cobham KT11 1DL (see Part 2 for a description) Paul John Tiller 4 Pains Hill House Pains Hill Portsmouth Road Cobham KT11 1DL (see Part 2 for a description) Peter John Edward Trew 1 Pains Hill House Pains Hill Portsmouth Road Cobham KT11 1DL (see Part 2 for a description) Diana Andreea Varbanescu 3 Pains Hill Portsmouth Road Cobham KT11 1DL (see Part 2 for a description)
8/8	All interests and rights in 15 square metres, or thereabouts, of electricity substation situated to the north west of Stables Cottage and to the south east of The Lodge, in the Borough of Elmbridge, designated as a registered park and garden Appears on Sheet 8	South Eastern Power Networks plc Newington House 237 Southwark Bridge Road London SE1 6NP	NONE	South Eastern Power Networks plc Newington House 237 Southwark Bridge Road London SE1 6NP Affinity Water Limited Tamblin Way Hatfield AL10 9EZ (in respect of underground water mains)	Pearl Edith Brown Fox House 6 Pains Hill House Pains Hill Portsmouth Road Cobham KT11 1DL (see Part 2 for a description) Robert James Brown 23 Meadow Way Chigwell IG7 6LR (see Part 2 for a description)



		CATEGORY 1 CATE			CATEGORY 2
(1) Number on Plan	(2) Extent, description and situation of land or right to be acquired	(3) Owners or reputed owners	(4) Lessees, tenants, reputed lessees or reputed tenants	(5) Occupiers	(6) Other persons with interests
8/8 (cont'd)					Elmbridge Borough Council Civic Centre High Street Esher KT10 9SD (see Part 2 for a description) Karuna Frances Lawrence 5 Pains Hill House Pains Hill Portsmouth Road Cobham KT11 1DL (see Part 2 for a description) Roger Andrew Lawrence 5 Pains Hill House Pains Hill Portsmouth Road Cobham KT11 1DL (see Part 2 for a description) Andrew James Lloyd-Eley 2 Pains Hill House Pains Hill Portsmouth Road Cobham KT11 1DL (see Part 2 for a description) Lesley Lloyd-Eley 2 Pains Hill House Pains Hill Portsmouth Road Cobham KT11 1DL (see Part 2 for a description) Lesley Lloyd-Eley 2 Pains Hill House Pains Hill Portsmouth Road Cobham KT11 1DL (see Part 2 for a description)



	CATEGORY 1			CATEGORY 2
(2)	(3) Owners or reputed owners	(4)	(5)	(6)
ımber on Extent, description and situation of	Owners or reputed owners	Lessees, tenants, reputed	Occupiers	Other persons with interests
an land or right to be acquired		lessees or reputed tenants		
land or right to be acquired 8/8 (cont'd)	Owners or reputed owners	lessees or reputed tenants	Occupiers	Gustav Sameul Mauer 3 Pains Hill House Pains Hill Portsmouth Road Cobham KT11 1DL (see Part 2 for a description) Painshill Park Trust Limited Painshill Park Portsmouth Road Cobham KT11 1JE (see Part 2 for a description) Brigitte Agnes Tiller 4 Pains Hill House Pains Hill Portsmouth Road Cobham KT11 1DL (see Part 2 for a description) Paul John Tiller 4 Pains Hill House Pains Hill Portsmouth Road Cobham KT11 1DL (see Part 2 for a description) Peter John Edward Trew 1 Pains Hill Portsmouth Road Cobham KT11 1DL (see Part 2 for a description) Peter John Edward Trew 1 Pains Hill Portsmouth Road Cobham KT11 1DL (see Part 2 for a description) Diana Andreea Varbanescu 3 Pains Hill House Pains Hill
				Portsmouth Road Cobham KT11 1DL (see Part 2 for a description)



		CATEGORY 1 CATEGORY 2				
(1) Number on Plan	(2) Extent, description and situation of land or right to be acquired	(3) Owners or reputed owners	(4) Lessees, tenants, reputed lessees or reputed tenants	(5) Occupiers	(6) Other persons with interests	
8/9	All interests and rights in 1,017 square metres, or thereabouts, of public adopted highway (Portsmouth Road (A3)) and overhead electricity distribution lines situated to the east of Feltonfleet School and to the north west of West Lodge, in the Borough of Elmbridge Appears on Sheet 8	Surrey County Council c/o Head of Legal Services County Hall Penrhyn Road Kingston upon Thames KT1 2DN Highways England Company Limited Bridge House 1 Walnut Tree Close Guildford GU1 4LZ (as highway authority)	NONE	Affinity Water Limited Tamblin Way Hatfield AL10 9EZ (in respect of underground water mains) Sky Telecommunications Services Limited Grant Way Isleworth TW7 5QD (in respect of underground telecommunications apparatus) Virgin Media Limited 500 Brook Drive Reading RG2 6UU (in respect of underground telecommunication cables) Mark Jeremy Orton KPMG LLP One Snowhill Snow Hill Queensway Birmingham B4 6GH (in respect of national roads telecommunications Limited) Nicholas James Timpson KPMG LLP One Snowhill Snow Hill Queensway Birmingham B4 6GH (in respect of national roads telecommunications Limited) Nicholas James Timpson KPMG LLP One Snowhill Snow Hill Queensway Birmingham B4 6GH (in respect of national roads telecommunications services) (as liquidator to GeneSYS Telecommunications services) (as liquidator to GeneSYS Telecommunications Limited)	NONE	



			CATEGORY 2		
(1) Number on Plan	(2) Extent, description and situation of land or right to be acquired	(3) Owners or reputed owners	(4) Lessees, tenants, reputed lessees or reputed tenants	(5) Occupiers	(6) Other persons with interests
8/9 (cont'd)				National Grid Electricity Transmission plc Grand Buildings 1-3 Strand London WC2N 5EH (in respect of overhead electricity distribution lines) Highways England Company Limited Bridge House 1 Walnut Tree Close Guildford GU1 4LZ (as highway authority)	
8/9a	All interests and rights in 2 square metres, or thereabouts, of roundabout (Portsmouth Road (A245)) situated to the east of Feltonfleet School and to the north of West Lodge, in the Borough of Elmbridge Appears on Sheet 8	Surrey County Council c/o Head of Legal Services County Hall Penrhyn Road Kingston upon Thames KT1 2DN Highways England Company Limited Bridge House 1 Walnut Tree Close Guildford GU1 4LZ (as highway authority)	NONE	Mark Jeremy Orton KPMG LLP One Snowhill Snow Hill Queensway Birmingham B4 6GH (in respect of national roads telecommunications services) (as liquidator to GeneSYS Telecommunications Limited) Nicholas James Timpson KPMG LLP One Snowhill Snow Hill Queensway Birmingham B4 6GH (in respect of national roads telecommunications services) (as liquidator to GeneSYS Telecommunications Limited) Highways England Company Limited Bridge House 1 Walnut Tree Close Guildford GU1 4LZ (as highway authority)	NONE




		CATEGORY 1 CATEGORY 2				
(1) Number on Plan	(2) Extent, description and situation of land or right to be acquired	(3) Owners or reputed owners	(4) Lessees, tenants, reputed lessees or reputed tenants	(5) Occupiers	(6) Other persons with interests	
8/10	All interests and rights in 42 square metres, or thereabouts, of public adopted highway (Portsmouth Road (A3)) situated to the north west of the Stables Cottage and to the east of Feltonfleet School, in the Borough of Elmbridge Appears on Sheet 8	Surrey County Council c/o Head of Legal Services County Hall Penrhyn Road Kingston upon Thames KT1 2DN Highways England Company Limited Bridge House 1 Walnut Tree Close Guildford GU1 4LZ (as highway authority)	NONE	Mark Jeremy Orton KPMG LLP One Snowhill Snow Hill Queensway Birmingham B4 6GH (in respect of national roads telecommunications services) (as liquidator to GeneSYS Telecommunications Limited) Nicholas James Timpson KPMG LLP One Snowhill Snow Hill Queensway Birmingham B4 6GH (in respect of national roads telecommunications services) (as liquidator to GeneSYS Telecommunications Limited) Highways England Company Limited Bridge House 1 Walnut Tree Close Guildford GU1 4LZ (as highway authority)	NONE	
8/11	Acquisition of rights over and temporary possession and use of 22 square metres, or thereabouts, of public adopted highway (Byfleet Road) situated to the east of The Cottage and to the north west of Stables Cottage, in the Borough of Elmbridge Appears on Sheet 8	Surrey County Council c/o Head of Legal Services County Hall Penrhyn Road Kingston upon Thames KT1 2DN	NONE	Surrey County Council c/o Head of Legal Services County Hall Penrhyn Road Kingston upon Thames KT1 2DN (as highway authority)	NONE	



			CATEGORY 1		CATEGORY 2
(1) Number on Plan	(2) Extent, description and situation of land or right to be acquired	(3) Owners or reputed owners	(4) Lessees, tenants, reputed lessees or reputed tenants	(5) Occupiers	(6) Other persons with interests
8/12	Acquisition of rights over and temporary possession and use of 4,139 square metres, or thereabouts, of public adopted highway (Byfleet Road) situated to the south of Manor Pond and to the north of Feltonfleet School, in the Borough of Elmbridge Appears on Sheets 8 and 9	Unknown Burhill Developments Limited Burhill Walton-on-Thames KT12 4BX (in respect of subsoil fronting land situated to the north of Feltonfleet School and to the east of St George's Nursing Home, Cobham) Feltonfleet School Trust Limited Feltonfleet School Byfleet Road Cobham KT11 1DR (in respect of subsoil fronting Feltonfleet School, Seven Hills Road and Byfleet Road, Cobham) Feltonfleet School Trust Limited Feltonfleet School Byfleet Road Cobham KT11 1DR (in respect of subsoil fronting land situated to the north of Feltonfleet School and to the south of Seven Hills Estate, Cobham) Highways England Company Limited Bridge House 1 Walnut Tree Close Guildford GU1 4LZ (in respect of subsoil fronting land situated to the north of Feltonfleet School, Byfleet Road, Cobham)	NONE	Affinity Water Limited Tamblin Way Hatfield AL10 9EZ (in respect of underground water mains) British Telecommunications plc 81 Newgate Street London EC1A 7AJ (in respect of underground telecommunications cables) Sky Telecommunications Services Limited Grant Way Isleworth TW7 5QD (in respect of underground telecommunications apparatus) South Eastern Power Networks plc Newington House 237 Southwark Bridge Road London SE1 6NP (in respect of underground electricity distribution cables) Surrey County Council c/o Head of Legal Services County Hall Penrhyn Road Kingston upon Thames KT1 2DN (as highway authority)	NONE



			CATEGORY 1		CATEGORY 2
(1) Number on Plan	(2) Extent, description and situation of land or right to be acquired	(3) Owners or reputed owners	(4) Lessees, tenants, reputed lessees or reputed tenants	(5) Occupiers	(6) Other persons with interests
8/12 (cont'd)		Highways England Company Limited Bridge House 1 Walnut Tree Close Guildford GU1 4LZ (in respect of subsoil fronting land situated to the south of Squirrel Wood and to the east of Willow Cottage, Cobham) Surrey County Council c/o Head of Legal Services County Hall Penrhyn Road Kingston upon Thames KT1 2DN (in respect of subsoil fronting land situated to the east of Feltonfleet School and to the south of Seven Hills Estate, Cobham) Surrey County Council c/o Head of Legal Services County Hall Penrhyn Road Kingston upon Thames KT1 2DN (as highway authority)			






			CATEGORY 1		CATEGORY 2
(1) Number on Plan	(2) Extent, description and situation of land or right to be acquired	(3) Owners or reputed owners	(4) Lessees, tenants, reputed lessees or reputed tenants	(5) Occupiers	(6) Other persons with interests
8/12a	Acquisition of rights over and temporary possession and use of 177 square metres, or thereabouts, of public adopted highway (Byfleet Road) situated to the south of Manor Pond and to the north east of Feltonfleet School, in the Borough of Elmbridge Appears on Sheet 8	Highways England Company Limited Bridge House 1 Walnut Tree Close Guildford GU1 4LZ Surrey County Council c/o Head of Legal Services County Hall Penrhyn Road Kingston upon Thames KT1 2DN (as highway authority)	NONE	Affinity Water Limited Tamblin Way Hatfield AL10 9EZ (in respect of underground water mains) British Telecommunications plc 81 Newgate Street London EC1A 7AJ (in respect of underground telecommunications cables) Surrey County Council c/o Head of Legal Services County Hall Penrhyn Road Kingston upon Thames KT1 2DN (as highway authority)	Feltonfleet School Trust Limited Feltonfleet School Byfleet Road Cobham KT11 1DR (see Part 2 for a description) Unknown (see Part 2 for a description)
8/13	NUMBER NOT USED	NUMBER NOT USED	NUMBER NOT USED	NUMBER NOT USED	NUMBER NOT USED



			CATEGORY 1		CATEGORY 2
(1) Number on Plan	(2) Extent, description and situation of land or right to be acquired	(3) Owners or reputed owners	(4) Lessees, tenants, reputed lessees or reputed tenants	(5) Occupiers	(6) Other persons with interests
8/14	All interests and rights in 146 square metres, or thereabouts, of public adopted highway (Byfleet Road) situated to the north east of Feltonfleet School and to the north west of Stables Cottage, in the Borough of Elmbridge Appears on Sheet 8	Highways England Company Limited Bridge House 1 Walnut Tree Close Guildford GU1 4LZ Surrey County Council c/o Head of Legal Services County Hall Penrhyn Road Kingston upon Thames KT1 2DN (as highway authority)	NONE	Affinity Water Limited Tamblin Way Hatfield AL10 9EZ (in respect of underground water mains) South Eastern Power Networks plc Newington House 237 Southwark Bridge Road London SE1 6NP (in respect of underground electricity distribution cables) Mark Jeremy Orton KPMG LLP One Snowhill Snow Hill Queensway Birmingham B4 6GH (in respect of national roads telecommunications services) (as liquidator to GeneSYS Telecommunications Limited) Nicholas James Timpson KPMG LLP One Snowhill Snow Hill Queensway Birmingham B4 6GH (in respect of national roads telecommunications Limited) Nicholas James Timpson KPMG LLP One Snowhill Snow Hill Queensway Birmingham B4 6GH (in respect of national roads telecommunications services) (as liquidator to GeneSYS Telecommunications Limited) Surrey County Council c/o Head of Legal Services County Hall Penrhyn Road Kingston upon Thames KT1 2DN (as highway authority)	Burhill Developments Limited Burhill Walton-on-Thames KT12 4BX (see Part 2 for a description) Feltonfleet School Trust Limited Feltonfleet School Byfleet Road Cobham KT11 1DR (see Part 2 for a description) Unknown (see Part 2 for a description)





			CATEGORY 1			
(1) Number on Plan	(2) Extent, description and situation of land or right to be acquired	(3) Owners or reputed owners	(4) Lessees, tenants, reputed lessees or reputed tenants	(5) Occupiers	(6) Other persons with interests	
8/15	No interests or rights to be acquired in 17 square metres, or thereabouts, of electricity substation situated to the north east of Feltonfleet School and to the north west of West Lodge, in the Borough of Elmbridge Appears on Sheet 8	South Eastern Power Networks plc Newington House 237 Southwark Bridge Road London SE1 6NP	NONE	South Eastern Power Networks plc Newington House 237 Southwark Bridge Road London SE1 6NP South Eastern Power Networks plc Newington House 237 Southwark Bridge Road London SE1 6NP (in respect of underground electricity distribution cables)	NONE	



		CATEGORY 1 CATEGORY 2				
(1) Number on Plan	(2) Extent, description and situation of land or right to be acquired	(3) Owners or reputed owners	(4) Lessees, tenants, reputed lessees or reputed tenants	(5) Occupiers	(6) Other persons with interests	
8/16	All interests and rights in 17 square metres, or thereabouts, of public adopted highway (Portsmouth Road (A3)) situated to the south east of Seven Hills Estate and to the north west of West Lodge, in the Borough of Elmbridge Appears on Sheet 8	Highways England Company Limited Bridge House 1 Walnut Tree Close Guildford GU1 4LZ (in respect of unregistered highway land)	NONE	Affinity Water Limited Tamblin Way Hatfield AL10 9EZ (in respect of underground water mains) Mark Jeremy Orton KPMG LLP One Snowhill Snow Hill Queensway Birmingham B4 6GH (in respect of national roads telecommunications services) (as liquidator to GeneSYS Telecommunications Limited) Nicholas James Timpson KPMG LLP One Snowhill Snow Hill Queensway Birmingham B4 6GH (in respect of national roads telecommunications services) (as liquidator to GeneSYS Telecommunications services) (as liquidator to GeneSYS Telecommunications Limited) Highways England Company Limited Bridge House 1 Walnut Tree Close Guildford GU1 4LZ (as highway authority)	NONE	



			CATEGORY 1		CATEGORY 2
(1) Number on Plan	(2) Extent, description and situation of land or right to be acquired	(3) Owners or reputed owners	(4) Lessees, tenants, reputed lessees or reputed tenants	(5) Occupiers	(6) Other persons with interests
8/17	All interests and rights in 1,653 square metres, or thereabouts, of public adopted highway (Portsmouth Road (A3)), wooded area and overhead electricity distribution lines situated to the south east of Seven Hills Estate and to the north west of West Lodge, in the Borough of Elmbridge Appears on Sheet 8	Highways England Company Limited Bridge House 1 Walnut Tree Close Guildford GU1 4LZ	NONE	Affinity Water Limited Tamblin Way Hatfield AL10 9EZ (in respect of underground water mains) British Telecommunications plc 81 Newgate Street London EC1A 7AJ (in respect of underground telecommunications cables) Sky Telecommunications Services Limited Grant Way Isleworth TW7 5QD (in respect of underground telecommunications apparatus) South Eastern Power Networks plc Newington House 237 Southwark Bridge Road London SE1 6NP (in respect of underground electricity distribution cables) Virgin Media Limited 500 Brook Drive Reading RG2 6UU (in respect of underground telecommunication cables)	Burhill Developments Limited Burhill Walton-on-Thames KT12 4BX (see Part 2 for a description) Feltonfleet School Trust Limited Feltonfleet School Byfleet Road Cobham KT11 1DR (see Part 2 for a description) Unknown (see Part 2 for a description)



					CATEGORY 2
(1) Number on Plan	(2) Extent, description and situation of land or right to be acquired	(3) Owners or reputed owners	(4) Lessees, tenants, reputed lessees or reputed tenants	(5) Occupiers	(6) Other persons with interests
8/17 (cont'd)				Mark Jeremy Orton KPMG LLP One Snowhill Snow Hill Queensway Birmingham B4 6GH (in respect of national roads telecommunications services) (as liquidator to GeneSYS Telecommunications Limited) Nicholas James Timpson KPMG LLP One Snowhill Snow Hill Queensway Birmingham B4 6GH (in respect of national roads telecommunications services) (as liquidator to GeneSYS Telecommunications Limited) National Grid Electricity Transmission plc Grand Buildings 1-3 Strand London WC2N 5EH (in respect of overhead electricity distribution lines) Highways England Company Limited Bridge House 1 Walnut Tree Close Guildford GU1 4LZ (as highway authority)	



			CATEGORY 1		CATEGORY 2
(1) Number on Plan	(2) Extent, description and situation of land or right to be acquired	(3) Owners or reputed owners	(4) Lessees, tenants, reputed lessees or reputed tenants	(5) Occupiers	(6) Other persons with interests
8/18	All interests and rights in 845 square metres, or thereabouts, of public adopted highway (Portsmouth Road (A3)) and overhead electricity distribution lines situated to the north west of West Lodge and to the east of Feltonfleet School, in the Borough of Elmbridge Appears on Sheet 8	Highways England Company Limited Bridge House 1 Walnut Tree Close Guildford GU1 4LZ (in respect of unregistered highway land)	NONE	Affinity Water Limited Tamblin Way Hatfield AL10 9EZ (in respect of underground water mains) Sky Telecommunications Services Limited Grant Way Isleworth TW7 5QD (in respect of underground telecommunications apparatus) Virgin Media Limited 500 Brook Drive Reading RG2 6UU (in respect of underground telecommunication cables) Mark Jeremy Orton KPMG LLP One Snowhill Snow Hill Queensway Birmingham B4 6GH (in respect of national roads telecommunications Limited) Nicholas James Timpson KPMG LLP One Snowhill Snow Hill Queensway Birmingham B4 6GH (in respect of national roads telecommunications services) (as liquidator to GeneSYS Telecommunications Limited)	NONE



			CATEGORY 1		CATEGORY 2
(1)	(2)	(3)	(4)	(5)	(6)
Number on Plan	Extent, description and situation of land or right to be acquired	Owners or reputed owners	Lessees, tenants, reputed lessees or reputed tenants	Occupiers	Other persons with interests
8/18 (cont'd)				National Grid Electricity Transmission plc Grand Buildings 1-3 Strand London WC2N 5EH (in respect of overhead electricity distribution lines) Highways England Company Limited Bridge House 1 Walnut Tree Close Guildford GU1 4LZ (as highway authority)	
8/19	NUMBER NOT USED	NUMBER NOT USED	NUMBER NOT USED	NUMBER NOT USED	NUMBER NOT USED
8/20	All interests and rights in 348 square metres, or thereabouts, of public adopted highway (Portsmouth Road (A3)) and overhead electricity distribution lines situated to the east of Feltonfleet School and to the north west of West Lodge, in the Borough of Elmbridge Appears on Sheet 8	Highways England Company Limited Bridge House 1 Walnut Tree Close Guildford GU1 4LZ (in respect of unregistered highway land)	NONE	Affinity Water Limited Tamblin Way Hatfield AL10 9EZ (in respect of underground water mains) Sky Telecommunications Services Limited Grant Way Isleworth TW7 5QD (in respect of underground telecommunications apparatus) Southern Gas Networks plc St. Lawrence House Station Approach Horley RH6 9HJ (in respect of underground gas mains)	NONE



		CATEGORY 1			CATEGORY 2
(1) Number on Plan	(2) Extent, description and situation of land or right to be acquired	(3) Owners or reputed owners	(4) Lessees, tenants, reputed lessees or reputed tenants	(5) Occupiers	(6) Other persons with interests
8/20 (cont'd)				Virgin Media Limited 500 Brook Drive Reading RG2 6UU (in respect of underground telecommunication cables) Mark Jeremy Orton KPMG LLP One Snowhill Snow Hill Queensway Birmingham B4 6GH (in respect of national roads telecommunications services) (as liquidator to GeneSYS Telecommunications Limited) Nicholas James Timpson KPMG LLP One Snowhill Snow Hill Queensway Birmingham B4 6GH (in respect of national roads telecommunications services) (as liquidator to GeneSYS Telecommunications services) (as liquidator to GeneSYS Telecommunications Limited) National Grid Electricity Transmission plc Grand Buildings 1-3 Strand London WC2N 5EH (in respect of overhead electricity distribution lines) Highways England Company Limited Bridge House 1 Walnut Tree Close Guildford GU1 4LZ (as highway authority)	
8/21	NUMBER NOT USED	NUMBER NOT USED	NUMBER NOT USED	NUMBER NOT USED	NUMBER NOT USED



			CATEGORY 1		CATEGORY 2
(1) Number on Plan	(2) Extent, description and situation of land or right to be acquired	(3) Owners or reputed owners	(4) Lessees, tenants, reputed lessees or reputed tenants	(5) Occupiers	(6) Other persons with interests
8/22	All interests and rights in 546 square metres, or thereabouts, of public adopted highway (Portsmouth Road (A3)) and wooded area situated to the south west of Malandy and to the north west of West Lodge, in the Borough of Elmbridge Appears on Sheet 8	Highways England Company Limited Bridge House 1 Walnut Tree Close Guildford GU1 4LZ (excluding mines and minerals) Unknown (in respect of mines and minerals)	NONE	Affinity Water Limited Tamblin Way Hatfield AL10 9EZ (in respect of underground water mains) British Telecommunications plc 81 Newgate Street London EC1A 7AJ (in respect of underground telecommunications cables) South Eastern Power Networks plc Newington House 237 Southwark Bridge Road London SE1 6NP (in respect of underground electricity distribution cables) Southern Gas Networks plc St. Lawrence House Station Approach Horley RH6 9HJ (in respect of underground gas mains) Virgin Media Limited 500 Brook Drive Reading RG2 6UU (in respect of underground telecommunication cables)	NONE



		CATEGORY 1 CATEGORY 2				
(1) Number on Plan	(2) Extent, description and situation of land or right to be acquired	(3) Owners or reputed owners	(4) Lessees, tenants, reputed lessees or reputed tenants	(5) Occupiers	(6) Other persons with interests	
8/22 (cont'd)				Mark Jeremy Orton KPMG LLP One Snowhill Snow Hill Queensway Birmingham B4 6GH (in respect of national roads telecommunications services) (as liquidator to GeneSYS Telecommunications Limited) Nicholas James Timpson KPMG LLP One Snowhill Snow Hill Queensway Birmingham B4 6GH (in respect of national roads telecommunications services) (as liquidator to GeneSYS Telecommunications Limited) Highways England Company Limited Bridge House 1 Walnut Tree Close Guildford GU1 4LZ (as highway authority)		
8/23	NUMBER NOT USED	NUMBER NOT USED	NUMBER NOT USED	NUMBER NOT USED	NUMBER NOT USED	
8/24	NUMBER NOT USED	NUMBER NOT USED	NUMBER NOT USED	NUMBER NOT USED	NUMBER NOT USED	
8/25	NUMBER NOT USED	NUMBER NOT USED	NUMBER NOT USED	NUMBER NOT USED	NUMBER NOT USED	



		CATEGORY 1 CATEGORY 2				
(1) Number on Plan	(2) Extent, description and situation of land or right to be acquired	(3) Owners or reputed owners	(4) Lessees, tenants, reputed lessees or reputed tenants	(5) Occupiers	(6) Other persons with interests	
8/26	All interests and rights in 171 square metres, or thereabouts, of roundabout (Portsmouth Road (A245)) situated to the east of Feltonfleet School and to the north west of East Lodge, in the Borough of Elmbridge Appears on Sheet 8	Highways England Company Limited Bridge House 1 Walnut Tree Close Guildford GU1 4LZ	NONE	Affinity Water Limited Tamblin Way Hatfield AL10 9EZ (in respect of underground water mains) British Telecommunications plc 81 Newgate Street London EC1A 7AJ (in respect of underground telecommunications cables) Sky Telecommunications Services Limited Grant Way Isleworth TW7 5QD (in respect of underground telecommunications apparatus) South Eastern Power Networks plc Newington House 237 Southwark Bridge Road London SE1 6NP (in respect of underground electricity distribution cables) Southern Gas Networks plc St. Lawrence House Station Approach Horley RH6 9HJ (in respect of underground gas mains) Virgin Media Limited 500 Brook Drive Reading RG2 6UU (in respect of underground telecommunication cables)	Unknown (see Part 2 for a description)	



		CATEGORY 1			CATEGORY 2
(1) Number on Plan	(2) Extent, description and situation of land or right to be acquired	(3) Owners or reputed owners	(4) Lessees, tenants, reputed lessees or reputed tenants	(5) Occupiers	(6) Other persons with interests
8/26 (cont'd)				Mark Jeremy Orton KPMG LLP One Snowhill Snow Hill Queensway Birmingham B4 6GH (in respect of national roads telecommunications services) (as liquidator to GeneSYS Telecommunications Limited) Nicholas James Timpson KPMG LLP One Snowhill Snow Hill Queensway Birmingham B4 6GH (in respect of national roads telecommunications services) (as liquidator to GeneSYS Telecommunications Limited) Highways England Company Limited Bridge House 1 Walnut Tree Close Guildford GU1 4LZ (as highway authority)	



			CATEGORY 1		CATEGORY 2
(1) Number on Plan	(2) Extent, description and situation of land or right to be acquired	(3) Owners or reputed owners	(4) Lessees, tenants, reputed lessees or reputed tenants	(5) Occupiers	(6) Other persons with interests
8/27	Temporary possession and use of 1,822 square metres, or thereabouts, of public adopted highway (Portsmouth Road (A245)) situated to the north of Clock House and to the south of Malandy, in the Borough of Elmbridge Appears on Sheet 8	Highways England Company Limited Bridge House 1 Walnut Tree Close Guildford GU1 4LZ Surrey County Council c/o Head of Legal Services County Hall Penrhyn Road Kingston upon Thames KT1 2DN (as highway authority)	NONE	Affinity Water Limited Tamblin Way Hatfield AL10 9EZ (in respect of underground water mains) British Telecommunications plc 81 Newgate Street London EC1A 7AJ (in respect of underground telecommunications cables) Sky Telecommunications Services Limited Grant Way Isleworth TW7 5QD (in respect of underground telecommunications apparatus) South Eastern Power Networks plc Newington House 237 Southwark Bridge Road London SE1 6NP (in respect of underground electricity distribution cables) Virgin Media Limited 500 Brook Drive Reading RG2 6UU (in respect of underground telecommunication cables) Surrey County Council c/o Head of Legal Services County Hall Penrhyn Road Kingston upon Thames KT1 2DN (as highway authority)	Unknown (see Part 2 for a description)



			CATEGORY 1		CATEGORY 2
(1) Number on	(2) Extent, description and situation of	(3) Owners or reputed owners	(4)	(5) Occupiers	(6) Other persons with interests
Plan	land or right to be acquired	Owners of reputed owners	Lessees, tenants, reputed lessees or reputed tenants	Occupiers	Other persons with interests
8/28	Temporary possession and use of 2,416 square metres, or thereabouts, of public adopted highway (Portsmouth Road (A245)) situated to the north of Clock House and to the south of Malandy, in the Borough of Elmbridge Appears on Sheet 8	Unknown Highways England Company Limited Bridge House 1 Walnut Tree Close Guildford GU1 4LZ (in respect of subsoil fronting land situated to the north of Belfry House and to the south of Enfin, Cobham) Highways England Company Limited Bridge House 1 Walnut Tree Close Guildford GU1 4LZ (in respect of subsoil fronting land situated to the south of Enfin and to the north of Belfry House, Cobham) Surrey County Council c/o Head of Legal Services County Hall Penrhyn Road Kingston upon Thames KT1 2DN (as highway authority)	NONE	Affinity Water Limited Tamblin Way Hatfield AL10 9EZ (in respect of underground water mains) British Telecommunications plc 81 Newgate Street London EC1A 7AJ (in respect of underground telecommunications cables) South Eastern Power Networks plc Newington House 237 Southwark Bridge Road London SE1 6NP (in respect of underground electricity distribution cables) Southern Gas Networks plc St. Lawrence House Station Approach Horley RH6 9HJ (in respect of underground gas mains) Virgin Media Limited 500 Brook Drive Reading RG2 6UU (in respect of underground telecommunication cables) Surrey County Council c/o Head of Legal Services County Hall Penrhyn Road Kingston upon Thames KT1 2DN (as highway authority)	NONE



			CATEGORY 1		CATEGORY 2
(1) Number on Plan	(2) Extent, description and situation of land or right to be acquired	(3) Owners or reputed owners	(4) Lessees, tenants, reputed lessees or reputed tenants	(5) Occupiers	(6) Other persons with interests
8/29	Temporary possession and use of 1,618 square metres, or thereabouts, of public adopted highway (Portsmouth Road (A245)) situated to the north of Clock House and to the south of Malandy, in the Borough of Elmbridge Appears on Sheet 8	Highways England Company Limited Bridge House 1 Walnut Tree Close Guildford GU1 4LZ Surrey County Council c/o Head of Legal Services County Hall Penrhyn Road Kingston upon Thames KT1 2DN (as highway authority)	NONE	Affinity Water Limited Tamblin Way Hatfield AL10 9EZ (in respect of underground water mains) British Telecommunications plc 81 Newgate Street London EC1A 7AJ (in respect of underground telecommunications cables) South Eastern Power Networks plc Newington House 237 Southwark Bridge Road London SE1 6NP (in respect of underground electricity distribution cables) Southern Gas Networks plc St. Lawrence House Station Approach Horley RH6 9HJ (in respect of underground gas mains) Surrey County Council c/o Head of Legal Services County Hall Penrhyn Road Kingston upon Thames KT1 2DN (as highway authority)	NONE



			CATEGORY 1		CATEGORY 2
(1) Number on Plan	(2) Extent, description and situation of land or right to be acquired	(3) Owners or reputed owners	(4) Lessees, tenants, reputed lessees or reputed tenants	(5) Occupiers	(6) Other persons with interests
8/30	Temporary possession and use of 306 square metres, or thereabouts, of public adopted highway (Portsmouth Road (A245)) and private access way situated to the north east of East Lodge and to the south west of Malandy, in the Borough of Elmbridge Appears on Sheet 8	Highways England Company Limited Bridge House 1 Walnut Tree Close Guildford GU1 4LZ Surrey County Council c/o Head of Legal Services County Hall Penrhyn Road Kingston upon Thames KT1 2DN (as highway authority)	NONE	British Telecommunications plc 81 Newgate Street London EC1A 7AJ (in respect of underground telecommunications cables) South Eastern Power Networks plc Newington House 237 Southwark Bridge Road London SE1 6NP (in respect of underground electricity distribution cables) Surrey County Council c/o Head of Legal Services County Hall Penrhyn Road Kingston upon Thames KT1 2DN (as highway authority)	NONE
8/31	All interests and rights in 14,137 square metres, or thereabouts, of public adopted highway (Convent Lane) under bridge carrying public adopted highway (Esher Bypass (A3)) and overhead electricity distribution lines situated to the north of Malandy and to the south of Caigers Cottage, in the Borough of Elmbridge, excluding all interests and rights in respect of Convent Lane Appears on Sheet 8	Highways England Company Limited Bridge House 1 Walnut Tree Close Guildford GU1 4LZ	NONE	British Telecommunications plc 81 Newgate Street London EC1A 7AJ (in respect of underground telecommunications cables) South Eastern Power Networks plc Newington House 237 Southwark Bridge Road London SE1 6NP (in respect of underground electricity distribution cables)	NONE



			CATEGORY 1		CATEGORY 2
(1) Number on Plan	(2) Extent, description and situation of land or right to be acquired	(3) Owners or reputed owners	(4) Lessees, tenants, reputed lessees or reputed tenants	(5) Occupiers	(6) Other persons with interests
8/31 (cont'd)				Mark Jeremy Orton KPMG LLP One Snowhill Snow Hill Queensway Birmingham B4 6GH (in respect of national roads telecommunications services) (as liquidator to GeneSYS Telecommunications Limited) Nicholas James Timpson KPMG LLP One Snowhill Snow Hill Queensway Birmingham B4 6GH (in respect of national roads telecommunications services) (as liquidator to GeneSYS Telecommunications Limited) National Grid Electricity Transmission plc Grand Buildings 1-3 Strand London WC2N 5EH (in respect of overhead electricity distribution lines) Highways England Company Limited Bridge House 1 Walnut Tree Close Guildford GU1 4LZ (as highway authority)	



			CATEGORY 1		CATEGORY 2
(1) Number on Plan	(2) Extent, description and situation of land or right to be acquired	(3) Owners or reputed owners	(4) Lessees, tenants, reputed lessees or reputed tenants	(5) Occupiers	(6) Other persons with interests
8/31a	All interests and rights in 4 square metres, or thereabouts, of public adopted highway (Esher Bypass (A3)) situated to the north east of Stables Cottage and to the south east of Caigers Cottage, in the Borough of Elmbridge Appears on Sheet 8	Burhill Developments Limited Burhill Walton-on-Thames KT12 4BX Highways England Company Limited Bridge House 1 Walnut Tree Close Guildford GU1 4LZ (as highway authority)	NONE	Highways England Company Limited Bridge House 1 Walnut Tree Close Guildford GU1 4LZ (as highway authority)	Donna Louise Lancaster 2 Glen Cottage Convent Lane Cobham KT11 1HB (see Part 2 for a description) Notre Dame School Cobham Burwood House Burwood Park Convent Lane Cobham KT11 1HA (see Part 2 for a description) Caroline Jayne Reid 1 Glen Cottage Convent Lane Cobham KT11 1HB (see Part 2 for a description) Southern Gas Networks plc St. Lawrence House Station Approach Horley RH6 9HJ (see Part 2 for a description) Stewart John Worker 1 Glen Cottage Convent Lane Cobham KT11 1HB (see Part 2 for a description)



		CATEGORY 1 CATEGORY 2				
(1) Number on Plan	(2) Extent, description and situation of land or right to be acquired	(3) Owners or reputed owners	(4) Lessees, tenants, reputed lessees or reputed tenants	(5) Occupiers	(6) Other persons with interests	
8/32	All interests and rights in 144 square metres, or thereabouts, of wooded area and overhead electricity distribution lines situated to the north east of Stables Cottage and to the south west of Caigers Cottage, in the Borough of Elmbridge Appears on Sheet 8	Highways England Company Limited Bridge House 1 Walnut Tree Close Guildford GU1 4LZ (in respect of unregistered highway land)	NONE	Mark Jeremy Orton KPMG LLP One Snowhill Snow Hill Queensway Birmingham B4 6GH (in respect of national roads telecommunications services) (as liquidator to GeneSYS Telecommunications Limited) Nicholas James Timpson KPMG LLP One Snowhill Snow Hill Queensway Birmingham B4 6GH (in respect of national roads telecommunications services) (as liquidator to GeneSYS Telecommunications Limited) National Grid Electricity Transmission plc Grand Buildings 1-3 Strand London WC2N 5EH (in respect of overhead electricity distribution lines) Highways England Company Limited Bridge House 1 Walnut Tree Close Guildford GU1 4LZ (as highway authority)	NONE	



		CATEGORY 1 CATEGORY 2			
(1)	(2)	(3)	(4)	(5)	(6)
Number on Plan	Extent, description and situation of land or right to be acquired	Owners or reputed owners	Lessees, tenants, reputed lessees or reputed tenants	Occupiers	Other persons with interests
8/33	All interests and rights in 1,218 square metres, or thereabouts, of public adopted highway (Esher Bypass (A3)) under bridge carrying roundabout situated to the north of Stables Cottage and to the south west of Malandy, in the Borough of Elmbridge Appears on Sheet 8	Highways England Company Limited Bridge House 1 Walnut Tree Close Guildford GU1 4LZ (in respect of unregistered highway land)	NONE	Sky Telecommunications Services Limited Grant Way Isleworth TW7 5QD (in respect of underground telecommunications apparatus) South Eastern Power Networks plc Newington House 237 Southwark Bridge Road London SE1 6NP (in respect of underground electricity distribution cables) Southern Gas Networks plc St. Lawrence House Station Approach Horley RH6 9HJ (in respect of underground gas mains) Mark Jeremy Orton KPMG LLP One Snowhill Snow Hill Queensway Birmingham B4 6GH (in respect of national roads telecommunications services) (as liquidator to GeneSYS Telecommunications Limited) Nicholas James Timpson KPMG LLP One Snowhill Snow Hill Queensway Birmingham B4 6GH (in respect of national roads telecommunications Limited)	NONE



			CATEGORY 1		CATEGORY 2
(1) Number on Plan	(2) Extent, description and situation of land or right to be acquired	(3) Owners or reputed owners	(4) Lessees, tenants, reputed lessees or reputed tenants	(5) Occupiers	(6) Other persons with interests
8/33 (cont'd)				Highways England Company Limited Bridge House 1 Walnut Tree Close Guildford GU1 4LZ (as highway authority)	
8/34	Temporary possession and use of 1,749 square metres, or thereabouts, of roundabout and public adopted highway (Esher Bypass (A3)) situated to the north of Stables Cottage and to the west of Malandy, in the Borough of Elmbridge Appears on Sheet 8	Highways England Company Limited Bridge House 1 Walnut Tree Close Guildford GU1 4LZ	NONE	Mark Jeremy Orton KPMG LLP One Snowhill Snow Hill Queensway Birmingham B4 6GH (in respect of national roads telecommunications services) (as liquidator to GeneSYS Telecommunications Limited) Nicholas James Timpson KPMG LLP One Snowhill Snow Hill Queensway Birmingham B4 6GH (in respect of national roads telecommunications services) (as liquidator to GeneSYS Telecommunications Limited) Highways England Company Limited Bridge House 1 Walnut Tree Close Guildford GU1 4LZ (as highway authority)	NONE



		CATEGORY 1 CATEGORY 2			
(1)	(2)	(3)	(4)	(5)	(6)
Number on Plan	Extent, description and situation of land or right to be acquired	Owners or reputed owners	Lessees, tenants, reputed lessees or reputed tenants	Occupiers	Other persons with interests
8/35	All interests and rights in 13,723 square metres, or thereabouts, of roundabout, public adopted highway (Esher Bypass (A3)) and overhead electricity distribution lines situated to the north of Stables Cottage and to the south west of Malandy, in the Borough of Elmbridge Appears on Sheet 8	Highways England Company Limited Bridge House 1 Walnut Tree Close Guildford GU1 4LZ	NONE	British Telecommunications plc 81 Newgate Street London EC1A 7AJ (in respect of underground telecommunications cables) South Eastern Power Networks plc Newington House 237 Southwark Bridge Road London SE1 6NP (in respect of underground electricity distribution cables) Mark Jeremy Orton KPMG LLP One Snowhill Snow Hill Queensway Birmingham B4 6GH (in respect of national roads telecommunications services) (as liquidator to GeneSYS Telecommunications Limited) Nicholas James Timpson KPMG LLP One Snowhill Snow Hill Queensway Birmingham B4 6GH (in respect of national roads telecommunications Limited) Nicholas James Timpson KPMG LLP One Snowhill Snow Hill Queensway Birmingham B4 6GH (in respect of national roads telecommunications services) (as liquidator to GeneSYS Telecommunications Limited) National Grid Electricity Transmission plc Grand Buildings 1-3 Strand London WC2N 5EH (in respect of overhead electricity distribution lines)	NONE



			CATEGORY 1		CATEGORY 2
(1) Number on Plan	(2) Extent, description and situation of land or right to be acquired	(3) Owners or reputed owners	(4) Lessees, tenants, reputed lessees or reputed tenants	(5) Occupiers	(6) Other persons with interests
8/35 (cont'd)				Highways England Company Limited Bridge House 1 Walnut Tree Close Guildford GU1 4LZ (as highway authority)	
8/36	All interests and rights in 19,716 square metres, or thereabouts, of public adopted highway (Byfleet Road (A245)) situated to the north west of Stables Cottage and to the south of Manor Farm, in the Borough of Elmbridge Appears on Sheets 8 and 9	Highways England Company Limited Bridge House 1 Walnut Tree Close Guildford GU1 4LZ Surrey County Council c/o Head of Legal Services County Hall Penrhyn Road Kingston upon Thames KT1 2DN (as highway authority)	NONE	Affinity Water Limited Tamblin Way Hatfield AL10 9EZ (in respect of underground water mains) British Telecommunications plc 81 Newgate Street London EC1A 7AJ (in respect of underground telecommunications cables) Sky Telecommunications Services Limited Grant Way Isleworth TW7 5QD (in respect of underground telecommunications apparatus) South Eastern Power Networks plc Newington House 237 Southwark Bridge Road London SE1 6NP (in respect of underground electricity distribution cables) Virgin Media Limited 500 Brook Drive Reading RG2 6UU (in respect of underground telecommunication cables)	NONE



		CATEGORY 1 CATEGORY 2			
(1) Number on Plan	(2) Extent, description and situation of land or right to be acquired	(3) Owners or reputed owners	(4) Lessees, tenants, reputed lessees or reputed tenants	(5) Occupiers	(6) Other persons with interests
8/36 (cont'd)				Mark Jeremy Orton KPMG LLP One Snowhill Snow Hill Queensway Birmingham B4 6GH (in respect of national roads telecommunications services) (as liquidator to GeneSYS Telecommunications Limited) Nicholas James Timpson KPMG LLP One Snowhill Snow Hill Queensway Birmingham B4 6GH (in respect of national roads telecommunications services) (as liquidator to GeneSYS Telecommunications Limited) Highways England Company Limited Bridge House 1 Walnut Tree Close Guildford GU1 4LZ (as highway authority) Surrey County Council c/o Head of Legal Services County Hall Penrhyn Road Kingston upon Thames KT1 2DN (as highway authority)	



			CATEGORY 1		CATEGORY 2
(1) Number on Plan	(2) Extent, description and situation of land or right to be acquired	(3) Owners or reputed owners	(4) Lessees, tenants, reputed lessees or reputed tenants	(5) Occupiers	(6) Other persons with interests
8/37	All interests and rights in 548 square metres, or thereabouts, of wooded area situated to the north east of Feltonfleet School and to the south west of Caigers Cottage, in the Borough of Elmbridge Appears on Sheets 8 and 9	Feltonfleet School Trust Limited Feltonfleet School Byfleet Road Cobham KT11 1DR Highways England Company Limited Bridge House 1 Walnut Tree Close Guildford GU1 4LZ (as highway authority)	NONE	Highways England Company Limited Bridge House 1 Walnut Tree Close Guildford GU1 4LZ (as highway authority)	Burhill Developments Limited Burhill Walton-on-Thames KT12 4BX (see Part 2 for a description) Unknown (see Part 2 for a description)
8/37a	All interests and rights in 186 square metres, or thereabouts, of wooded area situated to the north east of Feltonfleet School and to the south west of Caigers Cottage, in the Borough of Elmbridge Appears on Sheet 8	Feltonfleet School Trust Limited Feltonfleet School Byfleet Road Cobham KT11 1DR Highways England Company Limited Bridge House 1 Walnut Tree Close Guildford GU1 4LZ (as highway authority)	NONE	Mark Jeremy Orton KPMG LLP One Snowhill Snow Hill Queensway Birmingham B4 6GH (in respect of national roads telecommunications services) (as liquidator to GeneSYS Telecommunications Limited) Nicholas James Timpson KPMG LLP One Snowhill Snow Hill Queensway Birmingham B4 6GH (in respect of national roads telecommunications services) (as liquidator to GeneSYS Telecommunications Limited) Highways England Company Limited Bridge House 1 Walnut Tree Close Guildford GU1 4LZ (as highway authority)	Burhill Developments Limited Burhill Walton-on-Thames KT12 4BX (see Part 2 for a description)
8/38	NUMBER NOT USED	NUMBER NOT USED	NUMBER NOT USED	NUMBER NOT USED	NUMBER NOT USED



		CATEGORY 1 CATEGORY 2			
(1) Number on Plan	(2) Extent, description and situation of land or right to be acquired	(3) Owners or reputed owners	(4) Lessees, tenants, reputed lessees or reputed tenants	(5) Occupiers	(6) Other persons with interests
8/39	All interests and rights in 1,504 square metres, or thereabouts, of drain and woodland situated to the north of Seven Hills Estate and to the south west of Caigers Cottage, in the Borough of Elmbridge Appears on Sheet 9	Burhill Developments Limited Burhill Walton-on-Thames KT12 4BX	CALP Angling Club c/o Mrs Carmel Jones 8 Avondale Road South Croydon CR2 6JA	Burhill Developments Limited Burhill Walton-on-Thames KT12 4BX CALP Angling Club c/o Mrs Carmel Jones 8 Avondale Road South Croydon CR2 6JA	Donna Louise Lancaster 2 Glen Cottage Convent Lane Cobham KT11 1HB (see Part 2 for a description) Notre Dame School Cobham Burwood House Burwood Park Convent Lane Cobham KT11 1HA (see Part 2 for a description) Caroline Jayne Reid 1 Glen Cottage Convent Lane Cobham KT11 1HB (see Part 2 for a description) Southern Gas Networks plc St. Lawrence House Station Approach Horley RH6 9HJ (see Part 2 for a description) Stewart John Worker 1 Glen Cottage Convent Lane Cobham KT11 1HB (see Part 2 for a description)



			CATEGORY 1		CATEGORY 2
(1) Number on Plan	(2) Extent, description and situation of land or right to be acquired	(3) Owners or reputed owners	(4) Lessees, tenants, reputed lessees or reputed tenants	(5) Occupiers	(6) Other persons with interests
9/1	All interests and rights in 787 square metres, or thereabouts, of woodland and telecommunications apparatus situated to the north east of St George's Nursing Home and to the south east of Tudor House, in the Borough of Elmbridge Appears on Sheet 9	Burhill Developments Limited Burhill Walton-on-Thames KT12 4BX	CALP Angling Club c/o Mrs Carmel Jones 8 Avondale Road South Croydon CR2 6JA	Burhill Developments Limited Burhill Walton-on-Thames KT12 4BX CALP Angling Club c/o Mrs Carmel Jones 8 Avondale Road South Croydon CR2 6JA Sky Telecommunications Services Limited Grant Way Isleworth TW7 5QD (in respect of underground telecommunications apparatus)	Donna Louise Lancaster 2 Glen Cottage Convent Lane Cobham KT11 1HB (see Part 2 for a description) Notre Dame School Cobham Burwood House Burwood Park Convent Lane Cobham KT11 1HA (see Part 2 for a description) Caroline Jayne Reid 1 Glen Cottage Convent Lane Cobham KT11 1HB (see Part 2 for a description) Southern Gas Networks plc St. Lawrence House Station Approach Horley RH6 9HJ (see Part 2 for a description) Stewart John Worker 1 Glen Cottage Convent Lane Cobham KT11 1HB (see Part 2 for a description)
9/2	NUMBER NOT USED	NUMBER NOT USED	NUMBER NOT USED	NUMBER NOT USED	NUMBER NOT USED



			CATEGORY 1		CATEGORY 2
(1) Number on Plan	(2) Extent, description and situation of land or right to be acquired	(3) Owners or reputed owners	(4) Lessees, tenants, reputed lessees or reputed tenants	(5) Occupiers	(6) Other persons with interests
9/3	Acquisition of rights over and temporary possession and use of 1,319 square metres, or thereabouts, of wooded area situated to the north east of St George's Nursing Home and to the south of Squirrel Wood, in the Borough of Elmbridge Appears on Sheet 9	Feltonfleet School Trust Limited Feltonfleet School Byfleet Road Cobham KT11 1DR	NONE	Feltonfleet School Trust Limited Feltonfleet School Byfleet Road Cobham KT11 1DR British Telecommunications plc 81 Newgate Street London EC1A 7AJ (in respect of underground telecommunications cables)	NONE
9/4	Temporary possession and use of 4,033 square metres, or thereabouts, of public adopted highway (Seven Hills Road, Byfleet Road (A245) and Seven Hills Road South) situated to the north east of St George's Nursing Home and to the south west of Squirrel Wood, in the Borough of Elmbridge Appears on Sheets 7 and 9	Unknown The Spinney Seven Hills Road Cobham KT11 1ER (in respect of subsoil fronting The Spinney, Seven Hills Road, Cobham) (as executor to the estate of James Warner) Mark Stephen Bailey Old Lodge Seven Hills Road Cobham KT11 1EP (in respect of subsoil fronting The Old Lodge, Seven Hills Road, Cobham) Meghna Bailey Old Lodge Seven Hills Road Cobham KT11 1EP (in respect of subsoil fronting The Old Lodge, Seven Hills Road, Cobham) KI11 1EP (in respect of subsoil fronting The Old Lodge, Seven Hills Road, Cobham)	NONE	Affinity Water Limited Tamblin Way Hatfield AL10 9EZ (in respect of underground water mains) British Telecommunications plc 81 Newgate Street London EC1A 7AJ (in respect of underground telecommunications cables) Sky Telecommunications Services Limited Grant Way Isleworth TW7 5QD (in respect of underground telecommunications apparatus) South Eastern Power Networks plc Newington House 237 Southwark Bridge Road London SE1 6NP (in respect of underground electricity distribution cables)	NONE



		CATEGORY 1 CATEGORY 2			
(1)	(2)	(3)	(4)	(5)	(6)
Number on	Extent, description and situation of	Owners or reputed owners	Lessees, tenants, reputed	Occupiers	Other persons with interests
Plan	land or right to be acquired		lessees or reputed tenants		
9/4 (cont'd)		Jane Noelle Ball Cobham Veterinary Centre Limited Willow Cottage Byfleet Road Cobham KT11 1DS (in respect of subsoil fronting Willow Cottage, Seven Hills Road, Cobham) John Ralph Ball Cobham Veterinary Centre Limited Willow Cottage Byfleet Road Cobham KT11 1DS (in respect of subsoil fronting Willow Cottage, Seven Hills Road, Cobham) John Anthony Stanhope Batty Inglewood Seven Hills Road Cobham KT11 1EW (in respect of subsoil fronting Inglewood, Seven hills Road, Cobham) Lyn Mary Batty Inglewood Seven Hills Road Cobham KT11 1EW (in respect of subsoil fronting Inglewood, Seven hills Road, Cobham) Bupa Care Homes (BNH) Limited 1 Angel Court London EC2R 7HJ (in respect of subsoil fronting land situated to the east of St George's Nursing Home and to the west of Feltonfleet School, Cobham)		Southern Gas Networks plc St. Lawrence House Station Approach Horley RH6 9HJ (in respect of underground gas mains) Thames Water Utilities Limited Clearwater Court Vastern Road Reading RG1 8DB (in respect of underground sewer) Virgin Media Limited 500 Brook Drive Reading RG2 6UU (in respect of underground telecommunication cables) Surrey County Council c/o Head of Legal Services County Hall Penrhyn Road Kingston upon Thames KT1 2DN (as highway authority)	



		CATEGORY 1			CATEGORY 2
(1) Number on Plan	(2) Extent, description and situation of land or right to be acquired	(3) Owners or reputed owners	(4) Lessees, tenants, reputed lessees or reputed tenants	(5) Occupiers	(6) Other persons with interests
9/4 (cont'd)		Burhill Developments Limited Burhill Walton-on-Thames KT12 4BX (in respect of subsoil fronting land situated to the north of Feltonfleet School and to the east of St George's Nursing Home, Cobham) Jagdeep Singh Garcha Tudor House Seven Hills Road Cobham KT11 1ER (in respect of subsoil fronting Tudor House, Seven Hills Road, Cobham) Riptinder Kaur Garcha Tudor House Seven Hills Road Cobham KT11 1ER (in respect of subsoil fronting Tudor House, Seven Hills Road, Cobham) Highways England Company Limited Bridge House 1 Walnut Tree Close Guildford GU1 4LZ (in respect of subsoil fronting land situated to the south of Squirrel Wood and to the east of Willow Cottage, Cobham) Highways England Company Limited Bridge House 1 Walnut Tree Close Guildford GU1 4LZ (in respect of subsoil fronting land situated to the south of The Old Lodge and to the north of Willow Cottage, Cobham)			



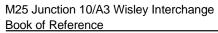
		CATEGORY 1			CATEGORY 2
(1) Number on Plan	(2) Extent, description and situation of land or right to be acquired	(3) Owners or reputed owners	(4) Lessees, tenants, reputed lessees or reputed tenants	(5) Occupiers	(6) Other persons with interests
9/4 (cont'd)		Personal Representative to the Estate of James Warner The Spinney Seven Hills Road Cobham KT11 1ER (in respect of subsoil fronting The Spinney, Seven Hills Road, Cobham) The Public Trustee Victory House 30-34 Kingsway London WC2B 6EX (in respect of subsoil fronting The Spinney, Seven Hills Road, Cobham) (as personal representative to the estate of James Warner) Unknown (in respect of subsoil fronting woodland situated to the west of Feltonfleet School and to the east of Seven Hills Hotel, Cobham) Jacqueline Anne Voak Squirrel Wood Seven Hills Road Cobham KT11 1ER (in respect of subsoil fronting Squirrel Wood Seven Hills Road, Cobham) Timothy John Voak Squirrel Wood Seven Hills Road Cobham KT11 1ER (in respect of subsoil fronting Squirrel Wood Seven Hills Road Cobham KT11 1ER (in respect of subsoil fronting Squirrel Wood Seven Hills Road Cobham KT11 1ER (in respect of subsoil fronting Squirrel Wood, Seven Hills Road, Cobham)			



		CATEGORY 1			CATEGORY 2
(1) Number on Plan	(2) Extent, description and situation of land or right to be acquired	(3) Owners or reputed owners	(4) Lessees, tenants, reputed lessees or reputed tenants	(5) Occupiers	(6) Other persons with interests
9/4 (cont'd)		Betty Clara Warner The Spinney Seven Hills Road Cobham KT11 1ER (in respect of subsoil fronting The Spinney, Seven Hills Road, Cobham) Zinc Cobham Hotels Limited 22 Grenville Street St. Helier Jersey JE4 8PX (in respect of subsoil fronting land situated to the east of Seven Hills Hotel and to the west of Feltonfleet School, Cobham) Zinc Cobham Hotels Limited 22 Grenville Street St. Helier Jersey JE4 8PX (in respect of subsoil fronting Wood Court Lodge, Seven Hills Road, Cobham) Surrey County Council c/o Head of Legal Services County Hall			
		Penrhyn Road Kingston upon Thames KT1 2DN (as highway authority)			
9/4a	Temporary possession and use of 230 square metres, or thereabouts, of wooded area situated to the north east of St George's Nursing Home and to the south west of Squirrel Wood, in the Borough of Elmbridge Appears on Sheet 9	Unknown	Unknown	Unknown British Telecommunications plc 81 Newgate Street London EC1A 7AJ (in respect of underground telecommunications cables)	Unknown (see Part 2 for a description)



		CATEGORY 1			CATEGORY 2
(1) Number on Plan	(2) Extent, description and situation of land or right to be acquired	(3) Owners or reputed owners	(4) Lessees, tenants, reputed lessees or reputed tenants	(5) Occupiers	(6) Other persons with interests
9/5	All interests and rights in 171 square metres, or thereabouts, of woodland situated to the north east of St George's Nursing Home and to the south of Squirrel Wood, in the Borough of Elmbridge Appears on Sheet 9	Feltonfleet School Trust Limited Feltonfleet School Byfleet Road Cobham KT11 1DR	NONE	Feltonfleet School Trust Limited Feltonfleet School Byfleet Road Cobham KT11 1DR British Telecommunications plc 81 Newgate Street London EC1A 7AJ (in respect of underground telecommunications cables)	NONE
9/5a	All interests and rights in 28 square metres, or thereabouts, of woodland situated to the north east of St George's Nursing Home and to the south west of Squirrel Wood, in the Borough of Elmbridge Appears on Sheet 9	Feltonfleet School Trust Limited Feltonfleet School Byfleet Road Cobham KT11 1DR	NONE	Feltonfleet School Trust Limited Feltonfleet School Byfleet Road Cobham KT11 1DR	NONE
9/5b	All interests and rights in 23 square metres, or thereabouts, of an electrical site situated to the north east of St George's Nursing Home and to the south west of Squirrel Wood, in the Borough of Elmbridge Appears on Sheet 9	South Eastern Power Networks plc Newington House 237 Southwark Bridge Road London SE1 6NP	NONE	South Eastern Power Networks plc Newington House 237 Southwark Bridge Road London SE1 6NP (in respect of electrical apparatus) South Eastern Power Networks plc Newington House 237 Southwark Bridge Road London SE1 6NP (in respect of underground electricity substation)	Feltonfleet School Trust Limited Feltonfleet School Byfleet Road Cobham KT11 1DR (see Part 2 for a description)





		CATEGORY 1			CATEGORY 2
(1) Number on Plan	(2) Extent, description and situation of land or right to be acquired	(3) Owners or reputed owners	(4) Lessees, tenants, reputed lessees or reputed tenants	(5) Occupiers	(6) Other persons with interests
9/6	All interests and rights in 47 square metres, or thereabouts, of woodland situated to the north east of St George's Nursing Home and to the south west of Squirrel Wood, in the Borough of Elmbridge Appears on Sheet 9	Unknown	Unknown	Unknown British Telecommunications plc 81 Newgate Street London EC1A 7AJ (in respect of underground telecommunications cables) South Eastern Power Networks plc Newington House 237 Southwark Bridge Road London SE1 6NP (in respect of underground electricity distribution cables)	Unknown (see Part 2 for a description)



		CATEGORY 1 CATEGORY 2			
(1) Number on Plan	(2) Extent, description and situation of land or right to be acquired	(3) Owners or reputed owners	(4) Lessees, tenants, reputed lessees or reputed tenants	(5) Occupiers	(6) Other persons with interests
9/7	Temporary possession and use of 1,037 square metres, or thereabouts, of public adopted highway (Byfleet Road (A245)) situated to the north east of St George's Nursing Home and to the south of Squirrel Wood, in the Borough of Elmbridge Appears on Sheet 9	Unknown Feltonfleet School Trust Limited Feltonfleet School Byfleet Road Cobham KT11 1DR (in respect of subsoil fronting Feltonfleet School, Seven Hills Road and Byfleet Road, Cobham) Highways England Company Limited Bridge House 1 Walnut Tree Close Guildford GU1 4LZ (in respect of subsoil fronting land situated to the south of Squirrel Wood and to the east of Willow Cottage, Cobham) Unknown (in respect of subsoil fronting woodland situated to the west of Feltonfleet School and to the east of Seven Hills Hotel, Cobham) Surrey County Council c/o Head of Legal Services County Hall Penrhyn Road Kingston upon Thames KT1 2DN (as highway authority)	NONE	Affinity Water Limited Tamblin Way Hatfield AL10 9EZ (in respect of underground water mains) British Telecommunications plc 81 Newgate Street London EC1A 7AJ (in respect of underground telecommunications cables) Sky Telecommunications Services Limited Grant Way Isleworth TW7 5QD (in respect of underground telecommunications apparatus) South Eastern Power Networks plc Newington House 237 Southwark Bridge Road London SE1 6NP (in respect of underground electricity distribution cables) Surrey County Council c/o Head of Legal Services County Hall Penrhyn Road Kingston upon Thames KT1 2DN (as highway authority)	NONE



			CATEGORY 1		CATEGORY 2
(1) Number on Plan	(2) Extent, description and situation of land or right to be acquired	(3) Owners or reputed owners	(4) Lessees, tenants, reputed lessees or reputed tenants	(5) Occupiers	(6) Other persons with interests
9/8	Temporary possession and use of 905 square metres, or thereabouts, of public adopted highway (Byfleet Road (A245)) situated to the north east of St George's Nursing Home and to the south west of Squirrel Wood, in the Borough of Elmbridge Appears on Sheet 9	Unknown Mark Stephen Bailey Old Lodge Seven Hills Road Cobham KT11 1EP (in respect of subsoil fronting The Old Lodge, Seven Hills Road, Cobham) Meghna Bailey Old Lodge Seven Hills Road Cobham KT11 1EP (in respect of subsoil fronting The Old Lodge, Seven Hills Road, Cobham) Jane Noelle Ball Cobham Veterinary Centre Limited Willow Cottage Byfleet Road Cobham KT11 1DS (in respect of subsoil fronting Willow Cottage, Seven Hills Road, Cobham) John Ralph Ball Cobham Veterinary Centre Limited Willow Cottage Byfleet Road Cobham KT11 1DS (in respect of subsoil fronting Willow Cottage Byfleet Road Cobham KT11 1DS (in respect of subsoil fronting Willow Cottage, Seven Hills Road, Cobham)	NONE	Affinity Water Limited Tamblin Way Hatfield AL10 9EZ (in respect of underground water mains) British Telecommunications plc 81 Newgate Street London EC1A 7AJ (in respect of underground telecommunications cables) Sky Telecommunications Services Limited Grant Way Isleworth TW7 5QD (in respect of underground telecommunications apparatus) South Eastern Power Networks plc Newington House 237 Southwark Bridge Road London SE1 6NP (in respect of underground electricity distribution cables) Virgin Media Limited 500 Brook Drive Reading RG2 6UU (in respect of underground telecommunication cables) Surrey County Council c/o Head of Legal Services County Hall Penrhyn Road Kingston upon Thames KT1 2DN (as highway authority)	NONE



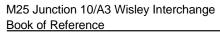
		CATEGORY 1 CATEGORY 2			CATEGORY 2
(1) Number on Plan	(2) Extent, description and situation of land or right to be acquired	(3) Owners or reputed owners	(4) Lessees, tenants, reputed lessees or reputed tenants	(5) Occupiers	(6) Other persons with interests
9/8 (cont'd)		Bupa Care Homes (BNH) Limited 1 Angel Court London EC2R 7HJ (in respect of subsoil fronting St Georges Nursing Home, Byfleet Road, Cobham) Highways England Company Limited Bridge House 1 Walnut Tree Close Guildford GU1 4LZ (in respect of subsoil fronting land situated to the north of St George's Nursing Home and to the south of Lingwood, Cobham) Highways England Company Limited Bridge House 1 Walnut Tree Close Guildford GU1 4LZ (in respect of subsoil fronting land situated to the south of The Old Lodge and to the north of Willow Cottage, Cobham) James Lindon-Travers Flat 1 Lingwood Byfleet Road Cobham KT11 1DT (in respect of subsoil fronting land situated to the south of Lingwood and to the north of Lingwood and to the north of The Old Stables, Cobham)			



			CATEGORY 1		CATEGORY 2
(1) Number on Plan	(2) Extent, description and situation of land or right to be acquired	(3) Owners or reputed owners	(4) Lessees, tenants, reputed lessees or reputed tenants	(5) Occupiers	(6) Other persons with interests
9/8 (cont'd)		Alison Simpson Old Trees Byfleet Road Cobham KT11 1DS (in respect of subsoil fronting Old Trees, Byfleet Road, Cobham) Anthony John Carrington Simpson Old Trees Byfleet Road Cobham KT11 1DS (in respect of subsoil fronting Old Trees, Byfleet Road, Cobham) Surrey UK Lingwood Investments Limited c/o Ulus & Co 183 Angel Place Fore Street London N18 2UD (in respect of subsoil fronting land situated to the south of Lingwood and to the north of The Old Stables, Cobham) Surrey County Council c/o Head of Legal Services County Hall Penrhyn Road Kingston upon Thames KT1 2DN (as highway authority)			



			CATEGORY 1		CATEGORY 2
(1) Number on Plan	(2) Extent, description and situation of land or right to be acquired	(3) Owners or reputed owners	(4) Lessees, tenants, reputed lessees or reputed tenants	(5) Occupiers	(6) Other persons with interests
9/9	Temporary possession and use of 284 square metres, or thereabouts, of public adopted highway (Byfleet Road (A245)) situated to the north east of St George's Nursing Home and to the south west of Squirrel Wood, in the Borough of Elmbridge Appears on Sheet 9	Highways England Company Limited Bridge House 1 Walnut Tree Close Guildford GU1 4LZ Surrey County Council c/o Head of Legal Services County Hall Penrhyn Road Kingston upon Thames KT1 2DN (as highway authority)	NONE	Affinity Water Limited Tamblin Way Hatfield AL10 9EZ (in respect of underground water mains) British Telecommunications plc 81 Newgate Street London EC1A 7AJ (in respect of underground telecommunications cables) South Eastern Power Networks plc Newington House 237 Southwark Bridge Road London SE1 6NP (in respect of underground electricity distribution cables) Virgin Media Limited 500 Brook Drive Reading RG2 6UU (in respect of underground telecommunication cables) Surrey County Council c/o Head of Legal Services County Hall Penrhyn Road Kingston upon Thames KT1 2DN (as highway authority)	Mark Stephen Bailey Old Lodge Seven Hills Road Cobham KT11 1EP (see Part 2 for a description) Meghna Bailey Old Lodge Seven Hills Road Cobham KT11 1EP (see Part 2 for a description)





			CATEGORY 1		CATEGORY 2
(1) Number on Plan	(2) Extent, description and situation of land or right to be acquired	(3) Owners or reputed owners	(4) Lessees, tenants, reputed lessees or reputed tenants	(5) Occupiers	(6) Other persons with interests
9/10	Temporary possession and use of 106 square metres, or thereabouts, of public adopted highway (Byfleet Road (A245)) situated to the north east of St George's Nursing Home and to the south west of Tudor House, in the Borough of Elmbridge Appears on Sheet 9	Highways England Company Limited Bridge House 1 Walnut Tree Close Guildford GU1 4LZ Surrey County Council c/o Head of Legal Services County Hall Penrhyn Road Kingston upon Thames KT1 2DN (as highway authority)	NONE	South Eastern Power Networks plc Newington House 237 Southwark Bridge Road London SE1 6NP (in respect of underground electricity distribution cables) Surrey County Council c/o Head of Legal Services County Hall Penrhyn Road Kingston upon Thames KT1 2DN (as highway authority)	Unknown (see Part 2 for a description)
9/11	NUMBER NOT USED	NUMBER NOT USED	NUMBER NOT USED	NUMBER NOT USED	NUMBER NOT USED



		CATEGORY 1 CATEGORY 2			
(1) Number on Plan	(2) Extent, description and situation of land or right to be acquired	(3) Owners or reputed owners	(4) Lessees, tenants, reputed lessees or reputed tenants	(5) Occupiers	(6) Other persons with interests
9/12	Temporary possession and use of 36 square metres, or thereabouts, of scrubland and path situated to the south of Squirrel Wood and to the north west of The Cottage, in the Borough of Elmbridge Appears on Sheet 9	Burhill Developments Limited Burhill Walton-on-Thames KT12 4BX	CALP Angling Club c/o Mrs Carmel Jones 8 Avondale Road South Croydon CR2 6JA	Burhill Developments Limited Burhill Walton-on-Thames KT12 4BX CALP Angling Club c/o Mrs Carmel Jones 8 Avondale Road South Croydon CR2 6JA	Donna Louise Lancaster 2 Glen Cottage Convent Lane Cobham KT11 1HB (see Part 2 for a description) Notre Dame School Cobham Burwood House Burwood Park Convent Lane Cobham KT11 1HA (see Part 2 for a description) Caroline Jayne Reid 1 Glen Cottage Convent Lane Cobham KT11 1HB (see Part 2 for a description) Southern Gas Networks plc St. Lawrence House Station Approach Horley RH6 9HJ (see Part 2 for a description) Stewart John Worker 1 Glen Cottage Convent Lane Cobham KT11 1HB (see Part 2 for a description)



			CATEGORY 1		CATEGORY 2
(1) Number on Plan	(2) Extent, description and situation of land or right to be acquired	(3) Owners or reputed owners	(4) Lessees, tenants, reputed lessees or reputed tenants	(5) Occupiers	(6) Other persons with interests
9/13	Acquisition of rights over and temporary possession and use of 62 square metres, or thereabouts, of woodland, path and drain situated to the south east of Tudor House and to the north of The Cottage, in the Borough of Elmbridge Appears on Sheet 9	Burhill Developments Limited Burhill Walton-on-Thames KT12 4BX	CALP Angling Club c/o Mrs Carmel Jones 8 Avondale Road South Croydon CR2 6JA	Burhill Developments Limited Burhill Walton-on-Thames KT12 4BX CALP Angling Club c/o Mrs Carmel Jones 8 Avondale Road South Croydon CR2 6JA	Donna Louise Lancaster 2 Glen Cottage Convent Lane Cobham KT11 1HB (see Part 2 for a description) Notre Dame School Cobham Burwood House Burwood Park Convent Lane Cobham KT11 1HA (see Part 2 for a description) Caroline Jayne Reid 1 Glen Cottage Convent Lane Cobham KT11 1HB (see Part 2 for a description) Southern Gas Networks plc St. Lawrence House Station Approach Horley RH6 9HJ (see Part 2 for a description) Stewart John Worker 1 Glen Cottage Convent Lane Cobham KT11 1HB (see Part 2 for a description)



		CATEGORY 1 CATEGORY 2			
(1) Number on Plan	(2) Extent, description and situation of land or right to be acquired	(3) Owners or reputed owners	(4) Lessees, tenants, reputed lessees or reputed tenants	(5) Occupiers	(6) Other persons with interests
9/14	All interests and rights in 68 square metres, or thereabouts, of scrubland situated to the south of Squirrel Wood and to the south east of the Old Lodge, in the Borough of Elmbridge Appears on Sheet 9	Burhill Developments Limited Burhill Walton-on-Thames KT12 4BX	CALP Angling Club c/o Mrs Carmel Jones 8 Avondale Road South Croydon CR2 6JA	Burhill Developments Limited Burhill Walton-on-Thames KT12 4BX CALP Angling Club c/o Mrs Carmel Jones 8 Avondale Road South Croydon CR2 6JA	Donna Louise Lancaster 2 Glen Cottage Convent Lane Cobham KT11 1HB (see Part 2 for a description) Notre Dame School Cobham Burwood House Burwood Park Convent Lane Cobham KT11 1HA (see Part 2 for a description) Caroline Jayne Reid 1 Glen Cottage Convent Lane Cobham KT11 1HB (see Part 2 for a description) Southern Gas Networks plc St. Lawrence House Station Approach Horley RH6 9HJ (see Part 2 for a description) Stewart John Worker 1 Glen Cottage Convent Lane Cobham KT11 1HB (see Part 2 for a description)



				CATEGORY 2	
(1) Number on Plan	(2) Extent, description and situation of land or right to be acquired	(3) Owners or reputed owners	(4) Lessees, tenants, reputed lessees or reputed tenants	(5) Occupiers	(6) Other persons with interests
10/1	All interests and rights in 2,202 square metres, or thereabouts, of motorway (London Orbital Motorway (M25)) situated to the south west of Holly Bush Stables and to the north west of Common Meadows, in the Borough of Guildford Appears on Sheet 10	Highways England Company Limited Bridge House 1 Walnut Tree Close Guildford GU1 4LZ	NONE	Highways England Company Limited Bridge House 1 Walnut Tree Close Guildford GU1 4LZ (as highway authority)	Carol Elizabeth Hughesdon 27 Abbey Mews Amesbury Salisbury SP4 7EX (see Part 2 for a description) Gillian Leila Kaile Beech Cottage Wisley Lane Wisley Woking GU23 6QN (see Part 2 for a description) Ronald Stanley Kaile Beech Cottage Wisley Lane Wisley Woking GU23 6QN (see Part 2 for a description) Thames Water Utilities Limited Clearwater Court Vastern Road Reading RG1 8DB (see Part 2 for a description) Unknown (see Part 2 for a description)



			CATEGORY 1		CATEGORY 2
(1) Number on Plan	(2) Extent, description and situation of land or right to be acquired	(3) Owners or reputed owners	(4) Lessees, tenants, reputed lessees or reputed tenants	(5) Occupiers	(6) Other persons with interests
10/1a	All interests and rights in 72 square metres, or thereabouts, of private road (Muddy Lane) and public footpath (FP 3) under bridge carrying motorway (London Orbital Motorway (M25)) situated to the south west of Holly Bush Stables and to the north west of Common Meadows, in the Borough of Guildford Appears on Sheet 10	Highways England Company Limited Bridge House 1 Walnut Tree Close Guildford GU1 4LZ Surrey County Council c/o Head of Legal Services County Hall Penrhyn Road Kingston upon Thames KT1 2DN (in respect of Muddy Lane) (as highway authority)	NONE	Surrey County Council c/o Head of Legal Services County Hall Penrhyn Road Kingston upon Thames KT1 2DN (in respect of public footway (FP 3)) Highways England Company Limited Bridge House 1 Walnut Tree Close Guildford GU1 4LZ (as highway authority) Surrey County Council c/o Head of Legal Services County Hall Penrhyn Road Kingston upon Thames KT1 2DN (in respect of Muddy Lane) (as highway authority)	Carol Elizabeth Hughesdon 27 Abbey Mews Amesbury Salisbury SP4 7EX (see Part 2 for a description) Gillian Leila Kaile Beech Cottage Wisley Lane Wisley Woking GU23 6QN (see Part 2 for a description) Ronald Stanley Kaile Beech Cottage Wisley Lane Wisley Woking GU23 6QN (see Part 2 for a description) Thames Water Utilities Limited Clearwater Court Vastern Road Reading RG1 8DB (see Part 2 for a description) Unknown (see Part 2 for a description)



				CATEGORY 2	
(1) Number on Plan	(2) Extent, description and situation of land or right to be acquired	(3) Owners or reputed owners	(4) Lessees, tenants, reputed lessees or reputed tenants	(5) Occupiers	(6) Other persons with interests
10/1b	All interests and rights in 2,029 square metres, or thereabouts, of motorway (London Orbital Motorway (M25)) and wooded area situated to the south of Holly Bush Stables and to the west of Common Meadows, in the Borough of Guildford Appears on Sheet 10	Highways England Company Limited Bridge House 1 Walnut Tree Close Guildford GU1 4LZ	NONE	Highways England Company Limited Bridge House 1 Walnut Tree Close Guildford GU1 4LZ (as highway authority)	Carol Elizabeth Hughesdon 27 Abbey Mews Amesbury Salisbury SP4 7EX (see Part 2 for a description) Gillian Leila Kaile Beech Cottage Wisley Lane Wisley Woking GU23 6QN (see Part 2 for a description) Ronald Stanley Kaile Beech Cottage Wisley Lane Wisley Woking GU23 6QN (see Part 2 for a description) Thames Water Utilities Limited Clearwater Court Vastern Road Reading RG1 8DB (see Part 2 for a description) Unknown (see Part 2 for a description)



		CATEGORY 1 CATEGORY 2			
(1) Number on Plan	(2) Extent, description and situation of land or right to be acquired	(3) Owners or reputed owners	(4) Lessees, tenants, reputed lessees or reputed tenants	(5) Occupiers	(6) Other persons with interests
10/1c	All interests and rights in 48 square metres, or thereabouts, of drain under bridge carrying motorway (London Orbital Motorway (M25)) situated to the south west of Holly Bush Stables and to the north west of Common Meadows, in the Borough of Guildford Appears on Sheet 10	Highways England Company Limited Bridge House 1 Walnut Tree Close Guildford GU1 4LZ	NONE	Highways England Company Limited Bridge House 1 Walnut Tree Close Guildford GU1 4LZ (as highway authority)	Carol Elizabeth Hughesdon 27 Abbey Mews Amesbury Salisbury SP4 7EX (see Part 2 for a description) Gillian Leila Kaile Beech Cottage Wisley Lane Wisley Woking GU23 6QN (see Part 2 for a description) Ronald Stanley Kaile Beech Cottage Wisley Lane Wisley Woking GU23 6QN (see Part 2 for a description) Thames Water Utilities Limited Clearwater Court Vastern Road Reading RG1 8DB (see Part 2 for a description) Unknown (see Part 2 for a description)
10/2	NUMBER NOT USED	NUMBER NOT USED	NUMBER NOT USED	NUMBER NOT USED	NUMBER NOT USED
10/3	All interests and rights in 216 square metres, or thereabouts, of motorway (London Orbital Motorway (M25)) and wooded area situated to the south west of Holly Bush Stables and to the west of Common Meadows, in the Borough of Guildford Appears on Sheet 10	Highways England Company Limited Bridge House 1 Walnut Tree Close Guildford GU1 4LZ (in respect of unregistered highway land)	NONE	Highways England Company Limited Bridge House 1 Walnut Tree Close Guildford GU1 4LZ (as highway authority)	NONE



			CATEGORY 1				
(1) Number on Plan	(2) Extent, description and situation of land or right to be acquired	(3) Owners or reputed owners	(4) Lessees, tenants, reputed lessees or reputed tenants	(5) Occupiers	(6) Other persons with interests		
10/4	All interests and rights in 182 square metres, or thereabouts, of motorway (London Orbital Motorway (M25)) and wooded area situated to the south of Holly Bush Stables and to the west of Common Meadows, in the Borough of Guildford Appears on Sheet 10	Thames Water Utilities Limited Clearwater Court Vastern Road Reading RG1 8DB Highways England Company Limited Bridge House 1 Walnut Tree Close Guildford GU1 4LZ (as highway authority)	NONE	Highways England Company Limited Bridge House 1 Walnut Tree Close Guildford GU1 4LZ (as highway authority)	Unknown (see Part 2 for a description)		
10/5	All interests and rights in 386 square metres, or thereabouts, of motorway (London Orbital Motorway (M25)) and wooded area situated to the south east of Holly Bush Stables and to the west of Common Meadows, in the Borough of Guildford Appears on Sheet 10	Highways England Company Limited Bridge House 1 Walnut Tree Close Guildford GU1 4LZ (in respect of unregistered highway land)	NONE	Highways England Company Limited Bridge House 1 Walnut Tree Close Guildford GU1 4LZ (as highway authority)	NONE		
10/5a	All interests and rights in 75 square metres, or thereabouts, of river, bed and bank (River Way) under bridge carrying motorway (London Orbital Motorway (M25)) situated to the south east of Holly Bush Stables and to the west of Common Meadows, in the Borough of Guildford Appears on Sheet 10	Highways England Company Limited Bridge House 1 Walnut Tree Close Guildford GU1 4LZ (in respect of unregistered highway land)	NONE	Highways England Company Limited Bridge House 1 Walnut Tree Close Guildford GU1 4LZ (as highway authority)	NONE		
10/6	All interests and rights in 64 square metres, or thereabouts, of motorway (London Orbital Motorway (M25)) situated to the south east of Holly Bush Stables and to the west of Common Meadows, in the Borough of Guildford Appears on Sheet 10	Highways England Company Limited Bridge House 1 Walnut Tree Close Guildford GU1 4LZ	NONE	Highways England Company Limited Bridge House 1 Walnut Tree Close Guildford GU1 4LZ (as highway authority)	NONE		



			CATEGORY 1		CATEGORY 2
(1) Number on Plan	(2) Extent, description and situation of land or right to be acquired	(3) Owners or reputed owners	(4) Lessees, tenants, reputed lessees or reputed tenants	(5) Occupiers	(6) Other persons with interests
10/7	All interests and rights in 44 square metres, or thereabouts, of river, bed and banks (River Way) under bridge carrying motorway (London Orbital Motorway (M25)) situated to the south east of Holly Bush Stables and to the west of Common Meadows, in the Borough of Guildford Appears on Sheet 10	The Royal Horticultural Society 80 Vincent Square London SW1P 2PE (excluding mines and minerals) Unknown (in respect of mines and minerals) Highways England Company Limited Bridge House 1 Walnut Tree Close Guildford GU1 4LZ (as highway authority)	NONE	The Royal Horticultural Society 80 Vincent Square London SW1P 2PE The Royal Horticultural Society 80 Vincent Square London SW1P 2PE (in respect of river, bed and banks (River Wey)) Highways England Company Limited Bridge House 1 Walnut Tree Close Guildford GU1 4LZ (as highway authority)	NONE
10/8	All interests and rights in 62 square metres, or thereabouts, of river, bed and bank (River Wey) under bridge carrying motorway (London Orbital Motorway (M25)) situated to the south east of Holly Bush Stables and to the west of Common Meadows, in the Borough of Guildford Appears on Sheet 10	Highways England Company Limited Bridge House 1 Walnut Tree Close Guildford GU1 4LZ (excluding mines and minerals) Unknown (in respect of mines and minerals)	NONE	Highways England Company Limited Bridge House 1 Walnut Tree Close Guildford GU1 4LZ (as highway authority)	The Royal Horticultural Society 80 Vincent Square London SW1P 2PE (see Part 2 for a description)



		CATEGORY 1 CATEGORY 2			
(1)	(2)	(3)	(4)	(5)	(6)
Number on	Extent, description and situation of	Owners or reputed owners	Lessees, tenants, reputed	Occupiers	Other persons with interests
Plan	land or right to be acquired		lessees or reputed tenants		
10/8a	All interests and rights in 47,203 square metres, or thereabouts, of motorway (London Orbital Motorway (M25)), woodland, embankment and footbridge carrying public footpath (FP 7) situated to the south east of Holly Bush Stables and to the north west of Woolger's Wood, in the Borough of Guildford Appears on Sheets 10 and 11	Highways England Company Limited Bridge House 1 Walnut Tree Close Guildford GU1 4LZ (excluding mines and minerals) Unknown (in respect of mines and minerals)	NONE	Surrey County Council c/o Head of Legal Services County Hall Penrhyn Road Kingston upon Thames KT1 2DN (in respect of public footpath (FP 7)) South Eastern Power Networks plc Newington House 237 Southwark Bridge Road London SE1 6NP (in respect of underground electricity distribution cables) Mark Jeremy Orton KPMG LLP One Snowhill Snow Hill Queensway Birmingham B4 6GH (in respect of national roads telecommunications services) (as liquidator to GeneSYS Telecommunications Limited) Nicholas James Timpson KPMG LLP One Snowhill Snow Hill Queensway Birmingham B4 6GH (in respect of national roads telecommunications Limited) Nicholas James Timpson KPMG LLP One Snowhill Snow Hill Queensway Birmingham B4 6GH (in respect of national roads telecommunications services) (as liquidator to GeneSYS Telecommunications Limited) Highways England Company Limited Bridge House 1 Walnut Tree Close Guildford GU1 4LZ (as highway authority)	The Royal Horticultural Society 80 Vincent Square London SW1P 2PE (see Part 2 for a description)



			CATEGORY 1		CATEGORY 2
(1) Number on Plan	(2) Extent, description and situation of land or right to be acquired	(3) Owners or reputed owners	(4) Lessees, tenants, reputed lessees or reputed tenants	(5) Occupiers	(6) Other persons with interests
10/9	All interests and rights in 30 square metres, or thereabouts, of scrubland situated to the south east of Holly Bush Stables and to the west of Common Meadows, in the Borough of Guildford Appears on Sheet 10	The Royal Horticultural Society 80 Vincent Square London SW1P 2PE (excluding mines and minerals) Unknown (in respect of mines and minerals)	NONE	The Royal Horticultural Society 80 Vincent Square London SW1P 2PE	NONE
11/1	Temporary possession and use of 81 square metres, or thereabouts, of wooded area situated to the south west of Buxton Wood and to the north west of Woolger's Wood, in the Borough of Guildford Appears on Sheet 11	The Royal Horticultural Society 80 Vincent Square London SW1P 2PE (excluding mines and minerals) Unknown (in respect of mines and minerals)	NONE	The Royal Horticultural Society 80 Vincent Square London SW1P 2PE	NONE
11/2	Acquisition of rights over and temporary possession and use of 56,210 square metres, or thereabouts, of woodland, grassland, agricultural land, track and drain situated to the south of Buxton Wood and to the north west of Woolger's Wood, in the Borough of Guildford, designated as Common Land Appears on Sheet 11	The Royal Horticultural Society 80 Vincent Square London SW1P 2PE (excluding mines and minerals) Unknown (in respect of mines and minerals)	NONE	The Royal Horticultural Society 80 Vincent Square London SW1P 2PE British Telecommunications plc 81 Newgate Street London EC1A 7AJ (in respect of underground telecommunications cables)	Unknown (see Part 2 for a description) Unknown (see Part 2 for a description)
11/2a	All interests and rights in 56 square metres, or thereabouts, of woodland situated to the south west of Buxton Wood and to the north west of Woolger's Wood, in the Borough of Guildford Appears on Sheet 11	The Royal Horticultural Society 80 Vincent Square London SW1P 2PE (excluding mines and minerals) Unknown (in respect of mines and minerals)	NONE	The Royal Horticultural Society 80 Vincent Square London SW1P 2PE	NONE



			CATEGORY 1		CATEGORY 2
(1) Number on Plan	(2) Extent, description and situation of land or right to be acquired	(3) Owners or reputed owners	(4) Lessees, tenants, reputed lessees or reputed tenants	(5) Occupiers	(6) Other persons with interests
11/3	Acquisition of rights over and temporary possession and use of 4,428 square metres, or thereabouts, of agricultural land situated to the south of Buxton Wood and to the north west of Woolger's Wood, in the Borough of Guildford, designated as Common Land Appears on Sheet 11	The Royal Horticultural Society 80 Vincent Square London SW1P 2PE (excluding mines and minerals) Unknown (in respect of mines and minerals)	NONE	The Royal Horticultural Society 80 Vincent Square London SW1P 2PE	Unknown (see Part 2 for a description) Unknown (see Part 2 for a description)
11/3a	All interests and rights in 5,333 square metres, or thereabouts, of woodland, agricultural land and track situated to the south of Buxton Wood and to the north west of Woolger's Wood, in the Borough of Guildford, designated as Common Land Appears on Sheet 11	The Royal Horticultural Society 80 Vincent Square London SW1P 2PE (excluding mines and minerals) Unknown (in respect of mines and minerals)	NONE	The Royal Horticultural Society 80 Vincent Square London SW1P 2PE	Unknown (see Part 2 for a description) Unknown (see Part 2 for a description)
11/4	Acquisition of rights over and temporary possession and use of 31,453 square metres, or thereabouts, of grassland, track and woodland situated to the south of Buxton Wood and to the north west of Woolger's Wood, in the Borough of Guildford, designated as Common Land Appears on Sheets 11 and 27	The Royal Horticultural Society 80 Vincent Square London SW1P 2PE (excluding mines and minerals) Unknown (in respect of mines and minerals)	NONE	The Royal Horticultural Society 80 Vincent Square London SW1P 2PE South Eastern Power Networks plc Newington House 237 Southwark Bridge Road London SE1 6NP (in respect of underground electricity distribution cables)	Unknown (see Part 2 for a description) Unknown (see Part 2 for a description)
11/4a	All interests and rights in 388 square metres, or thereabouts, of grassland situated to the south of Buxton Wood and to the north west of Woolger's Wood, in the Borough of Guildford, designated as Common Land Appears on Sheet 11	The Royal Horticultural Society 80 Vincent Square London SW1P 2PE (excluding mines and minerals) Unknown (in respect of mines and minerals)	NONE	The Royal Horticultural Society 80 Vincent Square London SW1P 2PE South Eastern Power Networks plc Newington House 237 Southwark Bridge Road London SE1 6NP (in respect of underground electricity distribution cables)	Unknown (see Part 2 for a description) Unknown (see Part 2 for a description)





	CATEGORY 1			CATEGORY 2	
(1) Number on Plan	(2) Extent, description and situation of land or right to be acquired	(3) Owners or reputed owners	(4) Lessees, tenants, reputed lessees or reputed tenants	(5) Occupiers	(6) Other persons with interests
11/5	NUMBER NOT USED	NUMBER NOT USED	NUMBER NOT USED	NUMBER NOT USED	NUMBER NOT USED
11/6	Acquisition of rights over and temporary possession and use of 170 square metres, or thereabouts, of wooded area situated to the south east of Buxton Wood and to the north west of Woolger's Wood, in the Borough of Guildford, designated as Common Land Appears on Sheet 11	The Royal Horticultural Society 80 Vincent Square London SW1P 2PE (excluding mines and minerals) Unknown (in respect of mines and minerals)	NONE	The Royal Horticultural Society 80 Vincent Square London SW1P 2PE South Eastern Power Networks plc Newington House 237 Southwark Bridge Road London SE1 6NP (in respect of underground electricity distribution cables)	Unknown (see Part 2 for a description) Unknown (see Part 2 for a description)



			CATEGORY 1		CATEGORY 2
(1) Number on Plan	(2) Extent, description and situation of land or right to be acquired	(3) Owners or reputed owners	(4) Lessees, tenants, reputed lessees or reputed tenants	(5) Occupiers	(6) Other persons with interests
11/7	All interests and rights in 301 square metres, or thereabouts, of motorway (London Orbital Motorway (M25)) situated to the south east of Buxton Wood and to the north of Woolger's Wood, in the Borough of Guildford Appears on Sheet 11	Ronald George Alderson Park Barn Farm Wisley Common Woking GU23 6QS Highways England Company Limited Bridge House 1 Walnut Tree Close Guildford GU1 4LZ (as highway authority)	NONE	South Eastern Power Networks plc Newington House 237 Southwark Bridge Road London SE1 6NP (in respect of underground electricity distribution cables) Mark Jeremy Orton KPMG LLP One Snowhill Snow Hill Queensway Birmingham B4 6GH (in respect of national roads telecommunications services) (as liquidator to GeneSYS Telecommunications Limited) Nicholas James Timpson KPMG LLP One Snowhill Snow Hill Queensway Birmingham B4 6GH (in respect of national roads telecommunications services) (as liquidator to GeneSYS Telecommunications Limited) Highways England Company Limited Bridge House 1 Walnut Tree Close Guildford GU1 4LZ (as highway authority)	Dudley Building Society 7 Harbour Buildings Waterfront West Dudley Road Brierley Hill DY5 1LN (as mortgagee to Ronald George Alderson in respect of a legal charge dated 11 September 2017 registered under title SY178627) Unknown (see Part 2 for a description) Avia Willment c/o Paris Smith LLP 1 London Road Southampton SO15 2AE (see Part 2 for a description) Brigit Sarah Willment c/o Paris Smith LLP 1 London Road Southampton SO15 2AE (see Part 2 for a description) James Jonas Willment c/o Paris Smith LLP 1 London Road Southampton SO15 2AE (see Part 2 for a description) James Jonas Willment c/o Paris Smith LLP 1 London Road Southampton SO15 2AE (see Part 2 for a description)



			CATEGORY 1		CATEGORY 2
(1) Number on Plan	(2) Extent, description and situation of land or right to be acquired	(3) Owners or reputed owners	(4) Lessees, tenants, reputed lessees or reputed tenants	(5) Occupiers	(6) Other persons with interests
11/8	All interests and rights in 39 square metres, or thereabouts, of agricultural land situated to the south east of Buxton Wood and to the north of Woolger's Wood, in the Borough of Guildford, designated as Common Land Appears on Sheet 11	Ronald George Alderson Park Barn Farm Wisley Common Woking GU23 6QS	NONE	Charlotte Alderson Park Barn Farm Wisley Common Woking GU23 6QS Helen Jennifer Alderson Park Barn Farm Wisley Common Woking GU23 6QS Neil Alderson Park Barn Farm Wisley Common Woking GU23 6QS Ronald George Alderson Park Barn Farm Wisley Common Woking GU23 6QS Jacqueline Varley Park Barn Farm Wisley Common Woking GU23 6QS	Dudley Building Society 7 Harbour Buildings Waterfront West Dudley Road Brierley Hill DY5 1LN (as mortgagee to Ronald George Alderson in respect of a legal charge dated 11 September 2017 registered under title SY178627) Unknown (see Part 2 for a description) Avia Willment c/o Paris Smith LLP 1 London Road Southampton SO15 2AE (see Part 2 for a description) Brigit Sarah Willment c/o Paris Smith LLP 1 London Road Southampton SO15 2AE (see Part 2 for a description) James Jonas Willment c/o Paris Smith LLP 1 London Road Southampton SO15 2AE (see Part 2 for a description) James Jonas Willment c/o Paris Smith LLP 1 London Road Southampton SO15 2AE (see Part 2 for a description)



			CATEGORY 1		CATEGORY 2
(1) Number on Plan	(2) Extent, description and situation of land or right to be acquired	(3) Owners or reputed owners	(4) Lessees, tenants, reputed lessees or reputed tenants	(5) Occupiers	(6) Other persons with interests
11/8a	All interests and rights in 11 square metres, or thereabouts, of scrubland situated to the south east of Buxton Wood and to the north of Woolger's Wood, in the Borough of Guildford, designated as Open Space Appears on Sheet 11	Ronald George Alderson Park Barn Farm Wisley Common Woking GU23 6QS	NONE	Charlotte Alderson Park Barn Farm Wisley Common Woking GU23 6QS Helen Jennifer Alderson Park Barn Farm Wisley Common Woking GU23 6QS Neil Alderson Park Barn Farm Wisley Common Woking GU23 6QS Ronald George Alderson Park Barn Farm Wisley Common Woking GU23 6QS Ronald George Alderson Park Barn Farm Wisley Common Woking GU23 6QS Jacqueline Varley Park Barn Farm Wisley Common Woking GU23 6QS British Telecommunications plc 81 Newgate Street London EC1A 7AJ (in respect of underground telecommunications cables)	Dudley Building Society 7 Harbour Buildings Waterfront West Dudley Road Brierley Hill DY5 1LN (as mortgagee to Ronald George Alderson in respect of a legal charge dated 11 September 2017 registered under title SY178627) Unknown (see Part 2 for a description) Avia Willment c/o Paris Smith LLP 1 London Road Southampton SO15 2AE (see Part 2 for a description) Brigit Sarah Willment c/o Paris Smith LLP 1 London Road Southampton SO15 2AE (see Part 2 for a description) James Jonas Willment c/o Paris Smith LLP 1 London Road Southampton SO15 2AE (see Part 2 for a description) James Jonas Willment c/o Paris Smith LLP 1 London Road Southampton SO15 2AE (see Part 2 for a description)



			CATEGORY 1		CATEGORY 2
(1) Number on Plan	(2) Extent, description and situation of land or right to be acquired	(3) Owners or reputed owners	(4) Lessees, tenants, reputed lessees or reputed tenants	(5) Occupiers	(6) Other persons with interests
11/9	Temporary possession and use of 18 square metres, or thereabouts, of agricultural land situated to the south east of Buxton Wood and to the north of Woolger's Wood, in the Borough of Guildford, designated as Common Land Appears on Sheet 11	Ronald George Alderson Park Barn Farm Wisley Common Woking GU23 6QS	NONE	Charlotte Alderson Park Barn Farm Wisley Common Woking GU23 6QS Helen Jennifer Alderson Park Barn Farm Wisley Common Woking GU23 6QS Neil Alderson Park Barn Farm Wisley Common Woking GU23 6QS Ronald George Alderson Park Barn Farm Wisley Common Woking GU23 6QS Ronald George Alderson Park Barn Farm Wisley Common Woking GU23 6QS Jacqueline Varley Park Barn Farm Wisley Common Woking GU23 6QS British Telecommunications plc 81 Newgate Street London EC1A 7AJ (in respect of underground telecommunications cables)	Dudley Building Society 7 Harbour Buildings Waterfront West Dudley Road Brierley Hill DY5 1LN (as mortgagee to Ronald George Alderson in respect of a legal charge dated 11 September 2017 registered under title SY178627) Unknown (see Part 2 for a description) Avia Willment c/o Paris Smith LLP 1 London Road Southampton SO15 2AE (see Part 2 for a description) Brigit Sarah Willment c/o Paris Smith LLP 1 London Road Southampton SO15 2AE (see Part 2 for a description) James Jonas Willment c/o Paris Smith LLP 1 London Road Southampton SO15 2AE (see Part 2 for a description) James Jonas Willment c/o Paris Smith LLP 1 London Road Southampton SO15 2AE (see Part 2 for a description)



			CATEGORY 1		CATEGORY 2
(1) Number on Plan	(2) Extent, description and situation of land or right to be acquired	(3) Owners or reputed owners	(4) Lessees, tenants, reputed lessees or reputed tenants	(5) Occupiers	(6) Other persons with interests
11/9a	Temporary possession and use of 18 square metres, or thereabouts, of scrubland situated to the south east of Buxton Wood and to the north of Woolger's Wood, in the Borough of Guildford, designated as Open Space Appears on Sheet 11	Ronald George Alderson Park Barn Farm Wisley Common Woking GU23 6QS	NONE	Charlotte Alderson Park Barn Farm Wisley Common Woking GU23 6QS Helen Jennifer Alderson Park Barn Farm Wisley Common Woking GU23 6QS Neil Alderson Park Barn Farm Wisley Common Woking GU23 6QS Ronald George Alderson Park Barn Farm Wisley Common Woking GU23 6QS Ronald George Alderson Park Barn Farm Wisley Common Woking GU23 6QS Jacqueline Varley Park Barn Farm Wisley Common Woking GU23 6QS British Telecommunications plc 81 Newgate Street London EC1A 7AJ (in respect of underground telecommunications cables)	Dudley Building Society 7 Harbour Buildings Waterfront West Dudley Road Brierley Hill DY5 1LN (as mortgagee to Ronald George Alderson in respect of a legal charge dated 11 September 2017 registered under title SY178627) Unknown (see Part 2 for a description) Avia Willment c/o Paris Smith LLP 1 London Road Southampton SO15 2AE (see Part 2 for a description) Brigit Sarah Willment c/o Paris Smith LLP 1 London Road Southampton SO15 2AE (see Part 2 for a description) James Jonas Willment c/o Paris Smith LLP 1 London Road Southampton SO15 2AE (see Part 2 for a description) James Jonas Willment c/o Paris Smith LLP 1 London Road Southampton SO15 2AE (see Part 2 for a description)



			CATEGORY 1		CATEGORY 2
(1) Number on Plan	(2) Extent, description and situation of land or right to be acquired	(3) Owners or reputed owners	(4) Lessees, tenants, reputed lessees or reputed tenants	(5) Occupiers	(6) Other persons with interests
11/10	Temporary possession and use of 10 square metres, or thereabouts, of wooded area situated to the south east of Buxton Wood and to the north of Woolger's Wood, in the Borough of Guildford, designated as Common Land Appears on Sheet 11	Highways England Company Limited Bridge House 1 Walnut Tree Close Guildford GU1 4LZ	NONE	Highways England Company Limited Bridge House 1 Walnut Tree Close Guildford GU1 4LZ British Telecommunications plc 81 Newgate Street London EC1A 7AJ (in respect of underground telecommunications cables) Mark Jeremy Orton KPMG LLP One Snowhill Snow Hill Queensway Birmingham B4 6GH (in respect of national roads telecommunications services) (as liquidator to GeneSYS Telecommunications Limited) Nicholas James Timpson KPMG LLP One Snowhill Snow Hill Queensway Birmingham B4 6GH (in respect of national roads telecommunications services) (as liquidator to GeneSYS Telecommunications services) (as liquidator to GeneSYS Telecommunications Limited)	Unknown (see Part 2 for a description)



		CATEGORY 1 CATEGORY 2			
(1) Number on Plan	(2) Extent, description and situation of land or right to be acquired	(3) Owners or reputed owners	(4) Lessees, tenants, reputed lessees or reputed tenants	(5) Occupiers	(6) Other persons with interests
11/10a	Temporary possession and use of 19 square metres, or thereabouts, of wooded area situated to the south east of Buxton Wood and to the north of Woolger's Wood, in the Borough of Guildford, designated as Open Space Appears on Sheet 11	Highways England Company Limited Bridge House 1 Walnut Tree Close Guildford GU1 4LZ	NONE	Highways England Company Limited Bridge House 1 Walnut Tree Close Guildford GU1 4LZ British Telecommunications plc 81 Newgate Street London EC1A 7AJ (in respect of underground telecommunications cables) Mark Jeremy Orton KPMG LLP One Snowhill Snow Hill Queensway Birmingham B4 6GH (in respect of national roads telecommunications services) (as liquidator to GeneSYS Telecommunications Limited) Nicholas James Timpson KPMG LLP One Snowhill Snow Hill Queensway Birmingham B4 6GH (in respect of national roads telecommunications services) (as liquidator to GeneSYS Telecommunications services) (as liquidator to GeneSYS Telecommunications services)	Unknown (see Part 2 for a description)





			CATEGORY 1		CATEGORY 2
(1)	(2)	(3)	(4)	(5)	(6)
	Extent, description and situation of	Owners or reputed owners	Lessees, tenants, reputed	Occupiers	Other persons with interests
Plan 11/11	Temporary possession and use of 116 square metres, or thereabouts, of grassland and wooded area situated to the south east of Buxton Wood and to the north of Woolger's Wood, in the Borough of Guildford, designated as Common Land Appears on Sheet 11	Surrey County Council c/o Head of Legal Services County Hall Penrhyn Road Kingston upon Thames KT1 2DN	Surrey Wildlife Trust School Lane Pirbright Woking GU24 0JN (as reputed leaseholder)	Surrey Wildlife Trust School Lane Pirbright Woking GU24 0JN British Telecommunications plc 81 Newgate Street London	Unknown (see Part 2 for a description)
				EC1A 7AJ (in respect of underground telecommunications cables)	



			CATEGORY 1		CATEGORY 2
(1) Number on Plan	(2) Extent, description and situation of land or right to be acquired	(3) Owners or reputed owners	(4) Lessees, tenants, reputed lessees or reputed tenants	(5) Occupiers	(6) Other persons with interests
11/12	All interests and rights in 40 square metres, or thereabouts, of woodland situated to the south east of Buxton Wood and to the north of Woolger's Wood, in the Borough of Guildford, designated as a Site of Special Scientific Interest Appears on Sheet 11	Ronald George Alderson Park Barn Farm Wisley Common Woking GU23 6QS	NONE	Charlotte Alderson Park Barn Farm Wisley Common Woking GU23 6QS Helen Jennifer Alderson Park Barn Farm Wisley Common Woking GU23 6QS Neil Alderson Park Barn Farm Wisley Common Woking GU23 6QS Ronald George Alderson Park Barn Farm Wisley Common Woking GU23 6QS Ronald George Alderson Park Barn Farm Wisley Common Woking GU23 6QS Jacqueline Varley Park Barn Farm Wisley Common Woking GU23 6QS South Eastern Power Networks plc Newington House 237 Southwark Bridge Road London SE1 6NP (in respect of underground electricity distribution cables)	Dudley Building Society 7 Harbour Buildings Waterfront West Dudley Road Brierley Hill DY5 1LN (as mortgagee to Ronald George Alderson in respect of a legal charge dated 11 September 2017 registered under title SY178627) Unknown (see Part 2 for a description) Avia Willment c/o Paris Smith LLP 1 London Road Southampton SO15 2AE (see Part 2 for a description) Brigit Sarah Willment c/o Paris Smith LLP 1 London Road Southampton SO15 2AE (see Part 2 for a description) James Jonas Willment c/o Paris Smith LLP 1 London Road Southampton SO15 2AE (see Part 2 for a description) James Jonas Willment c/o Paris Smith LLP 1 London Road Southampton SO15 2AE (see Part 2 for a description)
11/13	NUMBER NOT USED	NUMBER NOT USED	NUMBER NOT USED	NUMBER NOT USED	NUMBER NOT USED



			CATEGORY 1		CATEGORY 2
(1) Number on Plan	(2) Extent, description and situation of land or right to be acquired	(3) Owners or reputed owners	(4) Lessees, tenants, reputed lessees or reputed tenants	(5) Occupiers	(6) Other persons with interests
11/14	Acquisition of rights over and temporary possession and use of 231 square metres, or thereabouts, of woodland, track and public bridleway (BW 8) situated to the south east of Buxton Wood and to the north of Woolger's Wood, in the Borough of Guildford, designated as a Site of Special Scientific Interest Appears on Sheet 11	Ronald George Alderson Park Barn Farm Wisley Common Woking GU23 6QS	NONE	Charlotte Alderson Park Barn Farm Wisley Common Woking GU23 6QS Helen Jennifer Alderson Park Barn Farm Wisley Common Woking GU23 6QS Neil Alderson Park Barn Farm Wisley Common Woking GU23 6QS Ronald George Alderson Park Barn Farm Wisley Common Woking GU23 6QS Ronald George Alderson Park Barn Farm Wisley Common Woking GU23 6QS Jacqueline Varley Park Barn Farm Wisley Common Woking GU23 6QS South Eastern Power Networks plc Newington House 237 Southwark Bridge Road London SE1 6NP (in respect of underground electricity distribution cables) Surrey County Council c/o Head of Legal Services County Hall Penrhyn Road Kingston upon Thames KT1 2DN (in respect of public bridleway (BW 8))	Dudley Building Society 7 Harbour Buildings Waterfront West Dudley Road Brierley Hill DY5 1LN (as mortgagee to Ronald George Alderson in respect of a legal charge dated 11 September 2017 registered under title SY178627) Unknown (see Part 2 for a description) Avia Willment c/o Paris Smith LLP 1 London Road Southampton SO15 2AE (see Part 2 for a description) Brigit Sarah Willment c/o Paris Smith LLP 1 London Road Southampton SO15 2AE (see Part 2 for a description) James Jonas Willment c/o Paris Smith LLP 1 London Road Southampton SO15 2AE (see Part 2 for a description) James Jonas Willment c/o Paris Smith LLP 1 London Road Southampton SO15 2AE (see Part 2 for a description)



			CATEGORY 1		CATEGORY 2
(1) Number on Plan	(2) Extent, description and situation of land or right to be acquired	(3) Owners or reputed owners	(4) Lessees, tenants, reputed lessees or reputed tenants	(5) Occupiers	(6) Other persons with interests
11/14a	Acquisition of rights over and temporary possession and use of 50 square metres, or thereabouts, of woodland and private track situated to the south east of Buxton Wood and to the north of Woolger's Wood, in the Borough of Guildford, designated as a Site of Special Scientific Interest Appears on Sheet 11	Ronald George Alderson Park Barn Farm Wisley Common Woking GU23 6QS	NONE	Charlotte Alderson Park Barn Farm Wisley Common Woking GU23 6QS Helen Jennifer Alderson Park Barn Farm Wisley Common Woking GU23 6QS Neil Alderson Park Barn Farm Wisley Common Woking GU23 6QS Ronald George Alderson Park Barn Farm Wisley Common Woking GU23 6QS Ronald George Alderson Park Barn Farm Wisley Common Woking GU23 6QS Jacqueline Varley Park Barn Farm Wisley Common Woking GU23 6QS South Eastern Power Networks plc Newington House 237 Southwark Bridge Road London SE1 6NP (in respect of underground electricity distribution cables)	Dudley Building Society 7 Harbour Buildings Waterfront West Dudley Road Brierley Hill DY5 1LN (as mortgagee to Ronald George Alderson in respect of a legal charge dated 11 September 2017 registered under title SY178627) Unknown (see Part 2 for a description) Avia Willment c/o Paris Smith LLP 1 London Road Southampton SO15 2AE (see Part 2 for a description) Brigit Sarah Willment c/o Paris Smith LLP 1 London Road Southampton SO15 2AE (see Part 2 for a description) James Jonas Willment c/o Paris Smith LLP 1 London Road Southampton SO15 2AE (see Part 2 for a description) James Jonas Willment c/o Paris Smith LLP 1 London Road Southampton SO15 2AE (see Part 2 for a description)
11/15	NUMBER NOT USED	NUMBER NOT USED	NUMBER NOT USED	NUMBER NOT USED	NUMBER NOT USED





			CATEGORY 1		CATEGORY 2
(1) Number on Plan	(2) Extent, description and situation of land or right to be acquired	(3) Owners or reputed owners	(4) Lessees, tenants, reputed lessees or reputed tenants	(5) Occupiers	(6) Other persons with interests
11/16	All interests and rights in 4,481 square metres, or thereabouts, of wooded area, track and public bridleway (BW 8) situated to the east of Buxton Wood and to the north of Woolger's Wood, in the Borough of Guildford Appears on Sheets 11 and 27	The Royal Horticultural Society 80 Vincent Square London SW1P 2PE (excluding mines and minerals) Unknown (in respect of mines and minerals)	NONE	The Royal Horticultural Society 80 Vincent Square London SW1P 2PE Surrey County Council c/o Head of Legal Services County Hall Penrhyn Road Kingston upon Thames KT1 2DN (in respect of public bridleway (BW 8))	NONE



			CATEGORY 1		CATEGORY 2
(1) Number on Plan	(2) Extent, description and situation of land or right to be acquired	(3) Owners or reputed owners	(4) Lessees, tenants, reputed lessees or reputed tenants	(5) Occupiers	(6) Other persons with interests
11/17	All interests and rights in 34,961 square metres, or thereabouts, of grassland, woodland and drain situated to the north of Buxton Wood and to the west of Foxwarren Park, in the Borough of Guildford Appears on Sheet 27	Ronald George Alderson Park Barn Farm Wisley Common Woking GU23 6QS	NONE	Charlotte Alderson Park Barn Farm Wisley Common Woking GU23 6QS Helen Jennifer Alderson Park Barn Farm Wisley Common Woking GU23 6QS Neil Alderson Park Barn Farm Wisley Common Woking GU23 6QS Ronald George Alderson Park Barn Farm Wisley Common Woking GU23 6QS Ronald George Alderson Park Barn Farm Wisley Common Woking GU23 6QS Jacqueline Varley Park Barn Farm Wisley Common Woking GU23 6QS	Dudley Building Society 7 Harbour Buildings Waterfront West Dudley Road Brierley Hill DY5 1LN (as mortgagee to Ronald George Alderson in respect of a legal charge dated 11 September 2017 registered under title SY178627) Unknown (see Part 2 for a description) Avia Willment c/o Paris Smith LLP 1 London Road Southampton SO15 2AE (see Part 2 for a description) Brigit Sarah Willment c/o Paris Smith LLP 1 London Road Southampton SO15 2AE (see Part 2 for a description) James Jonas Willment c/o Paris Smith LLP 1 London Road Southampton SO15 2AE (see Part 2 for a description) James Jonas Willment c/o Paris Smith LLP 1 London Road Southampton SO15 2AE (see Part 2 for a description)



			CATEGORY 1		CATEGORY 2
(1) Number on Plan	(2) Extent, description and situation of land or right to be acquired	(3) Owners or reputed owners	(4) Lessees, tenants, reputed lessees or reputed tenants	(5) Occupiers	(6) Other persons with interests
11/17a	All interests and rights in 11,125 square metres, or thereabouts, of grassland, woodland and drain situated to the north of Buxton Wood and to the west of Foxwarren Park, in the Borough of Guildford Appears on Sheet 27	Ronald George Alderson Park Barn Farm Wisley Common Woking GU23 6QS	NONE	Charlotte Alderson Park Barn Farm Wisley Common Woking GU23 6QS Helen Jennifer Alderson Park Barn Farm Wisley Common Woking GU23 6QS Neil Alderson Park Barn Farm Wisley Common Woking GU23 6QS Ronald George Alderson Park Barn Farm Wisley Common Woking GU23 6QS Jacqueline Varley Park Barn Farm Wisley Common Woking GU23 6QS Jacqueline Varley Park Barn Farm Wisley Common Woking GU23 6QS	Dudley Building Society 7 Harbour Buildings Waterfront West Dudley Road Brierley Hill DY5 1LN (as mortgagee to Ronald George Alderson in respect of a legal charge dated 11 September 2017 registered under title SY178627) Unknown (see Part 2 for a description) Avia Willment c/o Paris Smith LLP 1 London Road Southampton SO15 2AE (see Part 2 for a description) Brigit Sarah Willment c/o Paris Smith LLP 1 London Road Southampton SO15 2AE (see Part 2 for a description) James Jonas Willment c/o Paris Smith LLP 1 London Road Southampton SO15 2AE (see Part 2 for a description) James Jonas Willment c/o Paris Smith LLP 1 London Road Southampton SO15 2AE (see Part 2 for a description)



			CATEGORY 1		CATEGORY 2
(1) Number on Plan	(2) Extent, description and situation of land or right to be acquired	(3) Owners or reputed owners	(4) Lessees, tenants, reputed lessees or reputed tenants	(5) Occupiers	(6) Other persons with interests
11/17b	All interests and rights in 3,000 square metres, or thereabouts, of grassland situated to the north of Buxton Wood and to the west of Foxwarren Park, in the Borough of Guildford Appears on Sheet 27	Ronald George Alderson Park Barn Farm Wisley Common Woking GU23 6QS	NONE	Charlotte Alderson Park Barn Farm Wisley Common Woking GU23 6QS Helen Jennifer Alderson Park Barn Farm Wisley Common Woking GU23 6QS Neil Alderson Park Barn Farm Wisley Common Woking GU23 6QS Ronald George Alderson Park Barn Farm Wisley Common Woking GU23 6QS Jacqueline Varley Park Barn Farm Wisley Common Woking GU23 6QS Jacqueline Varley Park Barn Farm Wisley Common Woking GU23 6QS	Dudley Building Society 7 Harbour Buildings Waterfront West Dudley Road Brierley Hill DY5 1LN (as mortgagee to Ronald George Alderson in respect of a legal charge dated 11 September 2017 registered under title SY178627) Unknown (see Part 2 for a description) Avia Willment c/o Paris Smith LLP 1 London Road Southampton SO15 2AE (see Part 2 for a description) Brigit Sarah Willment c/o Paris Smith LLP 1 London Road Southampton SO15 2AE (see Part 2 for a description) James Jonas Willment c/o Paris Smith LLP 1 London Road Southampton SO15 2AE (see Part 2 for a description) James Jonas Willment c/o Paris Smith LLP 1 London Road Southampton SO15 2AE (see Part 2 for a description)



			CATEGORY 1		CATEGORY 2
(1) Number on Plan	(2) Extent, description and situation of land or right to be acquired	(3) Owners or reputed owners	(4) Lessees, tenants, reputed lessees or reputed tenants	(5) Occupiers	(6) Other persons with interests
11/17c	All interests and rights in 973 square metres, or thereabouts, of woodland, track and public bridleway (BW 8) situated to the north east of Buxton Wood and to the west of Foxwarren Park, in the Borough of Guildford Appears on Sheet 27	Ronald George Alderson Park Barn Farm Wisley Common Woking GU23 6QS	NONE	Charlotte Alderson Park Barn Farm Wisley Common Woking GU23 6QS Helen Jennifer Alderson Park Barn Farm Wisley Common Woking GU23 6QS Neil Alderson Park Barn Farm Wisley Common Woking GU23 6QS Ronald George Alderson Park Barn Farm Wisley Common Woking GU23 6QS Ronald George Alderson Park Barn Farm Wisley Common Woking GU23 6QS Jacqueline Varley Park Barn Farm Wisley Common Woking GU23 6QS Surrey County Council c/o Head of Legal Services County Hall Penrhyn Road Kingston upon Thames KT1 2DN (in respect of public bridleway (BW 8))	Dudley Building Society 7 Harbour Buildings Waterfront West Dudley Road Brierley Hill DY5 1LN (as mortgagee to Ronald George Alderson in respect of a legal charge dated 11 September 2017 registered under title SY178627) Unknown (see Part 2 for a description) Avia Willment c/o Paris Smith LLP 1 London Road Southampton SO15 2AE (see Part 2 for a description) Brigit Sarah Willment c/o Paris Smith LLP 1 London Road Southampton SO15 2AE (see Part 2 for a description) James Jonas Willment c/o Paris Smith LLP 1 London Road Southampton SO15 2AE (see Part 2 for a description) James Jonas Willment c/o Paris Smith LLP 1 London Road Southampton SO15 2AE (see Part 2 for a description)



			CATEGORY 1		CATEGORY 2
(1) Number on Plan	(2) Extent, description and situation of land or right to be acquired	(3) Owners or reputed owners	(4) Lessees, tenants, reputed lessees or reputed tenants	(5) Occupiers	(6) Other persons with interests
11/17d	All interests and rights in 18,992 square metres, or thereabouts, of grassland and woodland situated to the south east of Park Barn Farm and to the west of Foxwarren Park, in the Borough of Guildford Appears on Sheets 27 and 28	Ronald George Alderson Park Barn Farm Wisley Common Woking GU23 6QS	NONE	Charlotte Alderson Park Barn Farm Wisley Common Woking GU23 6QS Helen Jennifer Alderson Park Barn Farm Wisley Common Woking GU23 6QS Neil Alderson Park Barn Farm Wisley Common Woking GU23 6QS Ronald George Alderson Park Barn Farm Wisley Common Woking GU23 6QS Jacqueline Varley Park Barn Farm Wisley Common Woking GU23 6QS	Dudley Building Society 7 Harbour Buildings Waterfront West Dudley Road Brierley Hill DY5 1LN (as mortgagee to Ronald George Alderson in respect of a legal charge dated 11 September 2017 registered under title SY178627) Unknown (see Part 2 for a description) Avia Willment c/o Paris Smith LLP 1 London Road Southampton SO15 2AE (see Part 2 for a description) Brigit Sarah Willment c/o Paris Smith LLP 1 London Road Southampton SO15 2AE (see Part 2 for a description) James Jonas Willment c/o Paris Smith LLP 1 London Road Southampton SO15 2AE (see Part 2 for a description) James Jonas Willment c/o Paris Smith LLP 1 London Road Southampton SO15 2AE (see Part 2 for a description)



			CATEGORY 1		CATEGORY 2
(1) Number on Plan	(2) Extent, description and situation of land or right to be acquired	(3) Owners or reputed owners	(4) Lessees, tenants, reputed lessees or reputed tenants	(5) Occupiers	(6) Other persons with interests
11/17e	All interests and rights in 15,644 square metres, or thereabouts, of grassland situated to the south east of Park Barn Farm and to the west of Foxwarren Park, in the Borough of Guildford Appears on Sheets 27 and 28	Ronald George Alderson Park Barn Farm Wisley Common Woking GU23 6QS	NONE	Charlotte Alderson Park Barn Farm Wisley Common Woking GU23 6QS Helen Jennifer Alderson Park Barn Farm Wisley Common Woking GU23 6QS Neil Alderson Park Barn Farm Wisley Common Woking GU23 6QS Ronald George Alderson Park Barn Farm Wisley Common Woking GU23 6QS Ronald George Alderson Park Barn Farm Wisley Common Woking GU23 6QS Jacqueline Varley Park Barn Farm Wisley Common Woking GU23 6QS	Dudley Building Society 7 Harbour Buildings Waterfront West Dudley Road Brierley Hill DY5 1LN (as mortgagee to Ronald George Alderson in respect of a legal charge dated 11 September 2017 registered under title SY178627) Unknown (see Part 2 for a description) Avia Willment c/o Paris Smith LLP 1 London Road Southampton SO15 2AE (see Part 2 for a description) Brigit Sarah Willment c/o Paris Smith LLP 1 London Road Southampton SO15 2AE (see Part 2 for a description) James Jonas Willment c/o Paris Smith LLP 1 London Road Southampton SO15 2AE (see Part 2 for a description) James Jonas Willment c/o Paris Smith LLP 1 London Road Southampton SO15 2AE (see Part 2 for a description)



			CATEGORY 1		CATEGORY 2
(1) Number on Plan	(2) Extent, description and situation of land or right to be acquired	(3) Owners or reputed owners	(4) Lessees, tenants, reputed lessees or reputed tenants	(5) Occupiers	(6) Other persons with interests
11/17f	All interests and rights in 36,699 square metres, or thereabouts, of grassland situated to the north east of Birchmere Scout Camp Site and to the west of Foxwarren Park, in the Borough of Guildford Appears on Sheets 27 and 28	Ronald George Alderson Park Barn Farm Wisley Common Woking GU23 6QS	NONE	Charlotte Alderson Park Barn Farm Wisley Common Woking GU23 6QS Helen Jennifer Alderson Park Barn Farm Wisley Common Woking GU23 6QS Neil Alderson Park Barn Farm Wisley Common Woking GU23 6QS Ronald George Alderson Park Barn Farm Wisley Common Woking GU23 6QS Ronald George Alderson Park Barn Farm Wisley Common Woking GU23 6QS Jacqueline Varley Park Barn Farm Wisley Common Woking GU23 6QS	Dudley Building Society 7 Harbour Buildings Waterfront West Dudley Road Brierley Hill DY5 1LN (as mortgagee to Ronald George Alderson in respect of a legal charge dated 11 September 2017 registered under title SY178627) Unknown (see Part 2 for a description) Avia Willment c/o Paris Smith LLP 1 London Road Southampton SO15 2AE (see Part 2 for a description) Brigit Sarah Willment c/o Paris Smith LLP 1 London Road Southampton SO15 2AE (see Part 2 for a description) James Jonas Willment c/o Paris Smith LLP 1 London Road Southampton SO15 2AE (see Part 2 for a description) James Jonas Willment c/o Paris Smith LLP 1 London Road Southampton SO15 2AE (see Part 2 for a description)



			CATEGORY 1		CATEGORY 2
(1) Number on Plan	(2) Extent, description and situation of land or right to be acquired	(3) Owners or reputed owners	(4) Lessees, tenants, reputed lessees or reputed tenants	(5) Occupiers	(6) Other persons with interests
11/17g	All interests and rights in 9,049 square metres, or thereabouts, of grassland and hut situated to the north of Birchmere Scout Camp Site Wood and to the south west of Foxwarren Park, in the Borough of Guildford Appears on Sheets 11, 12 and 27	Ronald George Alderson Park Barn Farm Wisley Common Woking GU23 6QS	NONE	Charlotte Alderson Park Barn Farm Wisley Common Woking GU23 6QS Helen Jennifer Alderson Park Barn Farm Wisley Common Woking GU23 6QS Neil Alderson Park Barn Farm Wisley Common Woking GU23 6QS Ronald George Alderson Park Barn Farm Wisley Common Woking GU23 6QS Jacqueline Varley Park Barn Farm Wisley Common Woking GU23 6QS	Dudley Building Society 7 Harbour Buildings Waterfront West Dudley Road Brierley Hill DY5 1LN (as mortgagee to Ronald George Alderson in respect of a legal charge dated 11 September 2017 registered under title SY178627) Unknown (see Part 2 for a description) Avia Willment c/o Paris Smith LLP 1 London Road Southampton SO15 2AE (see Part 2 for a description) Brigit Sarah Willment c/o Paris Smith LLP 1 London Road Southampton SO15 2AE (see Part 2 for a description) James Jonas Willment c/o Paris Smith LLP 1 London Road Southampton SO15 2AE (see Part 2 for a description) James Jonas Willment c/o Paris Smith LLP 1 London Road Southampton SO15 2AE (see Part 2 for a description)



			CATEGORY 1		CATEGORY 2
(1)	(2)	(3)	(4)	(5)	(6)
Number on Plan	Extent, description and situation of land or right to be acquired	Owners or reputed owners	Lessees, tenants, reputed lessees or reputed tenants	Occupiers	Other persons with interests
11/17h	All interests and rights in 3,981 square metres, or thereabouts, of woodland situated to the south of Queen Annes Cottage and to the west of Foxwarren Park, in the Borough of Guildford Appears on Sheets 27 and 28	Ronald George Alderson Park Barn Farm Wisley Common Woking GU23 6QS	NONE NONE	Charlotte Alderson Park Barn Farm Wisley Common Woking GU23 6QS Helen Jennifer Alderson Park Barn Farm Wisley Common Woking GU23 6QS Neil Alderson Park Barn Farm Wisley Common Woking GU23 6QS Ronald George Alderson Park Barn Farm Wisley Common Woking GU23 6QS Jacqueline Varley Park Barn Farm Wisley Common Woking GU23 6QS Jacqueline Varley Park Barn Farm Wisley Common Woking GU23 6QS	Dudley Building Society 7 Harbour Buildings Waterfront West Dudley Road Brierley Hill DY5 1LN (as mortgagee to Ronald George Alderson in respect of a legal charge dated 11 September 2017 registered under title SY171875) Dudley Building Society 7 Harbour Buildings Waterfront West Dudley Road Brierley Hill DY5 1LN (as mortgagee to Ronald George Alderson in respect of a legal charge dated 11 September 2017 registered under title SY178627) Unknown (see Part 2 for a description) Avia Willment c/o Paris Smith LLP 1 London Road Southampton SO15 2AE (see Part 2 for a description) Brigit Sarah Willment c/o Paris Smith LLP 1 London Road Southampton SO15 2AE (see Part 2 for a description) James Jonas Willment c/o Paris Smith LLP 1 London Road Southampton SO15 2AE (see Part 2 for a description)



			CATEGORY 1		CATEGORY 2
(1) Number on Plan	(2) Extent, description and situation of land or right to be acquired	(3) Owners or reputed owners	(4) Lessees, tenants, reputed lessees or reputed tenants	(5) Occupiers	(6) Other persons with interests
11/17i	All interests and rights in 25,417 square metres, or thereabouts, of woodland situated to the north east of Birchmere Scout Camp Site and to the south west of Foxwarren Park, in the Borough of Guildford Appears on Sheet 28	Ronald George Alderson Park Barn Farm Wisley Common Woking GU23 6QS	NONE	Charlotte Alderson Park Barn Farm Wisley Common Woking GU23 6QS Helen Jennifer Alderson Park Barn Farm Wisley Common Woking GU23 6QS Neil Alderson Park Barn Farm Wisley Common Woking GU23 6QS Ronald George Alderson Park Barn Farm Wisley Common Woking GU23 6QS Jacqueline Varley Park Barn Farm Wisley Common Woking GU23 6QS	Dudley Building Society 7 Harbour Buildings Waterfront West Dudley Road Brierley Hill DY5 1LN (as mortgagee to Ronald George Alderson in respect of a legal charge dated 11 September 2017 registered under title SY171875) Dudley Building Society 7 Harbour Buildings Waterfront West Dudley Road Brierley Hill DY5 1LN (as mortgagee to Ronald George Alderson in respect of a legal charge dated 11 September 2017 registered under title SY178627) Unknown (see Part 2 for a description)



			CATEGORY 1		CATEGORY 2
(1) Number on Plan	(2) Extent, description and situation of land or right to be acquired	(3) Owners or reputed owners	(4) Lessees, tenants, reputed lessees or reputed tenants	(5) Occupiers	(6) Other persons with interests
11/17j	All interests and rights in 100 square metres, or thereabouts, of woodland situated to the south east of Park Barn Farm and to the west of Foxwarren Park, in the Borough of Guildford Appears on Sheet 28	Ronald George Alderson Park Barn Farm Wisley Common Woking GU23 6QS	NONE	Charlotte Alderson Park Barn Farm Wisley Common Woking GU23 6QS Helen Jennifer Alderson Park Barn Farm Wisley Common Woking GU23 6QS Neil Alderson Park Barn Farm Wisley Common Woking GU23 6QS Ronald George Alderson Park Barn Farm Wisley Common Woking GU23 6QS Jacqueline Varley Park Barn Farm Wisley Common Woking GU23 6QS Jacqueline Varley Park Barn Farm Wisley Common Woking GU23 6QS	Dudley Building Society 7 Harbour Buildings Waterfront West Dudley Road Brierley Hill DY5 1LN (as mortgagee to Ronald George Alderson in respect of a legal charge dated 11 September 2017 registered under title SY171875) Avia Willment c/o Paris Smith LLP 1 London Road Southampton SO15 2AE (see Part 2 for a description) Brigit Sarah Willment c/o Paris Smith LLP 1 London Road Southampton SO15 2AE (see Part 2 for a description) James Jonas Willment c/o Paris Smith LLP 1 London Road Southampton SO15 2AE (see Part 2 for a description) James Jonas Willment c/o Paris Smith LLP 1 London Road Southampton SO15 2AE (see Part 2 for a description)



			CATEGORY 2		
(1) Number on Plan	(2) Extent, description and situation of land or right to be acquired	(3) Owners or reputed owners	(4) Lessees, tenants, reputed lessees or reputed tenants	(5) Occupiers	(6) Other persons with interests
11/18	Acquisition of rights over and temporary possession and use of 228 square metres, or thereabouts, of track, wooded area and public bridleway (BW 8) situated to the south east of Buxton Wood and to the north of Woolger's Wood, in the Borough of Guildford, designated as a Site of Special Scientific Interest Appears on Sheets 11 and 12	Highways England Company Limited Bridge House 1 Walnut Tree Close Guildford GU1 4LZ	NONE	Highways England Company Limited Bridge House 1 Walnut Tree Close Guildford GU1 4LZ Mark Jeremy Orton KPMG LLP One Snowhill Snow Hill Queensway Birmingham B4 6GH (in respect of national roads telecommunications services) (as liquidator to GeneSYS Telecommunications Limited) Surrey County Council c/o Head of Legal Services County Hall Penrhyn Road Kingston upon Thames KT1 2DN (in respect of public bridleway (BW 8)) Nicholas James Timpson KPMG LLP One Snowhill Snow Hill Queensway Birmingham B4 6GH (in respect of national roads telecommunications services) (as liquidator to GeneSYS Telecommunications Limited)	Broadland Properties Limited 137 Scalby Road Scarborough YO12 6TB (see Part 2 for a description) Unknown (see Part 2 for a description)
11/18a	NUMBER NOT USED	NUMBER NOT USED	NUMBER NOT USED	NUMBER NOT USED	NUMBER NOT USED



		CATEGORY 1 CATEGORY 2				
(1) Number on Plan	(2) Extent, description and situation of land or right to be acquired	(3) Owners or reputed owners	(4) Lessees, tenants, reputed lessees or reputed tenants	(5) Occupiers	(6) Other persons with interests	
11/18b	Acquisition of rights over and temporary possession and use of 75 square metres, or thereabouts, of track, wooded area and public bridleway (BW 8) situated to the south east of Buxton Wood and to the north of Woolger's Wood, in the Borough of Guildford, designated as a Site of Special Scientific Interest Appears on Sheet 11	Highways England Company Limited Bridge House 1 Walnut Tree Close Guildford GU1 4LZ	NONE	Highways England Company Limited Bridge House 1 Walnut Tree Close Guildford GU1 4LZ Mark Jeremy Orton KPMG LLP One Snowhill Snow Hill Queensway Birmingham B4 6GH (in respect of national roads telecommunications services) (as liquidator to GeneSYS Telecommunications Limited) Surrey County Council c/o Head of Legal Services County Hall Penrhyn Road Kingston upon Thames KT1 2DN (in respect of public bridleway (BW 8)) Nicholas James Timpson KPMG LLP One Snowhill Snow Hill Queensway Birmingham B4 6GH (in respect of national roads telecommunications services) (as liquidator to GeneSYS Telecommunications Limited)	NONE	



			CATEGORY 1		CATEGORY 2
(1) Number on Plan	(2) Extent, description and situation of land or right to be acquired	(3) Owners or reputed owners	(4) Lessees, tenants, reputed lessees or reputed tenants	(5) Occupiers	(6) Other persons with interests
11/19	Acquisition of rights over and temporary possession and use of 2,954 square metres, or thereabouts, of woodland and public footpath (FP 11) situated to the north of Woolger's Wood and to the south east of Buxton Wood, in the Borough of Guildford, designated as a Site of Special Scientific Interest and Common Land Appears on Sheets 11 and 12	Surrey County Council c/o Head of Legal Services County Hall Penrhyn Road Kingston upon Thames KT1 2DN Highways England Company Limited Bridge House 1 Walnut Tree Close Guildford GU1 4LZ (as highway authority)	NONE	Mark Jeremy Orton KPMG LLP One Snowhill Snow Hill Queensway Birmingham B4 6GH (in respect of national roads telecommunications services) (as liquidator to GeneSYS Telecommunications Limited) Nicholas James Timpson KPMG LLP One Snowhill Snow Hill Queensway Birmingham B4 6GH (in respect of national roads telecommunications services) (as liquidator to GeneSYS Telecommunications Limited) Highways England Company Limited Bridge House 1 Walnut Tree Close Guildford GU1 4LZ (as highway authority)	Ronald George Alderson Park Barn Farm Wisley Common Woking GU23 6QS (see Part 2 for a description) Broadland Properties Limited 137 Scalby Road Scarborough YO12 6TB (see Part 2 for a description) Benjamin Ernest Ruddock Foxwarren Park Redhill Road Cobham KT11 1EG (see Part 2 for a description) Unknown (see Part 2 for a description) Unknown (see Part 2 for a description)



			CATEGORY 1		CATEGORY 2
(1) Number on Plan	(2) Extent, description and situation of land or right to be acquired	(3) Owners or reputed owners	(4) Lessees, tenants, reputed lessees or reputed tenants	(5) Occupiers	(6) Other persons with interests
11/19a	Acquisition of rights over and temporary possession and use of 1,087 square metres, or thereabouts, of woodland situated to the north of Woolger's Wood and to the south east of Buxton Wood, in the Borough of Guildford, designated as a Site of Special Scientific Interest and Common Land Appears on Sheets 11 and 12	Surrey County Council c/o Head of Legal Services County Hall Penrhyn Road Kingston upon Thames KT1 2DN Highways England Company Limited Bridge House 1 Walnut Tree Close Guildford GU1 4LZ (as highway authority)	NONE	Mark Jeremy Orton KPMG LLP One Snowhill Snow Hill Queensway Birmingham B4 6GH (in respect of national roads telecommunications services) (as liquidator to GeneSYS Telecommunications Limited) Nicholas James Timpson KPMG LLP One Snowhill Snow Hill Queensway Birmingham B4 6GH (in respect of national roads telecommunications services) (as liquidator to GeneSYS Telecommunications Limited) Highways England Company Limited Bridge House 1 Walnut Tree Close Guildford GU1 4LZ (as highway authority)	Ronald George Alderson Park Barn Farm Wisley Common Woking GU23 6QS (see Part 2 for a description) Broadland Properties Limited 137 Scalby Road Scarborough YO12 6TB (see Part 2 for a description) Benjamin Ernest Ruddock Foxwarren Park Redhill Road Cobham KT11 1EG (see Part 2 for a description) Unknown (see Part 2 for a description) Unknown (see Part 2 for a description)



			CATEGORY 1		CATEGORY 2
(1) Number on Plan	(2) Extent, description and situation of land or right to be acquired	(3) Owners or reputed owners	(4) Lessees, tenants, reputed lessees or reputed tenants	(5) Occupiers	(6) Other persons with interests
11/20	Acquisition of rights over and temporary possession and use of 146 square metres, or thereabouts, of woodland situated to the north of Woolger's Wood and to the south east of Buxton Wood, in the Borough of Guildford, designated as a Site of Special Scientific Interest and Common Land Appears on Sheet 11	Surrey County Council c/o Head of Legal Services County Hall Penrhyn Road Kingston upon Thames KT1 2DN Highways England Company Limited Bridge House 1 Walnut Tree Close Guildford GU1 4LZ (as highway authority)	NONE	Mark Jeremy Orton KPMG LLP One Snowhill Snow Hill Queensway Birmingham B4 6GH (in respect of national roads telecommunications services) (as liquidator to GeneSYS Telecommunications Limited) Nicholas James Timpson KPMG LLP One Snowhill Snow Hill Queensway Birmingham B4 6GH (in respect of national roads telecommunications services) (as liquidator to GeneSYS Telecommunications Limited) Highways England Company Limited Bridge House 1 Walnut Tree Close Guildford GU1 4LZ (as highway authority)	Ronald George Alderson Park Barn Farm Wisley Common Woking GU23 6QS (see Part 2 for a description) Broadland Properties Limited 137 Scalby Road Scarborough YO12 6TB (see Part 2 for a description) Benjamin Ernest Ruddock Foxwarren Park Redhill Road Cobham KT11 1EG (see Part 2 for a description)



			CATEGORY 1		CATEGORY 2
(1) Number on Plan	(2) Extent, description and situation of land or right to be acquired	(3) Owners or reputed owners	(4) Lessees, tenants, reputed lessees or reputed tenants	(5) Occupiers	(6) Other persons with interests
11/21	Acquisition of rights over and temporary possession and use of 2,816 square metres, or thereabouts, of woodland situated to the south east of Buxton Wood and to the north of Woolger's Wood, in the Borough of Guildford, designated as a Site of Special Scientific Interest and Common Land Appears on Sheets 11 and 12	Surrey County Council c/o Head of Legal Services County Hall Penrhyn Road Kingston upon Thames KT1 2DN Highways England Company Limited Bridge House 1 Walnut Tree Close Guildford GU1 4LZ (as highway authority)	NONE	Mark Jeremy Orton KPMG LLP One Snowhill Snow Hill Queensway Birmingham B4 6GH (in respect of national roads telecommunications services) (as liquidator to GeneSYS Telecommunications Limited) Nicholas James Timpson KPMG LLP One Snowhill Snow Hill Queensway Birmingham B4 6GH (in respect of national roads telecommunications services) (as liquidator to GeneSYS Telecommunications Limited) Highways England Company Limited Bridge House 1 Walnut Tree Close Guildford GU1 4LZ (as highway authority)	Ronald George Alderson Park Barn Farm Wisley Common Woking GU23 6QS (see Part 2 for a description) Broadland Properties Limited 137 Scalby Road Scarborough YO12 6TB (see Part 2 for a description) Benjamin Ernest Ruddock Foxwarren Park Redhill Road Cobham KT11 1EG (see Part 2 for a description) Unknown (see Part 2 for a description) Unknown (see Part 2 for a description)





			CATEGORY 1		CATEGORY 2
(1) Number on Plan	(2) Extent, description and situation of land or right to be acquired	(3) Owners or reputed owners	(4) Lessees, tenants, reputed lessees or reputed tenants	(5) Occupiers	(6) Other persons with interests
11/22	Acquisition of rights over and temporary possession and use of 21 square metres, or thereabouts, of wooded area situated to the south east of Buxton Wood and to the north of Woolger's Wood, in the Borough of Guildford, designated as Open Space Appears on Sheet 11	Highways England Company Limited Bridge House 1 Walnut Tree Close Guildford GU1 4LZ	NONE	Highways England Company Limited Bridge House 1 Walnut Tree Close Guildford GU1 4LZ Mark Jeremy Orton KPMG LLP One Snowhill Snow Hill Queensway Birmingham B4 6GH (in respect of national roads telecommunications services) (as liquidator to GeneSYS Telecommunications Limited) Nicholas James Timpson KPMG LLP One Snowhill Snow Hill Queensway Birmingham B4 6GH (in respect of national roads telecommunications services) (as liquidator to GeneSYS Telecommunications Limited)	Unknown (see Part 2 for a description)



		CATEGORY 1 CATEGORY 2				
(1) Number on Plan	(2) Extent, description and situation of land or right to be acquired	(3) Owners or reputed owners	(4) Lessees, tenants, reputed lessees or reputed tenants	(5) Occupiers	(6) Other persons with interests	
11/22a	Acquisition of rights over and temporary possession and use of 25 square metres, or thereabouts, of wooded area situated to the south east of Buxton Wood and to the north of Woolger's Wood, in the Borough of Guildford, designated as Common Land Appears on Sheet 11	Highways England Company Limited Bridge House 1 Walnut Tree Close Guildford GU1 4LZ	NONE	Highways England Company Limited Bridge House 1 Walnut Tree Close Guildford GU1 4LZ Mark Jeremy Orton KPMG LLP One Snowhill Snow Hill Queensway Birmingham B4 6GH (in respect of national roads telecommunications services) (as liquidator to GeneSYS Telecommunications Limited) Nicholas James Timpson KPMG LLP One Snowhill Snow Hill Queensway Birmingham B4 6GH (in respect of national roads telecommunications services) (as liquidator to GeneSYS Telecommunications services) (as liquidator to GeneSYS Telecommunications Limited)	Unknown (see Part 2 for a description)	
11/23	Acquisition of rights over and temporary possession and use of 304 square metres, or thereabouts, of woodland situated to the south east of Buxton Wood and to the north of Woolger's Wood, in the Borough of Guildford, designated as Common Land Appears on Sheets 11 and 12	Surrey County Council c/o Head of Legal Services County Hall Penrhyn Road Kingston upon Thames KT1 2DN	Surrey Wildlife Trust School Lane Pirbright Woking GU24 0JN (as reputed leaseholder)	Surrey Wildlife Trust School Lane Pirbright Woking GU24 0JN	Unknown (see Part 2 for a description)	



		CATEGORY 1 CATEGORY 2				
(1) Number on Plan	(2) Extent, description and situation of land or right to be acquired	(3) Owners or reputed owners	(4) Lessees, tenants, reputed lessees or reputed tenants	(5) Occupiers	(6) Other persons with interests	
11/24	Acquisition of rights over and temporary possession and use of 92 square metres, or thereabouts, of track and public bridleway (BW 8) situated to the south east of Buxton Wood and to the north of Woolger's Wood, in the Borough of Guildford, designated as Common Land Appears on Sheets 11 and 12	Highways England Company Limited Bridge House 1 Walnut Tree Close Guildford GU1 4LZ	Highways England Company Limited Bridge House 1 Walnut Tree Close Guildford GU1 4LZ Surrey Wildlife Trust School Lane Pirbright Woking GU24 0JN	Surrey Wildlife Trust School Lane Pirbright Woking GU24 0JN Mark Jeremy Orton KPMG LLP One Snowhill Snow Hill Queensway Birmingham B4 6GH (in respect of national roads telecommunications services) (as liquidator to GeneSYS Telecommunications Limited) Surrey County Council c/o Head of Legal Services County Hall Penrhyn Road Kingston upon Thames KT1 2DN (in respect of public bridleway (BW 8)) Nicholas James Timpson KPMG LLP One Snowhill Snow Hill Queensway Birmingham B4 6GH (in respect of national roads telecommunications services) (as liquidator to GeneSYS Telecommunications Limited)	NONE	




		CATEGORY 1 CATEGORY			
(1) Number on	(2) Extent, description and situation of	(3) Owners or reputed owners	(4)	(5)	(6)
Plan	land or right to be acquired	Owners or reputed owners	Lessees, tenants, reputed lessees or reputed tenants	Occupiers	Other persons with interests
11/24a	Acquisition of rights over and temporary possession and use of 73 square metres, or thereabouts, of track and public bridleway (BW 8) situated to the south east of Buxton Wood and to the north of Woolger's Wood, in the Borough of Guildford, designated as Common Land Appears on Sheets 11 and 12	Highways England Company Limited Bridge House 1 Walnut Tree Close Guildford GU1 4LZ	Highways England Company Limited Bridge House 1 Walnut Tree Close Guildford GU1 4LZ Surrey Wildlife Trust School Lane Pirbright Woking GU24 0JN	Surrey Wildlife Trust School Lane Pirbright Woking GU24 0JN Mark Jeremy Orton KPMG LLP One Snowhill Snow Hill Queensway Birmingham B4 6GH (in respect of national roads telecommunications services) (as liquidator to GeneSYS Telecommunications Limited) Surrey County Council c/o Head of Legal Services County Hall Penrhyn Road Kingston upon Thames KT1 2DN (in respect of public bridleway (BW 8)) Nicholas James Timpson KPMG LLP One Snowhill Snow Hill Queensway Birmingham B4 6GH (in respect of national roads telecommunications services) (as liquidator to GeneSYS Telecommunications Limited)	NONE
11/25	Acquisition of rights over and temporary possession and use of 105 square metres, or thereabouts, of grassland and wooded area situated to the south east of Buxton Wood and to the north of Woolger's Wood, in the Borough of Guildford, designated as Common Land Appears on Sheets 11 and 12	Surrey County Council c/o Head of Legal Services County Hall Penrhyn Road Kingston upon Thames KT1 2DN	Surrey Wildlife Trust School Lane Pirbright Woking GU24 0JN (as reputed leaseholder)	Surrey Wildlife Trust School Lane Pirbright Woking GU24 0JN	Unknown (see Part 2 for a description)



			CATEGORY 1		CATEGORY 2
(1) Number on Plan	(2) Extent, description and situation of land or right to be acquired	(3) Owners or reputed owners	(4) Lessees, tenants, reputed lessees or reputed tenants	(5) Occupiers	(6) Other persons with interests
11/25a	Acquisition of rights over and temporary possession and use of 328 square metres, or thereabouts, of grassland and wooded area situated to the south of Buxton Wood and to the north of Woolger's Wood, in the Borough of Guildford, designated as Open Space Appears on Sheets 11 and 12	Surrey County Council c/o Head of Legal Services County Hall Penrhyn Road Kingston upon Thames KT1 2DN	Surrey Wildlife Trust School Lane Pirbright Woking GU24 0JN (as reputed leaseholder)	Surrey Wildlife Trust School Lane Pirbright Woking GU24 0JN	NONE
11/26	Temporary possession and use of 515 square metres, or thereabouts, of grassland situated to the south of Buxton Wood and to the north of Woolger's Wood, in the Borough of Guildford, designated as Open Space Appears on Sheets 11 and 12	Surrey County Council c/o Head of Legal Services County Hall Penrhyn Road Kingston upon Thames KT1 2DN	Surrey Wildlife Trust School Lane Pirbright Woking GU24 0JN (as reputed leaseholder)	Surrey Wildlife Trust School Lane Pirbright Woking GU24 0JN	NONE
11/27	All interests and rights in 1,803 square metres, or thereabouts, of grassland situated to the south of Buxton Wood and to the north of Woolger's Wood, in the Borough of Guildford, designated as Open Space Appears on Sheets 11 and 12	Surrey County Council c/o Head of Legal Services County Hall Penrhyn Road Kingston upon Thames KT1 2DN	Surrey Wildlife Trust School Lane Pirbright Woking GU24 0JN (as reputed leaseholder)	Surrey Wildlife Trust School Lane Pirbright Woking GU24 0JN	NONE
11/27a	All interests and rights in 683 square metres, or thereabouts, of agricultural land situated to the south of Buxton Wood and to the north of Woolger's Wood, in the Borough of Guildford Appears on Sheets 11 and 12	Surrey County Council c/o Head of Legal Services County Hall Penrhyn Road Kingston upon Thames KT1 2DN	Surrey Wildlife Trust School Lane Pirbright Woking GU24 0JN (as reputed leaseholder)	Surrey Wildlife Trust School Lane Pirbright Woking GU24 0JN	NONE
11/28	All interests and rights in 320 square metres, or thereabouts, of grassland and wooded area situated to the south of Buxton Wood and to the north of Woolger's Wood, in the Borough of Guildford, designated as Common Land Appears on Sheets 11 and 12	Surrey County Council c/o Head of Legal Services County Hall Penrhyn Road Kingston upon Thames KT1 2DN	Surrey Wildlife Trust School Lane Pirbright Woking GU24 0JN (as reputed leaseholder)	Surrey Wildlife Trust School Lane Pirbright Woking GU24 0JN	Unknown (see Part 2 for a description)



		CATEGORY 1 CATEGORY 2				
(1) Number on Plan	(2) Extent, description and situation of land or right to be acquired	(3) Owners or reputed owners	(4) Lessees, tenants, reputed lessees or reputed tenants	(5) Occupiers	(6) Other persons with interests	
11/28a	All interests and rights in 9,091 square metres, or thereabouts, of motorway (London Orbital Motorway (M25)) under bridge carrying track and public bridleway (BW 8) situated to the north of Birchmere Scout Campsite and to the south of Clearmount, in the Borough of Guildford Appears on Sheets 11 and 12	Highways England Company Limited Bridge House 1 Walnut Tree Close Guildford GU1 4LZ	NONE	Mark Jeremy Orton KPMG LLP One Snowhill Snow Hill Queensway Birmingham B4 6GH (in respect of national roads telecommunications services) (as liquidator to GeneSYS Telecommunications Limited) Surrey County Council c/o Head of Legal Services County Hall Penrhyn Road Kingston upon Thames KT1 2DN (in respect of public bridleway (BW 8)) Nicholas James Timpson KPMG LLP One Snowhill Snow Hill Queensway Birmingham B4 6GH (in respect of national roads telecommunications services) (as liquidator to GeneSYS Telecommunications Limited) Highways England Company Limited Bridge House 1 Walnut Tree Close Guildford GU1 4LZ (as highway authority)	Broadland Properties Limited 137 Scalby Road Scarborough YO12 6TB (see Part 2 for a description) Unknown (see Part 2 for a description)	






			CATEGORY 1	CATEGORY 2	
(1) Number on Plan	(2) Extent, description and situation of land or right to be acquired	(3) Owners or reputed owners	(4) Lessees, tenants, reputed lessees or reputed tenants	(5) Occupiers	(6) Other persons with interests
11/29	Acquisition of rights over and temporary possession and use of 41,734 square metres, or thereabouts, of woodland, scrubland, drain and public footpath (FP 4) situated to the south east of Buxton Wood and to the west of Woolger's Wood, in the Borough of Guildford, designated as a Site of Special Scientific Interest and Common Land Appears on Sheets 11 and 22	Surrey County Council c/o Head of Legal Services County Hall Penrhyn Road Kingston upon Thames KT1 2DN	Surrey Wildlife Trust School Lane Pirbright Woking GU24 0JN (as reputed leaseholder)	Surrey Wildlife Trust School Lane Pirbright Woking GU24 0JN (as reputed occupier) British Telecommunications plc 81 Newgate Street London EC1A 7AJ (in respect of underground telecommunications cables) Surrey County Council c/o Head of Legal Services County Hall Penrhyn Road Kingston upon Thames KT1 2DN (in respect of public footpath (FP 4))	Unknown (see Part 2 for a description)
11/30	NUMBER NOT USED	NUMBER NOT USED	NUMBER NOT USED	NUMBER NOT USED	NUMBER NOT USED



		CATEGORY 1 CATEGORY 2			
(1) Number on Plan	(2) Extent, description and situation of land or right to be acquired	(3) Owners or reputed owners	(4) Lessees, tenants, reputed lessees or reputed tenants	(5) Occupiers	(6) Other persons with interests
11/31	All interest and rights in 370 square metres, or thereabouts, of woodland situated to the south east of Buxton Wood and to the north of Woolger's Wood, in the Borough of Guildford, designated as Open Space Appears on Sheets 11 and 12	Highways England Company Limited Bridge House 1 Walnut Tree Close Guildford GU1 4LZ	NONE	Highways England Company Limited Bridge House 1 Walnut Tree Close Guildford GU1 4LZ British Telecommunications plc 81 Newgate Street London EC1A 7AJ (in respect of underground telecommunications cables) Mark Jeremy Orton KPMG LLP One Snowhill Snow Hill Queensway Birmingham B4 6GH (in respect of national roads telecommunications services) (as liquidator to GeneSYS Telecommunications Limited) Nicholas James Timpson KPMG LLP One Snowhill Snow Hill Queensway Birmingham B4 6GH (in respect of national roads telecommunications services) (as liquidator to GeneSYS Telecommunications services) (as liquidator to GeneSYS Telecommunications services)	Unknown (see Part 2 for a description)






			CATEGORY 1		CATEGORY 2
(1) Number on Plan	(2) Extent, description and situation of land or right to be acquired	(3) Owners or reputed owners	(4) Lessees, tenants, reputed lessees or reputed tenants	(5) Occupiers	(6) Other persons with interests
11/31a	All interest and rights in 1 square metres, or thereabouts, of woodland situated to the south east of Buxton Wood and to the north of Woolger's Wood, in the Borough of Guildford, designated as Common Land Appears on Sheet 11	Highways England Company Limited Bridge House 1 Walnut Tree Close Guildford GU1 4LZ	NONE	Highways England Company Limited Bridge House 1 Walnut Tree Close Guildford GU1 4LZ Mark Jeremy Orton KPMG LLP One Snowhill Snow Hill Queensway Birmingham B4 6GH (in respect of national roads telecommunications services) (as liquidator to GeneSYS Telecommunications Limited) Nicholas James Timpson KPMG LLP One Snowhill Snow Hill Queensway Birmingham B4 6GH (in respect of national roads telecommunications services) (as liquidator to GeneSYS Telecommunications services) (as liquidator to GeneSYS Telecommunications Limited)	NONE




		CATEGORY 1 CATEGORY 2				
(1) Number on Plan	(2) Extent, description and situation of land or right to be acquired	(3) Owners or reputed owners	(4) Lessees, tenants, reputed lessees or reputed tenants	(5) Occupiers	(6) Other persons with interests	
11/32	All interest and rights in 37 square metres, or thereabouts, of woodland situated to the south east of Buxton Wood and to the north of Woolger's Wood, in the Borough of Guildford, designated as Common Land Appears on Sheets 11 and 12	Highways England Company Limited Bridge House 1 Walnut Tree Close Guildford GU1 4LZ	NONE	Highways England Company Limited Bridge House 1 Walnut Tree Close Guildford GU1 4LZ Mark Jeremy Orton KPMG LLP One Snowhill Snow Hill Queensway Birmingham B4 6GH (in respect of national roads telecommunications services) (as liquidator to GeneSYS Telecommunications Limited) Nicholas James Timpson KPMG LLP One Snowhill Snow Hill Queensway Birmingham B4 6GH (in respect of national roads telecommunications services) (as liquidator to GeneSYS Telecommunications services) (as liquidator to GeneSYS Telecommunications Limited)	Unknown (see Part 2 for a description)	
12/1	All interests and rights in 51 square metres, or thereabouts, of wooded area situated to the south west of Clearmount and to the north of Birchmere Scout Camp Site, in the Borough of Guildford, designated as Common Land Appears on Sheet 12	Surrey County Council c/o Head of Legal Services County Hall Penrhyn Road Kingston upon Thames KT1 2DN	Surrey Wildlife Trust School Lane Pirbright Woking GU24 0JN (as reputed leaseholder)	Surrey Wildlife Trust School Lane Pirbright Woking GU24 0JN	Unknown (see Part 2 for a description)	
12/1a	All interests and rights in 39 square metres, or thereabouts, of wooded area situated to the south west of Clearmount and to the north of Birchmere Scout Camp Site, in the Borough of Guildford, designated as Open Space Appears on Sheet 12	Surrey County Council c/o Head of Legal Services County Hall Penrhyn Road Kingston upon Thames KT1 2DN	Surrey Wildlife Trust School Lane Pirbright Woking GU24 0JN (as reputed leaseholder)	Surrey Wildlife Trust School Lane Pirbright Woking GU24 0JN	NONE	





			CATEGORY 1		CATEGORY 2
(1) Number on Plan	(2) Extent, description and situation of land or right to be acquired	(3) Owners or reputed owners	(4) Lessees, tenants, reputed lessees or reputed tenants	(5) Occupiers	(6) Other persons with interests
12/1b	All interests and rights in 5 square metres, or thereabouts, of wooded area situated to the south west of Clearmount and to the north of Birchmere Scout Camp Site, in the Borough of Guildford, designated as Open Space Appears on Sheet 12	Surrey County Council c/o Head of Legal Services County Hall Penrhyn Road Kingston upon Thames KT1 2DN	Surrey Wildlife Trust School Lane Pirbright Woking GU24 0JN (as reputed leaseholder)	Surrey Wildlife Trust School Lane Pirbright Woking GU24 0JN	NONE
12/1c	Acquisition of rights over and temporary possession and use of 4 square metres, or thereabouts, of wooded area situated to the south west of Clearmount and to the north of Birchmere Scout Camp Site, in the Borough of Guildford, designated as Common Land Appears on Sheet 12	Surrey County Council c/o Head of Legal Services County Hall Penrhyn Road Kingston upon Thames KT1 2DN	Surrey Wildlife Trust School Lane Pirbright Woking GU24 0JN (as reputed leaseholder)	Surrey Wildlife Trust School Lane Pirbright Woking GU24 0JN	Unknown (see Part 2 for a description)
12/1d	Temporary possession and use of 37 square metres, or thereabouts, of grassland situated to the south west of Clearmount and to the north of Birchmere Scout Camp Site, in the Borough of Guildford Appears on Sheet 12	Surrey County Council c/o Head of Legal Services County Hall Penrhyn Road Kingston upon Thames KT1 2DN	Surrey Wildlife Trust School Lane Pirbright Woking GU24 0JN (as reputed leaseholder)	Surrey Wildlife Trust School Lane Pirbright Woking GU24 0JN	NONE





			CATEGORY 1		
(1) Number on Plan	Number on Extent, description and situation of	(3) Owners or reputed owners	(4) Lessees, tenants, reputed lessees or reputed tenants	(5) Occupiers	(6) Other persons with interests
12/2	All interest and rights in 425 square metres, or thereabouts, of woodland and public bridleway (BW 8) situated to the south west of Clearmount and to the north of Birchmere Scout Camp Site, in the Borough of Guildford, designated as a Site of Special Scientific Interest and Common Land Appears on Sheet 12	Highways England Company Limited Bridge House 1 Walnut Tree Close Guildford GU1 4LZ	Highways England Company Limited Bridge House 1 Walnut Tree Close Guildford GU1 4LZ Surrey Wildlife Trust School Lane Pirbright Woking GU24 0JN	Surrey Wildlife Trust School Lane Pirbright Woking GU24 0JN Mark Jeremy Orton KPMG LLP One Snowhill Snow Hill Queensway Birmingham B4 6GH (in respect of national roads telecommunications services) (as liquidator to GeneSYS Telecommunications Limited) Nicholas James Timpson KPMG LLP One Snowhill Snow Hill Queensway Birmingham B4 6GH (in respect of national roads telecommunications services) (as liquidator to GeneSYS Telecommunications services) (as liquidator to GeneSYS Telecommunications Limited)	NONE



				CATEGORY 2	
(1) Number on Plan	Number on Extent, description and situation of	(3) Owners or reputed owners	(4) Lessees, tenants, reputed lessees or reputed tenants	(5) Occupiers	(6) Other persons with interests
12/2a	All interest and rights in 116 square metres, or thereabouts, of woodland and public bridleway (BW 8) situated to the south west of Clearmount and to the north of Birchmere Scout Camp Site, in the Borough of Guildford, designated as Common Land Appears on Sheet 12	Highways England Company Limited Bridge House 1 Walnut Tree Close Guildford GU1 4LZ	Highways England Company Limited Bridge House 1 Walnut Tree Close Guildford GU1 4LZ Surrey Wildlife Trust School Lane Pirbright Woking GU24 0JN	Surrey Wildlife Trust School Lane Pirbright Woking GU24 0JN Mark Jeremy Orton KPMG LLP One Snowhill Snow Hill Queensway Birmingham B4 6GH (in respect of national roads telecommunications services) (as liquidator to GeneSYS Telecommunications Limited) Surrey County Council c/o Head of Legal Services County Hall Penrhyn Road Kingston upon Thames KT1 2DN (in respect of public bridleway (BW 8)) Nicholas James Timpson KPMG LLP One Snowhill Snow Hill Queensway Birmingham B4 6GH (in respect of national roads telecommunications services) (as liquidator to GeneSYS Telecommunications Limited)	NONE



			CATEGORY 1		CATEGORY 2
(1) Number on Plan	(2) Extent, description and situation of land or right to be acquired	(3) Owners or reputed owners	(4) Lessees, tenants, reputed lessees or reputed tenants	(5) Occupiers	(6) Other persons with interests
12/3	All interests and rights in 47 square metres, or thereabouts, of woodland and public bridleway (BW 8) situated to the south west of Clearmount and to the north of Birchmere Scout Camp Site, in the Borough of Guildford, designated as a Site of Special Scientific Interest and Common Land Appears on Sheet 12	Surrey County Council c/o Head of Legal Services County Hall Penrhyn Road Kingston upon Thames KT1 2DN	Surrey Wildlife Trust School Lane Pirbright Woking GU24 0JN (as reputed leaseholder)	Surrey Wildlife Trust School Lane Pirbright Woking GU24 0JN Surrey County Council c/o Head of Legal Services County Hall Penrhyn Road Kingston upon Thames KT1 2DN (in respect of public bridleway (BW 8))	Ronald George Alderson Park Barn Farm Wisley Common Woking GU23 6QS (see Part 2 for a description) Unknown (see Part 2 for a description)
12/4	Acquisition of rights over and temporary possession and use of 1,031 square metres, or thereabouts, of woodland, track and public footpath (10) situated to the south west of Clearmount and to the north of Birchmere Scout Camp Site, in the Borough of Guildford, designated as a Site of Special Scientific Interest and Common Land Appears on Sheet 12	Surrey County Council c/o Head of Legal Services County Hall Penrhyn Road Kingston upon Thames KT1 2DN	Surrey Wildlife Trust School Lane Pirbright Woking GU24 0JN (as reputed leaseholder)	Surrey County Council c/o Head of Legal Services County Hall Penrhyn Road Kingston upon Thames KT1 2DN (in respect of public footpath (FP 10)) Surrey Wildlife Trust School Lane Pirbright Woking GU24 0JN	Ronald George Alderson Park Barn Farm Wisley Common Woking GU23 6QS (see Part 2 for a description) Unknown (see Part 2 for a description)
12/4a	Acquisition of rights over and temporary possession and use of 835 square metres, or thereabouts, of woodland, track and public bridleway (BW 8) situated to the south west of Clearmount and to the north of Birchmere Scout Camp Site, in the Borough of Guildford, designated as a Site of Special Scientific Interest and Common Land Appears on Sheet 12	Surrey County Council c/o Head of Legal Services County Hall Penrhyn Road Kingston upon Thames KT1 2DN	Surrey Wildlife Trust School Lane Pirbright Woking GU24 0JN (as reputed leaseholder)	Surrey Wildlife Trust School Lane Pirbright Woking GU24 0JN Surrey County Council c/o Head of Legal Services County Hall Penrhyn Road Kingston upon Thames KT1 2DN (in respect of public bridleway (BW 8))	Ronald George Alderson Park Barn Farm Wisley Common Woking GU23 6QS (see Part 2 for a description) Unknown (see Part 2 for a description)



			CATEGORY 1		CATEGORY 2
(1) Number on Plan	(2) Extent, description and situation of land or right to be acquired	(3) Owners or reputed owners	(4) Lessees, tenants, reputed lessees or reputed tenants	(5) Occupiers	(6) Other persons with interests
12/5	Temporary possession and use of 1,196 square metres, or thereabouts, of woodland and track situated to the south west of Clearmount and to the north east of Birchmere Scout Camp Site, in the Borough of Guildford, designated as a Site of Special Scientific Interest and Common Land Appears on Sheet 12	Surrey County Council c/o Head of Legal Services County Hall Penrhyn Road Kingston upon Thames KT1 2DN	Surrey Wildlife Trust School Lane Pirbright Woking GU24 0JN (as reputed leaseholder)	Surrey Wildlife Trust School Lane Pirbright Woking GU24 0JN	Ronald George Alderson Park Barn Farm Wisley Common Woking GU23 6QS (see Part 2 for a description) Unknown (see Part 2 for a description)
12/5a	Acquisition of rights over and temporary possession and use of 380 square metres, or thereabouts, of grassland and wooded area situated to the south west of Clearmount and to the north of Birchmere Scout Camp Site, in the Borough of Guildford, designated as Open Space Appears on Sheet 12	Surrey County Council c/o Head of Legal Services County Hall Penrhyn Road Kingston upon Thames KT1 2DN	Surrey Wildlife Trust School Lane Pirbright Woking GU24 0JN (as reputed leaseholder)	Surrey Wildlife Trust School Lane Pirbright Woking GU24 0JN	NONE
12/5b	Acquisition of rights over and temporary possession and use of 168 square metres, or thereabouts, of grassland and wooded area situated to the south west of Clearmount and to the north of Birchmere Scout Camp Site, in the Borough of Guildford, designated as Open Space Appears on Sheet 12	Surrey County Council c/o Head of Legal Services County Hall Penrhyn Road Kingston upon Thames KT1 2DN	Surrey Wildlife Trust School Lane Pirbright Woking GU24 0JN (as reputed leaseholder)	Surrey Wildlife Trust School Lane Pirbright Woking GU24 0JN	NONE
12/5c	Acquisition of rights over and temporary possession and use of 10 square metres, or thereabouts, of grassland and wooded area situated to the south west of Clearmount and to the north west of Birchmere Scout Camp Site, in the Borough of Guildford, designated as Open Space Appears on Sheet 12	Surrey County Council c/o Head of Legal Services County Hall Penrhyn Road Kingston upon Thames KT1 2DN	Surrey Wildlife Trust School Lane Pirbright Woking GU24 0JN (as reputed leaseholder)	Surrey Wildlife Trust School Lane Pirbright Woking GU24 0JN	NONE






			CATEGORY 1		
(1) Number on Plan	(2) Extent, description and situation of land or right to be acquired	(3) Owners or reputed owners	(4) Lessees, tenants, reputed lessees or reputed tenants	(5) Occupiers	(6) Other persons with interests
12/5d	Acquisition of rights over and temporary possession and use of 28 square metres, or thereabouts, of grassland and wooded area situated to the south west of Clearmount and to the north west of Birchmere Scout Camp Site, in the Borough of Guildford, designated as Open Space Appears on Sheet 12	Surrey County Council c/o Head of Legal Services County Hall Penrhyn Road Kingston upon Thames KT1 2DN	Surrey Wildlife Trust School Lane Pirbright Woking GU24 0JN (as reputed leaseholder)	Surrey Wildlife Trust School Lane Pirbright Woking GU24 0JN	NONE
12/5e	Acquisition of rights over and temporary possession and use of 54 square metres, or thereabouts, of grassland and wooded area situated to the south west of Clearmount and to the north west of Birchmere Scout Camp Site, in the Borough of Guildford, designated as Common Land Appears on Sheet 12	Surrey County Council c/o Head of Legal Services County Hall Penrhyn Road Kingston upon Thames KT1 2DN	Surrey Wildlife Trust School Lane Pirbright Woking GU24 0JN (as reputed leaseholder)	Surrey Wildlife Trust School Lane Pirbright Woking GU24 0JN	Unknown (see Part 2 for a description)



			CATEGORY 1		CATEGORY 2
(1) Number on Plan	(2) Extent, description and situation of land or right to be acquired	(3) Owners or reputed owners	(4) Lessees, tenants, reputed lessees or reputed tenants	(5) Occupiers	(6) Other persons with interests
12/6	Acquisition of rights over and temporary possession and use of 185 square metres, or thereabouts, of woodland and public bridleway (BW 8) situated to the south west of Clearmount and to the north east of Birchmere Scout Camp Site, in the Borough of Guildford, designated as a Site of Special Scientific Interest and Common Land Appears on Sheet 12	Highways England Company Limited Bridge House 1 Walnut Tree Close Guildford GU1 4LZ	Highways England Company Limited Bridge House 1 Walnut Tree Close Guildford GU1 4LZ	Surrey Wildlife Trust School Lane Pirbright Woking GU24 0JN Mark Jeremy Orton KPMG LLP One Snowhill Snow Hill Queensway Birmingham B4 6GH (in respect of national roads telecommunications services) (as liquidator to GeneSYS Telecommunications Limited) Surrey County Council c/o Head of Legal Services County Hall Penrhyn Road Kingston upon Thames KT1 2DN (in respect of public bridleway (BW 8)) Nicholas James Timpson KPMG LLP One Snowhill Snow Hill Queensway Birmingham B4 6GH (in respect of national roads telecommunications services) (as liquidator to GeneSYS Telecommunications Limited)	NONE






			CATEGORY 1		CATEGORY 2
(1) Number on Plan	(2) Extent, description and situation of land or right to be acquired	(3) Owners or reputed owners	(4) Lessees, tenants, reputed lessees or reputed tenants	(5) Occupiers	(6) Other persons with interests
12/7	Acquisition of rights over and temporary possession and use of 163 square metres, or thereabouts, of woodland and public bridleway (BW 8) situated to the south west of Clearmount and to the north east of Birchmere Scout Camp Site, in the Borough of Guildford, designated as a Site of Special Scientific Interest and Common Land Appears on Sheet 12	Surrey County Council c/o Head of Legal Services County Hall Penrhyn Road Kingston upon Thames KT1 2DN	Surrey Wildlife Trust School Lane Pirbright Woking GU24 0JN (as reputed leaseholder)	Surrey Wildlife Trust School Lane Pirbright Woking GU24 0JN Surrey County Council c/o Head of Legal Services County Hall Penrhyn Road Kingston upon Thames KT1 2DN (in respect of public bridleway (BW 8))	Unknown (see Part 2 for a description)
12/8	NUMBER NOT USED	NUMBER NOT USED	NUMBER NOT USED	NUMBER NOT USED	NUMBER NOT USED
12/9	NUMBER NOT USED	NUMBER NOT USED	NUMBER NOT USED	NUMBER NOT USED	NUMBER NOT USED
12/10	NUMBER NOT USED	NUMBER NOT USED	NUMBER NOT USED	NUMBER NOT USED	NUMBER NOT USED
12/11	Acquisition of rights over and temporary possession and use of 55 square metres, or thereabouts, of woodland situated to the south west of Clearmount and to the north east of Birchmere Scout Camp Site, in the Borough of Guildford, designated as a Site of Special Scientific Interest and Common Land Appears on Sheet 12	Surrey County Council c/o Head of Legal Services County Hall Penrhyn Road Kingston upon Thames KT1 2DN	Surrey Wildlife Trust School Lane Pirbright Woking GU24 0JN (as reputed leaseholder)	Surrey Wildlife Trust School Lane Pirbright Woking GU24 0JN	Unknown (see Part 2 for a description)



			CATEGORY 1		CATEGORY 2
(1) Number on Plan	(2) Extent, description and situation of land or right to be acquired	(3) Owners or reputed owners	(4) Lessees, tenants, reputed lessees or reputed tenants	(5) Occupiers	(6) Other persons with interests
12/12	Acquisition of rights over and temporary possession and use of 43 square metres, or thereabouts, of woodland and public bridleway (BW 8) situated to the south west of Clearmount and to the north east of Birchmere Scout Camp Site, in the Borough of Guildford, designated as a Site of Special Scientific Interest and Common Land Appears on Sheet 12	Highways England Company Limited Bridge House 1 Walnut Tree Close Guildford GU1 4LZ	Highways England Company Limited Bridge House 1 Walnut Tree Close Guildford GU1 4LZ Surrey Wildlife Trust School Lane Pirbright Woking GU24 0JN	Surrey Wildlife Trust School Lane Pirbright Woking GU24 0JN Mark Jeremy Orton KPMG LLP One Snowhill Snow Hill Queensway Birmingham B4 6GH (in respect of national roads telecommunications services) (as liquidator to GeneSYS Telecommunications Limited) Surrey County Council c/o Head of Legal Services County Hall Penrhyn Road Kingston upon Thames KT1 2DN (in respect of public bridleway (BW 8)) Nicholas James Timpson KPMG LLP One Snowhill Snow Hill Queensway Birmingham B4 6GH (in respect of national roads telecommunications services) (as liquidator to GeneSYS Telecommunications Limited)	NONE
12/13	NUMBER NOT USED	NUMBER NOT USED	NUMBER NOT USED	NUMBER NOT USED	NUMBER NOT USED



			CATEGORY 1		CATEGORY 2
(1) Number on Plan	(2) Extent, description and situation of land or right to be acquired	(3) Owners or reputed owners	(4) Lessees, tenants, reputed lessees or reputed tenants	(5) Occupiers	(6) Other persons with interests
12/14	All interests and rights in 82 square metres, or thereabouts, of woodland situated to the south west of Clearmount and to the north east of Birchmere Scout Camp Site, in the Borough of Guildford, designated as a Site of Special Scientific Interest and Common Land Appears on Sheet 12	Surrey County Council c/o Head of Legal Services County Hall Penrhyn Road Kingston upon Thames KT1 2DN	Surrey Wildlife Trust School Lane Pirbright Woking GU24 0JN (as reputed leaseholder)	Surrey Wildlife Trust School Lane Pirbright Woking GU24 0JN	Unknown (see Part 2 for a description)
12/15	All interest and rights in 133 square metres, or thereabouts, of woodland and public bridleway (BW 8) situated to the south west of Clearmount and to the north east of Birchmere Scout Camp Site, in the Borough of Guildford, designated as a Site of Special Scientific Interest and Common Land Appears on Sheet 12	Highways England Company Limited Bridge House 1 Walnut Tree Close Guildford GU1 4LZ	Highways England Company Limited Bridge House 1 Walnut Tree Close Guildford GU1 4LZ Surrey Wildlife Trust School Lane Pirbright Woking GU24 0JN	Surrey Wildlife Trust School Lane Pirbright Woking GU24 0JN Mark Jeremy Orton KPMG LLP One Snowhill Snow Hill Queensway Birmingham B4 6GH (in respect of national roads telecommunications services) (as liquidator to GeneSYS Telecommunications Limited) Surrey County Council c/o Head of Legal Services County Hall Penrhyn Road Kingston upon Thames KT1 2DN (in respect of public bridleway (BW 8)) Nicholas James Timpson KPMG LLP One Snowhill Snow Hill Queensway Birmingham B4 6GH (in respect of national roads telecommunications services) (as liquidator to GeneSYS Telecommunications Limited)	NONE





			CATEGORY 1		CATEGORY 2
(1) Number on Plan	(2) Extent, description and situation of land or right to be acquired	(3) Owners or reputed owners	(4) Lessees, tenants, reputed lessees or reputed tenants	(5) Occupiers	(6) Other persons with interests
12/16	All interests and rights in 367 square metres, or thereabouts, of woodland and public bridleway (BW 8) situated to the south west of Clearmount and to the north east of Birchmere Scout Camp Site, in the Borough of Guildford, designated as a Site of Special Scientific Interest and Common Land Appears on Sheet 12	Surrey County Council c/o Head of Legal Services County Hall Penrhyn Road Kingston upon Thames KT1 2DN	Surrey Wildlife Trust School Lane Pirbright Woking GU24 0JN (as reputed leaseholder)	Surrey Wildlife Trust School Lane Pirbright Woking GU24 0JN Surrey County Council c/o Head of Legal Services County Hall Penrhyn Road Kingston upon Thames KT1 2DN (in respect of public bridleway (BW 8))	Unknown (see Part 2 for a description)
12/17	Acquisition of rights over and temporary possession and use of 5 square metres, or thereabouts, of woodland situated to the south of Clearmount and to the north east of Birchmere Scout Camp Site, in the Borough of Guildford, designated as a Site of Special Scientific Interest and Common Land Appears on Sheet 12	Surrey County Council c/o Head of Legal Services County Hall Penrhyn Road Kingston upon Thames KT1 2DN	Surrey Wildlife Trust School Lane Pirbright Woking GU24 0JN	Surrey Wildlife Trust School Lane Pirbright Woking GU24 0JN	Unknown (see Part 2 for a description)



			CATEGORY 1		CATEGORY 2
(1) Number on Plan	(2) Extent, description and situation of land or right to be acquired	(3) Owners or reputed owners	(4) Lessees, tenants, reputed lessees or reputed tenants	(5) Occupiers	(6) Other persons with interests
12/18	Acquisition of rights over and temporary possession and use of 592 square metres, or thereabouts, of woodland and public footpath (FP 10) situated to the south of Clearmount and to the north east of Birchmere Scout Camp Site, in the Borough of Guildford, designated as a Site of Special Scientific Interest and Common Land Appears on Sheet 12	Highways England Company Limited Bridge House 1 Walnut Tree Close Guildford GU1 4LZ	Highways England Company Limited Bridge House 1 Walnut Tree Close Guildford GU1 4LZ Surrey Wildlife Trust School Lane Pirbright Woking GU24 0JN	Surrey County Council c/o Head of Legal Services County Hall Penrhyn Road Kingston upon Thames KT1 2DN (in respect of public footpath (FP 10)) Surrey Wildlife Trust School Lane Pirbright Woking GU24 0JN Mark Jeremy Orton KPMG LLP One Snowhill Snow Hill Queensway Birmingham B4 6GH (in respect of national roads telecommunications services) (as liquidator to GeneSYS Telecommunications Limited) Nicholas James Timpson KPMG LLP One Snowhill Snow Hill Queensway Birmingham B4 6GH (in respect of national roads telecommunications Limited) Nicholas James Timpson KPMG LLP One Snowhill Snow Hill Queensway Birmingham B4 6GH (in respect of national roads telecommunications services) (as liquidator to GeneSYS Telecommunications Limited)	NONE
12/19	NUMBER NOT USED	NUMBER NOT USED	NUMBER NOT USED	NUMBER NOT USED	NUMBER NOT USED
12/20	NUMBER NOT USED	NUMBER NOT USED	NUMBER NOT USED	NUMBER NOT USED	NUMBER NOT USED
12/21	NUMBER NOT USED	NUMBER NOT USED	NUMBER NOT USED	NUMBER NOT USED	NUMBER NOT USED



			CATEGORY 1		CATEGORY 2
(1) Number on Plan	(2) Extent, description and situation of land or right to be acquired	(3) Owners or reputed owners	(4) Lessees, tenants, reputed lessees or reputed tenants	(5) Occupiers	(6) Other persons with interests
12/22	NUMBER NOT USED	NUMBER NOT USED	NUMBER NOT USED	NUMBER NOT USED	NUMBER NOT USED
12/23	Acquisition of rights over and temporary possession and use of 6 square metres, or thereabouts, of wooded area situated to the south of Clearmount and to the north east of Birchmere Scout Camp Site, in the Borough of Guildford, designated as a Site of Special Scientific Interest and Common Land Appears on Sheet 12	Surrey County Council c/o Head of Legal Services County Hall Penrhyn Road Kingston upon Thames KT1 2DN	Surrey Wildlife Trust School Lane Pirbright Woking GU24 0JN (as reputed leaseholder)	Surrey Wildlife Trust School Lane Pirbright Woking GU24 0JN	Unknown (see Part 2 for a description)
12/24	NUMBER NOT USED	NUMBER NOT USED	NUMBER NOT USED	NUMBER NOT USED	NUMBER NOT USED
12/25	Acquisition of rights over and temporary possession and use of 1,996 square metres, or thereabouts, of drain, track, grassland and woodland situated to the north west of Cockcrow Hill and to the north east of Birchmere Scout Camp Site, in the Borough of Guildford, designated as a Site of Special Scientific Interest and Common Land Appears on Sheet 12	Surrey County Council c/o Head of Legal Services County Hall Penrhyn Road Kingston upon Thames KT1 2DN	Surrey Wildlife Trust School Lane Pirbright Woking GU24 0JN (as reputed leaseholder)	Surrey Wildlife Trust School Lane Pirbright Woking GU24 0JN	Unknown (see Part 2 for a description)
12/25a	Temporary possession and use of 528 square metres, or thereabouts, of track and woodland situated to the north west of Cockcrow Hill and to the north east of Birchmere Scout Camp Site, in the Borough of Guildford, designated as a Site of Special Scientific Interest and Common Land Appears on Sheet 12	Surrey County Council c/o Head of Legal Services County Hall Penrhyn Road Kingston upon Thames KT1 2DN	Surrey Wildlife Trust School Lane Pirbright Woking GU24 0JN (as reputed leaseholder)	Surrey Wildlife Trust School Lane Pirbright Woking GU24 0JN	Unknown (see Part 2 for a description)



			CATEGORY 1		CATEGORY 2
(1) Number on Plan	(2) Extent, description and situation of land or right to be acquired	(3) Owners or reputed owners	(4) Lessees, tenants, reputed lessees or reputed tenants	(5) Occupiers	(6) Other persons with interests
12/25b	Acquisition of rights over and temporary possession and use of 315 square metres, or thereabouts, of woodland situated to the north west of Cockcrow Hill and to the north east of Birchmere Scout Camp Site, in the Borough of Guildford, designated as a Site of Special Scientific Interest and Common Land Appears on Sheet 12	Surrey County Council c/o Head of Legal Services County Hall Penrhyn Road Kingston upon Thames KT1 2DN	Surrey Wildlife Trust School Lane Pirbright Woking GU24 OJN (as reputed leaseholder)	Surrey Wildlife Trust School Lane Pirbright Woking GU24 0JN Southern Gas Networks plc St. Lawrence House Station Approach Horley RH6 9HJ (in respect of underground gas mains)	Southern Gas Networks plc St. Lawrence House Station Approach Horley RH6 9HJ (see Part 2 for a description) Unknown (see Part 2 for a description)
12/25c	Acquisition of rights over and temporary possession and use of 723 square metres, or thereabouts, of woodland situated to the north west of Cockcrow Hill and to the north east of Birchmere Scout Camp Site, in the Borough of Guildford, designated as a Site of Special Scientific Interest and Common Land Appears on Sheet 12	Surrey County Council c/o Head of Legal Services County Hall Penrhyn Road Kingston upon Thames KT1 2DN	Surrey Wildlife Trust School Lane Pirbright Woking GU24 0JN (as reputed leaseholder)	Surrey Wildlife Trust School Lane Pirbright Woking GU24 0JN	Unknown (see Part 2 for a description)
12/25d	Temporary possession and use of 822 square metres, or thereabouts, of woodland and scrubland situated to the north west of Cockcrow Hill and to the north east of Birchmere Scout Camp Site, in the Borough of Guildford, designated as a Site of Special Scientific Interest and Common Land Appears on Sheet 12	Surrey County Council c/o Head of Legal Services County Hall Penrhyn Road Kingston upon Thames KT1 2DN	Surrey Wildlife Trust School Lane Pirbright Woking GU24 0JN (as reputed leaseholder)	Surrey Wildlife Trust School Lane Pirbright Woking GU24 0JN Southern Gas Networks plc St. Lawrence House Station Approach Horley RH6 9HJ (in respect of underground gas mains)	Southern Gas Networks plc St. Lawrence House Station Approach Horley RH6 9HJ (see Part 2 for a description) Unknown (see Part 2 for a description)



		CATEGORY 1 CATEGORY 2			
(1)	(2)	(3)	(4)	(5)	(6)
Number on Plan	Extent, description and situation of land or right to be acquired	Owners or reputed owners	Lessees, tenants, reputed lessees or reputed tenants	Occupiers	Other persons with interests
12/26	All interest and rights in 65 square metres, or thereabouts, of public bridleway (BW 8) and public footpath (FP 10) situated to the south of Clearmount and to the north east of Birchmere Scout Camp Site, in the Borough of Guildford, designated as a Site of Special Scientific Interest and Common Land Appears on Sheet 12	Highways England Company Limited Bridge House 1 Walnut Tree Close Guildford GU1 4LZ	Highways England Company Limited Bridge House 1 Walnut Tree Close Guildford GU1 4LZ	Surrey County Council c/o Head of Legal Services County Hall Penrhyn Road Kingston upon Thames KT1 2DN (in respect of public footpath (FP 10)) Mark Jeremy Orton KPMG LLP One Snowhill Snow Hill Queensway Birmingham B4 6GH (in respect of national roads telecommunications services) (as liquidator to GeneSYS Telecommunications Limited) Surrey County Council c/o Head of Legal Services County Hall Penrhyn Road Kingston upon Thames KT1 2DN (in respect of public bridleway (BW 8)) Nicholas James Timpson KPMG LLP One Snowhill Snow Hill Queensway Birmingham B4 6GH (in respect of national roads telecommunications services) (as liquidator to GeneSYS Telecommunications Limited) Highways England Company Limited Bridge House 1 Walnut Tree Close Guildford GU1 4LZ (as highway authority)	NONE




		CATEGORY 1 CATEGORY 2				
(1) Number on Plan	(2) Extent, description and situation of land or right to be acquired	(3) Owners or reputed owners	(4) Lessees, tenants, reputed lessees or reputed tenants	(5) Occupiers	(6) Other persons with interests	
12/27	Acquisition of rights over and temporary possession and use of 335 square metres, or thereabouts, of track, wooded area and public bridleway (BW 8) situated to the south west of Clearmount and to the north of Birchmere Scout Camp Site, in the Borough of Guildford, designated as a Site of Special Scientific Interest Appears on Sheet 12	Highways England Company Limited Bridge House 1 Walnut Tree Close Guildford GU1 4LZ	NONE	Mark Jeremy Orton KPMG LLP One Snowhill Snow Hill Queensway Birmingham B4 6GH (in respect of national roads telecommunications services) (as liquidator to GeneSYS Telecommunications Limited) Surrey County Council c/o Head of Legal Services County Hall Penrhyn Road Kingston upon Thames KT1 2DN (in respect of public bridleway (BW 8)) Nicholas James Timpson KPMG LLP One Snowhill Snow Hill Queensway Birmingham B4 6GH (in respect of national roads telecommunications services) (as liquidator to GeneSYS Telecommunications Limited) Highways England Company Limited Bridge House 1 Walnut Tree Close Guildford GU1 4LZ (as highway authority)	Broadland Properties Limited 137 Scalby Road Scarborough YO12 6TB (see Part 2 for a description)	



		CATEGORY 1 CATEGORY 2				
(1) Number on Plan	(2) Extent, description and situation of land or right to be acquired	(3) Owners or reputed owners	(4) Lessees, tenants, reputed lessees or reputed tenants	(5) Occupiers	(6) Other persons with interests	
12/28	Acquisition of rights over and temporary possession and use of 184 square metres, or thereabouts, of track and public bridleway (BW 8) situated to the south west of Clearmount and to the north east of Birchmere Scout Camp Site, in the Borough of Guildford, designated as a Site of Special Scientific Interest Appears on Sheet 12	Highways England Company Limited Bridge House 1 Walnut Tree Close Guildford GU1 4LZ	NONE	Mark Jeremy Orton KPMG LLP One Snowhill Snow Hill Queensway Birmingham B4 6GH (in respect of national roads telecommunications services) (as liquidator to GeneSYS Telecommunications Limited) Surrey County Council c/o Head of Legal Services County Hall Penrhyn Road Kingston upon Thames KT1 2DN (in respect of public bridleway (BW 8)) Nicholas James Timpson KPMG LLP One Snowhill Snow Hill Queensway Birmingham B4 6GH (in respect of national roads telecommunications services) (as liquidator to GeneSYS Telecommunications Limited) Highways England Company Limited Bridge House 1 Walnut Tree Close Guildford GU1 4LZ (as highway authority)	Broadland Properties Limited 137 Scalby Road Scarborough YO12 6TB (see Part 2 for a description)	



		CATEGORY 1 CATEGORY 2				
(1)	(2)	(3)	(4)	(5)	(6)	
Number on Plan	Extent, description and situation of land or right to be acquired	Owners or reputed owners	Lessees, tenants, reputed lessees or reputed tenants	Occupiers	Other persons with interests	
12/29	All interests and rights in 504 square metres, or thereabouts, of track, woodland, public footpath (FP 11) and public bridleway (BW 8) situated to the south west of Clearmount and to the north east of Birchmere Scout Camp Site, in the Borough of Guildford, designated as a Site of Special Scientific Interest Appears on Sheet 12	Highways England Company Limited Bridge House 1 Walnut Tree Close Guildford GU1 4LZ	NONE	Surrey County Council c/o Head of Legal Services County Hall Penrhyn Road Kingston upon Thames KT1 2DN (in respect of public footpath (FP 11)) Mark Jeremy Orton KPMG LLP One Snowhill Snow Hill Queensway Birmingham B4 6GH (in respect of national roads telecommunications services) (as liquidator to GeneSYS Telecommunications Limited) Surrey County Council c/o Head of Legal Services County Hall Penrhyn Road Kingston upon Thames KT1 2DN (in respect of public bridleway (BW 8)) Nicholas James Timpson KPMG LLP One Snowhill Snow Hill Queensway Birmingham B4 6GH (in respect of national roads telecommunications services) (as liquidator to GeneSYS Telecommunications Limited) Highways England Company Limited Bridge House 1 Walnut Tree Close Guildford GU1 4LZ (as highway authority)	Broadland Properties Limited 137 Scalby Road Scarborough YO12 6TB (see Part 2 for a description)	






			CATEGORY 1		CATEGORY 2
(1) Number on Plan	(2) Extent, description and situation of land or right to be acquired	(3) Owners or reputed owners	(4) Lessees, tenants, reputed lessees or reputed tenants	(5) Occupiers	(6) Other persons with interests
12/30	Acquisition of rights over and temporary possession and use of 10 square metres, or thereabouts, of track situated to the south west of Clearmount and to the north east of Birchmere Scout Camp Site, in the Borough of Guildford, designated as a Site of Special Scientific Interest Appears on Sheet 12	Highways England Company Limited Bridge House 1 Walnut Tree Close Guildford GU1 4LZ	NONE	Mark Jeremy Orton KPMG LLP One Snowhill Snow Hill Queensway Birmingham B4 6GH (in respect of national roads telecommunications services) (as liquidator to GeneSYS Telecommunications Limited) Nicholas James Timpson KPMG LLP One Snowhill Snow Hill Queensway Birmingham B4 6GH (in respect of national roads telecommunications services) (as liquidator to GeneSYS Telecommunications Limited) Highways England Company Limited Bridge House 1 Walnut Tree Close Guildford GU1 4LZ (as highway authority)	Broadland Properties Limited 137 Scalby Road Scarborough YO12 6TB (see Part 2 for a description)



		CATEGORY 1 CATEGORY 2				
(1) Number on Plan	(2) Extent, description and situation of land or right to be acquired	(3) Owners or reputed owners	(4) Lessees, tenants, reputed lessees or reputed tenants	(5) Occupiers	(6) Other persons with interests	
12/31	Acquisition of rights over and temporary possession and use of 211 square metres, or thereabouts, of woodland and public footpath (FP 11) situated to the south of Clearmount and to the north east of Birchmere Scout Camp Site, in the Borough of Guildford, designated as a Site of Special Scientific Interest and Common Land Appears on Sheet 12	Surrey County Council c/o Head of Legal Services County Hall Penrhyn Road Kingston upon Thames KT1 2DN	NONE	Surrey County Council c/o Head of Legal Services County Hall Penrhyn Road Kingston upon Thames KT1 2DN (in respect of public footpath (FP 11)) Mark Jeremy Orton KPMG LLP One Snowhill Snow Hill Queensway Birmingham B4 6GH (in respect of national roads telecommunications services) (as liquidator to GeneSYS Telecommunications Limited) Nicholas James Timpson KPMG LLP One Snowhill Snow Hill Queensway Birmingham B4 6GH (in respect of national roads telecommunications Limited) Nicholas James Timpson KPMG LLP One Snowhill Snow Hill Queensway Birmingham B4 6GH (in respect of national roads telecommunications services) (as liquidator to GeneSYS Telecommunications Limited) Highways England Company Limited Bridge House 1 Walnut Tree Close Guildford GU1 4LZ (as highway authority)	Unknown (see Part 2 for a description) Unknown (see Part 2 for a description)	



		CATEGORY 1 CATEGORY 2				
(1) Number on Plan	(2) Extent, description and situation of land or right to be acquired	(3) Owners or reputed owners	(4) Lessees, tenants, reputed lessees or reputed tenants	(5) Occupiers	(6) Other persons with interests	
12/32	All interests and rights in 268 square metres, or thereabouts, of woodland and public footpath (FP 11) situated to the south of Clearmount and to the north east of Birchmere Scout Camp Site, in the Borough of Guildford, designated as a Site of Special Scientific Interest and Common Land Appears on Sheet 12	Surrey County Council c/o Head of Legal Services County Hall Penrhyn Road Kingston upon Thames KT1 2DN Highways England Company Limited Bridge House 1 Walnut Tree Close Guildford GU1 4LZ (as highway authority)	NONE	Surrey County Council c/o Head of Legal Services County Hall Penrhyn Road Kingston upon Thames KT1 2DN (in respect of public footpath (FP 11)) Mark Jeremy Orton KPMG LLP One Snowhill Snow Hill Queensway Birmingham B4 6GH (in respect of national roads telecommunications services) (as liquidator to GeneSYS Telecommunications Limited) Nicholas James Timpson KPMG LLP One Snowhill Snow Hill Queensway Birmingham B4 6GH (in respect of national roads telecommunications services) (as liquidator to GeneSYS Telecommunications services) (as liquidator to GeneSYS Telecommunications Limited) Highways England Company Limited Bridge House 1 Walnut Tree Close Guildford GU1 4LZ (as highway authority)	Unknown (see Part 2 for a description) Unknown (see Part 2 for a description)	





				CATEGORY 2	
(1) Number on Plan	(2) Extent, description and situation of land or right to be acquired	(3) Owners or reputed owners	(4) Lessees, tenants, reputed lessees or reputed tenants	(5) Occupiers	(6) Other persons with interests
12/33	All interests and rights in 499 square metres, or thereabouts, of woodland and path situated to the south of Clearmount and to the north east of Birchmere Scout Camp Site, in the Borough of Guildford, designated as a Site of Special Scientific Interest and Common Land Appears on Sheet 12	Highways England Company Limited Bridge House 1 Walnut Tree Close Guildford GU1 4LZ	NONE	Mark Jeremy Orton KPMG LLP One Snowhill Snow Hill Queensway Birmingham B4 6GH (in respect of national roads telecommunications services) (as liquidator to GeneSYS Telecommunications Limited) Nicholas James Timpson KPMG LLP One Snowhill Snow Hill Queensway Birmingham B4 6GH (in respect of national roads telecommunications services) (as liquidator to GeneSYS Telecommunications Limited) Highways England Company Limited Bridge House 1 Walnut Tree Close Guildford GU1 4LZ (as highway authority)	Broadland Properties Limited 137 Scalby Road Scarborough YO12 6TB (see Part 2 for a description)



				CATEGORY 2	
(1) Number on Plan	(2) Extent, description and situation of land or right to be acquired	(3) Owners or reputed owners	(4) Lessees, tenants, reputed lessees or reputed tenants	(5) Occupiers	(6) Other persons with interests
12/33a	All interests and rights in 143 square metres, or thereabouts, of woodland and path situated to the south of Clearmount and to the north east of Birchmere Scout Camp Site, in the Borough of Guildford, designated as a Site of Special Scientific Interest and Common Land Appears on Sheet 12	Highways England Company Limited Bridge House 1 Walnut Tree Close Guildford GU1 4LZ	Highways England Company Limited Bridge House 1 Walnut Tree Close Guildford GU1 4LZ	Mark Jeremy Orton KPMG LLP One Snowhill Snow Hill Queensway Birmingham B4 6GH (in respect of national roads telecommunications services) (as liquidator to GeneSYS Telecommunications Limited) Nicholas James Timpson KPMG LLP One Snowhill Snow Hill Queensway Birmingham B4 6GH (in respect of national roads telecommunications services) (as liquidator to GeneSYS Telecommunications Limited) Highways England Company Limited Bridge House 1 Walnut Tree Close Guildford GU1 4LZ (as highway authority)	NONE



		CATEGORY 1 CATEGORY 2				
(1) Number on Plan	(2) Extent, description and situation of land or right to be acquired	(3) Owners or reputed owners	(4) Lessees, tenants, reputed lessees or reputed tenants	(5) Occupiers	(6) Other persons with interests	
12/34	Acquisition of rights over and temporary possession and use of 1,198 square metres, or thereabouts, of woodland and public footpath (FP 11) situated to the south east of Clearmount and to the north east of Birchmere Scout Camp Site, in the Borough of Guildford, designated as a Site of Special Scientific Interest and Common Land Appears on Sheet 12	Surrey County Council c/o Head of Legal Services County Hall Penrhyn Road Kingston upon Thames KT1 2DN	Surrey Wildlife Trust School Lane Pirbright Woking GU24 OJN (as reputed leaseholder)	Surrey Wildlife Trust School Lane Pirbright Woking GU24 0JN Southern Gas Networks plc St. Lawrence House Station Approach Horley RH6 9HJ (in respect of underground gas mains) Surrey County Council c/o Head of Legal Services County Hall Penrhyn Road Kingston upon Thames KT1 2DN (in respect of public footpath (FP 11))	Unknown (see Part 2 for a description)	
12/34a	Acquisition of rights over and temporary possession and use of 76 square metres, or thereabouts, of woodland and path situated to the south east of Clearmount and to the north east of Birchmere Scout Camp Site, in the Borough of Guildford, designated as a Site of Special Scientific Interest and Common Land Appears on Sheet 12	Surrey County Council c/o Head of Legal Services County Hall Penrhyn Road Kingston upon Thames KT1 2DN	Surrey Wildlife Trust School Lane Pirbright Woking GU24 0JN (as reputed leaseholder)	Surrey Wildlife Trust School Lane Pirbright Woking GU24 0JN Southern Gas Networks plc St. Lawrence House Station Approach Horley RH6 9HJ (in respect of underground gas mains)	Unknown (see Part 2 for a description)	



			CATEGORY 1		CATEGORY 2
(1) Number on Plan	(2) Extent, description and situation of land or right to be acquired	(3) Owners or reputed owners	(4) Lessees, tenants, reputed lessees or reputed tenants	(5) Occupiers	(6) Other persons with interests
12/34b	Acquisition of rights over and temporary possession and use of 349 square metres, or thereabouts, of woodland and path situated to the south east of Clearmount and to the north east of Birchmere Scout Camp Site, in the Borough of Guildford, designated as a Site of Special Scientific Interest and Common Land Appears on Sheet 12	Surrey County Council c/o Head of Legal Services County Hall Penrhyn Road Kingston upon Thames KT1 2DN	Surrey Wildlife Trust School Lane Pirbright Woking GU24 0JN (as reputed leaseholder)	Surrey Wildlife Trust School Lane Pirbright Woking GU24 0JN Southern Gas Networks plc St. Lawrence House Station Approach Horley RH6 9HJ (in respect of underground gas mains)	Southern Gas Networks plc St. Lawrence House Station Approach Horley RH6 9HJ (see Part 2 for a description) Unknown (see Part 2 for a description)
12/34c	Acquisition of rights over and temporary possession and use of 2,262 square metres, or thereabouts, of woodland and public footpath (FP 11) situated to the south east of Clearmount and to the north east of Birchmere Scout Camp Site, in the Borough of Guildford, designated as a Site of Special Scientific Interest and Common Land Appears on Sheet 12	Surrey County Council c/o Head of Legal Services County Hall Penrhyn Road Kingston upon Thames KT1 2DN	Surrey Wildlife Trust School Lane Pirbright Woking GU24 0JN (as reputed leaseholder)	Surrey Wildlife Trust School Lane Pirbright Woking GU24 0JN Southern Gas Networks plc St. Lawrence House Station Approach Horley RH6 9HJ (in respect of underground gas mains) Surrey County Council c/o Head of Legal Services County Hall Penrhyn Road Kingston upon Thames KT1 2DN (in respect of public footpath (FP 11))	Southern Gas Networks plc St. Lawrence House Station Approach Horley RH6 9HJ (see Part 2 for a description) Unknown (see Part 2 for a description)
12/35	NUMBER NOT USED	NUMBER NOT USED	NUMBER NOT USED	NUMBER NOT USED	NUMBER NOT USED
12/36	NUMBER NOT USED	NUMBER NOT USED	NUMBER NOT USED	NUMBER NOT USED	NUMBER NOT USED



			CATEGORY 1		CATEGORY 2
(1) Number on Plan	(2) Extent, description and situation of land or right to be acquired	(3) Owners or reputed owners	(4) Lessees, tenants, reputed lessees or reputed tenants	(5) Occupiers	(6) Other persons with interests
13/1	Temporary possession and use of 544 square metres, or thereabouts, of woodland situated to the north west of Breach Hill Wood and to the south east of Redhill Bottom, in the Borough of Elmbridge, designated as a Site of Special Scientific Interest and Common Land Appears on Sheet 13	Surrey County Council c/o Head of Legal Services County Hall Penrhyn Road Kingston upon Thames KT1 2DN	Surrey Wildlife Trust School Lane Pirbright Woking GU24 0JN	Surrey Wildlife Trust School Lane Pirbright Woking GU24 0JN	NONE
13/1a	Temporary possession and use of 5 square metres, or thereabouts, of woodland situated to the west of Breach Hill Wood and to the north east of Sandpit Hill, in the Borough of Elmbridge, designated as a Site of Special Scientific Interest and Open Space Appears on Sheet 13	Surrey County Council c/o Head of Legal Services County Hall Penrhyn Road Kingston upon Thames KT1 2DN	Surrey Wildlife Trust School Lane Pirbright Woking GU24 0JN	Surrey Wildlife Trust School Lane Pirbright Woking GU24 0JN	NONE
13/1b	All interests and rights in 153 square metres, or thereabouts, of woodland situated to the west of Breach Hill Wood and to the north east of Sandpit Hill, in the Borough of Elmbridge, designated as a Site of Special Scientific Interest and Common Land Appears on Sheet 13	Surrey County Council c/o Head of Legal Services County Hall Penrhyn Road Kingston upon Thames KT1 2DN	Surrey Wildlife Trust School Lane Pirbright Woking GU24 0JN	Surrey Wildlife Trust School Lane Pirbright Woking GU24 0JN	NONE
13/2	Acquisition of rights over and temporary possession and use of 1,147 square metres, or thereabouts, of woodland situated to the west of Breach Hill Wood and to north east of Sandpit Hill, in the Borough of Elmbridge, designated as a Site of Special Scientific Interest and Common Land Appears on Sheet 13	Surrey County Council c/o Head of Legal Services County Hall Penrhyn Road Kingston upon Thames KT1 2DN	Surrey Wildlife Trust School Lane Pirbright Woking GU24 0JN	Surrey Wildlife Trust School Lane Pirbright Woking GU24 0JN	NONE



			CATEGORY 1		CATEGORY 2
(1) Number on Plan	(2) Extent, description and situation of land or right to be acquired	(3) Owners or reputed owners	(4) Lessees, tenants, reputed lessees or reputed tenants	(5) Occupiers	(6) Other persons with interests
13/2a	All interests and rights in 296 square metres, or thereabouts, of woodland situated to the west of Breach Hill Wood and to the north east of Sandpit Hill, in the Borough of Elmbridge, designated as a Site of Special Scientific Interest and Common Land Appears on Sheet 13	Surrey County Council c/o Head of Legal Services County Hall Penrhyn Road Kingston upon Thames KT1 2DN	Surrey Wildlife Trust School Lane Pirbright Woking GU24 0JN	Surrey Wildlife Trust School Lane Pirbright Woking GU24 0JN	NONE
13/2b	All interests and rights in 34 square metres, or thereabouts, of woodland situated to the west of Breach Hill Wood and to the north east of Sandpit Hill, in the Borough of Elmbridge, designated as a Site of Special Scientific Interest and Open Space Appears on Sheet 13	Surrey County Council c/o Head of Legal Services County Hall Penrhyn Road Kingston upon Thames KT1 2DN	Surrey Wildlife Trust School Lane Pirbright Woking GU24 0JN	Surrey Wildlife Trust School Lane Pirbright Woking GU24 0JN	NONE
13/2c	All interests and rights in 256 square metres, or thereabouts, of woodland situated to the south west of Breach Hill Wood and to the north east of Sandpit Hill, in the Borough of Elmbridge, designated as a Site of Special Scientific Interest and Common Land Appears on Sheet 13	Surrey County Council c/o Head of Legal Services County Hall Penrhyn Road Kingston upon Thames KT1 2DN	Surrey Wildlife Trust School Lane Pirbright Woking GU24 0JN	Surrey Wildlife Trust School Lane Pirbright Woking GU24 0JN	NONE
13/2d	Acquisition of rights over and temporary possession and use of 1,127 square metres, or thereabouts, of woodland situated to the west of Breach Hill Wood and to the north east of Sandpit Hill, in the Borough of Elmbridge, designated as a Site of Special Scientific Interest and Common Land Appears on Sheet 13	Surrey County Council c/o Head of Legal Services County Hall Penrhyn Road Kingston upon Thames KT1 2DN	Surrey Wildlife Trust School Lane Pirbright Woking GU24 0JN	Surrey Wildlife Trust School Lane Pirbright Woking GU24 0JN	NONE



			CATEGORY 1		CATEGORY 2
(1) Number on Plan	(2) Extent, description and situation of land or right to be acquired	(3) Owners or reputed owners	(4) Lessees, tenants, reputed lessees or reputed tenants	(5) Occupiers	(6) Other persons with interests
13/2e	Acquisition of rights over and temporary possession and use of 493 square metres, or thereabouts, of woodland situated to the west of Breach Hill Wood and to the north east of Sandpit Hill, in the Borough of Elmbridge, designated as a Site of Special Scientific Interest and Common Land Appears on Sheet 13	Surrey County Council c/o Head of Legal Services County Hall Penrhyn Road Kingston upon Thames KT1 2DN	Surrey Wildlife Trust School Lane Pirbright Woking GU24 0JN	Surrey Wildlife Trust School Lane Pirbright Woking GU24 0JN	NONE
13/3	All interests and rights in 73,926 square metres, or thereabouts, of motorway (London Orbital Motorway (M25)) and woodland situated to the south of Breach Hill Wood and to the north of Telegraph Hill, in the Borough of Elmbridge Appears on Sheets 13 and 14	Highways England Company Limited Bridge House 1 Walnut Tree Close Guildford GU1 4LZ	Highways England Company Limited Bridge House 1 Walnut Tree Close Guildford GU1 4LZ	Mark Jeremy Orton KPMG LLP One Snowhill Snow Hill Queensway Birmingham B4 6GH (in respect of national roads telecommunications services) (as liquidator to GeneSYS Telecommunications Limited) Nicholas James Timpson KPMG LLP One Snowhill Snow Hill Queensway Birmingham B4 6GH (in respect of national roads telecommunications services) (as liquidator to GeneSYS Telecommunications Limited) Highways England Company Limited Bridge House 1 Walnut Tree Close Guildford GU1 4LZ (as highway authority)	Sally Katherine Benthall 12 Macaulay Road London SW4 0QX (see Part 2 for a description) Timothy John Ranger 17 Faroe Road London W14 0EL (see Part 2 for a description) Woodlands Ash Limited The Highlands London Road Addington West Malling ME19 5AL (see Part 2 for a description)



			CATEGORY 1		CATEGORY 2
(1) Number on Plan	(2) Extent, description and situation of land or right to be acquired	(3) Owners or reputed owners	(4) Lessees, tenants, reputed lessees or reputed tenants	(5) Occupiers	(6) Other persons with interests
13/3a	All interest and rights in 167 square metres, or thereabouts, of motorway (London Orbital Motorway (M25)) and woodland situated to the south of Breach Hill Wood and to the north west of Telegraph Hill, in the Borough of Elmbridge, designated as a Site of Special Scientific Interest and Common Land Appears on Sheet 13	Highways England Company Limited Bridge House 1 Walnut Tree Close Guildford GU1 4LZ	Highways England Company Limited Bridge House 1 Walnut Tree Close Guildford GU1 4LZ	Mark Jeremy Orton KPMG LLP One Snowhill Snow Hill Queensway Birmingham B4 6GH (in respect of national roads telecommunications services) (as liquidator to GeneSYS Telecommunications Limited) Nicholas James Timpson KPMG LLP One Snowhill Snow Hill Queensway Birmingham B4 6GH (in respect of national roads telecommunications services) (as liquidator to GeneSYS Telecommunications Limited) Highways England Company Limited Bridge House 1 Walnut Tree Close Guildford GU1 4LZ (as highway authority)	NONE
13/3b	No interests or rights to be acquired in 301 square metres, or thereabouts, of path and woodland situated to the south east of Breach Hill Wood and to the north east of Telegraph Hill, in the Borough of Elmbridge, designated as a Site of Special Scientific Interest and Common Land Appears on Sheet 13	Highways England Company Limited Bridge House 1 Walnut Tree Close Guildford GU1 4LZ	Highways England Company Limited Bridge House 1 Walnut Tree Close Guildford GU1 4LZ	Highways England Company Limited Bridge House 1 Walnut Tree Close Guildford GU1 4LZ (as highway authority)	NONE





		CATEGORY 1			CATEGORY 2
(1) Number on Plan	(2) Extent, description and situation of land or right to be acquired	(3) Owners or reputed owners	(4) Lessees, tenants, reputed lessees or reputed tenants	(5) Occupiers	(6) Other persons with interests
13/4	All interests and rights in 3,956 square metres, or thereabouts, of path and woodland situated to the south west of Breach Hill Wood and to the north west of Telegraph Hill, in the Borough of Elmbridge, designated as a Site of Special Scientific Interest and Common Land Appears on Sheet 13	Surrey County Council c/o Head of Legal Services County Hall Penrhyn Road Kingston upon Thames KT1 2DN	Surrey Wildlife Trust School Lane Pirbright Woking GU24 0JN	Surrey Wildlife Trust School Lane Pirbright Woking GU24 0JN	NONE
13/4a	All interests and rights in 100 square metres, or thereabouts, of woodland situated to the south west of Breach Hill Wood and to the north east of Sandpit Hill, in the Borough of Elmbridge, designated as a Site of Special Scientific Interest and Open Space Appears on Sheet 13	Surrey County Council c/o Head of Legal Services County Hall Penrhyn Road Kingston upon Thames KT1 2DN	Surrey Wildlife Trust School Lane Pirbright Woking GU24 0JN (as reputed leaseholder)	Surrey Wildlife Trust School Lane Pirbright Woking GU24 0JN (as reputed occupier)	NONE




			CATEGORY 1		CATEGORY 2
(1) Number on Plan	(2) Extent, description and situation of land or right to be acquired	(3) Owners or reputed owners	(4) Lessees, tenants, reputed lessees or reputed tenants	(5) Occupiers	(6) Other persons with interests
13/4b	All interests and rights in 384 square metres, or thereabouts, of motorway (London Orbital Motorway (M25)) situated to the south west of Breach Hill Wood and to the north east of Sandpit Hill, in the Borough of Elmbridge Appears on Sheet 13	Highways England Company Limited Bridge House 1 Walnut Tree Close Guildford GU1 4LZ (in respect of unregistered highway land)	NONE	Mark Jeremy Orton KPMG LLP One Snowhill Snow Hill Queensway Birmingham B4 6GH (in respect of national roads telecommunications services) (as liquidator to GeneSYS Telecommunications Limited) Nicholas James Timpson KPMG LLP One Snowhill Snow Hill Queensway Birmingham B4 6GH (in respect of national roads telecommunications services) (as liquidator to GeneSYS Telecommunications Limited) Highways England Company Limited Bridge House 1 Walnut Tree Close Guildford GU1 4LZ (as highway authority)	NONE
13/4c	Acquisition of rights over and temporary possession and use of 404 square metres, or thereabouts, of path and woodland situated to the south west of Breach Hill Wood and to the north east of Sandpit Hill, in the Borough of Elmbridge, designated as a Site of Special Scientific Interest and Common Land Appears on Sheet 13	Surrey County Council c/o Head of Legal Services County Hall Penrhyn Road Kingston upon Thames KT1 2DN	Surrey Wildlife Trust School Lane Pirbright Woking GU24 0JN	Surrey Wildlife Trust School Lane Pirbright Woking GU24 0JN	NONE



			CATEGORY 1		CATEGORY 2
(1) Number on Plan	(2) Extent, description and situation of land or right to be acquired	(3) Owners or reputed owners	(4) Lessees, tenants, reputed lessees or reputed tenants	(5) Occupiers	(6) Other persons with interests
13/4d	Acquisition of rights over and temporary possession and use of 95 square metres, or thereabouts, of woodland situated to the south west of Breach Hill Wood and to the north east of Sandpit Hill, in the Borough of Elmbridge, designated as a Site of Special Scientific Interest and Open Space Appears on Sheet 13	Surrey County Council c/o Head of Legal Services County Hall Penrhyn Road Kingston upon Thames KT1 2DN	Surrey Wildlife Trust School Lane Pirbright Woking GU24 0JN (as reputed leaseholder)	Surrey Wildlife Trust School Lane Pirbright Woking GU24 0JN (as reputed occupier)	NONE
13/4e	Acquisition of rights over and temporary possession and use of 294 square metres, or thereabouts, of woodland situated to the south east of Sandpit Hill and to the south west of Breach Hill Wood, in the Borough of Guildford, designated as a Site of Special Scientific Interest and Open Space Appears on Sheet 13	Surrey County Council c/o Head of Legal Services County Hall Penrhyn Road Kingston upon Thames KT1 2DN	Surrey Wildlife Trust School Lane Pirbright Woking GU24 0JN (as reputed leaseholder)	Surrey Wildlife Trust School Lane Pirbright Woking GU24 0JN (as reputed occupier)	NONE
13/4f	Acquisition of rights over and temporary possession and use of 72 square metres, or thereabouts, of woodland situated to the south east of Sandpit Hill and to the south west of Breach Hill Wood, in the Borough of Elmbridge, designated as a Site of Special Scientific Interest and Open Space Appears on Sheet 13	Surrey County Council c/o Head of Legal Services County Hall Penrhyn Road Kingston upon Thames KT1 2DN	Surrey Wildlife Trust School Lane Pirbright Woking GU24 0JN (as reputed leaseholder)	Surrey Wildlife Trust School Lane Pirbright Woking GU24 0JN (as reputed occupier)	NONE
13/4g	Acquisition of rights over and temporary possession and use of 243 square metres, or thereabouts, of path and woodland situated to the south east of Sandpit Hill and to the south west of Breach Hill Wood, in the Borough of Elmbridge, designated as a Site of Special Scientific Interest and Common Land Appears on Sheet 13	Surrey County Council c/o Head of Legal Services County Hall Penrhyn Road Kingston upon Thames KT1 2DN	Surrey Wildlife Trust School Lane Pirbright Woking GU24 0JN	Surrey Wildlife Trust School Lane Pirbright Woking GU24 0JN	NONE
13/5	NUMBER NOT USED	NUMBER NOT USED	NUMBER NOT USED	NUMBER NOT USED	NUMBER NOT USED



			CATEGORY 1		CATEGORY 2
(1) Number on	(2) Extent, description and situation of	(3)	(4)	(5) Occupiers	(6)
Plan	land or right to be acquired	Owners or reputed owners	Lessees, tenants, reputed lessees or reputed tenants	Occupiers	Other persons with interests
13/6	No interests or rights to be acquired in 55 square metres, or thereabouts, of path and woodland situated to the south west of Breach Hill Wood and to the south east of Sandpit Hill, in the Borough of Elmbridge, designated as a Site of Special Scientific Interest and Open Space Appears on Sheet 13	Surrey County Council c/o Head of Legal Services County Hall Penrhyn Road Kingston upon Thames KT1 2DN	Surrey Wildlife Trust School Lane Pirbright Woking GU24 0JN (as reputed leaseholder)	Surrey Wildlife Trust School Lane Pirbright Woking GU24 0JN (as reputed occupier)	NONE
13/7	No interests or rights to be acquired in 1,396 square metres, or thereabouts, of path and woodland situated to the south east of Redhill Bottom and to the south west of The Cottage, in the Borough of Elmbridge, designated as a Site of Special Scientific Interest and Common Land Appears on Sheet 13	Surrey County Council c/o Head of Legal Services County Hall Penrhyn Road Kingston upon Thames KT1 2DN	Surrey Wildlife Trust School Lane Pirbright Woking GU24 0JN	Surrey Wildlife Trust School Lane Pirbright Woking GU24 0JN	NONE
13/8	No interests or rights to be acquired in 1,009 square metres, or thereabouts, of path and woodland situated to the south of The Cottage and to the south west of Breach Hill Wood, in the Borough of Elmbridge, designated as a Site of Special Scientific Interest and Common Land Appears on Sheets 13 and 14	Surrey County Council c/o Head of Legal Services County Hall Penrhyn Road Kingston upon Thames KT1 2DN	Surrey Wildlife Trust School Lane Pirbright Woking GU24 0JN	Surrey Wildlife Trust School Lane Pirbright Woking GU24 0JN	NONE
13/9	Temporary possession and use of 4,733 square metres, or thereabouts, of woodland (Breach Hill Wood) situated to the east of Sandpit Hill and to the north west of The Cottage, in the Borough of Elmbridge Appears on Sheet 13	Sally Katherine Benthall 12 Macaulay Road London SW4 0QX Timothy John Ranger 17 Faroe Road London W14 0EL	NONE	Unknown	Woodlands Ash Limited The Highlands London Road Addington West Malling ME19 5AL (see Part 2 for a description)





			CATEGORY 1		CATEGORY 2
(1) Number on Plan	(2) Extent, description and situation of land or right to be acquired	(3) Owners or reputed owners	(4) Lessees, tenants, reputed lessees or reputed tenants	(5) Occupiers	(6) Other persons with interests
13/9a	All interests and rights in 827 square metres, or thereabouts, of woodland (Breach Hill Wood) situated to the east of Sandpit Hill and to the north west of The Cottage, in the Borough of Elmbridge Appears on Sheet 13	Sally Katherine Benthall 12 Macaulay Road London SW4 0QX Timothy John Ranger 17 Faroe Road London W14 0EL	NONE	Unknown	Woodlands Ash Limited The Highlands London Road Addington West Malling ME19 5AL (see Part 2 for a description)
13/9b	Acquisition of rights over and temporary possession and use of 80 square metres, or thereabouts, of woodland (Breach Hill Wood) situated to the east of Sandpit Hill and to the north west of The Cottage, in the Borough of Elmbridge Appears on Sheet 13	Sally Katherine Benthall 12 Macaulay Road London SW4 0QX Timothy John Ranger 17 Faroe Road London W14 0EL	NONE	Unknown	Woodlands Ash Limited The Highlands London Road Addington West Malling ME19 5AL (see Part 2 for a description)
13/9c	Acquisition of rights over and temporary possession and use of 801 square metres, or thereabouts, of woodland (Breach Hill Wood) situated to the east of Sandpit Hill and to the north west of The Cottage, in the Borough of Elmbridge Appears on Sheet 13	Sally Katherine Benthall 12 Macaulay Road London SW4 0QX Timothy John Ranger 17 Faroe Road London W14 0EL	NONE	Unknown	Woodlands Ash Limited The Highlands London Road Addington West Malling ME19 5AL (see Part 2 for a description)



			CATEGORY 2		
(1)	(2)	(3)	(4)	(5)	(6)
Number on	Extent, description and situation of	Owners or reputed owners	Lessees, tenants, reputed	Occupiers	Other persons with interests
Plan	land or right to be acquired		lessees or reputed tenants		
13/10	Acquisition of rights over and temporary possession and use of 7,393 square metres, or thereabouts, of public adopted highway (Pointers Road), overhead electricity distribution lines and overhead telecommunication lines situated to the north of Breach Hill Wood and to the north west of Telegraph Hill, in the Borough of Elmbridge Appears on Sheet 13	Unknown Sally Katherine Benthall 12 Macaulay Road London SW4 0QX (in respect of subsoil fronting land situated to the south west of The Dovecote, Pointers Road) Sally Katherine Benthall 12 Macaulay Road London SW4 0QX (in respect of subsoil fronting land situated to the west of The Dovecote, Pointers Road) Latchmere Securities Limited Latchmere House 134 South Street Dorking RH4 2EU (in respect of subsoil fronting land situated to the south of The Farmhouse, Pointers Road) Timothy John Ranger 17 Faroe Road London W14 0EL (in respect of subsoil fronting land situated to the south west of The Dovecote, Pointers Road) Timothy John Ranger 17 Faroe Road London W14 0EL (in respect of subsoil fronting land situated to the south west of The Dovecote, Pointers Road)	NONE	South Eastern Power Networks plc Newington House 237 Southwark Bridge Road London SE1 6NP (in respect of electrical apparatus) Affinity Water Limited Tamblin Way Hatfield AL10 9EZ (in respect of underground water mains) British Telecommunications plc 81 Newgate Street London EC1A 7AJ (in respect of underground telecommunications cables) British Telecommunications plc 81 Newgate Street London EC1A 7AJ (in respect of overhead telecommunication lines) South Eastern Power Networks plc Newington House 237 Southwark Bridge Road London SE1 6NP (in respect of overhead electricity distribution lines) Surrey County Council c/o Head of Legal Services County Hall Penrhyn Road Kingston upon Thames KT1 2DN (as highway authority)	NONE



			CATEGORY 1		CATEGORY 2
(1) Number on Plan	(2) Extent, description and situation of land or right to be acquired	(3) Owners or reputed owners	(4) Lessees, tenants, reputed lessees or reputed tenants	(5) Occupiers	(6) Other persons with interests
13/10 (cont'd)		Surrey County Council c/o Head of Legal Services County Hall Penrhyn Road Kingston upon Thames KT1 2DN (in respect of subsoil fronting land situated to the north west of The Dovecote, Pointers Road) Woodlands Ash Limited The Highlands London Road Addington West Malling ME19 5AL (in respect of subsoil fronting land situated to the south of The Dovecote, Pointers Road, Elmbridge) Woodlands Ash Limited The Highlands London Road Addington West Malling ME19 5AL (in respect of subsoil fronting The Cottage, Pointers Road, Cobham, KT11 1PL) Surrey County Council c/o Head of Legal Services County Hall Penrhyn Road Kingston upon Thames KT1 2DN (as highway authority)			



			CATEGORY 1		CATEGORY 2
(1) Number on Plan	(2) Extent, description and situation of land or right to be acquired	(3) Owners or reputed owners	(4) Lessees, tenants, reputed lessees or reputed tenants	(5) Occupiers	(6) Other persons with interests
13/11	Acquisition of rights over and temporary possession and use of 523 square metres, or thereabouts, of path, drain and woodland situated to the east of Redhill Bottom and to the north west of Breach Hill Wood, in the Borough of Elmbridge, designated as a Site of Special Scientific Interest and Common Land Appears on Sheet 13	Surrey County Council c/o Head of Legal Services County Hall Penrhyn Road Kingston upon Thames KT1 2DN	Surrey Wildlife Trust School Lane Pirbright Woking GU24 0JN	Surrey Wildlife Trust School Lane Pirbright Woking GU24 0JN	NONE
13/11a	Acquisition of rights over and temporary possession and use of 539 square metres, or thereabouts, of path and woodland situated to the east of Redhill Bottom and to the north west of Breach Hill Wood, in the Borough of Elmbridge, designated as a Site of Special Scientific Interest Appears on Sheet 13	Surrey County Council c/o Head of Legal Services County Hall Penrhyn Road Kingston upon Thames KT1 2DN	Surrey Wildlife Trust School Lane Pirbright Woking GU24 0JN	Surrey Wildlife Trust School Lane Pirbright Woking GU24 0JN Affinity Water Limited Tamblin Way Hatfield AL10 9EZ (in respect of underground water mains) British Telecommunications plc 81 Newgate Street London EC1A 7AJ (in respect of underground telecommunications cables)	NONE
13/12	NUMBER NOT USED	NUMBER NOT USED	NUMBER NOT USED	NUMBER NOT USED	NUMBER NOT USED
13/13	NUMBER NOT USED	NUMBER NOT USED	NUMBER NOT USED	NUMBER NOT USED	NUMBER NOT USED





			CATEGORY 1		CATEGORY 2
(1) Number on Plan	(2) Extent, description and situation of land or right to be acquired	(3) Owners or reputed owners	(4) Lessees, tenants, reputed lessees or reputed tenants	(5) Occupiers	(6) Other persons with interests
13/14	Acquisition of rights over and temporary possession and use of 27,927 square metres, or thereabouts, of woodland, paths and private track situated to the south of Breach Hill Wood and to the south east of Sandpit Hill, in the Borough of Elmbridge, designated as a Site of Special Scientific Interest and Common Land Appears on Sheets 13 and 25	Surrey County Council c/o Head of Legal Services County Hall Penrhyn Road Kingston upon Thames KT1 2DN	Surrey Wildlife Trust School Lane Pirbright Woking GU24 0JN	Surrey Wildlife Trust School Lane Pirbright Woking GU24 0JN	NONE
13/15	Acquisition of rights over and temporary possession and use of 6,153 square metres, or thereabouts, of woodland and path situated to the south west of Breach Hill Wood and to the south east of Sandpit Hill, in the Borough of Elmbridge, designated as a Site of Special Scientific Interest and Open Space Appears on Sheets 13 and 25	Surrey County Council c/o Head of Legal Services County Hall Penrhyn Road Kingston upon Thames KT1 2DN	Surrey Wildlife Trust School Lane Pirbright Woking GU24 0JN (as reputed leaseholder)	Surrey Wildlife Trust School Lane Pirbright Woking GU24 0JN (as reputed occupier)	NONE



				CATEGORY 2	
(1) Number on	(2) Extent, description and situation of	(3) Owners or reputed owners	(4) Lessees, tenants, reputed	(5) Occupiers	(6) Other persons with interests
Plan	land or right to be acquired	·	lessees or reputed tenants	-	·
13/16	No interests or rights to be acquired in 14,848 square metres, or thereabouts, of motorway (London Orbital Motorway (M25)), path and woodland situated to the west of Breach Hill Wood and to the south east of Redhill Bottom, in the Borough of Elmbridge which remains as Historic Common Land Appears on Sheet 13	Highways England Company Limited Bridge House 1 Walnut Tree Close Guildford GU1 4LZ	Highways England Company Limited Bridge House 1 Walnut Tree Close Guildford GU1 4LZ	Mark Jeremy Orton KPMG LLP One Snowhill Snow Hill Queensway Birmingham B4 6GH (in respect of national roads telecommunications services) (as liquidator to GeneSYS Telecommunications Limited) Nicholas James Timpson KPMG LLP One Snowhill Snow Hill Queensway Birmingham B4 6GH (in respect of national roads telecommunications services) (as liquidator to GeneSYS Telecommunications Limited) Highways England Company Limited Bridge House 1 Walnut Tree Close Guildford GU1 4LZ (as highway authority)	NONE
14/1	NUMBER NOT USED	NUMBER NOT USED	NUMBER NOT USED	NUMBER NOT USED	NUMBER NOT USED
14/2	NUMBER NOT USED	NUMBER NOT USED	NUMBER NOT USED	NUMBER NOT USED	NUMBER NOT USED
14/3	NUMBER NOT USED	NUMBER NOT USED	NUMBER NOT USED	NUMBER NOT USED	NUMBER NOT USED
14/4	NUMBER NOT USED	NUMBER NOT USED	NUMBER NOT USED	NUMBER NOT USED	NUMBER NOT USED
14/5	NUMBER NOT USED	NUMBER NOT USED	NUMBER NOT USED	NUMBER NOT USED	NUMBER NOT USED
14/6	NUMBER NOT USED	NUMBER NOT USED	NUMBER NOT USED	NUMBER NOT USED	NUMBER NOT USED



			CATEGORY 1		CATEGORY 2
(1) Number on Plan	(2) Extent, description and situation of land or right to be acquired	(3) Owners or reputed owners	(4) Lessees, tenants, reputed lessees or reputed tenants	(5) Occupiers	(6) Other persons with interests
14/7	All interests and rights in 30 square metres, or thereabouts, of wooded area situated to the south east of The Lodge and to the north of Clock Tower Farm, in the Borough of Elmbridge Appears on Sheet 14	Piers Alexander Grundy The Lodge Hatchford Park Pointers Road Cobham KT11 1PH	NONE	Piers Alexander Grundy The Lodge Hatchford Park Pointers Road Cobham KT11 1PH	Highways England Company Limited Bridge House 1 Walnut Tree Close Guildford GU1 4LZ (see Part 2 for a description) National Westminster Bank plc 250 Bishopsgate London EC2M 4AA (as mortgagee to Piers Alexander Grundy in respect of a legal charge dated 26 July 2010 registered under title SY613379)
14/8	No interests or rights to be acquired in 321 square metres, or thereabouts, of woodland and path situated to the south west of The Lodge and to the south of Telegraph Hill, in the Borough of Elmbridge, designated as a Site of Special Scientific Interest and Open Space Appears on Sheet 14	Surrey County Council c/o Head of Legal Services County Hall Penrhyn Road Kingston upon Thames KT1 2DN	Surrey Wildlife Trust School Lane Pirbright Woking GU24 0JN	Surrey Wildlife Trust School Lane Pirbright Woking GU24 0JN	NONE
14/9	No interests or rights to be acquired in 197 square metres, or thereabouts, of woodland, path and public bridleway (BW 69) situated to the north west of Clock Tower Farm and to the south of the Semaphore Tower, in the Borough of Elmbridge, designated as a Site of Special Scientific Interest and Common Land Appears on Sheet 14	Surrey County Council c/o Head of Legal Services County Hall Penrhyn Road Kingston upon Thames KT1 2DN	Surrey Wildlife Trust School Lane Pirbright Woking GU24 0JN	Surrey Wildlife Trust School Lane Pirbright Woking GU24 0JN Surrey County Council c/o Head of Legal Services County Hall Penrhyn Road Kingston upon Thames KT1 2DN (in respect of public bridleway (BW 69))	NONE



			CATEGORY 1		CATEGORY 2
(1) Number on Plan	(2) Extent, description and situation of land or right to be acquired	(3) Owners or reputed owners	(4) Lessees, tenants, reputed lessees or reputed tenants	(5) Occupiers	(6) Other persons with interests
14/10	No interests or rights to be acquired in 3,180 square metres, or thereabouts, of motorway (London Orbital Motorway (M25)), path, woodland and footbridge carrying private road and public bridleway (BW 69) over motorway situated to the east of The Semaphore Tower and to the west of The Lodge, in the Borough of Elmbridge which remains as Historic Common Land Appears on Sheet 14	Highways England Company Limited Bridge House 1 Walnut Tree Close Guildford GU1 4LZ	Highways England Company Limited Bridge House 1 Walnut Tree Close Guildford GU1 4LZ	British Telecommunications plc 81 Newgate Street London EC1A 7AJ (in respect of underground telecommunications cables) Surrey County Council c/o Head of Legal Services County Hall Penrhyn Road Kingston upon Thames KT1 2DN (in respect of public bridleway (BW 69)) Mark Jeremy Orton KPMG LLP One Snowhill Snow Hill Queensway Birmingham B4 6GH (in respect of national roads telecommunications services) (as liquidator to GeneSYS Telecommunications Limited)	Sally Katherine Benthall 12 Macaulay Road London SW4 0QX (see Part 2 for a description) Brian Charles Cooke Suite 6 The Saxe-Coburg Hatchford Manor Ockham Lane Cobham KT11 1LH (see Part 2 for a description) Peter Douglas Hardyment Flat 7 Hatchford Manor Ockham Lane Cobham KT11 1LH (see Part 2 for a description) Eric Harris Flat 5 Hatchford Manor Ockham Lane Cobham KT11 1LH (see Part 2 for a description)



			CATEGORY 1		CATEGORY 2
(1) Number on Plan	(2) Extent, description and situation of land or right to be acquired	(3) Owners or reputed owners	(4) Lessees, tenants, reputed lessees or reputed tenants	(5) Occupiers	(6) Other persons with interests
14/10 (cont'd)				Nicholas James Timpson KPMG LLP One Snowhill Snow Hill Queensway Birmingham B4 6GH (in respect of national roads telecommunications services) (as liquidator to GeneSYS Telecommunications Limited) Highways England Company Limited Bridge House 1 Walnut Tree Close Guildford GU1 4LZ (as highway authority)	Hatchford Manor Freehold Limited c/o Fairoak Estate Management Limited Building 3 Chiswick Park 566 Chiswick High Road London W4 5YA (see Part 2 for a description) Christopher John Norman New March House Horsley Road Cobham KT11 3JY (see Part 2 for a description) Timothy John Ranger 17 Faroe Road London W14 0EL (see Part 2 for a description) Unknown (see Part 2 for a description) Unknown (see Part 2 for a description) Woodlands Ash Limited The Highlands London Road Addington West Malling ME19 5AL (see Part 2 for a description)




			CATEGORY 1		CATEGORY 2
(1)	(2)	(3)	(4)	(5)	(6)
Number on Plan	Extent, description and situation of land or right to be acquired	Owners or reputed owners	Lessees, tenants, reputed lessees or reputed tenants	Occupiers	Other persons with interests
14/11	All interests and rights in 53,494 square metres, or thereabouts, of motorway (London Orbital Motorway (M25)), path and woodland under footbridge carrying private road and public bridleway (BW 69) situated to the south of Lodge Copse and to the north of Clock Tower Farm, in the Borough of Elmbridge Appears on Sheets 14 and 15	Highways England Company Limited Bridge House 1 Walnut Tree Close Guildford GU1 4LZ	NONE	British Telecommunications plc 81 Newgate Street London EC1A 7AJ (in respect of underground telecommunications cables) Surrey County Council c/o Head of Legal Services County Hall Penrhyn Road Kingston upon Thames KT1 2DN (in respect of public bridleway (BW 69)) Mark Jeremy Orton KPMG LLP One Snowhill Snow Hill Queensway Birmingham B4 6GH (in respect of national roads telecommunications services) (as liquidator to GeneSYS Telecommunications Limited) Nicholas James Timpson KPMG LLP One Snowhill Snow Hill Queensway Birmingham B4 6GH (in respect of national roads telecommunications Limited) Nicholas James Timpson KPMG LLP One Snowhill Snow Hill Queensway Birmingham B4 6GH (in respect of national roads telecommunications services) (as liquidator to GeneSYS Telecommunications Limited) Highways England Company Limited Bridge House 1 Walnut Tree Close Guildford GU1 4LZ (as highway authority)	Christopher John Norman New March House Horsley Road Cobham KT11 3JY (see Part 2 for a description) Clementine Sian Damante Shipp Brook Cottage Hatchford Park Ockham Lane Cobham KT11 1LW (see Part 2 for a description) Southern Gas Networks plc St. Lawrence House Station Approach Horley RH6 9HJ (see Part 2 for a description) Surrey County Council c/o Head of Legal Services County Hall Penrhyn Road Kingston upon Thames KT1 2DN (see Part 2 for a description)
15/1	NUMBER NOT USED	NUMBER NOT USED	NUMBER NOT USED	NUMBER NOT USED	NUMBER NOT USED



			CATEGORY 1		CATEGORY 2
(1) Number on Plan	(2) Extent, description and situation of land or right to be acquired	(3) Owners or reputed owners	(4) Lessees, tenants, reputed lessees or reputed tenants	(5) Occupiers	(6) Other persons with interests
15/2	NUMBER NOT USED	NUMBER NOT USED	NUMBER NOT USED	NUMBER NOT USED	NUMBER NOT USED
15/3	NUMBER NOT USED	NUMBER NOT USED	NUMBER NOT USED	NUMBER NOT USED	NUMBER NOT USED
15/4	All interests and rights in 600 square metres, or thereabouts, of motorway (London Orbital Motorway (M25)) under bridge carrying public adopted highway (Ockham Lane) situated to the north east of Little Brickfield Copse and to the south east of Pointers Green, in the Borough of Elmbridge Appears on Sheet 15	Highways England Company Limited Bridge House 1 Walnut Tree Close Guildford GU1 4LZ (in respect of unregistered highway land) Surrey County Council c/o Head of Legal Services County Hall Penrhyn Road Kingston upon Thames KT1 2DN (in respect of Ockham Lane) (as highway authority)	NONE	Mark Jeremy Orton KPMG LLP One Snowhill Snow Hill Queensway Birmingham B4 6GH (in respect of national roads telecommunications services) (as liquidator to GeneSYS Telecommunications Limited) Nicholas James Timpson KPMG LLP One Snowhill Snow Hill Queensway Birmingham B4 6GH (in respect of national roads telecommunications services) (as liquidator to GeneSYS Telecommunications Limited) Highways England Company Limited Bridge House 1 Walnut Tree Close Guildford GU1 4LZ (as highway authority) Surrey County Council c/o Head of Legal Services County Hall Penrhyn Road Kingston upon Thames KT1 2DN (in respect of Ockham Lane) (as highway authority)	Southern Gas Networks plc St. Lawrence House Station Approach Horley RH6 9HJ (see Part 2 for a description)



			CATEGORY 1		CATEGORY 2
(1) Number on Plan	(2) Extent, description and situation of land or right to be acquired	(3) Owners or reputed owners	(4) Lessees, tenants, reputed lessees or reputed tenants	(5) Occupiers	(6) Other persons with interests
15/5	All interests and rights in 11,708 square metres, or thereabouts, of motorway (London Orbital Motorway (M25)) situated to the east of Little Brickfield Copse and to the south east of Pointers Green, in the Borough of Elmbridge Appears on Sheets 15 and 16	Highways England Company Limited Bridge House 1 Walnut Tree Close Guildford GU1 4LZ	NONE	Mark Jeremy Orton KPMG LLP One Snowhill Snow Hill Queensway Birmingham B4 6GH (in respect of national roads telecommunications services) (as liquidator to GeneSYS Telecommunications Limited) Nicholas James Timpson KPMG LLP One Snowhill Snow Hill Queensway Birmingham B4 6GH (in respect of national roads telecommunications services) (as liquidator to GeneSYS Telecommunications Limited) Highways England Company Limited Bridge House 1 Walnut Tree Close Guildford GU1 4LZ (as highway authority)	Southern Gas Networks plc St. Lawrence House Station Approach Horley RH6 9HJ (see Part 2 for a description)
15/6	NUMBER NOT USED	NUMBER NOT USED	NUMBER NOT USED	NUMBER NOT USED	NUMBER NOT USED






			CATEGORY 1		CATEGORY 2
(1) Number on Plan	(2) Extent, description and situation of land or right to be acquired	(3) Owners or reputed owners	(4) Lessees, tenants, reputed lessees or reputed tenants	(5) Occupiers	(6) Other persons with interests
15/7	All interests and rights in 252 square metres, or thereabouts, of motorway (London Orbital Motorway (M25)) and path situated to the south east of Poynters Farm and to the north east of Little Brickfield Copse, in the Borough of Elmbridge Appears on Sheets 15 and 16	Balfour Beatty Group Limited 5 Churchill Place Canary Wharf London E14 5HU Highways England Company Limited Bridge House 1 Walnut Tree Close Guildford GU1 4LZ (as highway authority)	NONE	Highways England Company Limited Bridge House 1 Walnut Tree Close Guildford GU1 4LZ (as highway authority)	Highways England Company Limited Bridge House 1 Walnut Tree Close Guildford GU1 4LZ (see Part 2 for a description) Southern Gas Networks plc St. Lawrence House Station Approach Horley RH6 9HJ (see Part 2 for a description) Unknown (see Part 2 for a description)
16/1	NUMBER NOT USED	NUMBER NOT USED	NUMBER NOT USED	NUMBER NOT USED	NUMBER NOT USED
16/2	All interests and rights in 31 square metres, or thereabouts, of woodland situated to the south west of Pondtail Farm and to the north east of Norton Lane, in the Borough of Elmbridge Appears on Sheet 16	Highways England Company Limited Bridge House 1 Walnut Tree Close Guildford GU1 4LZ (in respect of unregistered highway land)	NONE	Highways England Company Limited Bridge House 1 Walnut Tree Close Guildford GU1 4LZ (as highway authority)	NONE



			CATEGORY 1		CATEGORY 2
(1) Number on Plan	(2) Extent, description and situation of land or right to be acquired	(3) Owners or reputed owners	(4) Lessees, tenants, reputed lessees or reputed tenants	(5) Occupiers	(6) Other persons with interests
16/3	All interests and rights in 49,302 square metres, or thereabouts, of motorway (London Orbital Motorway (M25)), woodland and footbridge carrying public footpath (FP 75) situated to the south of Pondtail Farm and to the east of Norton Lane, in the Borough of Elmbridge Appears on Sheets 16 and 17	Highways England Company Limited Bridge House 1 Walnut Tree Close Guildford GU1 4LZ	NONE	Surrey County Council c/o Head of Legal Services County Hall Penrhyn Road Kingston upon Thames KT1 2DN (in respect of public footpath (FP 75)) Mark Jeremy Orton KPMG LLP One Snowhill Snow Hill Queensway Birmingham B4 6GH (in respect of national roads telecommunications services) (as liquidator to GeneSYS Telecommunications Limited) Nicholas James Timpson KPMG LLP One Snowhill Snow Hill Queensway Birmingham B4 6GH (in respect of national roads telecommunications services) (as liquidator to GeneSYS Telecommunications services) (as liquidator to GeneSYS Telecommunications Limited) Highways England Company Limited Bridge House 1 Walnut Tree Close Guildford GU1 4LZ (as highway authority)	NONE





			CATEGORY 1		CATEGORY 2
(1) Number on Plan	(2) Extent, description and situation of land or right to be acquired	(3) Owners or reputed owners	(4) Lessees, tenants, reputed lessees or reputed tenants	(5) Occupiers	(6) Other persons with interests
16/4	All interests and rights in 27 square metres, or thereabouts, of motorway (London Orbital Motorway (M25)) situated to the south of Pondtail Farm and to the east of Norton Lane, in the Borough of Elmbridge Appears on Sheet 16	Highways England Company Limited Bridge House 1 Walnut Tree Close Guildford GU1 4LZ	NONE	Mark Jeremy Orton KPMG LLP One Snowhill Snow Hill Queensway Birmingham B4 6GH (in respect of national roads telecommunications services) (as liquidator to GeneSYS Telecommunications Limited) Nicholas James Timpson KPMG LLP One Snowhill Snow Hill Queensway Birmingham B4 6GH (in respect of national roads telecommunications services) (as liquidator to GeneSYS Telecommunications Limited) Highways England Company Limited Bridge House 1 Walnut Tree Close Guildford GU1 4LZ (as highway authority)	NONE



		CATEGORY 1 CATEGORY 2				
(1) Number on Plan	(2) Extent, description and situation of land or right to be acquired	(3) Owners or reputed owners	(4) Lessees, tenants, reputed lessees or reputed tenants	(5) Occupiers	(6) Other persons with interests	
17/1	All interests and rights in 778 square metres, or thereabouts, of motorway (London Orbital Motorway (M25)) under bridge carrying public adopted highway (Horsley Road) situated to the south west of Hunters Lodge and to the north west of Filling Station, in the Borough of Elmbridge Appears on Sheet 17	Highways England Company Limited Bridge House 1 Walnut Tree Close Guildford GU1 4LZ (in respect of unregistered highway land) Surrey County Council c/o Head of Legal Services County Hall Penrhyn Road Kingston upon Thames KT1 2DN (in respect of Horsley Road) (as highway authority)	NONE	Mark Jeremy Orton KPMG LLP One Snowhill Snow Hill Queensway Birmingham B4 6GH (in respect of national roads telecommunications services) (as liquidator to GeneSYS Telecommunications Limited) Nicholas James Timpson KPMG LLP One Snowhill Snow Hill Queensway Birmingham B4 6GH (in respect of national roads telecommunications services) (as liquidator to GeneSYS Telecommunications Limited) Highways England Company Limited Bridge House 1 Walnut Tree Close Guildford GU1 4LZ (as highway authority) Surrey County Council c/o Head of Legal Services County Hall Penrhyn Road Kingston upon Thames KT1 2DN (in respect of Horsley Road) (as highway authority)	NONE	



			CATEGORY 1		CATEGORY 2
(1) Number on Plan	(2) Extent, description and situation of land or right to be acquired	(3) Owners or reputed owners	(4) Lessees, tenants, reputed lessees or reputed tenants	(5) Occupiers	(6) Other persons with interests
17/2	All interests and rights in 62,728 square metres, or thereabouts, of motorway (London Orbital Motorway (M25)) situated to the south west of New Barn Farm and to the south east of Hunters Lodge, in the Borough of Elmbridge Appears on Sheets 17 and 18	Highways England Company Limited Bridge House 1 Walnut Tree Close Guildford GU1 4LZ	NONE	Mark Jeremy Orton KPMG LLP One Snowhill Snow Hill Queensway Birmingham B4 6GH (in respect of national roads telecommunications services) (as liquidator to GeneSYS Telecommunications Limited) Nicholas James Timpson KPMG LLP One Snowhill Snow Hill Queensway Birmingham B4 6GH (in respect of national roads telecommunications services) (as liquidator to GeneSYS Telecommunications Limited) Highways England Company Limited Bridge House 1 Walnut Tree Close Guildford GU1 4LZ (as highway authority)	Extra MSA Cobham Limited Peterborough Services Great North Road Haddon Peterborough PE7 3UQ (see Part 2 for a description) South Eastern Power Networks plc Newington House 237 Southwark Bridge Road London SE1 6NP (see Part 2 for a description) Daphne Jean Young New Barn Farm Bookham Road Cobham KT11 3JS (see Part 2 for a description)



		CATEGORY 1 CATEGORY 2				
(1) Number on Plan	(2) Extent, description and situation of land or right to be acquired	(3) Owners or reputed owners	(4) Lessees, tenants, reputed lessees or reputed tenants	(5) Occupiers	(6) Other persons with interests	
18/1	All interests and rights in 597 square metres, or thereabouts, of public adopted highway (Bookham Road) under bridge carrying motorway (London Orbital Motorway (M25)) situated to the south east of New Barn Farm and to the north east of Balancing Pond, in the Borough of Elmbridge Appears on Sheet 18	Highways England Company Limited Bridge House 1 Walnut Tree Close Guildford GU1 4LZ Surrey County Council c/o Head of Legal Services County Hall Penrhyn Road Kingston upon Thames KT1 2DN (in respect of Bookham Road) (as highway authority)	NONE	Mark Jeremy Orton KPMG LLP One Snowhill Snow Hill Queensway Birmingham B4 6GH (in respect of national roads telecommunications services) (as liquidator to GeneSYS Telecommunications Limited) Nicholas James Timpson KPMG LLP One Snowhill Snow Hill Queensway Birmingham B4 6GH (in respect of national roads telecommunications services) (as liquidator to GeneSYS Telecommunications Limited) Highways England Company Limited Bridge House 1 Walnut Tree Close Guildford GU1 4LZ (as highway authority) Surrey County Council c/o Head of Legal Services County Hall Penrhyn Road Kingston upon Thames KT1 2DN (in respect of Bookham Road) (as highway authority)	Extra MSA Cobham Limited Peterborough Services Great North Road Haddon Peterborough PE7 3UQ (see Part 2 for a description)	




			CATEGORY 1		CATEGORY 2
(1) Number on Plan	(2) Extent, description and situation of land or right to be acquired	(3) Owners or reputed owners	(4) Lessees, tenants, reputed lessees or reputed tenants	(5) Occupiers	(6) Other persons with interests
20/1	No interests or rights to be acquired in 3,382 square metres, or thereabouts, of public adopted highway (Wisley Lane) and overhead telecommunication lines situated to the east of Aberconway House and to the south east of Oakland Lodge, in the Borough of Guildford Appears on Sheet 20	Unknown Surrey County Council c/o Head of Legal Services County Hall Penrhyn Road Kingston upon Thames KT1 2DN (in respect of subsoil fronting land situated to the east of Battleston Hill and to the west of Ockham Village Green) The Royal Horticultural Society 80 Vincent Square London SW1P 2PE (in respect of subsoil fronting land situated to the east of The Royal Horticultural Society's Gardens and to the north west of Ockham Village Green, Woking) Surrey County Council c/o Head of Legal Services County Hall Penrhyn Road Kingston upon Thames KT1 2DN (as highway authority)	NONE	British Telecommunications plc 81 Newgate Street London EC1A 7AJ (in respect of overhead telecommunication lines) Surrey County Council c/o Head of Legal Services County Hall Penrhyn Road Kingston upon Thames KT1 2DN (as highway authority)	NONE
20/1a	Temporary possession and use of 30 square metres, or thereabouts, of public adopted highway (Wisley Lane) situated to the south east of Oakland Lodge and to the north east of Aberconway House, in the Borough of Guildford, designated as a Site of Special Scientific Interest and Common Land Appears on Sheet 20	Surrey County Council c/o Head of Legal Services County Hall Penrhyn Road Kingston upon Thames KT1 2DN	NONE	Surrey Wildlife Trust School Lane Pirbright Woking GU24 0JN (as reputed occupier)	Unknown (see Part 2 for a description)



			CATEGORY 1		CATEGORY 2
(1) Number on Plan	(2) Extent, description and situation of land or right to be acquired	(3) Owners or reputed owners	(4) Lessees, tenants, reputed lessees or reputed tenants	(5) Occupiers	(6) Other persons with interests
20/1b	No interests or rights to be acquired in 120 square metres, or thereabouts, of woodland, public bridleway (BW 8) and overhead telecommunication lines situated to the north east of Battleston Hill and to the north west of Ockham Village Green, in the Borough of Guildford, designated as a Site of Special Scientific Interest and Common Land Appears on Sheet 20	Surrey County Council c/o Head of Legal Services County Hall Penrhyn Road Kingston upon Thames KT1 2DN	Surrey Wildlife Trust School Lane Pirbright Woking GU24 0JN (as reputed leaseholder)	Surrey Wildlife Trust School Lane Pirbright Woking GU24 0JN (as reputed occupier) British Telecommunications plc 81 Newgate Street London EC1A 7AJ (in respect of overhead telecommunication lines) Surrey County Council c/o Head of Legal Services County Hall Penrhyn Road Kingston upon Thames KT1 2DN (in respect of public bridleway (BW 8))	Unknown (see Part 2 for a description)
20/2	Acquisition of rights over and temporary possession and use of 5,393 square metres, or thereabouts, of woodland, footbridge and public bridleway (BW 8) situated to the south west of Pond Farm and to the north east of Oakland Lodge, in the Borough of Guildford, designated as a Site of Special Scientific Interest and Common Land Appears on Sheets 20 and 22	Surrey County Council c/o Head of Legal Services County Hall Penrhyn Road Kingston upon Thames KT1 2DN	Surrey Wildlife Trust School Lane Pirbright Woking GU24 0JN (as reputed leaseholder)	Surrey Wildlife Trust School Lane Pirbright Woking GU24 0JN (as reputed occupier) Surrey County Council c/o Head of Legal Services County Hall Penrhyn Road Kingston upon Thames KT1 2DN (in respect of public bridleway (BW 8))	Unknown (see Part 2 for a description)



			CATEGORY 1		CATEGORY 2
(1) Number on Plan	(2) Extent, description and situation of land or right to be acquired	(3) Owners or reputed owners	(4) Lessees, tenants, reputed lessees or reputed tenants	(5) Occupiers	(6) Other persons with interests
20/3	Acquisition of rights over and temporary possession and use of 12,338 square metres, or thereabouts, of woodland situated to the south west of Pond Farm and to the north east of Oakland Lodge, in the Borough of Guildford, designated as a Site of Special Scientific Interest and Open Space Appears on Sheets 20 and 22	Surrey County Council c/o Head of Legal Services County Hall Penrhyn Road Kingston upon Thames KT1 2DN	Surrey Wildlife Trust School Lane Pirbright Woking GU24 0JN (as reputed leaseholder)	Surrey Wildlife Trust School Lane Pirbright Woking GU24 0JN	NONE
20/4	Acquisition of rights over and temporary possession and use of 5,787 square metres, or thereabouts, of scrubland and woodland situated to the west of Pond Farm and to the north east of Oakland Lodge, in the Borough of Guildford, designated as a Site of Special Scientific Interest and Common Land Appears on Sheets 20 and 22	Surrey County Council c/o Head of Legal Services County Hall Penrhyn Road Kingston upon Thames KT1 2DN	Surrey Wildlife Trust School Lane Pirbright Woking GU24 0JN (as reputed leaseholder)	Surrey Wildlife Trust School Lane Pirbright Woking GU24 0JN (as reputed occupier)	Unknown (see Part 2 for a description)
20/5	Temporary possession and use of 30 square metres, or thereabouts, of private road, public footpath (FP 7) and woodland situated to the north east of Battleston Hill and to the east of Aberconway Cottage, in the Borough of Guildford Appears on Sheet 20	The Royal Horticultural Society 80 Vincent Square London SW1P 2PE	NONE	The Royal Horticultural Society 80 Vincent Square London SW1P 2PE	South Eastern Power Networks plc Newington House 237 Southwark Bridge Road London SE1 6NP (see Part 2 for a description) Unknown (see Part 2 for a description) Unknown (see Part 2 for a description)
21/1	Acquisition of rights over and temporary possession and use of 367 square metres, or thereabouts, of scrubland situated to the south west of Hut Hill Cottage and to the south of Pond Farm, in the Borough of Guildford, designated as a Site of Special Scientific Interest and Common Land Appears on Sheet 21	Surrey County Council c/o Head of Legal Services County Hall Penrhyn Road Kingston upon Thames KT1 2DN	Surrey Wildlife Trust School Lane Pirbright Woking GU24 0JN (as reputed leaseholder)	Surrey Wildlife Trust School Lane Pirbright Woking GU24 0JN (as reputed occupier)	Unknown (see Part 2 for a description)





			CATEGORY 1		CATEGORY 2
(1) Number on Plan	(2) Extent, description and situation of land or right to be acquired	(3) Owners or reputed owners	(4) Lessees, tenants, reputed lessees or reputed tenants	(5) Occupiers	(6) Other persons with interests
21/1a	Acquisition of rights over and temporary possession and use of 3,102 square metres, or thereabouts, of woodland and track situated to the north of Hut Hill Cottage and to the south east of Pond Farm, in the Borough of Guildford, designated as a Site of Special Scientific Interest and Common Land Appears on Sheet 21	Surrey County Council c/o Head of Legal Services County Hall Penrhyn Road Kingston upon Thames KT1 2DN	Surrey Wildlife Trust School Lane Pirbright Woking GU24 0JN (as reputed leaseholder)	Surrey Wildlife Trust School Lane Pirbright Woking GU24 0JN (as reputed occupier) British Telecommunications plc 81 Newgate Street London EC1A 7AJ (in respect of underground telecommunications cables)	Unknown (see Part 2 for a description)
21/2	Acquisition of rights over and temporary possession and use of 11,585 square metres, or thereabouts, of woodland situated to the west of Hut Hill Cottage and to the south of Pond Farm, in the Borough of Guildford, designated as a Site of Special Scientific Interest and Common Land Appears on Sheet 21	Surrey County Council c/o Head of Legal Services County Hall Penrhyn Road Kingston upon Thames KT1 2DN	Surrey Wildlife Trust School Lane Pirbright Woking GU24 0JN (as reputed leaseholder)	Surrey Wildlife Trust School Lane Pirbright Woking GU24 0JN (as reputed occupier)	Unknown (see Part 2 for a description)



		CATEGORY 1 CATEGORY 2				
(1)	(2)	(3)	(4)	(5)	(6)	
Number on Plan	Extent, description and situation of land or right to be acquired	Owners or reputed owners	Lessees, tenants, reputed lessees or reputed tenants	Occupiers	Other persons with interests	
23/1	Acquisition of rights over and temporary possession and use of 149 square metres, or thereabouts, of public adopted highway (Elm Lane) and overhead telecommunications lines situated to the north west of Orchard Cottage and to the south west of Ockham Village Green, in the Borough of Guildford Appears on Sheet 23	Unknown Amy Denise Barklam Orchard Cottage Elm Corner Ockham Woking GU23 6PX (in respect of subsoil fronting Orchard Cottage, Elm Corner, Ockham, Woking) Anthony Charles Barklam Orchard Cottage Elm Corner Ockham Woking GU23 6PX (in respect of subsoil fronting Orchard Cottage, Elm Corner, Ockham, Woking) Surrey County Council c/o Head of Legal Services County Hall Penrhyn Road Kingston upon Thames KT1 2DN (in respect of subsoil fronting woodland situated to the north west of Orchard Cottage, Woking) Unknown (in respect of subsoil fronting woodland situated to the west of Orchard Cottage, Woking) Surrey County Council c/o Head of Legal Services County Hall Penrhyn Road Kingston upon Thames KT1 2DN (as highway authority)	NONE	South Eastern Power Networks plc Newington House 237 Southwark Bridge Road London SE1 6NP (in respect of underground electricity distribution cables) British Telecommunications plc 81 Newgate Street London EC1A 7AJ (in respect of overhead telecommunication lines) Surrey County Council c/o Head of Legal Services County Hall Penrhyn Road Kingston upon Thames KT1 2DN (as highway authority)	NONE	



			CATEGORY 1			
(1) Number on Plan	(2) Extent, description and situation of land or right to be acquired	(3) Owners or reputed owners	(4) Lessees, tenants, reputed lessees or reputed tenants	(5) Occupiers	(6) Other persons with interests	
23/2	Temporary possession and use of 184 square metres, or thereabouts, of private accessway, wooded area, overhead electricity distribution lines and overhead telecommunication lines situated to the north of Orchard Cottage and to the west of Twenty Twelve, in the Borough of Guildford Appears on Sheet 23	Amy Denise Barklam Orchard Cottage Elm Corner Ockham Woking GU23 6PX Anthony Charles Barklam Orchard Cottage Elm Corner Ockham Woking GU23 6PX	NONE	Amy Denise Barklam Orchard Cottage Elm Corner Ockham Woking GU23 6PX Anthony Charles Barklam Orchard Cottage Elm Corner Ockham Woking GU23 6PX British Telecommunications plc 81 Newgate Street London EC1A 7AJ (in respect of underground telecommunications cables) British Telecommunications plc 81 Newgate Street London EC1A 7AJ (in respect of overhead telecommunication lines) South Eastern Power Networks plc Newington House 237 Southwark Bridge Road London SE1 6NP (in respect of overhead electricity distribution lines)	Barclays Bank UK plc 1 Churchill Place London E14 5HP (as mortgagee to Anthony Charles Barklam and Amy Denise Barklam in respect of a legal charge dated 25 November 2010 registered under title SY74182)	



			CATEGORY 1		CATEGORY 2
(1) Number on Plan	(2) Extent, description and situation of land or right to be acquired	(3) Owners or reputed owners	(4) Lessees, tenants, reputed lessees or reputed tenants	(5) Occupiers	(6) Other persons with interests
23/3	Temporary possession and use of 98 square metres, or thereabouts, of wooded area, overhead electricity distribution lines and overhead telecommunication lines situated to the north east of Orchard Cottage and to the west of Twenty Twelve, in the Borough of Guildford Appears on Sheet 23	Gillian Mary Cooper (address unknown) Unknown	NONE	Unknown British Telecommunications plc 81 Newgate Street London EC1A 7AJ (in respect of overhead telecommunication lines) South Eastern Power Networks plc Newington House 237 Southwark Bridge Road London SE1 6NP (in respect of overhead electricity distribution lines)	Surrey County Council c/o Head of Legal Services County Hall Penrhyn Road Kingston upon Thames KT1 2DN (see Part 2 for a description) Unknown (see Part 2 for a description)
23/4	All interests and rights in 28 square metres, or thereabouts, of wooded area and overhead electricity distribution lines situated to the north east of Orchard Cottage and to the west of Twenty Twelve, in the Borough of Guildford Appears on Sheet 23	Gillian Mary Cooper (address unknown) Unknown	NONE	Unknown South Eastern Power Networks plc Newington House 237 Southwark Bridge Road London SE1 6NP (in respect of overhead electricity distribution lines)	Surrey County Council c/o Head of Legal Services County Hall Penrhyn Road Kingston upon Thames KT1 2DN (see Part 2 for a description) Unknown (see Part 2 for a description)
23/5	Temporary possession and use of 11 square metres, or thereabouts, of track situated to the north east of Orchard Cottage and to the south west of Fellside Cottages, in the Borough of Guildford, designated as Open Space Appears on Sheet 23	Surrey County Council c/o Head of Legal Services County Hall Penrhyn Road Kingston upon Thames KT1 2DN	Surrey Wildlife Trust School Lane Pirbright Woking GU24 0JN (as reputed leaseholder)	Surrey Wildlife Trust School Lane Pirbright Woking GU24 0JN	NONE
23/6	Temporary possession and use of 10 square metres, or thereabouts, of track situated to the north east of Orchard Cottage and to the south west of Fellside Cottages, in the Borough of Guildford Appears on Sheet 23	Surrey County Council c/o Head of Legal Services County Hall Penrhyn Road Kingston upon Thames KT1 2DN	Surrey Wildlife Trust School Lane Pirbright Woking GU24 0JN (as reputed leaseholder)	Surrey Wildlife Trust School Lane Pirbright Woking GU24 0JN	NONE



			CATEGORY 1		CATEGORY 2
(1) Number on Plan	(2) Extent, description and situation of land or right to be acquired	(3) Owners or reputed owners	(4) Lessees, tenants, reputed lessees or reputed tenants	(5) Occupiers	(6) Other persons with interests
23/7	Temporary possession and use of 1,632 square metres, or thereabouts, of public adopted highway (Elm Lane) and overhead electricity distribution lines situated to the south of Ockham Village Green and to the north of Woodside Cottage, in the Borough of Guildford Appears on Sheets 23 and 24	Unknown Amy Denise Barklam Orchard Cottage Elm Corner Ockham Woking GU23 6PX (in respect of subsoil fronting Orchard Cottage, Elm Corner, Ockham, Woking) Anthony Charles Barklam Orchard Cottage Elm Corner Ockham Woking GU23 6PX (in respect of subsoil fronting Orchard Cottage, Elm Corner, Ockham, Woking) Elaine Brightman 2 Fellside Cottages Elm Corner Ockham Woking GU23 6PY (in respect of subsoil fronting 2 Fellside Cottages, Elm Corner, Ockham, Woking) Gillian Mary Cooper (address unknown) (in respect of subsoil fronting electricity substation situated to the north east of Orchard Cottage, Woking)	NONE	British Telecommunications plc 81 Newgate Street London EC1A 7AJ (in respect of underground telecommunications cables) South Eastern Power Networks plc Newington House 237 Southwark Bridge Road London SE1 6NP (in respect of underground electricity distribution cables) South Eastern Power Networks plc Newington House 237 Southwark Bridge Road London SE1 6NP (in respect of overhead electricity distribution lines) Surrey County Council c/o Head of Legal Services County Hall Penrhyn Road Kingston upon Thames KT1 2DN (as highway authority)	NONE



		CATEGORY 1 CATEGORY 2			CATEGORY 2
(1) Number on	(2)	(3)	(4)	(5)	(6)
Plan	Extent, description and situation of land or right to be acquired	Owners or reputed owners	Lessees, tenants, reputed lessees or reputed tenants	Occupiers	Other persons with interests
23/7 (cont'd)		Douglas Andrew Inge 1 Fellside Cottages Elm Corner Ockham Woking GU23 6PY (in respect of subsoil fronting 1 Fellside Cottages, Elm Corner, Ockham, Woking) Emily Tamsin Inge 1 Fellside Cottages Elm Corner Ockham Woking GU23 6PY (in respect of subsoil fronting 1 Fellside Cottages, Elm Corner, Ockham, Woking) Bridget Ruth Kendrick Twenty Twelve Elm Corner Ockham Woking GU23 6PX (in respect of subsoil fronting Twenty Twelve, Elm Corner, Ockham, Woking) Ockham Parish Council Ockham Parish Rooms Ockham Lane Ockham Woking GU23 6NP (in respect of subsoil fronting land situated to the north of Elm Corner and to the south of Ockham Village Green, Cobham)			



			CATEGORY 1		CATEGORY 2
(1)	(2)	(3)	(4)	(5)	(6)
Number on Plan	Extent, description and situation of land or right to be acquired	Owners or reputed owners	Lessees, tenants, reputed	Occupiers	Other persons with interests
Piali	land or right to be acquired		lessees or reputed tenants		
23/7		Anthony Robert Porter			
(cont'd)		2 Fellside Cottages			
		Elm Corner Ockham			
		Woking			
		GU23 6PY			
		(in respect of subsoil fronting 2			
		Fellside Cottages, Elm Corner, Ockham, Woking)			
		Ocknam, woking)			
		Frances Julia Porter			
		Woodside Cottage Elm Corner			
		Ockham			
		Woking			
		GU23 6PX			
		(in respect of subsoil fronting Woodside Cottage, Elm Corner,			
		Woking)			
		Gareth Morgan Porter			
		Woodside Cottage			
		Elm Corner Ockham			
		Woking			
		GU23 6PX			
		(in respect of subsoil fronting Woodside Cottage, Elm Corner,			
		Woking)			
		South Eastern Power Networks plc			
		Newington House			
		237 Southwark Bridge Road			
		London SE1 6NP			
		(in respect of subsoil fronting			
		woodland situated to the north of			
		Orchard Cottage, Woking)			
		Surrey County Council			
		c/o Head of Legal Services County Hall			
		Penrhyn Road			
		Kingston upon Thames			
		KT1 2DN			
		(in respect of subsoil fronting woodland situated to the north of			
		Orchard Cottage, Woking)			



		CATEGORY 1 CATEGORY			CATEGORY 2
(1)	(2)	(3)	(4)	(5)	(6)
Number on	Extent, description and situation of	Owners or reputed owners	Lessees, tenants, reputed	Occupiers	Other persons with interests
Plan	land or right to be acquired		lessees or reputed tenants		
23/7 (cont'd)		Surrey County Council c/o Head of Legal Services			
		County Hall Penrhyn Road Kingston upon Thames			
		KT1 2DN (in respect of subsoil fronting			
		woodland situated to the north west of Orchard Cottage, Woking)			
		Unknown (in respect of subsoil fronting electricity substation situated to the north east of Orchard Cottage, Woking)			
		Arran Rosemary Young Reynards			
		Elm Corner Ockham Woking			
		GU23 6PX			
		(in respect of subsoil fronting land situated to the north of Woodside Cottage and to the south of Ockham Village Green, Woking)			
		Peter lan Young			
		Reynards			
		Elm Corner Ockham			
		Woking GU23 6PX			
		(in respect of subsoil fronting land situated to the north of Woodside			
		Cottage and to the south of Ockham Village Green, Woking)			
		Surrey County Council c/o Head of Legal Services			
		County Hall Penrhyn Road			
		Kingston upon Thames KT1 2DN			
		(as highway authority)			



		CATEGORY 1 CATEGORY				
(1) Number on Plan	(2) Extent, description and situation of land or right to be acquired	(3) Owners or reputed owners	(4) Lessees, tenants, reputed lessees or reputed tenants	(5) Occupiers	(6) Other persons with interests	
24/1	Temporary possession and use of 81 square metres, or thereabouts, of public adopted highway (access to Elm Corner) situated to the north of Rose Cottage and to the east of Fellside Cottages, in the Borough of Guildford Appears on Sheet 24	Arran Rosemary Young Reynards Elm Corner Ockham Woking GU23 6PX Peter Ian Young Reynards Elm Corner Ockham Woking GU23 6PX Surrey County Council c/o Head of Legal Services County Hall Penrhyn Road Kingston upon Thames KT1 2DN (as highway authority)	NONE	Affinity Water Limited Tamblin Way Hatfield AL10 9EZ (in respect of underground water mains) Surrey County Council c/o Head of Legal Services County Hall Penrhyn Road Kingston upon Thames KT1 2DN (as highway authority)	Ashdale Land and Property Company Limited The Zurich Centre 3000 Parkway Whiteley Fareham PO15 7JZ (see Part 2 for a description) Helen Doris Louise Cowell Rose Cottage Elm Corner Ockham Woking GU23 6PX (see Part 2 for a description) Richard Jeremy Cowell Rose Cottage Elm Corner Ockham Woking GU23 6PX (see Part 2 for a description) Bridget Ruth Kendrick Twenty Twelve Elm Corner Ockham Woking GU23 6PX (see Part 2 for a description) Bridget Ruth Kendrick Twenty Twelve Elm Corner Ockham Woking GU23 6PX (see Part 2 for a description) Rachel Katherine McDonald South Acre Elm Corner Ockham Woking GU23 6PX (see Part 2 for a description)	



			CATEGORY 1		CATEGORY 2
(1) Number on Plan	(2) Extent, description and situation of land or right to be acquired	(3) Owners or reputed owners	(4) Lessees, tenants, reputed lessees or reputed tenants	(5) Occupiers	(6) Other persons with interests
24/1 (cont'd)					Stuart James McDonald South Acre Elm Corner Ockham Woking GU23 6PX (see Part 2 for a description) Frances Julia Porter Woodside Cottage Elm Corner Ockham Woking GU23 6PX (see Part 2 for a description) Gareth Morgan Porter Woodside Cottage Elm Corner Ockham Woking GU23 6PX (see Part 2 for a description)
24/2	Temporary possession and use of 5,038 square metres, or thereabouts, of public byway (BY525) situated to the south east of Ockham Village Green and to the north of Wilderness Cottage, in the Borough of Guildford Appears on Sheet 24	Unknown Highways England Company Limited Bridge House 1 Walnut Tree Close Guildford GU1 4LZ (in respect of subsoil fronting land situated to the east of Ockham Village Green and to the north of Wilderness Cottage, Cobham)	NONE	Surrey County Council c/o Head of Legal Services County Hall Penrhyn Road Kingston upon Thames KT1 2DN (in respect of public byway (BY525)) Affinity Water Limited Tamblin Way Hatfield AL10 9EZ (in respect of underground water mains)	C Henry Bond & Company Limited 23 St. Leonards Road Bexhill-on-Sea TN40 1HH (see Part 2 for a description) Bryan Edward Dean c/o DMH Stallard LLP 1st Floor Wonersh House Old Portsmouth Road The Guildway Guilford GU3 1LR (see Part 2 for a description)




		CATEGORY 1 CATEGORY 2			CATEGORY 2
(1)	(2)	(3)	(4)	(5)	(6)
Number on Plan	Extent, description and situation of land or right to be acquired	Owners or reputed owners	Lessees, tenants, reputed lessees or reputed tenants	Occupiers	Other persons with interests
24/2 (cont'd)		Ockham Parish Council Ockham Parish Rooms Ockham Lane Ockham Woking GU23 6NP (in respect of subsoil fronting land situated to the north of Elm Corner and to the south of Ockham Village Green, Cobham) Arran Rosemary Young Reynards Elm Corner Ockham Woking GU23 6PX (in respect of subsoil fronting land situated to the north of Woodside Cottage and to the south of Ockham Village Green, Woking) Peter lan Young Reynards Elm Corner Ockham Woking GU23 6PX (in respect of subsoil fronting land situated to the north of Woodside Cottage and to the south of Ockham Village Green, Woking) Surrey County Council cottage and to the south of Ockham Village Green, Woking) Surrey County Council cottage and to the south of Ockham Village Green, Woking) Surrey County Council cottage and to the south of Ockham Village Green, Woking) Surrey County Council cottage and to the south of Ockham Village Green, Woking) Surrey County Council cottage and to the south of Ockham Village Green, Woking) Surrey County Council cottage and to the south of Ockham Village Green, Woking) Surrey County Council cottage and to the south of Ockham Village Green, Woking)		South Eastern Power Networks plc Newington House 237 Southwark Bridge Road London SE1 6NP (in respect of underground electricity distribution cables) Surrey County Council c/o Head of Legal Services County Hall Penrhyn Road Kingston upon Thames KT1 2DN (as highway authority)	Bridgette Maria Hampton 1 Mount Pleasant Elm Corner Ockham Woking GU23 6PX (see Part 2 for a description) James Daniel Hampton 1 Mount Pleasant Elm Corner Ockham Woking GU23 6PX (see Part 2 for a description) Lucienne Maria Westbrook c/o DMH Stallard LLP 1st Floor Wonersh House Old Portsmouth Road The Guildway Guilford GU3 1LR (see Part 2 for a description)



		CATEGORY 1 CATEGORY 2			CATEGORY 2
(1) Number on Plan	(2) Extent, description and situation of land or right to be acquired	(3) Owners or reputed owners	(4) Lessees, tenants, reputed lessees or reputed tenants	(5) Occupiers	(6) Other persons with interests
24/3	Temporary possession and use of 469 square metres, or thereabouts, of private road (Hatch Lane), wooded area and public bridleway (BW 16) situated to the north of Wilderness Cottage and to the east of Fellside Cottages, in the Borough of Guildford, designated as a Site of Special Scientific Interest and Open Space Appears on Sheet 24	Highways England Company Limited Bridge House 1 Walnut Tree Close Guildford GU1 4LZ	NONE	Unknown Surrey County Council c/o Head of Legal Services County Hall Penrhyn Road Kingston upon Thames KT1 2DN (in respect of public bridleway (BW 16))	C Henry Bond & Company Limited 23 St. Leonards Road Bexhill-on-Sea TN40 1HH (see Part 2 for a description) Bryan Edward Dean c/o DMH Stallard LLP 1st Floor Wonersh House Old Portsmouth Road The Guildway Guilford GU3 1LR (see Part 2 for a description) Bridgette Maria Hampton 1 Mount Pleasant Elm Corner Ockham Woking GU23 6PX (see Part 2 for a description) James Daniel Hampton 1 Mount Pleasant Elm Corner Ockham Woking GU23 6PX (see Part 2 for a description) Lucienne Maria Westbrook c/o DMH Stallard LLP 1st Floor Wonersh House Old Portsmouth Road The Guildway Guilford GU3 1LR (see Part 2 for a description)



		CATEGORY 1 CATEGORY 2			CATEGORY 2
(1) Number on Plan	(2) Extent, description and situation of land or right to be acquired	(3) Owners or reputed owners	(4) Lessees, tenants, reputed lessees or reputed tenants	(5) Occupiers	(6) Other persons with interests
24/4	Temporary possession and use of 1,422 square metres, or thereabouts, of public adopted highway (Old Lane) situated to the south of Ockham Common Pool Car Park and to the north east of Wilderness Cottage, in the Borough of Guildford Appears on Sheets 24 and 25	Unknown Highways England Company Limited Bridge House 1 Walnut Tree Close Guildford GU1 4LZ (in respect of subsoil fronting land situated to the east of Ockham Village Green and to the north of Wilderness Cottage, Cobham) Unknown (in respect of subsoil fronting land situated to the north east of Heathside Cottage and to the east of Ockham Village Green, Cobham) Unknown (in respect of subsoil fronting land situated to the north of Wilderness Cottage and to the east of Bolder Mere, Cobham) Surrey County Council c/o Head of Legal Services County Hall Penrhyn Road Kingston upon Thames KT1 2DN (as highway authority)	NONE	Surrey County Council c/o Head of Legal Services County Hall Penrhyn Road Kingston upon Thames KT1 2DN (as highway authority)	NONE
24/4a	Temporary possession and use of 930 square metres, or thereabouts, of scrubland situated to the south of Ockham Common Pool Car Park and to the north east of Wilderness Cottage, in the Borough of Guildford, designated as a Site of Special Scientific Interest and Open Space Appears on Sheets 24 and 25	Surrey County Council c/o Head of Legal Services County Hall Penrhyn Road Kingston upon Thames KT1 2DN	Surrey Wildlife Trust School Lane Pirbright Woking GU24 0JN (as reputed leaseholder)	Surrey Wildlife Trust School Lane Pirbright Woking GU24 0JN (as reputed occupier)	NONE






			CATEGORY 1		CATEGORY 2
(1) Number on Plan	(2) Extent, description and situation of land or right to be acquired	(3) Owners or reputed owners	(4) Lessees, tenants, reputed lessees or reputed tenants	(5) Occupiers	(6) Other persons with interests
24/4b	Temporary possession and use of 76 square metres, or thereabouts, of woodland situated to the south west of Ockham Common Pool Carpark and to north west of Heathside Cottage, in the Borough of Guildford, designated as a Site of Special Scientific Interest and Open Space Appears on Sheet 24	Surrey County Council c/o Head of Legal Services County Hall Penrhyn Road Kingston upon Thames KT1 2DN	Surrey Wildlife Trust School Lane Pirbright Woking GU24 0JN (as reputed leaseholder)	Surrey Wildlife Trust School Lane Pirbright Woking GU24 0JN (as reputed occupier)	NONE
25/1	Acquisition of rights over and temporary possession and use of 48,419 square metres, or thereabouts, of woodland and public footpath (FP 17) situated to the east of Ockham Common Pool Car Park and to the south east of Currie's Clump, in the Borough of Guildford, designated as a Site of Special Scientific Interest and Open Space Appears on Sheet 25	Surrey County Council c/o Head of Legal Services County Hall Penrhyn Road Kingston upon Thames KT1 2DN	Surrey Wildlife Trust School Lane Pirbright Woking GU24 0JN (as reputed leaseholder)	Surrey County Council c/o Head of Legal Services County Hall Penrhyn Road Kingston upon Thames KT1 2DN (in respect of public footpath (FP 17)) Surrey Wildlife Trust School Lane Pirbright Woking GU24 0JN (as reputed occupier)	NONE
26/1	Acquisition of rights over and temporary possession and use of 19,895 square metres, or thereabouts, of grassland and wooded area situated to the north east of Well Cottage and to the north west of surrey Cottage, in the Borough of Guildford, designated as Open Space Appears on Sheet 26	Surrey County Council c/o Head of Legal Services County Hall Penrhyn Road Kingston upon Thames KT1 2DN	Surrey Wildlife Trust School Lane Pirbright Woking GU24 0JN (as reputed leaseholder)	Surrey Wildlife Trust School Lane Pirbright Woking GU24 0JN (as reputed occupier)	NONE



			CATEGORY 1		CATEGORY 2
(1) Number on	(2) Extent, description and situation of	(3) Owners or reputed owners	(4) Lessees, tenants, reputed	(5) Occupiers	(6) Other persons with interests
Plan 26/2	Acquisition of rights over and temporary possession and use of 887 square metres, or thereabouts, of grassland, track, wooded area and public bridleway (BW 18) situated to the north east of Well Cottage and to the north of The Gardens, in the Borough of Guildford, designated as Open Space Appears on Sheet 26	Surrey County Council c/o Head of Legal Services County Hall Penrhyn Road Kingston upon Thames KT1 2DN	Surrey Wildlife Trust School Lane Pirbright Woking GU24 0JN (as reputed leaseholder)	Surrey Wildlife Trust School Lane Pirbright Woking GU24 0JN (as reputed occupier) Surrey County Council c/o Head of Legal Services County Hall Penrhyn Road Kingston upon Thames KT1 2DN (in respect of public bridleway (BW 18))	NONE
26/3	NUMBER NOT USED	NUMBER NOT USED	NUMBER NOT USED	NUMBER NOT USED	NUMBER NOT USED
26/4	NUMBER NOT USED	NUMBER NOT USED	NUMBER NOT USED	NUMBER NOT USED	NUMBER NOT USED
26/5	NUMBER NOT USED	NUMBER NOT USED	NUMBER NOT USED	NUMBER NOT USED	NUMBER NOT USED
26/6	NUMBER NOT USED	NUMBER NOT USED	NUMBER NOT USED	NUMBER NOT USED	NUMBER NOT USED
27/1	All interests and rights in 768 square metres, or thereabouts, of track, public footpath (FP 7) and public bridleway (BW 8) situated to the north of Buxton Wood and to the south of The Lodge, in the Borough of Guildford Appears on Sheet 27	Unknown (as executor to the estate of Charles John Russell Willment)	Unknown	Unknown Surrey County Council c/o Head of Legal Services County Hall Penrhyn Road Kingston upon Thames KT1 2DN (in respect of public footpath (FP 7)) Surrey County Council c/o Head of Legal Services County Hall Penrhyn Road Kingston upon Thames KT1 2DN (in respect of public bridleway (BW 8))	Pedro Francisco Marrero 3 Raymead Avenue Thornton Heath CR7 7SB (see Part 2 for a description)





			CATEGORY 1		CATEGORY 2
(1) Number on Plan	(2) Extent, description and situation of land or right to be acquired	(3) Owners or reputed owners	(4) Lessees, tenants, reputed lessees or reputed tenants	(5) Occupiers	(6) Other persons with interests
27/2	NUMBER NOT USED	NUMBER NOT USED	NUMBER NOT USED	NUMBER NOT USED	NUMBER NOT USED
28/1	No interests or rights to be acquired in 842 square metres, or thereabouts, of woodland situated to the south west of Foxwarren Park and to the north east of Buxton Wood, in the Borough of Guildford, designated as a Site of Special Scientific Interest and Common Land Appears on Sheet 28	Surrey County Council c/o Head of Legal Services County Hall Penrhyn Road Kingston upon Thames KT1 2DN	NONE	Surrey County Council c/o Head of Legal Services County Hall Penrhyn Road Kingston upon Thames KT1 2DN	Ronald George Alderson Park Barn Farm Wisley Common Woking GU23 6QS (see Part 2 for a description) Broadland Properties Limited 137 Scalby Road Scarborough YO12 6TB (see Part 2 for a description) Benjamin Ernest Ruddock Foxwarren Park Redhill Road Cobham KT11 1EG (see Part 2 for a description) Unknown (see Part 2 for a description) Unknown (see Part 2 for a description)



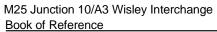
		CATEGORY 1 CATEGORY 2			CATEGORY 2
(1) Number on Plan	(2) Extent, description and situation of land or right to be acquired	(3) Owners or reputed owners	(4) Lessees, tenants, reputed lessees or reputed tenants	(5) Occupiers	(6) Other persons with interests
28/2	All interests and rights in 495 square metres, or thereabouts, of woodland situated to the south west of Foxwarren Park and to the north east of Buxton Wood, in the Borough of Guildford, designated as Common Land Appears on Sheet 28	Ronald George Alderson Park Barn Farm Wisley Common Woking GU23 6QS	NONE	Charlotte Alderson Park Barn Farm Wisley Common Woking GU23 6QS Helen Jennifer Alderson Park Barn Farm Wisley Common Woking GU23 6QS Neil Alderson Park Barn Farm Wisley Common Woking GU23 6QS Ronald George Alderson Park Barn Farm Wisley Common Woking GU23 6QS Jacqueline Varley Park Barn Farm Wisley Common Woking GU23 6QS Jacqueline Varley Park Barn Farm Wisley Common Woking GU23 6QS	Dudley Building Society 7 Harbour Buildings Waterfront West Dudley Road Brierley Hill DY5 1LN (as mortgagee to Ronald George Alderson in respect of a legal charge dated 11 September 2017 registered under title SY171875) Avia Willment c/o Paris Smith LLP 1 London Road Southampton SO15 2AE (see Part 2 for a description) Brigit Sarah Willment c/o Paris Smith LLP 1 London Road Southampton SO15 2AE (see Part 2 for a description) James Jonas Willment c/o Paris Smith LLP 1 London Road Southampton SO15 2AE (see Part 2 for a description) James Jonas Willment c/o Paris Smith LLP 1 London Road Southampton SO15 2AE (see Part 2 for a description)





PART 2A: Category 3: Section 10 Compulsory Purchase Act 1965 (or Section 152(3) Planning Act 2008)

(1) Number on Plan	(2) Extent, description and situation of land or right to be acquired	(3) Name and Address	(4) Description of the right for which person in adjoining column might be entitled to make claim
1/1	All interests and rights in 7,449 square metres, or thereabouts, of public adopted highway situated to the south west of Stratford Bridge (Ripley By-Pass (A3)) and to the south east of Nutberry Fruit Farm, in the Borough of Guildford Appears on Sheet 1	Thames Water Utilities Limited Clearwater Court Vastern Road Reading RG1 8DB	Rights relating to a sewer as contained in a Deed of Exchange dated 29 October 1937
1/3	All interests and rights in 7,239 square metres, or thereabouts, of public adopted highway (Ripley By-Pass (A3)) situated to the south west of Stratford Bridge and to the east of Nutberry Fruit Farm, in the Borough of Guildford	Emmanuel Nicholas Coccolios 2 Norwood Road Effingham Leatherhead KT24 5NT	Covenant relating to fencing as contained in a Transfer dated 23 June 1977 for the benefit of adjoining land Rights reserved relating to services as contained in a Transfer dated 24 March 1961 for the benefit of adjoining land
	Appears on Sheet 1	Maria Nicholas Coccolios 2 Norwood Road Effingham Leatherhead KT24 5NT	Covenant relating to fencing as contained in a Transfer dated 23 June 1977 for the benefit of adjoining land Rights reserved relating to services as contained in a Transfer dated 24 March 1961 for the benefit of adjoining land
		Southern Gas Networks plc St. Lawrence House Station Approach Horley RH6 9HJ	Rights relating to laying, constructing, maintaining, inspecting, repairing, altering, renewing and using the pipes for carrying gas as contained in a Deed dated 27 May 1960
		Unknown	Rights reserved relating to services as contained in a Transfer dated 24 March 1961 for the benefit of adjoining land





(1) Number on Plan	(2) Extent, description and situation of land or right to be acquired	(3) Name and Address	(4) Description of the right for which person in adjoining column might be entitled to make claim
1/5	square metres, or thereabouts, of public adopted highway (Portsmouth Road (B2215)) and overhead telecommunication lines situated to the south west of Stratford Bridge and	Emmanuel Nicholas Coccolios 2 Norwood Road Effingham Leatherhead KT24 5NT	Covenant relating to fencing as contained in a Transfer dated 23 June 1977 for the benefit of adjoining land Rights reserved relating to services as contained in a Transfer dated 24 March 1961 for the benefit of adjoining land
	to the east of Nutberry Fruit Farm, in the Borough of Guildford Appears on Sheet 1	Maria Nicholas Coccolios 2 Norwood Road Effingham Leatherhead KT24 5NT	Covenant relating to fencing as contained in a Transfer dated 23 June 1977 for the benefit of adjoining land Rights reserved relating to services as contained in a Transfer dated 24 March 1961 for the benefit of adjoining land
		Southern Gas Networks plc St. Lawrence House Station Approach Horley RH6 9HJ	Rights relating to laying, constructing, maintaining, inspecting, repairing, altering, renewing and using the pipes for carrying gas as contained in a Deed dated 27 May 1960
		Unknown	Rights reserved relating to services as contained in a Transfer dated 24 March 1961 for the benefit of adjoining land
1/6	Temporary possession and use of 56,342 square metres, or thereabouts, of agricultural land, scrubland, private tracks and overhead telecommunication lines situated to the north of Nutberry Fruit Farm and to the west of Stratford Bridge, in the Borough of Guildford Appears on Sheets 1 and 19	Unknown	In respect of a corn rent annuity



(1) Number on Plan	(2) Extent, description and situation of land or right to be acquired	(3) Name and Address	(4) Description of the right for which person in adjoining column might be entitled to make claim
1/7	square metres, or thereabouts, of roundabout and overhead telecommunication lines situated to the west of Stratford Bridge and to the north east of Nutberry Fruit Farm, in the Borough of Guildford Appears on Sheet 1	Emmanuel Nicholas Coccolios 2 Norwood Road Effingham Leatherhead KT24 5NT	Covenant relating to fencing as contained in a Transfer dated 23 June 1977 for the benefit of adjoining land Rights reserved relating to services as contained in a Transfer dated 24 March 1961 for the benefit of adjoining land
		Maria Nicholas Coccolios 2 Norwood Road Effingham Leatherhead KT24 5NT	Covenant relating to fencing as contained in a Transfer dated 23 June 1977 for the benefit of adjoining land Rights reserved relating to services as contained in a Transfer dated 24 March 1961 for the benefit of adjoining land
		Unknown	Rights reserved relating to services as contained in a Transfer dated 24 March 1961 for the benefit of adjoining land
1/8	All interests and rights in 462 square metres, or thereabouts, of roundabout under bridge carrying public adopted highway (Ripley By-Pass (A3)) situated to the south west of Stratford Bridge and to the north east of	Emmanuel Nicholas Coccolios 2 Norwood Road Effingham Leatherhead KT24 5NT	Covenant relating to fencing as contained in a Transfer dated 23 June 1977 for the benefit of adjoining land Rights reserved relating to services as contained in a Transfer dated 24 March 1961 for the benefit of adjoining land
	Nutberry Fruit Farm, in the Borough of Guildford Appears on Sheet 1	Maria Nicholas Coccolios 2 Norwood Road Effingham Leatherhead KT24 5NT	Covenant relating to fencing as contained in a Transfer dated 23 June 1977 for the benefit of adjoining land Rights reserved relating to services as contained in a Transfer dated 24 March 1961 for the benefit of adjoining land
		Southern Gas Networks plc St. Lawrence House Station Approach Horley RH6 9HJ	Rights relating to laying, constructing, maintaining, inspecting, repairing, altering, renewing and using the pipes for carrying gas as contained in a Deed dated 27 May 1960
		Unknown	Rights reserved relating to services as contained in a Transfer dated 24 March 1961 for the benefit of adjoining land



Number	(2) Extent, description and situation of land or right to be acquired	(3) Name and Address	(4) Description of the right for which person in adjoining column might be entitled to make claim
1/9	All interests and rights in 6,893 square metres, or thereabouts, of public adopted highway (Ripley By-Pass (A3)) situated to the south west of Stratford Bridge and to the north east of Nutberry Fruit Farm, in the Borough of Guildford	Emmanuel Nicholas Coccolios 2 Norwood Road Effingham Leatherhead KT24 5NT	Covenant relating to fencing as contained in a Transfer dated 23 June 1977 for the benefit of adjoining land Rights reserved relating to services as contained in a Transfer dated 24 March 1961 for the benefit of adjoining land
	Appears on Sheet 1	Maria Nicholas Coccolios 2 Norwood Road Effingham Leatherhead KT24 5NT	Covenant relating to fencing as contained in a Transfer dated 23 June 1977 for the benefit of adjoining land Rights reserved relating to services as contained in a Transfer dated 24 March 1961 for the benefit of adjoining land
		Southern Gas Networks plc St. Lawrence House Station Approach Horley RH6 9HJ	Rights relating to laying, constructing, maintaining, inspecting, repairing, altering, renewing and using the pipes for carrying gas as contained in a Deed dated 27 May 1960
		Unknown	Rights reserved relating to services as contained in a Transfer dated 24 March 1961 for the benefit of adjoining land
1/10	All interests and rights in 2,399 square metres, or thereabouts, of roundabout situated to the south west of Stratford Bridge and to the north east of Nutberry Fruit Farm, in the Borough of Guildford	Emmanuel Nicholas Coccolios 2 Norwood Road Effingham Leatherhead KT24 5NT	Covenant relating to fencing as contained in a Transfer dated 23 June 1977 for the benefit of adjoining land Rights reserved relating to services as contained in a Transfer dated 24 March 1961 for the benefit of adjoining land
	Appears on Sheet 1	Maria Nicholas Coccolios 2 Norwood Road Effingham Leatherhead KT24 5NT	Covenant relating to fencing as contained in a Transfer dated 23 June 1977 for the benefit of adjoining land Rights reserved relating to services as contained in a Transfer dated 24 March 1961 for the benefit of adjoining land
		Southern Gas Networks plc St. Lawrence House Station Approach Horley RH6 9HJ	Rights relating to laying, constructing, maintaining, inspecting, repairing, altering, renewing and using the pipes for carrying gas as contained in a Deed dated 27 May 1960
		Unknown	Rights reserved relating to services as contained in a Transfer dated 24 March 1961 for the benefit of adjoining land



	(2) Extent, description and situation of land or right to be acquired	(3) Name and Address	(4) Description of the right for which person in adjoining column might be entitled to make claim
1/11	All interests and rights in 990 square metres, or thereabouts, of grassland and electricity substation situated to the south west of Stratford Bridge and to the north east of Nutberry Fruit Farm, in the Borough of Guildford Appears on Sheet 1	Unknown	Unknown easements, rights and/or restrictions that may be in effect over this unregistered parcel of land
1/12	All interests and rights in 97 square metres, or thereabouts, of wooded area situated to the south west of Stratford Bridge and to the north east of Nutberry Fruit Farm, in the Borough of Guildford Appears on Sheet 1	Unknown	Unknown restrictive covenants as may have existed prior to 28 January 2009
1/13	All interests and rights in 388 square metres, or thereabouts, of agricultural land and wooded area situated to the south west of Stratford Bridge and to the north east of Nutberry Fruit Farm, in the Borough of Guildford Appears on Sheet 1	Carol Elizabeth Hughesdon 27 Abbey Mews Amesbury Salisbury SP4 7EX	Rights relating to access and drainage for the benefit of 1 and 2 Bridgefoot Cottages
	Appears on onest	Felicia Donovan Fenston Morris Ockham Park Ockham Road North Ockham Woking GU23 6NQ	Rights of way relating to water, drainage, support and other rights of a similar nature as contained in a Transfer dated 12 May 1961
		South Eastern Power Networks plc Newington House 237 Southwark Bridge Road London SE1 6NP	Rights relating to electrical apparatus as contained in a Deed dated 24 March 2014



(1) Number on Plan	(2) Extent, description and situation of land or right to be acquired	(3) Name and Address	(4) Description of the right for which person in adjoining column might be entitled to make claim
1/13 (cont'd)		The Guildford Diocesan Board of Finance 20 Alan Turing Road Surrey Research Park Guildford GU2 7YF	Rights of way relating to water, drainage, support and other rights of a similar nature as contained in a Transfer dated 12 May 1961
		Unknown	Rights to lay and maintain a sewer and ancillary rights of entry as contained in a Deed of Exchange dated 29 October 1937
		Unknown	Rights of way relating to water, drainage, support and other rights of a similar nature as contained in a Transfer dated 12 May 1961
1/15	All interests and rights in 2,024 square metres, or thereabouts, of agricultural land situated to the south of Stratford Bridge and to the north east of Nutberry Fruit Farm, in the Borough of Guildford Appears on Sheet 1	Southern Gas Networks plc St. Lawrence House Station Approach Horley RH6 9HJ	Rights relating to laying, constructing, maintaining, inspecting, repairing, altering, renewing and using the pipes for carrying gas as contained in a Deed dated 16 June 1967
1/18	All interests and rights in 32,557 square metres, or thereabouts, of abandoned airfield, private tracks, stream, pond, agricultural land, public footpaths (FP 13 and FP 13a), grassland, wooded area and an advertisement sign situated to the north east of Ockham Road North (B2039) and to the south of Battleston Hill, in the Borough of Guildford Appears on Sheets 1 and 2	Secretary of State for Environment, Food and Rural Affairs Department for Environment, Food & Rural Affairs Seacole Building 2 Marsham Street London SW1P 4DF Surrey County Council c/o Head of Legal Services County Hall Penrhyn Road Kingston upon Thames KT1 2DN	Restrictive covenant relating to maintaining a boundary fence as contained in a Transfer dated 21 September 1994 for the benefit of adjoining land Restrictive covenant not to be a nuisance as contained in a Transfer dated 4 June 1984 for the benefit of registered titles SY145140 and SY441259 Rights relating to service media and drainage as contained in a Transfer dated 4 June 1984 for the benefit of registered titles SY145140 and SY441259 Covenants relating to the construction of roads as contained in an Agreement dated 17 March 1937
		Unknown	Unknown rights as contained in a Conveyance dated 23 February 1953 for the benefit of unknown land
		Unknown	Right of access and rights relating to drainage as contained in a Conveyance dated 23 February 1953 for the benefit of unknown land



(1) Number on Plan	(2) Extent, description and situation of land or right to be acquired	(3) Name and Address	(4) Description of the right for which person in adjoining column might be entitled to make claim
1/18a	Acquisition of rights over and temporary possession and use of 2,770 square metres, or thereabouts, of woodland, stream and drain situated to the north east of Ockham Road North (B2039) and to the south east of Battleston Hill, in the Borough of Guildford Appears on Sheet 1	Secretary of State for Environment, Food and Rural Affairs Department for Environment, Food & Rural Affairs Seacole Building 2 Marsham Street London SW1P 4DF	Restrictive covenant not to be a nuisance as contained in a Transfer dated 4 June 1984 for the benefit of registered titles SY145140 and SY441259 Rights relating to service media and drainage as contained in a Transfer dated 4 June 1984 for the benefit of registered titles SY145140 and SY441259
		Unknown	Right of access and rights relating to drainage as contained in a Conveyance dated 23 February 1953 for the benefit of unknown land
1/21	All interests and rights in 12 square metres, or thereabouts, of wooded area situated to the south west of Stratford Bridge and to the north east of Nutberry Fruit Farm, in the Borough of Guildford Appears on Sheet 1	Southern Gas Networks plc St. Lawrence House Station Approach Horley RH6 9HJ	Rights relating to laying, constructing, maintaining, inspecting, repairing, altering, renewing and using the pipes for carrying gas as contained in a Deed dated 16 June 1967
1/22	All interests and rights in 2,486 square metres, or thereabouts, of abandoned airfield, electricity substation, private tracks, hardstanding, stream, public footpaths (FP 13 and FP 13a), grassland and wooded area situated to the north of Ockham Road North (B2039) and to the north east of Nutberry Fruit Farm, in the Borough of Guildford Appears on Sheet 1	Secretary of State for Environment, Food and Rural Affairs Department for Environment, Food & Rural Affairs Seacole Building 2 Marsham Street London SW1P 4DF	Restrictive covenant not to be a nuisance as contained in a Transfer dated 4 June 1984 for the benefit of registered titles SY145140 and SY441259 Rights relating to service media and drainage as contained in a Transfer dated 4 June 1984 for the benefit of registered titles SY145140 and SY441259



	(2) Extent, description and situation of land or right to be acquired	(3) Name and Address	(4) Description of the right for which person in adjoining column might be entitled to make claim
1/22 (cont'd)		Southern Gas Networks plc St. Lawrence House Station Approach Horley RH6 9HJ	Rights relating to laying, constructing, maintaining, inspecting, repairing, altering, renewing and using the pipes for carrying gas as contained in a Deed dated 27 May 1960
		Surrey County Council c/o Head of Legal Services County Hall Penrhyn Road Kingston upon Thames KT1 2DN	Covenants relating to the construction of roads as contained in an Agreement dated 17 March 1937
		Unknown	Unknown rights as contained in a Conveyance dated 23 February 1953 for the benefit of unknown land
		Unknown	Right of access and rights relating to drainage as contained in a Conveyance dated 23 February 1953 for the benefit of unknown land
1/22a	No interests or rights to be acquired in 417 square metres, or thereabouts, of abandoned airfield, track, public footpaths (FP 13 and FP 13a) and wooded area situated to the north east of Stratford Bridge and to the south west of Orchard Cottage, in the Borough of Guildford Appears on Sheet 1	Unknown	Unknown rights as contained in a Conveyance dated 23 February 1953 for the benefit of unknown land
1/23	All interests and rights in 438 square metres, or thereabouts, of roundabout under bridge carrying public adopted highway (Ripley By-Pass (A3)) situated to the west of Stratford Bridge and to the north east of	Emmanuel Nicholas Coccolios 2 Norwood Road Effingham Leatherhead KT24 5NT	Covenant relating to fencing as contained in a Transfer dated 23 June 1977 for the benefit of adjoining land Rights reserved relating to services as contained in a Transfer dated 24 March 1961 for the benefit of adjoining land
	Nutberry Fruit Farm, in the Borough of Guildford Appears on Sheet 1	Maria Nicholas Coccolios 2 Norwood Road Effingham Leatherhead KT24 5NT	Covenant relating to fencing as contained in a Transfer dated 23 June 1977 for the benefit of adjoining land Rights reserved relating to services as contained in a Transfer dated 24 March 1961 for the benefit of adjoining land



(1) Number on Plan	(2) Extent, description and situation of land or right to be acquired	(3) Name and Address	(4) Description of the right for which person in adjoining column might be entitled to make claim
1/23 (cont'd)		Unknown	Rights reserved relating to services as contained in a Transfer dated 24 March 1961 for the benefit of adjoining land
1/26	All interests and rights in 7,376 square metres, or thereabouts, of public adopted highway (Ripley By-Pass (A3)) and overhead telecommunication lines situated to the west of Stratford Bridge and to the north east of Nutberry Fruit Farm, in the Borough of Guildford Appears on Sheet 1	Emmanuel Nicholas Coccolios 2 Norwood Road Effingham Leatherhead KT24 5NT	Covenant relating to fencing as contained in a Transfer dated 23 June 1977 for the benefit of adjoining land Rights reserved relating to services as contained in a Transfer dated 24 March 1961 for the benefit of adjoining land
		Maria Nicholas Coccolios 2 Norwood Road Effingham Leatherhead KT24 5NT	Covenant relating to fencing as contained in a Transfer dated 23 June 1977 for the benefit of adjoining land Rights reserved relating to services as contained in a Transfer dated 24 March 1961 for the benefit of adjoining land
		Unknown	Rights reserved relating to services as contained in a Transfer dated 24 March 1961 for the benefit of adjoining land
1/27	All interests and rights in 1,506 square metres, or thereabouts, of wooded area and overhead telecommunication lines situated to the north west of Stratford Bridge and to the north east of Nutberry Fruit Farm, in the Borough of Guildford Appears on Sheet 1	Unknown	In respect of a corn rent annuity
1/31	Temporary possession and use of 6 square metres, or thereabouts, of public adopted highway (Mill Lane) situated to the north west of Stratford Bridge and to the north east of Nutberry Fruit Farm, in the Borough	Emmanuel Nicholas Coccolios 2 Norwood Road Effingham Leatherhead KT24 5NT	Covenant relating to fencing as contained in a Transfer dated 23 June 1977 for the benefit of adjoining land Rights reserved relating to services as contained in a Transfer dated 24 March 1961 for the benefit of adjoining land
	of Guildford Appears on Sheet 1	Maria Nicholas Coccolios 2 Norwood Road Effingham Leatherhead KT24 5NT	Covenant relating to fencing as contained in a Transfer dated 23 June 1977 for the benefit of adjoining land Rights reserved relating to services as contained in a Transfer dated 24 March 1961 for the benefit of adjoining land
		Unknown	Rights reserved relating to services as contained in a Transfer dated 24 March 1961 for the benefit of adjoining land



(1) Number on Plan	(2) Extent, description and situation of land or right to be acquired	(3) Name and Address	(4) Description of the right for which person in adjoining column might be entitled to make claim
1/33	All interests and rights in 43,204 square metres, or thereabouts, of public adopted highway (Portsmouth Road (A3)) and footbridge situated to the north east of Stratford Bridge and	The Royal Horticultural Society 80 Vincent Square London SW1P 2PE	Covenant relating to planting a wild garden as contained in a Conveyance dated 25 November 1936 for the benefit of adjoining land
	to the south west of Battleston Hill, in the Borough of Guildford Appears on Sheets 1 and 2	Unknown	Unknown rights, easements, covenants and stipulations as contained in a Conveyance dated 31 January 1936 for the benefit of unknown land
		Unknown	Rights relating to a line of pipes as contained in a Deed dated 7 August 1915 for the benefit of unknown land
		Unknown	Restrictive covenant not to use the land except as gardens or for agricultural purposes as contained in a Conveyance dated 17 March 1937 for the benefit of unknown land
		Unknown	Restrictive covenant not to erect any building as contained in a Transfer dated 17 December 1959 for the benefit of adjoining land
		Unknown	Restrictive covenant not to use the land except as an open space as contained in a Conveyance dated 23 July 1954 for the benefit of adjoining land
1/40	Acquisition of rights over and temporary possession and use of 1,139 square metres, or thereabouts, of wooded area, grassed area and private track situated to the north east of Stratford Bridge and to the south west of Battleston Hill, in the Borough of Guildford	Surrey County Council c/o Head of Legal Services County Hall Penrhyn Road Kingston upon Thames KT1 2DN	Covenants relating to the construction of roads as contained in an Agreement dated 17 March 1937
	Appears on Sheets 1 and 2	Unknown	Unknown rights as contained in a Conveyance dated 23 February 1953 for the benefit of unknown land
2/1	Temporary possession and use of 59,489 square metres, or thereabouts, of abandoned airfield, hardstanding and wooded area situated to the west of Mount Pleasant Cottages and to the south of Battleston Hill, in the Borough of Guildford Appears on Sheets 2 and 23	Unknown	Unknown rights as contained in a Conveyance dated 23 February 1953 for the benefit of unknown land



(1) Number on Plan	(2) Extent, description and situation of land or right to be acquired	(3) Name and Address	(4) Description of the right for which person in adjoining column might be entitled to make claim
2/1a	Temporary possession and use of 200 square metres, or thereabouts, of abandoned airfield, grassland and wooded area situated to the north east of Stratford Bridge and to the south west of Battleston Hill, in the Borough of Guildford Appears on Sheet 2	Unknown	Unknown rights as contained in a Conveyance dated 23 February 1953 for the benefit of unknown land
2/1b	Temporary possession and use of 1,198 square metres, or thereabouts, of abandoned airfield, wooded area, grassed area and private track situated to the north east of Stratford Bridge and to the south of Battleston Hill, in the Borough of Guildford Appears on Sheet 2	Unknown	Unknown rights as contained in a Conveyance dated 23 February 1953 for the benefit of unknown land
2/2	Temporary possession and use of 2,248 square metres, or thereabouts, of abandoned airfield, public bridleway (BW 544) and hardstanding situated to the west of Mount Pleasant Cottages and to the south east of Battleston Hill, in the Borough of Guildford Appears on Sheets 2 and 23	Unknown	Unknown easements, rights and/or restrictions that may be in effect over this unregistered parcel of land
2/3	Temporary possession and use of 15,272 square metres, or thereabouts, of abandoned airfield, hardstanding, public bridleway (BW 544) and wooded area situated to the west of Mount Pleasant Cottages and to the south east of Battleston Hill, in the Borough of Guildford Appears on Sheets 2 and 23	Unknown	Unknown rights as contained in a Conveyance dated 23 February 1953 for the benefit of unknown land



(1) Number on Plan	(2) Extent, description and situation of land or right to be acquired	(3) Name and Address	(4) Description of the right for which person in adjoining column might be entitled to make claim
2/4	Temporary possession and use of 33 square metres, or thereabouts, of abandoned airfield, public bridleway (BW 544) and hardstanding situated to the north west of Mount Pleasant Cottages and to the south east of Battleston Hill, in the Borough of Guildford Appears on Sheet 2	Unknown	Unknown easements, rights and/or restrictions that may be in effect over this unregistered parcel of land
2/5a	Temporary possession and use of 13 square metres, or thereabouts, of abandoned airfield and wooded area situated to the west of Orchard Cottage and to the south of Battleston Hill, in the Borough of Guildford, designated as Common Land Appears on Sheet 2	Unknown	Unknown rights as contained in a Conveyance dated 23 February 1953 for the benefit of unknown land
2/5b	All interests and rights in 167 square metres, or thereabouts, of abandoned airfield and wooded area situated to the west of Orchard Cottage and to the south east of Battleston Hill, in the Borough of Guildford, designated as Common Land Appears on Sheet 2	Unknown	Unknown rights as contained in a Conveyance dated 23 February 1953 for the benefit of unknown land
2/5c	Temporary possession and use of 373 square metres, or thereabouts, of wooded area situated to the west of Orchard Cottage and to the south east of Battleston Hill, in the Borough of Guildford, designated as Common Land Appears on Sheet 2	Unknown	Unknown rights as contained in a Conveyance dated 23 February 1953 for the benefit of unknown land



(1)	(2)	(3)	(4)
Number on Plan	Extent, description and situation of land or right to be acquired	Name and Address	Description of the right for which person in adjoining column might be entitled to make claim
2/6	Temporary possession and use of 31 square metres, or thereabouts, of abandoned airfield and hardstanding situated to the west of Orchard Cottage and to the south east of Battleston Hill, in the Borough of Guildford Appears on Sheet 2	Unknown	Unknown easements, rights and/or restrictions that may be in effect over this unregistered parcel of land
2/21	Temporary possession and use of 54 square metres, or thereabouts, of woodland situated to the south of Battleston Hill and to the north west of Orchard Cottage, in the Borough of Guildford, designated as a registered park and garden and Common Land Appears on Sheet 2	Unknown	Restrictive covenant relating to land usage and construction as contained in a Conveyance dated 31 January 1936 for the benefit of unknown land Restrictive covenant relating to land usage as contained in a Conveyance 25 November 1936 for the benefit of unknown land
2/21a	Temporary possession and use of 12 square metres, or thereabouts, of woodland situated to the south of Battleston Hill and to the north west of Orchard Cottage, in the Borough of Guildford, designated as a registered park and garden and Common Land Appears on Sheet 2	The Royal Horticultural Society 80 Vincent Square London SW1P 2PE Unknown	Covenant relating to planting a wild garden as contained in a Conveyance dated 25 November 1936 for the benefit of adjoining land Restrictive covenant not to use the land except as an open space as contained in a Conveyance dated 31 January 1936 for the benefit of adjoining land
2/26	Temporary possession and use of 55 square metres, or thereabouts, of public adopted highway (Wisley Lane) situated to the east of Battleston Hill and to the north west of Orchard Cottage, in the Borough of Guildford Appears on Sheet 2	The Royal Horticultural Society 80 Vincent Square London SW1P 2PE	Covenant relating to planting a wild garden as contained in a Conveyance dated 25 November 1936 for the benefit of adjoining land



	(2) Extent, description and situation of land or right to be acquired	(3) Name and Address	(4) Description of the right for which person in adjoining column might be entitled to make claim
2/27	All interests and rights in 7,871 square metres, or thereabouts, of private road, public footbridge, public footpath (FP 7) and woodland situated to the east of Battleston Hill and to the north west of Orchard	South Eastern Power Networks plc Newington House 237 Southwark Bridge Road London SE1 6NP	Rights relating to electricity apparatus as contained in a Deed dated 31 July 1992
	Cottage, in the Borough of Guildford Appears on Sheets 2 and 20	Unknown	Restrictive covenant not to erect buildings as contained in a Conveyance dated 23 July 1954 for the benefit of Lovelace Settled Estate
		Unknown	Restrictive covenant relating to land usage and construction as contained in a Conveyance dated 31 January 1936 for the benefit of unknown land
		Unknown	Restrictive covenant relating to land usage as contained in a Conveyance 25 November 1936 for the benefit of unknown land
		Unknown	Right of access for the benefit of unknown land
2/27a	Temporary possession and use of 558 square metres, or thereabouts, of private road, woodland, public footpath (FP 7) and overhead telecommunications lines situated to the east of Battleston Hill and to the	South Eastern Power Networks plc Newington House 237 Southwark Bridge Road London SE1 6NP	Rights relating to electricity apparatus as contained in a Deed dated 31 July 1992
	north west of Orchard Cottage, in the Borough of Guildford Appears on Sheet 2	Unknown	Restrictive covenant not to erect buildings as contained in a Conveyance dated 23 July 1954 for the benefit of Lovelace Settled Estate
		Unknown	Restrictive covenant relating to land usage and construction as contained in a Conveyance dated 31 January 1936 for the benefit of unknown land
		Unknown	Restrictive covenant relating to land usage as contained in a Conveyance 25 November 1936 for the benefit of unknown land
		Unknown	Right of access for the benefit of unknown land



(1) Number on Plan	(2) Extent, description and situation of land or right to be acquired	(3) Name and Address	(4) Description of the right for which person in adjoining column might be entitled to make claim
2/27b	All interests and rights in 606 square metres, or thereabouts, of public footbridge and woodland situated to the east of Battleston Hill and to the	Unknown	Restrictive covenant relating to land usage and construction as contained in a Conveyance dated 31 January 1936 for the benefit of unknown land
	north west of Orchard Cottage, in the Borough of Guildford Appears on Sheet 2	Unknown	Restrictive covenant relating to land usage as contained in a Conveyance 25 November 1936 for the benefit of unknown land
2/28	Temporary possession and use of 6,424 square metres, or thereabouts, of private road, public footpath (FP 7), woodland and overhead telecommunication lines situated to the north east of Battleston Hill and to the east of Aberconway Cottage, in	South Eastern Power Networks plc Newington House 237 Southwark Bridge Road London SE1 6NP	Rights relating to electricity apparatus as contained in a Deed dated 31 July 1992
	the Borough of Guildford Appears on Sheets 2 and 20	Unknown	Restrictive covenant not to erect buildings as contained in a Conveyance dated 23 July 1954 for the benefit of Lovelace Settled Estate
		Unknown	Restrictive covenant relating to land usage and construction as contained in a Conveyance dated 31 January 1936 for the benefit of unknown land
		Unknown	Restrictive covenant relating to land usage as contained in a Conveyance 25 November 1936 for the benefit of unknown land
		Unknown	Right of access for the benefit of unknown land
2/28a	Acquisition of rights over and temporary possession and use of 380 square metres, or thereabouts, of woodland situated to the north of Battleston Hill and to the south east of Aberconway Cottage, in the Borough of Guildford	South Eastern Power Networks plc Newington House 237 Southwark Bridge Road London SE1 6NP	Rights relating to electricity apparatus as contained in a Deed dated 31 July 1992
	Appears on Sheets 2 and 20	Unknown	Restrictive covenant not to erect buildings as contained in a Conveyance dated 23 July 1954 for the benefit of Lovelace Settled Estate
		Unknown	Restrictive covenant relating to land usage and construction as contained in a Conveyance dated 31 January 1936 for the benefit of unknown land



	(2) Extent, description and situation of land or right to be acquired	(3) Name and Address	(4) Description of the right for which person in adjoining column might be entitled to make claim
2/28a (cont'd)		Unknown	Restrictive covenant relating to land usage as contained in a Conveyance 25 November 1936 for the benefit of unknown land
		Unknown	Right of access for the benefit of unknown land
2/28b	Temporary possession and use of 458 square metres, or thereabouts, of woodland situated to the north of Battleston Hill and to the south east of Aberconway Cottage, in the Borough of Guildford	South Eastern Power Networks plc Newington House 237 Southwark Bridge Road London SE1 6NP	Rights relating to electricity apparatus as contained in a Deed dated 31 July 1992
	Appears on Sheets 2 and 20	Unknown	Restrictive covenant not to erect buildings as contained in a Conveyance dated 23 July 1954 for the benefit of Lovelace Settled Estate
		Unknown	Restrictive covenant relating to land usage and construction as contained in a Conveyance dated 31 January 1936 for the benefit of unknown land
		Unknown	Restrictive covenant relating to land usage as contained in a Conveyance 25 November 1936 for the benefit of unknown land
2/28c	Acquisition of rights over and temporary possession and use of 536 square metres, or thereabouts, of woodland and public footpath (FP 7) situated to the north of Battleston Hill and to the south east of Aberconway	South Eastern Power Networks plc Newington House 237 Southwark Bridge Road London SE1 6NP	Rights relating to electricity apparatus as contained in a Deed dated 31 July 1992
	Cottage, in the Borough of Guildford Appears on Sheets 2 and 20	Unknown	Restrictive covenant not to erect buildings as contained in a Conveyance dated 23 July 1954 for the benefit of Lovelace Settled Estate
		Unknown	Restrictive covenant relating to land usage and construction as contained in a Conveyance dated 31 January 1936 for the benefit of unknown land
		Unknown	Restrictive covenant relating to land usage as contained in a Conveyance 25 November 1936 for the benefit of unknown land
		Unknown	Right of access for the benefit of unknown land



	(2) Extent, description and situation of land or right to be acquired	(3) Name and Address	(4) Description of the right for which person in adjoining column might be entitled to make claim
2/29	All interests and rights in 373 square metres, or thereabouts, of woodland and public bridleway (BW 8) situated to the north of Battleston Hill and to the south east of Aberconway House, in the Borough of Guildford, designated as a Site of Special Scientific Interest and Common Land Appears on Sheets 2 and 20	Unknown	In respect of a corn rent annuity
2/32	Temporary possession and use of 3 square metres, or thereabouts, of public adopted highway (Wisley Lane) situated to the east of Battleston Hill and to the north west of Ockham Village Green, in the Borough of Guildford Appears on Sheet 2	Unknown	In respect of a corn rent annuity
2/33	Temporary possession and use of 249 square metres, or thereabouts, of woodland situated to the east of Battleston Hill and to the north west of Ockham Village Green, in the Borough of Guildford, designated as a Site of Special Scientific Interest and Common Land Appears on Sheets 2 and 3	Unknown	In respect of a corn rent annuity
2/35	All interest and rights in 4,614 square metres, or thereabouts, of public adopted highway (Portsmouth Road (A3)), telecommunications mast, electricity substation, public footpath (FP 9) and shelter situated to the north of Orchard Cottage and to the east of Battleston Hill, in the Borough of Guildford, designated as a Site of Special Scientific Interest and Common Land Appears on Sheets 2 and 3	Unknown	In respect of a corn rent annuity



(1) Number	(2) Extent, description and situation	(3) Name and Address	(4) Description of the right for which person in adjoining column might be entitled to make claim
on Plan	of land or right to be acquired		
2/36	Acquisition of rights over and temporary possession and use of 6,908 square metres, or thereabouts, of woodland, public footpath (FP 9), public bridleway (BW 8) and overhead telecommunication lines situated to the to the north east of Battleston Hill and to the north of Ockham Village Green, in the Borough of Guildford, designated as a Site of Special Scientific Interest and Common Land Appears on Sheets 2, 3 and 20	Unknown	In respect of a corn rent annuity
2/38	All interests and rights in 15,122 square metres, or thereabouts, of public adopted highway (Portsmouth Road (A3)), public footpath (FP 9) and drain situated to the east of Battleston Hill and to the north west of Ockham Village Green, in the Borough of Guildford Appears on Sheets 2 and 3	Unknown	In respect of a corn rent annuity
3/3	Temporary possession and use of 277 square metres, or thereabouts, of woodland situated to the north west of Ockham Village Green and to the south west of Bolder Mere, in the Borough of Guildford, designated as a Site of Special Scientific Interest and Common Land Appears on Sheet 3	Unknown	In respect of a corn rent annuity
3/3a	Acquisition of rights over and temporary possession and use of 13 square metres, or thereabouts, of woodland situated to the north west of Ockham Village Green and to the west of Bolder Mere, in the Borough of Guildford, designated as a Site of Special Scientific Interest and Common Land Appears on Sheet 3	Unknown	In respect of a corn rent annuity



	(2) Extent, description and situation of land or right to be acquired	(3) Name and Address	(4) Description of the right for which person in adjoining column might be entitled to make claim
3/3b	Acquisition of rights over and temporary possession and use of 44 square metres, or thereabouts, of woodland situated to the north west of Ockham Village Green and to the west of Bolder Mere, in the Borough of Guildford, designated as a Site of Special Scientific Interest and Common Land Appears on Sheet 3	Unknown	In respect of a corn rent annuity
3/3c	Temporary possession and use of 65 square metres, or thereabouts, of woodland situated to the east of Battleston Hill and to the north west of Ockham Village Green, in the Borough of Guildford, designated as a Site of Special Scientific Interest and Common Land Appears on Sheet 3	Unknown	In respect of a corn rent annuity
3/3d	Acquisition of rights over and temporary possession and use of 43 square metres, or thereabouts, of woodland situated to the north of Ockham Village Green and to the south west of Hut Hill Cottage, in the Borough of Guildford, designated as a Site of Special Scientific Interest and Common Land Appears on Sheet 3	Unknown	In respect of a corn rent annuity
3/7	Temporary possession and use of 1,353 square metres, or thereabouts, of woodland situated to the north west of Ockham Village Green and to the south west of Bolder Mere, in the Borough of Guildford, designated as a Site of Special Scientific Interest and Common Land Appears on Sheet 3	Unknown	In respect of a corn rent annuity




	(2) Extent, description and situation of land or right to be acquired	(3) Name and Address	(4) Description of the right for which person in adjoining column might be entitled to make claim
3/8	All interests and rights in 551 square metres, or thereabouts, of grassland, woodland and public footpath (FP 9) situated to the north west of Ockham Village Green and to the west of Bolder Mere, in the Borough of Guildford, designated as a Site of Special Scientific Interest and Common Land Appears on Sheet 3	Unknown	In respect of a corn rent annuity
3/9	Acquisition of rights over and temporary possession and use of 44,615 square metres, or thereabouts, of woodland, public footpath (FP 9), drains and private track situated to the north west of Ockham Village Green and to the south west of Hut Hill Cottage, in the Borough of Guildford, designated as a Site of Special Scientific Interest and Common Land Appears on Sheets 3 and 20	Unknown	In respect of a corn rent annuity
3/10	All interests and rights in 13,447 square metres, or thereabouts, of public adopted highway (Portsmouth Road (A3)) and woodland situated to the north of Ockham Village Green and to the west of Bolder Mere, in the Borough of Guildford Appears on Sheets 3 and 4	Unknown	Unknown rights, easements, covenants and stipulations as contained in a Conveyance dated 31 January 1936 for the benefit of unknown land
3/11	All interests and rights in 858 square metres, or thereabouts, of woodland situated to the north west of Ockham Village Green and to the south west of Bolder Mere, in the Borough of Guildford, designated as a Site of Special Scientific Interest and Open Space Appears on Sheet 3	Unknown	Unknown rights, easements, covenants and stipulations as contained in a Conveyance dated 31 January 1936 for the benefit of unknown land



(1) Number on Plan	(2) Extent, description and situation of land or right to be acquired	(3) Name and Address	(4) Description of the right for which person in adjoining column might be entitled to make claim
3/15	All interests and rights in 122 square metres, or thereabouts, of woodland situated to the north of Ockham Village Green and to the south west of Bolder Mere, in the Borough of Guildford Appears on Sheet 3	Unknown	Unknown rights, easements, covenants and stipulations as contained in a Conveyance dated 31 January 1936 for the benefit of unknown land
3/22	All interests and rights in 644 square metres, or thereabouts, of wooded area, lake (Bolder Mere) and public footpath (FP 14) situated to the south west of Hut Hill and to the north east of Ockham Village Green, in the Borough of Guildford, designated as a Site of Special Scientific Interest and Open Space Appears on Sheets 3 and 4	Unknown	Unknown rights, easements, covenants and stipulations as contained in a Conveyance dated 31 January 1936 for the benefit of unknown land
3/23	All interests and rights in 5,309 square metres, or thereabouts, of woodland situated to the south west of Hut Hill Cottage and to the north west of Bolder Mere, in the Borough of Guildford, designated as a Site of Special Scientific Interest and Common Land Appears on Sheets 3 and 4	South Eastern Power Networks plc Newington House 237 Southwark Bridge Road London SE1 6NP Unknown	Rights relating to electrical apparatus as contained in a Deed dated 15 March 1979 Restrictive covenant not to create an accessway or to erect buildings as contained in a Conveyance dated 31 January 1936 for the benefit of unknown land
3/24	Temporary possession and use of 483 square metres, or thereabouts, of woodland and public footpath (FP 9) situated to the west of Bolder Mere and to the north of Ockham Village Green, in the Borough of Guildford, designated as a Site of Special Scientific Interest and Common Land Appears on Sheet 3	Unknown	In respect of a corn rent annuity



(1) Number	(2) Extent, description and situation	(3) Name and Address	(4) Description of the right for which person in adjoining column might be entitled to make claim
on Plan	of land or right to be acquired		
3/26a	Acquisition of rights over and temporary possession and use of 61 square metres, or thereabouts, of woodland situated to the west of Bolder Mere and to the north of Ockham Village Green, in the Borough of Guildford, designated as a Site of Special Scientific Interest and Common Land Appears on Sheet 3	Unknown	In respect of a corn rent annuity
3/31	Acquisition of rights over and temporary possession and use of 13,411 square metres, or thereabouts, of woodland, scrubland, track, footbridge, public bridleway (BW 8) and public footpath (FP 4) situated to the east of Orchard Cottage and to the west of Hut Hill Cottage, in the Borough of Guildford, designated as a Site of Special Scientific Interest and Common Land Appears on Sheets 3, 4, 11, 20, 21 and 22	Unknown	In respect of a corn rent annuity
3/32	Acquisition of rights over and temporary possession and use of 1,456 square metres, or thereabouts, of woodland situated to the north west of Bolder Mere and to the south of Hut Hill Cottage, in the Borough of Guildford, designated as a Site of Special Scientific Interest and Common Land Appears on Sheets 3 and 4	South Eastern Power Networks plc Newington House 237 Southwark Bridge Road London SE1 6NP Unknown	Rights relating to electrical apparatus as contained in a Deed dated 15 March 1979 Restrictive covenant not to create an accessway or to erect buildings as contained in a Conveyance dated 31 January 1936 for the benefit of unknown land
3/33	Temporary possession and use of 1,240 square metres, or thereabouts, of woodland situated to the north west of Bolder Mere and to the south west of Hut Hill Cottage, in the Borough of Guildford, designated as a Site of Special Scientific Interest and Common Land Appears on Sheets 3 and 4	South Eastern Power Networks plc Newington House 237 Southwark Bridge Road London SE1 6NP Unknown	Rights relating to electrical apparatus as contained in a Deed dated 15 March 1979 Restrictive covenant not to create an accessway or to erect buildings as contained in a Conveyance dated 31 January 1936 for the benefit of unknown land





(1) Number on Plan	(2) Extent, description and situation of land or right to be acquired	(3) Name and Address	(4) Description of the right for which person in adjoining column might be entitled to make claim
3/34	Temporary possession and use of 117 square metres, or thereabouts, of woodland situated to the north west of Bolder Mere and to the south west of Hut Hill Cottage, in the Borough of Guildford, designated as a Site of Special Scientific Interest and Common Land Appears on Sheets 3 and 4	South Eastern Power Networks plc Newington House 237 Southwark Bridge Road London SE1 6NP	Rights relating to electrical apparatus as contained in a Deed dated 15 March 1979 Restrictive covenant not to create an accessway or to erect buildings as contained in a Conveyance dated 31 January 1936 for the benefit of unknown land
3/37	Acquisition of rights over and temporary possession and use of 43 square metres, or thereabouts, of woodland situated to the west of Bolder Mere and to the north of Ockham Village Green, in the Borough of Guildford, designated as a Site of Special Scientific Interest and Common Land Appears on Sheet 3	South Eastern Power Networks plc Newington House 237 Southwark Bridge Road London SE1 6NP	Rights relating to electrical apparatus as contained in a Deed dated 15 March 1979
3/37a	Temporary possession and use of 32 square metres, or thereabouts, of woodland situated to the west of Bolder Mere and to the north of Ockham Village Green, in the Borough of Guildford, designated as a Site of Special Scientific Interest and Common Land Appears on Sheet 3	South Eastern Power Networks plc Newington House 237 Southwark Bridge Road London SE1 6NP	Rights relating to electrical apparatus as contained in a Deed dated 15 March 1979



(1)	(2)	(3)	(4)
Number on Plan	Extent, description and situation of land or right to be acquired	Name and Address	Description of the right for which person in adjoining column might be entitled to make claim
4/1a	All interests and rights in 14,902 square metres, or thereabouts, of public adopted highway (Portsmouth Road (A3)), wooded area and footbridge carrying public footpath (FP 17) situated to the east of Hut Hill and to the west of Currie's Clump, in the Borough of Guildford	Surrey County Council c/o Head of Legal Services County Hall Penrhyn Road Kingston upon Thames KT1 2DN	Covenant relating to fencing as contained in a Transfer dated 7 November 1975 for the benefit of adjoining land
	Appears on Sheet 4	Unknown	Unknown rights, easements, covenants and stipulations as contained in a Conveyance dated 31 January 1936 for the benefit of unknown land
		Unknown	Restrictive covenant not to create an accessway or to erect buildings as contained in a Conveyance dated 31 January 1936 for the benefit of unknown land
4/3a	Temporary possession and use of 98 square metres, or thereabouts, of wooded area situated to the south east of Hut Hill Cottage and to the south west of Currie's Clump, in the Borough of Guildford, designated as a Site of Special Scientific Interest and Common Land Appears on Sheet 4	Unknown	In respect of a corn rent annuity
4/3c	Acquisition of rights over and temporary possession and use of 747 square metres, or thereabouts, of wooded area situated to the south of Hut Hill Cottage and to the north west of Bolder Mere, in the Borough of Guildford, designated as a Site of	South Eastern Power Networks plc Newington House 237 Southwark Bridge Road London SE1 6NP	Rights relating to electrical apparatus as contained in a Deed dated 15 March 1979
	Special Scientific Interest and Common Land Appears on Sheet 4	Unknown	Restrictive covenant not to create an accessway or to erect buildings as contained in a Conveyance dated 31 January 1936 for the benefit of unknown land



(1) Number on Plan	(2) Extent, description and situation of land or right to be acquired	(3) Name and Address	(4) Description of the right for which person in adjoining column might be entitled to make claim
4/3d	Acquisition of rights over and temporary possession and use of 69 square metres, or thereabouts, of woodland situated to the south west of Hut Hill Cottage and to the north west of Bolder Mere, in the Borough of Guildford, designated as a Site of Special Scientific Interest and Common Land Appears on Sheet 4	South Eastern Power Networks plc Newington House 237 Southwark Bridge Road London SE1 6NP	Rights relating to electrical apparatus as contained in a Deed dated 15 March 1979 Restrictive covenant not to create an accessway or to erect buildings as contained in a Conveyance dated 31 January 1936 for the benefit of unknown land
4/4b	Acquisition of rights over and temporary possession and use of 44 square metres, or thereabouts, of woodland situated to the south west of Hut Hill Cottage and to the north west of Bolder Mere, in the Borough of Guildford, designated as a Site of Special Scientific Interest and Common Land Appears on Sheet 4	South Eastern Power Networks plc Newington House 237 Southwark Bridge Road London SE1 6NP Unknown	Rights relating to electrical apparatus as contained in a Deed dated 15 March 1979 Restrictive covenant not to create an accessway or to erect buildings as contained in a Conveyance dated 31 January 1936 for the benefit of unknown land
4/4c	Temporary possession and use of 477 square metres, or thereabouts, of woodland situated to the south west of Hut Hill Cottage and to the north west of Bolder Mere, in the Borough of Guildford, designated as a Site of Special Scientific Interest and Common Land Appears on Sheet 4	South Eastern Power Networks plc Newington House 237 Southwark Bridge Road London SE1 6NP	Rights relating to electrical apparatus as contained in a Deed dated 15 March 1979 Restrictive covenant not to create an accessway or to erect buildings as contained in a Conveyance dated 31 January 1936 for the benefit of unknown land
4/6	All interests and rights in 522 square metres, or thereabouts, of woodland situated to the south east of Hut Hill Cottage and to the north of Bolder Mere, in the Borough of Guildford, designated as a Site of Special Scientific Interest and Open Space Appears on Sheet 4	Unknown	Unknown rights, easements, covenants and stipulations as contained in a Conveyance dated 31 January 1936 for the benefit of unknown land



(1) Number on Plan	(2) Extent, description and situation of land or right to be acquired	(3) Name and Address	(4) Description of the right for which person in adjoining column might be entitled to make claim
4/9	All interests and rights in 138 square metres, or thereabouts, of woodland situated to the south east of Hut Hill Cottage and to the south west of Currie's Clump, in the Borough of Guildford, designated as a Site of Special Scientific Interest and Common Land Appears on Sheet 4	Unknown	In respect of a corn rent annuity
4/10	Acquisition of rights over and temporary possession and use of 221 square metres, or thereabouts, of woodland situated to the south east of Hut Hill and to the south west of Currie's Clump, in the Borough of Guildford, designated as a Site of Special Scientific Interest and Common Land Appears on Sheet 4	Unknown	In respect of a corn rent annuity
4/23	Acquisition of rights over and temporary possession and use of 2,395 square metres, or thereabouts, of woodland, path and car park situated to the west of Currie's Clump and the east of Hut Hill, in the Borough of Guildford, designated as a Site of Special Scientific Interest and Open Space Appears on Sheet 4	Ockham Bites Limited Ockham Bites Old Lane Cobham KT11 1NA	Right of access
4/24	Temporary possession and use of 2,237 square metres, or thereabouts, of woodland, paths and car park situated to the south west of Currie's Clump and to the east of Hut Hill, in the Borough of Guildford, designated as Open Space Appears on Sheet 4	Ockham Bites Limited Ockham Bites Old Lane Cobham KT11 1NA	Right of access



(1) Number on Plan	(2) Extent, description and situation of land or right to be acquired	(3) Name and Address	(4) Description of the right for which person in adjoining column might be entitled to make claim
4/29	All interests and rights in 12,703 square metres, or thereabouts, of public adopted highway (Portsmouth Road (A3)) and footbridge carrying public footpath (FP 17) situated to the south east of Cockcrow Hill and to the north of Currie's Clump, in the Borough of Guildford Appears on Sheets 4 and 5	Unknown	Unknown rights, easements, covenants and stipulations as contained in a Conveyance dated 31 January 1936 for the benefit of unknown land
4/40	Temporary possession and use of 697 square metres, or thereabouts, of wooded area, private track and paths situated to the north east of Hut Hill Cottage and to the west of Currie's Clump, in the Borough of Guildford, designated as a Site of Special Scientific Interest and Common Land Appears on Sheet 4	Ronald George Alderson Park Barn Farm Wisley Common Woking GU23 6QS Unknown	Right of way as contained in a Deed dated 22 December 1964 for the benefit of registered title SY176150 Right of way as contained in a Deed dated 29 March 1990 for the benefit of registered title SY176150 In respect of a corn rent annuity
4/40a	Temporary possession and use of 301 square metres, or thereabouts, of path and wooded area situated to the north east of Hut Hill Cottage and to the west of Currie's Clump, in the Borough of Guildford, designated as a Site of Special Scientific Interest and Common Land Appears on Sheet 4	Unknown	In respect of a corn rent annuity
4/43a	Acquisition of rights over and temporary possession and use of 200 square metres, or thereabouts, of woodland situated to the south east of Hut Hill Cottage and to the west of Currie's Clump, in the Borough of Guildford, designated as a Site of Special Scientific Interest and Common Land Appears on Sheet 4	Unknown	In respect of a corn rent annuity



	(2) Extent, description and situation of land or right to be acquired	(3) Name and Address	(4) Description of the right for which person in adjoining column might be entitled to make claim
4/45a	Acquisition of rights over and temporary possession and use of 34 square metres, or thereabouts, of wooded area situated to the east of Hut Hill Cottage and to the west of Currie's Clump, in the Borough of Guildford, designated as a Site of Special Scientific Interest and Common Land Appears on Sheet 4	Unknown	In respect of a corn rent annuity
4/46b	Temporary possession and use of 54 square metres, or thereabouts, of woodland, track and public footpath (FP 10) situated to the east of Hut Hill Cottage and to the west of Currie's Clump, in the Borough of Guildford, designated as a Site of Special Scientific Interest and Common Land Appears on Sheet 4	Unknown	In respect of a corn rent annuity
4/47	Acquisition of rights over and temporary possession and use of 511 square metres, or thereabouts, of path and wooded area situated to the north east of Hut Hill Cottage and to the west of Currie's Clump, in the Borough of Guildford, designated as a Site of Special Scientific Interest and Common Land Appears on Sheet 4	Ronald George Alderson Park Barn Farm Wisley Common Woking GU23 6QS Unknown	Right of way as contained in a Deed dated 22 December 1964 for the benefit of registered title SY176150 In respect of a corn rent annuity
4/47b	Acquisition of rights over and temporary possession and use of 49 square metres, or thereabouts, of wooded area situated to the east of Hut Hill Cottage and to the west of Currie's Clump, in the Borough of Guildford, designated as a Site of Special Scientific Interest and Common Land Appears on Sheet 4	Unknown	In respect of a corn rent annuity



(1) Number on Plan	(2) Extent, description and situation of land or right to be acquired	(3) Name and Address	(4) Description of the right for which person in adjoining column might be entitled to make claim
4/48	Temporary possession and use of 996 square metres, or thereabouts, of woodland situated to the east of Hut Hill Cottage and to the west of Currie's Clump, in the Borough of Guildford, designated as a Site of Special Scientific Interest and Common Land Appears on Sheet 4	Unknown	In respect of a corn rent annuity
4/48a	Acquisition of rights over and temporary possession and use of 224 square metres, or thereabouts, of private track, woodland and public footpath (FP 10) situated to the east of Hut Hill Cottage and to the west of Currie's Clump, in the Borough of Guildford, designated as a Site of Special Scientific Interest and Common Land Appears on Sheet 4	Unknown	In respect of a corn rent annuity
4/48b	Temporary possession and use of 925 square metres, or thereabouts, of woodland, track and public footpath (FP 10) situated to the east of Hut Hill Cottage and to the west of Currie's Clump, in the Borough of Guildford, designated as a Site of Special Scientific Interest and Common Land Appears on Sheet 4	Unknown	In respect of a corn rent annuity
4/51	Acquisition of rights over and temporary possession and use of 2,983 square metres, or thereabouts, of track, wooded area and public footpath (FP 10) situated to the north east of Hut Hill Cottage and to the south west of Cockcrow Hill, in the Borough of Guildford, designated as a Site of Special Scientific Interest and Common Land Appears on Sheets 4, 12 and 21	Ronald George Alderson Park Barn Farm Wisley Common Woking GU23 6QS Unknown	Right of way as contained in a Deed dated 22 December 1964 for the benefit of registered title SY176150 Right of way as contained in a Deed dated 29 March 1990 for the benefit of registered title SY176150 In respect of a corn rent annuity



(1) Number on Plan	(2) Extent, description and situation of land or right to be acquired	(3) Name and Address	(4) Description of the right for which person in adjoining column might be entitled to make claim
4/51a	Acquisition of rights over and temporary possession and use of 496 square metres, or thereabouts, of track, wooded area and public footpath (FP 10) situated to the east of Hut Hill Cottage and to the west of Currie's Clump, in the Borough of Guildford, designated as a Site of Special Scientific Interest and Common Land Appears on Sheet 4	Unknown	In respect of a corn rent annuity
4/52	Acquisition of rights over and temporary possession and use of 16,126 square metres, or thereabouts, of woodland and path situated to the north east of Hut Hill Cottage and to the north west of Currie's Clump, in the Borough of Guildford, designated as a Site of Special Scientific Interest and Common Land Appears on Sheets 4 and 21	Unknown	In respect of a corn rent annuity
4/52a	Temporary possession and use of 1,331 square metres, or thereabouts, of private track and woodland situated to the north east of Hut Hill Cottage and to the north west of Currie's Clump, in the Borough of Guildford, designated as a Site of Special Scientific Interest and Common Land Appears on Sheet 4, 5, 12 and 21	Ronald George Alderson Park Barn Farm Wisley Common Woking GU23 6QS Southern Gas Networks plc St. Lawrence House Station Approach Horley RH6 9HJ	Right of way as contained in a Deed dated 29 March 1990 for the benefit of registered title SY176150 Rights relating to laying and maintaining a gas main pipe as contained in a Deed dated 28 April 1980
		Unknown	In respect of a corn rent annuity



(1) Number	(2) Extent, description and situation	(3) Name and Address	(4) Description of the right for which person in adjoining column might be entitled to make claim
on Plan	of land or right to be acquired		
4/54	Acquisition of rights over and temporary possession and use of 2,557 square metres, or thereabouts, of woodland, path and private track situated to the north east of Hut Hill Cottage and to the south west of Cockcrow Hill, in the Borough of Guildford, designated as a Site of Special Scientific Interest and Common Land Appears on Sheet 4	Ronald George Alderson Park Barn Farm Wisley Common Woking GU23 6QS Unknown	Right of way as contained in a Deed dated 29 March 1990 for the benefit of registered title SY176150 In respect of a corn rent annuity
4/57	Temporary possession and use of 755 square metres, or thereabouts, of woodland and path situated to the north east of Hut Hill Cottage and to the west of Currie's Clump, in the Borough of Guildford, designated as a Site of Special Scientific Interest and Common Land Appears on Sheet 4	Ronald George Alderson Park Barn Farm Wisley Common Woking GU23 6QS Unknown	Right of way as contained in a Deed dated 22 December 1964 for the benefit of registered title SY176150 In respect of a corn rent annuity
4/69	Temporary possession and use of 2,018 square metres, or thereabouts, of car park, wooded area and logging compound situated to the north east of Hut Hill Cottage and to the north west of Currie's Clump, in the Borough of Guildford, designated as a Site of Special Scientific Interest and Common Land Appears on Sheets 4 and 21	Ronald George Alderson Park Barn Farm Wisley Common Woking GU23 6QS Unknown	Right of way as contained in a Deed dated 29 March 1990 for the benefit of registered title SY176150 In respect of a corn rent annuity
4/72	Acquisition of rights over and temporary possession and use of 4,416 square metres, or thereabouts, of private tracks, car park, woodland and logging compound situated to the north east of Hut Hill Cottage and to the south west of Cockcrow Hill, in the Borough of Guildford, designated as a Site of Special Scientific Interest and Common Land Appears on Sheets 4 and 21	Ronald George Alderson Park Barn Farm Wisley Common Woking GU23 6QS Unknown	Right of way as contained in a Deed dated 29 March 1990 for the benefit of registered title SY176150 In respect of a corn rent annuity



(1) Number on Plan	(2) Extent, description and situation of land or right to be acquired	(3) Name and Address	(4) Description of the right for which person in adjoining column might be entitled to make claim
4/74	Temporary possession and use of 41 square metres, or thereabouts, of woodland and track situated to the north east of Hut Hill Cottage and to the south west of Cockcrow Hill, in the Borough of Guildford, designated as a Site of Special Scientific Interest and Common Land Appears on Sheet 4	Unknown	In respect of a corn rent annuity
5/12	Temporary possession and use of 1,620 square metres, or thereabouts, of wooded area and overhead electricity distribution lines situated to the north of Cockcrow Hill and to the north west of Sandpit Hill, in the Borough of Guildford, designated as a Site of Special Scientific Interest and Common Land Appears on Sheets 5 and 12	Unknown	In respect of a corn rent annuity
5/12a	Acquisition of rights over and temporary possession and use of 83 square metres, or thereabouts, of woodland and overhead electricity distribution lines situated to the north east of Cockcrow Hill and to the south west of Redhill Bottom, in the Borough of Guildford, designated as a Site of Special Scientific Interest and Common Land Appears on Sheet 5	Unknown	In respect of a corn rent annuity
5/12b	Acquisition of rights over and temporary possession and use of 27 square metres, or thereabouts, of woodland and overhead electricity distribution lines situated to the north east of Cockcrow Hill and to the south west of Redhill Bottom, in the Borough of Guildford, designated as a Site of Special Scientific Interest and Common Land Appears on Sheet 5	Unknown	In respect of a corn rent annuity



(1) Number on Plan	(2) Extent, description and situation of land or right to be acquired	(3) Name and Address	(4) Description of the right for which person in adjoining column might be entitled to make claim
5/12c	Acquisition of rights over and temporary possession and use of 2,693 square metres, or thereabouts, of woodland and overhead electricity distribution lines situated to the north of Cockcrow Hill and to the south west of Clearmount Bridge, in the Borough of Guildford, designated as a Site of Special Scientific Interest and Common Land Appears on Sheets 5 and 12	Southern Gas Networks plc St. Lawrence House Station Approach Horley RH6 9HJ Unknown	Rights relating to laying and maintaining a gas main pipe as contained in a Deed dated 28 April 1980 In respect of a corn rent annuity
5/14	All interests and rights in 6,545 square metres, or thereabouts, of woodland, drain and overhead electricity distribution lines situated to the north west of Cockcrow Hill and to the north east of Birchmere Scout Camp Site, in the Borough of Guildford, designated as a Site of Special Scientific Interest and Common Land Appears on Sheets 5 and 12	Southern Gas Networks plc St. Lawrence House Station Approach Horley RH6 9HJ Unknown	Rights relating to laying and maintaining a gas main pipe as contained in a Deed dated 28 April 1980 In respect of a corn rent annuity
5/15	All interests and rights in 5,968 square metres, or thereabouts, of motorway (London Orbital Motorway (M25)) and roundabout under bridge carrying public adopted highway (Portsmouth Road (A3)) situated to the south west of Redhill Bottom and to the north of Sandpit Hill, in the Borough of Guildford Appears on Sheet 5	Unknown	Unknown rights, easements, covenants and stipulations as contained in a Conveyance dated 31 January 1936 for the benefit of unknown land



(1) Number on Plan	(2) Extent, description and situation of land or right to be acquired	(3) Name and Address	(4) Description of the right for which person in adjoining column might be entitled to make claim
5/18a	No interests or rights to be acquired in 43,195 square metres, or thereabouts, of motorway (London Orbital Motorway (M25)) under bridge carrying track and public bridleway (BW 8) situated to the north of	Broadland Properties Limited 137 Scalby Road Scarborough YO12 6TB	Right of entry relating to felling and removal of trees as contained in a Transfer dated 3 December 1956 for the benefit of unknown land
	Birchmere Scout Campsite and to the south of Clearmount, in the Borough of Guildford which remains as Historic Common Land Appears on Sheets 5 and 12	Unknown	Rights relating to light and air as contained in a Transfer dated 3 December 1956 for the benefit of unknown land
5/19	All interests and rights in 13,281 square metres, or thereabouts, of woodland and paths situated to the south east of Clearmount and to the north of Cockcrow Hill, in the Borough of Guildford, designated as a Site of Special Scientific Interest and Common Land Appears on Sheets 5 and 12	Southern Gas Networks plc St. Lawrence House Station Approach Horley RH6 9HJ	Rights relating to laying and maintaining a gas main pipe as contained in a Deed dated 28 April 1980 In respect of a corn rent annuity
5/21	Acquisition of rights over and temporary possession and use of 4,320 square metres, or thereabouts, of paths, woodland and public footpath (FP 11) situated to the north of Cockcrow Hill and to the south east of Clearmount, in the Borough of	Southern Gas Networks plc St. Lawrence House Station Approach Horley RH6 9HJ	Rights relating to laying and maintaining a gas main pipe as contained in a Deed dated 28 April 1980
	Guildford, designated as a Site of Special Scientific Interest and Common Land Appears on Sheets 5 and 12	Unknown	Right to connect to and use the sewers drains and water pipes
	Appears on Oneets 5 and 12	Unknown	Unknown rights as contained in a Transfer dated 3 December 1956 for the benefit of unknown land
		Unknown	In respect of a corn rent annuity



(1) Number on Plan	(2) Extent, description and situation of land or right to be acquired	(3) Name and Address	(4) Description of the right for which person in adjoining column might be entitled to make claim
5/21a	Acquisition of rights over and temporary possession and use of 1,767 square metres, or thereabouts, of woodland and paths situated to the north of Cockcrow Hill and to the south east of Clearmount, in the Borough of Guildford, designated as a Site of Special Scientific Interest and Common Land Appears on Sheets 5 and 12	Southern Gas Networks plc St. Lawrence House Station Approach Horley RH6 9HJ	Rights relating to laying and maintaining a gas main pipe as contained in a Deed dated 28 April 1980 In respect of a corn rent annuity
5/22	Temporary possession and use of 886 square metres, or thereabouts, of woodland situated to the north east of Cockcrow Hill and to the north west of Redhill Bottom, in the Borough of Guildford, designated as a Site of Special Scientific Interest and Common Land Appears on Sheet 5	Unknown	In respect of a corn rent annuity
5/26	All interests and rights in 21,826 square metres, or thereabouts, of public adopted highway (Portsmouth Road (A3)), public bridleway (BW 12) and wooded area situated to the north east of Cockcrow Hill and to the north west of Redhill Bottom, in the Borough of Guildford Appears on Sheets 5 and 6	Unknown	Unknown rights, easements, covenants and stipulations as contained in a Conveyance dated 31 January 1936 for the benefit of unknown land
5/26a	All interest and rights in 33 square metres, or thereabouts, of woodland and drain situated to the north east of Cockcrow Hill and to the north west of Redhill Bottom, in the Borough of Guildford, designated as a Site of Special Scientific Interest and Open Space Appears on Sheet 5	Unknown	Unknown rights, easements, covenants and stipulations as contained in a Conveyance dated 31 January 1936 for the benefit of unknown land



(1) Number on Plan	(2) Extent, description and situation of land or right to be acquired	(3) Name and Address	(4) Description of the right for which person in adjoining column might be entitled to make claim
5/28	No interests or rights to be acquired in 8,671 square metres, or thereabouts, of paths, woodland and public footpaths (FP 11 and FP 12) situated to the south of Foxwarren Park and to the north Cockcrow Hill, in the Borough of Guildford,	Benjamin Ernest Ruddock Foxwarren Park Redhill Road Cobham KT11 1EG	Rights relating to water pipes as contained in an Agreement dated 12 January 1910 for the benefit of Foxwarren Estate Rights relating to free passage of gas and to inspect, maintain and repair gas apparatus as contained in Deed of Grant dated 18 February 1987 for the benefit of Foxwarren Park
	designated as a Site of Special Scientific Interest and Common Land Appears on Sheets 5, 6, 12 and 28	Carol Mary Ruddock Foxwarren Park Redhill Road Cobham KT11 1EG	Rights relating to water pipes as contained in an Agreement dated 12 January 1910 for the benefit of Foxwarren Estate Rights relating to free passage of gas and to inspect, maintain and repair gas apparatus as contained in Deed of Grant dated 18 February 1987 for the benefit of Foxwarren Park
		Southern Gas Networks plc St. Lawrence House Station Approach Horley RH6 9HJ	Rights relating to laying and maintaining a gas main pipe as contained in a Deed dated 28 April 1980
		Unknown	In respect of a corn rent annuity
6/5	Temporary possession and use of 2,976 square metres, or thereabouts, of woodland and path situated to the south of Foxwarren Cottage and to the west of Red Hill, in the Borough of Guildford, designated as a Site of Special Scientific Interest and	Southern Gas Networks plc St. Lawrence House Station Approach Horley RH6 9HJ	Rights relating to laying and maintaining a gas main pipe as contained in a Deed dated 28 April 1980
	Common Land Appears on Sheet 6	Unknown	In respect of a corn rent annuity
6/6	All interests and rights in 8,347 square metres, or thereabouts, of former public adopted highway (Portsmouth Road (A3)), private road, paths, woodland and overhead electricity distribution lines situated to the east of Foxwarren Cottage and to the north of The Gothic Tower, in the Borough of Elmbridge Appears on Sheet 6	Unknown	Unknown easements, rights and/or restrictions that may be in effect over this unregistered parcel of land



	(2) Extent, description and situation of land or right to be acquired	(3) Name and Address	(4) Description of the right for which person in adjoining column might be entitled to make claim
6/6a	All interests and rights in 1,116 square metres, or thereabouts, of former public adopted highway (Portsmouth Road (A3)), paths and woodland situated to the to the south of Foxwarren Cottage and to the north of Oak Pollard, in the Borough of Guildford, designated as a Site of Special Scientific Interest Appears on Sheet 6	Unknown	Unknown easements, rights and/or restrictions that may be in effect over this unregistered parcel of land
6/6b	All interests and rights in 121 square metres, or thereabouts, of former public adopted highway (Portsmouth Road (A3)), public footpath (FP 11) and woodland situated to the south of Foxwarren Cottage and to the north of Oak Pollard, in the Borough of Guildford Appears on Sheet 6	Unknown	Unknown easements, rights and/or restrictions that may be in effect over this unregistered parcel of land
6/6c	No interests or rights to be acquired in 1,180 square metres, or thereabouts, of former public adopted highway (Portsmouth Road (A3)), path and woodland situated to the south of Foxwarren Cottage and to the north of Oak Pollard, in the Borough of Guildford which remains as Historic Common Land Appears on Sheet 6	Unknown	Unknown easements, rights and/or restrictions that may be in effect over this unregistered parcel of land
6/7	All interests and rights in 442 square metres, or thereabouts, of woodland situated to the south of Foxwarren Cottage and to the north east of Red Hill, in the Borough of Guildford, designated as a Site of Special Scientific Interest and Common Land Appears on Sheet 6	Unknown	In respect of a corn rent annuity



(1) Number on Plan	(2) Extent, description and situation of land or right to be acquired	(3) Name and Address	(4) Description of the right for which person in adjoining column might be entitled to make claim
6/18	Temporary possession and use of 72 square metres, or thereabouts, of private track and wooded area situated to the north of The Gothic Tower and to the east of Foxwarren Cottage, in the Borough of Elmbridge, designated as a registered park and garden	Jane Barraclough Round House Pains Hill Portsmouth Road Cobham KT11 1DL	Covenant to maintain a boundary fence as contained in a Conveyance dated 15 October 1951 for the benefit of Pains Hill House and The Round House
	Appears on Sheet 6	Pearl Edith Brown Fox House 6 Pains Hill House Pains Hill Portsmouth Road Cobham KT11 1DL	Covenant to maintain a boundary fence as contained in a Conveyance dated 15 October 1951 for the benefit of Pains Hill House and The Round House
		Robert James Brown 23 Meadow Way Chigwell IG7 6LR	Covenant to maintain a boundary fence as contained in a Conveyance dated 15 October 1951 for the benefit of Pains Hill House and The Round House
		Highways England Company Limited Bridge House 1 Walnut Tree Close Guildford GU1 4LZ	Rights relating to drainage of water as contained in an Agreement dated 31 March 1933 for the benefit of Portsmouth Road (A3)
		Karuna Frances Lawrence 5 Pains Hill House Pains Hill Portsmouth Road Cobham KT11 1DL	Covenant to maintain a boundary fence as contained in a Conveyance dated 15 October 1951 for the benefit of Pains Hill House and The Round House
		Roger Andrew Lawrence 5 Pains Hill House Pains Hill Portsmouth Road Cobham KT11 1DL	Covenant to maintain a boundary fence as contained in a Conveyance dated 15 October 1951 for the benefit of Pains Hill House and The Round House



(1) Number on Plan	(2) Extent, description and situation of land or right to be acquired	(3) Name and Address	(4) Description of the right for which person in adjoining column might be entitled to make claim
6/18 (cont'd)		Andrew James Lloyd-Eley 2 Pains Hill House Pains Hill Portsmouth Road Cobham KT11 1DL	Covenant to maintain a boundary fence as contained in a Conveyance dated 15 October 1951 for the benefit of Pains Hill House and The Round House
		Lesley Lloyd-Eley 2 Pains Hill House Pains Hill Portsmouth Road Cobham KT11 1DL	Covenant to maintain a boundary fence as contained in a Conveyance dated 15 October 1951 for the benefit of Pains Hill House and The Round House
		Gustav Sameul Mauer 3 Pains Hill House Pains Hill Portsmouth Road Cobham KT11 1DL	Covenant to maintain a boundary fence as contained in a Conveyance dated 15 October 1951 for the benefit of Pains Hill House and The Round House
		National Grid Electricity Transmission plc Grand Buildings 1-3 Strand London WC2N 5EH	Rights relating to erection of towers and lines as contained in a Deed dated 30 November 1931
		Painshill Park Trust Limited Painshill Park Portsmouth Road Cobham KT11 1JE	Covenant to maintain a boundary fence as contained in a Conveyance dated 15 October 1951 for the benefit of Pains Hill House and The Round House
		Brigitte Agnes Tiller 4 Pains Hill House Pains Hill Portsmouth Road Cobham KT11 1DL	Covenant to maintain a boundary fence as contained in a Conveyance dated 15 October 1951 for the benefit of Pains Hill House and The Round House



(1) Number on Plan	(2) Extent, description and situation of land or right to be acquired	(3) Name and Address	(4) Description of the right for which person in adjoining column might be entitled to make claim
6/18 (cont'd)		Paul John Tiller 4 Pains Hill House Pains Hill Portsmouth Road Cobham KT11 1DL	Covenant to maintain a boundary fence as contained in a Conveyance dated 15 October 1951 for the benefit of Pains Hill House and The Round House
		Peter John Edward Trew 1 Pains Hill House Pains Hill Portsmouth Road Cobham KT11 1DL	Covenant to maintain a boundary fence as contained in a Conveyance dated 15 October 1951 for the benefit of Pains Hill House and The Round House
		Unknown (as executor to the estate of David Henderson Barraclough)	Covenant to maintain a boundary fence as contained in a Conveyance dated 15 October 1951 for the benefit of Pains Hill House and The Round House
		Diana Andreea Varbanescu 3 Pains Hill House Pains Hill Portsmouth Road Cobham KT11 1DL	Covenant to maintain a boundary fence as contained in a Conveyance dated 15 October 1951 for the benefit of Pains Hill House and The Round House
6/18a	All interests and rights in 28 square metres, or thereabouts, of private track and wooded area situated to the north of The Gothic Tower and to the east of Foxwarren Cottage, in the Borough of Elmbridge, designated as a registered park and garden	Jane Barraclough Round House Pains Hill Portsmouth Road Cobham KT11 1DL	Covenant to maintain a boundary fence as contained in a Conveyance dated 15 October 1951 for the benefit of Pains Hill House and The Round House
	Appears on Sheet 6	Pearl Edith Brown Fox House 6 Pains Hill House Pains Hill Portsmouth Road Cobham KT11 1DL	Covenant to maintain a boundary fence as contained in a Conveyance dated 15 October 1951 for the benefit of Pains Hill House and The Round House



(1) Number on Plan	(2) Extent, description and situation of land or right to be acquired	(3) Name and Address	(4) Description of the right for which person in adjoining column might be entitled to make claim
6/18a (cont'd)		Robert James Brown 23 Meadow Way Chigwell IG7 6LR	Covenant to maintain a boundary fence as contained in a Conveyance dated 15 October 1951 for the benefit of Pains Hill House and The Round House
		Highways England Company Limited Bridge House 1 Walnut Tree Close Guildford GU1 4LZ	Rights relating to drainage of water as contained in an Agreement dated 31 March 1933 for the benefit of Portsmouth Road (A3)
		Karuna Frances Lawrence 5 Pains Hill House Pains Hill Portsmouth Road Cobham KT11 1DL	Covenant to maintain a boundary fence as contained in a Conveyance dated 15 October 1951 for the benefit of Pains Hill House and The Round House
		Roger Andrew Lawrence 5 Pains Hill House Pains Hill Portsmouth Road Cobham KT11 1DL	Covenant to maintain a boundary fence as contained in a Conveyance dated 15 October 1951 for the benefit of Pains Hill House and The Round House
		Andrew James Lloyd-Eley 2 Pains Hill House Pains Hill Portsmouth Road Cobham KT11 1DL	Covenant to maintain a boundary fence as contained in a Conveyance dated 15 October 1951 for the benefit of Pains Hill House and The Round House
		Lesley Lloyd-Eley 2 Pains Hill House Pains Hill Portsmouth Road Cobham KT11 1DL	Covenant to maintain a boundary fence as contained in a Conveyance dated 15 October 1951 for the benefit of Pains Hill House and The Round House



(1) Number on Plan	(2) Extent, description and situation of land or right to be acquired	(3) Name and Address	(4) Description of the right for which person in adjoining column might be entitled to make claim
6/18a (cont'd)		Gustav Sameul Mauer 3 Pains Hill House Pains Hill Portsmouth Road Cobham KT11 1DL	Covenant to maintain a boundary fence as contained in a Conveyance dated 15 October 1951 for the benefit of Pains Hill House and The Round House
		Painshill Park Trust Limited Painshill Park Portsmouth Road Cobham KT11 1JE	Covenant to maintain a boundary fence as contained in a Conveyance dated 15 October 1951 for the benefit of Pains Hill House and The Round House
		Brigitte Agnes Tiller 4 Pains Hill House Pains Hill Portsmouth Road Cobham KT11 1DL	Covenant to maintain a boundary fence as contained in a Conveyance dated 15 October 1951 for the benefit of Pains Hill House and The Round House
		Paul John Tiller 4 Pains Hill House Pains Hill Portsmouth Road Cobham KT11 1DL	Covenant to maintain a boundary fence as contained in a Conveyance dated 15 October 1951 for the benefit of Pains Hill House and The Round House
		Peter John Edward Trew 1 Pains Hill House Pains Hill Portsmouth Road Cobham KT11 1DL	Covenant to maintain a boundary fence as contained in a Conveyance dated 15 October 1951 for the benefit of Pains Hill House and The Round House



(1) Number on Plan	(2) Extent, description and situation of land or right to be acquired	(3) Name and Address	(4) Description of the right for which person in adjoining column might be entitled to make claim
6/18a (cont'd)		Unknown (as executor to the estate of David Henderson Barraclough)	Covenant to maintain a boundary fence as contained in a Conveyance dated 15 October 1951 for the benefit of Pains Hill House and The Round House
		Diana Andreea Varbanescu 3 Pains Hill House Pains Hill Portsmouth Road Cobham KT11 1DL	Covenant to maintain a boundary fence as contained in a Conveyance dated 15 October 1951 for the benefit of Pains Hill House and The Round House
6/21	All interests and rights in 471 square metres, or thereabouts, of wooded area situated to the south of Long Orchard Farm and to the north east of The Gothic Tower, in the Borough of Elmbridge, designated as a registered park and garden	Jane Barraclough Round House Pains Hill Portsmouth Road Cobham KT11 1DL	Covenant to maintain a boundary fence as contained in a Conveyance dated 15 October 1951 for the benefit of Pains Hill House and The Round House
	Appears on Sheet 6	Pearl Edith Brown Fox House 6 Pains Hill House Pains Hill Portsmouth Road Cobham KT11 1DL	Covenant to maintain a boundary fence as contained in a Conveyance dated 15 October 1951 for the benefit of Pains Hill House and The Round House
		Robert James Brown 23 Meadow Way Chigwell IG7 6LR	Covenant to maintain a boundary fence as contained in a Conveyance dated 15 October 1951 for the benefit of Pains Hill House and The Round House
		Highways England Company Limited Bridge House 1 Walnut Tree Close Guildford GU1 4LZ	Rights relating to drainage of water as contained in an Agreement dated 31 March 1933 for the benefit of Portsmouth Road (A3)



(1) Number on Plan	(2) Extent, description and situation of land or right to be acquired	(3) Name and Address	(4) Description of the right for which person in adjoining column might be entitled to make claim
6/21 (cont'd)		Karuna Frances Lawrence 5 Pains Hill House Pains Hill Portsmouth Road Cobham KT11 1DL	Covenant to maintain a boundary fence as contained in a Conveyance dated 15 October 1951 for the benefit of Pains Hill House and The Round House
		Roger Andrew Lawrence 5 Pains Hill House Pains Hill Portsmouth Road Cobham KT11 1DL	Covenant to maintain a boundary fence as contained in a Conveyance dated 15 October 1951 for the benefit of Pains Hill House and The Round House
		Andrew James Lloyd-Eley 2 Pains Hill House Pains Hill Portsmouth Road Cobham KT11 1DL	Covenant to maintain a boundary fence as contained in a Conveyance dated 15 October 1951 for the benefit of Pains Hill House and The Round House
		Lesley Lloyd-Eley 2 Pains Hill House Pains Hill Portsmouth Road Cobham KT11 1DL	Covenant to maintain a boundary fence as contained in a Conveyance dated 15 October 1951 for the benefit of Pains Hill House and The Round House
		Gustav Sameul Mauer 3 Pains Hill House Pains Hill Portsmouth Road Cobham KT11 1DL	Covenant to maintain a boundary fence as contained in a Conveyance dated 15 October 1951 for the benefit of Pains Hill House and The Round House
		Painshill Park Trust Limited Painshill Park Portsmouth Road Cobham KT11 1JE	Covenant to maintain a boundary fence as contained in a Conveyance dated 15 October 1951 for the benefit of Pains Hill House and The Round House



(1) Number on Plan	(2) Extent, description and situation of land or right to be acquired	(3) Name and Address	(4) Description of the right for which person in adjoining column might be entitled to make claim
6/21 (cont'd)		Brigitte Agnes Tiller 4 Pains Hill House Pains Hill Portsmouth Road Cobham KT11 1DL	Covenant to maintain a boundary fence as contained in a Conveyance dated 15 October 1951 for the benefit of Pains Hill House and The Round House
		Paul John Tiller 4 Pains Hill House Pains Hill Portsmouth Road Cobham KT11 1DL	Covenant to maintain a boundary fence as contained in a Conveyance dated 15 October 1951 for the benefit of Pains Hill House and The Round House
		Peter John Edward Trew 1 Pains Hill House Pains Hill Portsmouth Road Cobham KT11 1DL	Covenant to maintain a boundary fence as contained in a Conveyance dated 15 October 1951 for the benefit of Pains Hill House and The Round House
		Unknown (as executor to the estate of David Henderson Barraclough)	Covenant to maintain a boundary fence as contained in a Conveyance dated 15 October 1951 for the benefit of Pains Hill House and The Round House
		Diana Andreea Varbanescu 3 Pains Hill House Pains Hill Portsmouth Road Cobham KT11 1DL	Covenant to maintain a boundary fence as contained in a Conveyance dated 15 October 1951 for the benefit of Pains Hill House and The Round House



(1) Number on Plan	(2) Extent, description and situation of land or right to be acquired	(3) Name and Address	(4) Description of the right for which person in adjoining column might be entitled to make claim
6/21a	Temporary possession and use of 177 square metres, or thereabouts, of wooded area situated to the south of Long Orchard Farm and to the north east of The Gothic Tower, in the Borough of Elmbridge, designated as a registered park and garden Appears on Sheet 6	Jane Barraclough Round House Pains Hill Portsmouth Road Cobham KT11 1DL	Covenant to maintain a boundary fence as contained in a Conveyance dated 15 October 1951 for the benefit of Pains Hill House and The Round House
		Pearl Edith Brown Fox House 6 Pains Hill House Pains Hill Portsmouth Road Cobham KT11 1DL	Covenant to maintain a boundary fence as contained in a Conveyance dated 15 October 1951 for the benefit of Pains Hill House and The Round House
		Robert James Brown 23 Meadow Way Chigwell IG7 6LR	Covenant to maintain a boundary fence as contained in a Conveyance dated 15 October 1951 for the benefit of Pains Hill House and The Round House
		Highways England Company Limited Bridge House 1 Walnut Tree Close Guildford GU1 4LZ	Rights relating to drainage of water as contained in an Agreement dated 31 March 1933 for the benefit of Portsmouth Road (A3)
		Karuna Frances Lawrence 5 Pains Hill House Pains Hill Portsmouth Road Cobham KT11 1DL	Covenant to maintain a boundary fence as contained in a Conveyance dated 15 October 1951 for the benefit of Pains Hill House and The Round House
		Roger Andrew Lawrence 5 Pains Hill House Pains Hill Portsmouth Road Cobham KT11 1DL	Covenant to maintain a boundary fence as contained in a Conveyance dated 15 October 1951 for the benefit of Pains Hill House and The Round House



(1) Number on Plan	(2) Extent, description and situation of land or right to be acquired	(3) Name and Address	(4) Description of the right for which person in adjoining column might be entitled to make claim
6/21a (cont'd)		Andrew James Lloyd-Eley 2 Pains Hill House Pains Hill Portsmouth Road Cobham KT11 1DL	Covenant to maintain a boundary fence as contained in a Conveyance dated 15 October 1951 for the benefit of Pains Hill House and The Round House
		Lesley Lloyd-Eley 2 Pains Hill House Pains Hill Portsmouth Road Cobham KT11 1DL	Covenant to maintain a boundary fence as contained in a Conveyance dated 15 October 1951 for the benefit of Pains Hill House and The Round House
		Gustav Sameul Mauer 3 Pains Hill House Pains Hill Portsmouth Road Cobham KT11 1DL	Covenant to maintain a boundary fence as contained in a Conveyance dated 15 October 1951 for the benefit of Pains Hill House and The Round House
		Painshill Park Trust Limited Painshill Park Portsmouth Road Cobham KT11 1JE	Covenant to maintain a boundary fence as contained in a Conveyance dated 15 October 1951 for the benefit of Pains Hill House and The Round House
		Brigitte Agnes Tiller 4 Pains Hill House Pains Hill Portsmouth Road Cobham KT11 1DL	Covenant to maintain a boundary fence as contained in a Conveyance dated 15 October 1951 for the benefit of Pains Hill House and The Round House
		Paul John Tiller 4 Pains Hill House Pains Hill Portsmouth Road Cobham KT11 1DL	Covenant to maintain a boundary fence as contained in a Conveyance dated 15 October 1951 for the benefit of Pains Hill House and The Round House



(1) Number on Plan	(2) Extent, description and situation of land or right to be acquired	(3) Name and Address	(4) Description of the right for which person in adjoining column might be entitled to make claim
6/21a (cont'd)		Peter John Edward Trew 1 Pains Hill House Pains Hill Portsmouth Road Cobham KT11 1DL	Covenant to maintain a boundary fence as contained in a Conveyance dated 15 October 1951 for the benefit of Pains Hill House and The Round House
		Unknown (as executor to the estate of David Henderson Barraclough)	Covenant to maintain a boundary fence as contained in a Conveyance dated 15 October 1951 for the benefit of Pains Hill House and The Round House
		Diana Andreea Varbanescu 3 Pains Hill House Pains Hill Portsmouth Road Cobham KT11 1DL	Covenant to maintain a boundary fence as contained in a Conveyance dated 15 October 1951 for the benefit of Pains Hill House and The Round House
6/21b	Temporary possession and use of 9 square metres, or thereabouts, of wooded area situated to the south of Long Orchard Farm and to the north east of The Gothic Tower, in the Borough of Elmbridge, designated as a registered park and garden Appears on Sheet 6	Jane Barraclough Round House Pains Hill Portsmouth Road Cobham KT11 1DL	Covenant to maintain a boundary fence as contained in a Conveyance dated 15 October 1951 for the benefit of Pains Hill House and The Round House
	Appears on Sneet o	Pearl Edith Brown Fox House 6 Pains Hill House Pains Hill Portsmouth Road Cobham KT11 1DL	Covenant to maintain a boundary fence as contained in a Conveyance dated 15 October 1951 for the benefit of Pains Hill House and The Round House
		Robert James Brown 23 Meadow Way Chigwell IG7 6LR	Covenant to maintain a boundary fence as contained in a Conveyance dated 15 October 1951 for the benefit of Pains Hill House and The Round House



(1) Number on Plan	(2) Extent, description and situation of land or right to be acquired	(3) Name and Address	(4) Description of the right for which person in adjoining column might be entitled to make claim
6/21b (cont'd)		Highways England Company Limited Bridge House 1 Walnut Tree Close Guildford GU1 4LZ	Rights relating to drainage of water as contained in an Agreement dated 31 March 1933 for the benefit of Portsmouth Road (A3)
		Karuna Frances Lawrence 5 Pains Hill House Pains Hill Portsmouth Road Cobham KT11 1DL	Covenant to maintain a boundary fence as contained in a Conveyance dated 15 October 1951 for the benefit of Pains Hill House and The Round House
		Roger Andrew Lawrence 5 Pains Hill House Pains Hill Portsmouth Road Cobham KT11 1DL	Covenant to maintain a boundary fence as contained in a Conveyance dated 15 October 1951 for the benefit of Pains Hill House and The Round House
		Andrew James Lloyd-Eley 2 Pains Hill House Pains Hill Portsmouth Road Cobham KT11 1DL	Covenant to maintain a boundary fence as contained in a Conveyance dated 15 October 1951 for the benefit of Pains Hill House and The Round House
		Lesley Lloyd-Eley 2 Pains Hill House Pains Hill Portsmouth Road Cobham KT11 1DL	Covenant to maintain a boundary fence as contained in a Conveyance dated 15 October 1951 for the benefit of Pains Hill House and The Round House
		Gustav Sameul Mauer 3 Pains Hill House Pains Hill Portsmouth Road Cobham KT11 1DL	Covenant to maintain a boundary fence as contained in a Conveyance dated 15 October 1951 for the benefit of Pains Hill House and The Round House




(1) Number on Plan	(2) Extent, description and situation of land or right to be acquired	(3) Name and Address	(4) Description of the right for which person in adjoining column might be entitled to make claim
6/21b (cont'd)		Painshill Park Trust Limited Painshill Park Portsmouth Road Cobham KT11 1JE	Covenant to maintain a boundary fence as contained in a Conveyance dated 15 October 1951 for the benefit of Pains Hill House and The Round House
		Brigitte Agnes Tiller 4 Pains Hill House Pains Hill Portsmouth Road Cobham KT11 1DL	Covenant to maintain a boundary fence as contained in a Conveyance dated 15 October 1951 for the benefit of Pains Hill House and The Round House
		Paul John Tiller 4 Pains Hill House Pains Hill Portsmouth Road Cobham KT11 1DL	Covenant to maintain a boundary fence as contained in a Conveyance dated 15 October 1951 for the benefit of Pains Hill House and The Round House
		Peter John Edward Trew 1 Pains Hill House Pains Hill Portsmouth Road Cobham KT11 1DL	Covenant to maintain a boundary fence as contained in a Conveyance dated 15 October 1951 for the benefit of Pains Hill House and The Round House
		Unknown (as executor to the estate of David Henderson Barraclough)	Covenant to maintain a boundary fence as contained in a Conveyance dated 15 October 1951 for the benefit of Pains Hill House and The Round House
		Diana Andreea Varbanescu 3 Pains Hill House Pains Hill Portsmouth Road Cobham KT11 1DL	Covenant to maintain a boundary fence as contained in a Conveyance dated 15 October 1951 for the benefit of Pains Hill House and The Round House



	(2) Extent, description and situation of land or right to be acquired	(3) Name and Address	(4) Description of the right for which person in adjoining column might be entitled to make claim
6/22a	All interests and rights in 10,948 square metres, or thereabouts, of public adopted highway (Portsmouth Road (A3)), private accessway and wooded area situated to the east of Silvermere Lodge and to the west of Tower Hill, in the Borough of Elmbridge Appears on Sheet 6	National Grid Electricity Transmission plc Grand Buildings 1-3 Strand London WC2N 5EH	Rights relating to erection of towers and lines as contained in a Deed dated 30 November 1931
6/22b	Temporary possession and use of 126 square metres, or thereabouts, of wooded area situated to the east of Silvermere Lodge and to the west of Tower Hill, in the Borough of Elmbridge Appears on Sheet 6	National Grid Electricity Transmission plc Grand Buildings 1-3 Strand London WC2N 5EH	Rights relating to erection of towers and lines as contained in a Deed dated 30 November 1931
6/23	All interests and rights in 2,720 square metres, or thereabouts, of grassland, private accessway and overhead electricity distribution lines situated to the south east of Long Orchard Farm and to the north of Court Close Farm, in the Borough of Elmbridge, designated as a registered park and garden Appears on Sheets 6 and 7	Unknown	Unknown easements, rights and/or restrictions that may be in effect over this unregistered parcel of land
6/23a	Acquisition of rights over and temporary possession and use of 703 square metres, or thereabouts, of grassland, private accessway and overhead electricity distribution lines situated to the south east of Long Orchard Farm and to the north west of Court Close Farm, in the Borough of Elmbridge, designated as a registered park and garden Appears on Sheet 6	Unknown	Unknown easements, rights and/or restrictions that may be in effect over this unregistered parcel of land



(1) Number on Plan	(2) Extent, description and situation of land or right to be acquired	(3) Name and Address	(4) Description of the right for which person in adjoining column might be entitled to make claim
6/24	All interests and rights in 467 square metres, or thereabouts, of woodland and overhead electricity distribution lines situated to the north east of Silvermere Lodge and to the north west of Court Close Farm, in the Borough of Elmbridge Appears on Sheet 6	National Grid Electricity Transmission plc Grand Buildings 1-3 Strand London WC2N 5EH South Eastern Power Networks plc Newington House 237 Southwark Bridge Road	Restrictive covenant to not construct a dwelling house or building within 5.3 metres of the electrical apparatus as contained in a Deed of Grant dated 11 July 2007 Right to erect, retain, use, maintain, repair, inspect and remove electrical apparatus as contained in a Deed dated 11 July 2007 Restrictive covenant to not construct a dwelling house or building within 5.3 metres of the electrical apparatus as contained in a Deed of Grant dated 20 July 2007
		London SE1 6NP	
6/25	All interests and rights in 4,840 square metres, or thereabouts, of woodland, private accessways, overhead electricity distribution lines and overhead telecommunication lines situated to the north of Court Close Farm and to the south west of Long Orchard Farm, in the Borough of Elmbridge Appears on Sheets 6 and 7	Susan Price Clock House Silvermere Farm Estate Byfleet Road Cobham KT11 1DZ	Right of way reserved as contained in a Conveyance dated 26 April 1948 for the benefit of adjoining land
		Southern Gas Networks plc St. Lawrence House Station Approach Horley RH6 9HJ	Rights granted relating to a gas pipe as contained in a Deed dated 2 February 1989
		Alexander Dudley Stewart-Clark Flat 15 Ivory House Clove Hitch Quay London SW11 3TN	Rights granted relating to a water pipe as contained in a Deed dated 26 May 1971 for the benefit of land at Silvermere Lodge






(1) Number on Plan	(2) Extent, description and situation of land or right to be acquired	(3) Name and Address	(4) Description of the right for which person in adjoining column might be entitled to make claim
7/1	All interests and rights in 4,849 square metres, or thereabouts, of wooded area, private accessways and overhead electricity distribution lines situated to the south of Seven Hills Hotel and to the west of New Farm House, in the Borough of	Agnes Patricia Engelen Court Close Farm Portsmouth Road Cobham KT11 1EN	Right of access as contained in a Conveyance dated 27 July 1949 for the benefit of Court Close Farm
	Elmbridge, designated as a registered park and garden Appears on Sheet 7	Andrew Neal Macateer 22 Knowle Park Cobham KT11 3AB	Covenant to erect and maintain fencing as contained in a Conveyance dated 27 July 1949 for the benefit of adjoining land
		Robert David Macateer 92 Pirbright Road London SW18 5NA	Covenant to erect and maintain fencing as contained in a Conveyance dated 27 July 1949 for the benefit of adjoining land
		Southern Gas Networks plc St. Lawrence House Station Approach Horley RH6 9HJ	Right of access and right to construct and maintain a new access road as contained in a Deed dated 10 April 2013
		Unknown	Covenant to erect and maintain fencing as contained in a Conveyance dated 27 July 1949 for the benefit of adjoining land



(1) Number on Plan	(2) Extent, description and situation of land or right to be acquired	(3) Name and Address	(4) Description of the right for which person in adjoining column might be entitled to make claim
7/2	All interests and rights in 2,319 square metres, or thereabouts, of private accessways and wooded area situated to the south of Seven Hills Hotel and to the west of New Farm House, in the Borough of Elmbridge, designated as a registered park and garden Appears on Sheet 7	Elmbridge Borough Council Civic Centre High Street Esher KT10 9SD	Rights granted relating to a water pipe as contained in a Deed dated 13 May 1955 for the benefit of adjoining land
		Agnes Patricia Engelen Court Close Farm Portsmouth Road Cobham KT11 1EN	Right of access as contained in a Conveyance dated 27 July 1949 for the benefit of Court Close Farm
		Painshill Park Trust Limited Painshill Park Portsmouth Road Cobham KT11 1JE	Rights granted relating to a water pipe as contained in a Deed dated 13 May 1955 for the benefit of adjoining land
		Southern Gas Networks plc St. Lawrence House Station Approach Horley RH6 9HJ	Right of access and right to construct and maintain a new access road as contained in a Deed dated 10 April 2013
		Unknown	Rights granted relating to a water pipe as contained in a Deed dated 13 May 1955 for the benefit of adjoining land
7/3	All interests and rights in 7,578 square metres, or thereabouts, of public adopted highway (Portsmouth Road (A3)) situated to the north of Heyswood Girl Guide Camp and to the south east of Long Orchard Farm, in the Borough of Elmbridge	Elmbridge Borough Council Civic Centre High Street Esher KT10 9SD	Rights granted relating to a water pipe as contained in a Deed dated 13 May 1955 for the benefit of adjoining land
	Appears on Sheet 7	Painshill Park Trust Limited Painshill Park Portsmouth Road Cobham KT11 1JE	Rights granted relating to a water pipe as contained in a Deed dated 13 May 1955 for the benefit of adjoining land



(1) Number on Plan	(2) Extent, description and situation of land or right to be acquired	(3) Name and Address	(4) Description of the right for which person in adjoining column might be entitled to make claim
7/3 (cont'd)		The Guide Association Trust Corporation 17-19 Buckingham Palace Road London SW1W 0PT	Rights granted relating to a water pipe as contained in a Deed dated 13 May 1955 for the benefit of adjoining land
		Unknown	Rights granted relating to a water pipe as contained in a Deed dated 13 May 1955 for the benefit of adjoining land
7/4	All interests and rights in 4,612 square metres, or thereabouts, of private accessway, hardstanding, electric charging station and electricity substation situated to the east of Long Orchard Farm and to the north of Heyswood Girl Guide Camp,	Euro Garages Limited Waterside Head Office Haslingden Road Guide Blackburn BB1 2FA	Restrictive covenant to not use the premises as a betting office, an amusement park or in connection with gaming, for any political or campaigning purposes or for any sale by auction; and not to use the premises for the sale or consumption of alcohol as contained in a Lease dated 18 October 2019 for the benefit of title number SY615752
	in the Borough of Elmbridge Appears on Sheet 7	Unknown	Right of entry relating to service media as contained in a Conveyance dated 1 February 1991 for the benefit of unknown land
		Unknown	Rights relating to service media as contained in a Conveyance dated 1 February 1991 for the benefit of unknown land
7/6	Temporary possession and use of 19,294 square metres, or thereabouts, of woodland, grassland, buildings, car park, premises, overhead telecommunication lines and overhead electricity distribution lines situated to the north of	Euro Garages Limited Waterside Head Office Haslingden Road Guide Blackburn BB1 2FA	Restrictive covenant to not use the premises as a betting office, an amusement park or in connection with gaming, for any political or campaigning purposes or for any sale by auction; and not to use the premises for the sale or consumption of alcohol as contained in a Lease dated 18 October 2019 for the benefit of title number SY615752
	Heyswood Girl Guide Camp and to the east of Long Orchard Farm, in the Borough of Elmbridge Appears on Sheet 7	Unknown	Right of entry relating to service media as contained in a Conveyance dated 1 February 1991 for the benefit of unknown land
		Unknown	Rights relating to service media as contained in a Conveyance dated 1 February 1991 for the benefit of unknown land





(1) Number on Plan	(2) Extent, description and situation of land or right to be acquired	(3) Name and Address	(4) Description of the right for which person in adjoining column might be entitled to make claim
7/7	All interests and rights in 491 square metres, or thereabouts, of wooded area situated to the south of Seven Hills Hotel and to the north east of Heyswood Girl Guide Camp, in the Borough of Elmbridge, designated as a registered park and garden Appears on Sheet 7	Andrew Neal Macateer 22 Knowle Park Cobham KT11 3AB Robert David Macateer 92 Pirbright Road	Covenant to erect and maintain fencing as contained in a Conveyance dated 27 July 1949 for the benefit of adjoining land Covenant to erect and maintain fencing as contained in a Conveyance dated 27 July 1949 for the benefit of adjoining land
		London SW18 5NA Unknown	Covenant to erect and maintain fencing as contained in a Conveyance dated 27 July 1949 for the benefit of adjoining land
7/8	All interests and rights in 109 square metres, or thereabouts, of wooded area and private accessway situated to the south east of Seven Hills Hotel and to the north west of New Farm House, in the Borough of Elmbridge, designated as a registered park and garden Appears on Sheet 7	Unknown	Unknown easements, rights and/or restrictions that may be in effect over this unregistered parcel of land
7/9	Acquisition of rights over and temporary possession and use of 348 square metres, or thereabouts, of private track and overhead electricity distribution lines situated to the south east of Seven Hills Hotel and to the north west of New Farm House, in the Borough of Elmbridge, designated as a registered park and garden Appears on Sheet 7	Unknown	Unknown easements, rights and/or restrictions that may be in effect over this unregistered parcel of land



	Book of Reference			
(1) Number on Plan	(2) Extent, description and situation of land or right to be acquired	(3) Name and Address	(4) Description of the right for which person in adjoining column might be entitled to make claim	
7/10	Acquisition of rights over and temporary possession and use of 9 square metres, or thereabouts, of private track and overhead electricity distribution lines situated to the south east of Seven Hills Hotel and to the north west of New Farm House, in the Borough of Elmbridge, designated as a registered park and garden Appears on Sheet 7	Highways England Company Limited Bridge House 1 Walnut Tree Close Guildford GU1 4LZ Unknown	Rights of drainage of water as contained in an Agreement dated 31 March 1933 for the benefit of Portsmouth Road (A3) Covenant to erect and maintain boundary fences as contained in a Conveyance dated 17 July 1950 for the benefit of unknown land	
7/11	All interests and rights in 795 square metres, or thereabouts, of woodland situated to the north east of Heyswood Girls Guide Camp and to the south east of Seven Hills Hotel, in the Borough of Elmbridge, designated as a registered park and garden Appears on Sheet 7	Highways England Company Limited Bridge House 1 Walnut Tree Close Guildford GU1 4LZ	Rights relating to drainage of water for the benefit of Portsmouth Road (A3)	
7/11a	All interests and rights in 8,691 square metres, or thereabouts, of woodland and overhead electricity distribution lines situated to the south east of Seven Hills Hotel and to the north of New Farm House, in the Borough of Elmbridge, designated as	Highways England Company Limited Bridge House 1 Walnut Tree Close Guildford GU1 4LZ	Rights of drainage of water as contained in an Agreement dated 31 March 1933 for the benefit of Portsmouth Road (A3)	
	a registered park and garden Appears on Sheet 7	Southern Gas Networks plc St. Lawrence House Station Approach Horley RH6 9HJ	Restrictive covenants relating to gas apparatus as contained in a Deed dated 13 January 1975 Right of entry relating to gas apparatus as contained in a Deed dated 13 January 1975	
		Unknown	Covenant to erect and maintain boundary fences as contained in a Conveyance dated 17 July 1950 for the benefit of unknown land	
7/11b	All interests and rights in 608 square metres, or thereabouts, of woodland situated to the south east of Seven Hills Hotel and to the north of New Farm House, in the Borough of Elmbridge, designated as a registered park and garden Appears on Sheet 7	Unknown	Unknown easements, rights and/or restrictions that may be in effect over this unregistered parcel of land	



(1) Number on Plan	(2) Extent, description and situation of land or right to be acquired	(3) Name and Address	(4) Description of the right for which person in adjoining column might be entitled to make claim
7/12	Temporary possession and use of 17,743 square metres, or thereabouts, of grassland, wooded areas and overhead electricity distribution lines situated to the north of New Farm House and to the south of Wood Court Lodge, in the Borough of Elmbridge, designated as a registered park and garden Appears on Sheet 7	Highways England Company Limited Bridge House 1 Walnut Tree Close Guildford GU1 4LZ Southern Gas Networks plc	Rights of drainage of water as contained in an Agreement dated 31 March 1933 for the benefit of Portsmouth Road (A3) Restrictive covenants relating to gas apparatus as contained in a Deed dated 13 January 1975
		St. Lawrence House Station Approach Horley RH6 9HJ	Right of entry relating to gas apparatus as contained in a Deed dated 13 January 1975
		Unknown	Covenant to erect and maintain boundary fences as contained in a Conveyance dated 17 July 1950 for the benefit of unknown land
7/13	Temporary possession and use of 67 square metres, or thereabouts, of wooded area situated to the south east of Seven Hills Hotel and to the north west of New Farm House, in the Borough of Elmbridge, designated as a registered park and garden Appears on Sheet 7	Unknown	Unknown easements, rights and/or restrictions that may be in effect over this unregistered parcel of land
7/13a	Temporary possession and use of 92 square metres, or thereabouts, of wooded area and overhead electricity distribution lines situated to the south east of Seven Hills Hotel and to the north west of New Farm House, in the Borough of Elmbridge, designated as	Highways England Company Limited Bridge House 1 Walnut Tree Close Guildford GU1 4LZ	Rights of drainage of water as contained in an Agreement dated 31 March 1933 for the benefit of Portsmouth Road (A3)
	a registered park and garden Appears on Sheet 7	Unknown	Covenant to erect and maintain boundary fences as contained in a Conveyance dated 17 July 1950 for the benefit of unknown land
7/15	Acquisition of rights over and temporary possession and use of 7 square metres, or thereabouts, of woodland situated to the north east of Heyswood Girls Guide Camp and to the south east of Seven Hills Hotel, in the Borough of Elmbridge, designated as a registered park and garden Appears on Sheet 7	Unknown	Unknown easements, rights and/or restrictions that may be in effect over this unregistered parcel of land



(1)	(2)	(3)	(4)
Number on Plan	Extent, description and situation of land or right to be acquired	Name and Address	Description of the right for which person in adjoining column might be entitled to make claim
7/15a	Acquisition of rights over and temporary possession and use of 33 square metres, or thereabouts, of woodland, private accessway and overhead electricity distribution lines situated to the north east of Heyswood Girls Guide Camp and to the south east of Seven Hills Hotel, in the Borough of Elmbridge, designated as a registered park and garden Appears on Sheet 7	Highways England Company Limited Bridge House 1 Walnut Tree Close Guildford GU1 4LZ Unknown	Rights of drainage of water as contained in an Agreement dated 31 March 1933 for the benefit of Portsmouth Road (A3) Covenant to erect and maintain boundary fences as contained in a Conveyance dated 17 July 1950 for the benefit of unknown land
7/16	Acquisition of rights over and temporary possession and use of 115 square metres, or thereabouts, of hardstanding situated to the south east of Seven Hills Hotel and to the north west of New Farm House, in the Borough of Elmbridge, designated as a registered park and garden Appears on Sheet 7	Andrew Neal Macateer 22 Knowle Park Cobham KT11 3AB Robert David Macateer 92 Pirbright Road London SW18 5NA	Restrictive covenant relating to noise and smell as contained in a Conveyance dated 4 March 1975 for the benefit of adjoining land Restrictive covenant relating to noise and smell as contained in a Conveyance dated 4 March 1975 for the benefit of adjoining land
7/17	Acquisition of rights over and temporary possession and use of 434 square metres, or thereabouts, of wooded area situated to the south east of Seven Hills Hotel and to the north west of New Farm House, in the Borough of Elmbridge, designated as a registered park and garden Appears on Sheet 7	Unknown	Unknown easements, rights and/or restrictions that may be in effect over this unregistered parcel of land
7/18	All interests and rights in 319 square metres, or thereabouts, of wooded area, and hardstanding situated to the north east of Heyswood Girl Guide Camp and to the south east of Seven Hills Hotel, in the Borough of Elmbridge, designated as a registered park and garden Appears on Sheet 7	Andrew Neal Macateer 22 Knowle Park Cobham KT11 3AB Robert David Macateer 92 Pirbright Road London SW18 5NA	Restrictive covenant relating to noise and smell as contained in a Conveyance dated 4 March 1975 for the benefit of adjoining land Restrictive covenant relating to noise and smell as contained in a Conveyance dated 4 March 1975 for the benefit of adjoining land



(1) Number on Plan	(2) Extent, description and situation of land or right to be acquired	(3) Name and Address	(4) Description of the right for which person in adjoining column might be entitled to make claim
7/19	All interests and rights in 6,390 square metres, or thereabouts, of woodland, gardens and pond (Seven Hills Hotel) situated to the north west of Heyswood Girl Guide Camp and to the south west of Feltonfleet School, in the Borough of Elmbridge Appears on Sheet 7	Hugh Stuart Howat Three Pines Byfleet Road Cobham KT11 1DS	Rights relating to service media and drainage as contained in a Conveyance dated 9 April 1985 for the benefit of Three Pines
		Joan Sandra Howat Three Pines Byfleet Road Cobham KT11 1DS	Rights relating to service media and drainage as contained in a Conveyance dated 9 April 1985 for the benefit of Three Pines
		South Eastern Power Networks plc Newington House 237 Southwark Bridge Road London SE1 6NP	Rights relating to electrical apparatus as contained in a Lease dated 2 June 1987 for the benefit of registered title SY573783
		Southern Gas Networks plc St. Lawrence House	Right of entry relating to maintaining gas apparatus as contained in a Deed dated 31 August 2010
		Station Approach Horley RH6 9HJ	Rights relating to gas apparatus as contained in a Deed of Grant dated 29 April 1971
7/20	All interests and rights in 58 square metres, or thereabouts, of public adopted highway (Portsmouth Road (A3)) situated to the south of Wood Court Lodge and to the north west of New Farm House, in the Borough of Elmbridge Appears on Sheet 7	Unknown	Restrictive covenants and rentcharges that may have been imposed before 10 February 2009



(1) Number on Plan	(2) Extent, description and situation of land or right to be acquired	(3) Name and Address	(4) Description of the right for which person in adjoining column might be entitled to make claim
7/22	Temporary possession and use of 5,075 square metres, or thereabouts, of garden (Seven Hills Hotel) situated to the south of Wood Court Lodge and to the north west of New Farm House, in the Borough of Elmbridge Appears on Sheet 7	Hugh Stuart Howat Three Pines Byfleet Road Cobham KT11 1DS	Rights relating to service media and drainage as contained in a Conveyance dated 9 April 1985 for the benefit of Three Pines
	Appears on Sneet 7	Joan Sandra Howat Three Pines Byfleet Road Cobham KT11 1DS	Rights relating to service media and drainage as contained in a Conveyance dated 9 April 1985 for the benefit of Three Pines
		South Eastern Power Networks plc Newington House 237 Southwark Bridge Road London SE1 6NP	Rights relating to electrical apparatus as contained in a Lease dated 2 June 1987 for the benefit of registered title SY573783
		Southern Gas Networks plc St. Lawrence House Station Approach Horley RH6 9HJ	Right of entry relating to maintaining gas apparatus as contained in a Deed dated 31 August 2010
7/23a	Temporary possession and use of 153 square metres, or thereabouts, of wooded area situated to the south east of Wood Court Lodge and to the north of New Farm House, in the Borough of Elmbridge Appears on Sheet 7	Unknown	Unknown easements, rights and/or restrictions that may be in effect over this unregistered parcel of land
7/25	All interests and rights in 261 square metres, or thereabouts, of woodland situated to the south east of Wood Court Lodge and to the south west of Feltonfleet School, in the Borough of Elmbridge Appears on Sheet 7	Unknown	Unknown easements, rights and/or restrictions that may be in effect over this unregistered parcel of land



(1) Number on Plan	(2) Extent, description and situation of land or right to be acquired	(3) Name and Address	(4) Description of the right for which person in adjoining column might be entitled to make claim
7/26	All interests and rights in 167 square metres, or thereabouts, of public adopted highway (Portsmouth Road (A3)) situated to the south east of Wood Court Lodge and to the north of New Farm House, in the Borough of Elmbridge Appears on Sheet 7	Unknown	Restrictive covenants and rentcharges that may have been imposed before 10 February 2009
7/29	All interests and rights in 4,182 square metres, or thereabouts, of scrubland, wooded area and overhead electricity distribution lines situated to the south west of Stables Cottage and to the south of Feltonfleet School, in the Borough of Elmbridge, designated as a	Jane Barraclough Round House Pains Hill Portsmouth Road Cobham KT11 1DL	Covenant to maintain a boundary fence as contained in a Conveyance dated 15 October 1951 for the benefit of Pains Hill House and The Round House
	registered park and garden Appears on Sheets 7 and 8	Pearl Edith Brown Fox House 6 Pains Hill House Pains Hill Portsmouth Road Cobham KT11 1DL	Covenant to maintain a boundary fence as contained in a Conveyance dated 15 October 1951 for the benefit of Pains Hill House and The Round House
		Robert James Brown 23 Meadow Way Chigwell IG7 6LR	Covenant to maintain a boundary fence as contained in a Conveyance dated 15 October 1951 for the benefit of Pains Hill House and The Round House
		Karuna Frances Lawrence 5 Pains Hill House Pains Hill Portsmouth Road Cobham KT11 1DL	Covenant to maintain a boundary fence as contained in a Conveyance dated 15 October 1951 for the benefit of Pains Hill House and The Round House
		Roger Andrew Lawrence 5 Pains Hill House Pains Hill Portsmouth Road Cobham KT11 1DL	Covenant to maintain a boundary fence as contained in a Conveyance dated 15 October 1951 for the benefit of Pains Hill House and The Round House



(1) Number on Plan	(2) Extent, description and situation of land or right to be acquired	(3) Name and Address	(4) Description of the right for which person in adjoining column might be entitled to make claim
7/29 (cont'd)		Andrew James Lloyd-Eley 2 Pains Hill House Pains Hill Portsmouth Road Cobham KT11 1DL	Covenant to maintain a boundary fence as contained in a Conveyance dated 15 October 1951 for the benefit of Pains Hill House and The Round House
		Lesley Lloyd-Eley 2 Pains Hill House Pains Hill Portsmouth Road Cobham KT11 1DL	Covenant to maintain a boundary fence as contained in a Conveyance dated 15 October 1951 for the benefit of Pains Hill House and The Round House
		Gustav Sameul Mauer 3 Pains Hill House Pains Hill Portsmouth Road Cobham KT11 1DL	Covenant to maintain a boundary fence as contained in a Conveyance dated 15 October 1951 for the benefit of Pains Hill House and The Round House
		Painshill Park Trust Limited Painshill Park Portsmouth Road Cobham KT11 1JE	Covenant to maintain a boundary fence as contained in a Conveyance dated 15 October 1951 for the benefit of Pains Hill House and The Round House
		Southern Gas Networks plc St. Lawrence House Station Approach Horley RH6 9HJ	Restrictive covenants relating to gas apparatus as contained in a Deed dated 9 May 1974 Rights relating to gas apparatus as contained in a Deed dated 9 May 1974
		Brigitte Agnes Tiller 4 Pains Hill House Pains Hill Portsmouth Road Cobham KT11 1DL	Covenant to maintain a boundary fence as contained in a Conveyance dated 15 October 1951 for the benefit of Pains Hill House and The Round House




(1) Number on Plan	(2) Extent, description and situation of land or right to be acquired	(3) Name and Address	(4) Description of the right for which person in adjoining column might be entitled to make claim
7/29 (cont'd)		Paul John Tiller 4 Pains Hill House Pains Hill Portsmouth Road Cobham KT11 1DL	Covenant to maintain a boundary fence as contained in a Conveyance dated 15 October 1951 for the benefit of Pains Hill House and The Round House
		Peter John Edward Trew 1 Pains Hill House Pains Hill Portsmouth Road Cobham KT11 1DL	Covenant to maintain a boundary fence as contained in a Conveyance dated 15 October 1951 for the benefit of Pains Hill House and The Round House
		Unknown (as executor to the estate of David Henderson Barraclough)	Covenant to maintain a boundary fence as contained in a Conveyance dated 15 October 1951 for the benefit of Pains Hill House and The Round House
		Diana Andreea Varbanescu 3 Pains Hill House Pains Hill Portsmouth Road Cobham KT11 1DL	Covenant to maintain a boundary fence as contained in a Conveyance dated 15 October 1951 for the benefit of Pains Hill House and The Round House
7/30	All interests and rights in 4,342 square metres, or thereabouts, of public adopted highway (Portsmouth Road (A3)) and scrubland situated to the west of Stables Cottage and to the south of Feltonfleet School, in the Borough of Elmbridge, designated as	Jane Barraclough Round House Pains Hill Portsmouth Road Cobham KT11 1DL	Rights relating to service media and access to a septic tank as contained in a Conveyance dated 15 October 1951 for the benefit of Pains Hill House and The Round House
	a registered park and garden Appears on Sheets 7 and 8	Pearl Edith Brown Fox House 6 Pains Hill House Pains Hill Portsmouth Road Cobham KT11 1DL	Rights relating to service media and access to a septic tank as contained in a Conveyance dated 15 October 1951 for the benefit of Pains Hill House and The Round House



(1) Number on Plan	(2) Extent, description and situation of land or right to be acquired	(3) Name and Address	(4) Description of the right for which person in adjoining column might be entitled to make claim
7/30 (cont'd)	or tank or right to so asquirou	Robert James Brown 23 Meadow Way Chigwell IG7 6LR	Rights relating to service media and access to a septic tank as contained in a Conveyance dated 15 October 1951 for the benefit of Pains Hill House and The Round House
		Karuna Frances Lawrence 5 Pains Hill House Pains Hill Portsmouth Road Cobham KT11 1DL	Rights relating to service media and access to a septic tank as contained in a Conveyance dated 15 October 1951 for the benefit of Pains Hill House and The Round House
		Roger Andrew Lawrence 5 Pains Hill House Pains Hill Portsmouth Road Cobham KT11 1DL	Rights relating to service media and access to a septic tank as contained in a Conveyance dated 15 October 1951 for the benefit of Pains Hill House and The Round House
		Andrew James Lloyd-Eley 2 Pains Hill House Pains Hill Portsmouth Road Cobham KT11 1DL	Rights relating to service media and access to a septic tank as contained in a Conveyance dated 15 October 1951 for the benefit of Pains Hill House and The Round House
		Lesley Lloyd-Eley 2 Pains Hill House Pains Hill Portsmouth Road Cobham KT11 1DL	Rights relating to service media and access to a septic tank as contained in a Conveyance dated 15 October 1951 for the benefit of Pains Hill House and The Round House
		Gustav Sameul Mauer 3 Pains Hill House Pains Hill Portsmouth Road Cobham KT11 1DL	Rights relating to service media and access to a septic tank as contained in a Conveyance dated 15 October 1951 for the benefit of Pains Hill House and The Round House



(1) Number on Plan	(2) Extent, description and situation of land or right to be acquired	(3) Name and Address	(4) Description of the right for which person in adjoining column might be entitled to make claim
7/30 (cont'd)		Painshill Park Trust Limited Painshill Park Portsmouth Road Cobham KT11 1JE	Rights relating to service media and access to a septic tank as contained in a Conveyance dated 15 October 1951 for the benefit of Pains Hill House and The Round House
		Brigitte Agnes Tiller 4 Pains Hill House Pains Hill Portsmouth Road Cobham KT11 1DL	Rights relating to service media and access to a septic tank as contained in a Conveyance dated 15 October 1951 for the benefit of Pains Hill House and The Round House
		Paul John Tiller 4 Pains Hill House Pains Hill Portsmouth Road Cobham KT11 1DL	Rights relating to service media and access to a septic tank as contained in a Conveyance dated 15 October 1951 for the benefit of Pains Hill House and The Round House
		Peter John Edward Trew 1 Pains Hill House Pains Hill Portsmouth Road Cobham KT11 1DL	Rights relating to service media and access to a septic tank as contained in a Conveyance dated 15 October 1951 for the benefit of Pains Hill House and The Round House
		Unknown (as executor to the estate of David Henderson Barraclough)	Rights relating to service media and access to a septic tank as contained in a Conveyance dated 15 October 1951 for the benefit of Pains Hill House and The Round House
		Diana Andreea Varbanescu 3 Pains Hill House Pains Hill Portsmouth Road Cobham KT11 1DL	Rights relating to service media and access to a septic tank as contained in a Conveyance dated 15 October 1951 for the benefit of Pains Hill House and The Round House





(1) Number on Plan	(2) Extent, description and situation of land or right to be acquired	(3) Name and Address	(4) Description of the right for which person in adjoining column might be entitled to make claim
8/3	All interests and rights in 1,985 square metres, or thereabouts, of public adopted highway (Portsmouth Road (A3)) and overhead electricity distribution lines situated to the east of Feltonfleet School and to the west of West Lodge, in the Borough of Elmbridge Appears on Sheet 8	Unknown	Restrictive covenants and rentcharges that may have been imposed before 3 March 2009
8/4	All interests and rights in 11,831 square metres, or thereabouts, of public adopted highway (Portsmouth Road (A3)) and overhead electricity distribution lines situated to the west of West Lodge and to the south of The Lodge, in the Borough of Elmbridge Appears on Sheet 8	Unknown	Rights relating to laying, maintaining and making connections to a water main



(1) Number on Plan	(2) Extent, description and situation of land or right to be acquired	(3) Name and Address	(4) Description of the right for which person in adjoining column might be entitled to make claim
On Flair	or land or right to be acquired		
8/5	All interests and rights in 3,134 square metres, or thereabouts, of woodland, grassland and overhead electricity distribution lines situated to the west of Stables Cottage and to the south of The Lodge, in the Borough of Elmbridge, designated as a registered park and garden Appears on Sheet 8	Pearl Edith Brown Fox House 6 Pains Hill House Pains Hill Portsmouth Road Cobham KT11 1DL	Restrictive covenants relating to not erect any buildings without prior consent as contained in a Conveyance dated 1 January 1951 for the benefit of Pains Hill House Right to the free passage of service media as contained in a Conveyance dated 1 January 1951 for the benefit of Pains Hill House
	, ppcaid on onest o	Robert James Brown 23 Meadow Way Chigwell	Restrictive covenants relating to not erect any buildings without prior consent as contained in a Conveyance dated 1 January 1951 for the benefit of Pains Hill House
		IG7 6LR	Right to the free passage of service media as contained in a Conveyance dated 1 January 1951 for the benefit of Pains Hill House
		Elmbridge Borough Council Civic Centre High Street	Restrictive covenants relating to not erect any buildings without prior consent as contained in a Conveyance dated 1 January 1951 for the benefit of Pains Hill House
		Esher KT10 9SD	Right to the free passage of service media as contained in a Conveyance dated 1 January 1951 for the benefit of Pains Hill House
		Karuna Frances Lawrence 5 Pains Hill House Pains Hill	Restrictive covenants relating to not erect any buildings without prior consent as contained in a Conveyance dated 1 January 1951 for the benefit of Pains Hill House
		Portsmouth Road Cobham KT11 1DL	Right to the free passage of service media as contained in a Conveyance dated 1 January 1951 for the benefit of Pains Hill House
		Roger Andrew Lawrence 5 Pains Hill House Pains Hill	Restrictive covenants relating to not erect any buildings without prior consent as contained in a Conveyance dated 1 January 1951 for the benefit of Pains Hill House
		Portsmouth Road Cobham KT11 1DL	Right to the free passage of service media as contained in a Conveyance dated 1 January 1951 for the benefit of Pains Hill House
		Andrew James Lloyd-Eley 2 Pains Hill House Pains Hill	Restrictive covenants relating to not erect any buildings without prior consent as contained in a Conveyance dated 1 January 1951 for the benefit of Pains Hill House
		Portsmouth Road Cobham KT11 1DL	Right to the free passage of service media as contained in a Conveyance dated 1 January 1951 for the benefit of Pains Hill House



(1) Number on Plan	(2) Extent, description and situation of land or right to be acquired	(3) Name and Address	(4) Description of the right for which person in adjoining column might be entitled to make claim
8/5 (cont'd)		Lesley Lloyd-Eley 2 Pains Hill House Pains Hill Portsmouth Road Cobham KT11 1DL	Restrictive covenants relating to not erect any buildings without prior consent as contained in a Conveyance dated 1 January 1951 for the benefit of Pains Hill House Right to the free passage of service media as contained in a Conveyance dated 1 January 1951 for the benefit of Pains Hill House
		Gustav Sameul Mauer 3 Pains Hill House Pains Hill Portsmouth Road Cobham KT11 1DL	Restrictive covenants relating to not erect any buildings without prior consent as contained in a Conveyance dated 1 January 1951 for the benefit of Pains Hill House Right to the free passage of service media as contained in a Conveyance dated 1 January 1951 for the benefit of Pains Hill House
		On Tower UK 2 Limited Crawley Court Crawley Winchester SO21 2QA	Right of access and rights relating to the maintenance of electrical and telecommunication apparatus as contained in a Lease dated 8 March 2002 for the benefit of registered title SY710797
		Painshill Park Trust Limited Painshill Park Portsmouth Road Cobham KT11 1JE	Restrictive covenants relating to not erect any buildings without prior consent as contained in a Conveyance dated 1 January 1951 for the benefit of Pains Hill House Right to the free passage of service media as contained in a Conveyance dated 1 January 1951 for the benefit of Pains Hill House
		Brigitte Agnes Tiller 4 Pains Hill House Pains Hill Portsmouth Road Cobham KT11 1DL	Restrictive covenants relating to not erect any buildings without prior consent as contained in a Conveyance dated 1 January 1951 for the benefit of Pains Hill House Right to the free passage of service media as contained in a Conveyance dated 1 January 1951 for the benefit of Pains Hill House
		Paul John Tiller 4 Pains Hill House Pains Hill Portsmouth Road Cobham KT11 1DL	Restrictive covenants relating to not erect any buildings without prior consent as contained in a Conveyance dated 1 January 1951 for the benefit of Pains Hill House Right to the free passage of service media as contained in a Conveyance dated 1 January 1951 for the benefit of Pains Hill House



(1) Number on Plan	(2) Extent, description and situation of land or right to be acquired	(3) Name and Address	(4) Description of the right for which person in adjoining column might be entitled to make claim
8/5 (cont'd)		Peter John Edward Trew 1 Pains Hill House Pains Hill Portsmouth Road Cobham KT11 1DL	Restrictive covenants relating to not erect any buildings without prior consent as contained in a Conveyance dated 1 January 1951 for the benefit of Pains Hill House Right to the free passage of service media as contained in a Conveyance dated 1 January 1951 for the benefit of Pains Hill House
		Diana Andreea Varbanescu 3 Pains Hill House Pains Hill Portsmouth Road Cobham KT11 1DL	Restrictive covenants relating to not erect any buildings without prior consent as contained in a Conveyance dated 1 January 1951 for the benefit of Pains Hill House Right to the free passage of service media as contained in a Conveyance dated 1 January 1951 for the benefit of Pains Hill House
8/5a	All interests and rights in 7 square metres, or thereabouts, of woodland situated to the north west of Stables Cottage and to the south east of The Lodge, in the Borough of Elmbridge, designated as a registered park and garden Appears on Sheet 8	Pearl Edith Brown Fox House 6 Pains Hill House Pains Hill Portsmouth Road Cobham KT11 1DL	Restrictive covenants relating to not erect any buildings without prior consent as contained in a Conveyance dated 1 January 1951 for the benefit of Pains Hill House Right to the free passage of service media as contained in a Conveyance dated 1 January 1951 for the benefit of Pains Hill House
		Robert James Brown 23 Meadow Way Chigwell IG7 6LR	Restrictive covenants relating to not erect any buildings without prior consent as contained in a Conveyance dated 1 January 1951 for the benefit of Pains Hill House Right to the free passage of service media as contained in a Conveyance dated 1 January 1951 for the benefit of Pains Hill House
		Elmbridge Borough Council Civic Centre High Street Esher KT10 9SD	Restrictive covenants relating to not erect any buildings without prior consent as contained in a Conveyance dated 1 January 1951 for the benefit of Pains Hill House Right to the free passage of service media as contained in a Conveyance dated 1 January 1951 for the benefit of Pains Hill House
		Karuna Frances Lawrence 5 Pains Hill House Pains Hill Portsmouth Road Cobham KT11 1DL	Restrictive covenants relating to not erect any buildings without prior consent as contained in a Conveyance dated 1 January 1951 for the benefit of Pains Hill House Right to the free passage of service media as contained in a Conveyance dated 1 January 1951 for the benefit of Pains Hill House



(1) Number on Plan	(2) Extent, description and situation of land or right to be acquired	(3) Name and Address	(4) Description of the right for which person in adjoining column might be entitled to make claim
8/5a (cont'd)		Roger Andrew Lawrence 5 Pains Hill House Pains Hill Portsmouth Road Cobham KT11 1DL	Restrictive covenants relating to not erect any buildings without prior consent as contained in a Conveyance dated 1 January 1951 for the benefit of Pains Hill House Right to the free passage of service media as contained in a Conveyance dated 1 January 1951 for the benefit of Pains Hill House
		Andrew James Lloyd-Eley 2 Pains Hill House Pains Hill Portsmouth Road Cobham KT11 1DL	Restrictive covenants relating to not erect any buildings without prior consent as contained in a Conveyance dated 1 January 1951 for the benefit of Pains Hill House Right to the free passage of service media as contained in a Conveyance dated 1 January 1951 for the benefit of Pains Hill House
		Lesley Lloyd-Eley 2 Pains Hill House Pains Hill Portsmouth Road Cobham KT11 1DL	Restrictive covenants relating to not erect any buildings without prior consent as contained in a Conveyance dated 1 January 1951 for the benefit of Pains Hill House Right to the free passage of service media as contained in a Conveyance dated 1 January 1951 for the benefit of Pains Hill House
		Gustav Sameul Mauer 3 Pains Hill House Pains Hill Portsmouth Road Cobham KT11 1DL	Restrictive covenants relating to not erect any buildings without prior consent as contained in a Conveyance dated 1 January 1951 for the benefit of Pains Hill House Right to the free passage of service media as contained in a Conveyance dated 1 January 1951 for the benefit of Pains Hill House
		Painshill Park Trust Limited Painshill Park Portsmouth Road Cobham KT11 1JE	Restrictive covenants relating to not erect any buildings without prior consent as contained in a Conveyance dated 1 January 1951 for the benefit of Pains Hill House Right to the free passage of service media as contained in a Conveyance dated 1 January 1951 for the benefit of Pains Hill House
		South Eastern Power Networks plc Newington House 237 Southwark Bridge Road London SE1 6NP	Right of access and rights relating to the maintenance of electrical apparatus as contained in a Transfer dated 7 April 1999 for the benefit of registered title SY685115



(1) Number on Plan	(2) Extent, description and situation of land or right to be acquired	(3) Name and Address	(4) Description of the right for which person in adjoining column might be entitled to make claim
8/5a (cont'd)		Brigitte Agnes Tiller 4 Pains Hill House Pains Hill Portsmouth Road Cobham KT11 1DL	Restrictive covenants relating to not erect any buildings without prior consent as contained in a Conveyance dated 1 January 1951 for the benefit of Pains Hill House Right to the free passage of service media as contained in a Conveyance dated 1 January 1951 for the benefit of Pains Hill House
		Paul John Tiller 4 Pains Hill House Pains Hill Portsmouth Road Cobham KT11 1DL	Restrictive covenants relating to not erect any buildings without prior consent as contained in a Conveyance dated 1 January 1951 for the benefit of Pains Hill House Right to the free passage of service media as contained in a Conveyance dated 1 January 1951 for the benefit of Pains Hill House
		Peter John Edward Trew 1 Pains Hill House Pains Hill Portsmouth Road Cobham KT11 1DL	Restrictive covenants relating to not erect any buildings without prior consent as contained in a Conveyance dated 1 January 1951 for the benefit of Pains Hill House Right to the free passage of service media as contained in a Conveyance dated 1 January 1951 for the benefit of Pains Hill House
		Diana Andreea Varbanescu 3 Pains Hill House Pains Hill Portsmouth Road Cobham KT11 1DL	Restrictive covenants relating to not erect any buildings without prior consent as contained in a Conveyance dated 1 January 1951 for the benefit of Pains Hill House Right to the free passage of service media as contained in a Conveyance dated 1 January 1951 for the benefit of Pains Hill House
8/5b	Acquisition of rights over and temporary possession and use of 1,825 square metres, or thereabouts, of woodland, grassland, pylon and overhead electricity distribution lines situated to the south west of Stables Cottage and to the south east of Feltonfleet School, in the Borough of Elmbridge, designated as a	Pearl Edith Brown Fox House 6 Pains Hill House Pains Hill Portsmouth Road Cobham KT11 1DL	Restrictive covenants relating to not erect any buildings without prior consent as contained in a Conveyance dated 1 January 1951 for the benefit of Pains Hill House Right to the free passage of service media as contained in a Conveyance dated 1 January 1951 for the benefit of Pains Hill House
	registered park and garden Appears on Sheet 8	Robert James Brown 23 Meadow Way Chigwell IG7 6LR	Restrictive covenants relating to not erect any buildings without prior consent as contained in a Conveyance dated 1 January 1951 for the benefit of Pains Hill House Right to the free passage of service media as contained in a Conveyance dated 1 January 1951 for the benefit of Pains Hill House



(1) Number on Plan	(2) Extent, description and situation of land or right to be acquired	(3) Name and Address	(4) Description of the right for which person in adjoining column might be entitled to make claim
8/5b (cont'd)		Elmbridge Borough Council Civic Centre High Street Esher	Restrictive covenants relating to not erect any buildings without prior consent as contained in a Conveyance dated 1 January 1951 for the benefit of Pains Hill House Right to the free passage of service media as contained in a Conveyance dated 1 January 1951 for the benefit of Pains Hill
		KT10 9SD	House
		Karuna Frances Lawrence 5 Pains Hill House Pains Hill	Restrictive covenants relating to not erect any buildings without prior consent as contained in a Conveyance dated 1 January 1951 for the benefit of Pains Hill House
		Portsmouth Road Cobham KT11 1DL	Right to the free passage of service media as contained in a Conveyance dated 1 January 1951 for the benefit of Pains Hill House
		Roger Andrew Lawrence 5 Pains Hill House Pains Hill	Restrictive covenants relating to not erect any buildings without prior consent as contained in a Conveyance dated 1 January 1951 for the benefit of Pains Hill House
		Portsmouth Road Cobham KT11 1DL	Right to the free passage of service media as contained in a Conveyance dated 1 January 1951 for the benefit of Pains Hill House
		Andrew James Lloyd-Eley 2 Pains Hill House	Restrictive covenants relating to not erect any buildings without prior consent as contained in a Conveyance dated 1 January 1951 for the benefit of Pains Hill House
		Pains Hill Portsmouth Road Cobham KT11 1DL	Right to the free passage of service media as contained in a Conveyance dated 1 January 1951 for the benefit of Pains Hill House
		Lesley Lloyd-Eley 2 Pains Hill House Pains Hill	Restrictive covenants relating to not erect any buildings without prior consent as contained in a Conveyance dated 1 January 1951 for the benefit of Pains Hill House
		Portsmouth Road Cobham KT11 1DL	Right to the free passage of service media as contained in a Conveyance dated 1 January 1951 for the benefit of Pains Hill House
		Gustav Sameul Mauer 3 Pains Hill House Pains Hill	Restrictive covenants relating to not erect any buildings without prior consent as contained in a Conveyance dated 1 January 1951 for the benefit of Pains Hill House
		Portsmouth Road Cobham KT11 1DL	Right to the free passage of service media as contained in a Conveyance dated 1 January 1951 for the benefit of Pains Hill House



(1) Number on Plan	(2) Extent, description and situation of land or right to be acquired	(3) Name and Address	(4) Description of the right for which person in adjoining column might be entitled to make claim
8/5b (cont'd)		On Tower UK 2 Limited Crawley Court Crawley Winchester SO21 2QA	Right of access and rights relating to the maintenance of electrical and telecommunication apparatus as contained in a Lease dated 8 March 2002 for the benefit of registered title SY710797
		Painshill Park Trust Limited Painshill Park Portsmouth Road Cobham KT11 1JE	Restrictive covenants relating to not erect any buildings without prior consent as contained in a Conveyance dated 1 January 1951 for the benefit of Pains Hill House Right to the free passage of service media as contained in a Conveyance dated 1 January 1951 for the benefit of Pains Hill House
		Brigitte Agnes Tiller 4 Pains Hill House Pains Hill Portsmouth Road Cobham KT11 1DL	Restrictive covenants relating to not erect any buildings without prior consent as contained in a Conveyance dated 1 January 1951 for the benefit of Pains Hill House Right to the free passage of service media as contained in a Conveyance dated 1 January 1951 for the benefit of Pains Hill House
		Paul John Tiller 4 Pains Hill House Pains Hill Portsmouth Road Cobham KT11 1DL	Restrictive covenants relating to not erect any buildings without prior consent as contained in a Conveyance dated 1 January 1951 for the benefit of Pains Hill House Right to the free passage of service media as contained in a Conveyance dated 1 January 1951 for the benefit of Pains Hill House
		Peter John Edward Trew 1 Pains Hill House Pains Hill Portsmouth Road Cobham KT11 1DL	Restrictive covenants relating to not erect any buildings without prior consent as contained in a Conveyance dated 1 January 1951 for the benefit of Pains Hill House Right to the free passage of service media as contained in a Conveyance dated 1 January 1951 for the benefit of Pains Hill House
		Diana Andreea Varbanescu 3 Pains Hill House Pains Hill Portsmouth Road Cobham KT11 1DL	Restrictive covenants relating to not erect any buildings without prior consent as contained in a Conveyance dated 1 January 1951 for the benefit of Pains Hill House Right to the free passage of service media as contained in a Conveyance dated 1 January 1951 for the benefit of Pains Hill House



(1) Number on Plan	(2) Extent, description and situation of land or right to be acquired	(3) Name and Address	(4) Description of the right for which person in adjoining column might be entitled to make claim
8/5c	Acquisition of rights over and temporary possession and use of 297 square metres, or thereabouts, of scrubland and overhead electricity distribution lines situated to the south west of Stables Cottage and to the south east of Feltonfleet School, in the Borough of Elmbridge, designated as a registered park and garden Appears on Sheet 8	Jane Barraclough Round House Pains Hill Portsmouth Road Cobham KT11 1DL	Covenant to maintain a boundary fence as contained in a Conveyance dated 15 October 1951 for the benefit of Pains Hill House and The Round House
		Pearl Edith Brown Fox House 6 Pains Hill House Pains Hill Portsmouth Road Cobham KT11 1DL	Covenant to maintain a boundary fence as contained in a Conveyance dated 15 October 1951 for the benefit of Pains Hill House and The Round House
		Robert James Brown 23 Meadow Way Chigwell IG7 6LR	Covenant to maintain a boundary fence as contained in a Conveyance dated 15 October 1951 for the benefit of Pains Hill House and The Round House
		Karuna Frances Lawrence 5 Pains Hill House Pains Hill Portsmouth Road Cobham KT11 1DL	Covenant to maintain a boundary fence as contained in a Conveyance dated 15 October 1951 for the benefit of Pains Hill House and The Round House
		Roger Andrew Lawrence 5 Pains Hill House Pains Hill Portsmouth Road Cobham KT11 1DL	Covenant to maintain a boundary fence as contained in a Conveyance dated 15 October 1951 for the benefit of Pains Hill House and The Round House
		Andrew James Lloyd-Eley 2 Pains Hill House Pains Hill Portsmouth Road Cobham KT11 1DL	Covenant to maintain a boundary fence as contained in a Conveyance dated 15 October 1951 for the benefit of Pains Hill House and The Round House



(1) Number on Plan	(2) Extent, description and situation of land or right to be acquired	(3) Name and Address	(4) Description of the right for which person in adjoining column might be entitled to make claim
8/5c (cont'd)		Lesley Lloyd-Eley 2 Pains Hill House Pains Hill Portsmouth Road Cobham KT11 1DL	Covenant to maintain a boundary fence as contained in a Conveyance dated 15 October 1951 for the benefit of Pains Hill House and The Round House
		Gustav Sameul Mauer 3 Pains Hill House Pains Hill Portsmouth Road Cobham KT11 1DL	Covenant to maintain a boundary fence as contained in a Conveyance dated 15 October 1951 for the benefit of Pains Hill House and The Round House
		Painshill Park Trust Limited Painshill Park Portsmouth Road Cobham KT11 1JE	Covenant to maintain a boundary fence as contained in a Conveyance dated 15 October 1951 for the benefit of Pains Hill House and The Round House
		Southern Gas Networks plc St. Lawrence House Station Approach Horley RH6 9HJ	Restrictive covenants relating to gas apparatus as contained in a Deed dated 9 May 1974 Rights relating to gas apparatus as contained in a Deed dated 9 May 1974
		Brigitte Agnes Tiller 4 Pains Hill House Pains Hill Portsmouth Road Cobham KT11 1DL	Covenant to maintain a boundary fence as contained in a Conveyance dated 15 October 1951 for the benefit of Pains Hill House and The Round House
		Paul John Tiller 4 Pains Hill House Pains Hill Portsmouth Road Cobham KT11 1DL	Covenant to maintain a boundary fence as contained in a Conveyance dated 15 October 1951 for the benefit of Pains Hill House and The Round House



(1) Number on Plan	(2) Extent, description and situation of land or right to be acquired	(3) Name and Address	(4) Description of the right for which person in adjoining column might be entitled to make claim
8/5c (cont'd)		Peter John Edward Trew 1 Pains Hill House Pains Hill Portsmouth Road Cobham KT11 1DL	Covenant to maintain a boundary fence as contained in a Conveyance dated 15 October 1951 for the benefit of Pains Hill House and The Round House
		Unknown (as executor to the estate of David Henderson Barraclough)	Covenant to maintain a boundary fence as contained in a Conveyance dated 15 October 1951 for the benefit of Pains Hill House and The Round House
		Diana Andreea Varbanescu 3 Pains Hill House Pains Hill Portsmouth Road Cobham KT11 1DL	Covenant to maintain a boundary fence as contained in a Conveyance dated 15 October 1951 for the benefit of Pains Hill House and The Round House
8/7	Acquisition of rights over and temporary possession and use of 748 square metres, or thereabouts, of wooded area situated to the south east of Leighton House and to the south west of Stables Cottage, in the Borough of Elmbridge, designated as a registered park and garden Appears on Sheet 8	Pearl Edith Brown Fox House 6 Pains Hill House Pains Hill Portsmouth Road Cobham KT11 1DL	Restrictive covenants relating to not erect any buildings without prior consent as contained in a Conveyance dated 1 January 1951 for the benefit of Pains Hill House Right to the free passage of service media as contained in a Conveyance dated 1 January 1951 for the benefit of Pains Hill House Restrictive covenants relating to not erect any buildings without prior consent as contained in a Conveyance dated 1
		23 Meadow Way Chigwell IG7 6LR	January 1951 for the benefit of Pains Hill House Right to the free passage of service media as contained in a Conveyance dated 1 January 1951 for the benefit of Pains Hill House
		Elmbridge Borough Council Civic Centre High Street Esher KT10 9SD	Restrictive covenants relating to not erect any buildings without prior consent as contained in a Conveyance dated 1 January 1951 for the benefit of Pains Hill House Right to the free passage of service media as contained in a Conveyance dated 1 January 1951 for the benefit of Pains Hill House



(1) Number on Plan	(2) Extent, description and situation of land or right to be acquired	(3) Name and Address	(4) Description of the right for which person in adjoining column might be entitled to make claim
8/7 (cont'd)		Karuna Frances Lawrence 5 Pains Hill House Pains Hill Portsmouth Road Cobham KT11 1DL	Restrictive covenants relating to not erect any buildings without prior consent as contained in a Conveyance dated 1 January 1951 for the benefit of Pains Hill House Right to the free passage of service media as contained in a Conveyance dated 1 January 1951 for the benefit of Pains Hill House
		Roger Andrew Lawrence 5 Pains Hill House Pains Hill Portsmouth Road Cobham KT11 1DL	Restrictive covenants relating to not erect any buildings without prior consent as contained in a Conveyance dated 1 January 1951 for the benefit of Pains Hill House Right to the free passage of service media as contained in a Conveyance dated 1 January 1951 for the benefit of Pains Hill House
		Andrew James Lloyd-Eley 2 Pains Hill House Pains Hill Portsmouth Road Cobham KT11 1DL	Restrictive covenants relating to not erect any buildings without prior consent as contained in a Conveyance dated 1 January 1951 for the benefit of Pains Hill House Right to the free passage of service media as contained in a Conveyance dated 1 January 1951 for the benefit of Pains Hill House
		Lesley Lloyd-Eley 2 Pains Hill House Pains Hill Portsmouth Road Cobham KT11 1DL	Restrictive covenants relating to not erect any buildings without prior consent as contained in a Conveyance dated 1 January 1951 for the benefit of Pains Hill House Right to the free passage of service media as contained in a Conveyance dated 1 January 1951 for the benefit of Pains Hill House
		Gustav Sameul Mauer 3 Pains Hill House Pains Hill Portsmouth Road Cobham KT11 1DL	Restrictive covenants relating to not erect any buildings without prior consent as contained in a Conveyance dated 1 January 1951 for the benefit of Pains Hill House Right to the free passage of service media as contained in a Conveyance dated 1 January 1951 for the benefit of Pains Hill House
		Painshill Park Trust Limited Painshill Park Portsmouth Road Cobham KT11 1JE	Restrictive covenants relating to not erect any buildings without prior consent as contained in a Conveyance dated 1 January 1951 for the benefit of Pains Hill House Right to the free passage of service media as contained in a Conveyance dated 1 January 1951 for the benefit of Pains Hill House



(1) Number on Plan	(2) Extent, description and situation of land or right to be acquired	(3) Name and Address	(4) Description of the right for which person in adjoining column might be entitled to make claim
8/7 (cont'd)		Brigitte Agnes Tiller 4 Pains Hill House Pains Hill Portsmouth Road Cobham KT11 1DL	Restrictive covenants relating to not erect any buildings without prior consent as contained in a Conveyance dated 1 January 1951 for the benefit of Pains Hill House Right to the free passage of service media as contained in a Conveyance dated 1 January 1951 for the benefit of Pains Hill House
		Paul John Tiller 4 Pains Hill House Pains Hill Portsmouth Road Cobham KT11 1DL	Restrictive covenants relating to not erect any buildings without prior consent as contained in a Conveyance dated 1 January 1951 for the benefit of Pains Hill House Right to the free passage of service media as contained in a Conveyance dated 1 January 1951 for the benefit of Pains Hill House
		Peter John Edward Trew 1 Pains Hill House Pains Hill Portsmouth Road Cobham KT11 1DL	Restrictive covenants relating to not erect any buildings without prior consent as contained in a Conveyance dated 1 January 1951 for the benefit of Pains Hill House Right to the free passage of service media as contained in a Conveyance dated 1 January 1951 for the benefit of Pains Hill House
		Diana Andreea Varbanescu 3 Pains Hill House Pains Hill Portsmouth Road Cobham KT11 1DL	Restrictive covenants relating to not erect any buildings without prior consent as contained in a Conveyance dated 1 January 1951 for the benefit of Pains Hill House Right to the free passage of service media as contained in a Conveyance dated 1 January 1951 for the benefit of Pains Hill House
8/7a	Temporary possession and use of 53 square metres, or thereabouts, of wooded area situated to the east of Leighton House and to the north west of Stables Cottage, in the Borough of Elmbridge, designated as a registered park and garden Appears on Sheet 8	Pearl Edith Brown Fox House 6 Pains Hill House Pains Hill Portsmouth Road Cobham KT11 1DL	Restrictive covenants relating to not erect any buildings without prior consent as contained in a Conveyance dated 1 January 1951 for the benefit of Pains Hill House Right to the free passage of service media as contained in a Conveyance dated 1 January 1951 for the benefit of Pains Hill House
		Robert James Brown 23 Meadow Way Chigwell IG7 6LR	Restrictive covenants relating to not erect any buildings without prior consent as contained in a Conveyance dated 1 January 1951 for the benefit of Pains Hill House Right to the free passage of service media as contained in a Conveyance dated 1 January 1951 for the benefit of Pains Hill House



(1) Number on Plan	(2) Extent, description and situation of land or right to be acquired	(3) Name and Address	(4) Description of the right for which person in adjoining column might be entitled to make claim
8/7a (cont'd)		Elmbridge Borough Council Civic Centre High Street Esher KT10 9SD	Restrictive covenants relating to not erect any buildings without prior consent as contained in a Conveyance dated 1 January 1951 for the benefit of Pains Hill House Right to the free passage of service media as contained in a Conveyance dated 1 January 1951 for the benefit of Pains Hill House
		Karuna Frances Lawrence 5 Pains Hill House Pains Hill Portsmouth Road Cobham KT11 1DL	Restrictive covenants relating to not erect any buildings without prior consent as contained in a Conveyance dated 1 January 1951 for the benefit of Pains Hill House Right to the free passage of service media as contained in a Conveyance dated 1 January 1951 for the benefit of Pains Hill House
		Roger Andrew Lawrence 5 Pains Hill House Pains Hill Portsmouth Road Cobham KT11 1DL	Restrictive covenants relating to not erect any buildings without prior consent as contained in a Conveyance dated 1 January 1951 for the benefit of Pains Hill House Right to the free passage of service media as contained in a Conveyance dated 1 January 1951 for the benefit of Pains Hill House
		Andrew James Lloyd-Eley 2 Pains Hill House Pains Hill Portsmouth Road Cobham KT11 1DL	Restrictive covenants relating to not erect any buildings without prior consent as contained in a Conveyance dated 1 January 1951 for the benefit of Pains Hill House Right to the free passage of service media as contained in a Conveyance dated 1 January 1951 for the benefit of Pains Hill House
		Lesley Lloyd-Eley 2 Pains Hill House Pains Hill Portsmouth Road Cobham KT11 1DL	Restrictive covenants relating to not erect any buildings without prior consent as contained in a Conveyance dated 1 January 1951 for the benefit of Pains Hill House Right to the free passage of service media as contained in a Conveyance dated 1 January 1951 for the benefit of Pains Hill House
		Gustav Sameul Mauer 3 Pains Hill House Pains Hill Portsmouth Road Cobham KT11 1DL	Restrictive covenants relating to not erect any buildings without prior consent as contained in a Conveyance dated 1 January 1951 for the benefit of Pains Hill House Right to the free passage of service media as contained in a Conveyance dated 1 January 1951 for the benefit of Pains Hill House



(1) Number on Plan	(2) Extent, description and situation of land or right to be acquired	(3) Name and Address	(4) Description of the right for which person in adjoining column might be entitled to make claim
8/7a (cont'd)		Painshill Park Trust Limited Painshill Park Portsmouth Road Cobham KT11 1JE	Restrictive covenants relating to not erect any buildings without prior consent as contained in a Conveyance dated 1 January 1951 for the benefit of Pains Hill House Right to the free passage of service media as contained in a Conveyance dated 1 January 1951 for the benefit of Pains Hill House
		South Eastern Power Networks plc Newington House 237 Southwark Bridge Road London SE1 6NP	Right of access and rights relating to the maintenance of electrical apparatus as contained in a Transfer dated 7 April 1999 for the benefit of registered title SY685115
		Brigitte Agnes Tiller 4 Pains Hill House Pains Hill Portsmouth Road Cobham KT11 1DL	Restrictive covenants relating to not erect any buildings without prior consent as contained in a Conveyance dated 1 January 1951 for the benefit of Pains Hill House Right to the free passage of service media as contained in a Conveyance dated 1 January 1951 for the benefit of Pains Hill House
		Paul John Tiller 4 Pains Hill House Pains Hill Portsmouth Road Cobham KT11 1DL	Restrictive covenants relating to not erect any buildings without prior consent as contained in a Conveyance dated 1 January 1951 for the benefit of Pains Hill House Right to the free passage of service media as contained in a Conveyance dated 1 January 1951 for the benefit of Pains Hill House
		Peter John Edward Trew 1 Pains Hill House Pains Hill Portsmouth Road Cobham KT11 1DL	Restrictive covenants relating to not erect any buildings without prior consent as contained in a Conveyance dated 1 January 1951 for the benefit of Pains Hill House Right to the free passage of service media as contained in a Conveyance dated 1 January 1951 for the benefit of Pains Hill House
		Diana Andreea Varbanescu 3 Pains Hill House Pains Hill Portsmouth Road Cobham KT11 1DL	Restrictive covenants relating to not erect any buildings without prior consent as contained in a Conveyance dated 1 January 1951 for the benefit of Pains Hill House Right to the free passage of service media as contained in a Conveyance dated 1 January 1951 for the benefit of Pains Hill House



(1) Number on Plan	(2) Extent, description and situation of land or right to be acquired	(3) Name and Address	(4) Description of the right for which person in adjoining column might be entitled to make claim
8/7b	Temporary possession and use of 27 square metres, or thereabouts, of wooded area and shed situated to the east of Leighton House and to the south west of Stables Cottage, in the Borough of Elmbridge, designated as a registered park and garden Appears on Sheet 8	Pearl Edith Brown Fox House 6 Pains Hill House Pains Hill Portsmouth Road Cobham KT11 1DL	Restrictive covenants relating to not erect any buildings without prior consent as contained in a Conveyance dated 1 January 1951 for the benefit of Pains Hill House Right to the free passage of service media as contained in a Conveyance dated 1 January 1951 for the benefit of Pains Hill House
		Robert James Brown 23 Meadow Way Chigwell IG7 6LR	Restrictive covenants relating to not erect any buildings without prior consent as contained in a Conveyance dated 1 January 1951 for the benefit of Pains Hill House Right to the free passage of service media as contained in a Conveyance dated 1 January 1951 for the benefit of Pains Hill House
		Elmbridge Borough Council Civic Centre High Street Esher KT10 9SD	Restrictive covenants relating to not erect any buildings without prior consent as contained in a Conveyance dated 1 January 1951 for the benefit of Pains Hill House Right to the free passage of service media as contained in a Conveyance dated 1 January 1951 for the benefit of Pains Hill House
		Karuna Frances Lawrence 5 Pains Hill House Pains Hill Portsmouth Road Cobham KT11 1DL	Restrictive covenants relating to not erect any buildings without prior consent as contained in a Conveyance dated 1 January 1951 for the benefit of Pains Hill House Right to the free passage of service media as contained in a Conveyance dated 1 January 1951 for the benefit of Pains Hill House
		Roger Andrew Lawrence 5 Pains Hill House Pains Hill Portsmouth Road Cobham KT11 1DL	Restrictive covenants relating to not erect any buildings without prior consent as contained in a Conveyance dated 1 January 1951 for the benefit of Pains Hill House Right to the free passage of service media as contained in a Conveyance dated 1 January 1951 for the benefit of Pains Hill House
		Andrew James Lloyd-Eley 2 Pains Hill House Pains Hill Portsmouth Road Cobham KT11 1DL	Restrictive covenants relating to not erect any buildings without prior consent as contained in a Conveyance dated 1 January 1951 for the benefit of Pains Hill House Right to the free passage of service media as contained in a Conveyance dated 1 January 1951 for the benefit of Pains Hill House



	(2) Extent, description and situation of land or right to be acquired	(3) Name and Address	(4) Description of the right for which person in adjoining column might be entitled to make claim
8/7b (cont'd)		Lesley Lloyd-Eley 2 Pains Hill House Pains Hill Portsmouth Road Cobham KT11 1DL	Restrictive covenants relating to not erect any buildings without prior consent as contained in a Conveyance dated 1 January 1951 for the benefit of Pains Hill House Right to the free passage of service media as contained in a Conveyance dated 1 January 1951 for the benefit of Pains Hill House
		Gustav Sameul Mauer 3 Pains Hill House Pains Hill Portsmouth Road Cobham KT11 1DL	Restrictive covenants relating to not erect any buildings without prior consent as contained in a Conveyance dated 1 January 1951 for the benefit of Pains Hill House Right to the free passage of service media as contained in a Conveyance dated 1 January 1951 for the benefit of Pains Hill House
		Painshill Park Trust Limited Painshill Park Portsmouth Road Cobham KT11 1JE	Restrictive covenants relating to not erect any buildings without prior consent as contained in a Conveyance dated 1 January 1951 for the benefit of Pains Hill House Right to the free passage of service media as contained in a Conveyance dated 1 January 1951 for the benefit of Pains Hill House
		Brigitte Agnes Tiller 4 Pains Hill House Pains Hill Portsmouth Road Cobham KT11 1DL	Restrictive covenants relating to not erect any buildings without prior consent as contained in a Conveyance dated 1 January 1951 for the benefit of Pains Hill House Right to the free passage of service media as contained in a Conveyance dated 1 January 1951 for the benefit of Pains Hill House
		Paul John Tiller 4 Pains Hill House Pains Hill Portsmouth Road Cobham KT11 1DL	Restrictive covenants relating to not erect any buildings without prior consent as contained in a Conveyance dated 1 January 1951 for the benefit of Pains Hill House Right to the free passage of service media as contained in a Conveyance dated 1 January 1951 for the benefit of Pains Hill House
		Peter John Edward Trew 1 Pains Hill House Pains Hill Portsmouth Road Cobham KT11 1DL	Restrictive covenants relating to not erect any buildings without prior consent as contained in a Conveyance dated 1 January 1951 for the benefit of Pains Hill House Right to the free passage of service media as contained in a Conveyance dated 1 January 1951 for the benefit of Pains Hill House



(1) Number on Plan	(2) Extent, description and situation of land or right to be acquired	(3) Name and Address	(4) Description of the right for which person in adjoining column might be entitled to make claim
8/7b (cont'd)		Diana Andreea Varbanescu 3 Pains Hill House Pains Hill Portsmouth Road Cobham KT11 1DL	Restrictive covenants relating to not erect any buildings without prior consent as contained in a Conveyance dated 1 January 1951 for the benefit of Pains Hill House Right to the free passage of service media as contained in a Conveyance dated 1 January 1951 for the benefit of Pains Hill House
8/8	All interests and rights in 15 square metres, or thereabouts, of electricity substation situated to the north west of Stables Cottage and to the south east of The Lodge, in the Borough of Elmbridge, designated as a registered park and garden Appears on Sheet 8	Pearl Edith Brown Fox House 6 Pains Hill House Pains Hill Portsmouth Road Cobham KT11 1DL	Restrictive covenants relating to not erect any buildings without prior consent as contained in a Conveyance dated 1 January 1951 for the benefit of Pains Hill House Right to the free passage of service media as contained in a Conveyance dated 1 January 1951 for the benefit of Pains Hill House
		Robert James Brown 23 Meadow Way Chigwell IG7 6LR	Restrictive covenants relating to not erect any buildings without prior consent as contained in a Conveyance dated 1 January 1951 for the benefit of Pains Hill House Right to the free passage of service media as contained in a Conveyance dated 1 January 1951 for the benefit of Pains Hill House
		Elmbridge Borough Council Civic Centre High Street Esher KT10 9SD	Restrictive covenants relating to not erect any buildings without prior consent as contained in a Conveyance dated 1 January 1951 for the benefit of Pains Hill House Right to the free passage of service media as contained in a Conveyance dated 1 January 1951 for the benefit of Pains Hill House
		Karuna Frances Lawrence 5 Pains Hill House Pains Hill Portsmouth Road Cobham KT11 1DL	Restrictive covenants relating to not erect any buildings without prior consent as contained in a Conveyance dated 1 January 1951 for the benefit of Pains Hill House Right to the free passage of service media as contained in a Conveyance dated 1 January 1951 for the benefit of Pains Hill House
		Roger Andrew Lawrence 5 Pains Hill House Pains Hill Portsmouth Road Cobham KT11 1DL	Restrictive covenants relating to not erect any buildings without prior consent as contained in a Conveyance dated 1 January 1951 for the benefit of Pains Hill House Right to the free passage of service media as contained in a Conveyance dated 1 January 1951 for the benefit of Pains Hill House



(1) Number on Plan	(2) Extent, description and situation of land or right to be acquired	(3) Name and Address	(4) Description of the right for which person in adjoining column might be entitled to make claim
8/8 (cont'd)		Andrew James Lloyd-Eley 2 Pains Hill House Pains Hill Portsmouth Road Cobham KT11 1DL	Restrictive covenants relating to not erect any buildings without prior consent as contained in a Conveyance dated 1 January 1951 for the benefit of Pains Hill House Right to the free passage of service media as contained in a Conveyance dated 1 January 1951 for the benefit of Pains Hill House
		Lesley Lloyd-Eley 2 Pains Hill House Pains Hill Portsmouth Road Cobham KT11 1DL	Restrictive covenants relating to not erect any buildings without prior consent as contained in a Conveyance dated 1 January 1951 for the benefit of Pains Hill House Right to the free passage of service media as contained in a Conveyance dated 1 January 1951 for the benefit of Pains Hill House
		Gustav Sameul Mauer 3 Pains Hill House Pains Hill Portsmouth Road Cobham KT11 1DL	Restrictive covenants relating to not erect any buildings without prior consent as contained in a Conveyance dated 1 January 1951 for the benefit of Pains Hill House Right to the free passage of service media as contained in a Conveyance dated 1 January 1951 for the benefit of Pains Hill House
		Painshill Park Trust Limited Painshill Park Portsmouth Road Cobham KT11 1JE	Restrictive covenants relating to not erect any buildings without prior consent as contained in a Conveyance dated 1 January 1951 for the benefit of Pains Hill House Right to the free passage of service media as contained in a Conveyance dated 1 January 1951 for the benefit of Pains Hill House
		Brigitte Agnes Tiller 4 Pains Hill House Pains Hill Portsmouth Road Cobham KT11 1DL	Restrictive covenants relating to not erect any buildings without prior consent as contained in a Conveyance dated 1 January 1951 for the benefit of Pains Hill House Right to the free passage of service media as contained in a Conveyance dated 1 January 1951 for the benefit of Pains Hill House
		Paul John Tiller 4 Pains Hill House Pains Hill Portsmouth Road Cobham KT11 1DL	Restrictive covenants relating to not erect any buildings without prior consent as contained in a Conveyance dated 1 January 1951 for the benefit of Pains Hill House Right to the free passage of service media as contained in a Conveyance dated 1 January 1951 for the benefit of Pains Hill House



(1) Number on Plan	(2) Extent, description and situation of land or right to be acquired	(3) Name and Address	(4) Description of the right for which person in adjoining column might be entitled to make claim
8/8 (cont'd)		Peter John Edward Trew 1 Pains Hill House Pains Hill Portsmouth Road Cobham KT11 1DL	Restrictive covenants relating to not erect any buildings without prior consent as contained in a Conveyance dated 1 January 1951 for the benefit of Pains Hill House Right to the free passage of service media as contained in a Conveyance dated 1 January 1951 for the benefit of Pains Hill House
		Diana Andreea Varbanescu 3 Pains Hill House Pains Hill Portsmouth Road Cobham KT11 1DL	Restrictive covenants relating to not erect any buildings without prior consent as contained in a Conveyance dated 1 January 1951 for the benefit of Pains Hill House Right to the free passage of service media as contained in a Conveyance dated 1 January 1951 for the benefit of Pains Hill House
8/12a	Acquisition of rights over and temporary possession and use of 177 square metres, or thereabouts, of public adopted highway (Byfleet Road) situated to the south of Manor Pond and to the north east of Feltonfleet School, in the Borough of Elmbridge Appears on Sheet 8	Feltonfleet School Trust Limited Feltonfleet School Byfleet Road Cobham KT11 1DR	Restrictive covenant not to erect any additional signs that may interfere with the conduct of children as contained in a Transfer dated 13 November 1958 for the benefit Feltonfleet School
		Unknown	Restrictive covenant relating to land usage and construction as contained in a Conveyance dated 21 August 1928
		Unknown	Restrictive covenant relating to land usage and construction as contained in a Conveyance dated 21 December 1928
		Unknown	Restrictive covenant relating to construction and land use as contained in a Transfer dated 14 May 1935 for the benefit of unknown land



(1) Number on Plan	(2) Extent, description and situation of land or right to be acquired	(3) Name and Address	(4) Description of the right for which person in adjoining column might be entitled to make claim
8/14	All interests and rights in 146 square metres, or thereabouts, of public adopted highway (Byfleet Road) situated to the north east of Feltonfleet School and to the north	Burhill Developments Limited Burhill Walton-on-Thames KT12 4BX	Restrictive covenant not to erect buildings as contained in a Transfer dated 14 May 1935 for the benefit of adjoining land
	west of Stables Cottage, in the Borough of Elmbridge Appears on Sheet 8	Feltonfleet School Trust Limited Feltonfleet School	Restrictive covenant not to erect buildings as contained in a Transfer dated 14 May 1935 for the benefit of adjoining land
	Appeals of Silect o	Byfleet Road Cobham KT11 1DR	Restrictive covenant not to erect any additional signs that may interfere with the conduct of children as contained in a Transfer dated 13 November 1958 for the benefit Feltonfleet School
		Unknown	Restrictive covenant relating to construction and land use as contained in a Transfer dated 14 May 1935 for the benefit of unknown land
8/17	All interests and rights in 1,653 square metres, or thereabouts, of public adopted highway (Portsmouth Road (A3)), wooded area and overhead electricity distribution lines situated to the south east of Seven Hills Estate and to the north west of West Lodge, in the Borough of	Burhill Developments Limited Burhill Walton-on-Thames KT12 4BX	Restrictive covenant not to erect buildings as contained in a Transfer dated 14 May 1935 for the benefit of adjoining land
		Feltonfleet School Trust Limited Feltonfleet School	Restrictive covenant not to erect buildings as contained in a Transfer dated 14 May 1935 for the benefit of adjoining land
	Elmbridge Appears on Sheet 8	Byfleet Road Cobham KT11 1DR	Restrictive covenant not to erect any additional signs that may interfere with the conduct of children as contained in a Transfer dated 13 November 1958 for the benefit Feltonfleet School
		Unknown	Restrictive covenant relating to construction and land use as contained in a Transfer dated 14 May 1935 for the benefit of unknown land
8/26	All interests and rights in 171 square metres, or thereabouts, of roundabout (Portsmouth Road (A245)) situated to the east of Feltonfleet School and to the north west of East Lodge, in the Borough of Elmbridge Appears on Sheet 8	Unknown	Restrictive covenants and rentcharges that may have been imposed before 3 March 2009



(1) Number on Plan	(2) Extent, description and situation of land or right to be acquired	(3) Name and Address	(4) Description of the right for which person in adjoining column might be entitled to make claim
8/27	Temporary possession and use of 1,822 square metres, or thereabouts, of public adopted highway (Portsmouth Road (A245)) situated to the north of Clock House and to the south of Malandy, in the Borough of Elmbridge Appears on Sheet 8	Unknown	Restrictive covenants and rentcharges that may have been imposed before 3 March 2009
8/31a	All interests and rights in 4 square metres, or thereabouts, of public adopted highway (Esher Bypass (A3)) situated to the north east of Stables Cottage and to the south east of Caigers Cottage, in the Borough of Elmbridge	Donna Louise Lancaster 2 Glen Cottage Convent Lane Cobham KT11 1HB	Rights relating to service media and drainage as contained in a Transfer dated 19 June 1998 for the benefit of Glen Cottages
	Appears on Sheet 8	Notre Dame School Cobham Burwood House Burwood Park Convent Lane Cobham KT11 1HA	Right of way and rights relating to service media as contained in a Transfer dated 16 December 2016 for the benefit of SY842547
		Caroline Jayne Reid 1 Glen Cottage Convent Lane Cobham KT11 1HB	Rights relating to service media and drainage as contained in a Transfer dated 19 June 1998 for the benefit of Glen Cottages
		Southern Gas Networks plc St. Lawrence House Station Approach Horley RH6 9HJ	Unilateral notice in respect of gas apparatus
		Stewart John Worker 1 Glen Cottage Convent Lane Cobham KT11 1HB	Rights relating to service media and drainage as contained in a Transfer dated 19 June 1998 for the benefit of Glen Cottages



	(2) Extent, description and situation of land or right to be acquired	(3) Name and Address	(4) Description of the right for which person in adjoining column might be entitled to make claim
8/37	All interests and rights in 548 square metres, or thereabouts, of wooded area situated to the north east of Feltonfleet School and to the south west of Caigers Cottage, in the	Burhill Developments Limited Burhill Walton-on-Thames KT12 4BX	Restrictive covenant not to use the land otherwise than as playing fields or woodland as contained in a Transfer dated 22 February 1977 for the benefit of title number P141013
	Borough of Elmbridge Appears on Sheets 8 and 9	Unknown	Restrictive covenant relating to land usage and construction as contained in a Conveyance dated 21 August 1928 for the benefit of unknown land
8/37a	All interests and rights in 186 square metres, or thereabouts, of wooded area situated to the north east of Feltonfleet School and to the south west of Caigers Cottage, in the Borough of Elmbridge Appears on Sheet 8	Burhill Developments Limited Burhill Walton-on-Thames KT12 4BX	Restrictive covenant not to use the land otherwise than as playing fields or woodland as contained in a Transfer dated 22 February 1977 for the benefit of title number P141013
8/39	All interests and rights in 1,504 square metres, or thereabouts, of drain and woodland situated to the north of Seven Hills Estate and to the south west of Caigers Cottage, in the Borough of Elmbridge Appears on Sheet 9	Donna Louise Lancaster 2 Glen Cottage Convent Lane Cobham KT11 1HB	Rights relating to service media and drainage as contained in a Transfer dated 19 June 1998 for the benefit of Glen Cottages
	Appears on Sneet 9	Notre Dame School Cobham Burwood House Burwood Park Convent Lane Cobham KT11 1HA	Right of way and rights relating to service media as contained in a Transfer dated 16 December 2016 for the benefit of SY842547
		Caroline Jayne Reid 1 Glen Cottage Convent Lane Cobham KT11 1HB	Rights relating to service media and drainage as contained in a Transfer dated 19 June 1998 for the benefit of Glen Cottages



(1) Number on Plan	(2) Extent, description and situation of land or right to be acquired	(3) Name and Address	(4) Description of the right for which person in adjoining column might be entitled to make claim
On Flan	or land or right to be acquired		
8/39 (con'd)		Southern Gas Networks plc St. Lawrence House Station Approach Horley RH6 9HJ	Unilateral notice in respect of gas apparatus
		Stewart John Worker 1 Glen Cottage Convent Lane Cobham KT11 1HB	Rights relating to service media and drainage as contained in a Transfer dated 19 June 1998 for the benefit of Glen Cottages
9/1	All interests and rights in 787 square metres, or thereabouts, of woodland and telecommunications apparatus situated to the north east of St George's Nursing Home and to the south east of Tudor House, in the Borough of Elmbridge Appears on Sheet 9	Donna Louise Lancaster 2 Glen Cottage Convent Lane Cobham KT11 1HB	Rights relating to service media and drainage as contained in a Transfer dated 19 June 1998 for the benefit of Glen Cottages
		Notre Dame School Cobham Burwood House Burwood Park Convent Lane Cobham KT11 1HA	Right of way and rights relating to service media as contained in a Transfer dated 16 December 2016 for the benefit of SY842547
		Caroline Jayne Reid 1 Glen Cottage Convent Lane Cobham KT11 1HB	Rights relating to service media and drainage as contained in a Transfer dated 19 June 1998 for the benefit of Glen Cottages
		Southern Gas Networks plc St. Lawrence House Station Approach Horley RH6 9HJ	Unilateral notice in respect of gas apparatus
		Stewart John Worker 1 Glen Cottage Convent Lane Cobham KT11 1HB	Rights relating to service media and drainage as contained in a Transfer dated 19 June 1998 for the benefit of Glen Cottages



(1) Number on Plan	(2) Extent, description and situation of land or right to be acquired	(3) Name and Address	(4) Description of the right for which person in adjoining column might be entitled to make claim
9/4a	Temporary possession and use of 230 square metres, or thereabouts, of wooded area situated to the north east of St George's Nursing Home and to the south west of Squirrel Wood, in the Borough of Elmbridge Appears on Sheet 9	Unknown	Unknown easements, rights and/or restrictions that may be in effect over this unregistered parcel of land
9/5b	All interests and rights in 23 square metres, or thereabouts, of an electrical site situated to the north east of St George's Nursing Home and to the south west of Squirrel Wood, in the Borough of Elmbridge Appears on Sheet 9	Feltonfleet School Trust Limited Feltonfleet School Byfleet Road Cobham KT11 1DR	Covenant to maintain fencing as contained in a Transfer dated 7 August 1991 for the benefit of Feltonfleet School
9/6	All interests and rights in 47 square metres, or thereabouts, of woodland situated to the north east of St George's Nursing Home and to the south west of Squirrel Wood, in the Borough of Elmbridge Appears on Sheet 9	Unknown	Unknown easements, rights and/or restrictions that may be in effect over this unregistered parcel of land
9/9	Temporary possession and use of 284 square metres, or thereabouts, of public adopted highway (Byfleet Road (A245)) situated to the north east of St George's Nursing Home and to the south west of Squirrel Wood, in the Borough of Elmbridge Appears on Sheet 9	Mark Stephen Bailey Old Lodge Seven Hills Road Cobham KT11 1EP Meghna Bailey Old Lodge Seven Hills Road Cobham KT11 1EP	Rights relating to water and soil as contained in a Transfer dated 29 April 1960 for the benefit of adjoining land Rights relating to water and soil as contained in a Transfer dated 29 April 1960 for the benefit of adjoining land



(1) Number on Plan	(2) Extent, description and situation of land or right to be acquired	(3) Name and Address	(4) Description of the right for which person in adjoining column might be entitled to make claim
9/10	Temporary possession and use of 106 square metres, or thereabouts, of public adopted highway (Byfleet Road (A245)) situated to the north east of St George's Nursing Home and to the south west of Tudor House, in the Borough of Elmbridge Appears on Sheet 9	Unknown	Unknown restrictive covenants as may have existed prior to 5 January 2009
9/12	Temporary possession and use of 36 square metres, or thereabouts, of scrubland and path situated to the south of Squirrel Wood and to the north west of The Cottage, in the Borough of Elmbridge Appears on Sheet 9	Donna Louise Lancaster 2 Glen Cottage Convent Lane Cobham KT11 1HB	Rights relating to service media and drainage as contained in a Transfer dated 19 June 1998 for the benefit of Glen Cottages
	Appears on oneer s	Notre Dame School Cobham Burwood House Burwood Park Convent Lane Cobham KT11 1HA	Right of way and rights relating to service media as contained in a Transfer dated 16 December 2016 for the benefit of SY842547
		Caroline Jayne Reid 1 Glen Cottage Convent Lane Cobham KT11 1HB	Rights relating to service media and drainage as contained in a Transfer dated 19 June 1998 for the benefit of Glen Cottages
		Southern Gas Networks plc St. Lawrence House Station Approach Horley RH6 9HJ	Unilateral notice in respect of gas apparatus
		Stewart John Worker 1 Glen Cottage Convent Lane Cobham KT11 1HB	Rights relating to service media and drainage as contained in a Transfer dated 19 June 1998 for the benefit of Glen Cottages



(1) Number on Plan	(2) Extent, description and situation of land or right to be acquired	(3) Name and Address	(4) Description of the right for which person in adjoining column might be entitled to make claim
9/13	Acquisition of rights over and temporary possession and use of 62 square metres, or thereabouts, of woodland, path and drain situated to the south east of Tudor House and to the north of The Cottage, in the Borough of Elmbridge Appears on Sheet 9	Donna Louise Lancaster 2 Glen Cottage Convent Lane Cobham KT11 1HB	Rights relating to service media and drainage as contained in a Transfer dated 19 June 1998 for the benefit of Glen Cottages
		Notre Dame School Cobham Burwood House Burwood Park Convent Lane Cobham KT11 1HA	Right of way and rights relating to service media as contained in a Transfer dated 16 December 2016 for the benefit of SY842547
		Caroline Jayne Reid 1 Glen Cottage Convent Lane Cobham KT11 1HB	Rights relating to service media and drainage as contained in a Transfer dated 19 June 1998 for the benefit of Glen Cottages
		Southern Gas Networks plc St. Lawrence House Station Approach Horley RH6 9HJ	Unilateral notice in respect of gas apparatus
		Stewart John Worker 1 Glen Cottage Convent Lane Cobham KT11 1HB	Rights relating to service media and drainage as contained in a Transfer dated 19 June 1998 for the benefit of Glen Cottages



(1) Number on Plan	(2) Extent, description and situation of land or right to be acquired	(3) Name and Address	(4) Description of the right for which person in adjoining column might be entitled to make claim
9/14	All interests and rights in 68 square metres, or thereabouts, of scrubland situated to the south of Squirrel Wood and to the south east of the Old Lodge, in the Borough of Elmbridge Appears on Sheet 9	Donna Louise Lancaster 2 Glen Cottage Convent Lane Cobham KT11 1HB	Rights relating to service media and drainage as contained in a Transfer dated 19 June 1998 for the benefit of Glen Cottages
		Notre Dame School Cobham Burwood House Burwood Park Convent Lane Cobham KT11 1HA	Right of way and rights relating to service media as contained in a Transfer dated 16 December 2016 for the benefit of SY842547
		Caroline Jayne Reid 1 Glen Cottage Convent Lane Cobham KT11 1HB	Rights relating to service media and drainage as contained in a Transfer dated 19 June 1998 for the benefit of Glen Cottages
		Southern Gas Networks plc St. Lawrence House Station Approach Horley RH6 9HJ	Unilateral notice in respect of gas apparatus
		Stewart John Worker 1 Glen Cottage Convent Lane Cobham KT11 1HB	Rights relating to service media and drainage as contained in a Transfer dated 19 June 1998 for the benefit of Glen Cottages



(1) Number on Plan	(2) Extent, description and situation of land or right to be acquired	(3) Name and Address	(4) Description of the right for which person in adjoining column might be entitled to make claim
10/1	All interests and rights in 2,202 square metres, or thereabouts, of motorway (London Orbital Motorway (M25)) situated to the south west of Holly Bush Stables and to the north west of Common Meadows, in the Borough of Guildford	Carol Elizabeth Hughesdon 27 Abbey Mews Amesbury Salisbury SP4 7EX	Rights relating to grazing, fishing, water mains, and maintenance of boundaries, roads, footpaths, watercourses and pipes as contained in a Transfer dated 25 March 1981
	Appears on Sheet 10	Gillian Leila Kaile Beech Cottage Wisley Lane Wisley Woking GU23 6QN	Rights of way and rights relating to a sewer as contained in a Conveyance dated 11 October 1910 for the benefit of neighbouring land
		Ronald Stanley Kaile Beech Cottage Wisley Lane Wisley Woking GU23 6QN	Rights of way and rights relating to a sewer as contained in a Conveyance dated 11 October 1910 for the benefit of neighbouring land
		Thames Water Utilities Limited Clearwater Court Vastern Road Reading RG1 8DB	Rights of way and rights relating to a sewer as contained in a Conveyance dated 11 October 1910 for the benefit of neighbouring land
		Unknown	Restrictive covenant not to cause excessive noise, smell or nuisance as contained in a Transfer dated 16 July 1981 for the benefit of unknown land



(1) Number on Plan	(2) Extent, description and situation of land or right to be acquired	(3) Name and Address	(4) Description of the right for which person in adjoining column might be entitled to make claim
10/1a	All interests and rights in 72 square metres, or thereabouts, of private road (Muddy Lane) and public footpath (FP 3) under bridge carrying motorway (London Orbital Motorway (M25)) situated to the south west of Lally Bush Stables and to the south	Carol Elizabeth Hughesdon 27 Abbey Mews Amesbury Salisbury SP4 7EX	Rights relating to grazing, fishing, water mains, and maintenance of boundaries, roads, footpaths, watercourses and pipes as contained in a Transfer dated 25 March 1981
	Holly Bush Stables and to the north west of Common Meadows, in the Borough of Guildford Appears on Sheet 10	Gillian Leila Kaile Beech Cottage Wisley Lane Wisley Woking GU23 6QN	Rights of way and rights relating to a sewer as contained in a Conveyance dated 11 October 1910 for the benefit of neighbouring land
		Ronald Stanley Kaile Beech Cottage Wisley Lane Wisley Woking GU23 6QN	Rights of way and rights relating to a sewer as contained in a Conveyance dated 11 October 1910 for the benefit of neighbouring land
		Thames Water Utilities Limited Clearwater Court Vastern Road Reading RG1 8DB	Rights of way and rights relating to a sewer as contained in a Conveyance dated 11 October 1910 for the benefit of neighbouring land
		Unknown	Restrictive covenant not to cause excessive noise, smell or nuisance as contained in a Transfer dated 16 July 1981 for the benefit of unknown land



(1) Number on Plan	(2) Extent, description and situation of land or right to be acquired	(3) Name and Address	(4) Description of the right for which person in adjoining column might be entitled to make claim
10/1b	All interests and rights in 2,029 square metres, or thereabouts, of motorway (London Orbital Motorway (M25)) and wooded area situated to the south of Holly Bush Stables and to the west of Common Meadows, in	Carol Elizabeth Hughesdon 27 Abbey Mews Amesbury Salisbury SP4 7EX	Rights relating to grazing, fishing, water mains, and maintenance of boundaries, roads, footpaths, watercourses and pipes as contained in a Transfer dated 25 March 1981
	the Borough of Guildford Appears on Sheet 10	Gillian Leila Kaile Beech Cottage Wisley Lane Wisley Woking GU23 6QN	Rights of way and rights relating to a sewer as contained in a Conveyance dated 11 October 1910 for the benefit of neighbouring land
		Ronald Stanley Kaile Beech Cottage Wisley Lane Wisley Woking GU23 6QN	Rights of way and rights relating to a sewer as contained in a Conveyance dated 11 October 1910 for the benefit of neighbouring land
		Thames Water Utilities Limited Clearwater Court Vastern Road Reading RG1 8DB	Rights of way and rights relating to a sewer as contained in a Conveyance dated 11 October 1910 for the benefit of neighbouring land
		Unknown	Restrictive covenant not to cause excessive noise, smell or nuisance as contained in a Transfer dated 16 July 1981 for the benefit of unknown land



(1) Number on Plan	(2) Extent, description and situation of land or right to be acquired	(3) Name and Address	(4) Description of the right for which person in adjoining column might be entitled to make claim
10/1c	All interests and rights in 48 square metres, or thereabouts, of drain under bridge carrying motorway (London Orbital Motorway (M25)) situated to the south west of Holly Bush Stables and to the north west of Common Meadows, in the Borough of Guildford Appears on Sheet 10	Carol Elizabeth Hughesdon 27 Abbey Mews Amesbury Salisbury SP4 7EX	Rights relating to grazing, fishing, water mains, and maintenance of boundaries, roads, footpaths, watercourses and pipes as contained in a Transfer dated 25 March 1981
		Gillian Leila Kaile Beech Cottage Wisley Lane Wisley Woking GU23 6QN	Rights of way and rights relating to a sewer as contained in a Conveyance dated 11 October 1910 for the benefit of neighbouring land
		Ronald Stanley Kaile Beech Cottage Wisley Lane Wisley Woking GU23 6QN	Rights of way and rights relating to a sewer as contained in a Conveyance dated 11 October 1910 for the benefit of neighbouring land
		Thames Water Utilities Limited Clearwater Court Vastern Road Reading RG1 8DB	Rights of way and rights relating to a sewer as contained in a Conveyance dated 11 October 1910 for the benefit of neighbouring land
		Unknown	Restrictive covenant not to cause excessive noise, smell or nuisance as contained in a Transfer dated 16 July 1981 for the benefit of unknown land
10/4	All interests and rights in 182 square metres, or thereabouts, of motorway (London Orbital Motorway (M25)) and wooded area situated to the south of Holly Bush Stables and to the west of Common Meadows, in the Borough of Guildford Appears on Sheet 10	Unknown	The land is subject to the rights reserved by and the conditions contained in a Transfer dated 1 December 1913



(1) Number on Plan	(2) Extent, description and situation of land or right to be acquired	(3) Name and Address	(4) Description of the right for which person in adjoining column might be entitled to make claim
10/8	All interests and rights in 62 square metres, or thereabouts, of river, bed and bank (River Wey) under bridge carrying motorway (London Orbital Motorway (M25)) situated to the south east of Holly Bush Stables and to the west of Common Meadows, in the Borough of Guildford Appears on Sheet 10	The Royal Horticultural Society 80 Vincent Square London SW1P 2PE	Covenants relating to creation and maintenance of a boundary hedge, fence or wall as contained in a Transfer dated 23 May 2008 for the benefit of adjoining land
10/8a	All interests and rights in 47,203 square metres, or thereabouts, of motorway (London Orbital Motorway (M25)), woodland, embankment and footbridge carrying public footpath (FP 7) situated to the south east of Holly Bush Stables and to the north west of Woolger's Wood, in the Borough of Guildford Appears on Sheets 10 and 11	The Royal Horticultural Society 80 Vincent Square London SW1P 2PE	Covenants relating to creation and maintenance of a boundary hedge, fence or wall as contained in a Transfer dated 23 May 2008 for the benefit of adjoining land
11/2	Acquisition of rights over and temporary possession and use of 56,210 square metres, or thereabouts, of woodland, grassland, agricultural land, track and drain situated to the south of Buxton Wood and to the north west of Woolger's Wood, in the Borough of Guildford, designated as Common Land Appears on Sheet 11	Unknown	Right of way relating to bridge repairs as contained in a Deed dated 3 December 1869 for the benefit of unknown land Covenant to maintain and repair a bridge as contained in a Deed dated 3 December 1869



(1) Number on Plan	(2) Extent, description and situation of land or right to be acquired	(3) Name and Address	(4) Description of the right for which person in adjoining column might be entitled to make claim
11/3	Acquisition of rights over and temporary possession and use of 4,428 square metres, or thereabouts, of agricultural land situated to the south of Buxton Wood and to the north west of Woolger's Wood, in the Borough of Guildford, designated as Common Land Appears on Sheet 11	Unknown	Right of way relating to bridge repairs as contained in a Deed dated 3 December 1869 for the benefit of unknown land Covenant to maintain and repair a bridge as contained in a Deed dated 3 December 1869
11/3a	All interests and rights in 5,333 square metres, or thereabouts, of woodland, agricultural land and track situated to the south of Buxton Wood and to the north west of Woolger's Wood, in the Borough of Guildford, designated as Common Land Appears on Sheet 11	Unknown	Right of way relating to bridge repairs as contained in a Deed dated 3 December 1869 for the benefit of unknown land Covenant to maintain and repair a bridge as contained in a Deed dated 3 December 1869
11/4	Acquisition of rights over and temporary possession and use of 31,453 square metres, or thereabouts, of grassland, track and woodland situated to the south of Buxton Wood and to the north west of Woolger's Wood, in the Borough of Guildford, designated as Common Land Appears on Sheets 11 and 27	Unknown	Right of way relating to bridge repairs as contained in a Deed dated 3 December 1869 for the benefit of unknown land Covenant to maintain and repair a bridge as contained in a Deed dated 3 December 1869
11/4a	All interests and rights in 388 square metres, or thereabouts, of grassland situated to the south of Buxton Wood and to the north west of Woolger's Wood, in the Borough of Guildford, designated as Common Land Appears on Sheet 11	Unknown	Right of way relating to bridge repairs as contained in a Deed dated 3 December 1869 for the benefit of unknown land Covenant to maintain and repair a bridge as contained in a Deed dated 3 December 1869



(1) Number on Plan	(2) Extent, description and situation of land or right to be acquired	(3) Name and Address	(4) Description of the right for which person in adjoining column might be entitled to make claim
11/6	Acquisition of rights over and temporary possession and use of 170 square metres, or thereabouts, of wooded area situated to the south east of Buxton Wood and to the north west of Woolger's Wood, in the Borough of Guildford, designated as Common Land Appears on Sheet 11	Unknown	Right of way relating to bridge repairs as contained in a Deed dated 3 December 1869 for the benefit of unknown land Covenant to maintain and repair a bridge as contained in a Deed dated 3 December 1869
11/7	All interests and rights in 301 square metres, or thereabouts, of motorway (London Orbital Motorway (M25)) situated to the south east of Buxton	Unknown	Rights of way and rights relating to timber as contained in a Transfer dated 22 January 1957 for the benefit of unknown land
	Wood and to the north of Woolger's Wood, in the Borough of Guildford Appears on Sheet 11	Avia Willment c/o Paris Smith LLP 1 London Road Southampton SO15 2AE	Restrictive covenant relating to construction as contained in a Transfer dated 18 October 2001 for the benefit of registered title SY345817 Covenant to pay the appropriate percentage of any planning permission granted as contained in a Deed of Covenant dated 18 October 2001 for the benefit of land in title SY345817
		Brigit Sarah Willment c/o Paris Smith LLP 1 London Road Southampton SO15 2AE	Restrictive covenant relating to construction as contained in a Transfer dated 18 October 2001 for the benefit of registered title SY345817 Covenant to pay the appropriate percentage of any planning permission granted as contained in a Deed of Covenant dated 18 October 2001 for the benefit of land in title SY345817
		James Jonas Willment c/o Paris Smith LLP 1 London Road Southampton SO15 2AE	Restrictive covenant relating to construction as contained in a Transfer dated 18 October 2001 for the benefit of registered title SY345817 Covenant to pay the appropriate percentage of any planning permission granted as contained in a Deed of Covenant dated 18 October 2001 for the benefit of land in title SY345817
11/8	All interests and rights in 39 square metres, or thereabouts, of agricultural land situated to the south east of	Unknown	Rights of way and rights relating to timber as contained in a Transfer dated 22 January 1957 for the benefit of unknown land
	Buxton Wood and to the north of Woolger's Wood, in the Borough of Guildford, designated as Common Land Appears on Sheet 11	Avia Willment c/o Paris Smith LLP 1 London Road Southampton SO15 2AE	Restrictive covenant relating to construction as contained in a Transfer dated 18 October 2001 for the benefit of registered title SY345817 Covenant to pay the appropriate percentage of any planning permission granted as contained in a Deed of Covenant dated 18 October 2001 for the benefit of land in title SY345817



(1) Number on Plan	(2) Extent, description and situation of land or right to be acquired	(3) Name and Address	(4) Description of the right for which person in adjoining column might be entitled to make claim
11/8 (cont'd)		Brigit Sarah Willment c/o Paris Smith LLP 1 London Road Southampton SO15 2AE	Restrictive covenant relating to construction as contained in a Transfer dated 18 October 2001 for the benefit of registered title SY345817 Covenant to pay the appropriate percentage of any planning permission granted as contained in a Deed of Covenant dated 18 October 2001 for the benefit of land in title SY345817
		James Jonas Willment c/o Paris Smith LLP 1 London Road Southampton SO15 2AE	Restrictive covenant relating to construction as contained in a Transfer dated 18 October 2001 for the benefit of registered title SY345817 Covenant to pay the appropriate percentage of any planning permission granted as contained in a Deed of Covenant dated 18 October 2001 for the benefit of land in title SY345817
11/8a	All interests and rights in 11 square metres, or thereabouts, of scrubland situated to the south east of Buxton Wood and to the north of Woolger's Wood, in the Borough of Guildford,	Unknown Avia Willment c/o Paris Smith LLP	Rights of way and rights relating to timber as contained in a Transfer dated 22 January 1957 for the benefit of unknown land Restrictive covenant relating to construction as contained in a Transfer dated 18 October 2001 for the benefit of registered title SY345817
	designated as Open Space Appears on Sheet 11	1 London Road Southampton SO15 2AE	Covenant to pay the appropriate percentage of any planning permission granted as contained in a Deed of Covenant dated 18 October 2001 for the benefit of land in title SY345817
		Brigit Sarah Willment c/o Paris Smith LLP 1 London Road Southampton	Restrictive covenant relating to construction as contained in a Transfer dated 18 October 2001 for the benefit of registered title SY345817 Covenant to pay the appropriate percentage of any planning permission granted as contained in a Deed of Covenant dated
		SO15 2AE James Jonas Willment	18 October 2001 for the benefit of land in title SY345817 Restrictive covenant relating to construction as contained in a Transfer dated 18 October 2001 for the benefit of registered
		c/o Paris Smith LLP 1 London Road Southampton SO15 2AE	title SY345817 Covenant to pay the appropriate percentage of any planning permission granted as contained in a Deed of Covenant dated 18 October 2001 for the benefit of land in title SY345817
11/9	Temporary possession and use of 18 square metres, or thereabouts, of agricultural land situated to the south east of Buxton Wood and to the north of Woolger's Wood, in the Borough of Guildford, designated as Common Land	Unknown	Rights of way and rights relating to timber as contained in a Transfer dated 22 January 1957 for the benefit of unknown land
		Avia Willment c/o Paris Smith LLP 1 London Road	Restrictive covenant relating to construction as contained in a Transfer dated 18 October 2001 for the benefit of registered title SY345817
	Appears on Sheet 11	Southampton SO15 2AE	Covenant to pay the appropriate percentage of any planning permission granted as contained in a Deed of Covenant dated 18 October 2001 for the benefit of land in title SY345817



Extent, description and situation	(3) Name and Address	(4) Description of the right for which person in adjoining column might be entitled to make claim
of land or right to be acquired	Trains and Addition	
	Brigit Sarah Willment c/o Paris Smith LLP 1 London Road Southampton	Restrictive covenant relating to construction as contained in a Transfer dated 18 October 2001 for the benefit of registered title SY345817 Covenant to pay the appropriate percentage of any planning permission granted as contained in a Deed of Covenant dated
	SO15 2AE	18 October 2001 for the benefit of land in title SY345817
	James Jonas Willment c/o Paris Smith LLP 1 London Road	Restrictive covenant relating to construction as contained in a Transfer dated 18 October 2001 for the benefit of registered title SY345817
	Southampton SO15 2AE	Covenant to pay the appropriate percentage of any planning permission granted as contained in a Deed of Covenant dated 18 October 2001 for the benefit of land in title SY345817
Temporary possession and use of 18 square metres, or thereabouts, of scrubland situated to the south east of Buxton Wood and to the north of Woolger's Wood, in the Borough of Guildford, designated as Open Space Appears on Sheet 11	Unknown	Rights of way and rights relating to timber as contained in a Transfer dated 22 January 1957 for the benefit of unknown land
	Avia Willment c/o Paris Smith LLP 1 London Road	Restrictive covenant relating to construction as contained in a Transfer dated 18 October 2001 for the benefit of registered title SY345817 Covenant to pay the appropriate percentage of any planning permission granted as contained in a Deed of Covenant dated
	SO15 2AE	18 October 2001 for the benefit of land in title SY345817
	Brigit Sarah Willment c/o Paris Smith LLP 1 London Road	Restrictive covenant relating to construction as contained in a Transfer dated 18 October 2001 for the benefit of registered title SY345817
	Southampton SO15 2AE	Covenant to pay the appropriate percentage of any planning permission granted as contained in a Deed of Covenant dated 18 October 2001 for the benefit of land in title SY345817
	James Jonas Willment c/o Paris Smith LLP 1 London Road	Restrictive covenant relating to construction as contained in a Transfer dated 18 October 2001 for the benefit of registered title SY345817
	Southampton SO15 2AE	Covenant to pay the appropriate percentage of any planning permission granted as contained in a Deed of Covenant dated 18 October 2001 for the benefit of land in title SY345817
Temporary possession and use of 10 square metres, or thereabouts, of wooded area situated to the south east of Buxton Wood and to the north of Woolger's Wood, in the Borough of Guildford, designated as Common Land	Unknown	Rights relating to light and air as contained in a Transfer dated 3 December 1956 for the benefit of unknown land
	Temporary possession and use of 18 square metres, or thereabouts, of scrubland situated to the south east of Buxton Wood and to the north of Woolger's Wood, in the Borough of Guildford, designated as Open Space Appears on Sheet 11 Temporary possession and use of 10 square metres, or thereabouts, of wooded area situated to the south east of Buxton Wood and to the north of Woolger's Wood, in the Borough of Guildford, designated as Common	Brigit Sarah Willment c/o Paris Smith LLP 1 London Road Southampton SO15 2AE Temporary possession and use of 18 square metres, or thereabouts, of scrubland situated to the south east of Buxton Wood and to the north of Woolger's Wood, in the Borough of Guildford, designated as Open Space Appears on Sheet 11 Temporary possession and use of 10 square metres, or thereabouts, of Southampton SO15 2AE Brigit Sarah Willment c/o Paris Smith LLP 1 London Road Southampton SO15 2AE Brigit Sarah Willment c/o Paris Smith LLP 1 London Road Southampton SO15 2AE Temporary possession and use of 10 square metres, or thereabouts, of wooded area situated to the south east of Buxton Wood and to the north of Woolger's Wood, in the Borough of Guildford, designated as Common Land



(1) Number on Plan	(2) Extent, description and situation of land or right to be acquired	(3) Name and Address	(4) Description of the right for which person in adjoining column might be entitled to make claim
11/10a	Temporary possession and use of 19 square metres, or thereabouts, of wooded area situated to the south east of Buxton Wood and to the north of Woolger's Wood, in the Borough of Guildford, designated as Open Space Appears on Sheet 11	Unknown	Rights relating to light and air as contained in a Transfer dated 3 December 1956 for the benefit of unknown land
11/11	Temporary possession and use of 116 square metres, or thereabouts, of grassland and wooded area situated to the south east of Buxton Wood and to the north of Woolger's Wood, in the Borough of Guildford, designated as Common Land Appears on Sheet 11	Unknown	In respect of a corn rent annuity
11/12	All interests and rights in 40 square metres, or thereabouts, of woodland situated to the south east of Buxton Wood and to the north of Woolger's Wood, in the Borough of Guildford, designated as a Site of Special Scientific Interest Appears on Sheet 11	Unknown Avia Willment c/o Paris Smith LLP 1 London Road Southampton SO15 2AE Brigit Sarah Willment c/o Paris Smith LLP 1 London Road Southampton SO15 2AE James Jonas Willment c/o Paris Smith LLP 1 London Road Southampton SO15 2AE	Rights of way and rights relating to timber as contained in a Transfer dated 22 January 1957 for the benefit of unknown land Restrictive covenant relating to construction as contained in a Transfer dated 18 October 2001 for the benefit of registered title SY345817 Covenant to pay the appropriate percentage of any planning permission granted as contained in a Deed of Covenant dated 18 October 2001 for the benefit of land in title SY345817 Restrictive covenant relating to construction as contained in a Transfer dated 18 October 2001 for the benefit of registered title SY345817 Covenant to pay the appropriate percentage of any planning permission granted as contained in a Deed of Covenant dated 18 October 2001 for the benefit of land in title SY345817 Restrictive covenant relating to construction as contained in a Transfer dated 18 October 2001 for the benefit of registered title SY345817 Covenant to pay the appropriate percentage of any planning permission granted as contained in a Deed of Covenant dated 18 October 2001 for the benefit of land in title SY345817



(1) Number on Plan	(2) Extent, description and situation of land or right to be acquired	(3) Name and Address	(4) Description of the right for which person in adjoining column might be entitled to make claim
11/14	Acquisition of rights over and temporary possession and use of 231 square metres, or thereabouts, of	Unknown	Rights of way and rights relating to timber as contained in a Transfer dated 22 January 1957 for the benefit of unknown land
	woodland, track and public bridleway (BW 8) situated to the south east of Buxton Wood and to the north of Woolger's Wood, in the Borough of	Avia Willment c/o Paris Smith LLP 1 London Road	Restrictive covenant relating to construction as contained in a Transfer dated 18 October 2001 for the benefit of registered title SY345817
	Guildford, designated as a Site of Special Scientific Interest Appears on Sheet 11	Southampton SO15 2AE	Covenant to pay the appropriate percentage of any planning permission granted as contained in a Deed of Covenant dated 18 October 2001 for the benefit of land in title SY345817
		James Jonas Willment c/o Paris Smith LLP 1 London Road	Restrictive covenant relating to construction as contained in a Transfer dated 18 October 2001 for the benefit of registered title SY345817
		Southampton SO15 2AE	Covenant to pay the appropriate percentage of any planning permission granted as contained in a Deed of Covenant dated 18 October 2001 for the benefit of land in title SY345817
11/14a	Acquisition of rights over and temporary possession and use of 50 square metres, or thereabouts, of	Unknown	Rights of way and rights relating to timber as contained in a Transfer dated 22 January 1957 for the benefit of unknown land
	woodland and private track situated to the south east of Buxton Wood and to the north of Woolger's Wood, in the Borough of Guildford, designated as	Avia Willment c/o Paris Smith LLP 1 London Road	Restrictive covenant relating to construction as contained in a Transfer dated 18 October 2001 for the benefit of registered title SY345817
	a Site of Special Scientific Interest Appears on Sheet 11	Southampton SO15 2AE	Covenant to pay the appropriate percentage of any planning permission granted as contained in a Deed of Covenant dated 18 October 2001 for the benefit of land in title SY345817
		Brigit Sarah Willment c/o Paris Smith LLP 1 London Road	Restrictive covenant relating to construction as contained in a Transfer dated 18 October 2001 for the benefit of registered title SY345817
		Southampton SO15 2AE	Covenant to pay the appropriate percentage of any planning permission granted as contained in a Deed of Covenant dated 18 October 2001 for the benefit of land in title SY345817
		James Jonas Willment c/o Paris Smith LLP 1 London Road	Restrictive covenant relating to construction as contained in a Transfer dated 18 October 2001 for the benefit of registered title SY345817
		Southampton SO15 2AE	Covenant to pay the appropriate percentage of any planning permission granted as contained in a Deed of Covenant dated 18 October 2001 for the benefit of land in title SY345817



	(2) Extent, description and situation of land or right to be acquired		(4) Description of the right for which person in adjoining column might be entitled to make claim
11/17	All interests and rights in 34,961 square metres, or thereabouts, of grassland, woodland and drain situated to the north of Buxton Wood	Unknown	Rights of way and rights relating to timber as contained in a Transfer dated 22 January 1957 for the benefit of unknown land
	and to the west of Foxwarren Park, in the Borough of Guildford Appears on Sheet 27	Avia Willment c/o Paris Smith LLP 1 London Road	Restrictive covenant relating to construction as contained in a Transfer dated 18 October 2001 for the benefit of registered title SY345817
	Appears on Sneet 27	Southampton SO15 2AE	Covenant to pay the appropriate percentage of any planning permission granted as contained in a Deed of Covenant dated 18 October 2001 for the benefit of land in title SY345817
		Brigit Sarah Willment c/o Paris Smith LLP 1 London Road	Restrictive covenant relating to construction as contained in a Transfer dated 18 October 2001 for the benefit of registered title SY345817
		Southampton SO15 2AE	Covenant to pay the appropriate percentage of any planning permission granted as contained in a Deed of Covenant dated 18 October 2001 for the benefit of land in title SY345817
		James Jonas Willment c/o Paris Smith LLP 1 London Road	Restrictive covenant relating to construction as contained in a Transfer dated 18 October 2001 for the benefit of registered title SY345817
		Southampton SO15 2AE	Covenant to pay the appropriate percentage of any planning permission granted as contained in a Deed of Covenant dated 18 October 2001 for the benefit of land in title SY345817
11/17a	All interests and rights in 11,125 square metres, or thereabouts, of grassland, woodland and drain	Unknown	Rights of way and rights relating to timber as contained in a Transfer dated 22 January 1957 for the benefit of unknown land
	situated to the north of Buxton Wood and to the west of Foxwarren Park, in the Borough of Guildford	Avia Willment c/o Paris Smith LLP 1 London Road	Restrictive covenant relating to construction as contained in a Transfer dated 18 October 2001 for the benefit of registered title SY345817
	Appears on Sheet 27	Southampton SO15 2AE	Covenant to pay the appropriate percentage of any planning permission granted as contained in a Deed of Covenant dated 18 October 2001 for the benefit of land in title SY345817
		Brigit Sarah Willment c/o Paris Smith LLP 1 London Road	Restrictive covenant relating to construction as contained in a Transfer dated 18 October 2001 for the benefit of registered title SY345817
		Southampton SO15 2AE	Covenant to pay the appropriate percentage of any planning permission granted as contained in a Deed of Covenant dated 18 October 2001 for the benefit of land in title SY345817
		James Jonas Willment c/o Paris Smith LLP 1 London Road	Restrictive covenant relating to construction as contained in a Transfer dated 18 October 2001 for the benefit of registered title SY345817
		Southampton SO15 2AE	Covenant to pay the appropriate percentage of any planning permission granted as contained in a Deed of Covenant dated 18 October 2001 for the benefit of land in title SY345817



(1) Number on Plan	(2) Extent, description and situation of land or right to be acquired	(3) Name and Address	(4) Description of the right for which person in adjoining column might be entitled to make claim
11/17b	All interests and rights in 3,000 square metres, or thereabouts, of grassland situated to the north of Buxton Wood and to the west of	Unknown	Rights of way and rights relating to timber as contained in a Transfer dated 22 January 1957 for the benefit of unknown land
	Foxwarren Park, in the Borough of Guildford Appears on Sheet 27	Avia Willment c/o Paris Smith LLP 1 London Road	Restrictive covenant relating to construction as contained in a Transfer dated 18 October 2001 for the benefit of registered title SY345817
		Southampton SO15 2AE	Covenant to pay the appropriate percentage of any planning permission granted as contained in a Deed of Covenant dated 18 October 2001 for the benefit of land in title SY345817
		Brigit Sarah Willment c/o Paris Smith LLP 1 London Road	Restrictive covenant relating to construction as contained in a Transfer dated 18 October 2001 for the benefit of registered title SY345817
		Southampton SO15 2AE	Covenant to pay the appropriate percentage of any planning permission granted as contained in a Deed of Covenant dated 18 October 2001 for the benefit of land in title SY345817
		James Jonas Willment c/o Paris Smith LLP 1 London Road	Restrictive covenant relating to construction as contained in a Transfer dated 18 October 2001 for the benefit of registered title SY345817
		Southampton SO15 2AE	Covenant to pay the appropriate percentage of any planning permission granted as contained in a Deed of Covenant dated 18 October 2001 for the benefit of land in title SY345817
11/17c	All interests and rights in 973 square metres, or thereabouts, of woodland, track and public bridleway (BW 8) situated to the north east of Buxton	Unknown	Rights of way and rights relating to timber as contained in a Transfer dated 22 January 1957 for the benefit of unknown land
	Wood and to the west of Foxwarren Park, in the Borough of Guildford Appears on Sheet 27	Avia Willment c/o Paris Smith LLP 1 London Road	Restrictive covenant relating to construction as contained in a Transfer dated 18 October 2001 for the benefit of registered title SY345817
		Southampton SO15 2AE	Covenant to pay the appropriate percentage of any planning permission granted as contained in a Deed of Covenant dated 18 October 2001 for the benefit of land in title SY345817
		Brigit Sarah Willment c/o Paris Smith LLP 1 London Road	Restrictive covenant relating to construction as contained in a Transfer dated 18 October 2001 for the benefit of registered title SY345817
		Southampton SO15 2AE	Covenant to pay the appropriate percentage of any planning permission granted as contained in a Deed of Covenant dated 18 October 2001 for the benefit of land in title SY345817
		James Jonas Willment c/o Paris Smith LLP 1 London Road	Restrictive covenant relating to construction as contained in a Transfer dated 18 October 2001 for the benefit of registered title SY345817
		Southampton SO15 2AE	Covenant to pay the appropriate percentage of any planning permission granted as contained in a Deed of Covenant dated 18 October 2001 for the benefit of land in title SY345817



(1) Number on Plan	(2) Extent, description and situation of land or right to be acquired	(3) Name and Address	(4) Description of the right for which person in adjoining column might be entitled to make claim
11/17d	All interests and rights in 18,992 square metres, or thereabouts, of grassland and woodland situated to	Unknown	Rights of way and rights relating to timber as contained in a Transfer dated 22 January 1957 for the benefit of unknown land
	the south east of Park Barn Farm and to the west of Foxwarren Park, in the Borough of Guildford Appears on Sheets 27 and 28	Avia Willment c/o Paris Smith LLP 1 London Road	Restrictive covenant relating to construction as contained in a Transfer dated 18 October 2001 for the benefit of registered title SY345817
		Southampton SO15 2AE	Covenant to pay the appropriate percentage of any planning permission granted as contained in a Deed of Covenant dated 18 October 2001 for the benefit of land in title SY345817
		Brigit Sarah Willment c/o Paris Smith LLP 1 London Road	Restrictive covenant relating to construction as contained in a Transfer dated 18 October 2001 for the benefit of registered title SY345817
		Southampton SO15 2AE	Covenant to pay the appropriate percentage of any planning permission granted as contained in a Deed of Covenant dated 18 October 2001 for the benefit of land in title SY345817
		James Jonas Willment c/o Paris Smith LLP 1 London Road	Restrictive covenant relating to construction as contained in a Transfer dated 18 October 2001 for the benefit of registered title SY345817
		Southampton SO15 2AE	Covenant to pay the appropriate percentage of any planning permission granted as contained in a Deed of Covenant dated 18 October 2001 for the benefit of land in title SY345817
11/17e	All interests and rights in 15,644 square metres, or thereabouts, of grassland situated to the south east	Unknown	Rights of way and rights relating to timber as contained in a Transfer dated 22 January 1957 for the benefit of unknown land
	of Park Barn Farm and to the west of Foxwarren Park, in the Borough of Guildford Appears on Sheets 27 and 28	Avia Willment c/o Paris Smith LLP 1 London Road	Restrictive covenant relating to construction as contained in a Transfer dated 18 October 2001 for the benefit of registered title SY345817
		Southampton SO15 2AE	Covenant to pay the appropriate percentage of any planning permission granted as contained in a Deed of Covenant dated 18 October 2001 for the benefit of land in title SY345817
		Brigit Sarah Willment c/o Paris Smith LLP 1 London Road	Restrictive covenant relating to construction as contained in a Transfer dated 18 October 2001 for the benefit of registered title SY345817
		Southampton SO15 2AE	Covenant to pay the appropriate percentage of any planning permission granted as contained in a Deed of Covenant dated 18 October 2001 for the benefit of land in title SY345817
		James Jonas Willment c/o Paris Smith LLP 1 London Road	Restrictive covenant relating to construction as contained in a Transfer dated 18 October 2001 for the benefit of registered title SY345817
		Southampton SO15 2AE	Covenant to pay the appropriate percentage of any planning permission granted as contained in a Deed of Covenant dated 18 October 2001 for the benefit of land in title SY345817




	(2) Extent, description and situation of land or right to be acquired	(3) Name and Address	(4) Description of the right for which person in adjoining column might be entitled to make claim
11/17f	All interests and rights in 36,699 square metres, or thereabouts, of	Unknown	Rights of way and rights relating to timber as contained in a Transfer dated 22 January 1957 for the benefit of unknown land
	grassland situated to the north east of Birchmere Scout Camp Site and to the west of Foxwarren Park, in the Borough of Guildford	Avia Willment c/o Paris Smith LLP 1 London Road	Restrictive covenant relating to construction as contained in a Transfer dated 18 October 2001 for the benefit of registered title SY345817
	Appears on Sheets 27 and 28	Southampton SO15 2AE	Covenant to pay the appropriate percentage of any planning permission granted as contained in a Deed of Covenant dated 18 October 2001 for the benefit of land in title SY345817
		Brigit Sarah Willment c/o Paris Smith LLP 1 London Road	Restrictive covenant relating to construction as contained in a Transfer dated 18 October 2001 for the benefit of registered title SY345817
		Southampton SO15 2AE	Covenant to pay the appropriate percentage of any planning permission granted as contained in a Deed of Covenant dated 18 October 2001 for the benefit of land in title SY345817
		James Jonas Willment c/o Paris Smith LLP 1 London Road	Restrictive covenant relating to construction as contained in a Transfer dated 18 October 2001 for the benefit of registered title SY345817
		Southampton SO15 2AE	Covenant to pay the appropriate percentage of any planning permission granted as contained in a Deed of Covenant dated 18 October 2001 for the benefit of land in title SY345817
11/17g	All interests and rights in 9,049 square metres, or thereabouts, of grassland and hut situated to the	Unknown	Rights of way and rights relating to timber as contained in a Transfer dated 22 January 1957 for the benefit of unknown land
	north of Birchmere Scout Camp Site Wood and to the south west of Foxwarren Park, in the Borough of	Avia Willment c/o Paris Smith LLP 1 London Road	Restrictive covenant relating to construction as contained in a Transfer dated 18 October 2001 for the benefit of registered title SY345817
	Guildford Appears on Sheets 11, 12 and 27	Southampton SO15 2AE	Covenant to pay the appropriate percentage of any planning permission granted as contained in a Deed of Covenant dated 18 October 2001 for the benefit of land in title SY345817
		Brigit Sarah Willment c/o Paris Smith LLP 1 London Road	Restrictive covenant relating to construction as contained in a Transfer dated 18 October 2001 for the benefit of registered title SY345817
		Southampton SO15 2AE	Covenant to pay the appropriate percentage of any planning permission granted as contained in a Deed of Covenant dated 18 October 2001 for the benefit of land in title SY345817
		James Jonas Willment c/o Paris Smith LLP 1 London Road	Restrictive covenant relating to construction as contained in a Transfer dated 18 October 2001 for the benefit of registered title SY345817
		Southampton SO15 2AE	Covenant to pay the appropriate percentage of any planning permission granted as contained in a Deed of Covenant dated 18 October 2001 for the benefit of land in title SY345817



(1) Number on Plan	(2) Extent, description and situation of land or right to be acquired	(3) Name and Address	(4) Description of the right for which person in adjoining column might be entitled to make claim
11/17h	All interests and rights in 3,981 square metres, or thereabouts, of woodland situated to the south of Queen Annes Cottage and to the west of Foxwarren Park, in the Borough of Guildford Appears on Sheets 27 and 28	Unknown Avia Willment c/o Paris Smith LLP 1 London Road Southampton SO15 2AE Brigit Sarah Willment c/o Paris Smith LLP 1 London Road Southampton SO15 2AE James Jonas Willment c/o Paris Smith LLP 1 London Road Southampton SO15 2AE	Rights of way and rights relating to timber as contained in a Transfer dated 22 January 1957 for the benefit of unknown land Restrictive covenant relating to construction as contained in a Transfer dated 18 October 2001 for the benefit of registered title SY345817 Covenant to pay the appropriate percentage of any planning permission granted as contained in a Deed of Covenant dated 18 October 2001 for the benefit of registered title SY345817 Restrictive covenant relating to construction as contained in a Transfer dated 18 October 2001 for the benefit of registered title SY345817 Covenant to pay the appropriate percentage of any planning permission granted as contained in a Deed of Covenant dated 18 October 2001 for the benefit of registered title SY345817 Restrictive covenant relating to construction as contained in a Transfer dated 18 October 2001 for the benefit of registered title SY345817 Covenant to pay the appropriate percentage of any planning permission granted as contained in a Deed of Covenant dated 18 October 2001 for the benefit of registered title SY345817
11/17i	All interests and rights in 25,417 square metres, or thereabouts, of woodland situated to the north east of Birchmere Scout Camp Site and to the south west of Foxwarren Park, in the Borough of Guildford Appears on Sheet 28	Unknown Avia Willment c/o Paris Smith LLP 1 London Road Southampton SO15 2AE	Rights of way and rights relating to timber as contained in a Transfer dated 22 January 1957 for the benefit of unknown land Restrictive covenant relating to construction as contained in a Transfer dated 18 October 2001 for the benefit of registered title SY345817 Covenant to pay the appropriate percentage of any planning permission granted as contained in a Deed of Covenant dated 18 October 2001 for the benefit of registered title SY345817



(1) Number on Plan	(2) Extent, description and situation of land or right to be acquired	(3) Name and Address	(4) Description of the right for which person in adjoining column might be entitled to make claim
11/17i (cont'd)		Brigit Sarah Willment c/o Paris Smith LLP 1 London Road Southampton SO15 2AE	Restrictive covenant relating to construction as contained in a Transfer dated 18 October 2001 for the benefit of registered title SY345817 Covenant to pay the appropriate percentage of any planning permission granted as contained in a Deed of Covenant dated 18 October 2001 for the benefit of registered title SY345817
		James Jonas Willment c/o Paris Smith LLP 1 London Road Southampton SO15 2AE	Restrictive covenant relating to construction as contained in a Transfer dated 18 October 2001 for the benefit of registered title SY345817 Covenant to pay the appropriate percentage of any planning permission granted as contained in a Deed of Covenant dated 18 October 2001 for the benefit of registered title SY345817
11/17j	All interests and rights in 100 square metres, or thereabouts, of woodland situated to the south east of Park Barn Farm and to the west of Foxwarren Park, in the Borough of Guildford Appears on Sheet 28	Avia Willment c/o Paris Smith LLP 1 London Road Southampton SO15 2AE	Restrictive covenant relating to construction as contained in a Transfer dated 18 October 2001 for the benefit of registered title SY345817 Covenant to pay the appropriate percentage of any planning permission granted as contained in a Deed of Covenant dated 18 October 2001 for the benefit of registered title SY345817
		Brigit Sarah Willment c/o Paris Smith LLP 1 London Road Southampton SO15 2AE	Restrictive covenant relating to construction as contained in a Transfer dated 18 October 2001 for the benefit of registered title SY345817 Covenant to pay the appropriate percentage of any planning permission granted as contained in a Deed of Covenant dated 18 October 2001 for the benefit of registered title SY345817
		James Jonas Willment c/o Paris Smith LLP 1 London Road Southampton SO15 2AE	Restrictive covenant relating to construction as contained in a Transfer dated 18 October 2001 for the benefit of registered title SY345817 Covenant to pay the appropriate percentage of any planning permission granted as contained in a Deed of Covenant dated 18 October 2001 for the benefit of registered title SY345817
11/18	Acquisition of rights over and temporary possession and use of 228 square metres, or thereabouts, of track, wooded area and public	Broadland Properties Limited 137 Scalby Road Scarborough YO12 6TB	Right of entry relating to felling and removal of trees as contained in a Transfer dated 3 December 1956 for the benefit of unknown land
	bridleway (BW 8) situated to the south east of Buxton Wood and to the north of Woolger's Wood, in the Borough of Guildford, designated as a Site of Special Scientific Interest Appears on Sheets 11 and 12	Unknown	Rights relating to light and air as contained in a Transfer dated 3 December 1956 for the benefit of unknown land





(1) Number on Plan	(2) Extent, description and situation of land or right to be acquired	(3) Name and Address	(4) Description of the right for which person in adjoining column might be entitled to make claim
11/19	temporary possession and use of 2,954 square metres, or thereabouts, of woodland and public footpath (FP 11) situated to the north of Woolger's Wood and to the south east of Buxton Wood, in the Borough of Guildford,	Right to connect to and use a water pipe as contained in a Transfer dated 3 December 1956 for the benefit of adjoining land	
		137 Scalby Road Scarborough	Rights of entry relating to felling and removal of trees as contained in a Transfer dated 3 December 1956 for the benefit of unknown land
		Benjamin Ernest Ruddock Foxwarren Park Redhill Road Cobham KT11 1EG	Right to connect to and use a water pipe as contained in a Transfer dated 3 December 1956 for the benefit of adjoining land
		Unknown	Right to connect to and use the sewers drains and water pipes
		Unknown	Unknown rights as contained in a Transfer dated 3 December 1956 for the benefit of unknown land



(1) Number on Plan	(2) Extent, description and situation of land or right to be acquired	(3) Name and Address	(4) Description of the right for which person in adjoining column might be entitled to make claim
11/19a	Acquisition of rights over and temporary possession and use of 1,087 square metres, or thereabouts, of woodland situated to the north of Woolger's Wood and to the south east of Buxton Wood, in the Borough of Guildford, designated as a Site of	Ronald George Alderson Park Barn Farm Wisley Common Woking GU23 6QS	Right to connect to and use a water pipe as contained in a Transfer dated 3 December 1956 for the benefit of adjoining land
	Special Scientific Interest and Common Land Appears on Sheets 11 and 12	Broadland Properties Limited 137 Scalby Road Scarborough YO12 6TB	Rights of entry relating to felling and removal of trees as contained in a Transfer dated 3 December 1956 for the benefit of unknown land
		Benjamin Ernest Ruddock Foxwarren Park Redhill Road Cobham KT11 1EG	Right to connect to and use a water pipe as contained in a Transfer dated 3 December 1956 for the benefit of adjoining land
		Unknown	Right to connect to and use the sewers drains and water pipes
		Unknown	Unknown rights as contained in a Transfer dated 3 December 1956 for the benefit of unknown land
11/20	Acquisition of rights over and temporary possession and use of 146 square metres, or thereabouts, of woodland situated to the north of Woolger's Wood and to the south east of Buxton Wood, in the Borough of Guildford, designated as a Site of Special Scientific Interest and Common Land Appears on Sheet 11	Ronald George Alderson Park Barn Farm Wisley Common Woking GU23 6QS	Right to connect to and use a water pipe as contained in a Transfer dated 3 December 1956 for the benefit of adjoining land
		Broadland Properties Limited 137 Scalby Road Scarborough YO12 6TB	Rights of entry relating to felling and removal of trees as contained in a Transfer dated 3 December 1956 for the benefit of unknown land
		Benjamin Ernest Ruddock Foxwarren Park Redhill Road Cobham KT11 1EG	Right to connect to and use a water pipe as contained in a Transfer dated 3 December 1956 for the benefit of adjoining land



(1) Number on Plan	(2) Extent, description and situation of land or right to be acquired	(3) Name and Address	(4) Description of the right for which person in adjoining column might be entitled to make claim
11/21	Acquisition of rights over and temporary possession and use of 2,816 square metres, or thereabouts, of woodland situated to the south east of Buxton Wood and to the north of Woolger's Wood, in the Borough of	Ronald George Alderson Park Barn Farm Wisley Common Woking GU23 6QS	Right to connect to and use a water pipe as contained in a Transfer dated 3 December 1956 for the benefit of adjoining land
	Guildford, designated as a Site of Special Scientific Interest and Common Land Appears on Sheets 11 and 12	Broadland Properties Limited 137 Scalby Road Scarborough YO12 6TB	Rights of entry relating to felling and removal of trees as contained in a Transfer dated 3 December 1956 for the benefit of unknown land
		Benjamin Ernest Ruddock Foxwarren Park Redhill Road Cobham KT11 1EG	Right to connect to and use a water pipe as contained in a Transfer dated 3 December 1956 for the benefit of adjoining land
		Unknown	Right to connect to and use the sewers drains and water pipes
		Unknown	Unknown rights as contained in a Transfer dated 3 December 1956 for the benefit of unknown land
11/22	Acquisition of rights over and temporary possession and use of 21 square metres, or thereabouts, of wooded area situated to the south east of Buxton Wood and to the north of Woolger's Wood, in the Borough of Guildford, designated as Open Space Appears on Sheet 11	Unknown	Rights relating to light and air as contained in a Transfer dated 3 December 1956 for the benefit of unknown land
11/22a	Acquisition of rights over and temporary possession and use of 25 square metres, or thereabouts, of wooded area situated to the south east of Buxton Wood and to the north of Woolger's Wood, in the Borough of Guildford, designated as Common Land Appears on Sheet 11	Unknown	Rights relating to light and air as contained in a Transfer dated 3 December 1956 for the benefit of unknown land



	(2) Extent, description and situation of land or right to be acquired	(3) Name and Address	(4) Description of the right for which person in adjoining column might be entitled to make claim
11/23	Acquisition of rights over and temporary possession and use of 304 square metres, or thereabouts, of woodland situated to the south east of Buxton Wood and to the north of Woolger's Wood, in the Borough of Guildford, designated as Common Land Appears on Sheets 11 and 12	Unknown	In respect of a corn rent annuity
11/25	Acquisition of rights over and temporary possession and use of 105 square metres, or thereabouts, of grassland and wooded area situated to the south east of Buxton Wood and to the north of Woolger's Wood, in the Borough of Guildford, designated as Common Land Appears on Sheets 11 and 12	Unknown	In respect of a corn rent annuity
11/28	All interests and rights in 320 square metres, or thereabouts, of grassland and wooded area situated to the south of Buxton Wood and to the north of Woolger's Wood, in the Borough of Guildford, designated as Common Land Appears on Sheets 11 and 12	Unknown	In respect of a corn rent annuity
11/28a	All interests and rights in 9,091 square metres, or thereabouts, of motorway (London Orbital Motorway (M25)) under bridge carrying track and public bridleway (BW 8) situated to the north of Birchmere Scout Campsite and to the south of Clearmount, in the Borough of Guildford Appears on Sheets 11 and 12	Broadland Properties Limited 137 Scalby Road Scarborough YO12 6TB Unknown	Right of entry relating to felling and removal of trees as contained in a Transfer dated 3 December 1956 for the benefit of unknown land Rights relating to light and air as contained in a Transfer dated 3 December 1956 for the benefit of unknown land



(1) Number on Plan	(2) Extent, description and situation of land or right to be acquired	(3) Name and Address	(4) Description of the right for which person in adjoining column might be entitled to make claim
11/29	Acquisition of rights over and temporary possession and use of 41,734 square metres, or thereabouts, of woodland, scrubland, drain and public footpath (FP 4) situated to the south east of Buxton Wood and to the west of Woolger's Wood, in the Borough of Guildford, designated as a Site of Special Scientific Interest and Common Land Appears on Sheets 11 and 22	Unknown	In respect of a corn rent annuity
11/31	All interest and rights in 370 square metres, or thereabouts, of woodland situated to the south east of Buxton Wood and to the north of Woolger's Wood, in the Borough of Guildford, designated as Open Space Appears on Sheets 11 and 12	Unknown	Rights relating to light and air as contained in a Transfer dated 3 December 1956 for the benefit of unknown land
11/32	All interest and rights in 37 square metres, or thereabouts, of woodland situated to the south east of Buxton Wood and to the north of Woolger's Wood, in the Borough of Guildford, designated as Common Land Appears on Sheets 11 and 12	Unknown	Rights relating to light and air as contained in a Transfer dated 3 December 1956 for the benefit of unknown land
12/1	All interests and rights in 51 square metres, or thereabouts, of wooded area situated to the south west of Clearmount and to the north of Birchmere Scout Camp Site, in the Borough of Guildford, designated as Common Land Appears on Sheet 12	Unknown	In respect of a corn rent annuity



(1) Number on Plan	(2) Extent, description and situation of land or right to be acquired	(3) Name and Address	(4) Description of the right for which person in adjoining column might be entitled to make claim
12/1c	Acquisition of rights over and temporary possession and use of 4 square metres, or thereabouts, of wooded area situated to the south west of Clearmount and to the north of Birchmere Scout Camp Site, in the Borough of Guildford, designated as Common Land Appears on Sheet 12	Unknown	In respect of a corn rent annuity
12/3	All interests and rights in 47 square metres, or thereabouts, of woodland and public bridleway (BW 8) situated to the south west of Clearmount and to the north of Birchmere Scout Camp Site, in the Borough of Guildford, designated as a Site of Special Scientific Interest and Common Land Appears on Sheet 12	Ronald George Alderson Park Barn Farm Wisley Common Woking GU23 6QS Unknown	Right of way as contained in a Deed dated 22 December 1964 for the benefit of registered title SY176150 Right of way as contained in a Deed dated 29 March 1990 for the benefit of registered title SY176150 In respect of a corn rent annuity
12/4	Acquisition of rights over and temporary possession and use of 1,031 square metres, or thereabouts, of woodland, track and public footpath (10) situated to the south west of Clearmount and to the north of Birchmere Scout Camp Site, in the Borough of Guildford, designated as a Site of Special Scientific Interest and Common Land Appears on Sheet 12	Ronald George Alderson Park Barn Farm Wisley Common Woking GU23 6QS Unknown	Right of way as contained in a Deed dated 22 December 1964 for the benefit of registered title SY176150 Right of way as contained in a Deed dated 29 March 1990 for the benefit of registered title SY176150 In respect of a corn rent annuity
12/4a	Acquisition of rights over and temporary possession and use of 835 square metres, or thereabouts, of woodland, track and public bridleway (BW 8) situated to the south west of Clearmount and to the north of Birchmere Scout Camp Site, in the Borough of Guildford, designated as a Site of Special Scientific Interest and Common Land Appears on Sheet 12	Ronald George Alderson Park Barn Farm Wisley Common Woking GU23 6QS Unknown	Right of way as contained in a Deed dated 22 December 1964 for the benefit of registered title SY176150 Right of way as contained in a Deed dated 29 March 1990 for the benefit of registered title SY176150 In respect of a corn rent annuity



(1) Number on Plan	(2) Extent, description and situation of land or right to be acquired	(3) Name and Address	(4) Description of the right for which person in adjoining column might be entitled to make claim
12/5	Temporary possession and use of 1,196 square metres, or thereabouts, of woodland and track situated to the south west of Clearmount and to the north east of Birchmere Scout Camp Site, in the Borough of Guildford, designated as a Site of Special Scientific Interest and Common Land Appears on Sheet 12	Ronald George Alderson Park Barn Farm Wisley Common Woking GU23 6QS Unknown	Right of way as contained in a Deed dated 22 December 1964 for the benefit of registered title SY176150 Right of way as contained in a Deed dated 29 March 1990 for the benefit of registered title SY176150 In respect of a corn rent annuity
12/5e	Acquisition of rights over and temporary possession and use of 54 square metres, or thereabouts, of grassland and wooded area situated to the south west of Clearmount and to the north west of Birchmere Scout Camp Site, in the Borough of Guildford, designated as Common Land Appears on Sheet 12	Unknown	In respect of a corn rent annuity
12/7	Acquisition of rights over and temporary possession and use of 163 square metres, or thereabouts, of woodland and public bridleway (BW 8) situated to the south west of Clearmount and to the north east of Birchmere Scout Camp Site, in the Borough of Guildford, designated as a Site of Special Scientific Interest and Common Land Appears on Sheet 12	Unknown	In respect of a corn rent annuity
12/11	Acquisition of rights over and temporary possession and use of 55 square metres, or thereabouts, of woodland situated to the south west of Clearmount and to the north east of Birchmere Scout Camp Site, in the Borough of Guildford, designated as a Site of Special Scientific Interest and Common Land Appears on Sheet 12	Unknown	In respect of a corn rent annuity



(1) Number on Plan	(2) Extent, description and situation of land or right to be acquired	(3) Name and Address	(4) Description of the right for which person in adjoining column might be entitled to make claim
12/14	All interests and rights in 82 square metres, or thereabouts, of woodland situated to the south west of Clearmount and to the north east of Birchmere Scout Camp Site, in the Borough of Guildford, designated as a Site of Special Scientific Interest and Common Land Appears on Sheet 12	Unknown	In respect of a corn rent annuity
12/16	All interests and rights in 367 square metres, or thereabouts, of woodland and public bridleway (BW 8) situated to the south west of Clearmount and to the north east of Birchmere Scout Camp Site, in the Borough of Guildford, designated as a Site of Special Scientific Interest and Common Land Appears on Sheet 12	Unknown	In respect of a corn rent annuity
12/17	Acquisition of rights over and temporary possession and use of 5 square metres, or thereabouts, of woodland situated to the south of Clearmount and to the north east of Birchmere Scout Camp Site, in the Borough of Guildford, designated as a Site of Special Scientific Interest and Common Land Appears on Sheet 12	Unknown	In respect of a corn rent annuity
12/23	Acquisition of rights over and temporary possession and use of 6 square metres, or thereabouts, of wooded area situated to the south of Clearmount and to the north east of Birchmere Scout Camp Site, in the Borough of Guildford, designated as a Site of Special Scientific Interest and Common Land Appears on Sheet 12	Unknown	In respect of a corn rent annuity



(1) Number on Plan	(2) Extent, description and situation of land or right to be acquired	(3) Name and Address	(4) Description of the right for which person in adjoining column might be entitled to make claim
12/25	Acquisition of rights over and temporary possession and use of 1,996 square metres, or thereabouts, of drain, track, grassland and woodland situated to the north west of Cockcrow Hill and to the north east of Birchmere Scout Camp Site, in the Borough of Guildford, designated as a Site of Special Scientific Interest and Common Land Appears on Sheet 12	Unknown	In respect of a corn rent annuity
12/25a	Temporary possession and use of 528 square metres, or thereabouts, of track and woodland situated to the north west of Cockcrow Hill and to the north east of Birchmere Scout Camp Site, in the Borough of Guildford, designated as a Site of Special Scientific Interest and Common Land Appears on Sheet 12	Unknown	In respect of a corn rent annuity
12/25b	Acquisition of rights over and temporary possession and use of 315 square metres, or thereabouts, of woodland situated to the north west of Cockcrow Hill and to the north east of Birchmere Scout Camp Site, in the Borough of Guildford, designated as a Site of Special Scientific Interest and Common Land Appears on Sheet 12	Southern Gas Networks plc St. Lawrence House Station Approach Horley RH6 9HJ Unknown	Rights relating to laying and maintaining a gas main pipe as contained in a Deed dated 28 April 1980 In respect of a corn rent annuity
12/25c	Acquisition of rights over and temporary possession and use of 723 square metres, or thereabouts, of woodland situated to the north west of Cockcrow Hill and to the north east of Birchmere Scout Camp Site, in the Borough of Guildford, designated as a Site of Special Scientific Interest and Common Land Appears on Sheet 12	Unknown	In respect of a corn rent annuity



	Book of Reference		
(1) Number on Plan	(2) Extent, description and situation of land or right to be acquired	(3) Name and Address	(4) Description of the right for which person in adjoining column might be entitled to make claim
12/25d	Temporary possession and use of 822 square metres, or thereabouts, of woodland and scrubland situated to the north west of Cockcrow Hill and to the north east of Birchmere Scout Camp Site, in the Borough of Guildford, designated as a Site of Special Scientific Interest and Common Land Appears on Sheet 12	Southern Gas Networks plc St. Lawrence House Station Approach Horley RH6 9HJ Unknown	Rights relating to laying and maintaining a gas main pipe as contained in a Deed dated 28 April 1980 In respect of a corn rent annuity
12/27	Acquisition of rights over and temporary possession and use of 335 square metres, or thereabouts, of track, wooded area and public bridleway (BW 8) situated to the south west of Clearmount and to the north of Birchmere Scout Camp Site, in the Borough of Guildford, designated as a Site of Special Scientific Interest Appears on Sheet 12	Broadland Properties Limited 137 Scalby Road Scarborough YO12 6TB	Right of entry relating to felling and removal of trees as contained in a Transfer dated 3 December 1956 for the benefit of unknown land
12/28	Acquisition of rights over and temporary possession and use of 184 square metres, or thereabouts, of track and public bridleway (BW 8) situated to the south west of Clearmount and to the north east of Birchmere Scout Camp Site, in the Borough of Guildford, designated as a Site of Special Scientific Interest Appears on Sheet 12	Broadland Properties Limited 137 Scalby Road Scarborough YO12 6TB	Right of entry relating to felling and removal of trees as contained in a Transfer dated 3 December 1956 for the benefit of unknown land
12/29	All interests and rights in 504 square metres, or thereabouts, of track, woodland, public footpath (FP 11) and public bridleway (BW 8) situated to the south west of Clearmount and to the north east of Birchmere Scout Camp Site, in the Borough of Guildford, designated as a Site of Special Scientific Interest Appears on Sheet 12	Broadland Properties Limited 137 Scalby Road Scarborough YO12 6TB	Right of entry relating to felling and removal of trees as contained in a Transfer dated 3 December 1956 for the benefit of unknown land



(1) Number on Plan	(2) Extent, description and situation of land or right to be acquired	(3) Name and Address	(4) Description of the right for which person in adjoining column might be entitled to make claim
12/30	Acquisition of rights over and temporary possession and use of 10 square metres, or thereabouts, of track situated to the south west of Clearmount and to the north east of Birchmere Scout Camp Site, in the Borough of Guildford, designated as a Site of Special Scientific Interest Appears on Sheet 12	Broadland Properties Limited 137 Scalby Road Scarborough YO12 6TB	Right of entry relating to felling and removal of trees as contained in a Transfer dated 3 December 1956 for the benefit of unknown land
12/31	Acquisition of rights over and temporary possession and use of 211 square metres, or thereabouts, of woodland and public footpath (FP 11) situated to the south of Clearmount and to the north east of Birchmere Scout Camp Site, in the Borough of Guildford, designated as a Site of Special Scientific Interest and Common Land Appears on Sheet 12	Unknown	Right to connect to and use the sewers drains and water pipes Unknown rights as contained in a Transfer dated 3 December 1956 for the benefit of unknown land
12/32	All interests and rights in 268 square metres, or thereabouts, of woodland and public footpath (FP 11) situated to the south of Clearmount and to the north east of Birchmere Scout Camp Site, in the Borough of Guildford, designated as a Site of Special Scientific Interest and Common Land Appears on Sheet 12	Unknown	Right to connect to and use the sewers drains and water pipes Unknown rights as contained in a Transfer dated 3 December 1956 for the benefit of unknown land
12/33	All interests and rights in 499 square metres, or thereabouts, of woodland and path situated to the south of Clearmount and to the north east of Birchmere Scout Camp Site, in the Borough of Guildford, designated as a Site of Special Scientific Interest and Common Land Appears on Sheet 12	Broadland Properties Limited 137 Scalby Road Scarborough YO12 6TB	Right of entry relating to felling and removal of trees as contained in a Transfer dated 3 December 1956 for the benefit of unknown land



(1) Number on Plan	(2) Extent, description and situation of land or right to be acquired	(3) Name and Address	(4) Description of the right for which person in adjoining column might be entitled to make claim
12/34	Acquisition of rights over and temporary possession and use of 1,198 square metres, or thereabouts, of woodland and public footpath (FP 11) situated to the south east of Clearmount and to the north east of Birchmere Scout Camp Site, in the Borough of Guildford, designated as a Site of Special Scientific Interest and Common Land Appears on Sheet 12	Unknown	In respect of a corn rent annuity
12/34a	Acquisition of rights over and temporary possession and use of 76 square metres, or thereabouts, of woodland and path situated to the south east of Clearmount and to the north east of Birchmere Scout Camp Site, in the Borough of Guildford, designated as a Site of Special Scientific Interest and Common Land Appears on Sheet 12	Unknown	In respect of a corn rent annuity
12/34b	Acquisition of rights over and temporary possession and use of 349 square metres, or thereabouts, of woodland and path situated to the south east of Clearmount and to the north east of Birchmere Scout Camp Site, in the Borough of Guildford, designated as a Site of Special Scientific Interest and Common Land Appears on Sheet 12	Southern Gas Networks plc St. Lawrence House Station Approach Horley RH6 9HJ Unknown	Rights relating to laying and maintaining a gas main pipe as contained in a Deed dated 28 April 1980 In respect of a corn rent annuity




	(2) Extent, description and situation of land or right to be acquired	(3) Name and Address	(4) Description of the right for which person in adjoining column might be entitled to make claim
12/34c	Acquisition of rights over and temporary possession and use of 2,262 square metres, or thereabouts, of woodland and public footpath (FP 11) situated to the south east of Clearmount and to the north east of Birchmere Scout Camp Site, in the Borough of Guildford, designated as a Site of Special Scientific Interest and Common Land Appears on Sheet 12	Southern Gas Networks plc St. Lawrence House Station Approach Horley RH6 9HJ Unknown	Rights relating to laying and maintaining a gas main pipe as contained in a Deed dated 28 April 1980 In respect of a corn rent annuity
13/3	All interests and rights in 73,926 square metres, or thereabouts, of motorway (London Orbital Motorway (M25)) and woodland situated to the south of Breach Hill Wood and to the north of Telegraph Hill, in the Borough of Elmbridge Appears on Sheets 13 and 14	Sally Katherine Benthall 12 Macaulay Road London SW4 0QX Timothy John Ranger 17 Faroe Road London W14 0EL	Covenant to maintain boundaries as contained in a Transfer dated 15 August 1984 for the benefit of adjoining land Covenant to maintain boundaries as contained in a Transfer dated 15 August 1984 for the benefit of adjoining land
		Woodlands Ash Limited The Highlands London Road Addington West Malling ME19 5AL	Covenant to maintain boundaries as contained in a Transfer dated 15 August 1984 for the benefit of adjoining land
13/9	Temporary possession and use of 4,733 square metres, or thereabouts, of woodland (Breach Hill Wood) situated to the east of Sandpit Hill and to the north west of The Cottage, in the Borough of Elmbridge Appears on Sheet 13	Woodlands Ash Limited The Highlands London Road Addington West Malling ME19 5AL	Rights relating to sewage, gas and electricity as contained in an Assent dated 10 October 2003 for the benefit of registered title SY723799



(1) Number on Plan	(2) Extent, description and situation of land or right to be acquired	(3) Name and Address	(4) Description of the right for which person in adjoining column might be entitled to make claim
13/9a	All interests and rights in 827 square metres, or thereabouts, of woodland (Breach Hill Wood) situated to the east of Sandpit Hill and to the north west of The Cottage, in the Borough of Elmbridge Appears on Sheet 13	Woodlands Ash Limited The Highlands London Road Addington West Malling ME19 5AL	Rights relating to sewage, gas and electricity as contained in an Assent dated 10 October 2003 for the benefit of registered title SY723799
13/9b	Acquisition of rights over and temporary possession and use of 80 square metres, or thereabouts, of woodland (Breach Hill Wood) situated to the east of Sandpit Hill and to the north west of The Cottage, in the Borough of Elmbridge Appears on Sheet 13	Woodlands Ash Limited The Highlands London Road Addington West Malling ME19 5AL	Rights relating to sewage, gas and electricity as contained in an Assent dated 10 October 2003 for the benefit of registered title SY723799
13/9c	Acquisition of rights over and temporary possession and use of 801 square metres, or thereabouts, of woodland (Breach Hill Wood) situated to the east of Sandpit Hill and to the north west of The Cottage, in the Borough of Elmbridge Appears on Sheet 13	Woodlands Ash Limited The Highlands London Road Addington West Malling ME19 5AL	Rights relating to sewage, gas and electricity as contained in an Assent dated 10 October 2003 for the benefit of registered title SY723799
14/7	All interests and rights in 30 square metres, or thereabouts, of wooded area situated to the south east of The Lodge and to the north of Clock Tower Farm, in the Borough of Elmbridge Appears on Sheet 14	Highways England Company Limited Bridge House 1 Walnut Tree Close Guildford GU1 4LZ	Rights relating to drainage as contained in a Transfer dated 23 November 1990 for the benefit of adjoining land Rights relating to use and maintenance of a culvert as contained in a Deed dated 19 March 2010 for the benefit of registered title SY771393



(1) Number on Plan	(2) Extent, description and situation of land or right to be acquired	(3) Name and Address	(4) Description of the right for which person in adjoining column might be entitled to make claim
14/10	No interests or rights to be acquired	Sally Katherine Benthall	Covenant to maintain boundaries as contained in a Transfer dated 15 August 1984 for the benefit of adjoining land
	in 3,180 square metres, or thereabouts, of motorway (London Orbital Motorway (M25)), path, woodland and footbridge carrying private road and public bridleway	12 Macaulay Road London SW4 0QX	
	(BW 69) over motorway situated to the east of The Semaphore Tower and to the west of The Lodge, in the	Brian Charles Cooke Suite 6 The Saxe-Coburg Hatchford Manor	Covenants relating to maintenance of a well and pumping plant and not to fell trees as contained in a Conveyance dated 11 October 1940 for the benefit of Hatchford Park Estate
	Borough of Elmbridge which remains as Historic Common Land Appears on Sheet 14	Ockham Lane Cobham KT11 1LH	Right of access relating to maintenance of fences and hedges as contained in a Conveyance dated 11 October 1940 for the benefit of Hatchford Park Estate
		Peter Douglas Hardyment Flat 7 Hatchford Manor	Covenants relating to maintenance of a well and pumping plant and not to fell trees as contained in a Conveyance dated 11 October 1940 for the benefit of Hatchford Park Estate
		Ockham Lane Cobham KT11 1LH	Right of access relating to maintenance of fences and hedges as contained in a Conveyance dated 11 October 1940 for the benefit of Hatchford Park Estate
		Eric Harris Flat 5 Hatchford Manor	Covenants relating to maintenance of a well and pumping plant and not to fell trees as contained in a Conveyance dated 11 October 1940 for the benefit of Hatchford Park Estate
		Ockham Lane Cobham KT11 1LH	Right of access relating to maintenance of fences and hedges as contained in a Conveyance dated 11 October 1940 for the benefit of Hatchford Park Estate
		Hatchford Manor Freehold Limited c/o Fairoak Estate Management Limited	Covenants relating to maintenance of a well and pumping plant and not to fell trees as contained in a Conveyance dated 11 October 1940 for the benefit of Hatchford Park Estate
		Building 3 Chiswick Park 566 Chiswick High Road London W4 5YA	Right of access relating to maintenance of fences and hedges as contained in a Conveyance dated 11 October 1940 for the benefit of Hatchford Park Estate





(1) Number on Plan	(2) Extent, description and situation of land or right to be acquired	(3) Name and Address	(4) Description of the right for which person in adjoining column might be entitled to make claim
14/10 (cont'd)		Christopher John Norman New March House Horsley Road Cobham KT11 3JY	Restrictive covenants relating to maintenance of the surface of the access road as contained in a Deed dated 30 August 2000 for the benefit of registered title SY434274 Restrictive covenant relating to maintaining the access road as contained in a Deed dated 30 August 2000
		Timothy John Ranger 17 Faroe Road London W14 0EL	Covenant to maintain boundaries as contained in a Transfer dated 15 August 1984 for the benefit of adjoining land
		Unknown	Covenants relating to maintenance of a well and pumping plant and not to fell trees as contained in a Conveyance dated 11 October 1940 for the benefit of Hatchford Park Estate
		Unknown	Right of access relating to maintenance of fences and hedges as contained in a Conveyance dated 11 October 1940 for the benefit of Hatchford Park Estate
		Woodlands Ash Limited The Highlands London Road Addington West Malling ME19 5AL	Covenant to maintain boundaries as contained in a Transfer dated 15 August 1984 for the benefit of adjoining land



(1) Number on Plan	(2) Extent, description and situation of land or right to be acquired	(3) Name and Address	(4) Description of the right for which person in adjoining column might be entitled to make claim
14/11	All interests and rights in 53,494 square metres, or thereabouts, of motorway (London Orbital Motorway (M25)), path and woodland under footbridge carrying private road and public bridleway (BW 69) situated to	Christopher John Norman New March House Horsley Road Cobham KT11 3JY	Restrictive covenants relating to maintenance of the surface of the access road as contained in a Deed dated 30 August 2000 for the benefit of registered title SY434274 Restrictive covenant relating to maintaining the access road as contained in a Deed dated 30 August 2000
	the south of Lodge Copse and to the north of Clock Tower Farm, in the Borough of Elmbridge Appears on Sheets 14 and 15	Clementine Sian Damante Shipp Brook Cottage Hatchford Park Ockham Lane Cobham KT11 1LW	Covenant relating to fencing as contained in a Conveyance dated 7 January 1993 for the benefit of adjoining land
		Southern Gas Networks plc St. Lawrence House Station Approach Horley RH6 9HJ	Rights to lay, use and maintain a gas main or pipe as contained in a Deed dated 12 October 1981
		Surrey County Council c/o Head of Legal Services County Hall Penrhyn Road Kingston upon Thames KT1 2DN	Covenant relating to fencing as contained in a Conveyance dated 7 January 1993 for the benefit of adjoining land
15/4	All interests and rights in 600 square metres, or thereabouts, of motorway (London Orbital Motorway (M25)) under bridge carrying public adopted highway (Ockham Lane) situated to the north east of Little Brickfield Copse and to the south east of Pointers Green, in the Borough of Elmbridge Appears on Sheet 15	Southern Gas Networks plc St. Lawrence House Station Approach Horley RH6 9HJ	Rights to lay, use and maintain a gas main or pipe as contained in a Deed dated 12 October 1981



(1) Number on Plan	(2) Extent, description and situation of land or right to be acquired	(3) Name and Address	(4) Description of the right for which person in adjoining column might be entitled to make claim
15/5	All interests and rights in 11,708 square metres, or thereabouts, of motorway (London Orbital Motorway (M25)) situated to the east of Little Brickfield Copse and to the south east of Pointers Green, in the Borough of Elmbridge Appears on Sheets 15 and 16	Southern Gas Networks plc St. Lawrence House Station Approach Horley RH6 9HJ	Rights to lay, use and maintain a gas main or pipe as contained in a Deed dated 12 October 1981
15/7	All interests and rights in 252 square metres, or thereabouts, of motorway (London Orbital Motorway (M25)) and path situated to the south east of Poynters Farm and to the north east of Little Brickfield Copse, in the Borough of Elmbridge	Highways England Company Limited Bridge House 1 Walnut Tree Close Guildford GU1 4LZ	Rights of entry to cleanse, deepen, widen and maintain an existing watercourse and construct and maintain a headwall, together with the right to repair, inspect, alter, replace and remove the same as contained in a Deed of Grant dated 10 October 1994 for the benefit of the M25 London Orbital Motorway
	Appears on Sheets 15 and 16	Southern Gas Networks plc St. Lawrence House Station Approach Horley RH6 9HJ	Rights to lay, use and maintain a gas main or pipe as contained in a Deed dated 12 October 1981
		Unknown	Restrictive covenants not to erect any buildings, not to place any temporary erection or structure, not to erect any advertisement boards or notices, and not to place any caravan house on wheels, trailer, boat, commercial vehicle, horse box of any kind on the property as contained in a Transfer dated 12 November 1997



(1) Number	(2) Extent, description and situation	(3) Name and Address	(4) Description of the right for which person in adjoining column might be entitled to make claim
on Plan	of land or right to be acquired		
17/2	All interests and rights in 62,728 square metres, or thereabouts, of motorway (London Orbital Motorway (M25)) situated to the south west of New Barn Farm and to the south east of Hunters Lodge, in the Borough of Elmbridge Appears on Sheets 17 and 18	Extra MSA Cobham Limited Peterborough Services Great North Road Haddon Peterborough PE7 3UQ South Eastern Power Networks plc Newington House 237 Southwark Bridge Road London SE1 6NP Daphne Jean Young New Barn Farm Bookham Road Cobham	Restrictive covenants relating to maintenance of the underbridge road as contained in a Transfer dated 10 May 2011 for the benefit of adjoining land Rights of way, entry, support, shelter and protection and rights to free passage of service media as contained in a Transfer dated 10 May 2011 for the benefit of adjoining land Rights of way, entry, support, shelter and protection and rights to free passage of service media as contained in a Transfer dated 10 May 2011 for the benefit of adjoining land The land is subject to the provisions of a Wayleave Consent dated 12 June 1959 The land is subject to the provisions of a Wayleave Consent dated 13 March 1972 Restrictive covenant relating to the permitted use of the property and use of access roads as contained in a Transfer dated 21 December 2005 for the benefit of SY448954
18/1	All interests and rights in 597 square metres, or thereabouts, of public adopted highway (Bookham Road) under bridge carrying motorway (London Orbital Motorway (M25)) situated to the south east of New Barn Farm and to the north east of Balancing Pond, in the Borough of Elmbridge Appears on Sheet 18	Extra MSA Cobham Limited Peterborough Services Great North Road Haddon Peterborough PE7 3UQ	Rights of way, entry, support, shelter and protection and rights to free passage of service media as contained in a Transfer dated 10 May 2011 for the benefit of adjoining land
20/1a	Temporary possession and use of 30 square metres, or thereabouts, of public adopted highway (Wisley Lane) situated to the south east of Oakland Lodge and to the north east of Aberconway House, in the Borough of Guildford, designated as a Site of Special Scientific Interest and Common Land Appears on Sheet 20	Unknown	In respect of a corn rent annuity



(1) Number on Plan	(2) Extent, description and situation of land or right to be acquired	(3) Name and Address	(4) Description of the right for which person in adjoining column might be entitled to make claim
20/1b	No interests or rights to be acquired in 120 square metres, or thereabouts, of woodland, public bridleway (BW 8) and overhead telecommunication lines situated to the north east of Battleston Hill and to the north west of Ockham Village Green, in the Borough of Guildford, designated as a Site of Special Scientific Interest and Common Land Appears on Sheet 20	Unknown	In respect of a corn rent annuity
20/2	Acquisition of rights over and temporary possession and use of 5,393 square metres, or thereabouts, of woodland, footbridge and public bridleway (BW 8) situated to the south west of Pond Farm and to the north east of Oakland Lodge, in the Borough of Guildford, designated as a Site of Special Scientific Interest and Common Land Appears on Sheets 20 and 22	Unknown	In respect of a corn rent annuity
20/4	Acquisition of rights over and temporary possession and use of 5,787 square metres, or thereabouts, of scrubland and woodland situated to the west of Pond Farm and to the north east of Oakland Lodge, in the Borough of Guildford, designated as a Site of Special Scientific Interest and Common Land Appears on Sheets 20 and 22	Unknown	In respect of a corn rent annuity



(4)	Book of Reference			
(1) Number on Plan	(2) Extent, description and situation of land or right to be acquired	(3) Name and Address	(4) Description of the right for which person in adjoining column might be entitled to make claim	
20/5	Temporary possession and use of 30 square metres, or thereabouts, of private road, public footpath (FP 7) and woodland situated to the north east of Battleston Hill and to the east of Aberconway Cottage, in the	South Eastern Power Networks plc Newington House 237 Southwark Bridge Road London SE1 6NP	Rights relating to electricity apparatus as contained in a Deed dated 31 July 1992	
	Borough of Guildford Appears on Sheet 20	Unknown	Restrictive covenant relating to land usage and construction as contained in a Conveyance dated 31 January 1936 for the benefit of unknown land	
		Unknown	Restrictive covenant relating to land usage as contained in a Conveyance 25 November 1936 for the benefit of unknown land	
21/1	Acquisition of rights over and temporary possession and use of 367 square metres, or thereabouts, of scrubland situated to the south west of Hut Hill Cottage and to the south of Pond Farm, in the Borough of Guildford, designated as a Site of Special Scientific Interest and Common Land Appears on Sheet 21	Unknown	In respect of a corn rent annuity	
21/1a	Acquisition of rights over and temporary possession and use of 3,102 square metres, or thereabouts, of woodland and track situated to the north of Hut Hill Cottage and to the south east of Pond Farm, in the Borough of Guildford, designated as a Site of Special Scientific Interest and Common Land Appears on Sheet 21	Unknown	In respect of a corn rent annuity	
21/2	Acquisition of rights over and temporary possession and use of 11,585 square metres, or thereabouts, of woodland situated to the west of Hut Hill Cottage and to the south of Pond Farm, in the Borough of Guildford, designated as a Site of Special Scientific Interest and Common Land Appears on Sheet 21	Unknown	In respect of a corn rent annuity	



(1) Number on Plan	(2) Extent, description and situation of land or right to be acquired	(3) Name and Address	(4) Description of the right for which person in adjoining column might be entitled to make claim
23/3	Temporary possession and use of 98 square metres, or thereabouts, of wooded area, overhead electricity distribution lines and overhead telecommunication lines situated to the north east of Orchard Cottage and to the west of Twenty Twelve, in the Borough of Guildford Appears on Sheet 23	Surrey County Council c/o Head of Legal Services County Hall Penrhyn Road Kingston upon Thames KT1 2DN	Covenants relating to construction of roads as contained in an Agreement dated 17 March 1937 In respect of a corn rent annuity
23/4	All interests and rights in 28 square metres, or thereabouts, of wooded area and overhead electricity distribution lines situated to the north east of Orchard Cottage and to the west of Twenty Twelve, in the Borough of Guildford Appears on Sheet 23	Surrey County Council c/o Head of Legal Services County Hall Penrhyn Road Kingston upon Thames KT1 2DN	Covenants relating to construction of roads as contained in an Agreement dated 17 March 1937 In respect of a corn rent annuity
24/1	Temporary possession and use of 81 square metres, or thereabouts, of public adopted highway (access to Elm Corner) situated to the north of Rose Cottage and to the east of Fellside Cottages, in the Borough of Guildford Appears on Sheet 24	Ashdale Land and Property Company Limited The Zurich Centre 3000 Parkway Whiteley Fareham PO15 7JZ	Restrictive covenant not to use the land except for agricultural purposes, nor to place or erect a caravan or temporary building as contained in a Transfer dated 11 April 1994 for the benefit of adjoining land Rights reserved relating to services as contained in a Transfer dated 20 July 1993 for the benefit of adjoining land
		Helen Doris Louise Cowell Rose Cottage Elm Corner Ockham Woking GU23 6PX	Restrictive covenant not to use the land except for agricultural purposes, nor to place or erect a caravan or temporary building as contained in a Transfer dated 11 April 1994 for the benefit of adjoining land Rights of access and rights relating to construction and service media as contained in a Transfer dated 11 April 1994 for the benefit of adjoining land



(1) Number on Plan	(2) Extent, description and situation of land or right to be acquired	(3) Name and Address	(4) Description of the right for which person in adjoining column might be entitled to make claim
24/1 (cont'd)		Richard Jeremy Cowell Rose Cottage Elm Corner Ockham Woking GU23 6PX	Restrictive covenant not to use the land except for agricultural purposes, nor to place or erect a caravan or temporary building as contained in a Transfer dated 11 April 1994 for the benefit of adjoining land Rights of access and rights relating to construction and service media as contained in a Transfer dated 11 April 1994 for the benefit of adjoining land
		Bridget Ruth Kendrick Twenty Twelve Elm Corner Ockham Woking GU23 6PX	Restrictive covenant not to use the land except for agricultural purposes, nor to place or erect a caravan or temporary building as contained in a Transfer dated 11 April 1994 for the benefit of adjoining land Rights of access and rights relating to construction and service media as contained in a Transfer dated 11 April 1994 for the benefit of adjoining land
		Rachel Katherine McDonald South Acre Elm Corner Ockham Woking GU23 6PX	Restrictive covenant not to use the land except for agricultural purposes, nor to place or erect a caravan or temporary building as contained in a Transfer dated 11 April 1994 for the benefit of adjoining land Rights of access and rights relating to construction and service media as contained in a Transfer dated 11 April 1994 for the benefit of adjoining land
		Stuart James McDonald South Acre Elm Corner Ockham Woking GU23 6PX	Restrictive covenant not to use the land except for agricultural purposes, nor to place or erect a caravan or temporary building as contained in a Transfer dated 11 April 1994 for the benefit of adjoining land Rights of access and rights relating to construction and service media as contained in a Transfer dated 11 April 1994 for the benefit of adjoining land
		Frances Julia Porter Woodside Cottage Elm Corner Ockham Woking GU23 6PX	Restrictive covenant not to use the land except for agricultural purposes, nor to place or erect a caravan or temporary building as contained in a Transfer dated 11 April 1994 for the benefit of adjoining land Rights of access and rights relating to construction and service media as contained in a Transfer dated 11 April 1994 for the benefit of adjoining land
		Gareth Morgan Porter Woodside Cottage Elm Corner Ockham Woking GU23 6PX	Restrictive covenant not to use the land except for agricultural purposes, nor to place or erect a caravan or temporary building as contained in a Transfer dated 11 April 1994 for the benefit of adjoining land Rights of access and rights relating to construction and service media as contained in a Transfer dated 11 April 1994 for the benefit of adjoining land




(1) Number on Plan	(2) Extent, description and situation of land or right to be acquired	(3) Name and Address	(4) Description of the right for which person in adjoining column might be entitled to make claim
24/2	Temporary possession and use of 5,038 square metres, or thereabouts, of public byway (BY525) situated to the south east of Ockham Village Green and to the north of Wilderness Cottage, in the Borough of Guildford	C Henry Bond & Company Limited 23 St. Leonards Road Bexhill-on-Sea TN40 1HH	Right of way as contained in a Transfer dated 22 January 1988 for the benefit of adjoining land
	Appears on Sheet 24	Bryan Edward Dean (as executor of Paul Richard Davies) c/o DMH Stallard LLP 1st Floor Wonersh House Old Portsmouth Road The Guildway Guilford GU3 1LR	Right of way appurtenant to Wilderness Cottage
		Bridgette Maria Hampton 1 Mount Pleasant Elm Corner Ockham Woking GU23 6PX	Right of way as contained in a Transfer dated 22 January 1988 for the benefit of adjoining land
		James Daniel Hampton 1 Mount Pleasant Elm Corner Ockham Woking GU23 6PX	Right of way as contained in a Transfer dated 22 January 1988 for the benefit of adjoining land
		Lucienne Maria Westbrook (as executor of Paul Richard Davies) c/o DMH Stallard LLP 1st Floor Wonersh House Old Portsmouth Road The Guildway Guilford GU3 1LR	Right of way appurtenant to Wilderness Cottage



(1) Number on Plan	(2) Extent, description and situation of land or right to be acquired	(3) Name and Address	(4) Description of the right for which person in adjoining column might be entitled to make claim
24/3	Temporary possession and use of 469 square metres, or thereabouts, of private road (Hatch Lane), wooded area and public bridleway (BW 16) situated to the north of Wilderness Cottage and to the east of Fellside Cottages, in the Borough of Guildford, designated as a Site of Special Scientific Interest and Open Space Appears on Sheet 24	C Henry Bond & Company Limited 23 St. Leonards Road Bexhill-on-Sea TN40 1HH	Right of way as contained in a Transfer dated 22 January 1988 for the benefit of adjoining land
		Bryan Edward Dean (as executor of Paul Richard Davies) c/o DMH Stallard LLP 1st Floor Wonersh House Old Portsmouth Road The Guildway Guilford GU3 1LR	Right of way appurtenant to Wilderness Cottage
		Bridgette Maria Hampton 1 Mount Pleasant Elm Corner Ockham Woking GU23 6PX	Right of way as contained in a Transfer dated 22 January 1988 for the benefit of adjoining land
		James Daniel Hampton 1 Mount Pleasant Elm Corner Ockham Woking GU23 6PX	Right of way as contained in a Transfer dated 22 January 1988 for the benefit of adjoining land
		Lucienne Maria Westbrook (as executor of Paul Richard Davies) c/o DMH Stallard LLP 1st Floor Wonersh House Old Portsmouth Road The Guildway Guilford GU3 1LR	Right of way appurtenant to Wilderness Cottage



(1) Number on Plan	(2) Extent, description and situation of land or right to be acquired	(3) Name and Address	(4) Description of the right for which person in adjoining column might be entitled to make claim
27/1	All interests and rights in 768 square metres, or thereabouts, of track, public footpath (FP 7) and public bridleway (BW 8) situated to the north of Buxton Wood and to the south of The Lodge, in the Borough of Guildford Appears on Sheet 27	Pedro Francisco Marrero 3 Raymead Avenue Thornton Heath CR7 7SB	Rights to the supply of water through a water pipe and to enter upon such parts of the Foxwarren Park Estate for purposes relating to the water pipe as contained in a Transfer dated 1 November 1956 for the benefit of land in registered title SY168164
28/1	No interests or rights to be acquired in 842 square metres, or thereabouts, of woodland situated to the south west of Foxwarren Park and to the north east of Buxton Wood, in the Borough of Guildford, designated as a Site of Special Scientific Interest	Ronald George Alderson Park Barn Farm Wisley Common Woking GU23 6QS	Right to connect to and use a water pipe as contained in a Transfer dated 3 December 1956 for the benefit of adjoining land
	and Common Land Appears on Sheet 28	Broadland Properties Limited 137 Scalby Road Scarborough YO12 6TB	Rights of entry relating to felling and removal of trees as contained in a Transfer dated 3 December 1956 for the benefit of unknown land
		Benjamin Ernest Ruddock Foxwarren Park Redhill Road Cobham KT11 1EG	Right to connect to and use a water pipe as contained in a Transfer dated 3 December 1956 for the benefit of adjoining land
		Unknown	Right to connect to and use the sewers drains and water pipes
		Unknown	Unknown rights as contained in a Transfer dated 3 December 1956 for the benefit of unknown land





(1) Number on Plan	(2) Extent, description and situation of land or right to be acquired	(3) Name and Address	(4) Description of the right for which person in adjoining column might be entitled to make claim
28/2	All interests and rights in 495 square metres, or thereabouts, of woodland situated to the south west of Foxwarren Park and to the north east of Buxton Wood, in the Borough of Guildford, designated as Common Land	Avia Willment c/o Paris Smith LLP 1 London Road Southampton SO15 2AE	Restrictive covenant relating to construction as contained in a Transfer dated 18 October 2001 for the benefit of registered title SY345817 Covenant to pay the appropriate percentage of any planning permission granted as contained in a Deed of Covenant dated 18 October 2001 for the benefit of registered title SY345817
	Appears on Sheet 28	Brigit Sarah Willment c/o Paris Smith LLP 1 London Road Southampton SO15 2AE	Restrictive covenant relating to construction as contained in a Transfer dated 18 October 2001 for the benefit of registered title SY345817 Covenant to pay the appropriate percentage of any planning permission granted as contained in a Deed of Covenant dated 18 October 2001 for the benefit of registered title SY345817
		James Jonas Willment c/o Paris Smith LLP 1 London Road Southampton SO15 2AE	Restrictive covenant relating to construction as contained in a Transfer dated 18 October 2001 for the benefit of registered title SY345817 Covenant to pay the appropriate percentage of any planning permission granted as contained in a Deed of Covenant dated 18 October 2001 for the benefit of registered title SY345817



PART 2B: Category 3: Part 1 Land Compensation Act 1973 (or Section 152(3) Planning Act 2008)

Name and Address

Jane Noelle Ball Cobham Veterinary Centre Limited Willow Cottage

Byfleet Road

Cobham

KT11 1DS

(in respect of Willow Cottage, Byfleet Road, Cobham, KT11 1DS)

John Ralph Ball

Cobham Veterinary Centre Limited

Willow Cottage Byfleet Road

Cobham

KT11 1DS

(in respect of Willow Cottage, Byfleet Road, Cobham, KT11 1DS)

Amy Denise Barklam

Orchard Cottage

Elm Corner

Ockham

Woking

GU23 6PX

(in respect of Orchard Cottage, Elm Corner, Ockham, Woking, GU23 6PX)

Anthony Charles Barklam

Orchard Cottage

Elm Corner

Ockham

Woking

GU23 6PX

(in respect of Orchard Cottage, Elm Corner, Ockham, Woking, GU23 6PX)

John Anthony Stanhope Batty

Inglewood

Seven Hills Road

Cobham

KT11 1EW

(in respect of Inglewood, Seven Hills Road, Cobham, KT11 1EW)



(1)

Name and Address

Lyn Mary Batty Inglewood Seven Hills Road

Cobham KT11 1EW

(in respect of Inglewood, Seven Hills Road, Cobham, KT11 1EW)

Elmbridge Borough Council

Civic Centre

High Street

Esher

KT10 9SD

(in respect of agricultural land, woodland, buildings and premises situated to the south and east of Court Close Farm and to the south and west of Pains Hill House, Cobham)

Hayley Hancock

Foxwarren Cottage

Redhill Road

Cobham

KT11 1EF

(in respect of Foxwarren Cottage and woodland situated to the south west of Silvermere Lodge and to the south east of Foxwarren Park, Cobham)

Andrew Neal Macateer

22 Knowle Park

Cobham

KT11 3AB

(in respect of land situated to the north east of Heyswood Girl Guide Camp and to the south of Feltonfleet School)

Robert David Macateer

92 Pirbright Road

London

SW18 5NA

(in respect of land situated to the north east of Heyswood Girl Guide Camp and to the south of Feltonfleet School)

Painshill Park Trust Limited

Painshill Park

Portsmouth Road

Cobham

KT11 1JE

(in respect of Painshill Park situated to the east of Feltonfleet High School and to the west of Cobham Court Farm, Cobham)



PART 3: Names and addresses of those persons whose entitlement to enjoy private easements or rights may be extinguished, suspended or interfered with

(1) Number on Plan	(2) Extent, description and situation of land or right to be acquired	(3) Name and Address	(4) Description of the right for which person in adjoining column might be entitled to make claim
1/1	All interests and rights in 7,449 square metres, or thereabouts, of public adopted highway situated to the south west of Stratford Bridge (Ripley By-Pass (A3)) and to the south east of Nutberry Fruit Farm, in the Borough of Guildford Appears on Sheet 1	Thames Water Utilities Limited Clearwater Court Vastern Road Reading RG1 8DB	Rights relating to a sewer as contained in a Deed of Exchange dated 29 October 1937
1/3	All interests and rights in 7,239 square metres, or thereabouts, of public adopted highway (Ripley By-Pass (A3)) situated to the south west of Stratford Bridge and to the east of Nutberry Fruit Farm, in the Borough of Guildford	Emmanuel Nicholas Coccolios 2 Norwood Road Effingham Leatherhead KT24 5NT	Covenant relating to fencing as contained in a Transfer dated 23 June 1977 for the benefit of adjoining land Rights reserved relating to services as contained in a Transfer dated 24 March 1961 for the benefit of adjoining land
	Appears on Sheet 1	Maria Nicholas Coccolios 2 Norwood Road Effingham Leatherhead KT24 5NT	Covenant relating to fencing as contained in a Transfer dated 23 June 1977 for the benefit of adjoining land Rights reserved relating to services as contained in a Transfer dated 24 March 1961 for the benefit of adjoining land
		Southern Gas Networks plc St. Lawrence House Station Approach Horley RH6 9HJ	Rights relating to laying, constructing, maintaining, inspecting, repairing, altering, renewing and using the pipes for carrying gas as contained in a Deed dated 27 May 1960
		Unknown	Rights reserved relating to services as contained in a Transfer dated 24 March 1961 for the benefit of adjoining land



(1) Number on Plan	(2) Extent, description and situation of land or right to be acquired	(3) Name and Address	(4) Description of the right for which person in adjoining column might be entitled to make claim
1/5	All interests and rights in 5,161 square metres, or thereabouts, of public adopted highway (Portsmouth Road (B2215)) and overhead telecommunication lines situated to the south west of Stratford Bridge and to the cast of Nutberry Fruit Form in	Emmanuel Nicholas Coccolios 2 Norwood Road Effingham Leatherhead KT24 5NT	Covenant relating to fencing as contained in a Transfer dated 23 June 1977 for the benefit of adjoining land Rights reserved relating to services as contained in a Transfer dated 24 March 1961 for the benefit of adjoining land
	to the east of Nutberry Fruit Farm, in the Borough of Guildford Appears on Sheet 1	Maria Nicholas Coccolios 2 Norwood Road Effingham Leatherhead KT24 5NT	Covenant relating to fencing as contained in a Transfer dated 23 June 1977 for the benefit of adjoining land Rights reserved relating to services as contained in a Transfer dated 24 March 1961 for the benefit of adjoining land
		Southern Gas Networks plc St. Lawrence House Station Approach Horley RH6 9HJ	Rights relating to laying, constructing, maintaining, inspecting, repairing, altering, renewing and using the pipes for carrying gas as contained in a Deed dated 27 May 1960
		Unknown	Rights reserved relating to services as contained in a Transfer dated 24 March 1961 for the benefit of adjoining land
1/6	Temporary possession and use of 56,342 square metres, or thereabouts, of agricultural land, scrubland, private tracks and overhead telecommunication lines situated to the north of Nutberry Fruit Farm and to the west of Stratford Bridge, in the Borough of Guildford Appears on Sheets 1 and 19	Unknown	In respect of a corn rent annuity



(1) Number on Plan	(2) Extent, description and situation of land or right to be acquired	(3) Name and Address	(4) Description of the right for which person in adjoining column might be entitled to make claim
1/7	All interests and rights in 3,429 square metres, or thereabouts, of roundabout and overhead telecommunication lines situated to the west of Stratford Bridge and to the north east of Nutberry Fruit Farm, in the Borough of Guildford Appears on Sheet 1	Emmanuel Nicholas Coccolios 2 Norwood Road Effingham Leatherhead KT24 5NT	Covenant relating to fencing as contained in a Transfer dated 23 June 1977 for the benefit of adjoining land Rights reserved relating to services as contained in a Transfer dated 24 March 1961 for the benefit of adjoining land
		Maria Nicholas Coccolios 2 Norwood Road Effingham Leatherhead KT24 5NT	Covenant relating to fencing as contained in a Transfer dated 23 June 1977 for the benefit of adjoining land Rights reserved relating to services as contained in a Transfer dated 24 March 1961 for the benefit of adjoining land
		Unknown	Rights reserved relating to services as contained in a Transfer dated 24 March 1961 for the benefit of adjoining land
1/8	All interests and rights in 462 square metres, or thereabouts, of roundabout under bridge carrying public adopted highway (Ripley By-Pass (A3)) situated to the south west of Stratford Bridge and to the north east of Nutberry Fruit Farm, in the Borough of Guildford Appears on Sheet 1	Emmanuel Nicholas Coccolios 2 Norwood Road Effingham Leatherhead KT24 5NT	Covenant relating to fencing as contained in a Transfer dated 23 June 1977 for the benefit of adjoining land Rights reserved relating to services as contained in a Transfer dated 24 March 1961 for the benefit of adjoining land
		Maria Nicholas Coccolios 2 Norwood Road Effingham Leatherhead KT24 5NT	Covenant relating to fencing as contained in a Transfer dated 23 June 1977 for the benefit of adjoining land Rights reserved relating to services as contained in a Transfer dated 24 March 1961 for the benefit of adjoining land
		Southern Gas Networks plc St. Lawrence House Station Approach Horley RH6 9HJ	Rights relating to laying, constructing, maintaining, inspecting, repairing, altering, renewing and using the pipes for carrying gas as contained in a Deed dated 27 May 1960
		Unknown	Rights reserved relating to services as contained in a Transfer dated 24 March 1961 for the benefit of adjoining land



Number	(2) Extent, description and situation of land or right to be acquired	(3) Name and Address	(4) Description of the right for which person in adjoining column might be entitled to make claim
1/9	All interests and rights in 6,893 square metres, or thereabouts, of public adopted highway (Ripley By-Pass (A3)) situated to the south west of Stratford Bridge and to the north east of Nutberry Fruit Farm, in the Borough of Guildford Appears on Sheet 1	Emmanuel Nicholas Coccolios 2 Norwood Road Effingham Leatherhead KT24 5NT	Covenant relating to fencing as contained in a Transfer dated 23 June 1977 for the benefit of adjoining land Rights reserved relating to services as contained in a Transfer dated 24 March 1961 for the benefit of adjoining land
		Maria Nicholas Coccolios 2 Norwood Road Effingham Leatherhead KT24 5NT	Covenant relating to fencing as contained in a Transfer dated 23 June 1977 for the benefit of adjoining land Rights reserved relating to services as contained in a Transfer dated 24 March 1961 for the benefit of adjoining land
		Southern Gas Networks plc St. Lawrence House Station Approach Horley RH6 9HJ	Rights relating to laying, constructing, maintaining, inspecting, repairing, altering, renewing and using the pipes for carrying gas as contained in a Deed dated 27 May 1960
		Unknown	Rights reserved relating to services as contained in a Transfer dated 24 March 1961 for the benefit of adjoining land
1/10	All interests and rights in 2,399 square metres, or thereabouts, of roundabout situated to the south west of Stratford Bridge and to the north east of Nutberry Fruit Farm, in the Borough of Guildford Appears on Sheet 1	Emmanuel Nicholas Coccolios 2 Norwood Road Effingham Leatherhead KT24 5NT	Covenant relating to fencing as contained in a Transfer dated 23 June 1977 for the benefit of adjoining land Rights reserved relating to services as contained in a Transfer dated 24 March 1961 for the benefit of adjoining land
		Maria Nicholas Coccolios 2 Norwood Road Effingham Leatherhead KT24 5NT	Covenant relating to fencing as contained in a Transfer dated 23 June 1977 for the benefit of adjoining land Rights reserved relating to services as contained in a Transfer dated 24 March 1961 for the benefit of adjoining land
		Southern Gas Networks plc St. Lawrence House Station Approach Horley RH6 9HJ	Rights relating to laying, constructing, maintaining, inspecting, repairing, altering, renewing and using the pipes for carrying gas as contained in a Deed dated 27 May 1960
		Unknown	Rights reserved relating to services as contained in a Transfer dated 24 March 1961 for the benefit of adjoining land



(1) Number on Plan	(2) Extent, description and situation of land or right to be acquired	(3) Name and Address	(4) Description of the right for which person in adjoining column might be entitled to make claim
1/11	All interests and rights in 990 square metres, or thereabouts, of grassland and electricity substation situated to the south west of Stratford Bridge and to the north east of Nutberry Fruit Farm, in the Borough of Guildford Appears on Sheet 1	Unknown	Unknown easements, rights and/or restrictions that may be in effect over this unregistered parcel of land
1/12	All interests and rights in 97 square metres, or thereabouts, of wooded area situated to the south west of Stratford Bridge and to the north east of Nutberry Fruit Farm, in the Borough of Guildford Appears on Sheet 1	Unknown	Unknown restrictive covenants as may have existed prior to 28 January 2009
1/13	All interests and rights in 388 square metres, or thereabouts, of agricultural land and wooded area situated to the south west of Stratford Bridge and to the north east of Nutberry Fruit Farm, in the Borough of Guildford Appears on Sheet 1	Carol Elizabeth Hughesdon 27 Abbey Mews Amesbury Salisbury SP4 7EX	Rights relating to access and drainage for the benefit of 1 and 2 Bridgefoot Cottages
	Appears on Griece 1	Felicia Donovan Fenston Morris Ockham Park Ockham Road North Ockham Woking GU23 6NQ	Rights of way relating to water, drainage, support and other rights of a similar nature as contained in a Transfer dated 12 May 1961
		South Eastern Power Networks plc Newington House 237 Southwark Bridge Road London SE1 6NP	Rights relating to electrical apparatus as contained in a Deed dated 24 March 2014



(1) Number on Plan	(2) Extent, description and situation of land or right to be acquired	(3) Name and Address	(4) Description of the right for which person in adjoining column might be entitled to make claim
1/13 (cont'd)		The Guildford Diocesan Board of Finance 20 Alan Turing Road Surrey Research Park Guildford GU2 7YF	Rights of way relating to water, drainage, support and other rights of a similar nature as contained in a Transfer dated 12 May 1961
		Unknown	Rights to lay and maintain a sewer and ancillary rights of entry as contained in a Deed of Exchange dated 29 October 1937
		Unknown	Rights of way relating to water, drainage, support and other rights of a similar nature as contained in a Transfer dated 12 May 1961
1/15	All interests and rights in 2,024 square metres, or thereabouts, of agricultural land situated to the south of Stratford Bridge and to the north east of Nutberry Fruit Farm, in the Borough of Guildford Appears on Sheet 1	Southern Gas Networks plc St. Lawrence House Station Approach Horley RH6 9HJ	Rights relating to laying, constructing, maintaining, inspecting, repairing, altering, renewing and using the pipes for carrying gas as contained in a Deed dated 16 June 1967
1/18	All interests and rights in 32,557 square metres, or thereabouts, of abandoned airfield, private tracks, stream, pond, agricultural land, public footpaths (FP 13 and FP 13a), grassland, wooded area and an advertisement sign situated to the north east of Ockham Road North (B2039) and to the south of Battleston Hill, in the Borough of Guildford Appears on Sheets 1 and 2	Secretary of State for Environment, Food and Rural Affairs Department for Environment, Food & Rural Affairs Seacole Building 2 Marsham Street London SW1P 4DF Surrey County Council c/o Head of Legal Services County Hall Penrhyn Road Kingston upon Thames KT1 2DN	Restrictive covenant relating to maintaining a boundary fence as contained in a Transfer dated 21 September 1994 for the benefit of adjoining land Restrictive covenant not to be a nuisance as contained in a Transfer dated 4 June 1984 for the benefit of registered titles SY145140 and SY441259 Rights relating to service media and drainage as contained in a Transfer dated 4 June 1984 for the benefit of registered titles SY145140 and SY441259 Covenants relating to the construction of roads as contained in an Agreement dated 17 March 1937
		Unknown	Unknown rights as contained in a Conveyance dated 23 February 1953 for the benefit of unknown land
		Unknown	Right of access and rights relating to drainage as contained in a Conveyance dated 23 February 1953 for the benefit of unknown land



(1) Number on Plan	(2) Extent, description and situation of land or right to be acquired	(3) Name and Address	(4) Description of the right for which person in adjoining column might be entitled to make claim
1/18a	Acquisition of rights over and temporary possession and use of 2,770 square metres, or thereabouts, of woodland, stream and drain situated to the north east of Ockham Road North (B2039) and to the south east of Battleston Hill, in the Borough of Guildford Appears on Sheet 1	Secretary of State for Environment, Food and Rural Affairs Department for Environment, Food & Rural Affairs Seacole Building 2 Marsham Street London SW1P 4DF	Restrictive covenant not to be a nuisance as contained in a Transfer dated 4 June 1984 for the benefit of registered titles SY145140 and SY441259 Rights relating to service media and drainage as contained in a Transfer dated 4 June 1984 for the benefit of registered titles SY145140 and SY441259
		Unknown	Right of access and rights relating to drainage as contained in a Conveyance dated 23 February 1953 for the benefit of unknown land
1/21	All interests and rights in 12 square metres, or thereabouts, of wooded area situated to the south west of Stratford Bridge and to the north east of Nutberry Fruit Farm, in the Borough of Guildford Appears on Sheet 1	Southern Gas Networks plc St. Lawrence House Station Approach Horley RH6 9HJ	Rights relating to laying, constructing, maintaining, inspecting, repairing, altering, renewing and using the pipes for carrying gas as contained in a Deed dated 16 June 1967
1/22	All interests and rights in 2,486 square metres, or thereabouts, of abandoned airfield, electricity substation, private tracks, hardstanding, stream, public footpaths (FP 13 and FP 13a), grassland and wooded area situated to the north of Ockham Road North (B2039) and to the north east of Nutberry Fruit Farm, in the Borough of Guildford Appears on Sheet 1	Secretary of State for Environment, Food and Rural Affairs Department for Environment, Food & Rural Affairs Seacole Building 2 Marsham Street London SW1P 4DF	Restrictive covenant not to be a nuisance as contained in a Transfer dated 4 June 1984 for the benefit of registered titles SY145140 and SY441259 Rights relating to service media and drainage as contained in a Transfer dated 4 June 1984 for the benefit of registered titles SY145140 and SY441259



	(2) Extent, description and situation of land or right to be acquired	(3) Name and Address	(4) Description of the right for which person in adjoining column might be entitled to make claim
1/22 (cont'd)		Southern Gas Networks plc St. Lawrence House Station Approach Horley RH6 9HJ	Rights relating to laying, constructing, maintaining, inspecting, repairing, altering, renewing and using the pipes for carrying gas as contained in a Deed dated 27 May 1960
		Surrey County Council c/o Head of Legal Services County Hall Penrhyn Road Kingston upon Thames KT1 2DN	Covenants relating to the construction of roads as contained in an Agreement dated 17 March 1937
		Unknown	Unknown rights as contained in a Conveyance dated 23 February 1953 for the benefit of unknown land
		Unknown	Right of access and rights relating to drainage as contained in a Conveyance dated 23 February 1953 for the benefit of unknown land
1/22a	No interests or rights to be acquired in 417 square metres, or thereabouts, of abandoned airfield, track, public footpaths (FP 13 and FP 13a) and wooded area situated to the north east of Stratford Bridge and to the south west of Orchard Cottage, in the Borough of Guildford Appears on Sheet 1	Unknown	Unknown rights as contained in a Conveyance dated 23 February 1953 for the benefit of unknown land
1/23	All interests and rights in 438 square metres, or thereabouts, of roundabout under bridge carrying public adopted highway (Ripley By-Pass (A3)) situated to the west of Stratford Bridge and to the north east of	Emmanuel Nicholas Coccolios 2 Norwood Road Effingham Leatherhead KT24 5NT	Covenant relating to fencing as contained in a Transfer dated 23 June 1977 for the benefit of adjoining land Rights reserved relating to services as contained in a Transfer dated 24 March 1961 for the benefit of adjoining land
	Nutberry Fruit Farm, in the Borough of Guildford Appears on Sheet 1	Maria Nicholas Coccolios 2 Norwood Road Effingham Leatherhead KT24 5NT	Covenant relating to fencing as contained in a Transfer dated 23 June 1977 for the benefit of adjoining land Rights reserved relating to services as contained in a Transfer dated 24 March 1961 for the benefit of adjoining land



(1) Number on Plan	(2) Extent, description and situation of land or right to be acquired	(3) Name and Address	(4) Description of the right for which person in adjoining column might be entitled to make claim
1/23 (cont'd)		Unknown	Rights reserved relating to services as contained in a Transfer dated 24 March 1961 for the benefit of adjoining land
1/26	All interests and rights in 7,376 square metres, or thereabouts, of public adopted highway (Ripley By-Pass (A3)) and overhead telecommunication lines situated to the west of Stratford Bridge and to	Emmanuel Nicholas Coccolios 2 Norwood Road Effingham Leatherhead KT24 5NT	Covenant relating to fencing as contained in a Transfer dated 23 June 1977 for the benefit of adjoining land Rights reserved relating to services as contained in a Transfer dated 24 March 1961 for the benefit of adjoining land
	the north east of Nutberry Fruit Farm, in the Borough of Guildford Appears on Sheet 1	Maria Nicholas Coccolios 2 Norwood Road Effingham Leatherhead KT24 5NT	Covenant relating to fencing as contained in a Transfer dated 23 June 1977 for the benefit of adjoining land Rights reserved relating to services as contained in a Transfer dated 24 March 1961 for the benefit of adjoining land
		Unknown	Rights reserved relating to services as contained in a Transfer dated 24 March 1961 for the benefit of adjoining land
1/27	All interests and rights in 1,506 square metres, or thereabouts, of wooded area and overhead telecommunication lines situated to the north west of Stratford Bridge and to the north east of Nutberry Fruit Farm, in the Borough of Guildford Appears on Sheet 1	Unknown	In respect of a corn rent annuity
1/31	Temporary possession and use of 6 square metres, or thereabouts, of public adopted highway (Mill Lane) situated to the north west of Stratford Bridge and to the north east of Nutberry Fruit Farm, in the Borough of Guildford Appears on Sheet 1	Emmanuel Nicholas Coccolios 2 Norwood Road Effingham Leatherhead KT24 5NT	Covenant relating to fencing as contained in a Transfer dated 23 June 1977 for the benefit of adjoining land Rights reserved relating to services as contained in a Transfer dated 24 March 1961 for the benefit of adjoining land
		Maria Nicholas Coccolios 2 Norwood Road Effingham Leatherhead KT24 5NT	Covenant relating to fencing as contained in a Transfer dated 23 June 1977 for the benefit of adjoining land Rights reserved relating to services as contained in a Transfer dated 24 March 1961 for the benefit of adjoining land
		Unknown	Rights reserved relating to services as contained in a Transfer dated 24 March 1961 for the benefit of adjoining land



(1) Number on Plan	(2) Extent, description and situation of land or right to be acquired	(3) Name and Address	(4) Description of the right for which person in adjoining column might be entitled to make claim
1/33	All interests and rights in 43,204 square metres, or thereabouts, of public adopted highway (Portsmouth Road (A3)) and footbridge situated to the north east of Stratford Bridge and	The Royal Horticultural Society 80 Vincent Square London SW1P 2PE	Covenant relating to planting a wild garden as contained in a Conveyance dated 25 November 1936 for the benefit of adjoining land
	to the south west of Battleston Hill, in the Borough of Guildford Appears on Sheets 1 and 2	Unknown	Unknown rights, easements, covenants and stipulations as contained in a Conveyance dated 31 January 1936 for the benefit of unknown land
		Unknown	Rights relating to a line of pipes as contained in a Deed dated 7 August 1915 for the benefit of unknown land
		Unknown	Restrictive covenant not to use the land except as gardens or for agricultural purposes as contained in a Conveyance dated 17 March 1937 for the benefit of unknown land
		Unknown	Restrictive covenant not to erect any building as contained in a Transfer dated 17 December 1959 for the benefit of adjoining land
		Unknown	Restrictive covenant not to use the land except as an open space as contained in a Conveyance dated 23 July 1954 for the benefit of adjoining land
1/40	Acquisition of rights over and temporary possession and use of 1,139 square metres, or thereabouts, of wooded area, grassed area and private track situated to the north east of Stratford Bridge and to the south west of Battleston Hill, in the Borough of Guildford	Surrey County Council c/o Head of Legal Services County Hall Penrhyn Road Kingston upon Thames KT1 2DN	Covenants relating to the construction of roads as contained in an Agreement dated 17 March 1937
	Appears on Sheets 1 and 2	Unknown	Unknown rights as contained in a Conveyance dated 23 February 1953 for the benefit of unknown land
2/1	Temporary possession and use of 59,489 square metres, or thereabouts, of abandoned airfield, hardstanding and wooded area situated to the west of Mount Pleasant Cottages and to the south of Battleston Hill, in the Borough of Guildford Appears on Sheets 2 and 23	Unknown	Unknown rights as contained in a Conveyance dated 23 February 1953 for the benefit of unknown land



(1) Number on Plan	(2) Extent, description and situation of land or right to be acquired	(3) Name and Address	(4) Description of the right for which person in adjoining column might be entitled to make claim
2/1a	Temporary possession and use of 200 square metres, or thereabouts, of abandoned airfield, grassland and wooded area situated to the north east of Stratford Bridge and to the south west of Battleston Hill, in the Borough of Guildford Appears on Sheet 2	Unknown	Unknown rights as contained in a Conveyance dated 23 February 1953 for the benefit of unknown land
2/1b	Temporary possession and use of 1,198 square metres, or thereabouts, of abandoned airfield, wooded area, grassed area and private track situated to the north east of Stratford Bridge and to the south of Battleston Hill, in the Borough of Guildford Appears on Sheet 2	Unknown	Unknown rights as contained in a Conveyance dated 23 February 1953 for the benefit of unknown land
2/2	Temporary possession and use of 2,248 square metres, or thereabouts, of abandoned airfield, public bridleway (BW 544) and hardstanding situated to the west of Mount Pleasant Cottages and to the south east of Battleston Hill, in the Borough of Guildford Appears on Sheets 2 and 23	Unknown	Unknown easements, rights and/or restrictions that may be in effect over this unregistered parcel of land
2/3	Temporary possession and use of 15,272 square metres, or thereabouts, of abandoned airfield, hardstanding, public bridleway (BW 544) and wooded area situated to the west of Mount Pleasant Cottages and to the south east of Battleston Hill, in the Borough of Guildford Appears on Sheets 2 and 23	Unknown	Unknown rights as contained in a Conveyance dated 23 February 1953 for the benefit of unknown land



(1) Number on Plan	(2) Extent, description and situation of land or right to be acquired	(3) Name and Address	(4) Description of the right for which person in adjoining column might be entitled to make claim
2/4	Temporary possession and use of 33 square metres, or thereabouts, of abandoned airfield, public bridleway (BW 544) and hardstanding situated to the north west of Mount Pleasant Cottages and to the south east of Battleston Hill, in the Borough of Guildford Appears on Sheet 2	Unknown	Unknown easements, rights and/or restrictions that may be in effect over this unregistered parcel of land
2/5a	Temporary possession and use of 13 square metres, or thereabouts, of abandoned airfield and wooded area situated to the west of Orchard Cottage and to the south of Battleston Hill, in the Borough of Guildford, designated as Common Land Appears on Sheet 2	Unknown	Unknown rights as contained in a Conveyance dated 23 February 1953 for the benefit of unknown land
2/5b	All interests and rights in 167 square metres, or thereabouts, of abandoned airfield and wooded area situated to the west of Orchard Cottage and to the south east of Battleston Hill, in the Borough of Guildford, designated as Common Land Appears on Sheet 2	Unknown	Unknown rights as contained in a Conveyance dated 23 February 1953 for the benefit of unknown land
2/5c	Temporary possession and use of 373 square metres, or thereabouts, of wooded area situated to the west of Orchard Cottage and to the south east of Battleston Hill, in the Borough of Guildford, designated as Common Land Appears on Sheet 2	Unknown	Unknown rights as contained in a Conveyance dated 23 February 1953 for the benefit of unknown land



(1) Number on Plan	(2) Extent, description and situation of land or right to be acquired	(3) Name and Address	(4) Description of the right for which person in adjoining column might be entitled to make claim
2/6	Temporary possession and use of 31 square metres, or thereabouts, of abandoned airfield and hardstanding situated to the west of Orchard Cottage and to the south east of Battleston Hill, in the Borough of Guildford Appears on Sheet 2	Unknown	Unknown easements, rights and/or restrictions that may be in effect over this unregistered parcel of land
2/21	Temporary possession and use of 54 square metres, or thereabouts, of woodland situated to the south of Battleston Hill and to the north west of Orchard Cottage, in the Borough of Guildford, designated as a registered park and garden and Common Land Appears on Sheet 2	Unknown	Restrictive covenant relating to land usage and construction as contained in a Conveyance dated 31 January 1936 for the benefit of unknown land Restrictive covenant relating to land usage as contained in a Conveyance 25 November 1936 for the benefit of unknown land
2/21a	Temporary possession and use of 12 square metres, or thereabouts, of woodland situated to the south of Battleston Hill and to the north west of Orchard Cottage, in the Borough of Guildford, designated as a registered park and garden and Common Land Appears on Sheet 2	The Royal Horticultural Society 80 Vincent Square London SW1P 2PE Unknown	Covenant relating to planting a wild garden as contained in a Conveyance dated 25 November 1936 for the benefit of adjoining land Restrictive covenant not to use the land except as an open space as contained in a Conveyance dated 31 January 1936 for the benefit of adjoining land
2/26	Temporary possession and use of 55 square metres, or thereabouts, of public adopted highway (Wisley Lane) situated to the east of Battleston Hill and to the north west of Orchard Cottage, in the Borough of Guildford Appears on Sheet 2	The Royal Horticultural Society 80 Vincent Square London SW1P 2PE	Covenant relating to planting a wild garden as contained in a Conveyance dated 25 November 1936 for the benefit of adjoining land



	(2) Extent, description and situation of land or right to be acquired	(3) Name and Address	(4) Description of the right for which person in adjoining column might be entitled to make claim
2/27	All interests and rights in 7,871 square metres, or thereabouts, of private road, public footbridge, public footpath (FP 7) and woodland situated to the east of Battleston Hill and to the north west of Orchard	South Eastern Power Networks plc Newington House 237 Southwark Bridge Road London SE1 6NP	Rights relating to electricity apparatus as contained in a Deed dated 31 July 1992
	Cottage, in the Borough of Guildford Appears on Sheets 2 and 20	Unknown	Restrictive covenant not to erect buildings as contained in a Conveyance dated 23 July 1954 for the benefit of Lovelace Settled Estate
		Unknown	Restrictive covenant relating to land usage and construction as contained in a Conveyance dated 31 January 1936 for the benefit of unknown land
		Unknown	Restrictive covenant relating to land usage as contained in a Conveyance 25 November 1936 for the benefit of unknown land
		Unknown	Right of access for the benefit of unknown land
2/27a	Temporary possession and use of 558 square metres, or thereabouts, of private road, woodland, public footpath (FP 7) and overhead telecommunications lines situated to the east of Battleston Hill and to the	South Eastern Power Networks plc Newington House 237 Southwark Bridge Road London SE1 6NP	Rights relating to electricity apparatus as contained in a Deed dated 31 July 1992
	north west of Orchard Cottage, in the Borough of Guildford Appears on Sheet 2	Unknown	Restrictive covenant not to erect buildings as contained in a Conveyance dated 23 July 1954 for the benefit of Lovelace Settled Estate
		Unknown	Restrictive covenant relating to land usage and construction as contained in a Conveyance dated 31 January 1936 for the benefit of unknown land
		Unknown	Restrictive covenant relating to land usage as contained in a Conveyance 25 November 1936 for the benefit of unknown land
		Unknown	Right of access for the benefit of unknown land



(1) Number on Plan	(2) Extent, description and situation of land or right to be acquired	(3) Name and Address	(4) Description of the right for which person in adjoining column might be entitled to make claim
2/27b	All interests and rights in 606 square metres, or thereabouts, of public footbridge and woodland situated to the east of Battleston Hill and to the	Unknown	Restrictive covenant relating to land usage and construction as contained in a Conveyance dated 31 January 1936 for the benefit of unknown land
	north west of Orchard Cottage, in the Borough of Guildford Appears on Sheet 2	Unknown	Restrictive covenant relating to land usage as contained in a Conveyance 25 November 1936 for the benefit of unknown land
2/28	Temporary possession and use of 6,424 square metres, or thereabouts, of private road, public footpath (FP 7), woodland and overhead telecommunication lines situated to the north east of Battleston Hill and to the cost of Aborsonway Cottago, in	South Eastern Power Networks plc Newington House 237 Southwark Bridge Road London SE1 6NP	Rights relating to electricity apparatus as contained in a Deed dated 31 July 1992
	the east of Aberconway Cottage, in the Borough of Guildford Appears on Sheets 2 and 20	Unknown	Restrictive covenant not to erect buildings as contained in a Conveyance dated 23 July 1954 for the benefit of Lovelace Settled Estate
		Unknown	Restrictive covenant relating to land usage and construction as contained in a Conveyance dated 31 January 1936 for the benefit of unknown land
		Unknown	Restrictive covenant relating to land usage as contained in a Conveyance 25 November 1936 for the benefit of unknown land
		Unknown	Right of access for the benefit of unknown land
2/28a	Acquisition of rights over and temporary possession and use of 380 square metres, or thereabouts, of woodland situated to the north of Battleston Hill and to the south east of Aberconway Cottage, in the Borough of Guildford	South Eastern Power Networks plc Newington House 237 Southwark Bridge Road London SE1 6NP	Rights relating to electricity apparatus as contained in a Deed dated 31 July 1992
	Appears on Sheets 2 and 20	Unknown	Restrictive covenant not to erect buildings as contained in a Conveyance dated 23 July 1954 for the benefit of Lovelace Settled Estate
		Unknown	Restrictive covenant relating to land usage and construction as contained in a Conveyance dated 31 January 1936 for the benefit of unknown land



(1) Number on Plan	(2) Extent, description and situation of land or right to be acquired	(3) Name and Address	(4) Description of the right for which person in adjoining column might be entitled to make claim
2/28a (cont'd)		Unknown	Restrictive covenant relating to land usage as contained in a Conveyance 25 November 1936 for the benefit of unknown land
		Unknown	Right of access for the benefit of unknown land
2/28b	Temporary possession and use of 458 square metres, or thereabouts, of woodland situated to the north of Battleston Hill and to the south east of Aberconway Cottage, in the Borough of Guildford	South Eastern Power Networks plc Newington House 237 Southwark Bridge Road London SE1 6NP	Rights relating to electricity apparatus as contained in a Deed dated 31 July 1992
	Appears on Sheets 2 and 20	Unknown	Restrictive covenant not to erect buildings as contained in a Conveyance dated 23 July 1954 for the benefit of Lovelace Settled Estate
		Unknown	Restrictive covenant relating to land usage and construction as contained in a Conveyance dated 31 January 1936 for the benefit of unknown land
		Unknown	Restrictive covenant relating to land usage as contained in a Conveyance 25 November 1936 for the benefit of unknown land
2/28c	Acquisition of rights over and temporary possession and use of 536 square metres, or thereabouts, of woodland and public footpath (FP 7) situated to the north of Battleston Hill and to the south east of Aberconway	South Eastern Power Networks plc Newington House 237 Southwark Bridge Road London SE1 6NP	Rights relating to electricity apparatus as contained in a Deed dated 31 July 1992
	Cottage, in the Borough of Guildford Appears on Sheets 2 and 20	Unknown	Restrictive covenant not to erect buildings as contained in a Conveyance dated 23 July 1954 for the benefit of Lovelace Settled Estate
		Unknown	Restrictive covenant relating to land usage and construction as contained in a Conveyance dated 31 January 1936 for the benefit of unknown land
		Unknown	Restrictive covenant relating to land usage as contained in a Conveyance 25 November 1936 for the benefit of unknown land
		Unknown	Right of access for the benefit of unknown land



(1) Number on Plan	(2) Extent, description and situation of land or right to be acquired	(3) Name and Address	(4) Description of the right for which person in adjoining column might be entitled to make claim
2/29	All interests and rights in 373 square metres, or thereabouts, of woodland and public bridleway (BW 8) situated to the north of Battleston Hill and to the south east of Aberconway House, in the Borough of Guildford, designated as a Site of Special Scientific Interest and Common Land Appears on Sheets 2 and 20	Unknown	In respect of a corn rent annuity
2/32	Temporary possession and use of 3 square metres, or thereabouts, of public adopted highway (Wisley Lane) situated to the east of Battleston Hill and to the north west of Ockham Village Green, in the Borough of Guildford Appears on Sheet 2	Unknown	In respect of a corn rent annuity
2/33	Temporary possession and use of 249 square metres, or thereabouts, of woodland situated to the east of Battleston Hill and to the north west of Ockham Village Green, in the Borough of Guildford, designated as a Site of Special Scientific Interest and Common Land Appears on Sheets 2 and 3	Unknown	In respect of a corn rent annuity
2/35	All interest and rights in 4,614 square metres, or thereabouts, of public adopted highway (Portsmouth Road (A3)), telecommunications mast, electricity substation, public footpath (FP 9) and shelter situated to the north of Orchard Cottage and to the east of Battleston Hill, in the Borough of Guildford, designated as a Site of Special Scientific Interest and Common Land Appears on Sheets 2 and 3	Unknown	In respect of a corn rent annuity



(1) Number on Plan	(2) Extent, description and situation of land or right to be acquired	(3) Name and Address	(4) Description of the right for which person in adjoining column might be entitled to make claim
2/36	Acquisition of rights over and temporary possession and use of 6,908 square metres, or thereabouts, of woodland, public footpath (FP 9), public bridleway (BW 8) and overhead telecommunication lines situated to the to the north east of Battleston Hill and to the north of Ockham Village Green, in the Borough of Guildford, designated as a Site of Special Scientific Interest and Common Land Appears on Sheets 2, 3 and 20	Unknown	In respect of a corn rent annuity
2/38	All interests and rights in 15,122 square metres, or thereabouts, of public adopted highway (Portsmouth Road (A3)), public footpath (FP 9) and drain situated to the east of Battleston Hill and to the north west of Ockham Village Green, in the Borough of Guildford Appears on Sheets 2 and 3	Unknown	In respect of a corn rent annuity
3/3	Temporary possession and use of 277 square metres, or thereabouts, of woodland situated to the north west of Ockham Village Green and to the south west of Bolder Mere, in the Borough of Guildford, designated as a Site of Special Scientific Interest and Common Land Appears on Sheet 3	Unknown	In respect of a corn rent annuity
3/3a	Acquisition of rights over and temporary possession and use of 13 square metres, or thereabouts, of woodland situated to the north west of Ockham Village Green and to the west of Bolder Mere, in the Borough of Guildford, designated as a Site of Special Scientific Interest and Common Land Appears on Sheet 3	Unknown	In respect of a corn rent annuity



(1) Number on Plan	(2) Extent, description and situation of land or right to be acquired	(3) Name and Address	(4) Description of the right for which person in adjoining column might be entitled to make claim
3/3b	Acquisition of rights over and temporary possession and use of 44 square metres, or thereabouts, of woodland situated to the north west of Ockham Village Green and to the west of Bolder Mere, in the Borough of Guildford, designated as a Site of Special Scientific Interest and Common Land Appears on Sheet 3	Unknown	In respect of a corn rent annuity
3/3c	Temporary possession and use of 65 square metres, or thereabouts, of woodland situated to the east of Battleston Hill and to the north west of Ockham Village Green, in the Borough of Guildford, designated as a Site of Special Scientific Interest and Common Land Appears on Sheet 3	Unknown	In respect of a corn rent annuity
3/3d	Acquisition of rights over and temporary possession and use of 43 square metres, or thereabouts, of woodland situated to the north of Ockham Village Green and to the south west of Hut Hill Cottage, in the Borough of Guildford, designated as a Site of Special Scientific Interest and Common Land Appears on Sheet 3	Unknown	In respect of a corn rent annuity
3/7	Temporary possession and use of 1,353 square metres, or thereabouts, of woodland situated to the north west of Ockham Village Green and to the south west of Bolder Mere, in the Borough of Guildford, designated as a Site of Special Scientific Interest and Common Land Appears on Sheet 3	Unknown	In respect of a corn rent annuity



(1) Number on Plan	(2) Extent, description and situation of land or right to be acquired	(3) Name and Address	(4) Description of the right for which person in adjoining column might be entitled to make claim
3/8	All interests and rights in 551 square metres, or thereabouts, of grassland, woodland and public footpath (FP 9) situated to the north west of Ockham Village Green and to the west of Bolder Mere, in the Borough of Guildford, designated as a Site of Special Scientific Interest and Common Land Appears on Sheet 3	Unknown	In respect of a corn rent annuity
3/9	Acquisition of rights over and temporary possession and use of 44,615 square metres, or thereabouts, of woodland, public footpath (FP 9), drains and private track situated to the north west of Ockham Village Green and to the south west of Hut Hill Cottage, in the Borough of Guildford, designated as a Site of Special Scientific Interest and Common Land Appears on Sheets 3 and 20	Unknown	In respect of a corn rent annuity
3/10	All interests and rights in 13,447 square metres, or thereabouts, of public adopted highway (Portsmouth Road (A3)) and woodland situated to the north of Ockham Village Green and to the west of Bolder Mere, in the Borough of Guildford Appears on Sheets 3 and 4	Unknown	Unknown rights, easements, covenants and stipulations as contained in a Conveyance dated 31 January 1936 for the benefit of unknown land
3/11	All interests and rights in 858 square metres, or thereabouts, of woodland situated to the north west of Ockham Village Green and to the south west of Bolder Mere, in the Borough of Guildford, designated as a Site of Special Scientific Interest and Open Space Appears on Sheet 3	Unknown	Unknown rights, easements, covenants and stipulations as contained in a Conveyance dated 31 January 1936 for the benefit of unknown land



(1) Number on Plan	(2) Extent, description and situation of land or right to be acquired	(3) Name and Address	(4) Description of the right for which person in adjoining column might be entitled to make claim
3/15	All interests and rights in 122 square metres, or thereabouts, of woodland situated to the north of Ockham Village Green and to the south west of Bolder Mere, in the Borough of Guildford Appears on Sheet 3	Unknown	Unknown rights, easements, covenants and stipulations as contained in a Conveyance dated 31 January 1936 for the benefit of unknown land
3/22	All interests and rights in 644 square metres, or thereabouts, of wooded area, lake (Bolder Mere) and public footpath (FP 14) situated to the south west of Hut Hill and to the north east of Ockham Village Green, in the Borough of Guildford, designated as a Site of Special Scientific Interest and Open Space Appears on Sheets 3 and 4	Unknown	Unknown rights, easements, covenants and stipulations as contained in a Conveyance dated 31 January 1936 for the benefit of unknown land
3/23	All interests and rights in 5,309 square metres, or thereabouts, of woodland situated to the south west of Hut Hill Cottage and to the north west of Bolder Mere, in the Borough of Guildford, designated as a Site of Special Scientific Interest and Common Land Appears on Sheets 3 and 4	South Eastern Power Networks plc Newington House 237 Southwark Bridge Road London SE1 6NP	Rights relating to electrical apparatus as contained in a Deed dated 15 March 1979 Restrictive covenant not to create an accessway or to erect buildings as contained in a Conveyance dated 31 January 1936 for the benefit of unknown land
3/24	Temporary possession and use of 483 square metres, or thereabouts, of woodland and public footpath (FP 9) situated to the west of Bolder Mere and to the north of Ockham Village Green, in the Borough of Guildford, designated as a Site of Special Scientific Interest and Common Land Appears on Sheet 3	Unknown	In respect of a corn rent annuity



(1) Number	(2) Extent, description and situation	(3) Name and Address	(4) Description of the right for which person in adjoining column might be entitled to make claim
on Plan	of land or right to be acquired		
3/26a	Acquisition of rights over and temporary possession and use of 61 square metres, or thereabouts, of woodland situated to the west of Bolder Mere and to the north of Ockham Village Green, in the Borough of Guildford, designated as a Site of Special Scientific Interest and Common Land Appears on Sheet 3	Unknown	In respect of a corn rent annuity
3/31	Acquisition of rights over and temporary possession and use of 13,411 square metres, or thereabouts, of woodland, scrubland, track, footbridge, public bridleway (BW 8) and public footpath (FP 4) situated to the east of Orchard Cottage and to the west of Hut Hill Cottage, in the Borough of Guildford, designated as a Site of Special Scientific Interest and Common Land Appears on Sheets 3, 4, 11, 20, 21 and 22	Unknown	In respect of a corn rent annuity
3/32	Acquisition of rights over and temporary possession and use of 1,456 square metres, or thereabouts, of woodland situated to the north west of Bolder Mere and to the south of Hut Hill Cottage, in the Borough of Guildford, designated as a Site of Special Scientific Interest and Common Land Appears on Sheets 3 and 4	South Eastern Power Networks plc Newington House 237 Southwark Bridge Road London SE1 6NP Unknown	Rights relating to electrical apparatus as contained in a Deed dated 15 March 1979 Restrictive covenant not to create an accessway or to erect buildings as contained in a Conveyance dated 31 January 1936 for the benefit of unknown land
3/33	Temporary possession and use of 1,240 square metres, or thereabouts, of woodland situated to the north west of Bolder Mere and to the south west of Hut Hill Cottage, in the Borough of Guildford, designated as a Site of Special Scientific Interest and Common Land Appears on Sheets 3 and 4	South Eastern Power Networks plc Newington House 237 Southwark Bridge Road London SE1 6NP	Rights relating to electrical apparatus as contained in a Deed dated 15 March 1979 Restrictive covenant not to create an accessway or to erect buildings as contained in a Conveyance dated 31 January 1936 for the benefit of unknown land



(1)	(2)	(3)	(4)
Number on Plan	Extent, description and situation of land or right to be acquired	Name and Address	Description of the right for which person in adjoining column might be entitled to make claim
3/34	Temporary possession and use of 117 square metres, or thereabouts, of woodland situated to the north west of Bolder Mere and to the south west of Hut Hill Cottage, in the Borough of Guildford, designated as a Site of Special Scientific Interest and Common Land Appears on Sheets 3 and 4	South Eastern Power Networks plc Newington House 237 Southwark Bridge Road London SE1 6NP	Rights relating to electrical apparatus as contained in a Deed dated 15 March 1979 Restrictive covenant not to create an accessway or to erect buildings as contained in a Conveyance dated 31 January 1936 for the benefit of unknown land
3/37	Acquisition of rights over and temporary possession and use of 43 square metres, or thereabouts, of woodland situated to the west of Bolder Mere and to the north of Ockham Village Green, in the Borough of Guildford, designated as a Site of Special Scientific Interest and Common Land Appears on Sheet 3	South Eastern Power Networks plc Newington House 237 Southwark Bridge Road London SE1 6NP	Rights relating to electrical apparatus as contained in a Deed dated 15 March 1979
3/37a	Temporary possession and use of 32 square metres, or thereabouts, of woodland situated to the west of Bolder Mere and to the north of Ockham Village Green, in the Borough of Guildford, designated as a Site of Special Scientific Interest and Common Land Appears on Sheet 3	South Eastern Power Networks plc Newington House 237 Southwark Bridge Road London SE1 6NP	Rights relating to electrical apparatus as contained in a Deed dated 15 March 1979



(1)	(2)	(3)	(4)
Number on Plan	Extent, description and situation of land or right to be acquired	Name and Address	Description of the right for which person in adjoining column might be entitled to make claim
4/1a	All interests and rights in 14,902 square metres, or thereabouts, of public adopted highway (Portsmouth Road (A3)), wooded area and footbridge carrying public footpath (FP 17) situated to the east of Hut Hill and to the west of Currie's Clump, in	Surrey County Council c/o Head of Legal Services County Hall Penrhyn Road Kingston upon Thames KT1 2DN	Covenant relating to fencing as contained in a Transfer dated 7 November 1975 for the benefit of adjoining land
	the Borough of Guildford Appears on Sheet 4	Unknown	Unknown rights, easements, covenants and stipulations as contained in a Conveyance dated 31 January 1936 for the benefit of unknown land
		Unknown	Restrictive covenant not to create an accessway or to erect buildings as contained in a Conveyance dated 31 January 1936 for the benefit of unknown land
4/3a	Temporary possession and use of 98 square metres, or thereabouts, of wooded area situated to the south east of Hut Hill Cottage and to the south west of Currie's Clump, in the Borough of Guildford, designated as a Site of Special Scientific Interest and Common Land Appears on Sheet 4	Unknown	In respect of a corn rent annuity
4/3c	Acquisition of rights over and temporary possession and use of 747 square metres, or thereabouts, of wooded area situated to the south of Hut Hill Cottage and to the north west of Bolder Mere, in the Borough of	South Eastern Power Networks plc Newington House 237 Southwark Bridge Road London SE1 6NP	Rights relating to electrical apparatus as contained in a Deed dated 15 March 1979
	Guildford, designated as a Site of Special Scientific Interest and Common Land Appears on Sheet 4	Unknown	Restrictive covenant not to create an accessway or to erect buildings as contained in a Conveyance dated 31 January 1936 for the benefit of unknown land



	(2) Extent, description and situation of land or right to be acquired	(3) Name and Address	(4) Description of the right for which person in adjoining column might be entitled to make claim
4/3d	Acquisition of rights over and temporary possession and use of 69 square metres, or thereabouts, of woodland situated to the south west of Hut Hill Cottage and to the north west of Bolder Mere, in the Borough of Guildford, designated as a Site of Special Scientific Interest and Common Land Appears on Sheet 4	South Eastern Power Networks plc Newington House 237 Southwark Bridge Road London SE1 6NP Unknown	Rights relating to electrical apparatus as contained in a Deed dated 15 March 1979 Restrictive covenant not to create an accessway or to erect buildings as contained in a Conveyance dated 31 January 1936 for the benefit of unknown land
4/4b	Acquisition of rights over and temporary possession and use of 44 square metres, or thereabouts, of woodland situated to the south west of Hut Hill Cottage and to the north west of Bolder Mere, in the Borough of Guildford, designated as a Site of Special Scientific Interest and Common Land Appears on Sheet 4	South Eastern Power Networks plc Newington House 237 Southwark Bridge Road London SE1 6NP Unknown	Rights relating to electrical apparatus as contained in a Deed dated 15 March 1979 Restrictive covenant not to create an accessway or to erect buildings as contained in a Conveyance dated 31 January 1936 for the benefit of unknown land
4/4c	Temporary possession and use of 477 square metres, or thereabouts, of woodland situated to the south west of Hut Hill Cottage and to the north west of Bolder Mere, in the Borough of Guildford, designated as a Site of Special Scientific Interest and Common Land Appears on Sheet 4	South Eastern Power Networks plc Newington House 237 Southwark Bridge Road London SE1 6NP	Rights relating to electrical apparatus as contained in a Deed dated 15 March 1979 Restrictive covenant not to create an accessway or to erect buildings as contained in a Conveyance dated 31 January 1936 for the benefit of unknown land
4/6	All interests and rights in 522 square metres, or thereabouts, of woodland situated to the south east of Hut Hill Cottage and to the north of Bolder Mere, in the Borough of Guildford, designated as a Site of Special Scientific Interest and Open Space Appears on Sheet 4	Unknown	Unknown rights, easements, covenants and stipulations as contained in a Conveyance dated 31 January 1936 for the benefit of unknown land



	(2) Extent, description and situation of land or right to be acquired	(3) Name and Address	(4) Description of the right for which person in adjoining column might be entitled to make claim
4/9	All interests and rights in 138 square metres, or thereabouts, of woodland situated to the south east of Hut Hill Cottage and to the south west of Currie's Clump, in the Borough of Guildford, designated as a Site of Special Scientific Interest and Common Land Appears on Sheet 4	Unknown	In respect of a corn rent annuity
4/10	Acquisition of rights over and temporary possession and use of 221 square metres, or thereabouts, of woodland situated to the south east of Hut Hill and to the south west of Currie's Clump, in the Borough of Guildford, designated as a Site of Special Scientific Interest and Common Land Appears on Sheet 4	Unknown	In respect of a corn rent annuity
4/23	Acquisition of rights over and temporary possession and use of 2,395 square metres, or thereabouts, of woodland, path and car park situated to the west of Currie's Clump and the east of Hut Hill, in the Borough of Guildford, designated as a Site of Special Scientific Interest and Open Space Appears on Sheet 4	Ockham Bites Limited Ockham Bites Old Lane Cobham KT11 1NA	Right of access
4/24	Temporary possession and use of 2,237 square metres, or thereabouts, of woodland, paths and car park situated to the south west of Currie's Clump and to the east of Hut Hill, in the Borough of Guildford, designated as Open Space Appears on Sheet 4	Ockham Bites Limited Ockham Bites Old Lane Cobham KT11 1NA	Right of access



(1) Number on Plan	(2) Extent, description and situation of land or right to be acquired	(3) Name and Address	(4) Description of the right for which person in adjoining column might be entitled to make claim
4/29	All interests and rights in 12,703 square metres, or thereabouts, of public adopted highway (Portsmouth Road (A3)) and footbridge carrying public footpath (FP 17) situated to the south east of Cockcrow Hill and to the north of Currie's Clump, in the Borough of Guildford Appears on Sheets 4 and 5	Unknown	Unknown rights, easements, covenants and stipulations as contained in a Conveyance dated 31 January 1936 for the benefit of unknown land
4/40	Temporary possession and use of 697 square metres, or thereabouts, of wooded area, private track and paths situated to the north east of Hut Hill Cottage and to the west of Currie's Clump, in the Borough of Guildford, designated as a Site of Special Scientific Interest and Common Land Appears on Sheet 4	Ronald George Alderson Park Barn Farm Wisley Common Woking GU23 6QS Unknown	Right of way as contained in a Deed dated 22 December 1964 for the benefit of registered title SY176150 Right of way as contained in a Deed dated 29 March 1990 for the benefit of registered title SY176150 In respect of a corn rent annuity
4/40a	Temporary possession and use of 301 square metres, or thereabouts, of path and wooded area situated to the north east of Hut Hill Cottage and to the west of Currie's Clump, in the Borough of Guildford, designated as a Site of Special Scientific Interest and Common Land Appears on Sheet 4	Unknown	In respect of a corn rent annuity
4/43a	Acquisition of rights over and temporary possession and use of 200 square metres, or thereabouts, of woodland situated to the south east of Hut Hill Cottage and to the west of Currie's Clump, in the Borough of Guildford, designated as a Site of Special Scientific Interest and Common Land Appears on Sheet 4	Unknown	In respect of a corn rent annuity



(1) Number on Plan	(2) Extent, description and situation of land or right to be acquired	(3) Name and Address	(4) Description of the right for which person in adjoining column might be entitled to make claim
4/45a	Acquisition of rights over and temporary possession and use of 34 square metres, or thereabouts, of wooded area situated to the east of Hut Hill Cottage and to the west of Currie's Clump, in the Borough of Guildford, designated as a Site of Special Scientific Interest and Common Land Appears on Sheet 4	Unknown	In respect of a corn rent annuity
4/46b	Temporary possession and use of 54 square metres, or thereabouts, of woodland, track and public footpath (FP 10) situated to the east of Hut Hill Cottage and to the west of Currie's Clump, in the Borough of Guildford, designated as a Site of Special Scientific Interest and Common Land Appears on Sheet 4	Unknown	In respect of a corn rent annuity
4/47	Acquisition of rights over and temporary possession and use of 511 square metres, or thereabouts, of path and wooded area situated to the north east of Hut Hill Cottage and to the west of Currie's Clump, in the Borough of Guildford, designated as a Site of Special Scientific Interest and Common Land Appears on Sheet 4	Ronald George Alderson Park Barn Farm Wisley Common Woking GU23 6QS Unknown	Right of way as contained in a Deed dated 22 December 1964 for the benefit of registered title SY176150 In respect of a corn rent annuity
4/47b	Acquisition of rights over and temporary possession and use of 49 square metres, or thereabouts, of wooded area situated to the east of Hut Hill Cottage and to the west of Currie's Clump, in the Borough of Guildford, designated as a Site of Special Scientific Interest and Common Land Appears on Sheet 4	Unknown	In respect of a corn rent annuity



(1) Number on Plan	(2) Extent, description and situation of land or right to be acquired	(3) Name and Address	(4) Description of the right for which person in adjoining column might be entitled to make claim
4/48	Temporary possession and use of 996 square metres, or thereabouts, of woodland situated to the east of Hut Hill Cottage and to the west of Currie's Clump, in the Borough of Guildford, designated as a Site of Special Scientific Interest and Common Land Appears on Sheet 4	Unknown	In respect of a corn rent annuity
4/48a	Acquisition of rights over and temporary possession and use of 224 square metres, or thereabouts, of private track, woodland and public footpath (FP 10) situated to the east of Hut Hill Cottage and to the west of Currie's Clump, in the Borough of Guildford, designated as a Site of Special Scientific Interest and Common Land Appears on Sheet 4	Unknown	In respect of a corn rent annuity
4/48b	Temporary possession and use of 925 square metres, or thereabouts, of woodland, track and public footpath (FP 10) situated to the east of Hut Hill Cottage and to the west of Currie's Clump, in the Borough of Guildford, designated as a Site of Special Scientific Interest and Common Land Appears on Sheet 4	Unknown	In respect of a corn rent annuity
4/51	Acquisition of rights over and temporary possession and use of 2,983 square metres, or thereabouts, of track, wooded area and public footpath (FP 10) situated to the north east of Hut Hill Cottage and to the south west of Cockcrow Hill, in the Borough of Guildford, designated as a Site of Special Scientific Interest and Common Land Appears on Sheets 4, 12 and 21	Ronald George Alderson Park Barn Farm Wisley Common Woking GU23 6QS Unknown	Right of way as contained in a Deed dated 22 December 1964 for the benefit of registered title SY176150 Right of way as contained in a Deed dated 29 March 1990 for the benefit of registered title SY176150 In respect of a corn rent annuity



	(2) Extent, description and situation of land or right to be acquired	(3) Name and Address	(4) Description of the right for which person in adjoining column might be entitled to make claim
4/51a	Acquisition of rights over and temporary possession and use of 496 square metres, or thereabouts, of track, wooded area and public footpath (FP 10) situated to the east of Hut Hill Cottage and to the west of Currie's Clump, in the Borough of Guildford, designated as a Site of Special Scientific Interest and Common Land Appears on Sheet 4	Unknown	In respect of a corn rent annuity
4/52	Acquisition of rights over and temporary possession and use of 16,126 square metres, or thereabouts, of woodland and path situated to the north east of Hut Hill Cottage and to the north west of Currie's Clump, in the Borough of Guildford, designated as a Site of Special Scientific Interest and Common Land Appears on Sheets 4 and 21	Unknown	In respect of a corn rent annuity
4/52a	Temporary possession and use of 1,331 square metres, or thereabouts, of private track and woodland situated to the north east of Hut Hill Cottage and to the north west of Currie's Clump, in the Borough of Guildford, designated as a Site of Special Scientific Interest and Common Land Appears on Sheet 4, 5, 12 and 21	Ronald George Alderson Park Barn Farm Wisley Common Woking GU23 6QS Southern Gas Networks plc St. Lawrence House Station Approach Horley RH6 9HJ	Right of way as contained in a Deed dated 29 March 1990 for the benefit of registered title SY176150 Rights relating to laying and maintaining a gas main pipe as contained in a Deed dated 28 April 1980
		Unknown	In respect of a corn rent annuity



(1) Number on Plan	(2) Extent, description and situation of land or right to be acquired	(3) Name and Address	(4) Description of the right for which person in adjoining column might be entitled to make claim
4/54	Acquisition of rights over and temporary possession and use of 2,557 square metres, or thereabouts, of woodland, path and private track situated to the north east of Hut Hill Cottage and to the south west of Cockcrow Hill, in the Borough of Guildford, designated as a Site of Special Scientific Interest and Common Land Appears on Sheet 4	Ronald George Alderson Park Barn Farm Wisley Common Woking GU23 6QS Unknown	Right of way as contained in a Deed dated 29 March 1990 for the benefit of registered title SY176150 In respect of a corn rent annuity
4/57	Temporary possession and use of 755 square metres, or thereabouts, of woodland and path situated to the north east of Hut Hill Cottage and to the west of Currie's Clump, in the Borough of Guildford, designated as a Site of Special Scientific Interest and Common Land Appears on Sheet 4	Ronald George Alderson Park Barn Farm Wisley Common Woking GU23 6QS Unknown	Right of way as contained in a Deed dated 22 December 1964 for the benefit of registered title SY176150 In respect of a corn rent annuity
4/69	Temporary possession and use of 2,018 square metres, or thereabouts, of car park, wooded area and logging compound situated to the north east of Hut Hill Cottage and to the north west of Currie's Clump, in the Borough of Guildford, designated as a Site of Special Scientific Interest and Common Land Appears on Sheets 4 and 21	Ronald George Alderson Park Barn Farm Wisley Common Woking GU23 6QS Unknown	Right of way as contained in a Deed dated 29 March 1990 for the benefit of registered title SY176150 In respect of a corn rent annuity
4/72	Acquisition of rights over and temporary possession and use of 4,416 square metres, or thereabouts, of private tracks, car park, woodland and logging compound situated to the north east of Hut Hill Cottage and to the south west of Cockcrow Hill, in the Borough of Guildford, designated as a Site of Special Scientific Interest and Common Land Appears on Sheets 4 and 21	Ronald George Alderson Park Barn Farm Wisley Common Woking GU23 6QS Unknown	Right of way as contained in a Deed dated 29 March 1990 for the benefit of registered title SY176150 In respect of a corn rent annuity



(1) Number on Plan	(2) Extent, description and situation of land or right to be acquired	(3) Name and Address	(4) Description of the right for which person in adjoining column might be entitled to make claim
4/74	Temporary possession and use of 41 square metres, or thereabouts, of woodland and track situated to the north east of Hut Hill Cottage and to the south west of Cockcrow Hill, in the Borough of Guildford, designated as a Site of Special Scientific Interest and Common Land Appears on Sheet 4	Unknown	In respect of a corn rent annuity
5/12	Temporary possession and use of 1,620 square metres, or thereabouts, of wooded area and overhead electricity distribution lines situated to the north of Cockcrow Hill and to the north west of Sandpit Hill, in the Borough of Guildford, designated as a Site of Special Scientific Interest and Common Land Appears on Sheets 5 and 12	Unknown	In respect of a corn rent annuity
5/12a	Acquisition of rights over and temporary possession and use of 83 square metres, or thereabouts, of woodland and overhead electricity distribution lines situated to the north east of Cockcrow Hill and to the south west of Redhill Bottom, in the Borough of Guildford, designated as a Site of Special Scientific Interest and Common Land Appears on Sheet 5	Unknown	In respect of a corn rent annuity
5/12b	Acquisition of rights over and temporary possession and use of 27 square metres, or thereabouts, of woodland and overhead electricity distribution lines situated to the north east of Cockcrow Hill and to the south west of Redhill Bottom, in the Borough of Guildford, designated as a Site of Special Scientific Interest and Common Land Appears on Sheet 5	Unknown	In respect of a corn rent annuity



(1) Number on Plan	(2) Extent, description and situation of land or right to be acquired	(3) Name and Address	(4) Description of the right for which person in adjoining column might be entitled to make claim
5/12c	Acquisition of rights over and temporary possession and use of 2,693 square metres, or thereabouts, of woodland and overhead electricity distribution lines situated to the north of Cockcrow Hill and to the south west of Clearmount Bridge, in the Borough of Guildford, designated as a Site of Special Scientific Interest and Common Land Appears on Sheets 5 and 12	Southern Gas Networks plc St. Lawrence House Station Approach Horley RH6 9HJ	Rights relating to laying and maintaining a gas main pipe as contained in a Deed dated 28 April 1980 In respect of a corn rent annuity
5/14	All interests and rights in 6,545 square metres, or thereabouts, of woodland, drain and overhead electricity distribution lines situated to the north west of Cockcrow Hill and to the north east of Birchmere Scout Camp Site, in the Borough of Guildford, designated as a Site of Special Scientific Interest and Common Land Appears on Sheets 5 and 12	Southern Gas Networks plc St. Lawrence House Station Approach Horley RH6 9HJ	Rights relating to laying and maintaining a gas main pipe as contained in a Deed dated 28 April 1980 In respect of a corn rent annuity
5/15	All interests and rights in 5,968 square metres, or thereabouts, of motorway (London Orbital Motorway (M25)) and roundabout under bridge carrying public adopted highway (Portsmouth Road (A3)) situated to the south west of Redhill Bottom and to the north of Sandpit Hill, in the Borough of Guildford Appears on Sheet 5	Unknown	Unknown rights, easements, covenants and stipulations as contained in a Conveyance dated 31 January 1936 for the benefit of unknown land



(1) Number on Plan	(2) Extent, description and situation of land or right to be acquired	(3) Name and Address	(4) Description of the right for which person in adjoining column might be entitled to make claim
5/18a	No interests or rights to be acquired in 43,195 square metres, or thereabouts, of motorway (London Orbital Motorway (M25)) under bridge carrying track and public bridleway (BW 8) situated to the north of Birchmere Scout Campsite and to the south of Clearmount, in the Borough of Guildford which remains as Historic Common Land Appears on Sheets 5 and 12	Broadland Properties Limited 137 Scalby Road Scarborough YO12 6TB	Right of entry relating to felling and removal of trees as contained in a Transfer dated 3 December 1956 for the benefit of unknown land
		Unknown	Rights relating to light and air as contained in a Transfer dated 3 December 1956 for the benefit of unknown land
5/19	All interests and rights in 13,281 square metres, or thereabouts, of woodland and paths situated to the south east of Clearmount and to the north of Cockcrow Hill, in the Borough of Guildford, designated as a Site of Special Scientific Interest and Common Land Appears on Sheets 5 and 12	Southern Gas Networks plc St. Lawrence House Station Approach Horley RH6 9HJ Unknown	Rights relating to laying and maintaining a gas main pipe as contained in a Deed dated 28 April 1980 In respect of a corn rent annuity
5/21	Acquisition of rights over and temporary possession and use of 4,320 square metres, or thereabouts, of paths, woodland and public footpath (FP 11) situated to the north of Cockcrow Hill and to the south east	Southern Gas Networks plc St. Lawrence House Station Approach Horley RH6 9HJ	Rights relating to laying and maintaining a gas main pipe as contained in a Deed dated 28 April 1980
	of Clearmount, in the Borough of Guildford, designated as a Site of Special Scientific Interest and Common Land	Unknown	Right to connect to and use the sewers drains and water pipes
	Appears on Sheets 5 and 12	Unknown	Unknown rights as contained in a Transfer dated 3 December 1956 for the benefit of unknown land
		Unknown	In respect of a corn rent annuity



(1) Number on Plan	(2) Extent, description and situation of land or right to be acquired	(3) Name and Address	(4) Description of the right for which person in adjoining column might be entitled to make claim
5/21a	Acquisition of rights over and temporary possession and use of 1,767 square metres, or thereabouts, of woodland and paths situated to the north of Cockcrow Hill and to the south east of Clearmount, in the Borough of Guildford, designated as a Site of Special Scientific Interest	Southern Gas Networks plc St. Lawrence House Station Approach Horley RH6 9HJ	Rights relating to laying and maintaining a gas main pipe as contained in a Deed dated 28 April 1980 In respect of a corn rent annuity
	and Common Land Appears on Sheets 5 and 12		
5/22	Temporary possession and use of 886 square metres, or thereabouts, of woodland situated to the north east of Cockcrow Hill and to the north west of Redhill Bottom, in the Borough of Guildford, designated as a Site of Special Scientific Interest and Common Land Appears on Sheet 5	Unknown	In respect of a corn rent annuity
5/26	All interests and rights in 21,826 square metres, or thereabouts, of public adopted highway (Portsmouth Road (A3)), public bridleway (BW 12) and wooded area situated to the north east of Cockcrow Hill and to the north west of Redhill Bottom, in the Borough of Guildford Appears on Sheets 5 and 6	Unknown	Unknown rights, easements, covenants and stipulations as contained in a Conveyance dated 31 January 1936 for the benefit of unknown land
5/26a	All interest and rights in 33 square metres, or thereabouts, of woodland and drain situated to the north east of Cockcrow Hill and to the north west of Redhill Bottom, in the Borough of Guildford, designated as a Site of Special Scientific Interest and Open Space Appears on Sheet 5	Unknown	Unknown rights, easements, covenants and stipulations as contained in a Conveyance dated 31 January 1936 for the benefit of unknown land



(1) Number on Plan	(2) Extent, description and situation of land or right to be acquired	(3) Name and Address	(4) Description of the right for which person in adjoining column might be entitled to make claim
5/28	No interests or rights to be acquired in 8,671 square metres, or thereabouts, of paths, woodland and public footpaths (FP 11 and FP 12) situated to the south of Foxwarren Park and to the north Cockcrow Hill, in the Borough of Guildford, designated as a Site of Special Scientific Interest and Common Land Appears on Sheets 5, 6, 12 and 28	Benjamin Ernest Ruddock Foxwarren Park Redhill Road Cobham KT11 1EG	Rights relating to water pipes as contained in an Agreement dated 12 January 1910 for the benefit of Foxwarren Estate Rights relating to free passage of gas and to inspect, maintain and repair gas apparatus as contained in Deed of Grant dated 18 February 1987 for the benefit of Foxwarren Park
		Carol Mary Ruddock Foxwarren Park Redhill Road Cobham KT11 1EG	Rights relating to water pipes as contained in an Agreement dated 12 January 1910 for the benefit of Foxwarren Estate Rights relating to free passage of gas and to inspect, maintain and repair gas apparatus as contained in Deed of Grant dated 18 February 1987 for the benefit of Foxwarren Park
		Southern Gas Networks plc St. Lawrence House Station Approach Horley RH6 9HJ	Rights relating to laying and maintaining a gas main pipe as contained in a Deed dated 28 April 1980
		Unknown	In respect of a corn rent annuity
6/5	Temporary possession and use of 2,976 square metres, or thereabouts, of woodland and path situated to the south of Foxwarren Cottage and to the west of Red Hill, in the Borough of Guildford, designated as a Site of Special Scientific Interest and	Southern Gas Networks plc St. Lawrence House Station Approach Horley RH6 9HJ	Rights relating to laying and maintaining a gas main pipe as contained in a Deed dated 28 April 1980
	Common Land Appears on Sheet 6	Unknown	In respect of a corn rent annuity
6/6	All interests and rights in 8,347 square metres, or thereabouts, of former public adopted highway (Portsmouth Road (A3)), private road, paths, woodland and overhead electricity distribution lines situated to the east of Foxwarren Cottage and to the north of The Gothic Tower, in the Borough of Elmbridge Appears on Sheet 6	Unknown	Unknown easements, rights and/or restrictions that may be in effect over this unregistered parcel of land



(1) Number on Plan	(2) Extent, description and situation of land or right to be acquired	(3) Name and Address	(4) Description of the right for which person in adjoining column might be entitled to make claim
6/6a	All interests and rights in 1,116 square metres, or thereabouts, of former public adopted highway (Portsmouth Road (A3)), paths and woodland situated to the to the south of Foxwarren Cottage and to the north of Oak Pollard, in the Borough of Guildford, designated as a Site of Special Scientific Interest Appears on Sheet 6	Unknown	Unknown easements, rights and/or restrictions that may be in effect over this unregistered parcel of land
6/6b	All interests and rights in 121 square metres, or thereabouts, of former public adopted highway (Portsmouth Road (A3)), public footpath (FP 11) and woodland situated to the south of Foxwarren Cottage and to the north of Oak Pollard, in the Borough of Guildford Appears on Sheet 6	Unknown	Unknown easements, rights and/or restrictions that may be in effect over this unregistered parcel of land
6/6c	No interests or rights to be acquired in 1,180 square metres, or thereabouts, of former public adopted highway (Portsmouth Road (A3)), path and woodland situated to the south of Foxwarren Cottage and to the north of Oak Pollard, in the Borough of Guildford which remains as Historic Common Land Appears on Sheet 6	Unknown	Unknown easements, rights and/or restrictions that may be in effect over this unregistered parcel of land
6/7	All interests and rights in 442 square metres, or thereabouts, of woodland situated to the south of Foxwarren Cottage and to the north east of Red Hill, in the Borough of Guildford, designated as a Site of Special Scientific Interest and Common Land Appears on Sheet 6	Unknown	In respect of a corn rent annuity



(1) Number on Plan	(2) Extent, description and situation of land or right to be acquired	(3) Name and Address	(4) Description of the right for which person in adjoining column might be entitled to make claim
6/18	Temporary possession and use of 72 square metres, or thereabouts, of private track and wooded area situated to the north of The Gothic Tower and to the east of Foxwarren Cottage, in the Borough of Elmbridge, designated as a registered park and garden	Jane Barraclough Round House Pains Hill Portsmouth Road Cobham KT11 1DL	Covenant to maintain a boundary fence as contained in a Conveyance dated 15 October 1951 for the benefit of Pains Hill House and The Round House
	Appears on Sheet 6	Pearl Edith Brown Fox House 6 Pains Hill House Pains Hill Portsmouth Road Cobham KT11 1DL	Covenant to maintain a boundary fence as contained in a Conveyance dated 15 October 1951 for the benefit of Pains Hill House and The Round House
		Robert James Brown 23 Meadow Way Chigwell IG7 6LR	Covenant to maintain a boundary fence as contained in a Conveyance dated 15 October 1951 for the benefit of Pains Hill House and The Round House
		Highways England Company Limited Bridge House 1 Walnut Tree Close Guildford GU1 4LZ	Rights relating to drainage of water as contained in an Agreement dated 31 March 1933 for the benefit of Portsmouth Road (A3)
		Karuna Frances Lawrence 5 Pains Hill House Pains Hill Portsmouth Road Cobham KT11 1DL	Covenant to maintain a boundary fence as contained in a Conveyance dated 15 October 1951 for the benefit of Pains Hill House and The Round House
		Roger Andrew Lawrence 5 Pains Hill House Pains Hill Portsmouth Road Cobham KT11 1DL	Covenant to maintain a boundary fence as contained in a Conveyance dated 15 October 1951 for the benefit of Pains Hill House and The Round House



(1) Number on Plan	(2) Extent, description and situation of land or right to be acquired	(3) Name and Address	(4) Description of the right for which person in adjoining column might be entitled to make claim
6/18 (cont'd)		Andrew James Lloyd-Eley 2 Pains Hill House Pains Hill Portsmouth Road Cobham KT11 1DL	Covenant to maintain a boundary fence as contained in a Conveyance dated 15 October 1951 for the benefit of Pains Hill House and The Round House
		Lesley Lloyd-Eley 2 Pains Hill House Pains Hill Portsmouth Road Cobham KT11 1DL	Covenant to maintain a boundary fence as contained in a Conveyance dated 15 October 1951 for the benefit of Pains Hill House and The Round House
		Gustav Sameul Mauer 3 Pains Hill House Pains Hill Portsmouth Road Cobham KT11 1DL	Covenant to maintain a boundary fence as contained in a Conveyance dated 15 October 1951 for the benefit of Pains Hill House and The Round House
		National Grid Electricity Transmission plc Grand Buildings 1-3 Strand London WC2N 5EH	Rights relating to erection of towers and lines as contained in a Deed dated 30 November 1931
		Painshill Park Trust Limited Painshill Park Portsmouth Road Cobham KT11 1JE	Covenant to maintain a boundary fence as contained in a Conveyance dated 15 October 1951 for the benefit of Pains Hill House and The Round House
		Brigitte Agnes Tiller 4 Pains Hill House Pains Hill Portsmouth Road Cobham KT11 1DL	Covenant to maintain a boundary fence as contained in a Conveyance dated 15 October 1951 for the benefit of Pains Hill House and The Round House



(1) Number on Plan	(2) Extent, description and situation of land or right to be acquired	(3) Name and Address	(4) Description of the right for which person in adjoining column might be entitled to make claim
6/18 (cont'd)		Paul John Tiller 4 Pains Hill House Pains Hill Portsmouth Road Cobham KT11 1DL	Covenant to maintain a boundary fence as contained in a Conveyance dated 15 October 1951 for the benefit of Pains Hill House and The Round House
		Peter John Edward Trew 1 Pains Hill House Pains Hill Portsmouth Road Cobham KT11 1DL	Covenant to maintain a boundary fence as contained in a Conveyance dated 15 October 1951 for the benefit of Pains Hill House and The Round House
		Unknown (as executor to the estate of David Henderson Barraclough)	Covenant to maintain a boundary fence as contained in a Conveyance dated 15 October 1951 for the benefit of Pains Hill House and The Round House
		Diana Andreea Varbanescu 3 Pains Hill House Pains Hill Portsmouth Road Cobham KT11 1DL	Covenant to maintain a boundary fence as contained in a Conveyance dated 15 October 1951 for the benefit of Pains Hill House and The Round House
6/18a	All interests and rights in 28 square metres, or thereabouts, of private track and wooded area situated to the north of The Gothic Tower and to the east of Foxwarren Cottage, in the Borough of Elmbridge, designated as a registered park and garden Appears on Sheet 6	Jane Barraclough Round House Pains Hill Portsmouth Road Cobham KT11 1DL	Covenant to maintain a boundary fence as contained in a Conveyance dated 15 October 1951 for the benefit of Pains Hill House and The Round House
	Appears on Sileer o	Pearl Edith Brown Fox House 6 Pains Hill House Pains Hill Portsmouth Road Cobham KT11 1DL	Covenant to maintain a boundary fence as contained in a Conveyance dated 15 October 1951 for the benefit of Pains Hill House and The Round House



(1) Number on Plan	(2) Extent, description and situation of land or right to be acquired	(3) Name and Address	(4) Description of the right for which person in adjoining column might be entitled to make claim
6/18a (cont'd)		Robert James Brown 23 Meadow Way Chigwell IG7 6LR	Covenant to maintain a boundary fence as contained in a Conveyance dated 15 October 1951 for the benefit of Pains Hill House and The Round House
		Highways England Company Limited Bridge House 1 Walnut Tree Close Guildford GU1 4LZ	Rights relating to drainage of water as contained in an Agreement dated 31 March 1933 for the benefit of Portsmouth Road (A3)
		Karuna Frances Lawrence 5 Pains Hill House Pains Hill Portsmouth Road Cobham KT11 1DL	Covenant to maintain a boundary fence as contained in a Conveyance dated 15 October 1951 for the benefit of Pains Hill House and The Round House
		Roger Andrew Lawrence 5 Pains Hill House Pains Hill Portsmouth Road Cobham KT11 1DL	Covenant to maintain a boundary fence as contained in a Conveyance dated 15 October 1951 for the benefit of Pains Hill House and The Round House
		Andrew James Lloyd-Eley 2 Pains Hill House Pains Hill Portsmouth Road Cobham KT11 1DL	Covenant to maintain a boundary fence as contained in a Conveyance dated 15 October 1951 for the benefit of Pains Hill House and The Round House
		Lesley Lloyd-Eley 2 Pains Hill House Pains Hill Portsmouth Road Cobham KT11 1DL	Covenant to maintain a boundary fence as contained in a Conveyance dated 15 October 1951 for the benefit of Pains Hill House and The Round House



(1) Number on Plan	(2) Extent, description and situation of land or right to be acquired	(3) Name and Address	(4) Description of the right for which person in adjoining column might be entitled to make claim
6/18a (cont'd)		Gustav Sameul Mauer 3 Pains Hill House Pains Hill Portsmouth Road Cobham KT11 1DL	Covenant to maintain a boundary fence as contained in a Conveyance dated 15 October 1951 for the benefit of Pains Hill House and The Round House
		Painshill Park Trust Limited Painshill Park Portsmouth Road Cobham KT11 1JE	Covenant to maintain a boundary fence as contained in a Conveyance dated 15 October 1951 for the benefit of Pains Hill House and The Round House
		Brigitte Agnes Tiller 4 Pains Hill House Pains Hill Portsmouth Road Cobham KT11 1DL	Covenant to maintain a boundary fence as contained in a Conveyance dated 15 October 1951 for the benefit of Pains Hill House and The Round House
		Paul John Tiller 4 Pains Hill House Pains Hill Portsmouth Road Cobham KT11 1DL	Covenant to maintain a boundary fence as contained in a Conveyance dated 15 October 1951 for the benefit of Pains Hill House and The Round House
		Peter John Edward Trew 1 Pains Hill House Pains Hill Portsmouth Road Cobham KT11 1DL	Covenant to maintain a boundary fence as contained in a Conveyance dated 15 October 1951 for the benefit of Pains Hill House and The Round House



(1) Number on Plan	(2) Extent, description and situation of land or right to be acquired	(3) Name and Address	(4) Description of the right for which person in adjoining column might be entitled to make claim
6/18a (cont'd)		Unknown (as executor to the estate of David Henderson Barraclough)	Covenant to maintain a boundary fence as contained in a Conveyance dated 15 October 1951 for the benefit of Pains Hill House and The Round House
		Diana Andreea Varbanescu 3 Pains Hill House Pains Hill Portsmouth Road Cobham KT11 1DL	Covenant to maintain a boundary fence as contained in a Conveyance dated 15 October 1951 for the benefit of Pains Hill House and The Round House
6/21	All interests and rights in 471 square metres, or thereabouts, of wooded area situated to the south of Long Orchard Farm and to the north east of The Gothic Tower, in the Borough of Elmbridge, designated as a registered park and garden	Jane Barraclough Round House Pains Hill Portsmouth Road Cobham KT11 1DL	Covenant to maintain a boundary fence as contained in a Conveyance dated 15 October 1951 for the benefit of Pains Hill House and The Round House
	Appears on Sheet 6	Pearl Edith Brown Fox House 6 Pains Hill House Pains Hill Portsmouth Road Cobham KT11 1DL	Covenant to maintain a boundary fence as contained in a Conveyance dated 15 October 1951 for the benefit of Pains Hill House and The Round House
		Robert James Brown 23 Meadow Way Chigwell IG7 6LR	Covenant to maintain a boundary fence as contained in a Conveyance dated 15 October 1951 for the benefit of Pains Hill House and The Round House
		Highways England Company Limited Bridge House 1 Walnut Tree Close Guildford GU1 4LZ	Rights relating to drainage of water as contained in an Agreement dated 31 March 1933 for the benefit of Portsmouth Road (A3)



(1) Number on Plan	(2) Extent, description and situation of land or right to be acquired	(3) Name and Address	(4) Description of the right for which person in adjoining column might be entitled to make claim
6/21 (cont'd)		Karuna Frances Lawrence 5 Pains Hill House Pains Hill Portsmouth Road Cobham KT11 1DL	Covenant to maintain a boundary fence as contained in a Conveyance dated 15 October 1951 for the benefit of Pains Hill House and The Round House
		Roger Andrew Lawrence 5 Pains Hill House Pains Hill Portsmouth Road Cobham KT11 1DL	Covenant to maintain a boundary fence as contained in a Conveyance dated 15 October 1951 for the benefit of Pains Hill House and The Round House
		Andrew James Lloyd-Eley 2 Pains Hill House Pains Hill Portsmouth Road Cobham KT11 1DL	Covenant to maintain a boundary fence as contained in a Conveyance dated 15 October 1951 for the benefit of Pains Hill House and The Round House
		Lesley Lloyd-Eley 2 Pains Hill House Pains Hill Portsmouth Road Cobham KT11 1DL	Covenant to maintain a boundary fence as contained in a Conveyance dated 15 October 1951 for the benefit of Pains Hill House and The Round House
		Gustav Sameul Mauer 3 Pains Hill House Pains Hill Portsmouth Road Cobham KT11 1DL	Covenant to maintain a boundary fence as contained in a Conveyance dated 15 October 1951 for the benefit of Pains Hill House and The Round House
		Painshill Park Trust Limited Painshill Park Portsmouth Road Cobham KT11 1JE	Covenant to maintain a boundary fence as contained in a Conveyance dated 15 October 1951 for the benefit of Pains Hill House and The Round House



(1) Number on Plan	(2) Extent, description and situation of land or right to be acquired	(3) Name and Address	(4) Description of the right for which person in adjoining column might be entitled to make claim
6/21 (cont'd)		Brigitte Agnes Tiller 4 Pains Hill House Pains Hill Portsmouth Road Cobham KT11 1DL	Covenant to maintain a boundary fence as contained in a Conveyance dated 15 October 1951 for the benefit of Pains Hill House and The Round House
		Paul John Tiller 4 Pains Hill House Pains Hill Portsmouth Road Cobham KT11 1DL	Covenant to maintain a boundary fence as contained in a Conveyance dated 15 October 1951 for the benefit of Pains Hill House and The Round House
		Peter John Edward Trew 1 Pains Hill House Pains Hill Portsmouth Road Cobham KT11 1DL	Covenant to maintain a boundary fence as contained in a Conveyance dated 15 October 1951 for the benefit of Pains Hill House and The Round House
		Unknown (as executor to the estate of David Henderson Barraclough)	Covenant to maintain a boundary fence as contained in a Conveyance dated 15 October 1951 for the benefit of Pains Hill House and The Round House
		Diana Andreea Varbanescu 3 Pains Hill House Pains Hill Portsmouth Road Cobham KT11 1DL	Covenant to maintain a boundary fence as contained in a Conveyance dated 15 October 1951 for the benefit of Pains Hill House and The Round House



(1) Number on Plan	(2) Extent, description and situation of land or right to be acquired	(3) Name and Address	(4) Description of the right for which person in adjoining column might be entitled to make claim
6/21a	Temporary possession and use of 177 square metres, or thereabouts, of wooded area situated to the south of Long Orchard Farm and to the north east of The Gothic Tower, in the Borough of Elmbridge, designated as a registered park and garden Appears on Sheet 6	Jane Barraclough Round House Pains Hill Portsmouth Road Cobham KT11 1DL	Covenant to maintain a boundary fence as contained in a Conveyance dated 15 October 1951 for the benefit of Pains Hill House and The Round House
	7,440	Pearl Edith Brown Fox House 6 Pains Hill House Pains Hill Portsmouth Road Cobham KT11 1DL	Covenant to maintain a boundary fence as contained in a Conveyance dated 15 October 1951 for the benefit of Pains Hill House and The Round House
		Robert James Brown 23 Meadow Way Chigwell IG7 6LR	Covenant to maintain a boundary fence as contained in a Conveyance dated 15 October 1951 for the benefit of Pains Hill House and The Round House
		Highways England Company Limited Bridge House 1 Walnut Tree Close Guildford GU1 4LZ	Rights relating to drainage of water as contained in an Agreement dated 31 March 1933 for the benefit of Portsmouth Road (A3)
		Karuna Frances Lawrence 5 Pains Hill House Pains Hill Portsmouth Road Cobham KT11 1DL	Covenant to maintain a boundary fence as contained in a Conveyance dated 15 October 1951 for the benefit of Pains Hill House and The Round House
		Roger Andrew Lawrence 5 Pains Hill House Pains Hill Portsmouth Road Cobham KT11 1DL	Covenant to maintain a boundary fence as contained in a Conveyance dated 15 October 1951 for the benefit of Pains Hill House and The Round House



(1) Number on Plan	(2) Extent, description and situation of land or right to be acquired	(3) Name and Address	(4) Description of the right for which person in adjoining column might be entitled to make claim
6/21a (cont'd)		Andrew James Lloyd-Eley 2 Pains Hill House Pains Hill Portsmouth Road Cobham KT11 1DL	Covenant to maintain a boundary fence as contained in a Conveyance dated 15 October 1951 for the benefit of Pains Hill House and The Round House
		Lesley Lloyd-Eley 2 Pains Hill House Pains Hill Portsmouth Road Cobham KT11 1DL	Covenant to maintain a boundary fence as contained in a Conveyance dated 15 October 1951 for the benefit of Pains Hill House and The Round House
		Gustav Sameul Mauer 3 Pains Hill House Pains Hill Portsmouth Road Cobham KT11 1DL	Covenant to maintain a boundary fence as contained in a Conveyance dated 15 October 1951 for the benefit of Pains Hill House and The Round House
		Painshill Park Trust Limited Painshill Park Portsmouth Road Cobham KT11 1JE	Covenant to maintain a boundary fence as contained in a Conveyance dated 15 October 1951 for the benefit of Pains Hill House and The Round House
		Brigitte Agnes Tiller 4 Pains Hill House Pains Hill Portsmouth Road Cobham KT11 1DL	Covenant to maintain a boundary fence as contained in a Conveyance dated 15 October 1951 for the benefit of Pains Hill House and The Round House
		Paul John Tiller 4 Pains Hill House Pains Hill Portsmouth Road Cobham KT11 1DL	Covenant to maintain a boundary fence as contained in a Conveyance dated 15 October 1951 for the benefit of Pains Hill House and The Round House



(1) Number on Plan	(2) Extent, description and situation of land or right to be acquired	(3) Name and Address	(4) Description of the right for which person in adjoining column might be entitled to make claim
6/21a (cont'd)		Peter John Edward Trew 1 Pains Hill House Pains Hill Portsmouth Road Cobham KT11 1DL	Covenant to maintain a boundary fence as contained in a Conveyance dated 15 October 1951 for the benefit of Pains Hill House and The Round House
		Unknown (as executor to the estate of David Henderson Barraclough)	Covenant to maintain a boundary fence as contained in a Conveyance dated 15 October 1951 for the benefit of Pains Hill House and The Round House
		Diana Andreea Varbanescu 3 Pains Hill House Pains Hill Portsmouth Road Cobham KT11 1DL	Covenant to maintain a boundary fence as contained in a Conveyance dated 15 October 1951 for the benefit of Pains Hill House and The Round House
6/21b	Temporary possession and use of 9 square metres, or thereabouts, of wooded area situated to the south of Long Orchard Farm and to the north east of The Gothic Tower, in the Borough of Elmbridge, designated as a registered park and garden Appears on Sheet 6	Jane Barraclough Round House Pains Hill Portsmouth Road Cobham KT11 1DL	Covenant to maintain a boundary fence as contained in a Conveyance dated 15 October 1951 for the benefit of Pains Hill House and The Round House
	Appears on Sneet 6	Pearl Edith Brown Fox House 6 Pains Hill House Pains Hill Portsmouth Road Cobham KT11 1DL	Covenant to maintain a boundary fence as contained in a Conveyance dated 15 October 1951 for the benefit of Pains Hill House and The Round House
		Robert James Brown 23 Meadow Way Chigwell IG7 6LR	Covenant to maintain a boundary fence as contained in a Conveyance dated 15 October 1951 for the benefit of Pains Hill House and The Round House



(1) Number on Plan	(2) Extent, description and situation of land or right to be acquired	(3) Name and Address	(4) Description of the right for which person in adjoining column might be entitled to make claim
6/21b (cont'd)		Highways England Company Limited Bridge House 1 Walnut Tree Close Guildford GU1 4LZ	Rights relating to drainage of water as contained in an Agreement dated 31 March 1933 for the benefit of Portsmouth Road (A3)
		Karuna Frances Lawrence 5 Pains Hill House Pains Hill Portsmouth Road Cobham KT11 1DL	Covenant to maintain a boundary fence as contained in a Conveyance dated 15 October 1951 for the benefit of Pains Hill House and The Round House
		Roger Andrew Lawrence 5 Pains Hill House Pains Hill Portsmouth Road Cobham KT11 1DL	Covenant to maintain a boundary fence as contained in a Conveyance dated 15 October 1951 for the benefit of Pains Hill House and The Round House
		Andrew James Lloyd-Eley 2 Pains Hill House Pains Hill Portsmouth Road Cobham KT11 1DL	Covenant to maintain a boundary fence as contained in a Conveyance dated 15 October 1951 for the benefit of Pains Hill House and The Round House
		Lesley Lloyd-Eley 2 Pains Hill House Pains Hill Portsmouth Road Cobham KT11 1DL	Covenant to maintain a boundary fence as contained in a Conveyance dated 15 October 1951 for the benefit of Pains Hill House and The Round House
		Gustav Sameul Mauer 3 Pains Hill House Pains Hill Portsmouth Road Cobham KT11 1DL	Covenant to maintain a boundary fence as contained in a Conveyance dated 15 October 1951 for the benefit of Pains Hill House and The Round House



(1) Number on Plan	(2) Extent, description and situation of land or right to be acquired	(3) Name and Address	(4) Description of the right for which person in adjoining column might be entitled to make claim
6/21b (cont'd)		Painshill Park Trust Limited Painshill Park Portsmouth Road Cobham KT11 1JE	Covenant to maintain a boundary fence as contained in a Conveyance dated 15 October 1951 for the benefit of Pains Hill House and The Round House
		Brigitte Agnes Tiller 4 Pains Hill House Pains Hill Portsmouth Road Cobham KT11 1DL	Covenant to maintain a boundary fence as contained in a Conveyance dated 15 October 1951 for the benefit of Pains Hill House and The Round House
		Paul John Tiller 4 Pains Hill House Pains Hill Portsmouth Road Cobham KT11 1DL	Covenant to maintain a boundary fence as contained in a Conveyance dated 15 October 1951 for the benefit of Pains Hill House and The Round House
		Peter John Edward Trew 1 Pains Hill House Pains Hill Portsmouth Road Cobham KT11 1DL	Covenant to maintain a boundary fence as contained in a Conveyance dated 15 October 1951 for the benefit of Pains Hill House and The Round House
		Unknown (as executor to the estate of David Henderson Barraclough)	Covenant to maintain a boundary fence as contained in a Conveyance dated 15 October 1951 for the benefit of Pains Hill House and The Round House
		Diana Andreea Varbanescu 3 Pains Hill House Pains Hill Portsmouth Road Cobham KT11 1DL	Covenant to maintain a boundary fence as contained in a Conveyance dated 15 October 1951 for the benefit of Pains Hill House and The Round House



(1) Number on Plan	(2) Extent, description and situation of land or right to be acquired	(3) Name and Address	(4) Description of the right for which person in adjoining column might be entitled to make claim
6/22a	All interests and rights in 10,948 square metres, or thereabouts, of public adopted highway (Portsmouth Road (A3)), private accessway and wooded area situated to the east of Silvermere Lodge and to the west of Tower Hill, in the Borough of Elmbridge Appears on Sheet 6	National Grid Electricity Transmission plc Grand Buildings 1-3 Strand London WC2N 5EH	Rights relating to erection of towers and lines as contained in a Deed dated 30 November 1931
6/22b	Temporary possession and use of 126 square metres, or thereabouts, of wooded area situated to the east of Silvermere Lodge and to the west of Tower Hill, in the Borough of Elmbridge Appears on Sheet 6	National Grid Electricity Transmission plc Grand Buildings 1-3 Strand London WC2N 5EH	Rights relating to erection of towers and lines as contained in a Deed dated 30 November 1931
6/23	All interests and rights in 2,720 square metres, or thereabouts, of grassland, private accessway and overhead electricity distribution lines situated to the south east of Long Orchard Farm and to the north of Court Close Farm, in the Borough of Elmbridge, designated as a registered park and garden Appears on Sheets 6 and 7	Unknown	Unknown easements, rights and/or restrictions that may be in effect over this unregistered parcel of land
6/23a	Acquisition of rights over and temporary possession and use of 703 square metres, or thereabouts, of grassland, private accessway and overhead electricity distribution lines situated to the south east of Long Orchard Farm and to the north west of Court Close Farm, in the Borough of Elmbridge, designated as a registered park and garden Appears on Sheet 6	Unknown	Unknown easements, rights and/or restrictions that may be in effect over this unregistered parcel of land



(1) Number on Plan	(2) Extent, description and situation of land or right to be acquired	(3) Name and Address	(4) Description of the right for which person in adjoining column might be entitled to make claim
6/24	All interests and rights in 467 square metres, or thereabouts, of woodland and overhead electricity distribution lines situated to the north east of Silvermere Lodge and to the north west of Court Close Farm, in the Borough of Elmbridge Appears on Sheet 6	National Grid Electricity Transmission plc Grand Buildings 1-3 Strand London WC2N 5EH South Eastern Power Networks plc Newington House	Restrictive covenant to not construct a dwelling house or building within 5.3 metres of the electrical apparatus as contained in a Deed of Grant dated 11 July 2007 Right to erect, retain, use, maintain, repair, inspect and remove electrical apparatus as contained in a Deed dated 11 July 2007 Restrictive covenant to not construct a dwelling house or building within 5.3 metres of the electrical apparatus as contained in a Deed of Grant dated 20 July 2007
		237 Southwark Bridge Road London SE1 6NP	
6/25	All interests and rights in 4,840 square metres, or thereabouts, of woodland, private accessways, overhead electricity distribution lines and overhead telecommunication lines situated to the north of Court Close Farm and to the south west of Long Orchard Farm, in the Borough of Elmbridge Appears on Sheets 6 and 7	Susan Price Clock House Silvermere Farm Estate Byfleet Road Cobham KT11 1DZ	Right of way reserved as contained in a Conveyance dated 26 April 1948 for the benefit of adjoining land
		Southern Gas Networks plc St. Lawrence House Station Approach Horley RH6 9HJ	Rights granted relating to a gas pipe as contained in a Deed dated 2 February 1989
		Alexander Dudley Stewart-Clark Flat 15 Ivory House Clove Hitch Quay London SW11 3TN	Rights granted relating to a water pipe as contained in a Deed dated 26 May 1971 for the benefit of land at Silvermere Lodge



	Book of Maleranic			
(1) Number on Plan	(2) Extent, description and situation of land or right to be acquired	(3) Name and Address	(4) Description of the right for which person in adjoining column might be entitled to make claim	
7/1	All interests and rights in 4,849 square metres, or thereabouts, of wooded area, private accessways and overhead electricity distribution lines situated to the south of Seven Hills Hotel and to the west of New Farm House, in the Borough of	Agnes Patricia Engelen Court Close Farm Portsmouth Road Cobham KT11 1EN	Right of access as contained in a Conveyance dated 27 July 1949 for the benefit of Court Close Farm	
	Elmbridge, designated as a registered park and garden Appears on Sheet 7	Andrew Neal Macateer 22 Knowle Park Cobham KT11 3AB	Covenant to erect and maintain fencing as contained in a Conveyance dated 27 July 1949 for the benefit of adjoining land	
		Robert David Macateer 92 Pirbright Road London SW18 5NA	Covenant to erect and maintain fencing as contained in a Conveyance dated 27 July 1949 for the benefit of adjoining land	
		Southern Gas Networks plc St. Lawrence House Station Approach Horley RH6 9HJ	Right of access and right to construct and maintain a new access road as contained in a Deed dated 10 April 2013	
		Unknown	Covenant to erect and maintain fencing as contained in a Conveyance dated 27 July 1949 for the benefit of adjoining land	



(1) Number on Plan	(2) Extent, description and situation of land or right to be acquired	(3) Name and Address	(4) Description of the right for which person in adjoining column might be entitled to make claim
7/2	All interests and rights in 2,319 square metres, or thereabouts, of private accessways and wooded area situated to the south of Seven Hills Hotel and to the west of New Farm House, in the Borough of Elmbridge, designated as a registered park and	Elmbridge Borough Council Civic Centre High Street Esher KT10 9SD	Rights granted relating to a water pipe as contained in a Deed dated 13 May 1955 for the benefit of adjoining land
	designated as a registered park and garden Appears on Sheet 7	Agnes Patricia Engelen Court Close Farm Portsmouth Road Cobham KT11 1EN	Right of access as contained in a Conveyance dated 27 July 1949 for the benefit of Court Close Farm
		Painshill Park Trust Limited Painshill Park Portsmouth Road Cobham KT11 1JE	Rights granted relating to a water pipe as contained in a Deed dated 13 May 1955 for the benefit of adjoining land
		Southern Gas Networks plc St. Lawrence House Station Approach Horley RH6 9HJ	Right of access and right to construct and maintain a new access road as contained in a Deed dated 10 April 2013
		Unknown	Rights granted relating to a water pipe as contained in a Deed dated 13 May 1955 for the benefit of adjoining land
7/3	All interests and rights in 7,578 square metres, or thereabouts, of public adopted highway (Portsmouth Road (A3)) situated to the north of Heyswood Girl Guide Camp and to the south east of Long Orchard Farm, in the Borough of Elmbridge	Elmbridge Borough Council Civic Centre High Street Esher KT10 9SD	Rights granted relating to a water pipe as contained in a Deed dated 13 May 1955 for the benefit of adjoining land
	Appears on Sheet 7	Painshill Park Trust Limited Painshill Park Portsmouth Road Cobham KT11 1JE	Rights granted relating to a water pipe as contained in a Deed dated 13 May 1955 for the benefit of adjoining land



(1) Number on Plan	(2) Extent, description and situation of land or right to be acquired	(3) Name and Address	(4) Description of the right for which person in adjoining column might be entitled to make claim
7/3 (cont'd)		The Guide Association Trust Corporation 17-19 Buckingham Palace Road London SW1W 0PT	Rights granted relating to a water pipe as contained in a Deed dated 13 May 1955 for the benefit of adjoining land
		Unknown	Rights granted relating to a water pipe as contained in a Deed dated 13 May 1955 for the benefit of adjoining land
7/4	All interests and rights in 4,612 square metres, or thereabouts, of private accessway, hardstanding, electric charging station and electricity substation situated to the east of Long Orchard Farm and to the north of Heyswood Girl Guide Camp,	Euro Garages Limited Waterside Head Office Haslingden Road Guide Blackburn BB1 2FA	Restrictive covenant to not use the premises as a betting office, an amusement park or in connection with gaming, for any political or campaigning purposes or for any sale by auction; and not to use the premises for the sale or consumption of alcohol as contained in a Lease dated 18 October 2019 for the benefit of title number SY615752
	in the Borough of Elmbridge Appears on Sheet 7	Unknown	Right of entry relating to service media as contained in a Conveyance dated 1 February 1991 for the benefit of unknown land
		Unknown	Rights relating to service media as contained in a Conveyance dated 1 February 1991 for the benefit of unknown land
7/6	Temporary possession and use of 19,294 square metres, or thereabouts, of woodland, grassland, buildings, car park, premises, overhead telecommunication lines and overhead electricity distribution lines situated to the north of Heyswood Girl Guide Camp and to	Euro Garages Limited Waterside Head Office Haslingden Road Guide Blackburn BB1 2FA	Restrictive covenant to not use the premises as a betting office, an amusement park or in connection with gaming, for any political or campaigning purposes or for any sale by auction; and not to use the premises for the sale or consumption of alcohol as contained in a Lease dated 18 October 2019 for the benefit of title number SY615752
	the east of Long Orchard Farm, in the Borough of Elmbridge Appears on Sheet 7	Unknown	Right of entry relating to service media as contained in a Conveyance dated 1 February 1991 for the benefit of unknown land
		Unknown	Rights relating to service media as contained in a Conveyance dated 1 February 1991 for the benefit of unknown land



	BOOK OF Reference			
(1) Number on Plan	(2) Extent, description and situation of land or right to be acquired	(3) Name and Address	(4) Description of the right for which person in adjoining column might be entitled to make claim	
7/7	All interests and rights in 491 square metres, or thereabouts, of wooded area situated to the south of Seven Hills Hotel and to the north east of Heyswood Girl Guide Camp, in the Borough of Elmbridge, designated as a registered park and garden Appears on Sheet 7	Andrew Neal Macateer 22 Knowle Park Cobham KT11 3AB Robert David Macateer 92 Pirbright Road London SW18 5NA	Covenant to erect and maintain fencing as contained in a Conveyance dated 27 July 1949 for the benefit of adjoining land Covenant to erect and maintain fencing as contained in a Conveyance dated 27 July 1949 for the benefit of adjoining land	
		Unknown	Covenant to erect and maintain fencing as contained in a Conveyance dated 27 July 1949 for the benefit of adjoining land	
7/8	All interests and rights in 109 square metres, or thereabouts, of wooded area and private accessway situated to the south east of Seven Hills Hotel and to the north west of New Farm House, in the Borough of Elmbridge, designated as a registered park and garden Appears on Sheet 7	Unknown	Unknown easements, rights and/or restrictions that may be in effect over this unregistered parcel of land	
7/9	Acquisition of rights over and temporary possession and use of 348 square metres, or thereabouts, of private track and overhead electricity distribution lines situated to the south east of Seven Hills Hotel and to the north west of New Farm House, in the Borough of Elmbridge, designated as a registered park and garden Appears on Sheet 7	Unknown	Unknown easements, rights and/or restrictions that may be in effect over this unregistered parcel of land	



	Book of Reference			
(1) Number on Plan	(2) Extent, description and situation of land or right to be acquired	(3) Name and Address	(4) Description of the right for which person in adjoining column might be entitled to make claim	
7/10	Acquisition of rights over and temporary possession and use of 9 square metres, or thereabouts, of private track and overhead electricity distribution lines situated to the south east of Seven Hills Hotel and to the north west of New Farm House, in the Borough of Elmbridge, designated as a registered park and garden Appears on Sheet 7	Highways England Company Limited Bridge House 1 Walnut Tree Close Guildford GU1 4LZ Unknown	Rights of drainage of water as contained in an Agreement dated 31 March 1933 for the benefit of Portsmouth Road (A3) Covenant to erect and maintain boundary fences as contained in a Conveyance dated 17 July 1950 for the benefit of unknown land	
7/11	All interests and rights in 795 square metres, or thereabouts, of woodland situated to the north east of Heyswood Girls Guide Camp and to the south east of Seven Hills Hotel, in the Borough of Elmbridge, designated as a registered park and garden Appears on Sheet 7	Highways England Company Limited Bridge House 1 Walnut Tree Close Guildford GU1 4LZ	Rights relating to drainage of water for the benefit of Portsmouth Road (A3)	
7/11a	All interests and rights in 8,691 square metres, or thereabouts, of woodland and overhead electricity distribution lines situated to the south east of Seven Hills Hotel and to the north of New Farm House, in the Borough of Elmbridge, designated as a registered park and garden	Highways England Company Limited Bridge House 1 Walnut Tree Close Guildford GU1 4LZ Southern Gas Networks plc	Rights of drainage of water as contained in an Agreement dated 31 March 1933 for the benefit of Portsmouth Road (A3) Restrictive covenants relating to gas apparatus as contained in a Deed dated 13 January 1975	
	Appears on Sheet 7	St. Lawrence House Station Approach Horley RH6 9HJ	Right of entry relating to gas apparatus as contained in a Deed dated 13 January 1975	
		Unknown	Covenant to erect and maintain boundary fences as contained in a Conveyance dated 17 July 1950 for the benefit of unknown land	
7/11b	All interests and rights in 608 square metres, or thereabouts, of woodland situated to the south east of Seven Hills Hotel and to the north of New Farm House, in the Borough of Elmbridge, designated as a registered park and garden Appears on Sheet 7	Unknown	Unknown easements, rights and/or restrictions that may be in effect over this unregistered parcel of land	



(1) Number on Plan	(2) Extent, description and situation of land or right to be acquired	(3) Name and Address	(4) Description of the right for which person in adjoining column might be entitled to make claim
7/12	Temporary possession and use of 17,743 square metres, or thereabouts, of grassland, wooded areas and overhead electricity distribution lines situated to the north of New Farm House and to the south	Highways England Company Limited Bridge House 1 Walnut Tree Close Guildford GU1 4LZ	Rights of drainage of water as contained in an Agreement dated 31 March 1933 for the benefit of Portsmouth Road (A3)
	of Wood Court Lodge, in the Borough of Elmbridge, designated as a registered park and garden	Southern Gas Networks plc St. Lawrence House	Restrictive covenants relating to gas apparatus as contained in a Deed dated 13 January 1975
	Appears on Sheet 7	Station Approach Horley RH6 9HJ	Right of entry relating to gas apparatus as contained in a Deed dated 13 January 1975
		Unknown	Covenant to erect and maintain boundary fences as contained in a Conveyance dated 17 July 1950 for the benefit of unknown land
7/13	Temporary possession and use of 67 square metres, or thereabouts, of wooded area situated to the south east of Seven Hills Hotel and to the north west of New Farm House, in the Borough of Elmbridge, designated as a registered park and garden Appears on Sheet 7	Unknown	Unknown easements, rights and/or restrictions that may be in effect over this unregistered parcel of land
7/13a	Temporary possession and use of 92 square metres, or thereabouts, of wooded area and overhead electricity distribution lines situated to the south east of Seven Hills Hotel and to the north west of New Farm House, in the Borough of Elmbridge, designated as	Highways England Company Limited Bridge House 1 Walnut Tree Close Guildford GU1 4LZ	Rights of drainage of water as contained in an Agreement dated 31 March 1933 for the benefit of Portsmouth Road (A3)
	a registered park and garden Appears on Sheet 7	Unknown	Covenant to erect and maintain boundary fences as contained in a Conveyance dated 17 July 1950 for the benefit of unknown land
7/15	Acquisition of rights over and temporary possession and use of 7 square metres, or thereabouts, of woodland situated to the north east of Heyswood Girls Guide Camp and to the south east of Seven Hills Hotel, in the Borough of Elmbridge, designated as a registered park and garden Appears on Sheet 7	Unknown	Unknown easements, rights and/or restrictions that may be in effect over this unregistered parcel of land



(1) Number on Plan	(2) Extent, description and situation of land or right to be acquired	(3) Name and Address	(4) Description of the right for which person in adjoining column might be entitled to make claim
7/15a	Acquisition of rights over and temporary possession and use of 33 square metres, or thereabouts, of woodland, private accessway and overhead electricity distribution lines situated to the north east of Heyswood Girls Guide Camp and to the south east of Seven Hills Hotel, in the Borough of Elmbridge, designated as a registered park and garden Appears on Sheet 7	Highways England Company Limited Bridge House 1 Walnut Tree Close Guildford GU1 4LZ Unknown	Rights of drainage of water as contained in an Agreement dated 31 March 1933 for the benefit of Portsmouth Road (A3) Covenant to erect and maintain boundary fences as contained in a Conveyance dated 17 July 1950 for the benefit of unknown land
7/16	Acquisition of rights over and temporary possession and use of 115 square metres, or thereabouts, of hardstanding situated to the south east of Seven Hills Hotel and to the north west of New Farm House, in the Borough of Elmbridge, designated as a registered park and garden Appears on Sheet 7	Andrew Neal Macateer 22 Knowle Park Cobham KT11 3AB Robert David Macateer 92 Pirbright Road London SW18 5NA	Restrictive covenant relating to noise and smell as contained in a Conveyance dated 4 March 1975 for the benefit of adjoining land Restrictive covenant relating to noise and smell as contained in a Conveyance dated 4 March 1975 for the benefit of adjoining land
7/17	Acquisition of rights over and temporary possession and use of 434 square metres, or thereabouts, of wooded area situated to the south east of Seven Hills Hotel and to the north west of New Farm House, in the Borough of Elmbridge, designated as a registered park and garden Appears on Sheet 7	Unknown	Unknown easements, rights and/or restrictions that may be in effect over this unregistered parcel of land
7/18	All interests and rights in 319 square metres, or thereabouts, of wooded area, and hardstanding situated to the north east of Heyswood Girl Guide Camp and to the south east of Seven Hills Hotel, in the Borough of Elmbridge, designated as a registered park and garden Appears on Sheet 7	Andrew Neal Macateer 22 Knowle Park Cobham KT11 3AB Robert David Macateer 92 Pirbright Road London SW18 5NA	Restrictive covenant relating to noise and smell as contained in a Conveyance dated 4 March 1975 for the benefit of adjoining land Restrictive covenant relating to noise and smell as contained in a Conveyance dated 4 March 1975 for the benefit of adjoining land



(1) Number on Plan	(2) Extent, description and situation of land or right to be acquired	(3) Name and Address	(4) Description of the right for which person in adjoining column might be entitled to make claim
7/19	All interests and rights in 6,390 square metres, or thereabouts, of woodland, gardens and pond (Seven Hills Hotel) situated to the north west of Heyswood Girl Guide Camp and to the south west of Feltonfleet School, in the Borough of Elmbridge Appears on Sheet 7	Hugh Stuart Howat Three Pines Byfleet Road Cobham KT11 1DS	Rights relating to service media and drainage as contained in a Conveyance dated 9 April 1985 for the benefit of Three Pines
		Joan Sandra Howat Three Pines Byfleet Road Cobham KT11 1DS	Rights relating to service media and drainage as contained in a Conveyance dated 9 April 1985 for the benefit of Three Pines
		South Eastern Power Networks plc Newington House 237 Southwark Bridge Road London SE1 6NP	Rights relating to electrical apparatus as contained in a Lease dated 2 June 1987 for the benefit of registered title SY573783
		Southern Gas Networks plc	Right of entry relating to maintaining gas apparatus as contained in a Deed dated 31 August 2010
		St. Lawrence House Station Approach Horley RH6 9HJ	Rights relating to gas apparatus as contained in a Deed of Grant dated 29 April 1971
7/20	All interests and rights in 58 square metres, or thereabouts, of public adopted highway (Portsmouth Road (A3)) situated to the south of Wood Court Lodge and to the north west of New Farm House, in the Borough of Elmbridge Appears on Sheet 7	Unknown	Restrictive covenants and rentcharges that may have been imposed before 10 February 2009



(1) Number on Plan	(2) Extent, description and situation of land or right to be acquired	(3) Name and Address	(4) Description of the right for which person in adjoining column might be entitled to make claim
7/22	Temporary possession and use of 5,075 square metres, or thereabouts, of garden (Seven Hills Hotel) situated to the south of Wood Court Lodge and to the north west of New Farm House, in the Borough of Elmbridge Appears on Sheet 7	Hugh Stuart Howat Three Pines Byfleet Road Cobham KT11 1DS	Rights relating to service media and drainage as contained in a Conveyance dated 9 April 1985 for the benefit of Three Pines
	Appears on Sneet /	Joan Sandra Howat Three Pines Byfleet Road Cobham KT11 1DS	Rights relating to service media and drainage as contained in a Conveyance dated 9 April 1985 for the benefit of Three Pines
		South Eastern Power Networks plc Newington House 237 Southwark Bridge Road London SE1 6NP	Rights relating to electrical apparatus as contained in a Lease dated 2 June 1987 for the benefit of registered title SY573783
		Southern Gas Networks plc St. Lawrence House Station Approach Horley RH6 9HJ	Right of entry relating to maintaining gas apparatus as contained in a Deed dated 31 August 2010
7/23a	Temporary possession and use of 153 square metres, or thereabouts, of wooded area situated to the south east of Wood Court Lodge and to the north of New Farm House, in the Borough of Elmbridge Appears on Sheet 7	Unknown	Unknown easements, rights and/or restrictions that may be in effect over this unregistered parcel of land
7/25	All interests and rights in 261 square metres, or thereabouts, of woodland situated to the south east of Wood Court Lodge and to the south west of Feltonfleet School, in the Borough of Elmbridge Appears on Sheet 7	Unknown	Unknown easements, rights and/or restrictions that may be in effect over this unregistered parcel of land



(1) Number on Plan	(2) Extent, description and situation of land or right to be acquired	(3) Name and Address	(4) Description of the right for which person in adjoining column might be entitled to make claim
7/26	All interests and rights in 167 square metres, or thereabouts, of public adopted highway (Portsmouth Road (A3)) situated to the south east of Wood Court Lodge and to the north of New Farm House, in the Borough of Elmbridge Appears on Sheet 7	Unknown	Restrictive covenants and rentcharges that may have been imposed before 10 February 2009
7/29	All interests and rights in 4,182 square metres, or thereabouts, of scrubland, wooded area and overhead electricity distribution lines situated to the south west of Stables Cottage and to the south of Feltonfleet School, in the Borough of Elmbridge, designated as a registered park and garden Appears on Sheets 7 and 8	Jane Barraclough Round House Pains Hill Portsmouth Road Cobham KT11 1DL	Covenant to maintain a boundary fence as contained in a Conveyance dated 15 October 1951 for the benefit of Pains Hill House and The Round House
		Pearl Edith Brown Fox House 6 Pains Hill House Pains Hill Portsmouth Road Cobham KT11 1DL	Covenant to maintain a boundary fence as contained in a Conveyance dated 15 October 1951 for the benefit of Pains Hill House and The Round House
		Robert James Brown 23 Meadow Way Chigwell IG7 6LR	Covenant to maintain a boundary fence as contained in a Conveyance dated 15 October 1951 for the benefit of Pains Hill House and The Round House
		Karuna Frances Lawrence 5 Pains Hill House Pains Hill Portsmouth Road Cobham KT11 1DL	Covenant to maintain a boundary fence as contained in a Conveyance dated 15 October 1951 for the benefit of Pains Hill House and The Round House
		Roger Andrew Lawrence 5 Pains Hill House Pains Hill Portsmouth Road Cobham KT11 1DL	Covenant to maintain a boundary fence as contained in a Conveyance dated 15 October 1951 for the benefit of Pains Hill House and The Round House



(1) Number on Plan	(2) Extent, description and situation of land or right to be acquired	(3) Name and Address	(4) Description of the right for which person in adjoining column might be entitled to make claim
7/29 (cont'd)		Andrew James Lloyd-Eley 2 Pains Hill House Pains Hill Portsmouth Road Cobham KT11 1DL	Covenant to maintain a boundary fence as contained in a Conveyance dated 15 October 1951 for the benefit of Pains Hill House and The Round House
		Lesley Lloyd-Eley 2 Pains Hill House Pains Hill Portsmouth Road Cobham KT11 1DL	Covenant to maintain a boundary fence as contained in a Conveyance dated 15 October 1951 for the benefit of Pains Hill House and The Round House
		Gustav Sameul Mauer 3 Pains Hill House Pains Hill Portsmouth Road Cobham KT11 1DL	Covenant to maintain a boundary fence as contained in a Conveyance dated 15 October 1951 for the benefit of Pains Hill House and The Round House
		Painshill Park Trust Limited Painshill Park Portsmouth Road Cobham KT11 1JE	Covenant to maintain a boundary fence as contained in a Conveyance dated 15 October 1951 for the benefit of Pains Hill House and The Round House
		Southern Gas Networks plc St. Lawrence House Station Approach Horley RH6 9HJ	Restrictive covenants relating to gas apparatus as contained in a Deed dated 9 May 1974 Rights relating to gas apparatus as contained in a Deed dated 9 May 1974
		Brigitte Agnes Tiller 4 Pains Hill House Pains Hill Portsmouth Road Cobham KT11 1DL	Covenant to maintain a boundary fence as contained in a Conveyance dated 15 October 1951 for the benefit of Pains Hill House and The Round House



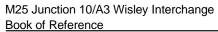
(1) Number on Plan	(2) Extent, description and situation of land or right to be acquired	(3) Name and Address	(4) Description of the right for which person in adjoining column might be entitled to make claim
7/29 (cont'd)		Paul John Tiller 4 Pains Hill House Pains Hill Portsmouth Road Cobham KT11 1DL	Covenant to maintain a boundary fence as contained in a Conveyance dated 15 October 1951 for the benefit of Pains Hill House and The Round House
		Peter John Edward Trew 1 Pains Hill House Pains Hill Portsmouth Road Cobham KT11 1DL	Covenant to maintain a boundary fence as contained in a Conveyance dated 15 October 1951 for the benefit of Pains Hill House and The Round House
		Unknown (as executor to the estate of David Henderson Barraclough)	Covenant to maintain a boundary fence as contained in a Conveyance dated 15 October 1951 for the benefit of Pains Hill House and The Round House
		Diana Andreea Varbanescu 3 Pains Hill House Pains Hill Portsmouth Road Cobham KT11 1DL	Covenant to maintain a boundary fence as contained in a Conveyance dated 15 October 1951 for the benefit of Pains Hill House and The Round House
7/30	All interests and rights in 4,342 square metres, or thereabouts, of public adopted highway (Portsmouth Road (A3)) and scrubland situated to the west of Stables Cottage and to the south of Feltonfleet School, in the Borough of Elmbridge, designated as a registered park and garden Appears on Sheets 7 and 8	Jane Barraclough Round House Pains Hill Portsmouth Road Cobham KT11 1DL	Rights relating to service media and access to a septic tank as contained in a Conveyance dated 15 October 1951 for the benefit of Pains Hill House and The Round House
		Pearl Edith Brown Fox House 6 Pains Hill House Pains Hill Portsmouth Road Cobham KT11 1DL	Rights relating to service media and access to a septic tank as contained in a Conveyance dated 15 October 1951 for the benefit of Pains Hill House and The Round House



(1) Number on Plan	(2) Extent, description and situation of land or right to be acquired	(3) Name and Address	(4) Description of the right for which person in adjoining column might be entitled to make claim
7/30 (cont'd)		Robert James Brown 23 Meadow Way Chigwell IG7 6LR	Rights relating to service media and access to a septic tank as contained in a Conveyance dated 15 October 1951 for the benefit of Pains Hill House and The Round House
		Karuna Frances Lawrence 5 Pains Hill House Pains Hill Portsmouth Road Cobham KT11 1DL	Rights relating to service media and access to a septic tank as contained in a Conveyance dated 15 October 1951 for the benefit of Pains Hill House and The Round House
		Roger Andrew Lawrence 5 Pains Hill House Pains Hill Portsmouth Road Cobham KT11 1DL	Rights relating to service media and access to a septic tank as contained in a Conveyance dated 15 October 1951 for the benefit of Pains Hill House and The Round House
		Andrew James Lloyd-Eley 2 Pains Hill House Pains Hill Portsmouth Road Cobham KT11 1DL	Rights relating to service media and access to a septic tank as contained in a Conveyance dated 15 October 1951 for the benefit of Pains Hill House and The Round House
		Lesley Lloyd-Eley 2 Pains Hill House Pains Hill Portsmouth Road Cobham KT11 1DL	Rights relating to service media and access to a septic tank as contained in a Conveyance dated 15 October 1951 for the benefit of Pains Hill House and The Round House
		Gustav Sameul Mauer 3 Pains Hill House Pains Hill Portsmouth Road Cobham KT11 1DL	Rights relating to service media and access to a septic tank as contained in a Conveyance dated 15 October 1951 for the benefit of Pains Hill House and The Round House



(1) Number on Plan	(2) Extent, description and situation of land or right to be acquired	(3) Name and Address	(4) Description of the right for which person in adjoining column might be entitled to make claim
7/30 (cont'd)		Painshill Park Trust Limited Painshill Park Portsmouth Road Cobham KT11 1JE	Rights relating to service media and access to a septic tank as contained in a Conveyance dated 15 October 1951 for the benefit of Pains Hill House and The Round House
		Brigitte Agnes Tiller 4 Pains Hill House Pains Hill Portsmouth Road Cobham KT11 1DL	Rights relating to service media and access to a septic tank as contained in a Conveyance dated 15 October 1951 for the benefit of Pains Hill House and The Round House
		Paul John Tiller 4 Pains Hill House Pains Hill Portsmouth Road Cobham KT11 1DL	Rights relating to service media and access to a septic tank as contained in a Conveyance dated 15 October 1951 for the benefit of Pains Hill House and The Round House
		Peter John Edward Trew 1 Pains Hill House Pains Hill Portsmouth Road Cobham KT11 1DL	Rights relating to service media and access to a septic tank as contained in a Conveyance dated 15 October 1951 for the benefit of Pains Hill House and The Round House
		Unknown (as executor to the estate of David Henderson Barraclough)	Rights relating to service media and access to a septic tank as contained in a Conveyance dated 15 October 1951 for the benefit of Pains Hill House and The Round House
		Diana Andreea Varbanescu 3 Pains Hill House Pains Hill Portsmouth Road Cobham KT11 1DL	Rights relating to service media and access to a septic tank as contained in a Conveyance dated 15 October 1951 for the benefit of Pains Hill House and The Round House





(1) Number on Plan	(2) Extent, description and situation of land or right to be acquired	(3) Name and Address	(4) Description of the right for which person in adjoining column might be entitled to make claim
8/3	All interests and rights in 1,985 square metres, or thereabouts, of public adopted highway (Portsmouth Road (A3)) and overhead electricity distribution lines situated to the east of Feltonfleet School and to the west of West Lodge, in the Borough of Elmbridge Appears on Sheet 8	Unknown	Restrictive covenants and rentcharges that may have been imposed before 3 March 2009
8/4	All interests and rights in 11,831 square metres, or thereabouts, of public adopted highway (Portsmouth Road (A3)) and overhead electricity distribution lines situated to the west of West Lodge and to the south of The Lodge, in the Borough of Elmbridge Appears on Sheet 8	Unknown	Rights relating to laying, maintaining and making connections to a water main



(1) Number on Plan	(2) Extent, description and situation of land or right to be acquired	(3) Name and Address	(4) Description of the right for which person in adjoining column might be entitled to make claim
8/5	All interests and rights in 3,134 square metres, or thereabouts, of woodland, grassland and overhead electricity distribution lines situated to the west of Stables Cottage and to the south of The Lodge, in the Borough of Elmbridge, designated as a registered park and garden Appears on Sheet 8	Pearl Edith Brown Fox House 6 Pains Hill House Pains Hill Portsmouth Road Cobham KT11 1DL	Restrictive covenants relating to not erect any buildings without prior consent as contained in a Conveyance dated 1 January 1951 for the benefit of Pains Hill House Right to the free passage of service media as contained in a Conveyance dated 1 January 1951 for the benefit of Pains Hill House
	Appears on Grider o	Robert James Brown 23 Meadow Way Chigwell IG7 6LR	Restrictive covenants relating to not erect any buildings without prior consent as contained in a Conveyance dated 1 January 1951 for the benefit of Pains Hill House Right to the free passage of service media as contained in a Conveyance dated 1 January 1951 for the benefit of Pains Hill House
		Elmbridge Borough Council Civic Centre High Street Esher KT10 9SD	Restrictive covenants relating to not erect any buildings without prior consent as contained in a Conveyance dated 1 January 1951 for the benefit of Pains Hill House Right to the free passage of service media as contained in a Conveyance dated 1 January 1951 for the benefit of Pains Hill House
		Karuna Frances Lawrence 5 Pains Hill House Pains Hill Portsmouth Road Cobham KT11 1DL	Restrictive covenants relating to not erect any buildings without prior consent as contained in a Conveyance dated 1 January 1951 for the benefit of Pains Hill House Right to the free passage of service media as contained in a Conveyance dated 1 January 1951 for the benefit of Pains Hill House
		Roger Andrew Lawrence 5 Pains Hill House Pains Hill Portsmouth Road Cobham KT11 1DL	Restrictive covenants relating to not erect any buildings without prior consent as contained in a Conveyance dated 1 January 1951 for the benefit of Pains Hill House Right to the free passage of service media as contained in a Conveyance dated 1 January 1951 for the benefit of Pains Hill House
		Andrew James Lloyd-Eley 2 Pains Hill House Pains Hill Portsmouth Road Cobham KT11 1DL	Restrictive covenants relating to not erect any buildings without prior consent as contained in a Conveyance dated 1 January 1951 for the benefit of Pains Hill House Right to the free passage of service media as contained in a Conveyance dated 1 January 1951 for the benefit of Pains Hill House



(1) Number on Plan	(2) Extent, description and situation of land or right to be acquired	(3) Name and Address	(4) Description of the right for which person in adjoining column might be entitled to make claim
8/5 (cont'd)		Lesley Lloyd-Eley 2 Pains Hill House Pains Hill Portsmouth Road Cobham KT11 1DL	Restrictive covenants relating to not erect any buildings without prior consent as contained in a Conveyance dated 1 January 1951 for the benefit of Pains Hill House Right to the free passage of service media as contained in a Conveyance dated 1 January 1951 for the benefit of Pains Hill House
		Gustav Sameul Mauer 3 Pains Hill House Pains Hill Portsmouth Road Cobham KT11 1DL	Restrictive covenants relating to not erect any buildings without prior consent as contained in a Conveyance dated 1 January 1951 for the benefit of Pains Hill House Right to the free passage of service media as contained in a Conveyance dated 1 January 1951 for the benefit of Pains Hill House
		On Tower UK 2 Limited Crawley Court Crawley Winchester SO21 2QA	Right of access and rights relating to the maintenance of electrical and telecommunication apparatus as contained in a Lease dated 8 March 2002 for the benefit of registered title SY710797
		Painshill Park Trust Limited Painshill Park Portsmouth Road Cobham KT11 1JE	Restrictive covenants relating to not erect any buildings without prior consent as contained in a Conveyance dated 1 January 1951 for the benefit of Pains Hill House Right to the free passage of service media as contained in a Conveyance dated 1 January 1951 for the benefit of Pains Hill House
		Brigitte Agnes Tiller 4 Pains Hill House Pains Hill Portsmouth Road Cobham KT11 1DL	Restrictive covenants relating to not erect any buildings without prior consent as contained in a Conveyance dated 1 January 1951 for the benefit of Pains Hill House Right to the free passage of service media as contained in a Conveyance dated 1 January 1951 for the benefit of Pains Hill House
		Paul John Tiller 4 Pains Hill House Pains Hill Portsmouth Road Cobham KT11 1DL	Restrictive covenants relating to not erect any buildings without prior consent as contained in a Conveyance dated 1 January 1951 for the benefit of Pains Hill House Right to the free passage of service media as contained in a Conveyance dated 1 January 1951 for the benefit of Pains Hill House



	(2) Extent, description and situation of land or right to be acquired	(3) Name and Address	(4) Description of the right for which person in adjoining column might be entitled to make claim
8/5 (cont'd)		Peter John Edward Trew 1 Pains Hill House Pains Hill Portsmouth Road Cobham KT11 1DL	Restrictive covenants relating to not erect any buildings without prior consent as contained in a Conveyance dated 1 January 1951 for the benefit of Pains Hill House Right to the free passage of service media as contained in a Conveyance dated 1 January 1951 for the benefit of Pains Hill House
		Diana Andreea Varbanescu 3 Pains Hill House Pains Hill Portsmouth Road Cobham KT11 1DL	Restrictive covenants relating to not erect any buildings without prior consent as contained in a Conveyance dated 1 January 1951 for the benefit of Pains Hill House Right to the free passage of service media as contained in a Conveyance dated 1 January 1951 for the benefit of Pains Hill House
8/5a	All interests and rights in 7 square metres, or thereabouts, of woodland situated to the north west of Stables Cottage and to the south east of The Lodge, in the Borough of Elmbridge, designated as a registered park and garden Appears on Sheet 8	Pearl Edith Brown Fox House 6 Pains Hill House Pains Hill Portsmouth Road Cobham KT11 1DL	Restrictive covenants relating to not erect any buildings without prior consent as contained in a Conveyance dated 1 January 1951 for the benefit of Pains Hill House Right to the free passage of service media as contained in a Conveyance dated 1 January 1951 for the benefit of Pains Hill House
		Robert James Brown 23 Meadow Way Chigwell IG7 6LR	Restrictive covenants relating to not erect any buildings without prior consent as contained in a Conveyance dated 1 January 1951 for the benefit of Pains Hill House Right to the free passage of service media as contained in a Conveyance dated 1 January 1951 for the benefit of Pains Hill House
		Elmbridge Borough Council Civic Centre High Street Esher KT10 9SD	Restrictive covenants relating to not erect any buildings without prior consent as contained in a Conveyance dated 1 January 1951 for the benefit of Pains Hill House Right to the free passage of service media as contained in a Conveyance dated 1 January 1951 for the benefit of Pains Hill House
		Karuna Frances Lawrence 5 Pains Hill House Pains Hill Portsmouth Road Cobham KT11 1DL	Restrictive covenants relating to not erect any buildings without prior consent as contained in a Conveyance dated 1 January 1951 for the benefit of Pains Hill House Right to the free passage of service media as contained in a Conveyance dated 1 January 1951 for the benefit of Pains Hill House



(1) Number on Plan	(2) Extent, description and situation of land or right to be acquired	(3) Name and Address	(4) Description of the right for which person in adjoining column might be entitled to make claim
8/5a (cont'd)		Roger Andrew Lawrence 5 Pains Hill House Pains Hill Portsmouth Road Cobham KT11 1DL	Restrictive covenants relating to not erect any buildings without prior consent as contained in a Conveyance dated 1 January 1951 for the benefit of Pains Hill House Right to the free passage of service media as contained in a Conveyance dated 1 January 1951 for the benefit of Pains Hill House
		Andrew James Lloyd-Eley 2 Pains Hill House Pains Hill Portsmouth Road Cobham KT11 1DL	Restrictive covenants relating to not erect any buildings without prior consent as contained in a Conveyance dated 1 January 1951 for the benefit of Pains Hill House Right to the free passage of service media as contained in a Conveyance dated 1 January 1951 for the benefit of Pains Hill House
		Lesley Lloyd-Eley 2 Pains Hill House Pains Hill Portsmouth Road Cobham KT11 1DL	Restrictive covenants relating to not erect any buildings without prior consent as contained in a Conveyance dated 1 January 1951 for the benefit of Pains Hill House Right to the free passage of service media as contained in a Conveyance dated 1 January 1951 for the benefit of Pains Hill House
		Gustav Sameul Mauer 3 Pains Hill House Pains Hill Portsmouth Road Cobham KT11 1DL	Restrictive covenants relating to not erect any buildings without prior consent as contained in a Conveyance dated 1 January 1951 for the benefit of Pains Hill House Right to the free passage of service media as contained in a Conveyance dated 1 January 1951 for the benefit of Pains Hill House
		Painshill Park Trust Limited Painshill Park Portsmouth Road Cobham KT11 1JE	Restrictive covenants relating to not erect any buildings without prior consent as contained in a Conveyance dated 1 January 1951 for the benefit of Pains Hill House Right to the free passage of service media as contained in a Conveyance dated 1 January 1951 for the benefit of Pains Hill House
		South Eastern Power Networks plc Newington House 237 Southwark Bridge Road London SE1 6NP	Right of access and rights relating to the maintenance of electrical apparatus as contained in a Transfer dated 7 April 1999 for the benefit of registered title SY685115



(1) Number on Plan	(2) Extent, description and situation of land or right to be acquired	(3) Name and Address	(4) Description of the right for which person in adjoining column might be entitled to make claim
8/5a (cont'd)		Brigitte Agnes Tiller 4 Pains Hill House Pains Hill Portsmouth Road Cobham KT11 1DL	Restrictive covenants relating to not erect any buildings without prior consent as contained in a Conveyance dated 1 January 1951 for the benefit of Pains Hill House Right to the free passage of service media as contained in a Conveyance dated 1 January 1951 for the benefit of Pains Hill House
		Paul John Tiller 4 Pains Hill House Pains Hill Portsmouth Road Cobham KT11 1DL	Restrictive covenants relating to not erect any buildings without prior consent as contained in a Conveyance dated 1 January 1951 for the benefit of Pains Hill House Right to the free passage of service media as contained in a Conveyance dated 1 January 1951 for the benefit of Pains Hill House
		Peter John Edward Trew 1 Pains Hill House Pains Hill Portsmouth Road Cobham KT11 1DL	Restrictive covenants relating to not erect any buildings without prior consent as contained in a Conveyance dated 1 January 1951 for the benefit of Pains Hill House Right to the free passage of service media as contained in a Conveyance dated 1 January 1951 for the benefit of Pains Hill House
		Diana Andreea Varbanescu 3 Pains Hill House Pains Hill Portsmouth Road Cobham KT11 1DL	Restrictive covenants relating to not erect any buildings without prior consent as contained in a Conveyance dated 1 January 1951 for the benefit of Pains Hill House Right to the free passage of service media as contained in a Conveyance dated 1 January 1951 for the benefit of Pains Hill House
8/5b	Acquisition of rights over and temporary possession and use of 1,825 square metres, or thereabouts, of woodland, grassland, pylon and overhead electricity distribution lines situated to the south west of Stables Cottage and to the south east of Feltonfleet School, in the Borough of Elmbridge, designated as a	Pearl Edith Brown Fox House 6 Pains Hill House Pains Hill Portsmouth Road Cobham KT11 1DL	Restrictive covenants relating to not erect any buildings without prior consent as contained in a Conveyance dated 1 January 1951 for the benefit of Pains Hill House Right to the free passage of service media as contained in a Conveyance dated 1 January 1951 for the benefit of Pains Hill House
	registered park and garden Appears on Sheet 8	Robert James Brown 23 Meadow Way Chigwell IG7 6LR	Restrictive covenants relating to not erect any buildings without prior consent as contained in a Conveyance dated 1 January 1951 for the benefit of Pains Hill House Right to the free passage of service media as contained in a Conveyance dated 1 January 1951 for the benefit of Pains Hill House



(1) Number on Plan	(2) Extent, description and situation of land or right to be acquired	(3) Name and Address	(4) Description of the right for which person in adjoining column might be entitled to make claim
8/5b (cont'd)		Elmbridge Borough Council Civic Centre High Street Esher KT10 9SD	Restrictive covenants relating to not erect any buildings without prior consent as contained in a Conveyance dated 1 January 1951 for the benefit of Pains Hill House Right to the free passage of service media as contained in a Conveyance dated 1 January 1951 for the benefit of Pains Hill House
		Karuna Frances Lawrence 5 Pains Hill House Pains Hill Portsmouth Road Cobham KT11 1DL	Restrictive covenants relating to not erect any buildings without prior consent as contained in a Conveyance dated 1 January 1951 for the benefit of Pains Hill House Right to the free passage of service media as contained in a Conveyance dated 1 January 1951 for the benefit of Pains Hill House
		Roger Andrew Lawrence 5 Pains Hill House Pains Hill Portsmouth Road Cobham KT11 1DL	Restrictive covenants relating to not erect any buildings without prior consent as contained in a Conveyance dated 1 January 1951 for the benefit of Pains Hill House Right to the free passage of service media as contained in a Conveyance dated 1 January 1951 for the benefit of Pains Hill House
		Andrew James Lloyd-Eley 2 Pains Hill House Pains Hill Portsmouth Road Cobham KT11 1DL	Restrictive covenants relating to not erect any buildings without prior consent as contained in a Conveyance dated 1 January 1951 for the benefit of Pains Hill House Right to the free passage of service media as contained in a Conveyance dated 1 January 1951 for the benefit of Pains Hill House
		Lesley Lloyd-Eley 2 Pains Hill House Pains Hill Portsmouth Road Cobham KT11 1DL	Restrictive covenants relating to not erect any buildings without prior consent as contained in a Conveyance dated 1 January 1951 for the benefit of Pains Hill House Right to the free passage of service media as contained in a Conveyance dated 1 January 1951 for the benefit of Pains Hill House
		Gustav Sameul Mauer 3 Pains Hill House Pains Hill Portsmouth Road Cobham KT11 1DL	Restrictive covenants relating to not erect any buildings without prior consent as contained in a Conveyance dated 1 January 1951 for the benefit of Pains Hill House Right to the free passage of service media as contained in a Conveyance dated 1 January 1951 for the benefit of Pains Hill House



(1) Number on Plan	(2) Extent, description and situation of land or right to be acquired	(3) Name and Address	(4) Description of the right for which person in adjoining column might be entitled to make claim
8/5b (cont'd)		On Tower UK 2 Limited Crawley Court Crawley Winchester SO21 2QA	Right of access and rights relating to the maintenance of electrical and telecommunication apparatus as contained in a Lease dated 8 March 2002 for the benefit of registered title SY710797
		Painshill Park Trust Limited Painshill Park Portsmouth Road Cobham KT11 1JE	Restrictive covenants relating to not erect any buildings without prior consent as contained in a Conveyance dated 1 January 1951 for the benefit of Pains Hill House Right to the free passage of service media as contained in a Conveyance dated 1 January 1951 for the benefit of Pains Hill House
		Brigitte Agnes Tiller 4 Pains Hill House Pains Hill Portsmouth Road Cobham KT11 1DL	Restrictive covenants relating to not erect any buildings without prior consent as contained in a Conveyance dated 1 January 1951 for the benefit of Pains Hill House Right to the free passage of service media as contained in a Conveyance dated 1 January 1951 for the benefit of Pains Hill House
		Paul John Tiller 4 Pains Hill House Pains Hill Portsmouth Road Cobham KT11 1DL	Restrictive covenants relating to not erect any buildings without prior consent as contained in a Conveyance dated 1 January 1951 for the benefit of Pains Hill House Right to the free passage of service media as contained in a Conveyance dated 1 January 1951 for the benefit of Pains Hill House
		Peter John Edward Trew 1 Pains Hill House Pains Hill Portsmouth Road Cobham KT11 1DL	Restrictive covenants relating to not erect any buildings without prior consent as contained in a Conveyance dated 1 January 1951 for the benefit of Pains Hill House Right to the free passage of service media as contained in a Conveyance dated 1 January 1951 for the benefit of Pains Hill House
		Diana Andreea Varbanescu 3 Pains Hill House Pains Hill Portsmouth Road Cobham KT11 1DL	Restrictive covenants relating to not erect any buildings without prior consent as contained in a Conveyance dated 1 January 1951 for the benefit of Pains Hill House Right to the free passage of service media as contained in a Conveyance dated 1 January 1951 for the benefit of Pains Hill House



(1) Number on Plan	(2) Extent, description and situation of land or right to be acquired	(3) Name and Address	(4) Description of the right for which person in adjoining column might be entitled to make claim
8/5c	Acquisition of rights over and temporary possession and use of 297 square metres, or thereabouts, of scrubland and overhead electricity distribution lines situated to the south west of Stables Cottage and to the south east of Feltonfleet School, in the Borough of Elmbridge, designated as a registered park and garden Appears on Sheet 8	Jane Barraclough Round House Pains Hill Portsmouth Road Cobham KT11 1DL	Covenant to maintain a boundary fence as contained in a Conveyance dated 15 October 1951 for the benefit of Pains Hill House and The Round House
		Pearl Edith Brown Fox House 6 Pains Hill House Pains Hill Portsmouth Road Cobham KT11 1DL	Covenant to maintain a boundary fence as contained in a Conveyance dated 15 October 1951 for the benefit of Pains Hill House and The Round House
		Robert James Brown 23 Meadow Way Chigwell IG7 6LR	Covenant to maintain a boundary fence as contained in a Conveyance dated 15 October 1951 for the benefit of Pains Hill House and The Round House
		Karuna Frances Lawrence 5 Pains Hill House Pains Hill Portsmouth Road Cobham KT11 1DL	Covenant to maintain a boundary fence as contained in a Conveyance dated 15 October 1951 for the benefit of Pains Hill House and The Round House
		Roger Andrew Lawrence 5 Pains Hill House Pains Hill Portsmouth Road Cobham KT11 1DL	Covenant to maintain a boundary fence as contained in a Conveyance dated 15 October 1951 for the benefit of Pains Hill House and The Round House
		Andrew James Lloyd-Eley 2 Pains Hill House Pains Hill Portsmouth Road Cobham KT11 1DL	Covenant to maintain a boundary fence as contained in a Conveyance dated 15 October 1951 for the benefit of Pains Hill House and The Round House



(1) Number on Plan	(2) Extent, description and situation of land or right to be acquired	(3) Name and Address	(4) Description of the right for which person in adjoining column might be entitled to make claim
8/5c (cont'd)		Lesley Lloyd-Eley 2 Pains Hill House Pains Hill Portsmouth Road Cobham KT11 1DL	Covenant to maintain a boundary fence as contained in a Conveyance dated 15 October 1951 for the benefit of Pains Hill House and The Round House
		Gustav Sameul Mauer 3 Pains Hill House Pains Hill Portsmouth Road Cobham KT11 1DL	Covenant to maintain a boundary fence as contained in a Conveyance dated 15 October 1951 for the benefit of Pains Hill House and The Round House
		Painshill Park Trust Limited Painshill Park Portsmouth Road Cobham KT11 1JE	Covenant to maintain a boundary fence as contained in a Conveyance dated 15 October 1951 for the benefit of Pains Hill House and The Round House
		Southern Gas Networks plc St. Lawrence House Station Approach Horley RH6 9HJ	Restrictive covenants relating to gas apparatus as contained in a Deed dated 9 May 1974 Rights relating to gas apparatus as contained in a Deed dated 9 May 1974
		Brigitte Agnes Tiller 4 Pains Hill House Pains Hill Portsmouth Road Cobham KT11 1DL	Covenant to maintain a boundary fence as contained in a Conveyance dated 15 October 1951 for the benefit of Pains Hill House and The Round House
		Paul John Tiller 4 Pains Hill House Pains Hill Portsmouth Road Cobham KT11 1DL	Covenant to maintain a boundary fence as contained in a Conveyance dated 15 October 1951 for the benefit of Pains Hill House and The Round House



(1) Number on Plan	(2) Extent, description and situation of land or right to be acquired	(3) Name and Address	(4) Description of the right for which person in adjoining column might be entitled to make claim
8/5c (cont'd)		Peter John Edward Trew 1 Pains Hill House Pains Hill Portsmouth Road Cobham KT11 1DL	Covenant to maintain a boundary fence as contained in a Conveyance dated 15 October 1951 for the benefit of Pains Hill House and The Round House
		Unknown (as executor to the estate of David Henderson Barraclough)	Covenant to maintain a boundary fence as contained in a Conveyance dated 15 October 1951 for the benefit of Pains Hill House and The Round House
		Diana Andreea Varbanescu 3 Pains Hill House Pains Hill Portsmouth Road Cobham KT11 1DL	Covenant to maintain a boundary fence as contained in a Conveyance dated 15 October 1951 for the benefit of Pains Hill House and The Round House
8/7	Acquisition of rights over and temporary possession and use of 748 square metres, or thereabouts, of wooded area situated to the south east of Leighton House and to the south west of Stables Cottage, in the Borough of Elmbridge, designated as a registered park and garden Appears on Sheet 8	Pearl Edith Brown Fox House 6 Pains Hill House Pains Hill Portsmouth Road Cobham KT11 1DL Robert James Brown	Restrictive covenants relating to not erect any buildings without prior consent as contained in a Conveyance dated 1 January 1951 for the benefit of Pains Hill House Right to the free passage of service media as contained in a Conveyance dated 1 January 1951 for the benefit of Pains Hill House Restrictive covenants relating to not erect any buildings without prior consent as contained in a Conveyance dated 1
		23 Meadow Way Chigwell IG7 6LR	January 1951 for the benefit of Pains Hill House Right to the free passage of service media as contained in a Conveyance dated 1 January 1951 for the benefit of Pains Hill House
		Elmbridge Borough Council Civic Centre High Street Esher KT10 9SD	Restrictive covenants relating to not erect any buildings without prior consent as contained in a Conveyance dated 1 January 1951 for the benefit of Pains Hill House Right to the free passage of service media as contained in a Conveyance dated 1 January 1951 for the benefit of Pains Hill House



(1) Number on Plan	(2) Extent, description and situation of land or right to be acquired	(3) Name and Address	(4) Description of the right for which person in adjoining column might be entitled to make claim
8/7 (cont'd)		Karuna Frances Lawrence 5 Pains Hill House Pains Hill Portsmouth Road Cobham KT11 1DL	Restrictive covenants relating to not erect any buildings without prior consent as contained in a Conveyance dated 1 January 1951 for the benefit of Pains Hill House Right to the free passage of service media as contained in a Conveyance dated 1 January 1951 for the benefit of Pains Hill House
		Roger Andrew Lawrence 5 Pains Hill House Pains Hill Portsmouth Road Cobham KT11 1DL	Restrictive covenants relating to not erect any buildings without prior consent as contained in a Conveyance dated 1 January 1951 for the benefit of Pains Hill House Right to the free passage of service media as contained in a Conveyance dated 1 January 1951 for the benefit of Pains Hill House
		Andrew James Lloyd-Eley 2 Pains Hill House Pains Hill Portsmouth Road Cobham KT11 1DL	Restrictive covenants relating to not erect any buildings without prior consent as contained in a Conveyance dated 1 January 1951 for the benefit of Pains Hill House Right to the free passage of service media as contained in a Conveyance dated 1 January 1951 for the benefit of Pains Hill House
		Lesley Lloyd-Eley 2 Pains Hill House Pains Hill Portsmouth Road Cobham KT11 1DL	Restrictive covenants relating to not erect any buildings without prior consent as contained in a Conveyance dated 1 January 1951 for the benefit of Pains Hill House Right to the free passage of service media as contained in a Conveyance dated 1 January 1951 for the benefit of Pains Hill House
		Gustav Sameul Mauer 3 Pains Hill House Pains Hill Portsmouth Road Cobham KT11 1DL	Restrictive covenants relating to not erect any buildings without prior consent as contained in a Conveyance dated 1 January 1951 for the benefit of Pains Hill House Right to the free passage of service media as contained in a Conveyance dated 1 January 1951 for the benefit of Pains Hill House
		Painshill Park Trust Limited Painshill Park Portsmouth Road Cobham KT11 1JE	Restrictive covenants relating to not erect any buildings without prior consent as contained in a Conveyance dated 1 January 1951 for the benefit of Pains Hill House Right to the free passage of service media as contained in a Conveyance dated 1 January 1951 for the benefit of Pains Hill House



(1) Number on Plan	(2) Extent, description and situation of land or right to be acquired	(3) Name and Address	(4) Description of the right for which person in adjoining column might be entitled to make claim
8/7 (cont'd)		Brigitte Agnes Tiller 4 Pains Hill House Pains Hill Portsmouth Road Cobham KT11 1DL	Restrictive covenants relating to not erect any buildings without prior consent as contained in a Conveyance dated 1 January 1951 for the benefit of Pains Hill House Right to the free passage of service media as contained in a Conveyance dated 1 January 1951 for the benefit of Pains Hill House
		Paul John Tiller 4 Pains Hill House Pains Hill Portsmouth Road Cobham KT11 1DL	Restrictive covenants relating to not erect any buildings without prior consent as contained in a Conveyance dated 1 January 1951 for the benefit of Pains Hill House Right to the free passage of service media as contained in a Conveyance dated 1 January 1951 for the benefit of Pains Hill House
		Peter John Edward Trew 1 Pains Hill House Pains Hill Portsmouth Road Cobham KT11 1DL	Restrictive covenants relating to not erect any buildings without prior consent as contained in a Conveyance dated 1 January 1951 for the benefit of Pains Hill House Right to the free passage of service media as contained in a Conveyance dated 1 January 1951 for the benefit of Pains Hill House
		Diana Andreea Varbanescu 3 Pains Hill House Pains Hill Portsmouth Road Cobham KT11 1DL	Restrictive covenants relating to not erect any buildings without prior consent as contained in a Conveyance dated 1 January 1951 for the benefit of Pains Hill House Right to the free passage of service media as contained in a Conveyance dated 1 January 1951 for the benefit of Pains Hill House
8/7a	Temporary possession and use of 53 square metres, or thereabouts, of wooded area situated to the east of Leighton House and to the north west of Stables Cottage, in the Borough of Elmbridge, designated as a registered park and garden Appears on Sheet 8	Pearl Edith Brown Fox House 6 Pains Hill House Pains Hill Portsmouth Road Cobham KT11 1DL	Restrictive covenants relating to not erect any buildings without prior consent as contained in a Conveyance dated 1 January 1951 for the benefit of Pains Hill House Right to the free passage of service media as contained in a Conveyance dated 1 January 1951 for the benefit of Pains Hill House
		Robert James Brown 23 Meadow Way Chigwell IG7 6LR	Restrictive covenants relating to not erect any buildings without prior consent as contained in a Conveyance dated 1 January 1951 for the benefit of Pains Hill House Right to the free passage of service media as contained in a Conveyance dated 1 January 1951 for the benefit of Pains Hill House



(1) Number on Plan	(2) Extent, description and situation of land or right to be acquired	(3) Name and Address	(4) Description of the right for which person in adjoining column might be entitled to make claim
8/7a (cont'd)		Elmbridge Borough Council Civic Centre High Street Esher KT10 9SD	Restrictive covenants relating to not erect any buildings without prior consent as contained in a Conveyance dated 1 January 1951 for the benefit of Pains Hill House Right to the free passage of service media as contained in a Conveyance dated 1 January 1951 for the benefit of Pains Hill House
		Karuna Frances Lawrence 5 Pains Hill House Pains Hill Portsmouth Road Cobham KT11 1DL	Restrictive covenants relating to not erect any buildings without prior consent as contained in a Conveyance dated 1 January 1951 for the benefit of Pains Hill House Right to the free passage of service media as contained in a Conveyance dated 1 January 1951 for the benefit of Pains Hill House
		Roger Andrew Lawrence 5 Pains Hill House Pains Hill Portsmouth Road Cobham KT11 1DL	Restrictive covenants relating to not erect any buildings without prior consent as contained in a Conveyance dated 1 January 1951 for the benefit of Pains Hill House Right to the free passage of service media as contained in a Conveyance dated 1 January 1951 for the benefit of Pains Hill House
		Andrew James Lloyd-Eley 2 Pains Hill House Pains Hill Portsmouth Road Cobham KT11 1DL	Restrictive covenants relating to not erect any buildings without prior consent as contained in a Conveyance dated 1 January 1951 for the benefit of Pains Hill House Right to the free passage of service media as contained in a Conveyance dated 1 January 1951 for the benefit of Pains Hill House
		Lesley Lloyd-Eley 2 Pains Hill House Pains Hill Portsmouth Road Cobham KT11 1DL	Restrictive covenants relating to not erect any buildings without prior consent as contained in a Conveyance dated 1 January 1951 for the benefit of Pains Hill House Right to the free passage of service media as contained in a Conveyance dated 1 January 1951 for the benefit of Pains Hill House
		Gustav Sameul Mauer 3 Pains Hill House Pains Hill Portsmouth Road Cobham KT11 1DL	Restrictive covenants relating to not erect any buildings without prior consent as contained in a Conveyance dated 1 January 1951 for the benefit of Pains Hill House Right to the free passage of service media as contained in a Conveyance dated 1 January 1951 for the benefit of Pains Hill House



(1) Number on Plan	(2) Extent, description and situation of land or right to be acquired	(3) Name and Address	(4) Description of the right for which person in adjoining column might be entitled to make claim
8/7a (cont'd)		Painshill Park Trust Limited Painshill Park Portsmouth Road Cobham KT11 1JE	Restrictive covenants relating to not erect any buildings without prior consent as contained in a Conveyance dated 1 January 1951 for the benefit of Pains Hill House Right to the free passage of service media as contained in a Conveyance dated 1 January 1951 for the benefit of Pains Hill House
		South Eastern Power Networks plc Newington House 237 Southwark Bridge Road London SE1 6NP	Right of access and rights relating to the maintenance of electrical apparatus as contained in a Transfer dated 7 April 1999 for the benefit of registered title SY685115
		Brigitte Agnes Tiller 4 Pains Hill House Pains Hill	Restrictive covenants relating to not erect any buildings without prior consent as contained in a Conveyance dated 1 January 1951 for the benefit of Pains Hill House
		Portsmouth Road Cobham KT11 1DL	Right to the free passage of service media as contained in a Conveyance dated 1 January 1951 for the benefit of Pains Hill House
		Paul John Tiller 4 Pains Hill House Pains Hill	Restrictive covenants relating to not erect any buildings without prior consent as contained in a Conveyance dated 1 January 1951 for the benefit of Pains Hill House
		Portsmouth Road Cobham KT11 1DL	Right to the free passage of service media as contained in a Conveyance dated 1 January 1951 for the benefit of Pains Hill House
		Peter John Edward Trew 1 Pains Hill House Pains Hill	Restrictive covenants relating to not erect any buildings without prior consent as contained in a Conveyance dated 1 January 1951 for the benefit of Pains Hill House
		Portsmouth Road Cobham KT11 1DL	Right to the free passage of service media as contained in a Conveyance dated 1 January 1951 for the benefit of Pains Hill House
		Diana Andreea Varbanescu 3 Pains Hill House Pains Hill	Restrictive covenants relating to not erect any buildings without prior consent as contained in a Conveyance dated 1 January 1951 for the benefit of Pains Hill House
		Portsmouth Road Cobham KT11 1DL	Right to the free passage of service media as contained in a Conveyance dated 1 January 1951 for the benefit of Pains Hill House



(1) Number on Plan	(2) Extent, description and situation of land or right to be acquired	(3) Name and Address	(4) Description of the right for which person in adjoining column might be entitled to make claim
8/7b	Temporary possession and use of 27 square metres, or thereabouts, of wooded area and shed situated to the east of Leighton House and to the south west of Stables Cottage, in the Borough of Elmbridge, designated as a registered park and garden Appears on Sheet 8	Pearl Edith Brown Fox House 6 Pains Hill House Pains Hill Portsmouth Road Cobham KT11 1DL	Restrictive covenants relating to not erect any buildings without prior consent as contained in a Conveyance dated 1 January 1951 for the benefit of Pains Hill House Right to the free passage of service media as contained in a Conveyance dated 1 January 1951 for the benefit of Pains Hill House
		Robert James Brown 23 Meadow Way Chigwell IG7 6LR	Restrictive covenants relating to not erect any buildings without prior consent as contained in a Conveyance dated 1 January 1951 for the benefit of Pains Hill House Right to the free passage of service media as contained in a Conveyance dated 1 January 1951 for the benefit of Pains Hill House
		Elmbridge Borough Council Civic Centre High Street Esher KT10 9SD	Restrictive covenants relating to not erect any buildings without prior consent as contained in a Conveyance dated 1 January 1951 for the benefit of Pains Hill House Right to the free passage of service media as contained in a Conveyance dated 1 January 1951 for the benefit of Pains Hill House
		Karuna Frances Lawrence 5 Pains Hill House Pains Hill Portsmouth Road Cobham KT11 1DL	Restrictive covenants relating to not erect any buildings without prior consent as contained in a Conveyance dated 1 January 1951 for the benefit of Pains Hill House Right to the free passage of service media as contained in a Conveyance dated 1 January 1951 for the benefit of Pains Hill House
		Roger Andrew Lawrence 5 Pains Hill House Pains Hill Portsmouth Road Cobham KT11 1DL	Restrictive covenants relating to not erect any buildings without prior consent as contained in a Conveyance dated 1 January 1951 for the benefit of Pains Hill House Right to the free passage of service media as contained in a Conveyance dated 1 January 1951 for the benefit of Pains Hill House
		Andrew James Lloyd-Eley 2 Pains Hill House Pains Hill Portsmouth Road Cobham KT11 1DL	Restrictive covenants relating to not erect any buildings without prior consent as contained in a Conveyance dated 1 January 1951 for the benefit of Pains Hill House Right to the free passage of service media as contained in a Conveyance dated 1 January 1951 for the benefit of Pains Hill House



	(2) Extent, description and situation of land or right to be acquired	(3) Name and Address	(4) Description of the right for which person in adjoining column might be entitled to make claim
8/7b (cont'd)		Lesley Lloyd-Eley 2 Pains Hill House Pains Hill Portsmouth Road Cobham KT11 1DL	Restrictive covenants relating to not erect any buildings without prior consent as contained in a Conveyance dated 1 January 1951 for the benefit of Pains Hill House Right to the free passage of service media as contained in a Conveyance dated 1 January 1951 for the benefit of Pains Hill House
		Gustav Sameul Mauer 3 Pains Hill House Pains Hill Portsmouth Road Cobham KT11 1DL	Restrictive covenants relating to not erect any buildings without prior consent as contained in a Conveyance dated 1 January 1951 for the benefit of Pains Hill House Right to the free passage of service media as contained in a Conveyance dated 1 January 1951 for the benefit of Pains Hill House
		Painshill Park Trust Limited Painshill Park Portsmouth Road Cobham KT11 1JE	Restrictive covenants relating to not erect any buildings without prior consent as contained in a Conveyance dated 1 January 1951 for the benefit of Pains Hill House Right to the free passage of service media as contained in a Conveyance dated 1 January 1951 for the benefit of Pains Hill House
		Brigitte Agnes Tiller 4 Pains Hill House Pains Hill Portsmouth Road Cobham KT11 1DL	Restrictive covenants relating to not erect any buildings without prior consent as contained in a Conveyance dated 1 January 1951 for the benefit of Pains Hill House Right to the free passage of service media as contained in a Conveyance dated 1 January 1951 for the benefit of Pains Hill House
		Paul John Tiller 4 Pains Hill House Pains Hill Portsmouth Road Cobham KT11 1DL	Restrictive covenants relating to not erect any buildings without prior consent as contained in a Conveyance dated 1 January 1951 for the benefit of Pains Hill House Right to the free passage of service media as contained in a Conveyance dated 1 January 1951 for the benefit of Pains Hill House
		Peter John Edward Trew 1 Pains Hill House Pains Hill Portsmouth Road Cobham KT11 1DL	Restrictive covenants relating to not erect any buildings without prior consent as contained in a Conveyance dated 1 January 1951 for the benefit of Pains Hill House Right to the free passage of service media as contained in a Conveyance dated 1 January 1951 for the benefit of Pains Hill House



(1) Number on Plan	(2) Extent, description and situation of land or right to be acquired	(3) Name and Address	(4) Description of the right for which person in adjoining column might be entitled to make claim
8/7b (cont'd)	or faile of right to be acquired	Diana Andreea Varbanescu 3 Pains Hill House Pains Hill Portsmouth Road Cobham KT11 1DL	Restrictive covenants relating to not erect any buildings without prior consent as contained in a Conveyance dated 1 January 1951 for the benefit of Pains Hill House Right to the free passage of service media as contained in a Conveyance dated 1 January 1951 for the benefit of Pains Hill House
8/8	All interests and rights in 15 square metres, or thereabouts, of electricity substation situated to the north west of Stables Cottage and to the south east of The Lodge, in the Borough of Elmbridge, designated as a registered park and garden Appears on Sheet 8	Pearl Edith Brown Fox House 6 Pains Hill House Pains Hill Portsmouth Road Cobham KT11 1DL	Restrictive covenants relating to not erect any buildings without prior consent as contained in a Conveyance dated 1 January 1951 for the benefit of Pains Hill House Right to the free passage of service media as contained in a Conveyance dated 1 January 1951 for the benefit of Pains Hill House
		Robert James Brown 23 Meadow Way Chigwell IG7 6LR	Restrictive covenants relating to not erect any buildings without prior consent as contained in a Conveyance dated 1 January 1951 for the benefit of Pains Hill House Right to the free passage of service media as contained in a Conveyance dated 1 January 1951 for the benefit of Pains Hill House
		Elmbridge Borough Council Civic Centre High Street Esher KT10 9SD	Restrictive covenants relating to not erect any buildings without prior consent as contained in a Conveyance dated 1 January 1951 for the benefit of Pains Hill House Right to the free passage of service media as contained in a Conveyance dated 1 January 1951 for the benefit of Pains Hill House
		Karuna Frances Lawrence 5 Pains Hill House Pains Hill Portsmouth Road Cobham KT11 1DL	Restrictive covenants relating to not erect any buildings without prior consent as contained in a Conveyance dated 1 January 1951 for the benefit of Pains Hill House Right to the free passage of service media as contained in a Conveyance dated 1 January 1951 for the benefit of Pains Hill House
		Roger Andrew Lawrence 5 Pains Hill House Pains Hill Portsmouth Road Cobham KT11 1DL	Restrictive covenants relating to not erect any buildings without prior consent as contained in a Conveyance dated 1 January 1951 for the benefit of Pains Hill House Right to the free passage of service media as contained in a Conveyance dated 1 January 1951 for the benefit of Pains Hill House



(1) Number on Plan	(2) Extent, description and situation of land or right to be acquired	(3) Name and Address	(4) Description of the right for which person in adjoining column might be entitled to make claim
8/8 (cont'd)		Andrew James Lloyd-Eley 2 Pains Hill House Pains Hill Portsmouth Road Cobham KT11 1DL	Restrictive covenants relating to not erect any buildings without prior consent as contained in a Conveyance dated 1 January 1951 for the benefit of Pains Hill House Right to the free passage of service media as contained in a Conveyance dated 1 January 1951 for the benefit of Pains Hill House
		Lesley Lloyd-Eley 2 Pains Hill House Pains Hill Portsmouth Road Cobham KT11 1DL	Restrictive covenants relating to not erect any buildings without prior consent as contained in a Conveyance dated 1 January 1951 for the benefit of Pains Hill House Right to the free passage of service media as contained in a Conveyance dated 1 January 1951 for the benefit of Pains Hill House
		Gustav Sameul Mauer 3 Pains Hill House Pains Hill Portsmouth Road Cobham KT11 1DL	Restrictive covenants relating to not erect any buildings without prior consent as contained in a Conveyance dated 1 January 1951 for the benefit of Pains Hill House Right to the free passage of service media as contained in a Conveyance dated 1 January 1951 for the benefit of Pains Hill House
		Painshill Park Trust Limited Painshill Park Portsmouth Road Cobham KT11 1JE	Restrictive covenants relating to not erect any buildings without prior consent as contained in a Conveyance dated 1 January 1951 for the benefit of Pains Hill House Right to the free passage of service media as contained in a Conveyance dated 1 January 1951 for the benefit of Pains Hill House
		Brigitte Agnes Tiller 4 Pains Hill House Pains Hill Portsmouth Road Cobham KT11 1DL	Restrictive covenants relating to not erect any buildings without prior consent as contained in a Conveyance dated 1 January 1951 for the benefit of Pains Hill House Right to the free passage of service media as contained in a Conveyance dated 1 January 1951 for the benefit of Pains Hill House
		Paul John Tiller 4 Pains Hill House Pains Hill Portsmouth Road Cobham KT11 1DL	Restrictive covenants relating to not erect any buildings without prior consent as contained in a Conveyance dated 1 January 1951 for the benefit of Pains Hill House Right to the free passage of service media as contained in a Conveyance dated 1 January 1951 for the benefit of Pains Hill House



(1) Number on Plan	(2) Extent, description and situation of land or right to be acquired	(3) Name and Address	(4) Description of the right for which person in adjoining column might be entitled to make claim
8/8 (cont'd)		Peter John Edward Trew 1 Pains Hill House Pains Hill Portsmouth Road Cobham KT11 1DL	Restrictive covenants relating to not erect any buildings without prior consent as contained in a Conveyance dated 1 January 1951 for the benefit of Pains Hill House Right to the free passage of service media as contained in a Conveyance dated 1 January 1951 for the benefit of Pains Hill House
		Diana Andreea Varbanescu 3 Pains Hill House Pains Hill Portsmouth Road Cobham KT11 1DL	Restrictive covenants relating to not erect any buildings without prior consent as contained in a Conveyance dated 1 January 1951 for the benefit of Pains Hill House Right to the free passage of service media as contained in a Conveyance dated 1 January 1951 for the benefit of Pains Hill House
8/12a	Acquisition of rights over and temporary possession and use of 177 square metres, or thereabouts, of public adopted highway (Byfleet Road) situated to the south of Manor Pond and to the north east of	Feltonfleet School Trust Limited Feltonfleet School Byfleet Road Cobham KT11 1DR	Restrictive covenant not to erect any additional signs that may interfere with the conduct of children as contained in a Transfer dated 13 November 1958 for the benefit Feltonfleet School
	Feltonfleet School, in the Borough of Elmbridge Appears on Sheet 8	Unknown	Restrictive covenant relating to land usage and construction as contained in a Conveyance dated 21 August 1928
		Unknown	Restrictive covenant relating to land usage and construction as contained in a Conveyance dated 21 December 1928
		Unknown	Restrictive covenant relating to construction and land use as contained in a Transfer dated 14 May 1935 for the benefit of unknown land



(1) Number on Plan	(2) Extent, description and situation of land or right to be acquired	(3) Name and Address	(4) Description of the right for which person in adjoining column might be entitled to make claim
8/14	All interests and rights in 146 square metres, or thereabouts, of public adopted highway (Byfleet Road) situated to the north east of Feltonfleet School and to the north west of Stables Cottage, in the	Burhill Developments Limited Burhill Walton-on-Thames KT12 4BX	Restrictive covenant not to erect buildings as contained in a Transfer dated 14 May 1935 for the benefit of adjoining land
	Borough of Elmbridge Appears on Sheet 8	Feltonfleet School Trust Limited Feltonfleet School	Restrictive covenant not to erect buildings as contained in a Transfer dated 14 May 1935 for the benefit of adjoining land
	746	Byfleet Road Cobham KT11 1DR	Restrictive covenant not to erect any additional signs that may interfere with the conduct of children as contained in a Transfer dated 13 November 1958 for the benefit Feltonfleet School
		Unknown	Restrictive covenant relating to construction and land use as contained in a Transfer dated 14 May 1935 for the benefit of unknown land
8/17	All interests and rights in 1,653 square metres, or thereabouts, of public adopted highway (Portsmouth Road (A3)), wooded area and overhead electricity distribution lines situated to the south east of Seven Hills Estate and to the north west of West Lodge, in the Borough of	Burhill Developments Limited Burhill Walton-on-Thames KT12 4BX	Restrictive covenant not to erect buildings as contained in a Transfer dated 14 May 1935 for the benefit of adjoining land
		Feltonfleet School Trust Limited Feltonfleet School	Restrictive covenant not to erect buildings as contained in a Transfer dated 14 May 1935 for the benefit of adjoining land
	Elmbridge Appears on Sheet 8	Byfleet Road Cobham KT11 1DR	Restrictive covenant not to erect any additional signs that may interfere with the conduct of children as contained in a Transfer dated 13 November 1958 for the benefit Feltonfleet School
		Unknown	Restrictive covenant relating to construction and land use as contained in a Transfer dated 14 May 1935 for the benefit of unknown land
8/26	All interests and rights in 171 square metres, or thereabouts, of roundabout (Portsmouth Road (A245)) situated to the east of Feltonfleet School and to the north west of East Lodge, in the Borough of Elmbridge Appears on Sheet 8	Unknown	Restrictive covenants and rentcharges that may have been imposed before 3 March 2009



(1) Number on Plan	(2) Extent, description and situation of land or right to be acquired	(3) Name and Address	(4) Description of the right for which person in adjoining column might be entitled to make claim
8/27	Temporary possession and use of 1,822 square metres, or thereabouts, of public adopted highway (Portsmouth Road (A245)) situated to the north of Clock House and to the south of Malandy, in the Borough of Elmbridge Appears on Sheet 8	Unknown	Restrictive covenants and rentcharges that may have been imposed before 3 March 2009
8/31a	All interests and rights in 4 square metres, or thereabouts, of public adopted highway (Esher Bypass (A3)) situated to the north east of Stables Cottage and to the south east of Caigers Cottage, in the Borough of	Donna Louise Lancaster 2 Glen Cottage Convent Lane Cobham KT11 1HB	Rights relating to service media and drainage as contained in a Transfer dated 19 June 1998 for the benefit of Glen Cottages
	Elmbridge Appears on Sheet 8	Notre Dame School Cobham Burwood House Burwood Park Convent Lane Cobham KT11 1HA	Right of way and rights relating to service media as contained in a Transfer dated 16 December 2016 for the benefit of SY842547
		Caroline Jayne Reid 1 Glen Cottage Convent Lane Cobham KT11 1HB	Rights relating to service media and drainage as contained in a Transfer dated 19 June 1998 for the benefit of Glen Cottages
		Southern Gas Networks plc St. Lawrence House Station Approach Horley RH6 9HJ	Unilateral notice in respect of gas apparatus
		Stewart John Worker 1 Glen Cottage Convent Lane Cobham KT11 1HB	Rights relating to service media and drainage as contained in a Transfer dated 19 June 1998 for the benefit of Glen Cottages



	(2) Extent, description and situation of land or right to be acquired	(3) Name and Address	(4) Description of the right for which person in adjoining column might be entitled to make claim
8/37	All interests and rights in 548 square metres, or thereabouts, of wooded area situated to the north east of Feltonfleet School and to the south west of Caigers Cottage, in the Borough of Elmbridge	Burhill Developments Limited Burhill Walton-on-Thames KT12 4BX	Restrictive covenant not to use the land otherwise than as playing fields or woodland as contained in a Transfer dated 22 February 1977 for the benefit of title number P141013
	Appears on Sheets 8 and 9	Unknown	Restrictive covenant relating to land usage and construction as contained in a Conveyance dated 21 August 1928 for the benefit of unknown land
8/37a	All interests and rights in 186 square metres, or thereabouts, of wooded area situated to the north east of Feltonfleet School and to the south west of Caigers Cottage, in the Borough of Elmbridge Appears on Sheet 8	Burhill Developments Limited Burhill Walton-on-Thames KT12 4BX	Restrictive covenant not to use the land otherwise than as playing fields or woodland as contained in a Transfer dated 22 February 1977 for the benefit of title number P141013
8/39	All interests and rights in 1,504 square metres, or thereabouts, of drain and woodland situated to the north of Seven Hills Estate and to the south west of Caigers Cottage, in the Borough of Elmbridge Appears on Sheet 9	Donna Louise Lancaster 2 Glen Cottage Convent Lane Cobham KT11 1HB	Rights relating to service media and drainage as contained in a Transfer dated 19 June 1998 for the benefit of Glen Cottages
		Notre Dame School Cobham Burwood House Burwood Park Convent Lane Cobham KT11 1HA	Right of way and rights relating to service media as contained in a Transfer dated 16 December 2016 for the benefit of SY842547
		Caroline Jayne Reid 1 Glen Cottage Convent Lane Cobham KT11 1HB	Rights relating to service media and drainage as contained in a Transfer dated 19 June 1998 for the benefit of Glen Cottages



(1) Number on Plan	(2) Extent, description and situation of land or right to be acquired	(3) Name and Address	(4) Description of the right for which person in adjoining column might be entitled to make claim
On Plan	or land or right to be acquired		
8/39 (con'd)		Southern Gas Networks plc St. Lawrence House Station Approach Horley RH6 9HJ	Unilateral notice in respect of gas apparatus
		Stewart John Worker 1 Glen Cottage Convent Lane Cobham KT11 1HB	Rights relating to service media and drainage as contained in a Transfer dated 19 June 1998 for the benefit of Glen Cottages
9/1	All interests and rights in 787 square metres, or thereabouts, of woodland and telecommunications apparatus situated to the north east of St George's Nursing Home and to the south east of Tudor House, in the Borough of Elmbridge Appears on Sheet 9	Donna Louise Lancaster 2 Glen Cottage Convent Lane Cobham KT11 1HB	Rights relating to service media and drainage as contained in a Transfer dated 19 June 1998 for the benefit of Glen Cottages
		Notre Dame School Cobham Burwood House Burwood Park Convent Lane Cobham KT11 1HA	Right of way and rights relating to service media as contained in a Transfer dated 16 December 2016 for the benefit of SY842547
		Caroline Jayne Reid 1 Glen Cottage Convent Lane Cobham KT11 1HB	Rights relating to service media and drainage as contained in a Transfer dated 19 June 1998 for the benefit of Glen Cottages
		Southern Gas Networks plc St. Lawrence House Station Approach Horley RH6 9HJ	Unilateral notice in respect of gas apparatus
		Stewart John Worker 1 Glen Cottage Convent Lane Cobham KT11 1HB	Rights relating to service media and drainage as contained in a Transfer dated 19 June 1998 for the benefit of Glen Cottages



(1) Number on Plan	(2) Extent, description and situation of land or right to be acquired	(3) Name and Address	(4) Description of the right for which person in adjoining column might be entitled to make claim
9/4a	Temporary possession and use of 230 square metres, or thereabouts, of wooded area situated to the north east of St George's Nursing Home and to the south west of Squirrel Wood, in the Borough of Elmbridge Appears on Sheet 9	Unknown	Unknown easements, rights and/or restrictions that may be in effect over this unregistered parcel of land
9/5b	All interests and rights in 23 square metres, or thereabouts, of an electrical site situated to the north east of St George's Nursing Home and to the south west of Squirrel Wood, in the Borough of Elmbridge Appears on Sheet 9	Feltonfleet School Trust Limited Feltonfleet School Byfleet Road Cobham KT11 1DR	Covenant to maintain fencing as contained in a Transfer dated 7 August 1991 for the benefit of Feltonfleet School
9/6	All interests and rights in 47 square metres, or thereabouts, of woodland situated to the north east of St George's Nursing Home and to the south west of Squirrel Wood, in the Borough of Elmbridge Appears on Sheet 9	Unknown	Unknown easements, rights and/or restrictions that may be in effect over this unregistered parcel of land
9/9	Temporary possession and use of 284 square metres, or thereabouts, of public adopted highway (Byfleet Road (A245)) situated to the north east of St George's Nursing Home and to the south west of Squirrel Wood, in the Borough of Elmbridge Appears on Sheet 9	Mark Stephen Bailey Old Lodge Seven Hills Road Cobham KT11 1EP Meghna Bailey Old Lodge Seven Hills Road Cobham KT11 1EP	Rights relating to water and soil as contained in a Transfer dated 29 April 1960 for the benefit of adjoining land Rights relating to water and soil as contained in a Transfer dated 29 April 1960 for the benefit of adjoining land



(1) Number on Plan	(2) Extent, description and situation of land or right to be acquired	(3) Name and Address	(4) Description of the right for which person in adjoining column might be entitled to make claim
9/10	Temporary possession and use of 106 square metres, or thereabouts, of public adopted highway (Byfleet Road (A245)) situated to the north east of St George's Nursing Home and to the south west of Tudor House, in the Borough of Elmbridge Appears on Sheet 9	Unknown	Unknown restrictive covenants as may have existed prior to 5 January 2009
9/12	Temporary possession and use of 36 square metres, or thereabouts, of scrubland and path situated to the south of Squirrel Wood and to the north west of The Cottage, in the Borough of Elmbridge Appears on Sheet 9	Donna Louise Lancaster 2 Glen Cottage Convent Lane Cobham KT11 1HB	Rights relating to service media and drainage as contained in a Transfer dated 19 June 1998 for the benefit of Glen Cottages
	Appears on Sneet 9	Notre Dame School Cobham Burwood House Burwood Park Convent Lane Cobham KT11 1HA	Right of way and rights relating to service media as contained in a Transfer dated 16 December 2016 for the benefit of SY842547
		Caroline Jayne Reid 1 Glen Cottage Convent Lane Cobham KT11 1HB	Rights relating to service media and drainage as contained in a Transfer dated 19 June 1998 for the benefit of Glen Cottages
		Southern Gas Networks plc St. Lawrence House Station Approach Horley RH6 9HJ	Unilateral notice in respect of gas apparatus
		Stewart John Worker 1 Glen Cottage Convent Lane Cobham KT11 1HB	Rights relating to service media and drainage as contained in a Transfer dated 19 June 1998 for the benefit of Glen Cottages



(1) Number on Plan	(2) Extent, description and situation of land or right to be acquired	(3) Name and Address	(4) Description of the right for which person in adjoining column might be entitled to make claim
9/13	Acquisition of rights over and temporary possession and use of 62 square metres, or thereabouts, of woodland, path and drain situated to the south east of Tudor House and to the north of The Cottage, in the Borough of Elmbridge Appears on Sheet 9	Donna Louise Lancaster 2 Glen Cottage Convent Lane Cobham KT11 1HB	Rights relating to service media and drainage as contained in a Transfer dated 19 June 1998 for the benefit of Glen Cottages
		Notre Dame School Cobham Burwood House Burwood Park Convent Lane Cobham KT11 1HA	Right of way and rights relating to service media as contained in a Transfer dated 16 December 2016 for the benefit of SY842547
		Caroline Jayne Reid 1 Glen Cottage Convent Lane Cobham KT11 1HB	Rights relating to service media and drainage as contained in a Transfer dated 19 June 1998 for the benefit of Glen Cottages
		Southern Gas Networks plc St. Lawrence House Station Approach Horley RH6 9HJ	Unilateral notice in respect of gas apparatus
		Stewart John Worker 1 Glen Cottage Convent Lane Cobham KT11 1HB	Rights relating to service media and drainage as contained in a Transfer dated 19 June 1998 for the benefit of Glen Cottages



(1) Number on Plan	(2) Extent, description and situation of land or right to be acquired	(3) Name and Address	(4) Description of the right for which person in adjoining column might be entitled to make claim
9/14	All interests and rights in 68 square metres, or thereabouts, of scrubland situated to the south of Squirrel Wood and to the south east of the Old Lodge, in the Borough of Elmbridge Appears on Sheet 9	Donna Louise Lancaster 2 Glen Cottage Convent Lane Cobham KT11 1HB	Rights relating to service media and drainage as contained in a Transfer dated 19 June 1998 for the benefit of Glen Cottages
		Notre Dame School Cobham Burwood House Burwood Park Convent Lane Cobham KT11 1HA	Right of way and rights relating to service media as contained in a Transfer dated 16 December 2016 for the benefit of SY842547
		Caroline Jayne Reid 1 Glen Cottage Convent Lane Cobham KT11 1HB	Rights relating to service media and drainage as contained in a Transfer dated 19 June 1998 for the benefit of Glen Cottages
		Southern Gas Networks plc St. Lawrence House Station Approach Horley RH6 9HJ	Unilateral notice in respect of gas apparatus
		Stewart John Worker 1 Glen Cottage Convent Lane Cobham KT11 1HB	Rights relating to service media and drainage as contained in a Transfer dated 19 June 1998 for the benefit of Glen Cottages



(1) Number on Plan	(2) Extent, description and situation of land or right to be acquired	(3) Name and Address	(4) Description of the right for which person in adjoining column might be entitled to make claim
10/1	All interests and rights in 2,202 square metres, or thereabouts, of motorway (London Orbital Motorway (M25)) situated to the south west of Holly Bush Stables and to the north west of Common Meadows, in the Borough of Guildford Appears on Sheet 10	Carol Elizabeth Hughesdon 27 Abbey Mews Amesbury Salisbury SP4 7EX	Rights relating to grazing, fishing, water mains, and maintenance of boundaries, roads, footpaths, watercourses and pipes as contained in a Transfer dated 25 March 1981
		Gillian Leila Kaile Beech Cottage Wisley Lane Wisley Woking GU23 6QN	Rights of way and rights relating to a sewer as contained in a Conveyance dated 11 October 1910 for the benefit of neighbouring land
		Ronald Stanley Kaile Beech Cottage Wisley Lane Wisley Woking GU23 6QN	Rights of way and rights relating to a sewer as contained in a Conveyance dated 11 October 1910 for the benefit of neighbouring land
		Thames Water Utilities Limited Clearwater Court Vastern Road Reading RG1 8DB	Rights of way and rights relating to a sewer as contained in a Conveyance dated 11 October 1910 for the benefit of neighbouring land
		Unknown	Restrictive covenant not to cause excessive noise, smell or nuisance as contained in a Transfer dated 16 July 1981 for the benefit of unknown land



(1) Number on Plan	(2) Extent, description and situation of land or right to be acquired	(3) Name and Address	(4) Description of the right for which person in adjoining column might be entitled to make claim
10/1a	All interests and rights in 72 square metres, or thereabouts, of private road (Muddy Lane) and public footpath (FP 3) under bridge carrying motorway (London Orbital Motorway (M25)) situated to the south west of Holly Bush Stables and to the north west of Common Meadows, in the Borough of Guildford Appears on Sheet 10	Carol Elizabeth Hughesdon 27 Abbey Mews Amesbury Salisbury SP4 7EX	Rights relating to grazing, fishing, water mains, and maintenance of boundaries, roads, footpaths, watercourses and pipes as contained in a Transfer dated 25 March 1981
		Gillian Leila Kaile Beech Cottage Wisley Lane Wisley Woking GU23 6QN	Rights of way and rights relating to a sewer as contained in a Conveyance dated 11 October 1910 for the benefit of neighbouring land
		Ronald Stanley Kaile Beech Cottage Wisley Lane Wisley Woking GU23 6QN	Rights of way and rights relating to a sewer as contained in a Conveyance dated 11 October 1910 for the benefit of neighbouring land
		Thames Water Utilities Limited Clearwater Court Vastern Road Reading RG1 8DB	Rights of way and rights relating to a sewer as contained in a Conveyance dated 11 October 1910 for the benefit of neighbouring land
		Unknown	Restrictive covenant not to cause excessive noise, smell or nuisance as contained in a Transfer dated 16 July 1981 for the benefit of unknown land



(1) Number on Plan	(2) Extent, description and situation of land or right to be acquired	(3) Name and Address	(4) Description of the right for which person in adjoining column might be entitled to make claim
10/1b	All interests and rights in 2,029 square metres, or thereabouts, of motorway (London Orbital Motorway (M25)) and wooded area situated to the south of Holly Bush Stables and to the west of Common Meadows, in	Carol Elizabeth Hughesdon 27 Abbey Mews Amesbury Salisbury SP4 7EX	Rights relating to grazing, fishing, water mains, and maintenance of boundaries, roads, footpaths, watercourses and pipes as contained in a Transfer dated 25 March 1981
	the Borough of Guildford Appears on Sheet 10	Gillian Leila Kaile Beech Cottage Wisley Lane Wisley Woking GU23 6QN	Rights of way and rights relating to a sewer as contained in a Conveyance dated 11 October 1910 for the benefit of neighbouring land
		Ronald Stanley Kaile Beech Cottage Wisley Lane Wisley Woking GU23 6QN	Rights of way and rights relating to a sewer as contained in a Conveyance dated 11 October 1910 for the benefit of neighbouring land
		Thames Water Utilities Limited Clearwater Court Vastern Road Reading RG1 8DB	Rights of way and rights relating to a sewer as contained in a Conveyance dated 11 October 1910 for the benefit of neighbouring land
		Unknown	Restrictive covenant not to cause excessive noise, smell or nuisance as contained in a Transfer dated 16 July 1981 for the benefit of unknown land



(1) Number on Plan	(2) Extent, description and situation of land or right to be acquired	(3) Name and Address	(4) Description of the right for which person in adjoining column might be entitled to make claim
10/1c	All interests and rights in 48 square metres, or thereabouts, of drain under bridge carrying motorway (London Orbital Motorway (M25)) situated to the south west of Holly Bush Stables and to the north west of Common Meadows, in the Borough of Guildford Appears on Sheet 10	Carol Elizabeth Hughesdon 27 Abbey Mews Amesbury Salisbury SP4 7EX	Rights relating to grazing, fishing, water mains, and maintenance of boundaries, roads, footpaths, watercourses and pipes as contained in a Transfer dated 25 March 1981
		Gillian Leila Kaile Beech Cottage Wisley Lane Wisley Woking GU23 6QN	Rights of way and rights relating to a sewer as contained in a Conveyance dated 11 October 1910 for the benefit of neighbouring land
		Ronald Stanley Kaile Beech Cottage Wisley Lane Wisley Woking GU23 6QN	Rights of way and rights relating to a sewer as contained in a Conveyance dated 11 October 1910 for the benefit of neighbouring land
		Thames Water Utilities Limited Clearwater Court Vastern Road Reading RG1 8DB	Rights of way and rights relating to a sewer as contained in a Conveyance dated 11 October 1910 for the benefit of neighbouring land
		Unknown	Restrictive covenant not to cause excessive noise, smell or nuisance as contained in a Transfer dated 16 July 1981 for the benefit of unknown land
10/4	All interests and rights in 182 square metres, or thereabouts, of motorway (London Orbital Motorway (M25)) and wooded area situated to the south of Holly Bush Stables and to the west of Common Meadows, in the Borough of Guildford Appears on Sheet 10	Unknown	The land is subject to the rights reserved by and the conditions contained in a Transfer dated 1 December 1913



(1) Number on Plan	(2) Extent, description and situation of land or right to be acquired	(3) Name and Address	(4) Description of the right for which person in adjoining column might be entitled to make claim
10/8	All interests and rights in 62 square metres, or thereabouts, of river, bed and bank (River Wey) under bridge carrying motorway (London Orbital Motorway (M25)) situated to the south east of Holly Bush Stables and to the west of Common Meadows, in the Borough of Guildford Appears on Sheet 10	The Royal Horticultural Society 80 Vincent Square London SW1P 2PE	Covenants relating to creation and maintenance of a boundary hedge, fence or wall as contained in a Transfer dated 23 May 2008 for the benefit of adjoining land
10/8a	All interests and rights in 47,203 square metres, or thereabouts, of motorway (London Orbital Motorway (M25)), woodland, embankment and footbridge carrying public footpath (FP 7) situated to the south east of Holly Bush Stables and to the north west of Woolger's Wood, in the Borough of Guildford Appears on Sheets 10 and 11	The Royal Horticultural Society 80 Vincent Square London SW1P 2PE	Covenants relating to creation and maintenance of a boundary hedge, fence or wall as contained in a Transfer dated 23 May 2008 for the benefit of adjoining land
11/2	Acquisition of rights over and temporary possession and use of 56,210 square metres, or thereabouts, of woodland, grassland, agricultural land, track and drain situated to the south of Buxton Wood and to the north west of Woolger's Wood, in the Borough of Guildford, designated as Common Land Appears on Sheet 11	Unknown	Right of way relating to bridge repairs as contained in a Deed dated 3 December 1869 for the benefit of unknown land Covenant to maintain and repair a bridge as contained in a Deed dated 3 December 1869



	(2) Extent, description and situation of land or right to be acquired	(3) Name and Address	(4) Description of the right for which person in adjoining column might be entitled to make claim
11/3	Acquisition of rights over and temporary possession and use of 4,428 square metres, or thereabouts, of agricultural land situated to the south of Buxton Wood and to the north west of Woolger's Wood, in the Borough of Guildford, designated as Common Land Appears on Sheet 11	Unknown	Right of way relating to bridge repairs as contained in a Deed dated 3 December 1869 for the benefit of unknown land Covenant to maintain and repair a bridge as contained in a Deed dated 3 December 1869
11/3a	All interests and rights in 5,333 square metres, or thereabouts, of woodland, agricultural land and track situated to the south of Buxton Wood and to the north west of Woolger's Wood, in the Borough of Guildford, designated as Common Land Appears on Sheet 11	Unknown	Right of way relating to bridge repairs as contained in a Deed dated 3 December 1869 for the benefit of unknown land Covenant to maintain and repair a bridge as contained in a Deed dated 3 December 1869
11/4	Acquisition of rights over and temporary possession and use of 31,453 square metres, or thereabouts, of grassland, track and woodland situated to the south of Buxton Wood and to the north west of Woolger's Wood, in the Borough of Guildford, designated as Common Land Appears on Sheets 11 and 27	Unknown	Right of way relating to bridge repairs as contained in a Deed dated 3 December 1869 for the benefit of unknown land Covenant to maintain and repair a bridge as contained in a Deed dated 3 December 1869
11/4a	All interests and rights in 388 square metres, or thereabouts, of grassland situated to the south of Buxton Wood and to the north west of Woolger's Wood, in the Borough of Guildford, designated as Common Land Appears on Sheet 11	Unknown	Right of way relating to bridge repairs as contained in a Deed dated 3 December 1869 for the benefit of unknown land Covenant to maintain and repair a bridge as contained in a Deed dated 3 December 1869



(2) Extent, description and situation of land or right to be acquired	(3) Name and Address	(4) Description of the right for which person in adjoining column might be entitled to make claim
Acquisition of rights over and temporary possession and use of 170 square metres, or thereabouts, of wooded area situated to the south east of Buxton Wood and to the north west of Woolger's Wood, in the Borough of Guildford, designated as Common Land Appears on Sheet 11	Unknown	Right of way relating to bridge repairs as contained in a Deed dated 3 December 1869 for the benefit of unknown land Covenant to maintain and repair a bridge as contained in a Deed dated 3 December 1869
All interests and rights in 301 square metres, or thereabouts, of motorway (London Orbital Motorway (M25))	Unknown	Rights of way and rights relating to timber as contained in a Transfer dated 22 January 1957 for the benefit of unknown land
Wood and to the north of Woolger's Wood, in the Borough of Guildford Appears on Sheet 11	Avia Willment c/o Paris Smith LLP 1 London Road Southampton SO15 2AE	Restrictive covenant relating to construction as contained in a Transfer dated 18 October 2001 for the benefit of registered title SY345817 Covenant to pay the appropriate percentage of any planning permission granted as contained in a Deed of Covenant dated 18 October 2001 for the benefit of land in title SY345817
	Brigit Sarah Willment c/o Paris Smith LLP 1 London Road Southampton SO15 2AE	Restrictive covenant relating to construction as contained in a Transfer dated 18 October 2001 for the benefit of registered title SY345817 Covenant to pay the appropriate percentage of any planning permission granted as contained in a Deed of Covenant dated 18 October 2001 for the benefit of land in title SY345817
	James Jonas Willment c/o Paris Smith LLP 1 London Road Southampton SO15 2AE	Restrictive covenant relating to construction as contained in a Transfer dated 18 October 2001 for the benefit of registered title SY345817 Covenant to pay the appropriate percentage of any planning permission granted as contained in a Deed of Covenant dated 18 October 2001 for the benefit of land in title SY345817
All interests and rights in 39 square metres, or thereabouts, of agricultural land situated to the south east of	Unknown	Rights of way and rights relating to timber as contained in a Transfer dated 22 January 1957 for the benefit of unknown land
Buxton Wood and to the north of Woolger's Wood, in the Borough of Guildford, designated as Common Land Appears on Sheet 11	Avia Willment c/o Paris Smith LLP 1 London Road Southampton SO15 2AE	Restrictive covenant relating to construction as contained in a Transfer dated 18 October 2001 for the benefit of registered title SY345817 Covenant to pay the appropriate percentage of any planning permission granted as contained in a Deed of Covenant dated 18 October 2001 for the benefit of land in title SY345817
	Extent, description and situation of land or right to be acquired Acquisition of rights over and temporary possession and use of 170 square metres, or thereabouts, of wooded area situated to the south east of Buxton Wood and to the north west of Woolger's Wood, in the Borough of Guildford, designated as Common Land Appears on Sheet 11 All interests and rights in 301 square metres, or thereabouts, of motorway (London Orbital Motorway (M25)) situated to the south east of Buxton Wood and to the north of Woolger's Wood, in the Borough of Guildford Appears on Sheet 11 All interests and rights in 39 square metres, or thereabouts, of agricultural land situated to the south east of Buxton Wood and to the north of Woolger's Wood, in the Borough of Guildford, designated as Common Land	Acquisition of rights over and temporary possession and use of 170 square metres, or thereabouts, of wooded area situated to the south east of Buxton Wood and to the north west of Woolger's Wood, in the Borough of Guildford, designated as Common Land Appears on Sheet 11 All interests and rights in 301 square metres, or thereabouts, of motorway (M25)) situated to the south east of Buxton Wood and to the north of Woolger's Wood, in the Borough of Guildford Appears on Sheet 11 All interests and rights in 301 square metres, or thereabouts, of motorway (M25)) situated to the south east of Buxton Wood and to the north of Woolger's Wood, in the Borough of Guildford Appears on Sheet 11 All interests and rights in 30 square metres, or thereabouts, of agricultural land situated to the south east of Buxton Wood and to the north of Woolger's Wood, in the Borough of Guildford, designated as Common Land Appears on Sheet 11 Name and Address Unknown Unknown Avia Willment c/o Paris Smith LLP 1 London Road Southampton SO15 2AE Unknown Avia Willment c/o Paris Smith LLP 1 London Road Southampton SO15 2AE Avia Willment c/o Paris Smith LLP 1 London Road Southampton Avia Willment c/o Paris Smith LLP 1 London Road Southampton SO15 2AE



(1) Number on Plan	(2) Extent, description and situation of land or right to be acquired	(3) Name and Address	(4) Description of the right for which person in adjoining column might be entitled to make claim
11/8 (cont'd)		Brigit Sarah Willment c/o Paris Smith LLP 1 London Road Southampton SO15 2AE	Restrictive covenant relating to construction as contained in a Transfer dated 18 October 2001 for the benefit of registered title SY345817 Covenant to pay the appropriate percentage of any planning permission granted as contained in a Deed of Covenant dated 18 October 2001 for the benefit of land in title SY345817
		James Jonas Willment c/o Paris Smith LLP 1 London Road Southampton SO15 2AE	Restrictive covenant relating to construction as contained in a Transfer dated 18 October 2001 for the benefit of registered title SY345817 Covenant to pay the appropriate percentage of any planning permission granted as contained in a Deed of Covenant dated 18 October 2001 for the benefit of land in title SY345817
11/8a	All interests and rights in 11 square metres, or thereabouts, of scrubland situated to the south east of Buxton	Unknown	Rights of way and rights relating to timber as contained in a Transfer dated 22 January 1957 for the benefit of unknown land
	Wood and to the north of Woolger's Wood, in the Borough of Guildford, designated as Open Space Appears on Sheet 11	Avia Willment c/o Paris Smith LLP 1 London Road Southampton SO15 2AE	Restrictive covenant relating to construction as contained in a Transfer dated 18 October 2001 for the benefit of registered title SY345817 Covenant to pay the appropriate percentage of any planning permission granted as contained in a Deed of Covenant dated 18 October 2001 for the benefit of land in title SY345817
		Brigit Sarah Willment c/o Paris Smith LLP 1 London Road Southampton	Restrictive covenant relating to construction as contained in a Transfer dated 18 October 2001 for the benefit of registered title SY345817 Covenant to pay the appropriate percentage of any planning permission granted as contained in a Deed of Covenant dated
		James Jonas Willment c/o Paris Smith LLP 1 London Road Southampton SO15 2AE	18 October 2001 for the benefit of land in title SY345817 Restrictive covenant relating to construction as contained in a Transfer dated 18 October 2001 for the benefit of registered title SY345817 Covenant to pay the appropriate percentage of any planning permission granted as contained in a Deed of Covenant dated 18 October 2001 for the benefit of land in title SY345817
11/9	Temporary possession and use of 18 square metres, or thereabouts, of agricultural land situated to the south east of Buxton Wood and to the north of Woolger's Wood, in the Borough of Guildford, designated as Common Land Appears on Sheet 11	Unknown	Rights of way and rights relating to timber as contained in a Transfer dated 22 January 1957 for the benefit of unknown land
		Avia Willment c/o Paris Smith LLP 1 London Road Southampton	Restrictive covenant relating to construction as contained in a Transfer dated 18 October 2001 for the benefit of registered title SY345817 Covenant to pay the appropriate percentage of any planning permission granted as contained in a Deed of Covenant dated
		SO15 2AE	18 October 2001 for the benefit of land in title SY345817



(1) Number on Plan	(2) Extent, description and situation of land or right to be acquired	(3) Name and Address	(4) Description of the right for which person in adjoining column might be entitled to make claim
11/9 (cont'd)		Brigit Sarah Willment c/o Paris Smith LLP 1 London Road Southampton SO15 2AE	Restrictive covenant relating to construction as contained in a Transfer dated 18 October 2001 for the benefit of registered title SY345817 Covenant to pay the appropriate percentage of any planning permission granted as contained in a Deed of Covenant dated 18 October 2001 for the benefit of land in title SY345817
		James Jonas Willment c/o Paris Smith LLP 1 London Road Southampton SO15 2AE	Restrictive covenant relating to construction as contained in a Transfer dated 18 October 2001 for the benefit of registered title SY345817 Covenant to pay the appropriate percentage of any planning permission granted as contained in a Deed of Covenant dated 18 October 2001 for the benefit of land in title SY345817
11/9a	Temporary possession and use of 18 square metres, or thereabouts, of scrubland situated to the south east of Buxton Wood and to the north of Woolger's Wood, in the Borough of Guildford, designated as Open Space Appears on Sheet 11	Unknown	Rights of way and rights relating to timber as contained in a Transfer dated 22 January 1957 for the benefit of unknown land
		Avia Willment c/o Paris Smith LLP 1 London Road Southampton SO15 2AE	Restrictive covenant relating to construction as contained in a Transfer dated 18 October 2001 for the benefit of registered title SY345817 Covenant to pay the appropriate percentage of any planning permission granted as contained in a Deed of Covenant dated 18 October 2001 for the benefit of land in title SY345817
		Brigit Sarah Willment c/o Paris Smith LLP 1 London Road Southampton SO15 2AE	Restrictive covenant relating to construction as contained in a Transfer dated 18 October 2001 for the benefit of registered title SY345817 Covenant to pay the appropriate percentage of any planning permission granted as contained in a Deed of Covenant dated 18 October 2001 for the benefit of land in title SY345817
		James Jonas Willment c/o Paris Smith LLP 1 London Road Southampton SO15 2AE	Restrictive covenant relating to construction as contained in a Transfer dated 18 October 2001 for the benefit of registered title SY345817 Covenant to pay the appropriate percentage of any planning permission granted as contained in a Deed of Covenant dated 18 October 2001 for the benefit of land in title SY345817
11/10	Temporary possession and use of 10 square metres, or thereabouts, of wooded area situated to the south east of Buxton Wood and to the north of Woolger's Wood, in the Borough of Guildford, designated as Common Land Appears on Sheet 11	Unknown	Rights relating to light and air as contained in a Transfer dated 3 December 1956 for the benefit of unknown land



(1) Number on Plan	(2) Extent, description and situation of land or right to be acquired	(3) Name and Address	(4) Description of the right for which person in adjoining column might be entitled to make claim
11/10a	Temporary possession and use of 19 square metres, or thereabouts, of wooded area situated to the south east of Buxton Wood and to the north of Woolger's Wood, in the Borough of Guildford, designated as Open Space Appears on Sheet 11	Unknown	Rights relating to light and air as contained in a Transfer dated 3 December 1956 for the benefit of unknown land
11/11	Temporary possession and use of 116 square metres, or thereabouts, of grassland and wooded area situated to the south east of Buxton Wood and to the north of Woolger's Wood, in the Borough of Guildford, designated as Common Land Appears on Sheet 11	Unknown	In respect of a corn rent annuity
11/12	All interests and rights in 40 square metres, or thereabouts, of woodland situated to the south east of Buxton Wood and to the north of Woolger's Wood, in the Borough of Guildford, designated as a Site of Special Scientific Interest Appears on Sheet 11	Unknown Avia Willment c/o Paris Smith LLP 1 London Road Southampton SO15 2AE Brigit Sarah Willment c/o Paris Smith LLP 1 London Road Southampton SO15 2AE James Jonas Willment c/o Paris Smith LLP 1 London Road Southampton SO15 2AE	Restrictive covenant relating to construction as contained in a Transfer dated 18 October 2001 for the benefit of registered title SY345817 Covenant to pay the appropriate percentage of any planning permission granted as contained in a Deed of Covenant dated 18 October 2001 for the benefit of land in title SY345817 Restrictive covenant relating to construction as contained in a Transfer dated 18 October 2001 for the benefit of registered title SY345817 Covenant to pay the appropriate percentage of any planning permission granted as contained in a Deed of Covenant dated 18 October 2001 for the benefit of land in title SY345817 Restrictive covenant relating to construction as contained in a Transfer dated 18 October 2001 for the benefit of land in title SY345817 Restrictive covenant relating to construction as contained in a Transfer dated 18 October 2001 for the benefit of registered title SY345817 Covenant to pay the appropriate percentage of any planning permission granted as contained in a Deed of Covenant dated 18 October 2001 for the benefit of land in title SY345817



	(2) Extent, description and situation of land or right to be acquired	(3) Name and Address	(4) Description of the right for which person in adjoining column might be entitled to make claim
11/14	Acquisition of rights over and temporary possession and use of 231 square metres, or thereabouts, of woodland, track and public bridleway	Unknown	Rights of way and rights relating to timber as contained in a Transfer dated 22 January 1957 for the benefit of unknown land
	(BW 8) situated to the south east of Buxton Wood and to the north of Woolger's Wood, in the Borough of	Avia Willment c/o Paris Smith LLP 1 London Road	Restrictive covenant relating to construction as contained in a Transfer dated 18 October 2001 for the benefit of registered title SY345817
	Guildford, designated as a Site of Special Scientific Interest Appears on Sheet 11	Southampton SO15 2AE	Covenant to pay the appropriate percentage of any planning permission granted as contained in a Deed of Covenant dated 18 October 2001 for the benefit of land in title SY345817
		James Jonas Willment c/o Paris Smith LLP 1 London Road	Restrictive covenant relating to construction as contained in a Transfer dated 18 October 2001 for the benefit of registered title SY345817
		Southampton SO15 2AE	Covenant to pay the appropriate percentage of any planning permission granted as contained in a Deed of Covenant dated 18 October 2001 for the benefit of land in title SY345817
11/14a	Acquisition of rights over and temporary possession and use of 50 square metres, or thereabouts, of	Unknown	Rights of way and rights relating to timber as contained in a Transfer dated 22 January 1957 for the benefit of unknown land
	woodland and private track situated to the south east of Buxton Wood and to the north of Woolger's Wood, in the Borough of Guildford, designated as	Avia Willment c/o Paris Smith LLP 1 London Road	Restrictive covenant relating to construction as contained in a Transfer dated 18 October 2001 for the benefit of registered title SY345817
	a Site of Special Scientific Interest Appears on Sheet 11	Southampton SO15 2AE	Covenant to pay the appropriate percentage of any planning permission granted as contained in a Deed of Covenant dated 18 October 2001 for the benefit of land in title SY345817
		Brigit Sarah Willment c/o Paris Smith LLP 1 London Road	Restrictive covenant relating to construction as contained in a Transfer dated 18 October 2001 for the benefit of registered title SY345817
		Southampton SO15 2AE	Covenant to pay the appropriate percentage of any planning permission granted as contained in a Deed of Covenant dated 18 October 2001 for the benefit of land in title SY345817
		James Jonas Willment c/o Paris Smith LLP 1 London Road	Restrictive covenant relating to construction as contained in a Transfer dated 18 October 2001 for the benefit of registered title SY345817
		Southampton SO15 2AE	Covenant to pay the appropriate percentage of any planning permission granted as contained in a Deed of Covenant dated 18 October 2001 for the benefit of land in title SY345817



	(2) Extent, description and situation of land or right to be acquired		(4) Description of the right for which person in adjoining column might be entitled to make claim
11/17	All interests and rights in 34,961 square metres, or thereabouts, of grassland, woodland and drain situated to the north of Buxton Wood	Unknown	Rights of way and rights relating to timber as contained in a Transfer dated 22 January 1957 for the benefit of unknown land
	and to the west of Foxwarren Park, in the Borough of Guildford Appears on Sheet 27	Avia Willment c/o Paris Smith LLP 1 London Road	Restrictive covenant relating to construction as contained in a Transfer dated 18 October 2001 for the benefit of registered title SY345817
	Appears on Sneet 27	Southampton SO15 2AE	Covenant to pay the appropriate percentage of any planning permission granted as contained in a Deed of Covenant dated 18 October 2001 for the benefit of land in title SY345817
		Brigit Sarah Willment c/o Paris Smith LLP 1 London Road	Restrictive covenant relating to construction as contained in a Transfer dated 18 October 2001 for the benefit of registered title SY345817
		Southampton SO15 2AE	Covenant to pay the appropriate percentage of any planning permission granted as contained in a Deed of Covenant dated 18 October 2001 for the benefit of land in title SY345817
		James Jonas Willment c/o Paris Smith LLP 1 London Road	Restrictive covenant relating to construction as contained in a Transfer dated 18 October 2001 for the benefit of registered title SY345817
		Southampton SO15 2AE	Covenant to pay the appropriate percentage of any planning permission granted as contained in a Deed of Covenant dated 18 October 2001 for the benefit of land in title SY345817
11/17a	All interests and rights in 11,125 square metres, or thereabouts, of grassland, woodland and drain situated to the north of Buxton Wood and to the west of Foxwarren Park, in the Borough of Guildford Appears on Sheet 27	Unknown	Rights of way and rights relating to timber as contained in a Transfer dated 22 January 1957 for the benefit of unknown land
		Avia Willment c/o Paris Smith LLP 1 London Road	Restrictive covenant relating to construction as contained in a Transfer dated 18 October 2001 for the benefit of registered title SY345817
		Southampton SO15 2AE	Covenant to pay the appropriate percentage of any planning permission granted as contained in a Deed of Covenant dated 18 October 2001 for the benefit of land in title SY345817
		Brigit Sarah Willment c/o Paris Smith LLP 1 London Road	Restrictive covenant relating to construction as contained in a Transfer dated 18 October 2001 for the benefit of registered title SY345817
		Southampton SO15 2AE	Covenant to pay the appropriate percentage of any planning permission granted as contained in a Deed of Covenant dated 18 October 2001 for the benefit of land in title SY345817
		James Jonas Willment c/o Paris Smith LLP 1 London Road	Restrictive covenant relating to construction as contained in a Transfer dated 18 October 2001 for the benefit of registered title SY345817
		Southampton SO15 2AE	Covenant to pay the appropriate percentage of any planning permission granted as contained in a Deed of Covenant dated 18 October 2001 for the benefit of land in title SY345817



(1) Number on Plan	(2) Extent, description and situation of land or right to be acquired	(3) Name and Address	(4) Description of the right for which person in adjoining column might be entitled to make claim
11/17b	All interests and rights in 3,000 square metres, or thereabouts, of grassland situated to the north of Buxton Wood and to the west of	Unknown	Rights of way and rights relating to timber as contained in a Transfer dated 22 January 1957 for the benefit of unknown land
	Foxwarren Park, in the Borough of Guildford Appears on Sheet 27	Avia Willment c/o Paris Smith LLP 1 London Road	Restrictive covenant relating to construction as contained in a Transfer dated 18 October 2001 for the benefit of registered title SY345817
		Southampton SO15 2AE	Covenant to pay the appropriate percentage of any planning permission granted as contained in a Deed of Covenant dated 18 October 2001 for the benefit of land in title SY345817
		Brigit Sarah Willment c/o Paris Smith LLP 1 London Road	Restrictive covenant relating to construction as contained in a Transfer dated 18 October 2001 for the benefit of registered title SY345817
		Southampton SO15 2AE	Covenant to pay the appropriate percentage of any planning permission granted as contained in a Deed of Covenant dated 18 October 2001 for the benefit of land in title SY345817
		James Jonas Willment c/o Paris Smith LLP 1 London Road	Restrictive covenant relating to construction as contained in a Transfer dated 18 October 2001 for the benefit of registered title SY345817
		Southampton SO15 2AE	Covenant to pay the appropriate percentage of any planning permission granted as contained in a Deed of Covenant dated 18 October 2001 for the benefit of land in title SY345817
11/17c	All interests and rights in 973 square metres, or thereabouts, of woodland, track and public bridleway (BW 8) situated to the north east of Buxton	Unknown	Rights of way and rights relating to timber as contained in a Transfer dated 22 January 1957 for the benefit of unknown land
	Wood and to the west of Foxwarren Park, in the Borough of Guildford Appears on Sheet 27	Avia Willment c/o Paris Smith LLP 1 London Road	Restrictive covenant relating to construction as contained in a Transfer dated 18 October 2001 for the benefit of registered title SY345817
		Southampton SO15 2AE	Covenant to pay the appropriate percentage of any planning permission granted as contained in a Deed of Covenant dated 18 October 2001 for the benefit of land in title SY345817
		Brigit Sarah Willment c/o Paris Smith LLP 1 London Road	Restrictive covenant relating to construction as contained in a Transfer dated 18 October 2001 for the benefit of registered title SY345817
		Southampton SO15 2AE	Covenant to pay the appropriate percentage of any planning permission granted as contained in a Deed of Covenant dated 18 October 2001 for the benefit of land in title SY345817
		James Jonas Willment c/o Paris Smith LLP 1 London Road	Restrictive covenant relating to construction as contained in a Transfer dated 18 October 2001 for the benefit of registered title SY345817
		Southampton SO15 2AE	Covenant to pay the appropriate percentage of any planning permission granted as contained in a Deed of Covenant dated 18 October 2001 for the benefit of land in title SY345817



(1) Number on Plan	(2) Extent, description and situation of land or right to be acquired	(3) Name and Address	(4) Description of the right for which person in adjoining column might be entitled to make claim
11/17d	All interests and rights in 18,992 square metres, or thereabouts, of grassland and woodland situated to the south east of Park Barn Farm and	Unknown	Rights of way and rights relating to timber as contained in a Transfer dated 22 January 1957 for the benefit of unknown land
	to the west of Foxwarren Park, in the Borough of Guildford Appears on Sheets 27 and 28	Avia Willment c/o Paris Smith LLP 1 London Road	Restrictive covenant relating to construction as contained in a Transfer dated 18 October 2001 for the benefit of registered title SY345817
	Appears on oneols 27 and 20	Southampton SO15 2AE	Covenant to pay the appropriate percentage of any planning permission granted as contained in a Deed of Covenant dated 18 October 2001 for the benefit of land in title SY345817
		Brigit Sarah Willment c/o Paris Smith LLP 1 London Road	Restrictive covenant relating to construction as contained in a Transfer dated 18 October 2001 for the benefit of registered title SY345817
		Southampton SO15 2AE	Covenant to pay the appropriate percentage of any planning permission granted as contained in a Deed of Covenant dated 18 October 2001 for the benefit of land in title SY345817
		James Jonas Willment c/o Paris Smith LLP 1 London Road	Restrictive covenant relating to construction as contained in a Transfer dated 18 October 2001 for the benefit of registered title SY345817
		Southampton SO15 2AE	Covenant to pay the appropriate percentage of any planning permission granted as contained in a Deed of Covenant dated 18 October 2001 for the benefit of land in title SY345817
11/17e	All interests and rights in 15,644 square metres, or thereabouts, of grassland situated to the south east of Park Barn Farm and to the west of Foxwarren Park, in the Borough of Guildford Appears on Sheets 27 and 28	Unknown	Rights of way and rights relating to timber as contained in a Transfer dated 22 January 1957 for the benefit of unknown land
		Avia Willment c/o Paris Smith LLP 1 London Road	Restrictive covenant relating to construction as contained in a Transfer dated 18 October 2001 for the benefit of registered title SY345817
		Southampton SO15 2AE	Covenant to pay the appropriate percentage of any planning permission granted as contained in a Deed of Covenant dated 18 October 2001 for the benefit of land in title SY345817
		Brigit Sarah Willment c/o Paris Smith LLP 1 London Road	Restrictive covenant relating to construction as contained in a Transfer dated 18 October 2001 for the benefit of registered title SY345817
		Southampton SO15 2AE	Covenant to pay the appropriate percentage of any planning permission granted as contained in a Deed of Covenant dated 18 October 2001 for the benefit of land in title SY345817
		James Jonas Willment c/o Paris Smith LLP 1 London Road	Restrictive covenant relating to construction as contained in a Transfer dated 18 October 2001 for the benefit of registered title SY345817
		Southampton SO15 2AE	Covenant to pay the appropriate percentage of any planning permission granted as contained in a Deed of Covenant dated 18 October 2001 for the benefit of land in title SY345817



	(2) Extent, description and situation of land or right to be acquired		(4) Description of the right for which person in adjoining column might be entitled to make claim
11/17f	All interests and rights in 36,699 square metres, or thereabouts, of	Unknown	Rights of way and rights relating to timber as contained in a Transfer dated 22 January 1957 for the benefit of unknown land
	grassland situated to the north east of Birchmere Scout Camp Site and to the west of Foxwarren Park, in the Borough of Guildford	Avia Willment c/o Paris Smith LLP 1 London Road	Restrictive covenant relating to construction as contained in a Transfer dated 18 October 2001 for the benefit of registered title SY345817
	Appears on Sheets 27 and 28	Southampton SO15 2AE	Covenant to pay the appropriate percentage of any planning permission granted as contained in a Deed of Covenant dated 18 October 2001 for the benefit of land in title SY345817
		Brigit Sarah Willment c/o Paris Smith LLP 1 London Road	Restrictive covenant relating to construction as contained in a Transfer dated 18 October 2001 for the benefit of registered title SY345817
		Southampton SO15 2AE	Covenant to pay the appropriate percentage of any planning permission granted as contained in a Deed of Covenant dated 18 October 2001 for the benefit of land in title SY345817
		James Jonas Willment c/o Paris Smith LLP 1 London Road	Restrictive covenant relating to construction as contained in a Transfer dated 18 October 2001 for the benefit of registered title SY345817
		Southampton SO15 2AE	Covenant to pay the appropriate percentage of any planning permission granted as contained in a Deed of Covenant dated 18 October 2001 for the benefit of land in title SY345817
11/17g	All interests and rights in 9,049 square metres, or thereabouts, of	Unknown	Rights of way and rights relating to timber as contained in a Transfer dated 22 January 1957 for the benefit of unknown land
	grassland and hut situated to the north of Birchmere Scout Camp Site Wood and to the south west of Foxwarren Park, in the Borough of Guildford Appears on Sheets 11, 12 and 27	Avia Willment c/o Paris Smith LLP 1 London Road	Restrictive covenant relating to construction as contained in a Transfer dated 18 October 2001 for the benefit of registered title SY345817
		Southampton SO15 2AE	Covenant to pay the appropriate percentage of any planning permission granted as contained in a Deed of Covenant dated 18 October 2001 for the benefit of land in title SY345817
		Brigit Sarah Willment c/o Paris Smith LLP 1 London Road	Restrictive covenant relating to construction as contained in a Transfer dated 18 October 2001 for the benefit of registered title SY345817
		Southampton SO15 2AE	Covenant to pay the appropriate percentage of any planning permission granted as contained in a Deed of Covenant dated 18 October 2001 for the benefit of land in title SY345817
		James Jonas Willment c/o Paris Smith LLP 1 London Road	Restrictive covenant relating to construction as contained in a Transfer dated 18 October 2001 for the benefit of registered title SY345817
		Southampton SO15 2AE	Covenant to pay the appropriate percentage of any planning permission granted as contained in a Deed of Covenant dated 18 October 2001 for the benefit of land in title SY345817



(1) Number on Plan	(2) Extent, description and situation of land or right to be acquired	(3) Name and Address	(4) Description of the right for which person in adjoining column might be entitled to make claim
11/17h	All interests and rights in 3,981 square metres, or thereabouts, of woodland situated to the south of Queen Annes Cottage and to the west of Foxwarren Park, in the Borough of Guildford Appears on Sheets 27 and 28	Unknown Avia Willment c/o Paris Smith LLP 1 London Road Southampton SO15 2AE Brigit Sarah Willment c/o Paris Smith LLP 1 London Road Southampton SO15 2AE James Jonas Willment c/o Paris Smith LLP 1 London Road Southampton SO15 2AE	Rights of way and rights relating to timber as contained in a Transfer dated 22 January 1957 for the benefit of unknown land Restrictive covenant relating to construction as contained in a Transfer dated 18 October 2001 for the benefit of registered title SY345817 Covenant to pay the appropriate percentage of any planning permission granted as contained in a Deed of Covenant dated 18 October 2001 for the benefit of registered title SY345817 Restrictive covenant relating to construction as contained in a Transfer dated 18 October 2001 for the benefit of registered title SY345817 Covenant to pay the appropriate percentage of any planning permission granted as contained in a Deed of Covenant dated 18 October 2001 for the benefit of registered title SY345817 Restrictive covenant relating to construction as contained in a Transfer dated 18 October 2001 for the benefit of registered title SY345817 Covenant to pay the appropriate percentage of any planning permission granted as contained in a Deed of Covenant dated 18 October 2001 for the benefit of registered title SY345817
11/17i	All interests and rights in 25,417 square metres, or thereabouts, of woodland situated to the north east of Birchmere Scout Camp Site and to the south west of Foxwarren Park, in the Borough of Guildford Appears on Sheet 28	Unknown Avia Willment c/o Paris Smith LLP 1 London Road Southampton SO15 2AE	Rights of way and rights relating to timber as contained in a Transfer dated 22 January 1957 for the benefit of unknown land Restrictive covenant relating to construction as contained in a Transfer dated 18 October 2001 for the benefit of registered title SY345817 Covenant to pay the appropriate percentage of any planning permission granted as contained in a Deed of Covenant dated 18 October 2001 for the benefit of registered title SY345817



Book of Reference			
(2) Extent, description and situation of land or right to be acquired	(3) Name and Address	(4) Description of the right for which person in adjoining column might be entitled to make claim	
	Brigit Sarah Willment c/o Paris Smith LLP 1 London Road Southampton SO15 2AE	Restrictive covenant relating to construction as contained in a Transfer dated 18 October 2001 for the benefit of registered title SY345817 Covenant to pay the appropriate percentage of any planning permission granted as contained in a Deed of Covenant dated 18 October 2001 for the benefit of registered title SY345817	
	James Jonas Willment c/o Paris Smith LLP 1 London Road Southampton SO15 2AE	Restrictive covenant relating to construction as contained in a Transfer dated 18 October 2001 for the benefit of registered title SY345817 Covenant to pay the appropriate percentage of any planning permission granted as contained in a Deed of Covenant dated 18 October 2001 for the benefit of registered title SY345817	
All interests and rights in 100 square metres, or thereabouts, of woodland situated to the south east of Park Barn Farm and to the west of Foxwarren Park, in the Borough of Guildford Appears on Sheet 28	Avia Willment c/o Paris Smith LLP 1 London Road Southampton SO15 2AE Brigit Sarah Willment c/o Paris Smith LLP 1 London Road Southampton SO15 2AE	Restrictive covenant relating to construction as contained in a Transfer dated 18 October 2001 for the benefit of registered title SY345817 Covenant to pay the appropriate percentage of any planning permission granted as contained in a Deed of Covenant dated 18 October 2001 for the benefit of registered title SY345817 Restrictive covenant relating to construction as contained in a Transfer dated 18 October 2001 for the benefit of registered title SY345817 Covenant to pay the appropriate percentage of any planning permission granted as contained in a Deed of Covenant dated 18 October 2001 for the benefit of registered title SY345817	
	James Jonas Willment c/o Paris Smith LLP 1 London Road Southampton SO15 2AE	Restrictive covenant relating to construction as contained in a Transfer dated 18 October 2001 for the benefit of registered title SY345817 Covenant to pay the appropriate percentage of any planning permission granted as contained in a Deed of Covenant dated 18 October 2001 for the benefit of registered title SY345817	
Acquisition of rights over and temporary possession and use of 228 square metres, or thereabouts, of track, wooded area and public bridleway (BW 8) situated to the south east of Buxton Wood and to the north of Woolger's Wood, in the Borough of Guildford, designated as a Site of Special Scientific Interest Appears on Sheets 11 and 12	Broadland Properties Limited 137 Scalby Road Scarborough YO12 6TB Unknown	Right of entry relating to felling and removal of trees as contained in a Transfer dated 3 December 1956 for the benefit of unknown land Rights relating to light and air as contained in a Transfer dated 3 December 1956 for the benefit of unknown land	
	All interests and rights in 100 square metres, or thereabouts, of woodland situated to the south east of Park Barn Farm and to the west of Foxwarren Park, in the Borough of Guildford Appears on Sheet 28 Acquisition of rights over and temporary possession and use of 228 square metres, or thereabouts, of track, wooded area and public bridleway (BW 8) situated to the south east of Buxton Wood and to the north of Woolger's Wood, in the Borough of Guildford, designated as a Site of Special Scientific Interest	(2) Extent, description and situation of land or right to be acquired Brigit Sarah Willment c/o Paris Smith LLP 1 London Road Southampton SO15 2AE All interests and rights in 100 square metres, or thereabouts, of woodland situated to the south east of Park Barn Farm and to the west of Foxwarren Park, in the Borough of Guildford Appears on Sheet 28 Acquisition of rights over and temporary possession and use of 228 square metres, or thereabouts, of track, wooded area and public bridleway (BW 8) situated to the south east of Buxton Wood and to the north of Woolger's Wood, in the Borough of Guildford, designated as Site of Special Scientific Interest	



(1) Number on Plan	(2) Extent, description and situation of land or right to be acquired	(3) Name and Address	(4) Description of the right for which person in adjoining column might be entitled to make claim
11/19	Acquisition of rights over and temporary possession and use of 2,954 square metres, or thereabouts, of woodland and public footpath (FP 11) situated to the north of Woolger's Wood and to the south east of Buxton Wood, in the Borough of Guildford, designated as a Site of Special Scientific Interest and Common Land Appears on Sheets 11 and 12	Ronald George Alderson Park Barn Farm Wisley Common Woking GU23 6QS	Right to connect to and use a water pipe as contained in a Transfer dated 3 December 1956 for the benefit of adjoining land
		Broadland Properties Limited 137 Scalby Road Scarborough YO12 6TB	Rights of entry relating to felling and removal of trees as contained in a Transfer dated 3 December 1956 for the benefit of unknown land
		Benjamin Ernest Ruddock Foxwarren Park Redhill Road Cobham KT11 1EG	Right to connect to and use a water pipe as contained in a Transfer dated 3 December 1956 for the benefit of adjoining land
		Unknown	Right to connect to and use the sewers drains and water pipes
		Unknown	Unknown rights as contained in a Transfer dated 3 December 1956 for the benefit of unknown land



(1) Number on Plan	(2) Extent, description and situation of land or right to be acquired	(3) Name and Address	(4) Description of the right for which person in adjoining column might be entitled to make claim
11/19a	Acquisition of rights over and temporary possession and use of 1,087 square metres, or thereabouts, of woodland situated to the north of Woolger's Wood and to the south east of Buxton Wood, in the Borough	Ronald George Alderson Park Barn Farm Wisley Common Woking GU23 6QS	Right to connect to and use a water pipe as contained in a Transfer dated 3 December 1956 for the benefit of adjoining land
	of Guildford, designated as a Site of Special Scientific Interest and Common Land Appears on Sheets 11 and 12	Broadland Properties Limited 137 Scalby Road Scarborough YO12 6TB	Rights of entry relating to felling and removal of trees as contained in a Transfer dated 3 December 1956 for the benefit of unknown land
		Benjamin Ernest Ruddock Foxwarren Park Redhill Road Cobham KT11 1EG	Right to connect to and use a water pipe as contained in a Transfer dated 3 December 1956 for the benefit of adjoining land
		Unknown	Right to connect to and use the sewers drains and water pipes
		Unknown	Unknown rights as contained in a Transfer dated 3 December 1956 for the benefit of unknown land
11/20	Acquisition of rights over and temporary possession and use of 146 square metres, or thereabouts, of woodland situated to the north of Woolger's Wood and to the south east of Buxton Wood, in the Borough	Ronald George Alderson Park Barn Farm Visley Common Voking GU23 6QS Right to connect to and use a water pipe as contained in a Transfer dated 3 December 1956 for the benefit of adjoining a discontained in a Transfer dated 3 December 1956 for the benefit of adjoining a discontained in a Transfer dated 3 December 1956 for the benefit of adjoining a discontained in a Transfer dated 3 December 1956 for the benefit of adjoining a discontained in a Transfer dated 3 December 1956 for the benefit of adjoining a discontained in a Transfer dated 3 December 1956 for the benefit of adjoining a discontained in a Transfer dated 3 December 1956 for the benefit of adjoining a discontained in a Transfer dated 3 December 1956 for the benefit of adjoining a discontained in a Transfer dated 3 December 1956 for the benefit of adjoining a discontained in a Transfer dated 3 December 1956 for the benefit of adjoining a discontained in a Transfer dated 3 December 1956 for the benefit of adjoining a discontained in a Transfer dated 3 December 1956 for the benefit of adjoining a discontained in a Transfer dated 3 December 1956 for the benefit of adjoining a discontained in a Transfer dated 3 December 1956 for the benefit of adjoining a discontained in a Transfer dated 3 December 1956 for the benefit of adjoining a discontained in a Transfer dated 3 December 1956 for the benefit of adjoining a discontained in a Transfer dated 3 December 1956 for the benefit of adjoining a discontained in a Transfer dated 3 December 1956 for the benefit of adjoining a discontained in a Transfer dated 3 December 1956 for the benefit of adjoining a discontained in a Transfer dated 3 December 1956 for the benefit of adjoining a discontained in a Transfer dated 3 December 1956 for the benefit of adjoining a discontained in a Transfer dated 3 December 1956 for the benefit of adjoining a discontained in a discontained i	
	of Guildford, designated as a Site of Special Scientific Interest and Common Land Appears on Sheet 11	Broadland Properties Limited 137 Scalby Road Scarborough YO12 6TB	Rights of entry relating to felling and removal of trees as contained in a Transfer dated 3 December 1956 for the benefit of unknown land
		Benjamin Ernest Ruddock Foxwarren Park Redhill Road Cobham KT11 1EG	Right to connect to and use a water pipe as contained in a Transfer dated 3 December 1956 for the benefit of adjoining land



(1) Number on Plan	(2) Extent, description and situation of land or right to be acquired	(3) Name and Address	(4) Description of the right for which person in adjoining column might be entitled to make claim
11/21	Acquisition of rights over and temporary possession and use of 2,816 square metres, or thereabouts, of woodland situated to the south east of Buxton Wood and to the north of Woolger's Wood, in the Borough of Guildford, designated as a Site of Special Scientific Interest and Common Land Appears on Sheets 11 and 12	Ronald George Alderson Park Barn Farm Wisley Common Woking GU23 6QS	Right to connect to and use a water pipe as contained in a Transfer dated 3 December 1956 for the benefit of adjoining land
		Broadland Properties Limited 137 Scalby Road Scarborough YO12 6TB	Rights of entry relating to felling and removal of trees as contained in a Transfer dated 3 December 1956 for the benefit of unknown land
		Benjamin Ernest Ruddock Foxwarren Park Redhill Road Cobham KT11 1EG	Right to connect to and use a water pipe as contained in a Transfer dated 3 December 1956 for the benefit of adjoining land
		Unknown	Right to connect to and use the sewers drains and water pipes
		Unknown	Unknown rights as contained in a Transfer dated 3 December 1956 for the benefit of unknown land
11/22	Acquisition of rights over and temporary possession and use of 21 square metres, or thereabouts, of wooded area situated to the south east of Buxton Wood and to the north of Woolger's Wood, in the Borough of Guildford, designated as Open Space Appears on Sheet 11	Unknown	Rights relating to light and air as contained in a Transfer dated 3 December 1956 for the benefit of unknown land
11/22a	Acquisition of rights over and temporary possession and use of 25 square metres, or thereabouts, of wooded area situated to the south east of Buxton Wood and to the north of Woolger's Wood, in the Borough of Guildford, designated as Common Land Appears on Sheet 11	Unknown	Rights relating to light and air as contained in a Transfer dated 3 December 1956 for the benefit of unknown land



(1) Number on Plan	(2) Extent, description and situation of land or right to be acquired	(3) Name and Address	(4) Description of the right for which person in adjoining column might be entitled to make claim
11/23	Acquisition of rights over and temporary possession and use of 304 square metres, or thereabouts, of woodland situated to the south east of Buxton Wood and to the north of Woolger's Wood, in the Borough of Guildford, designated as Common Land Appears on Sheets 11 and 12	Unknown	In respect of a corn rent annuity
11/25	Acquisition of rights over and temporary possession and use of 105 square metres, or thereabouts, of grassland and wooded area situated to the south east of Buxton Wood and to the north of Woolger's Wood, in the Borough of Guildford, designated as Common Land Appears on Sheets 11 and 12	Unknown	In respect of a corn rent annuity
11/28	All interests and rights in 320 square metres, or thereabouts, of grassland and wooded area situated to the south of Buxton Wood and to the north of Woolger's Wood, in the Borough of Guildford, designated as Common Land Appears on Sheets 11 and 12	Unknown	In respect of a corn rent annuity
11/28a	All interests and rights in 9,091 square metres, or thereabouts, of motorway (London Orbital Motorway (M25)) under bridge carrying track and public bridleway (BW 8) situated to the north of Birchmere Scout Campsite and to the south of Clearmount, in the Borough of Guildford Appears on Sheets 11 and 12	Broadland Properties Limited 137 Scalby Road Scarborough YO12 6TB Unknown	Right of entry relating to felling and removal of trees as contained in a Transfer dated 3 December 1956 for the benefit of unknown land Rights relating to light and air as contained in a Transfer dated 3 December 1956 for the benefit of unknown land



(1) Number on Plan	(2) Extent, description and situation of land or right to be acquired	(3) Name and Address	(4) Description of the right for which person in adjoining column might be entitled to make claim
11/29	Acquisition of rights over and temporary possession and use of 41,734 square metres, or thereabouts, of woodland, scrubland, drain and public footpath (FP 4) situated to the south east of Buxton Wood and to the west of Woolger's Wood, in the Borough of Guildford, designated as a Site of Special Scientific Interest and Common Land Appears on Sheets 11 and 22	Unknown	In respect of a corn rent annuity
11/31	All interest and rights in 370 square metres, or thereabouts, of woodland situated to the south east of Buxton Wood and to the north of Woolger's Wood, in the Borough of Guildford, designated as Open Space Appears on Sheets 11 and 12	Unknown	Rights relating to light and air as contained in a Transfer dated 3 December 1956 for the benefit of unknown land
11/32	All interest and rights in 37 square metres, or thereabouts, of woodland situated to the south east of Buxton Wood and to the north of Woolger's Wood, in the Borough of Guildford, designated as Common Land Appears on Sheets 11 and 12	Unknown	Rights relating to light and air as contained in a Transfer dated 3 December 1956 for the benefit of unknown land
12/1	All interests and rights in 51 square metres, or thereabouts, of wooded area situated to the south west of Clearmount and to the north of Birchmere Scout Camp Site, in the Borough of Guildford, designated as Common Land Appears on Sheet 12	Unknown	In respect of a corn rent annuity



(1) Number on Plan	(2) Extent, description and situation of land or right to be acquired	(3) Name and Address	(4) Description of the right for which person in adjoining column might be entitled to make claim
12/1c	Acquisition of rights over and temporary possession and use of 4 square metres, or thereabouts, of wooded area situated to the south west of Clearmount and to the north of Birchmere Scout Camp Site, in the Borough of Guildford, designated as Common Land Appears on Sheet 12	Unknown	In respect of a corn rent annuity
12/3	All interests and rights in 47 square metres, or thereabouts, of woodland and public bridleway (BW 8) situated to the south west of Clearmount and to the north of Birchmere Scout Camp Site, in the Borough of Guildford, designated as a Site of Special Scientific Interest and Common Land Appears on Sheet 12	Ronald George Alderson Park Barn Farm Wisley Common Woking GU23 6QS Unknown	Right of way as contained in a Deed dated 22 December 1964 for the benefit of registered title SY176150 Right of way as contained in a Deed dated 29 March 1990 for the benefit of registered title SY176150 In respect of a corn rent annuity
12/4	Acquisition of rights over and temporary possession and use of 1,031 square metres, or thereabouts, of woodland, track and public footpath (10) situated to the south west of Clearmount and to the north of Birchmere Scout Camp Site, in the Borough of Guildford, designated as a Site of Special Scientific Interest and Common Land Appears on Sheet 12	Ronald George Alderson Park Barn Farm Wisley Common Woking GU23 6QS Unknown	Right of way as contained in a Deed dated 22 December 1964 for the benefit of registered title SY176150 Right of way as contained in a Deed dated 29 March 1990 for the benefit of registered title SY176150 In respect of a corn rent annuity
12/4a	Acquisition of rights over and temporary possession and use of 835 square metres, or thereabouts, of woodland, track and public bridleway (BW 8) situated to the south west of Clearmount and to the north of Birchmere Scout Camp Site, in the Borough of Guildford, designated as a Site of Special Scientific Interest and Common Land Appears on Sheet 12	Ronald George Alderson Park Barn Farm Wisley Common Woking GU23 6QS Unknown	Right of way as contained in a Deed dated 22 December 1964 for the benefit of registered title SY176150 Right of way as contained in a Deed dated 29 March 1990 for the benefit of registered title SY176150 In respect of a corn rent annuity



Number	(2) Extent, description and situation	(3) Name and Address	(4) Description of the right for which person in adjoining column might be entitled to make claim
on Plan	of land or right to be acquired		
12/5	Temporary possession and use of 1,196 square metres, or thereabouts, of woodland and track situated to the south west of Clearmount and to the north east of Birchmere Scout Camp Site, in the Borough of Guildford, designated as a Site of Special Scientific Interest and Common Land Appears on Sheet 12	Ronald George Alderson Park Barn Farm Wisley Common Woking GU23 6QS Unknown	Right of way as contained in a Deed dated 22 December 1964 for the benefit of registered title SY176150 Right of way as contained in a Deed dated 29 March 1990 for the benefit of registered title SY176150 In respect of a corn rent annuity
12/5e	Acquisition of rights over and temporary possession and use of 54 square metres, or thereabouts, of grassland and wooded area situated to the south west of Clearmount and to the north west of Birchmere Scout Camp Site, in the Borough of Guildford, designated as Common Land Appears on Sheet 12	Unknown	In respect of a corn rent annuity
12/7	Acquisition of rights over and temporary possession and use of 163 square metres, or thereabouts, of woodland and public bridleway (BW 8) situated to the south west of Clearmount and to the north east of Birchmere Scout Camp Site, in the Borough of Guildford, designated as a Site of Special Scientific Interest and Common Land Appears on Sheet 12	Unknown	In respect of a corn rent annuity
12/11	Acquisition of rights over and temporary possession and use of 55 square metres, or thereabouts, of woodland situated to the south west of Clearmount and to the north east of Birchmere Scout Camp Site, in the Borough of Guildford, designated as a Site of Special Scientific Interest and Common Land Appears on Sheet 12	Unknown	In respect of a corn rent annuity



(1) Number on Plan	(2) Extent, description and situation of land or right to be acquired	(3) Name and Address	(4) Description of the right for which person in adjoining column might be entitled to make claim
12/14	All interests and rights in 82 square metres, or thereabouts, of woodland situated to the south west of Clearmount and to the north east of Birchmere Scout Camp Site, in the Borough of Guildford, designated as a Site of Special Scientific Interest and Common Land Appears on Sheet 12	Unknown	In respect of a corn rent annuity
12/16	All interests and rights in 367 square metres, or thereabouts, of woodland and public bridleway (BW 8) situated to the south west of Clearmount and to the north east of Birchmere Scout Camp Site, in the Borough of Guildford, designated as a Site of Special Scientific Interest and Common Land Appears on Sheet 12	Unknown	In respect of a corn rent annuity
12/17	Acquisition of rights over and temporary possession and use of 5 square metres, or thereabouts, of woodland situated to the south of Clearmount and to the north east of Birchmere Scout Camp Site, in the Borough of Guildford, designated as a Site of Special Scientific Interest and Common Land Appears on Sheet 12	Unknown	In respect of a corn rent annuity
12/23	Acquisition of rights over and temporary possession and use of 6 square metres, or thereabouts, of wooded area situated to the south of Clearmount and to the north east of Birchmere Scout Camp Site, in the Borough of Guildford, designated as a Site of Special Scientific Interest and Common Land Appears on Sheet 12	Unknown	In respect of a corn rent annuity



(1) Number on Plan	(2) Extent, description and situation of land or right to be acquired	(3) Name and Address	(4) Description of the right for which person in adjoining column might be entitled to make claim
12/25	Acquisition of rights over and temporary possession and use of 1,996 square metres, or thereabouts, of drain, track, grassland and woodland situated to the north west of Cockcrow Hill and to the north east of Birchmere Scout Camp Site, in the Borough of Guildford, designated as a Site of Special Scientific Interest and Common Land Appears on Sheet 12	Unknown	In respect of a corn rent annuity
12/25a	Temporary possession and use of 528 square metres, or thereabouts, of track and woodland situated to the north west of Cockcrow Hill and to the north east of Birchmere Scout Camp Site, in the Borough of Guildford, designated as a Site of Special Scientific Interest and Common Land Appears on Sheet 12	Unknown	In respect of a corn rent annuity
12/25b	Acquisition of rights over and temporary possession and use of 315 square metres, or thereabouts, of woodland situated to the north west of Cockcrow Hill and to the north east of Birchmere Scout Camp Site, in the Borough of Guildford, designated as a Site of Special Scientific Interest and Common Land Appears on Sheet 12	Southern Gas Networks plc St. Lawrence House Station Approach Horley RH6 9HJ Unknown	Rights relating to laying and maintaining a gas main pipe as contained in a Deed dated 28 April 1980 In respect of a corn rent annuity
12/25c	Acquisition of rights over and temporary possession and use of 723 square metres, or thereabouts, of woodland situated to the north west of Cockcrow Hill and to the north east of Birchmere Scout Camp Site, in the Borough of Guildford, designated as a Site of Special Scientific Interest and Common Land Appears on Sheet 12	Unknown	In respect of a corn rent annuity



	Book of Reference			
(1) Number on Plan	(2) Extent, description and situation of land or right to be acquired	(3) Name and Address	(4) Description of the right for which person in adjoining column might be entitled to make claim	
12/25d	Temporary possession and use of 822 square metres, or thereabouts, of woodland and scrubland situated to the north west of Cockcrow Hill and to the north east of Birchmere Scout Camp Site, in the Borough of Guildford, designated as a Site of Special Scientific Interest and Common Land Appears on Sheet 12	Southern Gas Networks plc St. Lawrence House Station Approach Horley RH6 9HJ Unknown	Rights relating to laying and maintaining a gas main pipe as contained in a Deed dated 28 April 1980 In respect of a corn rent annuity	
12/27	Acquisition of rights over and temporary possession and use of 335 square metres, or thereabouts, of track, wooded area and public bridleway (BW 8) situated to the south west of Clearmount and to the north of Birchmere Scout Camp Site, in the Borough of Guildford, designated as a Site of Special Scientific Interest Appears on Sheet 12	Broadland Properties Limited 137 Scalby Road Scarborough YO12 6TB	Right of entry relating to felling and removal of trees as contained in a Transfer dated 3 December 1956 for the benefit of unknown land	
12/28	Acquisition of rights over and temporary possession and use of 184 square metres, or thereabouts, of track and public bridleway (BW 8) situated to the south west of Clearmount and to the north east of Birchmere Scout Camp Site, in the Borough of Guildford, designated as a Site of Special Scientific Interest Appears on Sheet 12	Broadland Properties Limited 137 Scalby Road Scarborough YO12 6TB	Right of entry relating to felling and removal of trees as contained in a Transfer dated 3 December 1956 for the benefit of unknown land	
12/29	All interests and rights in 504 square metres, or thereabouts, of track, woodland, public footpath (FP 11) and public bridleway (BW 8) situated to the south west of Clearmount and to the north east of Birchmere Scout Camp Site, in the Borough of Guildford, designated as a Site of Special Scientific Interest Appears on Sheet 12	Broadland Properties Limited 137 Scalby Road Scarborough YO12 6TB	Right of entry relating to felling and removal of trees as contained in a Transfer dated 3 December 1956 for the benefit of unknown land	



(1) Number on Plan	(2) Extent, description and situation of land or right to be acquired	(3) Name and Address	(4) Description of the right for which person in adjoining column might be entitled to make claim
12/30	Acquisition of rights over and temporary possession and use of 10 square metres, or thereabouts, of track situated to the south west of Clearmount and to the north east of Birchmere Scout Camp Site, in the Borough of Guildford, designated as a Site of Special Scientific Interest Appears on Sheet 12	Broadland Properties Limited 137 Scalby Road Scarborough YO12 6TB	Right of entry relating to felling and removal of trees as contained in a Transfer dated 3 December 1956 for the benefit of unknown land
12/31	Acquisition of rights over and temporary possession and use of 211 square metres, or thereabouts, of woodland and public footpath (FP 11) situated to the south of Clearmount and to the north east of Birchmere Scout Camp Site, in the Borough of Guildford, designated as a Site of Special Scientific Interest and Common Land Appears on Sheet 12	Unknown	Right to connect to and use the sewers drains and water pipes Unknown rights as contained in a Transfer dated 3 December 1956 for the benefit of unknown land
12/32	All interests and rights in 268 square metres, or thereabouts, of woodland and public footpath (FP 11) situated to the south of Clearmount and to the north east of Birchmere Scout Camp Site, in the Borough of Guildford, designated as a Site of Special Scientific Interest and Common Land Appears on Sheet 12	Unknown	Right to connect to and use the sewers drains and water pipes Unknown rights as contained in a Transfer dated 3 December 1956 for the benefit of unknown land
12/33	All interests and rights in 499 square metres, or thereabouts, of woodland and path situated to the south of Clearmount and to the north east of Birchmere Scout Camp Site, in the Borough of Guildford, designated as a Site of Special Scientific Interest and Common Land Appears on Sheet 12	Broadland Properties Limited 137 Scalby Road Scarborough YO12 6TB	Right of entry relating to felling and removal of trees as contained in a Transfer dated 3 December 1956 for the benefit of unknown land



(1) Number on Plan	(2) Extent, description and situation of land or right to be acquired	(3) Name and Address	(4) Description of the right for which person in adjoining column might be entitled to make claim
12/34	Acquisition of rights over and temporary possession and use of 1,198 square metres, or thereabouts, of woodland and public footpath (FP 11) situated to the south east of Clearmount and to the north east of Birchmere Scout Camp Site, in the Borough of Guildford, designated as a Site of Special Scientific Interest and Common Land Appears on Sheet 12	Unknown	In respect of a corn rent annuity
12/34a	Acquisition of rights over and temporary possession and use of 76 square metres, or thereabouts, of woodland and path situated to the south east of Clearmount and to the north east of Birchmere Scout Camp Site, in the Borough of Guildford, designated as a Site of Special Scientific Interest and Common Land Appears on Sheet 12	Unknown	In respect of a corn rent annuity
12/34b	Acquisition of rights over and temporary possession and use of 349 square metres, or thereabouts, of woodland and path situated to the south east of Clearmount and to the north east of Birchmere Scout Camp Site, in the Borough of Guildford, designated as a Site of Special Scientific Interest and Common Land Appears on Sheet 12	Southern Gas Networks plc St. Lawrence House Station Approach Horley RH6 9HJ Unknown	Rights relating to laying and maintaining a gas main pipe as contained in a Deed dated 28 April 1980 In respect of a corn rent annuity




(1) Number on Plan	(2) Extent, description and situation of land or right to be acquired	(3) Name and Address	(4) Description of the right for which person in adjoining column might be entitled to make claim
12/34c	Acquisition of rights over and temporary possession and use of 2,262 square metres, or thereabouts, of woodland and public footpath (FP 11) situated to the south east of Clearmount and to the north east of Birchmere Scout Camp Site, in the	Southern Gas Networks plc St. Lawrence House Station Approach Horley RH6 9HJ	Rights relating to laying and maintaining a gas main pipe as contained in a Deed dated 28 April 1980
	Borough of Guildford, designated as a Site of Special Scientific Interest and Common Land Appears on Sheet 12	Unknown	In respect of a corn rent annuity
13/3	All interests and rights in 73,926 square metres, or thereabouts, of motorway (London Orbital Motorway (M25)) and woodland situated to the south of Breach Hill Wood and to the north of Telegraph Hill, in the Borough of Elmbridge Appears on Sheets 13 and 14	Sally Katherine Benthall 12 Macaulay Road London SW4 0QX	Covenant to maintain boundaries as contained in a Transfer dated 15 August 1984 for the benefit of adjoining land
		Timothy John Ranger 17 Faroe Road London W14 0EL	Covenant to maintain boundaries as contained in a Transfer dated 15 August 1984 for the benefit of adjoining land
		Woodlands Ash Limited The Highlands London Road Addington West Malling ME19 5AL	Covenant to maintain boundaries as contained in a Transfer dated 15 August 1984 for the benefit of adjoining land
13/9	Temporary possession and use of 4,733 square metres, or thereabouts, of woodland (Breach Hill Wood) situated to the east of Sandpit Hill and to the north west of The Cottage, in the Borough of Elmbridge Appears on Sheet 13	Woodlands Ash Limited The Highlands London Road Addington West Malling ME19 5AL	Rights relating to sewage, gas and electricity as contained in an Assent dated 10 October 2003 for the benefit of registered title SY723799



(1) Number on Plan	(2) Extent, description and situation of land or right to be acquired	(3) Name and Address	(4) Description of the right for which person in adjoining column might be entitled to make claim
13/9a	All interests and rights in 827 square metres, or thereabouts, of woodland (Breach Hill Wood) situated to the east of Sandpit Hill and to the north west of The Cottage, in the Borough of Elmbridge Appears on Sheet 13	Woodlands Ash Limited The Highlands London Road Addington West Malling ME19 5AL	Rights relating to sewage, gas and electricity as contained in an Assent dated 10 October 2003 for the benefit of registered title SY723799
13/9b	Acquisition of rights over and temporary possession and use of 80 square metres, or thereabouts, of woodland (Breach Hill Wood) situated to the east of Sandpit Hill and to the north west of The Cottage, in the Borough of Elmbridge Appears on Sheet 13	Woodlands Ash Limited The Highlands London Road Addington West Malling ME19 5AL	Rights relating to sewage, gas and electricity as contained in an Assent dated 10 October 2003 for the benefit of registered title SY723799
13/9c	Acquisition of rights over and temporary possession and use of 801 square metres, or thereabouts, of woodland (Breach Hill Wood) situated to the east of Sandpit Hill and to the north west of The Cottage, in the Borough of Elmbridge Appears on Sheet 13	Woodlands Ash Limited The Highlands London Road Addington West Malling ME19 5AL	Rights relating to sewage, gas and electricity as contained in an Assent dated 10 October 2003 for the benefit of registered title SY723799
14/7	All interests and rights in 30 square metres, or thereabouts, of wooded area situated to the south east of The Lodge and to the north of Clock Tower Farm, in the Borough of Elmbridge Appears on Sheet 14	Highways England Company Limited Bridge House 1 Walnut Tree Close Guildford GU1 4LZ	Rights relating to drainage as contained in a Transfer dated 23 November 1990 for the benefit of adjoining land Rights relating to use and maintenance of a culvert as contained in a Deed dated 19 March 2010 for the benefit of registered title SY771393



(1) Number on Plan	(2) Extent, description and situation of land or right to be acquired	(3) Name and Address	(4) Description of the right for which person in adjoining column might be entitled to make claim
14/10	No interests or rights to be acquired in 3,180 square metres, or thereabouts, of motorway (London Orbital Motorway (M25)), path, woodland and footbridge carrying private road and public bridleway	Sally Katherine Benthall 12 Macaulay Road London SW4 0QX	Covenant to maintain boundaries as contained in a Transfer dated 15 August 1984 for the benefit of adjoining land
	(BW 69) over motorway situated to the east of The Semaphore Tower and to the west of The Lodge, in the	Brian Charles Cooke Suite 6 The Saxe-Coburg Hatchford Manor	Covenants relating to maintenance of a well and pumping plant and not to fell trees as contained in a Conveyance dated 11 October 1940 for the benefit of Hatchford Park Estate
	Borough of Elmbridge which remains as Historic Common Land Appears on Sheet 14	Ockham Lane Cobham KT11 1LH	Right of access relating to maintenance of fences and hedges as contained in a Conveyance dated 11 October 1940 for the benefit of Hatchford Park Estate
		Peter Douglas Hardyment Flat 7 Hatchford Manor	Covenants relating to maintenance of a well and pumping plant and not to fell trees as contained in a Conveyance dated 11 October 1940 for the benefit of Hatchford Park Estate
		Ockham Lane Cobham KT11 1LH	Right of access relating to maintenance of fences and hedges as contained in a Conveyance dated 11 October 1940 for the benefit of Hatchford Park Estate
		Eric Harris Flat 5 Hatchford Manor	Covenants relating to maintenance of a well and pumping plant and not to fell trees as contained in a Conveyance dated 11 October 1940 for the benefit of Hatchford Park Estate
		Ockham Lane Cobham KT11 1LH	Right of access relating to maintenance of fences and hedges as contained in a Conveyance dated 11 October 1940 for the benefit of Hatchford Park Estate
		Hatchford Manor Freehold Limited c/o Fairoak Estate Management Limited	Covenants relating to maintenance of a well and pumping plant and not to fell trees as contained in a Conveyance dated 11 October 1940 for the benefit of Hatchford Park Estate
		Building 3 Chiswick Park 566 Chiswick High Road London W4 5YA	Right of access relating to maintenance of fences and hedges as contained in a Conveyance dated 11 October 1940 for the benefit of Hatchford Park Estate





(1) Number on Plan	(2) Extent, description and situation of land or right to be acquired	(3) Name and Address	(4) Description of the right for which person in adjoining column might be entitled to make claim
14/10 (cont'd)		Christopher John Norman New March House Horsley Road Cobham KT11 3JY	Restrictive covenants relating to maintenance of the surface of the access road as contained in a Deed dated 30 August 2000 for the benefit of registered title SY434274 Restrictive covenant relating to maintaining the access road as contained in a Deed dated 30 August 2000
		Timothy John Ranger 17 Faroe Road London W14 0EL	Covenant to maintain boundaries as contained in a Transfer dated 15 August 1984 for the benefit of adjoining land
		Unknown	Covenants relating to maintenance of a well and pumping plant and not to fell trees as contained in a Conveyance dated 11 October 1940 for the benefit of Hatchford Park Estate
		Unknown	Right of access relating to maintenance of fences and hedges as contained in a Conveyance dated 11 October 1940 for the benefit of Hatchford Park Estate
		Woodlands Ash Limited The Highlands London Road Addington West Malling ME19 5AL	Covenant to maintain boundaries as contained in a Transfer dated 15 August 1984 for the benefit of adjoining land



(1) Number on Plan	(2) Extent, description and situation of land or right to be acquired	(3) Name and Address	(4) Description of the right for which person in adjoining column might be entitled to make claim
14/11	All interests and rights in 53,494 square metres, or thereabouts, of motorway (London Orbital Motorway (M25)), path and woodland under footbridge carrying private road and public bridleway (BW 69) situated to	Christopher John Norman New March House Horsley Road Cobham KT11 3JY	Restrictive covenants relating to maintenance of the surface of the access road as contained in a Deed dated 30 August 2000 for the benefit of registered title SY434274 Restrictive covenant relating to maintaining the access road as contained in a Deed dated 30 August 2000
	the south of Lodge Copse and to the north of Clock Tower Farm, in the Borough of Elmbridge Appears on Sheets 14 and 15	Clementine Sian Damante Shipp Brook Cottage Hatchford Park Ockham Lane Cobham KT11 1LW	Covenant relating to fencing as contained in a Conveyance dated 7 January 1993 for the benefit of adjoining land
		Southern Gas Networks plc St. Lawrence House Station Approach Horley RH6 9HJ	Rights to lay, use and maintain a gas main or pipe as contained in a Deed dated 12 October 1981
		Surrey County Council c/o Head of Legal Services County Hall Penrhyn Road Kingston upon Thames KT1 2DN	Covenant relating to fencing as contained in a Conveyance dated 7 January 1993 for the benefit of adjoining land
15/4	All interests and rights in 600 square metres, or thereabouts, of motorway (London Orbital Motorway (M25)) under bridge carrying public adopted highway (Ockham Lane) situated to the north east of Little Brickfield Copse and to the south east of Pointers Green, in the Borough of Elmbridge Appears on Sheet 15	Southern Gas Networks plc St. Lawrence House Station Approach Horley RH6 9HJ	Rights to lay, use and maintain a gas main or pipe as contained in a Deed dated 12 October 1981



(1) Number on Plan	(2) Extent, description and situation of land or right to be acquired	(3) Name and Address	(4) Description of the right for which person in adjoining column might be entitled to make claim
15/5	All interests and rights in 11,708 square metres, or thereabouts, of motorway (London Orbital Motorway (M25)) situated to the east of Little Brickfield Copse and to the south east of Pointers Green, in the Borough of Elmbridge Appears on Sheets 15 and 16	Southern Gas Networks plc St. Lawrence House Station Approach Horley RH6 9HJ	Rights to lay, use and maintain a gas main or pipe as contained in a Deed dated 12 October 1981
15/7	All interests and rights in 252 square metres, or thereabouts, of motorway (London Orbital Motorway (M25)) and path situated to the south east of Poynters Farm and to the north east of Little Brickfield Copse, in the Borough of Elmbridge	Highways England Company Limited Bridge House 1 Walnut Tree Close Guildford GU1 4LZ	Rights of entry to cleanse, deepen, widen and maintain an existing watercourse and construct and maintain a headwall, together with the right to repair, inspect, alter, replace and remove the same as contained in a Deed of Grant dated 10 October 1994 for the benefit of the M25 London Orbital Motorway
	Appears on Sheets 15 and 16	Southern Gas Networks plc St. Lawrence House Station Approach Horley RH6 9HJ	Rights to lay, use and maintain a gas main or pipe as contained in a Deed dated 12 October 1981
		Unknown	Restrictive covenants not to erect any buildings, not to place any temporary erection or structure, not to erect any advertisement boards or notices, and not to place any caravan house on wheels, trailer, boat, commercial vehicle, horse box of any kind on the property as contained in a Transfer dated 12 November 1997



(1) Number	(2) Extent, description and situation	(3) Name and Address	(4) Description of the right for which person in adjoining column might be entitled to make claim
on Plan	of land or right to be acquired		
17/2	All interests and rights in 62,728 square metres, or thereabouts, of motorway (London Orbital Motorway (M25)) situated to the south west of New Barn Farm and to the south east of Hunters Lodge, in the Borough of Elmbridge Appears on Sheets 17 and 18	Extra MSA Cobham Limited Peterborough Services Great North Road Haddon Peterborough PE7 3UQ South Eastern Power Networks plc Newington House 237 Southwark Bridge Road London SE1 6NP Daphne Jean Young New Barn Farm Bookham Road Cobham	Restrictive covenants relating to maintenance of the underbridge road as contained in a Transfer dated 10 May 2011 for the benefit of adjoining land Rights of way, entry, support, shelter and protection and rights to free passage of service media as contained in a Transfer dated 10 May 2011 for the benefit of adjoining land Rights of way, entry, support, shelter and protection and rights to free passage of service media as contained in a Transfer dated 10 May 2011 for the benefit of adjoining land The land is subject to the provisions of a Wayleave Consent dated 12 June 1959 The land is subject to the provisions of a Wayleave Consent dated 13 March 1972 Restrictive covenant relating to the permitted use of the property and use of access roads as contained in a Transfer dated 21 December 2005 for the benefit of SY448954
18/1	All interests and rights in 597 square metres, or thereabouts, of public adopted highway (Bookham Road) under bridge carrying motorway (London Orbital Motorway (M25)) situated to the south east of New Barn Farm and to the north east of Balancing Pond, in the Borough of Elmbridge Appears on Sheet 18	Extra MSA Cobham Limited Peterborough Services Great North Road Haddon Peterborough PE7 3UQ	Rights of way, entry, support, shelter and protection and rights to free passage of service media as contained in a Transfer dated 10 May 2011 for the benefit of adjoining land
20/1a	Temporary possession and use of 30 square metres, or thereabouts, of public adopted highway (Wisley Lane) situated to the south east of Oakland Lodge and to the north east of Aberconway House, in the Borough of Guildford, designated as a Site of Special Scientific Interest and Common Land Appears on Sheet 20	Unknown	In respect of a corn rent annuity



(1) Number on Plan	(2) Extent, description and situation of land or right to be acquired	(3) Name and Address	(4) Description of the right for which person in adjoining column might be entitled to make claim
20/1b	No interests or rights to be acquired in 120 square metres, or thereabouts, of woodland, public bridleway (BW 8) and overhead telecommunication lines situated to the north east of Battleston Hill and to the north west of Ockham Village Green, in the Borough of Guildford, designated as a Site of Special Scientific Interest and Common Land Appears on Sheet 20	Unknown	In respect of a corn rent annuity
20/2	Acquisition of rights over and temporary possession and use of 5,393 square metres, or thereabouts, of woodland, footbridge and public bridleway (BW 8) situated to the south west of Pond Farm and to the north east of Oakland Lodge, in the Borough of Guildford, designated as a Site of Special Scientific Interest and Common Land Appears on Sheets 20 and 22	Unknown	In respect of a corn rent annuity
20/4	Acquisition of rights over and temporary possession and use of 5,787 square metres, or thereabouts, of scrubland and woodland situated to the west of Pond Farm and to the north east of Oakland Lodge, in the Borough of Guildford, designated as a Site of Special Scientific Interest and Common Land Appears on Sheets 20 and 22	Unknown	In respect of a corn rent annuity



(4)	Book of Reference		
(1) Number on Plan	(2) Extent, description and situation of land or right to be acquired	(3) Name and Address	(4) Description of the right for which person in adjoining column might be entitled to make claim
20/5	square metres, or thereabouts, of Newington House	237 Southwark Bridge Road London	Rights relating to electricity apparatus as contained in a Deed dated 31 July 1992
	Borough of Guildford Appears on Sheet 20	Unknown	Restrictive covenant relating to land usage and construction as contained in a Conveyance dated 31 January 1936 for the benefit of unknown land
		Unknown	Restrictive covenant relating to land usage as contained in a Conveyance 25 November 1936 for the benefit of unknown land
21/1	Acquisition of rights over and temporary possession and use of 367 square metres, or thereabouts, of scrubland situated to the south west of Hut Hill Cottage and to the south of Pond Farm, in the Borough of Guildford, designated as a Site of Special Scientific Interest and Common Land Appears on Sheet 21	Unknown	In respect of a corn rent annuity
21/1a	Acquisition of rights over and temporary possession and use of 3,102 square metres, or thereabouts, of woodland and track situated to the north of Hut Hill Cottage and to the south east of Pond Farm, in the Borough of Guildford, designated as a Site of Special Scientific Interest and Common Land Appears on Sheet 21	Unknown	In respect of a corn rent annuity
21/2	Acquisition of rights over and temporary possession and use of 11,585 square metres, or thereabouts, of woodland situated to the west of Hut Hill Cottage and to the south of Pond Farm, in the Borough of Guildford, designated as a Site of Special Scientific Interest and Common Land Appears on Sheet 21	Unknown	In respect of a corn rent annuity



(1) Number on Plan	(2) Extent, description and situation of land or right to be acquired	(3) Name and Address	(4) Description of the right for which person in adjoining column might be entitled to make claim
23/3	Temporary possession and use of 98 square metres, or thereabouts, of wooded area, overhead electricity distribution lines and overhead telecommunication lines situated to the north east of Orchard Cottage and to the west of Twenty Twelve, in the Borough of Guildford Appears on Sheet 23	Surrey County Council c/o Head of Legal Services County Hall Penrhyn Road Kingston upon Thames KT1 2DN	Covenants relating to construction of roads as contained in an Agreement dated 17 March 1937 In respect of a corn rent annuity
23/4	All interests and rights in 28 square metres, or thereabouts, of wooded area and overhead electricity distribution lines situated to the north east of Orchard Cottage and to the west of Twenty Twelve, in the Borough of Guildford Appears on Sheet 23	Surrey County Council c/o Head of Legal Services County Hall Penrhyn Road Kingston upon Thames KT1 2DN	Covenants relating to construction of roads as contained in an Agreement dated 17 March 1937 In respect of a corn rent annuity
24/1	Temporary possession and use of 81 square metres, or thereabouts, of public adopted highway (access to Elm Corner) situated to the north of Rose Cottage and to the east of Fellside Cottages, in the Borough of Guildford Appears on Sheet 24	Ashdale Land and Property Company Limited The Zurich Centre 3000 Parkway Whiteley Fareham PO15 7JZ	Restrictive covenant not to use the land except for agricultural purposes, nor to place or erect a caravan or temporary building as contained in a Transfer dated 11 April 1994 for the benefit of adjoining land Rights reserved relating to services as contained in a Transfer dated 20 July 1993 for the benefit of adjoining land
		Helen Doris Louise Cowell Rose Cottage Elm Corner Ockham Woking GU23 6PX	Restrictive covenant not to use the land except for agricultural purposes, nor to place or erect a caravan or temporary building as contained in a Transfer dated 11 April 1994 for the benefit of adjoining land Rights of access and rights relating to construction and service media as contained in a Transfer dated 11 April 1994 for the benefit of adjoining land



(1) Number on Plan	(2) Extent, description and situation of land or right to be acquired	(3) Name and Address	(4) Description of the right for which person in adjoining column might be entitled to make claim
24/1 (cont'd)		Richard Jeremy Cowell Rose Cottage Elm Corner Ockham Woking GU23 6PX	Restrictive covenant not to use the land except for agricultural purposes, nor to place or erect a caravan or temporary building as contained in a Transfer dated 11 April 1994 for the benefit of adjoining land Rights of access and rights relating to construction and service media as contained in a Transfer dated 11 April 1994 for the benefit of adjoining land
		Bridget Ruth Kendrick Twenty Twelve Elm Corner Ockham Woking GU23 6PX	Restrictive covenant not to use the land except for agricultural purposes, nor to place or erect a caravan or temporary building as contained in a Transfer dated 11 April 1994 for the benefit of adjoining land Rights of access and rights relating to construction and service media as contained in a Transfer dated 11 April 1994 for the benefit of adjoining land
		Rachel Katherine McDonald South Acre Elm Corner Ockham Woking GU23 6PX	Restrictive covenant not to use the land except for agricultural purposes, nor to place or erect a caravan or temporary building as contained in a Transfer dated 11 April 1994 for the benefit of adjoining land Rights of access and rights relating to construction and service media as contained in a Transfer dated 11 April 1994 for the benefit of adjoining land
		Stuart James McDonald South Acre Elm Corner Ockham Woking GU23 6PX	Restrictive covenant not to use the land except for agricultural purposes, nor to place or erect a caravan or temporary building as contained in a Transfer dated 11 April 1994 for the benefit of adjoining land Rights of access and rights relating to construction and service media as contained in a Transfer dated 11 April 1994 for the benefit of adjoining land
		Frances Julia Porter Woodside Cottage Elm Corner Ockham Woking GU23 6PX	Restrictive covenant not to use the land except for agricultural purposes, nor to place or erect a caravan or temporary building as contained in a Transfer dated 11 April 1994 for the benefit of adjoining land Rights of access and rights relating to construction and service media as contained in a Transfer dated 11 April 1994 for the benefit of adjoining land
		Gareth Morgan Porter Woodside Cottage Elm Corner Ockham Woking GU23 6PX	Restrictive covenant not to use the land except for agricultural purposes, nor to place or erect a caravan or temporary building as contained in a Transfer dated 11 April 1994 for the benefit of adjoining land Rights of access and rights relating to construction and service media as contained in a Transfer dated 11 April 1994 for the benefit of adjoining land




(1) Number on Plan	(2) Extent, description and situation of land or right to be acquired	(3) Name and Address	(4) Description of the right for which person in adjoining column might be entitled to make claim
24/2	Temporary possession and use of 5,038 square metres, or thereabouts, of public byway (BY525) situated to the south east of Ockham Village Green and to the north of Wilderness Cottage, in the Borough of Guildford	C Henry Bond & Company Limited 23 St. Leonards Road Bexhill-on-Sea TN40 1HH	Right of way as contained in a Transfer dated 22 January 1988 for the benefit of adjoining land
	Appears on Sheet 24	Bryan Edward Dean (as executor of Paul Richard Davies) c/o DMH Stallard LLP 1st Floor Wonersh House Old Portsmouth Road The Guildway Guilford GU3 1LR	Right of way appurtenant to Wilderness Cottage
		Bridgette Maria Hampton 1 Mount Pleasant Elm Corner Ockham Woking GU23 6PX	Right of way as contained in a Transfer dated 22 January 1988 for the benefit of adjoining land
		James Daniel Hampton 1 Mount Pleasant Elm Corner Ockham Woking GU23 6PX	Right of way as contained in a Transfer dated 22 January 1988 for the benefit of adjoining land
		Lucienne Maria Westbrook (as executor of Paul Richard Davies) c/o DMH Stallard LLP 1st Floor Wonersh House Old Portsmouth Road The Guildway Guilford GU3 1LR	Right of way appurtenant to Wilderness Cottage



(1) Number on Plan	(2) Extent, description and situation of land or right to be acquired	(3) Name and Address	(4) Description of the right for which person in adjoining column might be entitled to make claim
24/3	Temporary possession and use of 469 square metres, or thereabouts, of private road (Hatch Lane), wooded area and public bridleway (BW 16) situated to the north of Wilderness Cottage and to the east of Fellside	C Henry Bond & Company Limited 23 St. Leonards Road Bexhill-on-Sea TN40 1HH	Right of way as contained in a Transfer dated 22 January 1988 for the benefit of adjoining land
	Cottages, in the Borough of Guildford, designated as a Site of Special Scientific Interest and Open Space Appears on Sheet 24	Bryan Edward Dean (as executor of Paul Richard Davies) c/o DMH Stallard LLP 1st Floor Wonersh House Old Portsmouth Road The Guildway Guilford GU3 1LR	Right of way appurtenant to Wilderness Cottage
		Bridgette Maria Hampton 1 Mount Pleasant Elm Corner Ockham Woking GU23 6PX	Right of way as contained in a Transfer dated 22 January 1988 for the benefit of adjoining land
		James Daniel Hampton 1 Mount Pleasant Elm Corner Ockham Woking GU23 6PX	Right of way as contained in a Transfer dated 22 January 1988 for the benefit of adjoining land
		Lucienne Maria Westbrook (as executor of Paul Richard Davies) c/o DMH Stallard LLP 1st Floor Wonersh House Old Portsmouth Road The Guildway Guilford GU3 1LR	Right of way appurtenant to Wilderness Cottage



(1) Number on Plan	(2) Extent, description and situation of land or right to be acquired	(3) Name and Address	(4) Description of the right for which person in adjoining column might be entitled to make claim
27/1	All interests and rights in 768 square metres, or thereabouts, of track, public footpath (FP 7) and public bridleway (BW 8) situated to the north of Buxton Wood and to the south of The Lodge, in the Borough of Guildford Appears on Sheet 27	Pedro Francisco Marrero 3 Raymead Avenue Thornton Heath CR7 7SB	Rights to the supply of water through a water pipe and to enter upon such parts of the Foxwarren Park Estate for purposes relating to the water pipe as contained in a Transfer dated 1 November 1956 for the benefit of land in registered title SY168164
28/1	No interests or rights to be acquired in 842 square metres, or thereabouts, of woodland situated to the south west of Foxwarren Park and to the north east of Buxton Wood, in the Borough of Guildford, designated as a Site of Special Scientific Interest	Ronald George Alderson Park Barn Farm Wisley Common Woking GU23 6QS	Right to connect to and use a water pipe as contained in a Transfer dated 3 December 1956 for the benefit of adjoining land
	and Common Land Appears on Sheet 28	Broadland Properties Limited 137 Scalby Road Scarborough YO12 6TB	Rights of entry relating to felling and removal of trees as contained in a Transfer dated 3 December 1956 for the benefit of unknown land
		Benjamin Ernest Ruddock Foxwarren Park Redhill Road Cobham KT11 1EG	Right to connect to and use a water pipe as contained in a Transfer dated 3 December 1956 for the benefit of adjoining land
		Unknown	Right to connect to and use the sewers drains and water pipes
		Unknown	Unknown rights as contained in a Transfer dated 3 December 1956 for the benefit of unknown land



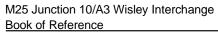


(1) Number on Plan	(2) Extent, description and situation of land or right to be acquired	(3) Name and Address	(4) Description of the right for which person in adjoining column might be entitled to make claim
28/2	All interests and rights in 495 square metres, or thereabouts, of woodland situated to the south west of Foxwarren Park and to the north east of Buxton Wood, in the Borough of Guildford, designated as Common Land	Avia Willment c/o Paris Smith LLP 1 London Road Southampton SO15 2AE	Restrictive covenant relating to construction as contained in a Transfer dated 18 October 2001 for the benefit of registered title SY345817 Covenant to pay the appropriate percentage of any planning permission granted as contained in a Deed of Covenant dated 18 October 2001 for the benefit of registered title SY345817
	Appears on Sheet 28	Brigit Sarah Willment c/o Paris Smith LLP 1 London Road Southampton SO15 2AE	Restrictive covenant relating to construction as contained in a Transfer dated 18 October 2001 for the benefit of registered title SY345817 Covenant to pay the appropriate percentage of any planning permission granted as contained in a Deed of Covenant dated 18 October 2001 for the benefit of registered title SY345817
		James Jonas Willment c/o Paris Smith LLP 1 London Road Southampton SO15 2AE	Restrictive covenant relating to construction as contained in a Transfer dated 18 October 2001 for the benefit of registered title SY345817 Covenant to pay the appropriate percentage of any planning permission granted as contained in a Deed of Covenant dated 18 October 2001 for the benefit of registered title SY345817



PART 4: Crown Interests

(1) Number on Plan	(2) Extent, description and situation of land or right to be acquired	(3) Name and Address (Crown Interests)
1/14	Temporary possession and use of 1404 square metres, or thereabouts, of public adopted highway (Ockham Road North (B2039)) situated to the south west of Stratford Bridge and to the east of Nutberry Fruit Farm, in the Borough of Guildford Appears on Sheet 1	Secretary of State for Environment, Food and Rural Affairs Department for Environment, Food & Rural Affairs Seacole Building 2 Marsham Street London SW1P 4DF
1/15	All interests and rights in 2024 square metres, or thereabouts, of agricultural land situated to the south of Stratford Bridge and to the north east of Nutberry Fruit Farm, in the Borough of Guildford Appears on Sheet 1	Secretary of State for Environment, Food and Rural Affairs Department for Environment, Food & Rural Affairs Seacole Building 2 Marsham Street London SW1P 4DF
1/18	All interests and rights in 32557 square metres, or thereabouts, of abandoned airfield, private tracks, stream, pond, agricultural land, public footpaths (FP 13 and FP 13a), grassland, wooded area and an advertisement sign situated to the north east of Ockham Road North (B2039) and to the south of Battleston Hill, in the Borough of Guildford Appears on Sheets 1 and 2	Secretary of State for Environment, Food and Rural Affairs Department for Environment, Food & Rural Affairs Seacole Building 2 Marsham Street London SW1P 4DF
1/18a	Acquisition of rights over and temporary possession and use of 2770 square metres, or thereabouts, of woodland, stream and drain situated to the north east of Ockham Road North (B2039) and to the south east of Battleston Hill, in the Borough of Guildford Appears on Sheet 1	Secretary of State for Environment, Food and Rural Affairs Department for Environment, Food & Rural Affairs Seacole Building 2 Marsham Street London SW1P 4DF
1/21	All interests and rights in 12 square metres, or thereabouts, of wooded area situated to the south west of Stratford Bridge and to the north east of Nutberry Fruit Farm, in the Borough of Guildford Appears on Sheet 1	Secretary of State for Environment, Food and Rural Affairs Department for Environment, Food & Rural Affairs Seacole Building 2 Marsham Street London SW1P 4DF





(1) Number on Plan	(2) Extent, description and situation of land or right to be acquired	(3) Name and Address (Crown Interests)
1/22	All interests and rights in 2486 square metres, or thereabouts, of abandoned airfield, electricity substation, private tracks, hardstanding, stream, public footpaths (FP 13 and FP 13a), grassland and wooded area situated to the north of Ockham Road North (B2039) and to the north east of Nutberry Fruit Farm, in the Borough of Guildford Appears on Sheet 1	Secretary of State for Environment, Food and Rural Affairs Department for Environment, Food & Rural Affairs Seacole Building 2 Marsham Street London SW1P 4DF



PART 5: Special Parliamentary Procedure, Special Category or Replacement Land

(1) Number on Plan	(2) Extent, description and situation of land or right to be acquired	(3) Land the acquisition of which is subject to special parliamentary procedure, is special category land or is replacement land
1/41	All interest and rights in 971 square metres, or thereabouts, of grassland and wooded area situated to the north east of Stratford Bridge and to the south west of Battleston Hill, in the Borough of Guildford, designated as Open Space Appears on Sheets 1 and 2	Open Space
1/43	All interest and rights in 469 square metres, or thereabouts, of scrubland situated to the north of Stratford Bridge and to the south west of Battleston Hill, in the Borough of Guildford, designated as Open Space Appears on Sheets 1 and 2	Open Space
2/5a	Temporary possession and use of 13 square metres, or thereabouts, of abandoned airfield and wooded area situated to the west of Orchard Cottage and to the south of Battleston Hill, in the Borough of Guildford, designated as Common Land Appears on Sheet 2	Common Land
2/5b	All interests and rights in 167 square metres, or thereabouts, of abandoned airfield and wooded area situated to the west of Orchard Cottage and to the south east of Battleston Hill, in the Borough of Guildford, designated as Common Land Appears on Sheet 2	Common Land
2/5c	Temporary possession and use of 373 square metres, or thereabouts, of wooded area situated to the west of Orchard Cottage and to the south east of Battleston Hill, in the Borough of Guildford, designated as Common Land Appears on Sheet 2	Common Land
2/11	Temporary possession and use of 554 square metres, or thereabouts, of woodland situated to the west of Orchard Cottage and to the south east of Battleston Hill, in the Borough of Guildford, designated as Common Land Appears on Sheet 2	Common Land
2/12	Acquisition of rights over and temporary possession and use of 1,307 square metres, or thereabouts, of woodland situated to the west of Orchard Cottage and to the south east of Battleston Hill, in the Borough of Guildford, designated as Common Land Appears on Sheet 2	Common Land
2/12a	Acquisition of rights over and temporary possession and use of 45 square metres, or thereabouts, of woodland situated to the west of Orchard Cottage and to the south east of Battleston Hill, in the Borough of Guildford, designated as Common Land Appears on Sheet 2	Common Land



(1) Number on Plan	(2) Extent, description and situation of land or right to be acquired	(3) Land the acquisition of which is subject to special parliamentary procedure, is special category land or is replacement land
2/13	Temporary possession and use of 7,811 square metres, or thereabouts, of woodland situated to the west of Orchard Cottage and to the south east of Battleston Hill, in the Borough of Guildford, designated as Common Land Appears on Sheet 2	Common Land
2/13a	Acquisition of rights over and temporary possession and use of 664 square metres, or thereabouts, of woodland situated to the west of Orchard Cottage and to the south east of Battleston Hill, in the Borough of Guildford, designated as Common Land Appears on Sheet 2	Common Land
2/17	All interests and rights in 8,177 square metres, or thereabouts, of woodland situated to the west of Orchard Cottage and to the south of Battleston Hill, in the Borough of Guildford, designated as Common Land Appears on Sheet 2	Common Land
2/17a	All interests and rights in 4 square metres, or thereabouts, of woodland situated to the west of Orchard Cottage and to the south west of Battleston Hill, in the Borough of Guildford, designated as Common Land Appears on Sheet 2	Common Land
2/17b	All interests and rights in 2 square metres, or thereabouts, of woodland situated to the west of Orchard Cottage and to the south west of Battleston Hill, in the Borough of Guildford, designated as Open Space Appears on Sheet 2	Open Space
2/18	All interest and rights in 254 square metres, or thereabouts, of scrubland under footbridge situated to the north west of Orchard Cottage and to the south east of Battleston Hill, in the Borough of Guildford, designated as Common Land Appears on Sheet 2	Common Land
2/20	All interests and rights in 6,613 square metres, or thereabouts, of woodland and drain situated to the south east of Battleston Hill and to the west of Ockham Village Green, in the Borough of Guildford, designated as Common Land Appears on Sheets 2 and 3	Common Land
2/21	Temporary possession and use of 54 square metres, or thereabouts, of woodland situated to the south of Battleston Hill and to the north west of Orchard Cottage, in the Borough of Guildford, designated as a registered park and garden and Common Land Appears on Sheet 2	Common Land
2/21a	Temporary possession and use of 12 square metres, or thereabouts, of woodland situated to the south of Battleston Hill and to the north west of Orchard Cottage, in the Borough of Guildford, designated as a registered park and garden and Common Land Appears on Sheet 2	Common Land



(1) Number on Plan	(2) Extent, description and situation of land or right to be acquired	(3) Land the acquisition of which is subject to special parliamentary procedure, is special category land or is replacement land
2/29	All interests and rights in 373 square metres, or thereabouts, of woodland and public bridleway (BW 8) situated to the north of Battleston Hill and to the south east of Aberconway House, in the Borough of Guildford, designated as a Site of Special Scientific Interest and Common Land Appears on Sheets 2 and 20	Common Land
2/33	Temporary possession and use of 249 square metres, or thereabouts, of woodland situated to the east of Battleston Hill and to the north west of Ockham Village Green, in the Borough of Guildford, designated as a Site of Special Scientific Interest and Common Land Appears on Sheets 2 and 3	Common Land
2/35	All interest and rights in 4,614 square metres, or thereabouts, of public adopted highway (Portsmouth Road (A3)), telecommunications mast, electricity substation, public footpath (FP 9) and shelter situated to the north of Orchard Cottage and to the east of Battleston Hill, in the Borough of Guildford, designated as a Site of Special Scientific Interest and Common Land Appears on Sheets 2 and 3	Common Land
2/36	Acquisition of rights over and temporary possession and use of 6,908 square metres, or thereabouts, of woodland, public footpath (FP 9), public bridleway (BW 8) and overhead telecommunication lines situated to the to the north east of Battleston Hill and to the north of Ockham Village Green, in the Borough of Guildford, designated as a Site of Special Scientific Interest and Common Land Appears on Sheets 2, 3 and 20	Common Land
3/3	Temporary possession and use of 277 square metres, or thereabouts, of woodland situated to the north west of Ockham Village Green and to the south west of Bolder Mere, in the Borough of Guildford, designated as a Site of Special Scientific Interest and Common Land Appears on Sheet 3	Common Land
3/3a	Acquisition of rights over and temporary possession and use of 13 square metres, or thereabouts, of woodland situated to the north west of Ockham Village Green and to the west of Bolder Mere, in the Borough of Guildford, designated as a Site of Special Scientific Interest and Common Land Appears on Sheet 3	Common Land
3/3b	Acquisition of rights over and temporary possession and use of 44 square metres, or thereabouts, of woodland situated to the north west of Ockham Village Green and to the west of Bolder Mere, in the Borough of Guildford, designated as a Site of Special Scientific Interest and Common Land Appears on Sheet 3	Common Land



(1) Number on Plan	(2) Extent, description and situation of land or right to be acquired	(3) Land the acquisition of which is subject to special parliamentary procedure, is special category land or is replacement land
3/3c	Temporary possession and use of 65 square metres, or thereabouts, of woodland situated to the east of Battleston Hill and to the north west of Ockham Village Green, in the Borough of Guildford, designated as a Site of Special Scientific Interest and Common Land Appears on Sheet 3	Common Land
3/3d	Acquisition of rights over and temporary possession and use of 43 square metres, or thereabouts, of woodland situated to the north of Ockham Village Green and to the south west of Hut Hill Cottage, in the Borough of Guildford, designated as a Site of Special Scientific Interest and Common Land Appears on Sheet 3	Common Land
3/7	Temporary possession and use of 1,353 square metres, or thereabouts, of woodland situated to the north west of Ockham Village Green and to the south west of Bolder Mere, in the Borough of Guildford, designated as a Site of Special Scientific Interest and Common Land Appears on Sheet 3	Common Land
3/8	All interests and rights in 551 square metres, or thereabouts, of grassland, woodland and public footpath (FP 9) situated to the north west of Ockham Village Green and to the west of Bolder Mere, in the Borough of Guildford, designated as a Site of Special Scientific Interest and Common Land Appears on Sheet 3	Common Land
3/9	Acquisition of rights over and temporary possession and use of 44,615 square metres, or thereabouts, of woodland, public footpath (FP 9), drains and private track situated to the north west of Ockham Village Green and to the south west of Hut Hill Cottage, in the Borough of Guildford, designated as a Site of Special Scientific Interest and Common Land Appears on Sheets 3 and 20	Common Land
3/11	All interests and rights in 858 square metres, or thereabouts, of woodland situated to the north west of Ockham Village Green and to the south west of Bolder Mere, in the Borough of Guildford, designated as a Site of Special Scientific Interest and Open Space Appears on Sheet 3	Open Space
3/12	All interests and rights in 2,241 square metres, or thereabouts, of woodland and track situated to the north west of Ockham Village Green and to the south west of Bolder Mere, in the Borough of Guildford, designated as a Site of Special Scientific Interest and Open Space Appears on Sheet 3	Open Space
3/13	Acquisition of rights over and temporary possession and use of 112,855 square metres, or thereabouts, of woodland, public footpath (FP 14), track and drain situated to the north of Ockham Village Green and to the south of Bolder Mere, in the Borough of Guildford, designated as a Site of Special Scientific Interest and Open Space Appears on Sheets 3, 4, 24 and 25	Open Space



(1) Number on Plan	(2) Extent, description and situation of land or right to be acquired	(3) Land the acquisition of which is subject to special parliamentary procedure, is special category land or is replacement land
3/13a	Temporary possession and use of 204 square metres, or thereabouts, of woodland situated to the north of Elm Lane and to the north west of Ockham Village Green, in the Borough of Guildford, designated as Common Land Appears on Sheet 3	Common Land
3/16	Acquisition of rights over and temporary possession and use of 822 square metres, or thereabouts, of woodland and public footpath (FP 14) situated to the north of Ockham Village Green and to the south west of Bolder Mere, in the Borough of Guildford designated as a Site of Special Scientific Interest and Open Space Appears on Sheet 3	Open Space
3/17	All interests and rights in 101 square metres, or thereabouts, of woodland situated to the north of Ockham Village Green and to the south west of Bolder Mere, in the Borough of Guildford designated as a Site of Special Scientific Interest and Open Space Appears on Sheet 3	Open Space
3/19	Acquisition of rights over and temporary possession and use of 1,380 square metres, or thereabouts, of woodland, footbridge, public footpath (FP 14) and lake (Bolder Mere) situated to the north east of Ockham Village Green and to the south of Hut Hill Cottage, in the Borough of Guildford, designated as a Site of Special Scientific Interest and public Open Space Appears on Sheets 3 and 4	Open Space
3/19a	Acquisition of rights over and temporary possession and use of 13,335 square metres, or thereabouts, of woodland and lake (Bolder Mere) situated to the north east of Ockham Village Green and to the south of Hut Hill Cottage, in the Borough of Guildford, designated as a Site of Special Scientific Interest and Open Space Appears on Sheets 3, 4, 24 and 25	Open Space
3/19b	Temporary possession and use of 2,488 square metres, or thereabouts, of woodland, footbridge, public footpath (FP 14) and lake (Bolder Mere) situated to the north east of Ockham Village Green and to the south west of Hut Hill Cottage, in the Borough of Guildford, designated as a Site of Special Scientific Interest and Open Space Appears on Sheet 3	Open Space
3/21	All interests and rights in 794 square metres, or thereabouts, of wooded area, lake (Bolder Mere) and public footpath (FP 14) situated to the south west of Hut Hill and to the north east of Ockham Village Green, in the Borough of Guildford, designated as a Site of Special Scientific Interest and Open Space Appears on Sheets 3 and 4	Open Space
3/22	All interests and rights in 644 square metres, or thereabouts, of wooded area, lake (Bolder Mere) and public footpath (FP 14) situated to the south west of Hut Hill and to the north east of Ockham Village Green, in the Borough of Guildford, designated as a Site of Special Scientific Interest and Open Space Appears on Sheets 3 and 4	Open Space



(1) Number on Plan	(2) Extent, description and situation of land or right to be acquired	(3) Land the acquisition of which is subject to special parliamentary procedure, is special category land or is replacement land
3/23	All interests and rights in 5,309 square metres, or thereabouts, of woodland situated to the south west of Hut Hill Cottage and to the north west of Bolder Mere, in the Borough of Guildford, designated as a Site of Special Scientific Interest and Common Land Appears on Sheets 3 and 4	Common Land
3/24	Temporary possession and use of 483 square metres, or thereabouts, of woodland and public footpath (FP 9) situated to the west of Bolder Mere and to the north of Ockham Village Green, in the Borough of Guildford, designated as a Site of Special Scientific Interest and Common Land Appears on Sheet 3	Common Land
3/25	Acquisition of rights over and temporary possession and use of 16 square metres, or thereabouts, of woodland and drain situated to the west of Bolder Mere and to the north of Ockham Village Green, in the Borough of Guildford, designated as a Site of Special Scientific Interest and Common Land Appears on Sheet 3	Common Land
3/26a	Acquisition of rights over and temporary possession and use of 61 square metres, or thereabouts, of woodland situated to the west of Bolder Mere and to the north of Ockham Village Green, in the Borough of Guildford, designated as a Site of Special Scientific Interest and Common Land Appears on Sheet 3	Common Land
3/27	Acquisition of rights over and temporary possession and use of 47 square metres, or thereabouts, of woodland situated to the west of Bolder Mere and to the north of Ockham Village Green, in the Borough of Guildford, designated as a Site of Special Scientific Interest and Common Land Appears on Sheet 3	Common Land
3/28	All interest and rights in 19 square metres, or thereabouts, of woodland and drain situated to the west of Bolder Mere and to the north of Ockham Village Green, in the Borough of Guildford, designated as a Site of Special Scientific Interest and Common Land Appears on Sheet 3	Common Land
3/29	All interests and rights in 18 square metres, or thereabouts, of woodland situated to the west of Bolder Mere and to the north of Ockham Village Green, in the Borough of Guildford, designated as a Site of Special Scientific Interest Appears on Sheet 3	Common Land
3/30	All interest and rights in 733 square metres, or thereabouts, of woodland situated to the north west of Bolder Mere and to the north of Ockham Village Green, in the Borough of Guildford, designated as a Site of Special Scientific Interest and Common Land Appears on Sheets 3 and 4	Common Land



(1)	(2) Extent, description and situation of land or right to be acquired	(3) Land the acquisition of which is subject to special parliamentary procedure, is special category land or is replacement land
3/31	Acquisition of rights over and temporary possession and use of 13,411 square metres, or thereabouts, of woodland, scrubland, track, footbridge, public bridleway (BW 8) and public footpath (FP 4) situated to the east of Orchard Cottage and to the west of Hut Hill Cottage, in the Borough of Guildford, designated as a Site of Special Scientific Interest and Common Land Appears on Sheets 3, 4, 11, 20, 21 and 22	Common Land
3/32	Acquisition of rights over and temporary possession and use of 1,456 square metres, or thereabouts, of woodland situated to the north west of Bolder Mere and to the south of Hut Hill Cottage, in the Borough of Guildford, designated as a Site of Special Scientific Interest and Common Land Appears on Sheets 3 and 4	Common Land
3/33	Temporary possession and use of 1,240 square metres, or thereabouts, of woodland situated to the north west of Bolder Mere and to the south west of Hut Hill Cottage, in the Borough of Guildford, designated as a Site of Special Scientific Interest and Common Land Appears on Sheets 3 and 4	Common Land
3/34	Temporary possession and use of 117 square metres, or thereabouts, of woodland situated to the north west of Bolder Mere and to the south west of Hut Hill Cottage, in the Borough of Guildford, designated as a Site of Special Scientific Interest and Common Land Appears on Sheets 3 and 4	Common Land
3/37	Acquisition of rights over and temporary possession and use of 43 square metres, or thereabouts, of woodland situated to the west of Bolder Mere and to the north of Ockham Village Green, in the Borough of Guildford, designated as a Site of Special Scientific Interest and Common Land Appears on Sheet 3	Common Land
3/37a	Temporary possession and use of 32 square metres, or thereabouts, of woodland situated to the west of Bolder Mere and to the north of Ockham Village Green, in the Borough of Guildford, designated as a Site of Special Scientific Interest and Common Land Appears on Sheet 3	Common Land
4/1	Acquisition of rights over and temporary possession and use of 1,385 square metres, or thereabouts, of track and woodland situated to the west of Hut Hill and to the south of Pond Farm, in the Borough of Guildford, designated as a Site of Special Scientific Interest and Open Space Appears on Sheets 4 and 21	Open Space
4/3	Temporary possession and use of 1,295 square metres, or thereabouts, of wooded area situated to the south east of Hut Hill Cottage and to the north of Bolder Mere, in the Borough of Guildford, designated as a Site of Special Scientific Interest and Open Space Appears on Sheet 4	Open Space



(1) Number on Plan	(2) Extent, description and situation of land or right to be acquired	(3) Land the acquisition of which is subject to special parliamentary procedure, is special category land or is replacement land
4/3a	Temporary possession and use of 98 square metres, or thereabouts, of wooded area situated to the south east of Hut Hill Cottage and to the south west of Currie's Clump, in the Borough of Guildford, designated as a Site of Special Scientific Interest and Common Land Appears on Sheet 4	Common Land
4/3b	Temporary possession and use of 437 square metres, or thereabouts, of wooded area situated to the south of Hut Hill Cottage and to the north west of Bolder Mere, in the Borough of Guildford, designated as a Site of Special Scientific Interest and Common Land Appears on Sheet 4	Common Land
4/3c	Acquisition of rights over and temporary possession and use of 747 square metres, or thereabouts, of wooded area situated to the south of Hut Hill Cottage and to the north west of Bolder Mere, in the Borough of Guildford, designated as a Site of Special Scientific Interest and Common Land Appears on Sheet 4	Common Land
4/3d	Acquisition of rights over and temporary possession and use of 69 square metres, or thereabouts, of woodland situated to the south west of Hut Hill Cottage and to the north west of Bolder Mere, in the Borough of Guildford, designated as a Site of Special Scientific Interest and Common Land Appears on Sheet 4	Common Land
4/4	Acquisition of rights over and temporary possession and use of 1,352 square metres, or thereabouts, of woodland situated to the south east of Hut Hill Cottage and to the north of Bolder Mere, in the Borough of Guildford, designated as a Site of Special Scientific Interest and Open Space Appears on Sheet 4	Open Space
4/4a	Acquisition of rights over and temporary possession and use of 152 square metres, or thereabouts, of wooded area situated to the south of Hut Hill Cottage and to the north west of Bolder Mere, in the Borough of Guildford, designated as a Site of Special Scientific Interest and Common Land Appears on Sheet 4	Common Land
4/4b	Acquisition of rights over and temporary possession and use of 44 square metres, or thereabouts, of woodland situated to the south west of Hut Hill Cottage and to the north west of Bolder Mere, in the Borough of Guildford, designated as a Site of Special Scientific Interest and Common Land Appears on Sheet 4	Common Land
4/4c	Temporary possession and use of 477 square metres, or thereabouts, of woodland situated to the south west of Hut Hill Cottage and to the north west of Bolder Mere, in the Borough of Guildford, designated as a Site of Special Scientific Interest and Common Land Appears on Sheet 4	Common Land



(1) Number on Plan	(2) Extent, description and situation of land or right to be acquired	(3) Land the acquisition of which is subject to special parliamentary procedure, is special category land or is replacement land
4/5	All interests and rights in 291 square metres, or thereabouts, of wooded area situated to the south east of Hut Hill Cottage and to the north of Bolder Mere, in the Borough of Guildford, designated as a Site of Special Scientific Interest and Open Space Appears on Sheet 4	Open Space
4/5a	All interests and rights in 99 square metres, or thereabouts, of wooded area situated to the south of Hut Hill Cottage and to the north west of Bolder Mere, in the Borough of Guildford, designated as a Site of Special Scientific Interest and Common Land Appears on Sheet 4	Common Land
4/6	All interests and rights in 522 square metres, or thereabouts, of woodland situated to the south east of Hut Hill Cottage and to the north of Bolder Mere, in the Borough of Guildford, designated as a Site of Special Scientific Interest and Open Space Appears on Sheet 4	Open Space
4/8	All interests and rights in 602 square metres, or thereabouts, of woodland situated to the south east of Hut Hill Cottage and to the south west of Currie's Clump, in the Borough of Guildford, designated as a Site of Special Scientific Interest and Open Space Appears on Sheet 4	Open Space
4/9	All interests and rights in 138 square metres, or thereabouts, of woodland situated to the south east of Hut Hill Cottage and to the south west of Currie's Clump, in the Borough of Guildford, designated as a Site of Special Scientific Interest and Common Land Appears on Sheet 4	Common Land
4/10	Acquisition of rights over and temporary possession and use of 221 square metres, or thereabouts, of woodland situated to the south east of Hut Hill and to the south west of Currie's Clump, in the Borough of Guildford, designated as a Site of Special Scientific Interest and Common Land Appears on Sheet 4	Common Land
4/15	All interests and rights in 108 square metres, or thereabouts, of woodland situated to the north east of Bolder Mere and to the south east of Hut Hill, in the Borough of Guildford, designated as a Site of Special Scientific Interest and Open Space Appears on Sheet 4	Open Space
4/15a	Acquisition of rights over and temporary possession and use of 2,055 square metres, or thereabouts, of woodland situated to the north east of Bolder Mere and to the south east of Hut Hill, in the Borough of Guildford, designated as a Site of Special Scientific Interest and Open Space Appears on Sheet 4	Open Space



(1) Number on Plan	(2) Extent, description and situation of land or right to be acquired	(3) Land the acquisition of which is subject to special parliamentary procedure, is special category land or is replacement land
4/15b	Temporary possession and use of 1,626 square metres, or thereabouts, of woodland situated to the north east of Ockham Village Green and to the south west of Currie's Clump, in the Borough of Guildford, designated as a Site of Special Scientific Interest and Open Space Appears on Sheet 4	Open Space
4/17	All interests and rights in 506 square metres, or thereabouts, of woodland situated to the north east of Bolder Mere and to the south east of Hut Hill, in the Borough of Guildford, designated as a Site of Special Scientific Interest and Open Space Appears on Sheet 4	Open Space
4/18	All interests and rights in 87 square metres, or thereabouts, of public adopted highway (Old Lane) situated to the north east of Bolder Mere and to the south east of Hut Hill, in the Borough of Guildford, designated as a Site of Special Scientific Interest and Open Space Appears on Sheet 4	Open Space
4/21	Acquisition of rights over and temporary possession and use of 138,487 square metres, or thereabouts, of woodland, paths, private track, drain and public footpath (FP 17) situated to the north east of Bolder Mere and to the south west of breach Hill Wood, in the Borough of Guildford, designated as a Site of Special Scientific Interest and Open Space Appears on Sheets 4, 5, 13 and 25	Open Space
4/22	Temporary possession and use of 448 square metres, or thereabouts, of woodland situated to the west of Currie's Clump and to the east of Hut Hill, in the Borough of Guildford, designated as a Site of Special Scientific Interest and Open Space Appears on Sheet 4	Open Space
4/22a	Temporary possession and use of 1,910 square metres, or thereabouts, of woodland and path situated to the south west of Currie's Clump and to the east of Hut Hill, in the Borough of Guildford, designated as a Site of Special Scientific Interest and Open Space Appears on Sheet 4	Open Space
4/22b	Acquisition of rights over and temporary possession and use 39 square metres, or thereabouts, of woodland situated to the south west of Currie's Clump and to the east of Hut Hill, in the Borough of Guildford, designated as a Site of Special Scientific Interest and Open Space Appears on Sheet 4	Open Space
4/23	Acquisition of rights over and temporary possession and use of 2,395 square metres, or thereabouts, of woodland, path and car park situated to the west of Currie's Clump and the east of Hut Hill, in the Borough of Guildford, designated as a Site of Special Scientific Interest and Open Space Appears on Sheet 4	Open Space



(1) Number on Plan	(2) Extent, description and situation of land or right to be acquired	(3) Land the acquisition of which is subject to special parliamentary procedure, is special category land or is replacement land
4/24	Temporary possession and use of 2,237 square metres, or thereabouts, of woodland, paths and car park situated to the south west of Currie's Clump and to the east of Hut Hill, in the Borough of Guildford, designated as Open Space Appears on Sheet 4	Open Space
4/25	Temporary possession and use of 269 square metres, or thereabouts, of scrubland, disused accessway and telecommunications mast situated to the south west of Currie's Clump and to the east of Hut Hill, in the Borough of Guildford, designated as Open Space Appears on Sheet 4	Open Space
4/26	All interests and rights in 2,182 square metres, or thereabouts, of woodland, path, disused accessway and telecommunications mast situated to the west of Currie's Clump and to the east of Hut Hill Cottage, in the Borough of Guildford, designated as a Site of Special Scientific Interest and Open Space Appears on Sheet 4	Open Space
4/27	Temporary possession and use of 38 square metres, or thereabouts, of woodland and premises situated to the south west of Currie's Clump and to the east of Hut Hill Cottage, in the Borough of Guildford, designated as Open Space Appears on Sheet 4	Open Space
4/30	Acquisition of rights over and temporary possession and use of 2 square metres, or thereabouts, of private track situated to the east of Hut Hill Cottage and to the west of Currie's Clump, in the Borough of Guildford, designated as a Site of Special Scientific Interest and Common Land Appears on Sheet 4	Common Land
4/30a	Temporary possession and use of 625 square metres, or thereabouts, of woodland and path situated to the east of Hut Hill Cottage and to the north west of Currie's Clump, in the Borough of Guildford, designated as a Site of Special Scientific Interest and Open Space Appears on Sheet 4	Open Space
4/31	Acquisition of rights over and temporary possession and use of 465 square metres, or thereabouts, of woodland and path situated to the east of Hut Hill Cottage and to the north east of Currie's Clump, in the Borough of Guildford, designated as a Site of Special Scientific Interest and Open Space Appears on Sheet 4	Open Space
4/32	Temporary possession and use of 3,178 square metres, or thereabouts, of woodland, track and public footpath (FP 17) situated to the south east of Cockcrow Hill and to the north of Currie's Clump, in the Borough of Guildford, designated as a Site of Special Scientific Interest and Open Space Appears on Sheets 4 and 5	Open Space



(1) Number on Plan	(2) Extent, description and situation of land or right to be acquired	(3) Land the acquisition of which is subject to special parliamentary procedure, is special category land or is replacement land
4/33	Temporary possession and use of 10 square metres, or thereabouts, of path and woodland situated to the south east of Cockcrow Hill and to the north of Currie's Clump, in the Borough of Guildford, designated as a Site of Special Scientific Interest and Open Space Appears on Sheet 4	Open Space
4/34	Acquisition of rights over and temporary possession and use of 117 square metres, or thereabouts, of woodland, track and public footpath (FP 17) situated to the south of Cockcrow Hill and to the north of Currie's Clump, in the Borough of Guildford, designated as a Site of Special Scientific Interest and Open Space Appears on Sheet 4	Open Space
4/35	Temporary possession and use of 458 square metres, or thereabouts, of woodland, track and public footpath (FP 17) situated to the south of Cockcrow Hill and to the north of Currie's Clump, in the Borough of Guildford, designated as a Site of Special Scientific Interest and Open Space Appears on Sheet 4	Open Space
4/36	All interest and rights in 202 square metres, or thereabouts, of public adopted highway (Portsmouth Road (A3)), woodland and footbridge carrying public footpath (FP 17) situated to the south of Cockcrow Hill and to the north east of Currie's Clump, in the Borough of Guildford, designated as a Site of Special Scientific Interest and Open Space Appears on Sheet 4	Open Space
4/37	Acquisition of rights over and temporary possession and use of 95 square metres, or thereabouts, of woodland situated to the south east of Cockcrow Hill and to the north west of Currie's Clump, in the Borough of Guildford, designated as a Site of Special Scientific Interest and Open Space Appears on Sheet 4	Open Space
4/38	Acquisition of rights over and temporary possession and use of 281 square metres, or thereabouts, of woodland and path situated to the south east of Cockcrow Hill and to the north west of Currie's Clump, in the Borough of Guildford, designated as a Site of Special Scientific Interest and Open Space Appears on Sheet 4	Open Space
4/39	All interests and rights in 13,749 square metres, or thereabouts, of woodland, paths and private track situated to the east of Cockcrow Hill and to the north of Currie's Clump, in the Borough of Guildford, designated as a Site of Special Scientific Interest and Open Space Appears on Sheets 4, 5 and 13	Open Space
4/40	Temporary possession and use of 697 square metres, or thereabouts, of wooded area, private track and paths situated to the north east of Hut Hill Cottage and to the west of Currie's Clump, in the Borough of Guildford, designated as a Site of Special Scientific Interest and Common Land Appears on Sheet 4	Common Land



(1) Number on Plan	(2) Extent, description and situation of land or right to be acquired	(3) Land the acquisition of which is subject to special parliamentary procedure, is special category land or is replacement land
4/40a	Temporary possession and use of 301 square metres, or thereabouts, of path and wooded area situated to the north east of Hut Hill Cottage and to the west of Currie's Clump, in the Borough of Guildford, designated as a Site of Special Scientific Interest and Common Land Appears on Sheet 4	Common Land
4/41	Acquisition of rights over and temporary possession and use of 6,749 square metres, or thereabouts, of woodland, paths, private track and public footpath (FP 17) situated to the south east of Cockcrow Hill and to the north of Currie's Clump, in the Borough of Guildford, designated as a Site of Special Scientific Interest and Open Space Appears on Sheets 4, 5 and 13	Open Space
4/42	Temporary possession and use of 777 square metres, or thereabouts, of woodland and paths situated to the south east of Cockcrow Hill and to the north of Currie's Clump, in the Borough of Guildford, designated as a Site of Special Scientific Interest and Open Space Appears on Sheet 4	Open Space
4/43	Acquisition of rights over and temporary possession and use of 727 square metres, or thereabouts, of woodland and path situated to the north east of Hut Hill Cottage and to the west of Currie's Clump, in the Borough of Guildford, designated as a Site of Special Scientific Interest and Open Space Appears on Sheet 4	Open Space
4/43a	Acquisition of rights over and temporary possession and use of 200 square metres, or thereabouts, of woodland situated to the south east of Hut Hill Cottage and to the west of Currie's Clump, in the Borough of Guildford, designated as a Site of Special Scientific Interest and Common Land Appears on Sheet 4	Common Land
4/43b	Acquisition of rights over and temporary possession and use of 319 square metres, or thereabouts, of woodland, track and public footpath (FP 10) situated to the east of Hut Hill Cottage and to the west of Currie's Clump, in the Borough of Guildford, designated as a Site of Special Scientific Interest and Open Space Appears on Sheet 4	Open Space
4/43c	Acquisition of rights over and temporary possession and use of 105 square metres, or thereabouts, of woodland situated to the south east of Hut Hill Cottage and to the south west of Currie's Clump, in the Borough of Guildford, designated as a Site of Special Scientific Interest and Open Space Appears on Sheet 4	Open Space
4/43d	Acquisition of rights over and temporary possession and use of 104 square metres, or thereabouts, of woodland situated to the south east of Hut Hill Cottage and to the south west of Currie's Clump, in the Borough of Guildford, designated as a Site of Special Scientific Interest and Open Space Appears on Sheet 4	Open Space



(1) Number on Plan	(2) Extent, description and situation of land or right to be acquired	(3) Land the acquisition of which is subject to special parliamentary procedure, is special category land or is replacement land
4/45	Temporary possession and use of 366 square metres, or thereabouts, of woodland, track and public footpath (FP 10) situated to the east of Hut Hill Cottage and to the west of Currie's Clump, in the Borough of Guildford, designated as a Site of Special Scientific Interest and Open Space Appears on Sheet 4	Open Space
4/45a	Acquisition of rights over and temporary possession and use of 34 square metres, or thereabouts, of wooded area situated to the east of Hut Hill Cottage and to the west of Currie's Clump, in the Borough of Guildford, designated as a Site of Special Scientific Interest and Common Land Appears on Sheet 4	Common Land
4/46	Acquisition of rights over and temporary possession and use of 101 square metres, or thereabouts, of track and public footpath (FP 17) situated to the north east of Hut Hill Cottage and to the north west of Currie's Clump, in the Borough of Guildford, designated as a Site of Special Scientific Interest and Common Land Appears on Sheet 4	Common Land
4/46a	Temporary possession and use of 307 square metres, or thereabouts, of woodland, track and public footpath (FP 10) situated to the east of Hut Hill Cottage and to the west of Currie's Clump, in the Borough of Guildford, designated as a Site of Special Scientific Interest and Open Space Appears on Sheet 4	Open Space
4/47	Acquisition of rights over and temporary possession and use of 511 square metres, or thereabouts, of path and wooded area situated to the north east of Hut Hill Cottage and to the west of Currie's Clump, in the Borough of Guildford, designated as a Site of Special Scientific Interest and Common Land Appears on Sheet 4	Common Land
4/47a	Acquisition of rights over and temporary possession and use of 5 square metres, or thereabouts, of wooded area situated to the east of Hut Hill Cottage and to the west of Currie's Clump, in the Borough of Guildford, designated as a Site of Special Scientific Interest and Open Space Appears on Sheet 4	Open Space
4/47b	Acquisition of rights over and temporary possession and use of 49 square metres, or thereabouts, of wooded area situated to the east of Hut Hill Cottage and to the west of Currie's Clump, in the Borough of Guildford, designated as a Site of Special Scientific Interest and Common Land Appears on Sheet 4	Common Land
4/47d	Acquisition of rights over and temporary possession and use of 3 square metres, or thereabouts, of wooded area situated to the east of Hut Hill Cottage and to the west of Currie's Clump, in the Borough of Guildford, designated as a Site of Special Scientific Interest and Common Land Appears on Sheet 4	Common Land



(1) Number on Plan	(2) Extent, description and situation of land or right to be acquired	(3) Land the acquisition of which is subject to special parliamentary procedure, is special category land or is replacement land
4/48	Temporary possession and use of 996 square metres, or thereabouts, of woodland situated to the east of Hut Hill Cottage and to the west of Currie's Clump, in the Borough of Guildford, designated as a Site of Special Scientific Interest and Common Land Appears on Sheet 4	Common Land
4/48a	Acquisition of rights over and temporary possession and use of 224 square metres, or thereabouts, of private track, woodland and public footpath (FP 10) situated to the east of Hut Hill Cottage and to the west of Currie's Clump, in the Borough of Guildford, designated as a Site of Special Scientific Interest and Common Land Appears on Sheet 4	Common Land
4/48b	Temporary possession and use of 925 square metres, or thereabouts, of woodland, track and public footpath (FP 10) situated to the east of Hut Hill Cottage and to the west of Currie's Clump, in the Borough of Guildford, designated as a Site of Special Scientific Interest and Common Land Appears on Sheet 4	Common Land
4/49	Temporary possession and use of 142 square metres, or thereabouts, of woodland situated to the east of Hut Hill Cottage and to the west of Currie's Clump, in the Borough of Guildford, designated as a Site of Special Scientific Interest and Open Space Appears on Sheet 4	Open Space
4/49a	Acquisition of rights over and temporary possession and use of 78 square metres, or thereabouts, of private track and woodland situated to the east of Hut Hill Cottage and to the west of Currie's Clump, in the Borough of Guildford, designated as a Site of Special Scientific Interest and Open Space Appears on Sheet 4	Open Space
4/49b	Temporary possession and use of 214 square metres, or thereabouts, of woodland situated to the east of Hut Hill Cottage and to the west of Currie's Clump, in the Borough of Guildford, designated as a Site of Special Scientific Interest and Open Space Appears on Sheet 4	Open Space
4/51	Acquisition of rights over and temporary possession and use of 2,983 square metres, or thereabouts, of track, wooded area and public footpath (FP 10) situated to the north east of Hut Hill Cottage and to the south west of Cockcrow Hill, in the Borough of Guildford, designated as a Site of Special Scientific Interest and Common Land Appears on Sheets 4, 12 and 21	Common Land
4/51a	Acquisition of rights over and temporary possession and use of 496 square metres, or thereabouts, of track, wooded area and public footpath (FP 10) situated to the east of Hut Hill Cottage and to the west of Currie's Clump, in the Borough of Guildford, designated as a Site of Special Scientific Interest and Common Land Appears on Sheet 4	Common Land



(1) Number on Plan	(2) Extent, description and situation of land or right to be acquired	(3) Land the acquisition of which is subject to special parliamentary procedure, is special category land or is replacement land
4/52	Acquisition of rights over and temporary possession and use of 16,126 square metres, or thereabouts, of woodland and path situated to the north east of Hut Hill Cottage and to the north west of Currie's Clump, in the Borough of Guildford, designated as a Site of Special Scientific Interest and Common Land Appears on Sheets 4 and 21	Common Land
4/52a	Temporary possession and use of 1,331 square metres, or thereabouts, of private track and woodland situated to the north east of Hut Hill Cottage and to the north west of Currie's Clump, in the Borough of Guildford, designated as a Site of Special Scientific Interest and Common Land Appears on Sheet 4, 5, 12 and 21	Common Land
4/54	Acquisition of rights over and temporary possession and use of 2,557 square metres, or thereabouts, of woodland, path and private track situated to the north east of Hut Hill Cottage and to the south west of Cockcrow Hill, in the Borough of Guildford, designated as a Site of Special Scientific Interest and Common Land Appears on Sheet 4	Common Land
4/57	Temporary possession and use of 755 square metres, or thereabouts, of woodland and path situated to the north east of Hut Hill Cottage and to the west of Currie's Clump, in the Borough of Guildford, designated as a Site of Special Scientific Interest and Common Land Appears on Sheet 4	Common Land
4/58	Temporary possession and use of 1,057 square metres, or thereabouts, of woodland and path situated to the north east of Hut Hill Cottage and to the west of Currie's Clump, in the Borough of Guildford, designated as a Site of Special Scientific Interest and Open Space Appears on Sheet 4	Open Space
4/59	All interests and rights in 4,015 square metres, or thereabouts, of woodland and public footpath (FP 10) situated to the east of Hut Hill Cottage and to the west of Currie's Clump, in the Borough of Guildford, designated as a Site of Special Scientific Interest and Open Space Appears on Sheet 4	Open Space
4/61	Acquisition of rights over and temporary possession and use of 133 square metres, or thereabouts, of woodland and path situated to the south west of Cockcrow Hill and to the north east of Hut Hill Cottage, in the Borough of Guildford, designated as a Site of Special Scientific Interest and Open Space Appears on Sheet 4	Open Space
4/62	Temporary possession and use of 55 square metres, or thereabouts, of woodland situated to the north east of Hut Hill Cottage and to the south west of Cockcrow Hill, in the Borough of Guildford, designated as a Site of Special Scientific Interest and Open Space Appears on Sheet 4	Open Space



(1) Number on Plan	(2) Extent, description and situation of land or right to be acquired	(3) Land the acquisition of which is subject to special parliamentary procedure, is special category land or is replacement land
4/63	Acquisition of rights over and temporary possession and use of 51 square metres, or thereabouts, of woodland situated to the north east of Hut Hill Cottage and to the south west of Cockcrow Hill, in the Borough of Guildford, designated as a Site of Special Scientific Interest and Open Space Appears on Sheet 4	Open Space
4/64	Temporary possession and use of 100 square metres, or thereabouts, of woodland situated to the north east of Hut Hill Cottage and to the north west of Currie's Clump, in the Borough of Guildford, designated as a Site of Special Scientific Interest and Open Space Appears on Sheet 4	Open Space
4/65	Temporary possession and use of 85 square metres, or thereabouts, of woodland and path situated to north east of Hut Hill and to the north west of Currie's Clump, in the Borough of Guildford, designated as a Site of Special Scientific Interest and Open Space Appears on Sheet 4	Open Space
4/66	Temporary possession and use of 59 square metres, or thereabouts, of woodland situated to the north east of Hut Hill Cottage and to the north west of Currie's Clump, in the Borough of Guildford, designated as a Site of Special Scientific Interest and Common Land Appears on Sheet 4	Common Land
4/66a	Temporary possession and use of 9 square metres, or thereabouts, of woodland situated to the north east of Hut Hill Cottage and to the north west of Currie's Clump, in the Borough of Guildford, designated as a Site of Special Scientific Interest and Common Land Appears on Sheet 4	Common Land
4/67	Acquisition of rights over and temporary possession and use of 6 square metres, or thereabouts, of woodland situated to the north east of Hut Hill Cottage and to the north west of Currie's Clump, in the Borough of Guildford, designated as a Site of Special Scientific Interest and Common Land Appears on Sheet 4	Common Land
4/69	Temporary possession and use of 2,018 square metres, or thereabouts, of car park, wooded area and logging compound situated to the north east of Hut Hill Cottage and to the north west of Currie's Clump, in the Borough of Guildford, designated as a Site of Special Scientific Interest and Common Land Appears on Sheets 4 and 21	Common Land
4/72	Acquisition of rights over and temporary possession and use of 4,416 square metres, or thereabouts, of private tracks, car park, woodland and logging compound situated to the north east of Hut Hill Cottage and to the south west of Cockcrow Hill, in the Borough of Guildford, designated as a Site of Special Scientific Interest and Common Land Appears on Sheets 4 and 21	Common Land



(1) Number on Plan	(2) Extent, description and situation of land or right to be acquired	(3) Land the acquisition of which is subject to special parliamentary procedure, is special category land or is replacement land
4/73	Acquisition of rights over and temporary possession and use of 21 square metres, or thereabouts, of woodland situated to the north east of Hut Hill Cottage and to the north west of Currie's Clump, in the Borough of Guildford, designated as a Site of Special Scientific Interest and Common Land Appears on Sheet 4	Common Land
4/74	Temporary possession and use of 41 square metres, or thereabouts, of woodland and track situated to the north east of Hut Hill Cottage and to the south west of Cockcrow Hill, in the Borough of Guildford, designated as a Site of Special Scientific Interest and Common Land Appears on Sheet 4	Common Land
4/75	Acquisition of rights over and temporary possession and use of 7 square metres, or thereabouts, of woodland situated to the north east of Hut Hill Cottage and to the north west of Currie's Clump, in the Borough of Guildford, designated as a Site of Special Scientific Interest and Common Land Appears on Sheet 4	Common Land
4/76	Temporary possession and use of 31 square metres, or thereabouts, of wooded area situated to the north east of Hut Hill Cottage and to the north west of Currie's Clump, in the Borough of Guildford, designated as a Site of Special Scientific Interest and Common Land Appears on Sheet 4	Common Land
4/78	Temporary possession and use of 9 square metres, or thereabouts, of woodland situated to the north east of Hut Hill Cottage and to the north west of Currie's Clump, in the Borough of Guildford, designated as a Site of Special Scientific Interest and Common Land Appears on Sheet 4	Common Land
4/78a	Temporary possession and use of 47 square metres, or thereabouts, of woodland situated to the north east of Hut Hill Cottage and to the north west of Currie's Clump, in the Borough of Guildford, designated as a Site of Special Scientific Interest and Open Space Appears on Sheet 4	Open Space
4/79	Temporary possession and use of 17 square metres, or thereabouts, of woodland situated to the north east of Hut Hill Cottage and to the north west of Currie's Clump, in the Borough of Guildford, designated as a Site of Special Scientific Interest and Open Space Appears on Sheet 4	Open Space
4/79a	Acquisition of rights over and temporary possession and use of 0.28 square metres, or thereabouts, of woodland situated to the north east of Hut Hill Cottage and to the north west of Currie's Clump, in the Borough of Guildford, designated as a Site of Special Scientific Interest and Common Land Appears on Sheet 4	Common Land



(1) Number on Plan	(2) Extent, description and situation of land or right to be acquired	(3) Land the acquisition of which is subject to special parliamentary procedure, is special category land or is replacement land
4/80	Temporary possession and use of 7 square metres, or thereabouts, of woodland situated to the north east of Hut Hill Cottage and to the north west of Currie's Clump, in the Borough of Guildford, designated as a Site of Special Scientific Interest and Open Space Appears on Sheet 4	Open Space
4/81	Temporary possession and use of 49 square metres, or thereabouts, of woodland situated to the north east of Hut Hill Cottage and to the north west of Currie's Clump, in the Borough of Guildford, designated as a Site of Special Scientific Interest and Open Space Appears on Sheet 4	Open Space
4/81a	Temporary possession and use of 3 square metres, or thereabouts, of woodland situated to the north east of Hut Hill Cottage and to the north west of Currie's Clump, in the Borough of Guildford, designated as a Site of Special Scientific Interest and Common Land Appears on Sheet 4	Common Land
4/82	Acquisition of rights over and temporary possession and use of 95 square metres, or thereabouts, of woodland and public footpath (FP 17) situated to the north east of Hut Hill Cottage and to the north west of Currie's Clump, in the Borough of Guildford, designated as a Site of Special Scientific Interest and Open Space Appears on Sheet 4	Open Space
4/83	All interest and rights in 24 square metres, or thereabouts, of woodland situated to the north east of Hut Hill Cottage and to the north west of Currie's Clump, in the Borough of Guildford, designated as a Site of Special Scientific Interest and Open Space Appears on Sheet 4	Open Space
4/84	Temporary possession and use of 377 square metres, or thereabouts, of woodland and public footpath (FP 17) situated to the north east of Hut Hill Cottage and to the north west of Currie's Clump, in the Borough of Guildford, designated as a Site of Special Scientific Interest and Open Space Appears on Sheet 4	Open Space
4/85	All interests and rights in 81 square metres, or thereabouts, of woodland situated to the north east of Hut Hill Cottage and to the north west of Currie's Clump, in the Borough of Guildford, designated as a Site of Special Scientific Interest and Open Space Appears on Sheet 4	Open Space
4/86	All interests and rights in 553 square metres, or thereabouts, of woodland and public footpath (FP 17) situated to the north east of Hut Hill Cottage and to the north west of Currie's Clump, in the Borough of Guildford, designated as a Site of Special Scientific Interest and Open Space Appears on Sheet 4	Open Space



(1) Number on Plan	(2) Extent, description and situation of land or right to be acquired	(3) Land the acquisition of which is subject to special parliamentary procedure, is special category land or is replacement land
4/86a	Acquisition of rights over and temporary possession and use of 73 square metres, or thereabouts, of woodland and public footpath (FP 17) situated to the north east of Hut Hill Cottage and to the north west of Currie's Clump, in the Borough of Guildford, designated as a Site of Special Scientific Interest and Open Space Appears on Sheet 4	Open Space
4/87	All interests and rights in 8,352 square metres, or thereabouts, of private accessway, woodland, path and overhead electricity distribution lines situated to the east of Pond Farm and to the north of Currie's Clump, in the Borough of Guildford, designated as a Site of Special Scientific Interest and Open Space Appears on Sheets 4 and 5	Open Space
4/88	Temporary possession and use of 4,845 square metres, or thereabouts, of private accessway, woodland and path situated to the south of Cockcrow Hill and to the north of Currie's Clump, in the Borough of Guildford, designated as a Site of Special Scientific Interest and Open Space Appears on Sheets 4 and 5	Open Space
5/1	Temporary possession and use of 2,881 square metres, or thereabouts, of woodland, private track and path situated to the south east of Cockcrow Hill and to the south of Redhill Bottom, in the Borough of Guildford, designated as a Site of Special Scientific Interest and Open Space Appears on Sheets 5 and 13	Open Space
5/1a	All interests and rights in 2,910 square metres, or thereabouts, of woodland and private track situated to the east of Cockcrow Hill and to the south west of Redhill Bottom, in the Borough of Guildford, designated as a Site of Special Scientific Interest and Open Space Appears on Sheet 5	Open Space
5/1b	No interests or rights to be acquired in 716 square metres, or thereabouts, of private track situated to the south east of Sandpit Hill and to the south west of Breach Hill Wood, in the Borough of Guildford, designated as a Site of Special Scientific Interest and Open Space Appears on Sheets 5 and 13	Open Space
5/1c	Acquisition of rights over and temporary possession and use of 932 square metres, or thereabouts, of woodland and drain situated to the south east of Sandpit Hill and to the west of Breach Hill Wood, in the Borough of Guildford, designated as a Site of Special Scientific Interest and Open Space Appears on Sheet 5	Open Space
5/1d	Acquisition of rights over and temporary possession and use of 1,800 square metres, or thereabouts, of woodland and private track situated to the south east of Sandpit Hill and to the west of Breach Hill Wood, in the Borough of Guildford, designated as a Site of Special Scientific Interest and Open Space Appears on Sheets 5 and 13	Open Space



(1) Number on Plan	(2) Extent, description and situation of land or right to be acquired	(3) Land the acquisition of which is subject to special parliamentary procedure, is special category land or is replacement land
5/2	Temporary possession and use of 1,404 square metres, or thereabouts, of woodland, drain and private track situated to the east of Sandpit Hill and to the west of Breach Hill Wood, in the Borough of Guildford, designated as a Site of Special Scientific Interest and Open Space Appears on Sheets 5 and 13	Open Space
5/2a	Temporary possession and use of 41 square metres, or thereabouts, of woodland situated to the east of Sandpit Hill and to the west of Breach Hill Wood, in the Borough of Guildford, designated as a Site of Special Scientific Interest and Open Space Appears on Sheet 5	Open Space
5/5	All interests and rights in 14,834 square metres, or thereabouts, of woodland, drains and public bridleway (BW 12) situated to the north west of Breach Hill Wood and to the south east of Foxwarren Park, in the Borough of Guildford, designated as a Site of Special Scientific Interest and Open Space Appears on Sheets 5, 6 and 13	Open Space
5/7	Acquisition of rights over and temporary possession and use of 809 square metres, or thereabouts, of woodland and drain situated to the north of Redhill Bottom and to the north east of Cockcrow Hill, in the Borough of Guildford, designated as a Site of Special Scientific Interest and Open Space Appears on Sheet 5	Open Space
5/7a	Acquisition of rights over and temporary possession and use of 2,592 square metres, or thereabouts, of woodland, drain and public bridleway (BW 12) situated to the north east of Sandpit Hill and to the west of Chatley Wood, in the Borough of Guildford, designated as a Site of Special Scientific Interest and Open Space Appears on Sheets 5 and 13	Open Space
5/7b	Temporary possession and use of 1,468 square metres, or thereabouts, of woodland and drain situated to the south east of Redhill Bottom and to the south west of Chatley Wood, in the Borough of Guildford, designated as a Site of Special Scientific Interest and Open Space Appears on Sheets 5 and 13	Open Space
5/7c	Acquisition of rights over and temporary possession and use of 1,976 square metres, or thereabouts, of woodland situated to the south of Foxwarren Cottage and to the north of Redhill Bottom, in the Borough of Guildford, designated as a Site of Special Scientific Interest and Open Space Appears on Sheets 5 and 6	Open Space
5/7d	Acquisition of rights over and temporary possession and use of 139 square metres, or thereabouts, of woodland and public bridleway (BW 12) situated to the north east of Cockcrow Hill and to the west of Chatley Wood, in the Borough of Guildford, designated as a Site of Special Scientific Interest and Open Space Appears on Sheet 5	Open Space



(1) Number on Plan	(2) Extent, description and situation of land or right to be acquired	(3) Land the acquisition of which is subject to special parliamentary procedure, is special category land or is replacement land
5/7e	Acquisition of rights over and temporary possession and use of 65 square metres, or thereabouts, of woodland and public bridleway (BW 12) situated to the north east of Cockcrow Hill and to the west of Chatley Wood, in the Borough of Guildford, designated as a Site of Special Scientific Interest and Open Space Appears on Sheet 5	Open Space
5/8	Acquisition of rights over and temporary possession and use of 1,314 square metres, or thereabouts, of woodland, drain and public bridleway (BW 12) situated to the north east of Redhill Bottom and to the west of Chatley Wood, in the Borough of Guildford, designated as a Site of Special Scientific Interest and Open Space Appears on Sheets 5 and 13	Open Space
5/8a	Acquisition of rights over and temporary possession and use of 73 square metres, or thereabouts, of woodland and drain situated to the north east of Cockcrow Hill and to the west of Chatley Wood, in the Borough of Guildford, designated as a Site of Special Scientific Interest and Open Space Appears on Sheet 5	Open Space
5/8b	Acquisition of rights over and temporary possession and use of 82 square metres, or thereabouts, of drain and woodland situated to the west of Chatley Wood and to the north of Redhill Bottom, in the Borough of Guildford, designated as a Site of Special Scientific Interest and Open Space Appears on Sheet 5	Open Space
5/9	Temporary possession and use of 1,673 square metres, or thereabouts, of woodland and drain situated to the north east of Cockcrow Hill and to the south west of Chatley Wood, in the Borough of Guildford, designated as a Site of Special Scientific Interest and Open Space Appears on Sheets 5 and 13	Open Space
5/10	All interests and rights in 6,222 square metres, or thereabouts, of woodland and drain situated to the north east of Cockcrow Hill and to the west of Chatley Wood, in the Borough of Guildford, designated as a Site of Special Scientific Interest and Open Space Appears on Sheets 5 and 13	Open Space
5/11	Temporary possession and use of 202 square metres, or thereabouts, of private track situated to the south east of Cockcrow Hill and to the south west of Sandpit Hill, in the Borough of Guildford, designated as a Site of Special Scientific Interest and Open Space Appears on Sheet 5	Open Space
5/12	Temporary possession and use of 1,620 square metres, or thereabouts, of wooded area and overhead electricity distribution lines situated to the north of Cockcrow Hill and to the north west of Sandpit Hill, in the Borough of Guildford, designated as a Site of Special Scientific Interest and Common Land Appears on Sheets 5 and 12	Common Land



(1) Number on Plan	(2) Extent, description and situation of land or right to be acquired	(3) Land the acquisition of which is subject to special parliamentary procedure, is special category land or is replacement land
5/12a	Acquisition of rights over and temporary possession and use of 83 square metres, or thereabouts, of woodland and overhead electricity distribution lines situated to the north east of Cockcrow Hill and to the south west of Redhill Bottom, in the Borough of Guildford, designated as a Site of Special Scientific Interest and Common Land Appears on Sheet 5	Common Land
5/12b	Acquisition of rights over and temporary possession and use of 27 square metres, or thereabouts, of woodland and overhead electricity distribution lines situated to the north east of Cockcrow Hill and to the south west of Redhill Bottom, in the Borough of Guildford, designated as a Site of Special Scientific Interest and Common Land Appears on Sheet 5	Common Land
5/12c	Acquisition of rights over and temporary possession and use of 2,693 square metres, or thereabouts, of woodland and overhead electricity distribution lines situated to the north of Cockcrow Hill and to the south west of Clearmount Bridge, in the Borough of Guildford, designated as a Site of Special Scientific Interest and Common Land Appears on Sheets 5 and 12	Common Land
5/13	Temporary possession and use of 1,117 square metres, or thereabouts, of woodland situated to the north east of Cockcrow Hill and to the west of Sandpit Hill, in the Borough of Guildford, designated as a Site of Special Scientific Interest and Open Space Appears on Sheet 5	Open Space
5/13a	Acquisition of rights over and temporary possession and use of 90 square metres, or thereabouts, of woodland situated to the south west of Redhill Bottom and to the north east of Cockcrow Hill, in the Borough of Guildford, designated as a Site of Special Scientific Interest and Open Space Appears on Sheet 5	Open Space
5/13b	Acquisition of rights over and temporary possession and use of 54 square metres, or thereabouts, of woodland situated to the south west of Redhill Bottom and to the north east of Cockcrow Hill, in the Borough of Guildford, designated as a Site of Special Scientific Interest and Open Space Appears on Sheet 5	Open Space
5/13c	Acquisition of rights over and temporary possession and use of 59 square metres, or thereabouts, of woodland situated to the south west of Redhill Bottom and to the north east of Cockcrow Hill, in the Borough of Guildford, designated as a Site of Special Scientific Interest and Open Space Appears on Sheet 5	Open Space
5/14	All interests and rights in 6,545 square metres, or thereabouts, of woodland, drain and overhead electricity distribution lines situated to the north west of Cockcrow Hill and to the north east of Birchmere Scout Camp Site, in the Borough of Guildford, designated as a Site of Special Scientific Interest and Common Land Appears on Sheets 5 and 12	Common Land



(1) Number on Plan	(2) Extent, description and situation of land or right to be acquired	(3) Land the acquisition of which is subject to special parliamentary procedure, is special category land or is replacement land
5/18a	No interests or rights to be acquired in 43,195 square metres, or thereabouts, of motorway (London Orbital Motorway (M25)) under bridge carrying track and public bridleway (BW 8) situated to the north of Birchmere Scout Campsite and to the south of Clearmount, in the Borough of Guildford which remains as Historic Common Land Appears on Sheets 5 and 12	Historic Common Land
5/19	All interests and rights in 13,281 square metres, or thereabouts, of woodland and paths situated to the south east of Clearmount and to the north of Cockcrow Hill, in the Borough of Guildford, designated as a Site of Special Scientific Interest and Common Land Appears on Sheets 5 and 12	Common Land
5/20	All interests and rights in 3,735 square metres, or thereabouts, of woodland, track and public bridleway (BW 12) situated to the north east of Cockcrow Hill and to the north of Sandpit Hill, in the Borough of Guildford, designated as a Site of Special Scientific Interest and Open Space Appears on Sheet 5	Open Space
5/21	Acquisition of rights over and temporary possession and use of 4,320 square metres, or thereabouts, of paths, woodland and public footpath (FP 11) situated to the north of Cockcrow Hill and to the south east of Clearmount, in the Borough of Guildford, designated as a Site of Special Scientific Interest and Common Land Appears on Sheets 5 and 12	Common Land
5/21a	Acquisition of rights over and temporary possession and use of 1,767 square metres, or thereabouts, of woodland and paths situated to the north of Cockcrow Hill and to the south east of Clearmount, in the Borough of Guildford, designated as a Site of Special Scientific Interest and Common Land Appears on Sheets 5 and 12	Common Land
5/22	Temporary possession and use of 886 square metres, or thereabouts, of woodland situated to the north east of Cockcrow Hill and to the north west of Redhill Bottom, in the Borough of Guildford, designated as a Site of Special Scientific Interest and Common Land Appears on Sheet 5	Common Land
5/23	Temporary possession and use of 1,375 square metres, or thereabouts, of wooded area, track and public bridleway (BW 12) situated to the north east of Cockcrow Hill and to the north west of Redhill Bottom, in the Borough of Guildford, designated as a Site of Special Scientific Interest and Open Space Appears on Sheet 5	Open Space
5/24	Acquisition of rights over and temporary possession and use of 1,111 square metres, or thereabouts, of wooded area, track and public bridleway (BW 12) situated to the north east of Cockcrow Hill and to the north west of Redhill Bottom, in the Borough of Guildford, designated as a Site of Special Scientific Interest and Open Space Appears on Sheet 5	Open Space



(1) Number on Plan	(2) Extent, description and situation of land or right to be acquired	(3) Land the acquisition of which is subject to special parliamentary procedure, is special category land or is replacement land
5/24a	Acquisition of rights over and temporary possession and use of 1,193 square metres, or thereabouts, of wooded area, track and public bridleway (BW 12) situated to the north east of Cockcrow Hill and to the north west of Redhill Bottom, in the Borough of Guildford, designated as a Site of Special Scientific Interest and Open Space Appears on Sheet 5	Open Space
5/26a	All interest and rights in 33 square metres, or thereabouts, of woodland and drain situated to the north east of Cockcrow Hill and to the north west of Redhill Bottom, in the Borough of Guildford, designated as a Site of Special Scientific Interest and Open Space Appears on Sheet 5	Open Space
5/27	No interests or rights to be acquired in 111 square metres, or thereabouts, of woodland and public bridleway (BW 12) situated to the north east of Cockcrow Hill and to the north west of Redhill Bottom, in the Borough of Guildford, designated as a Site of Special Scientific Interest and Open Space Appears on Sheet 5	Open Space
5/28	No interests or rights to be acquired in 8,671 square metres, or thereabouts, of paths, woodland and public footpaths (FP 11 and FP 12) situated to the south of Foxwarren Park and to the north Cockcrow Hill, in the Borough of Guildford, designated as a Site of Special Scientific Interest and Common Land Appears on Sheets 5, 6, 12 and 28	Common Land
5/30	Acquisition of rights over and temporary possession and use of 2,172 square metres, or thereabouts, of woodland situated to the south of Foxwarren Cottage and to the north of Redhill Bottom, in the Borough of Guildford, designated as a Site of Special Scientific Interest and Open Space Appears on Sheets 5 and 6	Open Space
5/31	Temporary possession and use of 298 square metres, or thereabouts, of woodland situated to the south east of Foxwarren Park and to the north west of Redhill Bottom, in the Borough of Guildford, designated as a Site of Special Scientific Interest and Open Space Appears on Sheets 5 and 6	Open Space
6/1	All interest and rights in 1,060 square metres, or thereabouts, of woodland situated to the south of Foxwarren Cottage and to the west of Red Hill, in the Borough of Guildford, designated as Common Land Appears on Sheet 6	Common Land
6/1a	All interest and rights in 9 square metres, or thereabouts, of woodland situated to the south east of Foxwarren Cottage and to the south west of The Gothic Tower, in the Borough of Guildford, designated as Open Space Appears on Sheet 6	Open Space



(1) Number on Plan	(2) Extent, description and situation of land or right to be acquired	(3) Land the acquisition of which is subject to special parliamentary procedure, is special category land or is replacement land
6/1b	Acquisition of rights over and temporary possession and use of 1,058 square metres, or thereabouts, of woodland situated to the south of Foxwarren Cottage and to the west of Red Hill, in the Borough of Guildford, designated as Common Land Appears on Sheet 6	Common Land
6/2	Acquisition of rights over and temporary possession and use of 2,271 square metres, or thereabouts, of woodland situated to the south of Foxwarren Cottage and to the west of Red Hill, in the Borough of Guildford, designated as Common Land Appears on Sheet 6	Common Land
6/2a	Temporary possession and use of 18 square metres, or thereabouts, of woodland situated to the south east of Foxwarren Cottage and to the south west of The Gothic Tower, designated as Common Land Appears on Sheet 6	Common Land
6/2b	Acquisition of rights over and temporary possession and use of 90 square metres, or thereabouts, of woodland situated to the south of Foxwarren Cottage and to the south west of The Gothic Tower, in the Borough of Guildford, designated as Common Land Appears on Sheet 6	Common Land
6/3	All interests and rights in 4 square metres, or thereabouts, of woodland situated to the north of Redhill Bottom and to the south west of Red Hill, in the Borough of Guildford, designated as Common Land Appears on Sheet 6	Common Land
6/3a	Acquisition of rights over and temporary possession and use of 72 square metres, or thereabouts, of woodland situated to the north of Redhill Bottom and to the south west of Red Hill, in the Borough of Guildford, designated as a Site of Special Scientific Interest and Open Space Appears on Sheet 6	Open Space
6/4	Acquisition of rights over and temporary possession and use of 141 square metres, or thereabouts, of woodland situated to the south of Foxwarren Cottage and to the south west of Red Hill, in the Borough of Guildford, designated as Common Land Appears on Sheet 6	Common Land
6/4a	Acquisition of rights over and temporary possession and use of 26 square metres, or thereabouts, of woodland situated to the south of Foxwarren Cottage and to the west of Red Hill, in the Borough of Guildford, designated as Common Land Appears on Sheet 6	Common Land
6/4b	Acquisition of rights over and temporary possession and use of 8 square metres, or thereabouts, of woodland situated to the south of Foxwarren Cottage and to the west of Red Hill, in the Borough of Guildford, designated as Common Land Appears on Sheet 6	Common Land



(1) Number on Plan	(2) Extent, description and situation of land or right to be acquired	(3) Land the acquisition of which is subject to special parliamentary procedure, is special category land or is replacement land
6/4c	No interests or rights to be acquired in 668 square metres, or thereabouts, of public adopted highway (Portsmouth Road (A3)), private accessway and wooded area situated to the south of Foxwarren Cottage and to the west of Red Hill, in the Borough of Guildford which remains as Historic Common Land Appears on Sheet 6	Historic Common Land
6/5	Temporary possession and use of 2,976 square metres, or thereabouts, of woodland and path situated to the south of Foxwarren Cottage and to the west of Red Hill, in the Borough of Guildford, designated as a Site of Special Scientific Interest and Common Land Appears on Sheet 6	Common Land
6/5a	Temporary possession and use of 19 square metres, or thereabouts, of woodland situated to the south east of Foxwarren Park and to the south west of The Gothic Tower, in the Borough of Guildford, designated as a Site of Special Scientific Interest and Common Land Appears on Sheet 6	Common Land
6/6c	No interests or rights to be acquired in 1,180 square metres, or thereabouts, of former public adopted highway (Portsmouth Road (A3)), path and woodland situated to the south of Foxwarren Cottage and to the north of Oak Pollard, in the Borough of Guildford which remains as Historic Common Land Appears on Sheet 6	Historic Common Land
6/6d	No interests or rights to be acquired in 1,948 square metres, or thereabouts, of public adopted highway (Portsmouth Road (A3)) situated to the south east of Foxwarren Park and to the west of Red Hill, in the Borough of Guildford, designated as a Site of Special Scientific Interest which remains as Historic Common Land Appears on Sheet 6	Historic Common Land
6/7	All interests and rights in 442 square metres, or thereabouts, of woodland situated to the south of Foxwarren Cottage and to the north east of Red Hill, in the Borough of Guildford, designated as a Site of Special Scientific Interest and Common Land Appears on Sheet 6	Common Land
6/8	All interests and rights in 389 square metres, or thereabouts, of woodland situated to the south west of The Gothic Tower and to the south east of Foxwarren Cottage, in the Borough of Guildford, designated as Common Land Appears on Sheet 6	Common Land
6/9	Acquisition of rights over and temporary possession and use of 198 square metres, or thereabouts, of woodland situated to the south west of The Gothic Tower and to the south east of Foxwarren Cottage, in the Borough of Guildford, designated as Open Space Appears on Sheet 6	Open Space



(1) Number on Plan	(2) Extent, description and situation of land or right to be acquired	(3) Land the acquisition of which is subject to special parliamentary procedure, is special category land or is replacement land
6/10	Acquisition of rights over and temporary possession and use of 216 square metres, or thereabouts, of woodland situated to the south east of Foxwarren Cottage and to the south west of The Gothic Tower, in the Borough of Guildford, designated as Open Space Appears on Sheet 6	Open Space
6/12	Temporary possession and use of 40 square metres, or thereabouts, of woodland situated to the south east of Foxwarren Cottage and to the south west of The Gothic Tower, in the Borough of Guildford, designated as Open Space Appears on Sheet 6	Open Space
6/12a	Temporary possession and use of 2 square metres, or thereabouts, of woodland situated to the south east of Foxwarren Cottage and to the south west of The Gothic Tower, in the Borough of Guildford, designated as Common Land Appears on Sheet 6	Common Land
11/2	Acquisition of rights over and temporary possession and use of 56,210 square metres, or thereabouts, of woodland, grassland, agricultural land, track and drain situated to the south of Buxton Wood and to the north west of Woolger's Wood, in the Borough of Guildford, designated as Common Land Appears on Sheet 11	Common Land
11/3	Acquisition of rights over and temporary possession and use of 4,428 square metres, or thereabouts, of agricultural land situated to the south of Buxton Wood and to the north west of Woolger's Wood, in the Borough of Guildford, designated as Common Land Appears on Sheet 11	Common Land
11/3a	All interests and rights in 5,333 square metres, or thereabouts, of woodland, agricultural land and track situated to the south of Buxton Wood and to the north west of Woolger's Wood, in the Borough of Guildford, designated as Common Land Appears on Sheet 11	Common Land
11/4	Acquisition of rights over and temporary possession and use of 31,453 square metres, or thereabouts, of grassland, track and woodland situated to the south of Buxton Wood and to the north west of Woolger's Wood, in the Borough of Guildford, designated as Common Land Appears on Sheets 11 and 27	Common Land
11/4a	All interests and rights in 388 square metres, or thereabouts, of grassland situated to the south of Buxton Wood and to the north west of Woolger's Wood, in the Borough of Guildford, designated as Common Land Appears on Sheet 11	Common Land



(1) Number on Plan	(2) Extent, description and situation of land or right to be acquired	(3) Land the acquisition of which is subject to special parliamentary procedure, is special category land or is replacement land
11/6	Acquisition of rights over and temporary possession and use of 170 square metres, or thereabouts, of wooded area situated to the south east of Buxton Wood and to the north west of Woolger's Wood, in the Borough of Guildford, designated as Common Land Appears on Sheet 11	Common Land
11/8	All interests and rights in 39 square metres, or thereabouts, of agricultural land situated to the south east of Buxton Wood and to the north of Woolger's Wood, in the Borough of Guildford, designated as Common Land Appears on Sheet 11	Common Land
11/8a	All interests and rights in 11 square metres, or thereabouts, of scrubland situated to the south east of Buxton Wood and to the north of Woolger's Wood, in the Borough of Guildford, designated as Open Space Appears on Sheet 11	Open Space
11/9	Temporary possession and use of 18 square metres, or thereabouts, of agricultural land situated to the south east of Buxton Wood and to the north of Woolger's Wood, in the Borough of Guildford, designated as Common Land Appears on Sheet 11	Common Land
11/9a	Temporary possession and use of 18 square metres, or thereabouts, of scrubland situated to the south east of Buxton Wood and to the north of Woolger's Wood, in the Borough of Guildford, designated as Open Space Appears on Sheet 11	Open Space
11/10	Temporary possession and use of 10 square metres, or thereabouts, of wooded area situated to the south east of Buxton Wood and to the north of Woolger's Wood, in the Borough of Guildford, designated as Common Land Appears on Sheet 11	Common Land
11/10a	Temporary possession and use of 19 square metres, or thereabouts, of wooded area situated to the south east of Buxton Wood and to the north of Woolger's Wood, in the Borough of Guildford, designated as Open Space Appears on Sheet 11	Open Space
11/11	Temporary possession and use of 116 square metres, or thereabouts, of grassland and wooded area situated to the south east of Buxton Wood and to the north of Woolger's Wood, in the Borough of Guildford, designated as Common Land Appears on Sheet 11	Common Land
11/16	All interests and rights in 4,481 square metres, or thereabouts, of wooded area, track and public bridleway (BW 8) situated to the east of Buxton Wood and to the north of Woolger's Wood, in the Borough of Guildford Appears on Sheets 11 and 27	Replacement Land



(1) Number on Plan	(2) Extent, description and situation of land or right to be acquired	(3) Land the acquisition of which is subject to special parliamentary procedure, is special category land or is replacement land
11/17	All interests and rights in 34,961 square metres, or thereabouts, of grassland, woodland and drain situated to the north of Buxton Wood and to the west of Foxwarren Park, in the Borough of Guildford Appears on Sheet 27	Replacement Land
11/17b	All interests and rights in 3,000 square metres, or thereabouts, of grassland situated to the north of Buxton Wood and to the west of Foxwarren Park, in the Borough of Guildford Appears on Sheet 27	Replacement Land
11/17c	All interests and rights in 973 square metres, or thereabouts, of woodland, track and public bridleway (BW 8) situated to the north east of Buxton Wood and to the west of Foxwarren Park, in the Borough of Guildford Appears on Sheet 27	Replacement Land
11/17d	All interests and rights in 18,992 square metres, or thereabouts, of grassland and woodland situated to the south east of Park Barn Farm and to the west of Foxwarren Park, in the Borough of Guildford Appears on Sheets 27 and 28	Replacement Land
11/17e	All interests and rights in 15,644 square metres, or thereabouts, of grassland situated to the south east of Park Barn Farm and to the west of Foxwarren Park, in the Borough of Guildford Appears on Sheets 27 and 28	Replacement Land
11/17f	All interests and rights in 36,699 square metres, or thereabouts, of grassland situated to the north east of Birchmere Scout Camp Site and to the west of Foxwarren Park, in the Borough of Guildford Appears on Sheets 27 and 28	Replacement Land
11/17g	All interests and rights in 9,049 square metres, or thereabouts, of grassland and hut situated to the north of Birchmere Scout Camp Site Wood and to the south west of Foxwarren Park, in the Borough of Guildford Appears on Sheets 11, 12 and 27	Replacement Land
11/17h	All interests and rights in 3,981 square metres, or thereabouts, of woodland situated to the south of Queen Annes Cottage and to the west of Foxwarren Park, in the Borough of Guildford Appears on Sheets 27 and 28	Replacement Land
11/17i	All interests and rights in 25,417 square metres, or thereabouts, of woodland situated to the north east of Birchmere Scout Camp Site and to the south west of Foxwarren Park, in the Borough of Guildford Appears on Sheet 28	Replacement Land



(1) Number on Plan	(2) Extent, description and situation of land or right to be acquired	(3) Land the acquisition of which is subject to special parliamentary procedure, is special category land or is replacement land
11/17j	All interests and rights in 100 square metres, or thereabouts, of woodland situated to the south east of Park Barn Farm and to the west of Foxwarren Park, in the Borough of Guildford Appears on Sheet 28	Replacement Land
11/19	Acquisition of rights over and temporary possession and use of 2,954 square metres, or thereabouts, of woodland and public footpath (FP 11) situated to the north of Woolger's Wood and to the south east of Buxton Wood, in the Borough of Guildford, designated as a Site of Special Scientific Interest and Common Land Appears on Sheets 11 and 12	Common Land
11/19a	Acquisition of rights over and temporary possession and use of 1,087 square metres, or thereabouts, of woodland situated to the north of Woolger's Wood and to the south east of Buxton Wood, in the Borough of Guildford, designated as a Site of Special Scientific Interest and Common Land Appears on Sheets 11 and 12	Common Land
11/20	Acquisition of rights over and temporary possession and use of 146 square metres, or thereabouts, of woodland situated to the north of Woolger's Wood and to the south east of Buxton Wood, in the Borough of Guildford, designated as a Site of Special Scientific Interest and Common Land Appears on Sheet 11	Common Land
11/21	Acquisition of rights over and temporary possession and use of 2,816 square metres, or thereabouts, of woodland situated to the south east of Buxton Wood and to the north of Woolger's Wood, in the Borough of Guildford, designated as a Site of Special Scientific Interest and Common Land Appears on Sheets 11 and 12	Common Land
11/22	Acquisition of rights over and temporary possession and use of 21 square metres, or thereabouts, of wooded area situated to the south east of Buxton Wood and to the north of Woolger's Wood, in the Borough of Guildford, designated as Open Space Appears on Sheet 11	Open Space
11/22a	Acquisition of rights over and temporary possession and use of 25 square metres, or thereabouts, of wooded area situated to the south east of Buxton Wood and to the north of Woolger's Wood, in the Borough of Guildford, designated as Common Land Appears on Sheet 11	Common Land
11/23	Acquisition of rights over and temporary possession and use of 304 square metres, or thereabouts, of woodland situated to the south east of Buxton Wood and to the north of Woolger's Wood, in the Borough of Guildford, designated as Common Land Appears on Sheets 11 and 12	Common Land



(1) Number on Plan	(2) Extent, description and situation of land or right to be acquired	(3) Land the acquisition of which is subject to special parliamentary procedure, is special category land or is replacement land
11/24	Acquisition of rights over and temporary possession and use of 92 square metres, or thereabouts, of track and public bridleway (BW 8) situated to the south east of Buxton Wood and to the north of Woolger's Wood, in the Borough of Guildford, designated as Common Land Appears on Sheets 11 and 12	Common Land
11/24a	Acquisition of rights over and temporary possession and use of 73 square metres, or thereabouts, of track and public bridleway (BW 8) situated to the south east of Buxton Wood and to the north of Woolger's Wood, in the Borough of Guildford, designated as Common Land Appears on Sheets 11 and 12	Common Land
11/25	Acquisition of rights over and temporary possession and use of 105 square metres, or thereabouts, of grassland and wooded area situated to the south east of Buxton Wood and to the north of Woolger's Wood, in the Borough of Guildford, designated as Common Land Appears on Sheets 11 and 12	Common Land
11/25a	Acquisition of rights over and temporary possession and use of 328 square metres, or thereabouts, of grassland and wooded area situated to the south of Buxton Wood and to the north of Woolger's Wood, in the Borough of Guildford, designated as Open Space Appears on Sheets 11 and 12	Open Space
11/26	Temporary possession and use of 515 square metres, or thereabouts, of grassland situated to the south of Buxton Wood and to the north of Woolger's Wood, in the Borough of Guildford, designated as Open Space Appears on Sheets 11 and 12	Open Space
11/27	All interests and rights in 1,803 square metres, or thereabouts, of grassland situated to the south of Buxton Wood and to the north of Woolger's Wood, in the Borough of Guildford, designated as Open Space Appears on Sheets 11 and 12	Open Space
11/28	All interests and rights in 320 square metres, or thereabouts, of grassland and wooded area situated to the south of Buxton Wood and to the north of Woolger's Wood, in the Borough of Guildford, designated as Common Land Appears on Sheets 11 and 12	Common Land
11/29	Acquisition of rights over and temporary possession and use of 41,734 square metres, or thereabouts, of woodland, scrubland, drain and public footpath (FP 4) situated to the south east of Buxton Wood and to the west of Woolger's Wood, in the Borough of Guildford, designated as a Site of Special Scientific Interest and Common Land Appears on Sheets 11 and 22	Common Land



(1) Number on Plan	(2) Extent, description and situation of land or right to be acquired	(3) Land the acquisition of which is subject to special parliamentary procedure, is special category land or is replacement land
11/31	All interest and rights in 370 square metres, or thereabouts, of woodland situated to the south east of Buxton Wood and to the north of Woolger's Wood, in the Borough of Guildford, designated as Open Space Appears on Sheets 11 and 12	Open Space
11/31a	All interest and rights in 1 square metres, or thereabouts, of woodland situated to the south east of Buxton Wood and to the north of Woolger's Wood, in the Borough of Guildford, designated as Common Land Appears on Sheet 11	Common Land
11/32	All interest and rights in 37 square metres, or thereabouts, of woodland situated to the south east of Buxton Wood and to the north of Woolger's Wood, in the Borough of Guildford, designated as Common Land Appears on Sheets 11 and 12	Common Land
12/1	All interests and rights in 51 square metres, or thereabouts, of wooded area situated to the south west of Clearmount and to the north of Birchmere Scout Camp Site, in the Borough of Guildford, designated as Common Land Appears on Sheet 12	Common Land
12/1a	All interests and rights in 39 square metres, or thereabouts, of wooded area situated to the south west of Clearmount and to the north of Birchmere Scout Camp Site, in the Borough of Guildford, designated as Open Space Appears on Sheet 12	Open Space
12/1b	All interests and rights in 5 square metres, or thereabouts, of wooded area situated to the south west of Clearmount and to the north of Birchmere Scout Camp Site, in the Borough of Guildford, designated as Open Space Appears on Sheet 12	Open Space
12/1c	Acquisition of rights over and temporary possession and use of 4 square metres, or thereabouts, of wooded area situated to the south west of Clearmount and to the north of Birchmere Scout Camp Site, in the Borough of Guildford, designated as Common Land Appears on Sheet 12	Common Land
12/2	All interest and rights in 425 square metres, or thereabouts, of woodland and public bridleway (BW 8) situated to the south west of Clearmount and to the north of Birchmere Scout Camp Site, in the Borough of Guildford, designated as a Site of Special Scientific Interest and Common Land Appears on Sheet 12	Common Land
12/2a	All interest and rights in 116 square metres, or thereabouts, of woodland and public bridleway (BW 8) situated to the south west of Clearmount and to the north of Birchmere Scout Camp Site, in the Borough of Guildford, designated as Common Land Appears on Sheet 12	Common Land



(1) Number on Plan	(2) Extent, description and situation of land or right to be acquired	(3) Land the acquisition of which is subject to special parliamentary procedure, is special category land or is replacement land
12/3	All interests and rights in 47 square metres, or thereabouts, of woodland and public bridleway (BW 8) situated to the south west of Clearmount and to the north of Birchmere Scout Camp Site, in the Borough of Guildford, designated as a Site of Special Scientific Interest and Common Land Appears on Sheet 12	Common Land
12/4	Acquisition of rights over and temporary possession and use of 1,031 square metres, or thereabouts, of woodland, track and public footpath (10) situated to the south west of Clearmount and to the north of Birchmere Scout Camp Site, in the Borough of Guildford, designated as a Site of Special Scientific Interest and Common Land Appears on Sheet 12	Common Land
12/4a	Acquisition of rights over and temporary possession and use of 835 square metres, or thereabouts, of woodland, track and public bridleway (BW 8) situated to the south west of Clearmount and to the north of Birchmere Scout Camp Site, in the Borough of Guildford, designated as a Site of Special Scientific Interest and Common Land Appears on Sheet 12	Common Land
12/5	Temporary possession and use of 1,196 square metres, or thereabouts, of woodland and track situated to the south west of Clearmount and to the north east of Birchmere Scout Camp Site, in the Borough of Guildford, designated as a Site of Special Scientific Interest and Common Land Appears on Sheet 12	Common Land
12/5a	Acquisition of rights over and temporary possession and use of 380 square metres, or thereabouts, of grassland and wooded area situated to the south west of Clearmount and to the north of Birchmere Scout Camp Site, in the Borough of Guildford, designated as Open Space Appears on Sheet 12	Open Space
12/5b	Acquisition of rights over and temporary possession and use of 168 square metres, or thereabouts, of grassland and wooded area situated to the south west of Clearmount and to the north of Birchmere Scout Camp Site, in the Borough of Guildford, designated as Open Space Appears on Sheet 12	Open Space
12/5c	Acquisition of rights over and temporary possession and use of 10 square metres, or thereabouts, of grassland and wooded area situated to the south west of Clearmount and to the north west of Birchmere Scout Camp Site, in the Borough of Guildford, designated as Open Space Appears on Sheet 12	Open Space
12/5d	Acquisition of rights over and temporary possession and use of 28 square metres, or thereabouts, of grassland and wooded area situated to the south west of Clearmount and to the north west of Birchmere Scout Camp Site, in the Borough of Guildford, designated as Open Space Appears on Sheet 12	Open Space



(1) Number on Plan	(2) Extent, description and situation of land or right to be acquired	(3) Land the acquisition of which is subject to special parliamentary procedure, is special category land or is replacement land
12/5e	Acquisition of rights over and temporary possession and use of 54 square metres, or thereabouts, of grassland and wooded area situated to the south west of Clearmount and to the north west of Birchmere Scout Camp Site, in the Borough of Guildford, designated as Common Land Appears on Sheet 12	Common Land
12/6	Acquisition of rights over and temporary possession and use of 185 square metres, or thereabouts, of woodland and public bridleway (BW 8) situated to the south west of Clearmount and to the north east of Birchmere Scout Camp Site, in the Borough of Guildford, designated as a Site of Special Scientific Interest and Common Land Appears on Sheet 12	Common Land
12/7	Acquisition of rights over and temporary possession and use of 163 square metres, or thereabouts, of woodland and public bridleway (BW 8) situated to the south west of Clearmount and to the north east of Birchmere Scout Camp Site, in the Borough of Guildford, designated as a Site of Special Scientific Interest and Common Land Appears on Sheet 12	Common Land
12/11	Acquisition of rights over and temporary possession and use of 55 square metres, or thereabouts, of woodland situated to the south west of Clearmount and to the north east of Birchmere Scout Camp Site, in the Borough of Guildford, designated as a Site of Special Scientific Interest and Common Land Appears on Sheet 12	Common Land
12/12	Acquisition of rights over and temporary possession and use of 43 square metres, or thereabouts, of woodland and public bridleway (BW 8) situated to the south west of Clearmount and to the north east of Birchmere Scout Camp Site, in the Borough of Guildford, designated as a Site of Special Scientific Interest and Common Land Appears on Sheet 12	Common Land
12/14	All interests and rights in 82 square metres, or thereabouts, of woodland situated to the south west of Clearmount and to the north east of Birchmere Scout Camp Site, in the Borough of Guildford, designated as a Site of Special Scientific Interest and Common Land Appears on Sheet 12	Common Land
12/15	All interest and rights in 133 square metres, or thereabouts, of woodland and public bridleway (BW 8) situated to the south west of Clearmount and to the north east of Birchmere Scout Camp Site, in the Borough of Guildford, designated as a Site of Special Scientific Interest and Common Land Appears on Sheet 12	Common Land
12/16	All interests and rights in 367 square metres, or thereabouts, of woodland and public bridleway (BW 8) situated to the south west of Clearmount and to the north east of Birchmere Scout Camp Site, in the Borough of Guildford, designated as a Site of Special Scientific Interest and Common Land Appears on Sheet 12	Common Land



(1) Number on Plan	(2) Extent, description and situation of land or right to be acquired	(3) Land the acquisition of which is subject to special parliamentary procedure, is special category land or is replacement land
12/17	Acquisition of rights over and temporary possession and use of 5 square metres, or thereabouts, of woodland situated to the south of Clearmount and to the north east of Birchmere Scout Camp Site, in the Borough of Guildford, designated as a Site of Special Scientific Interest and Common Land Appears on Sheet 12	Common Land
12/18	Acquisition of rights over and temporary possession and use of 592 square metres, or thereabouts, of woodland and public footpath (FP 10) situated to the south of Clearmount and to the north east of Birchmere Scout Camp Site, in the Borough of Guildford, designated as a Site of Special Scientific Interest and Common Land Appears on Sheet 12	Common Land
12/23	Acquisition of rights over and temporary possession and use of 6 square metres, or thereabouts, of wooded area situated to the south of Clearmount and to the north east of Birchmere Scout Camp Site, in the Borough of Guildford, designated as a Site of Special Scientific Interest and Common Land Appears on Sheet 12	Common Land
12/25	Acquisition of rights over and temporary possession and use of 1,996 square metres, or thereabouts, of drain, track, grassland and woodland situated to the north west of Cockcrow Hill and to the north east of Birchmere Scout Camp Site, in the Borough of Guildford, designated as a Site of Special Scientific Interest and Common Land Appears on Sheet 12	Common Land
12/25a	Temporary possession and use of 528 square metres, or thereabouts, of track and woodland situated to the north west of Cockcrow Hill and to the north east of Birchmere Scout Camp Site, in the Borough of Guildford, designated as a Site of Special Scientific Interest and Common Land Appears on Sheet 12	Common Land
12/25b	Acquisition of rights over and temporary possession and use of 315 square metres, or thereabouts, of woodland situated to the north west of Cockcrow Hill and to the north east of Birchmere Scout Camp Site, in the Borough of Guildford, designated as a Site of Special Scientific Interest and Common Land Appears on Sheet 12	Common Land
12/25c	Acquisition of rights over and temporary possession and use of 723 square metres, or thereabouts, of woodland situated to the north west of Cockcrow Hill and to the north east of Birchmere Scout Camp Site, in the Borough of Guildford, designated as a Site of Special Scientific Interest and Common Land Appears on Sheet 12	Common Land
12/25d	Temporary possession and use of 822 square metres, or thereabouts, of woodland and scrubland situated to the north west of Cockcrow Hill and to the north east of Birchmere Scout Camp Site, in the Borough of Guildford, designated as a Site of Special Scientific Interest and Common Land Appears on Sheet 12	Common Land



(1) Number on Plan	(2) Extent, description and situation of land or right to be acquired	(3) Land the acquisition of which is subject to special parliamentary procedure, is special category land or is replacement land
12/26	All interest and rights in 65 square metres, or thereabouts, of public bridleway (BW 8) and public footpath (FP 10) situated to the south of Clearmount and to the north east of Birchmere Scout Camp Site, in the Borough of Guildford, designated as a Site of Special Scientific Interest and Common Land Appears on Sheet 12	Common Land
12/31	Acquisition of rights over and temporary possession and use of 211 square metres, or thereabouts, of woodland and public footpath (FP 11) situated to the south of Clearmount and to the north east of Birchmere Scout Camp Site, in the Borough of Guildford, designated as a Site of Special Scientific Interest and Common Land Appears on Sheet 12	Common Land
12/32	All interests and rights in 268 square metres, or thereabouts, of woodland and public footpath (FP 11) situated to the south of Clearmount and to the north east of Birchmere Scout Camp Site, in the Borough of Guildford, designated as a Site of Special Scientific Interest and Common Land Appears on Sheet 12	Common Land
12/33	All interests and rights in 499 square metres, or thereabouts, of woodland and path situated to the south of Clearmount and to the north east of Birchmere Scout Camp Site, in the Borough of Guildford, designated as a Site of Special Scientific Interest and Common Land Appears on Sheet 12	Common Land
12/33a	All interests and rights in 143 square metres, or thereabouts, of woodland and path situated to the south of Clearmount and to the north east of Birchmere Scout Camp Site, in the Borough of Guildford, designated as a Site of Special Scientific Interest and Common Land Appears on Sheet 12	Common Land
12/34	Acquisition of rights over and temporary possession and use of 1,198 square metres, or thereabouts, of woodland and public footpath (FP 11) situated to the south east of Clearmount and to the north east of Birchmere Scout Camp Site, in the Borough of Guildford, designated as a Site of Special Scientific Interest and Common Land Appears on Sheet 12	Common Land
12/34a	Acquisition of rights over and temporary possession and use of 76 square metres, or thereabouts, of woodland and path situated to the south east of Clearmount and to the north east of Birchmere Scout Camp Site, in the Borough of Guildford, designated as a Site of Special Scientific Interest and Common Land Appears on Sheet 12	Common Land



(1) Number on Plan	(2) Extent, description and situation of land or right to be acquired	(3) Land the acquisition of which is subject to special parliamentary procedure, is special category land or is replacement land
12/34b	Acquisition of rights over and temporary possession and use of 349 square metres, or thereabouts, of woodland and path situated to the south east of Clearmount and to the north east of Birchmere Scout Camp Site, in the Borough of Guildford, designated as a Site of Special Scientific Interest and Common Land Appears on Sheet 12	Common Land
12/34c	Acquisition of rights over and temporary possession and use of 2,262 square metres, or thereabouts, of woodland and public footpath (FP 11) situated to the south east of Clearmount and to the north east of Birchmere Scout Camp Site, in the Borough of Guildford, designated as a Site of Special Scientific Interest and Common Land Appears on Sheet 12	Common Land
13/1	Temporary possession and use of 544 square metres, or thereabouts, of woodland situated to the north west of Breach Hill Wood and to the south east of Redhill Bottom, in the Borough of Elmbridge, designated as a Site of Special Scientific Interest and Common Land Appears on Sheet 13	Common Land
13/1a	Temporary possession and use of 5 square metres, or thereabouts, of woodland situated to the west of Breach Hill Wood and to the north east of Sandpit Hill, in the Borough of Elmbridge, designated as a Site of Special Scientific Interest and Open Space Appears on Sheet 13	Open Space
13/1b	All interests and rights in 153 square metres, or thereabouts, of woodland situated to the west of Breach Hill Wood and to the north east of Sandpit Hill, in the Borough of Elmbridge, designated as a Site of Special Scientific Interest and Common Land Appears on Sheet 13	Common Land
13/2	Acquisition of rights over and temporary possession and use of 1,147 square metres, or thereabouts, of woodland situated to the west of Breach Hill Wood and to north east of Sandpit Hill, in the Borough of Elmbridge, designated as a Site of Special Scientific Interest and Common Land Appears on Sheet 13	Common Land
13/2a	All interests and rights in 296 square metres, or thereabouts, of woodland situated to the west of Breach Hill Wood and to the north east of Sandpit Hill, in the Borough of Elmbridge, designated as a Site of Special Scientific Interest and Common Land Appears on Sheet 13	Common Land
13/2b	All interests and rights in 34 square metres, or thereabouts, of woodland situated to the west of Breach Hill Wood and to the north east of Sandpit Hill, in the Borough of Elmbridge, designated as a Site of Special Scientific Interest and Open Space Appears on Sheet 13	Open Space



(1) Number on Plan	(2) Extent, description and situation of land or right to be acquired	(3) Land the acquisition of which is subject to special parliamentary procedure, is special category land or is replacement land
13/2c	All interests and rights in 256 square metres, or thereabouts, of woodland situated to the south west of Breach Hill Wood and to the north east of Sandpit Hill, in the Borough of Elmbridge, designated as a Site of Special Scientific Interest and Common Land Appears on Sheet 13	Common Land
13/2d	Acquisition of rights over and temporary possession and use of 1,127 square metres, or thereabouts, of woodland situated to the west of Breach Hill Wood and to the north east of Sandpit Hill, in the Borough of Elmbridge, designated as a Site of Special Scientific Interest and Common Land Appears on Sheet 13	Common Land
13/2e	Acquisition of rights over and temporary possession and use of 493 square metres, or thereabouts, of woodland situated to the west of Breach Hill Wood and to the north east of Sandpit Hill, in the Borough of Elmbridge, designated as a Site of Special Scientific Interest and Common Land Appears on Sheet 13	Common Land
13/3a	All interest and rights in 167 square metres, or thereabouts, of motorway (London Orbital Motorway (M25)) and woodland situated to the south of Breach Hill Wood and to the north west of Telegraph Hill, in the Borough of Elmbridge, designated as a Site of Special Scientific Interest and Common Land Appears on Sheet 13	Common Land
13/3b	No interests or rights to be acquired in 301 square metres, or thereabouts, of path and woodland situated to the south east of Breach Hill Wood and to the north east of Telegraph Hill, in the Borough of Elmbridge, designated as a Site of Special Scientific Interest and Common Land Appears on Sheet 13	Common Land
13/4	All interests and rights in 3,956 square metres, or thereabouts, of path and woodland situated to the south west of Breach Hill Wood and to the north west of Telegraph Hill, in the Borough of Elmbridge, designated as a Site of Special Scientific Interest and Common Land Appears on Sheet 13	Common Land
13/4a	All interests and rights in 100 square metres, or thereabouts, of woodland situated to the south west of Breach Hill Wood and to the north east of Sandpit Hill, in the Borough of Elmbridge, designated as a Site of Special Scientific Interest and Open Space Appears on Sheet 13	Open Space
13/4c	Acquisition of rights over and temporary possession and use of 404 square metres, or thereabouts, of path and woodland situated to the south west of Breach Hill Wood and to the north east of Sandpit Hill, in the Borough of Elmbridge, designated as a Site of Special Scientific Interest and Common Land Appears on Sheet 13	Common Land



(1) Number on Plan	(2) Extent, description and situation of land or right to be acquired	(3) Land the acquisition of which is subject to special parliamentary procedure, is special category land or is replacement land
13/4d	Acquisition of rights over and temporary possession and use of 95 square metres, or thereabouts, of woodland situated to the south west of Breach Hill Wood and to the north east of Sandpit Hill, in the Borough of Elmbridge, designated as a Site of Special Scientific Interest and Open Space Appears on Sheet 13	Open Space
13/4e	Acquisition of rights over and temporary possession and use of 294 square metres, or thereabouts, of woodland situated to the south east of Sandpit Hill and to the south west of Breach Hill Wood, in the Borough of Guildford, designated as a Site of Special Scientific Interest and Open Space Appears on Sheet 13	Open Space
13/4f	Acquisition of rights over and temporary possession and use of 72 square metres, or thereabouts, of woodland situated to the south east of Sandpit Hill and to the south west of Breach Hill Wood, in the Borough of Elmbridge, designated as a Site of Special Scientific Interest and Open Space Appears on Sheet 13	Open Space
13/4g	Acquisition of rights over and temporary possession and use of 243 square metres, or thereabouts, of path and woodland situated to the south east of Sandpit Hill and to the south west of Breach Hill Wood, in the Borough of Elmbridge, designated as a Site of Special Scientific Interest and Common Land Appears on Sheet 13	Common Land
13/6	No interests or rights to be acquired in 55 square metres, or thereabouts, of path and woodland situated to the south west of Breach Hill Wood and to the south east of Sandpit Hill, in the Borough of Elmbridge, designated as a Site of Special Scientific Interest and Open Space Appears on Sheet 13	Open Space
13/7	No interests or rights to be acquired in 1,396 square metres, or thereabouts, of path and woodland situated to the south east of Redhill Bottom and to the south west of The Cottage, in the Borough of Elmbridge, designated as a Site of Special Scientific Interest and Common Land Appears on Sheet 13	Common Land
13/8	No interests or rights to be acquired in 1,009 square metres, or thereabouts, of path and woodland situated to the south of The Cottage and to the south west of Breach Hill Wood, in the Borough of Elmbridge, designated as a Site of Special Scientific Interest and Common Land Appears on Sheets 13 and 14	Common Land
13/11	Acquisition of rights over and temporary possession and use of 523 square metres, or thereabouts, of path, drain and woodland situated to the east of Redhill Bottom and to the north west of Breach Hill Wood, in the Borough of Elmbridge, designated as a Site of Special Scientific Interest and Common Land Appears on Sheet 13	Common Land




(1) Number on Plan	(2) Extent, description and situation of land or right to be acquired	(3) Land the acquisition of which is subject to special parliamentary procedure, is special category land or is replacement land
13/14	Acquisition of rights over and temporary possession and use of 27,927 square metres, or thereabouts, of woodland, paths and private track situated to the south of Breach Hill Wood and to the south east of Sandpit Hill, in the Borough of Elmbridge, designated as a Site of Special Scientific Interest and Common Land Appears on Sheets 13 and 25	Common Land
13/15	Acquisition of rights over and temporary possession and use of 6,153 square metres, or thereabouts, of woodland and path situated to the south west of Breach Hill Wood and to the south east of Sandpit Hill, in the Borough of Elmbridge, designated as a Site of Special Scientific Interest and Open Space Appears on Sheets 13 and 25	Open Space
13/16	No interests or rights to be acquired in 14,848 square metres, or thereabouts, of motorway (London Orbital Motorway (M25)), path and woodland situated to the west of Breach Hill Wood and to the south east of Redhill Bottom, in the Borough of Elmbridge which remains as Historic Common Land Appears on Sheet 13	Historic Common Land
14/8	No interests or rights to be acquired in 321 square metres, or thereabouts, of woodland and path situated to the south west of The Lodge and to the south east of Telegraph Hill, in the Borough of Elmbridge, designated as a Site of Special Scientific Interest and Open Space Appears on Sheet 14	Open Space
14/9	No interests or rights to be acquired in 197 square metres, or thereabouts, of woodland, path and public bridleway (BW 69) situated to the north west of Clock Tower Farm and to the south of the Semaphore Tower, in the Borough of Elmbridge, designated as a Site of Special Scientific Interest and Common Land Appears on Sheet 14	Common Land
14/10	No interests or rights to be acquired in 3,180 square metres, or thereabouts, of motorway (London Orbital Motorway (M25)), path, woodland and footbridge carrying private road and public bridleway (BW 69) over motorway situated to the east of The Semaphore Tower and to the west of The Lodge, in the Borough of Elmbridge which remains as Historic Common Land Appears on Sheet 14	Historic Common Land
20/1a	Temporary possession and use of 30 square metres, or thereabouts, of public adopted highway (Wisley Lane) situated to the south east of Oakland Lodge and to the north east of Aberconway House, in the Borough of Guildford, designated as a Site of Special Scientific Interest and Common Land Appears on Sheet 20	Common Land



(1) Number on Plan	(2) Extent, description and situation of land or right to be acquired	(3) Land the acquisition of which is subject to special parliamentary procedure, is special category land or is replacement land
20/1b	No interests or rights to be acquired in 120 square metres, or thereabouts, of woodland, public bridleway (BW 8) and overhead telecommunication lines situated to the north east of Battleston Hill and to the north west of Ockham Village Green, in the Borough of Guildford, designated as a Site of Special Scientific Interest and Common Land Appears on Sheet 20	Common Land
20/2	Acquisition of rights over and temporary possession and use of 5,393 square metres, or thereabouts, of woodland, footbridge and public bridleway (BW 8) situated to the south west of Pond Farm and to the north east of Oakland Lodge, in the Borough of Guildford, designated as a Site of Special Scientific Interest and Common Land Appears on Sheets 20 and 22	Common Land
20/3	Acquisition of rights over and temporary possession and use of 12,338 square metres, or thereabouts, of woodland situated to the south west of Pond Farm and to the north east of Oakland Lodge, in the Borough of Guildford, designated as a Site of Special Scientific Interest and Open Space Appears on Sheets 20 and 22	Open Space
20/4	Acquisition of rights over and temporary possession and use of 5,787 square metres, or thereabouts, of scrubland and woodland situated to the west of Pond Farm and to the north east of Oakland Lodge, in the Borough of Guildford, designated as a Site of Special Scientific Interest and Common Land Appears on Sheets 20 and 22	Common Land
21/1	Acquisition of rights over and temporary possession and use of 367 square metres, or thereabouts, of scrubland situated to the south west of Hut Hill Cottage and to the south of Pond Farm, in the Borough of Guildford, designated as a Site of Special Scientific Interest and Common Land Appears on Sheet 21	Common Land
21/1a	Acquisition of rights over and temporary possession and use of 3,102 square metres, or thereabouts, of woodland and track situated to the north of Hut Hill Cottage and to the south east of Pond Farm, in the Borough of Guildford, designated as a Site of Special Scientific Interest and Common Land Appears on Sheet 21	Common Land
21/2	Acquisition of rights over and temporary possession and use of 11,585 square metres, or thereabouts, of woodland situated to the west of Hut Hill Cottage and to the south of Pond Farm, in the Borough of Guildford, designated as a Site of Special Scientific Interest and Common Land Appears on Sheet 21	Common Land
23/5	Temporary possession and use of 11 square metres, or thereabouts, of track situated to the north east of Orchard Cottage and to the south west of Fellside Cottages, in the Borough of Guildford, designated as Open Space Appears on Sheet 23	Open Space



(1) Number on Plan	(2) Extent, description and situation of land or right to be acquired	(3) Land the acquisition of which is subject to special parliamentary procedure, is special category land or is replacement land
24/3	Temporary possession and use of 469 square metres, or thereabouts, of private road (Hatch Lane), wooded area and public bridleway (BW 16) situated to the north of Wilderness Cottage and to the east of Fellside Cottages, in the Borough of Guildford, designated as a Site of Special Scientific Interest and Open Space Appears on Sheet 24	Open Space
24/4a	Temporary possession and use of 930 square metres, or thereabouts, of scrubland situated to the south of Ockham Common Pool Car Park and to the north east of Wilderness Cottage, in the Borough of Guildford, designated as a Site of Special Scientific Interest and Open Space Appears on Sheets 24 and 25	Open Space
24/4b	Temporary possession and use of 76 square metres, or thereabouts, of woodland situated to the south west of Ockham Common Pool Carpark and to north west of Heathside Cottage, in the Borough of Guildford, designated as a Site of Special Scientific Interest and Open Space Appears on Sheet 24	Open Space
25/1	Acquisition of rights over and temporary possession and use of 48,419 square metres, or thereabouts, of woodland and public footpath (FP 17) situated to the east of Ockham Common Pool Car Park and to the south east of Currie's Clump, in the Borough of Guildford, designated as a Site of Special Scientific Interest and Open Space Appears on Sheet 25	Open Space
26/1	Acquisition of rights over and temporary possession and use of 19,895 square metres, or thereabouts, of grassland and wooded area situated to the north east of Well Cottage and to the north west of surrey Cottage, in the Borough of Guildford, designated as Open Space Appears on Sheet 26	Open Space
26/2	Acquisition of rights over and temporary possession and use of 887 square metres, or thereabouts, of grassland, track, wooded area and public bridleway (BW 18) situated to the north east of Well Cottage and to the north of The Gardens, in the Borough of Guildford, designated as Open Space Appears on Sheet 26	Open Space
27/1	All interests and rights in 768 square metres, or thereabouts, of track, public footpath (FP 7) and public bridleway (BW 8) situated to the north of Buxton Wood and to the south of The Lodge, in the Borough of Guildford Appears on Sheet 27	Replacement Land
28/1	No interests or rights to be acquired in 842 square metres, or thereabouts, of woodland situated to the south west of Foxwarren Park and to the north east of Buxton Wood, in the Borough of Guildford, designated as a Site of Special Scientific Interest and Common Land Appears on Sheet 28	Common Land





(1) Number on Plan	(2) Extent, description and situation of land or right to be acquired	(3) Land the acquisition of which is subject to special parliamentary procedure, is special category land or is replacement land
28/2	All interests and rights in 495 square metres, or thereabouts, of woodland situated to the south west of Foxwarren Park and to the north east of Buxton Wood, in the Borough of Guildford, designated as Common Land Appears on Sheet 28	Common Land



© Crown copyright (2021).

You may re-use this information (not including logos) free of charge in any format or medium, under the terms of the Open Government Licence. To view this licence:

visit www.nationalarchives.gov.uk/doc/open-government-licence/ write to the Information Policy Team, The National Archives, Kew, London TW9 4DU, or email psi@nationalarchives.gsi.gov.uk.

Printed on paper from well-managed forests and other controlled sources.

Registered office Bridge House, 1 Walnut Tree Close, Guildford GU1 4LZ Highways England Company Limited registered in England and Wales number 09346363