

M25 junction 10/A3 Wisley interchange

TR010030

9.24 Drawings in reference to Fence Heights (reference 1.10.1 ExQ1)

Rule 8(1)(b)

Planning Act 2008

Infrastructure Planning (Examination Procedure) Rules 2010

Volume 9

December 2019



Infrastructure Planning

Planning Act 2008

The Infrastructure Planning (Examination Procedure) Rules 2010

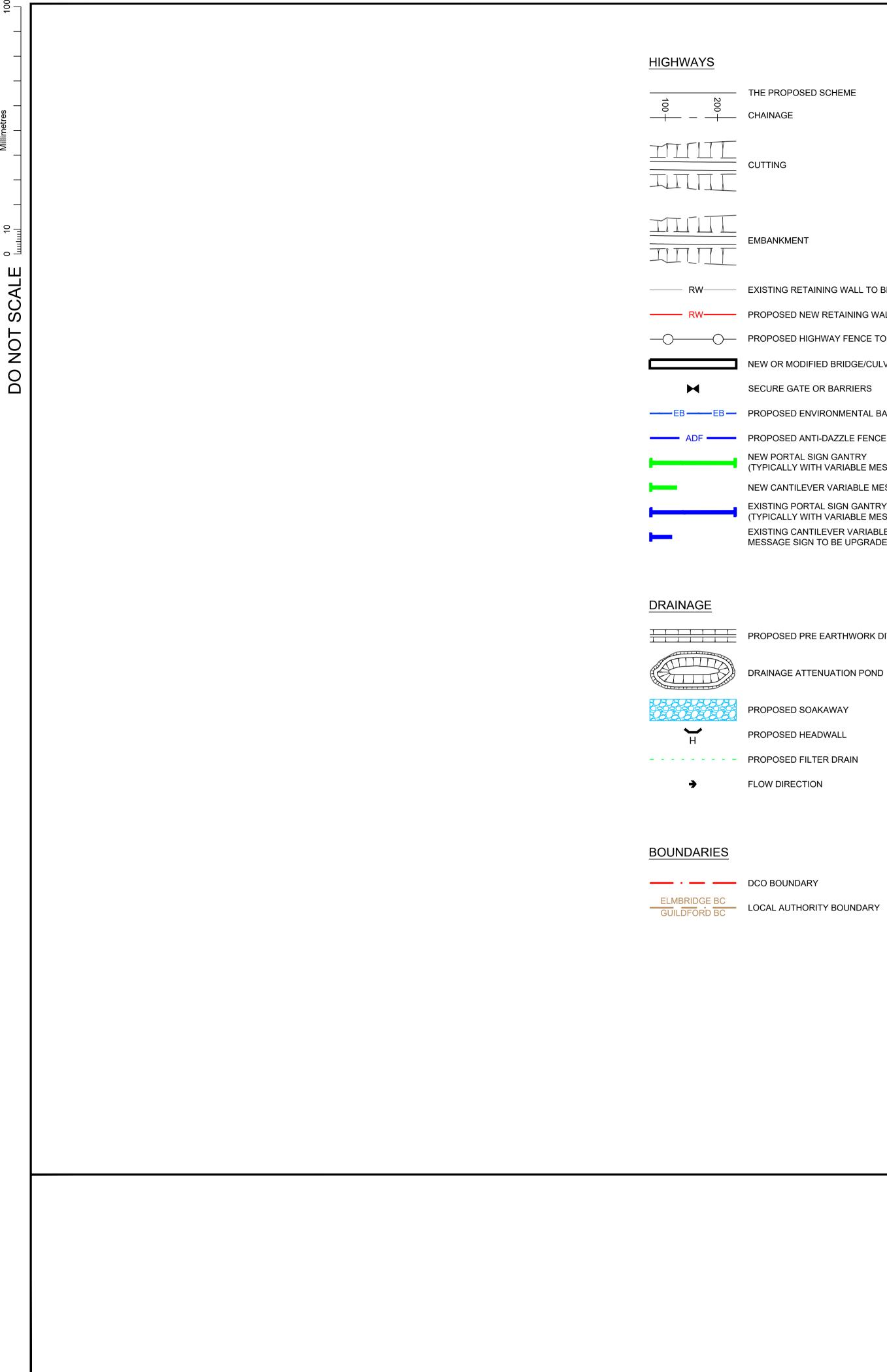
M25 junction 10/A3 Wisley interchange

Development Consent Order 202[x]

9.24 Drawings in reference to Fence Heights (Reference 1.10.1 ExQ1)

Rule Number:	Rule 8(1)(c)(i)
Planning Inspectorate Scheme Reference	TR010030
Application Document Reference	TR010030/9.24
Author:	M25 junction 10/A3 Wisley interchange project team, Highways England and Atkins

Version	Date	Status of Version
Rev 0	18 December 2019	Deadline 2



THE PROPOSED SCHEME

CUTTING

EMBANKMENT

------ RW------ EXISTING RETAINING WALL TO BE RETAINED

------ RW------ PROPOSED NEW RETAINING WALL

NEW OR MODIFIED BRIDGE/CULVERT STRUCTURE

SECURE GATE OR BARRIERS

ADF PROPOSED ANTI-DAZZLE FENCE - HEIGHT 2.0 m

NEW PORTAL SIGN GANTRY (TYPICALLY WITH VARIABLE MESSAGE SIGN)

NEW CANTILEVER VARIABLE MESSAGE SIGN EXISTING PORTAL SIGN GANTRY TO BE UPGRADED (TYPICALLY WITH VARIABLE MESSAGE SIGN)

EXISTING CANTILEVER VARIABLE MESSAGE SIGN TO BE UPGRADED

PROPOSED PRE EARTHWORK DITCH

DRAINAGE ATTENUATION POND

PROPOSED SOAKAWAY

PROPOSED HEADWALL

FLOW DIRECTION

GANTRY SCHEMATICS

	OVERBRIDGE
	UNDERBRIDGE/UNDERPASS
ш	GANTRY
*	ENTRY SLIP SIGNALS
MS3	MS3
MS4	MS4
ADS	ADS (GANTRY MOUNTED)
\mathbf{v} \mathbf{v} \mathbf{v}	AMI
•	TRAFFIC SIGNAL (POST MOUNTED)

COLOUR KEY

CYAN: EXISTING UPGRADED BLUE: EXISTING RETAINED/ASSESSED RED: EXISTING TO BE REMOVED GREEN: PROPOSED/NEW

PROFILE ELEMENTS

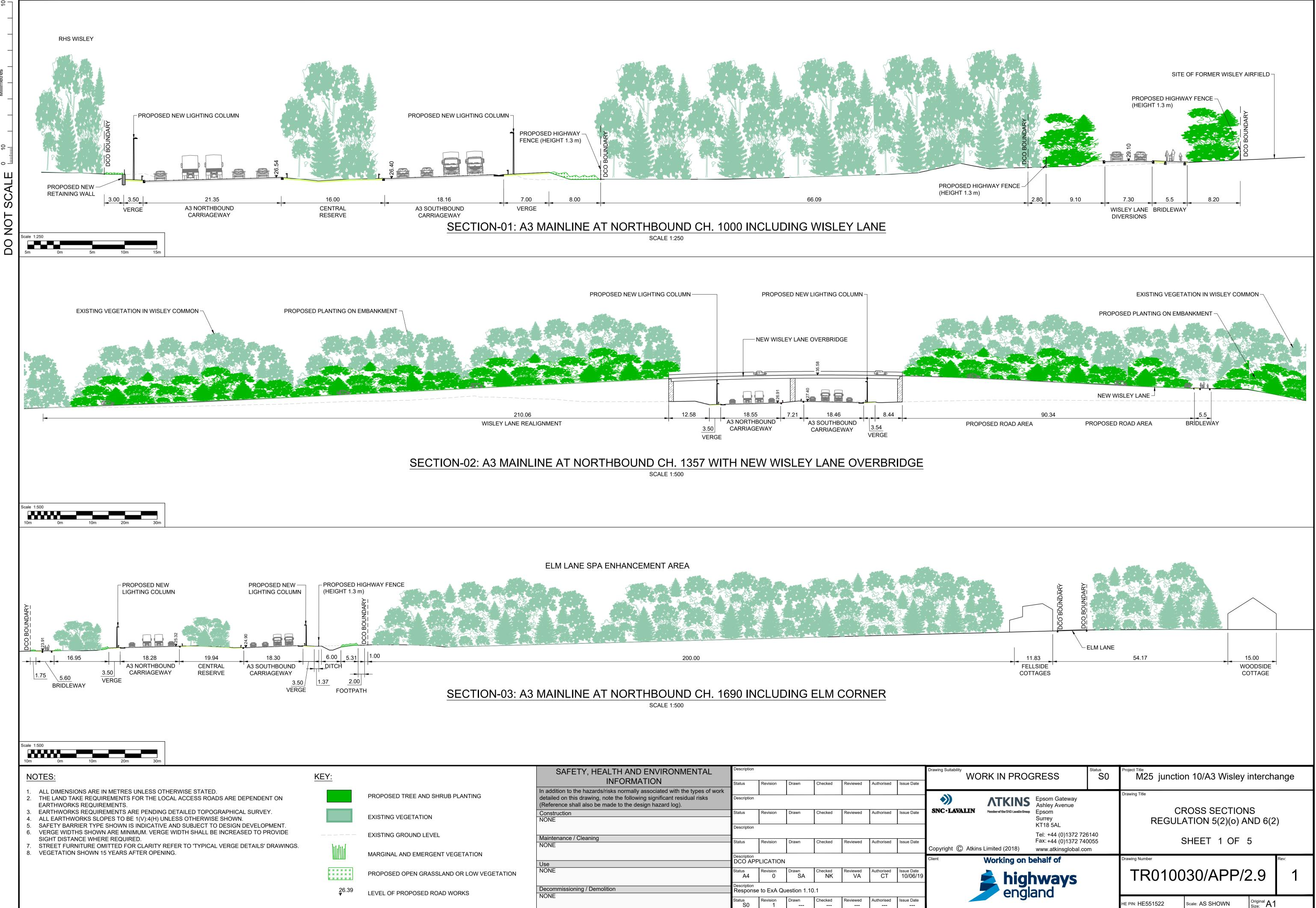
	PROPOSED ROAD
	EXISTING GROUND
	EXISTING RETAINING WALL
	PROPOSED RETAINING WALL
	PROPOSED GROUND
¢ –	OVERHEAD POWER LINE
	NEW GANTRY
	GANTRY TO BE UPGRADED

CROSS-SECTION ELEMENTS:

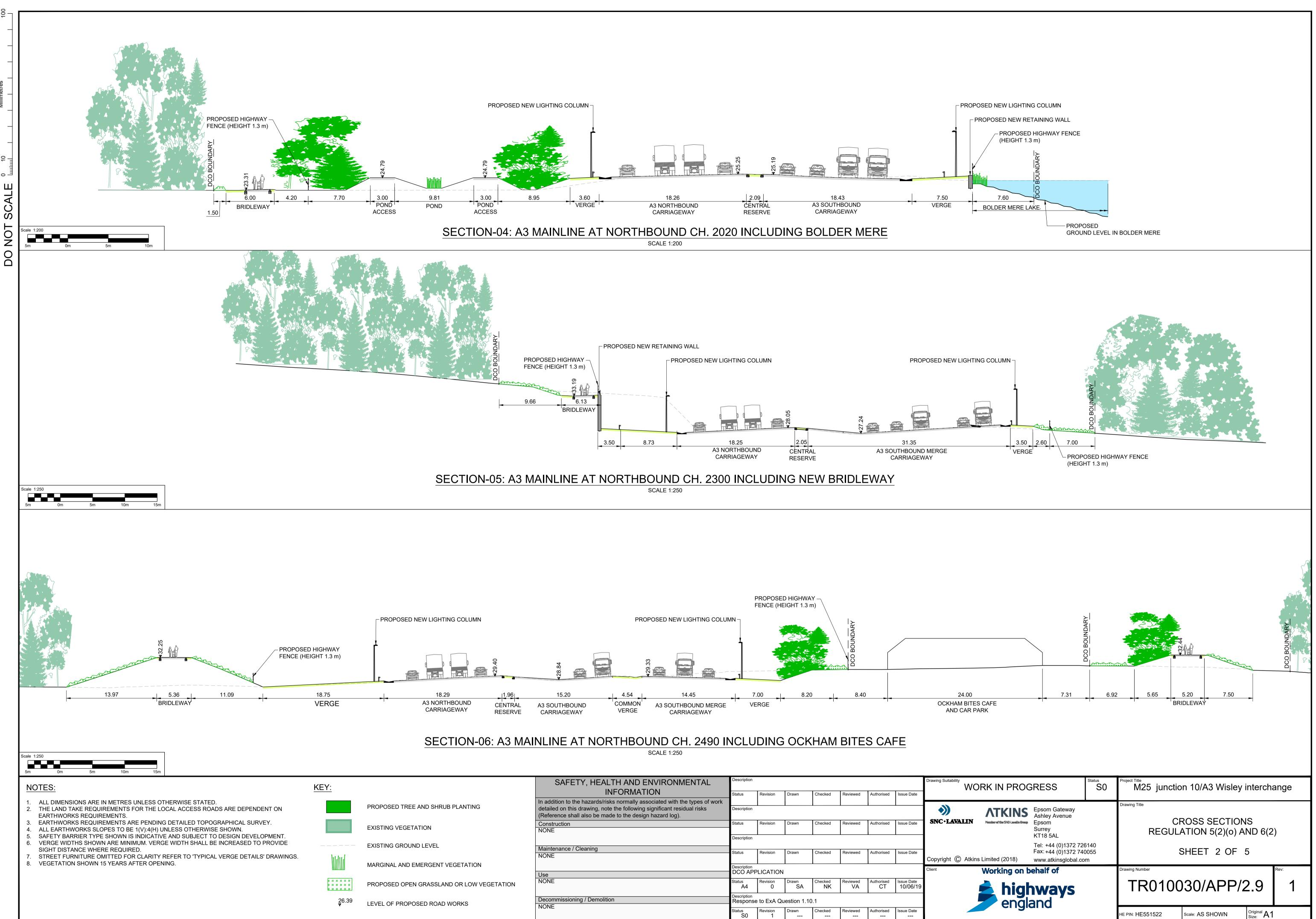
	PROPOSED TREE AND SHRUB PLANTING
	EXISTING VEGETATION
	EXISTING GROUND LEVEL
	MARGINAL AND EMERGENT VEGETATION
× × × × × × × × × × × × × × × × × × ×	PROPOSED OPEN GRASSLAND OR LOW VEGETATION
<u>2</u> 6.39 ▼	LEVEL OF PROPOSED ROAD WORKS

Description							Drawing Suitability
Status	Revision	Drawn	Checked	Reviewed	Authorised	Issue Date	
Description							🔊 ΛΤΚ
Status	Revision	Drawn	Checked	Reviewed	Authorised	Issue Date	SINC + LAVALIN Member of the SN
Description		-1					
Status	Revision	Drawn	Checked	Reviewed	Authorised	Issue Date	Copyright C Atkins Limited (20
Description				Reviewed	Authorised	Issue Date	
Description				Reviewed Reviewed RM	Authorised Authorised RB	Issue Date Issue Date 29/11/19	
Description Respons Status A1 Description	se to ExA Q	uestion 1.1.	.9 Checked LH	Reviewed	Authorised	Issue Date	

I PROG	RESS	Status SO	Project Title M25	M25 junction 10/A3 Wisley interchange							
Epsom Gateway Ashley Avenue Epsom Surrey KT18 5AL Tel: +44 (0)1372 726140 Fax: +44 (0)1372 740055 www.atkinsglobal.com			Drawing Title	A	EERING DI ND SECTIO GULATION KEY LEGE	ONS 5(2)					
	ehalf of IWAYS and		Drawing Number TR010030/APP/2.9 1 HE PIN: HE551522 Scale: NTS Original Size: A1								
engla	and										

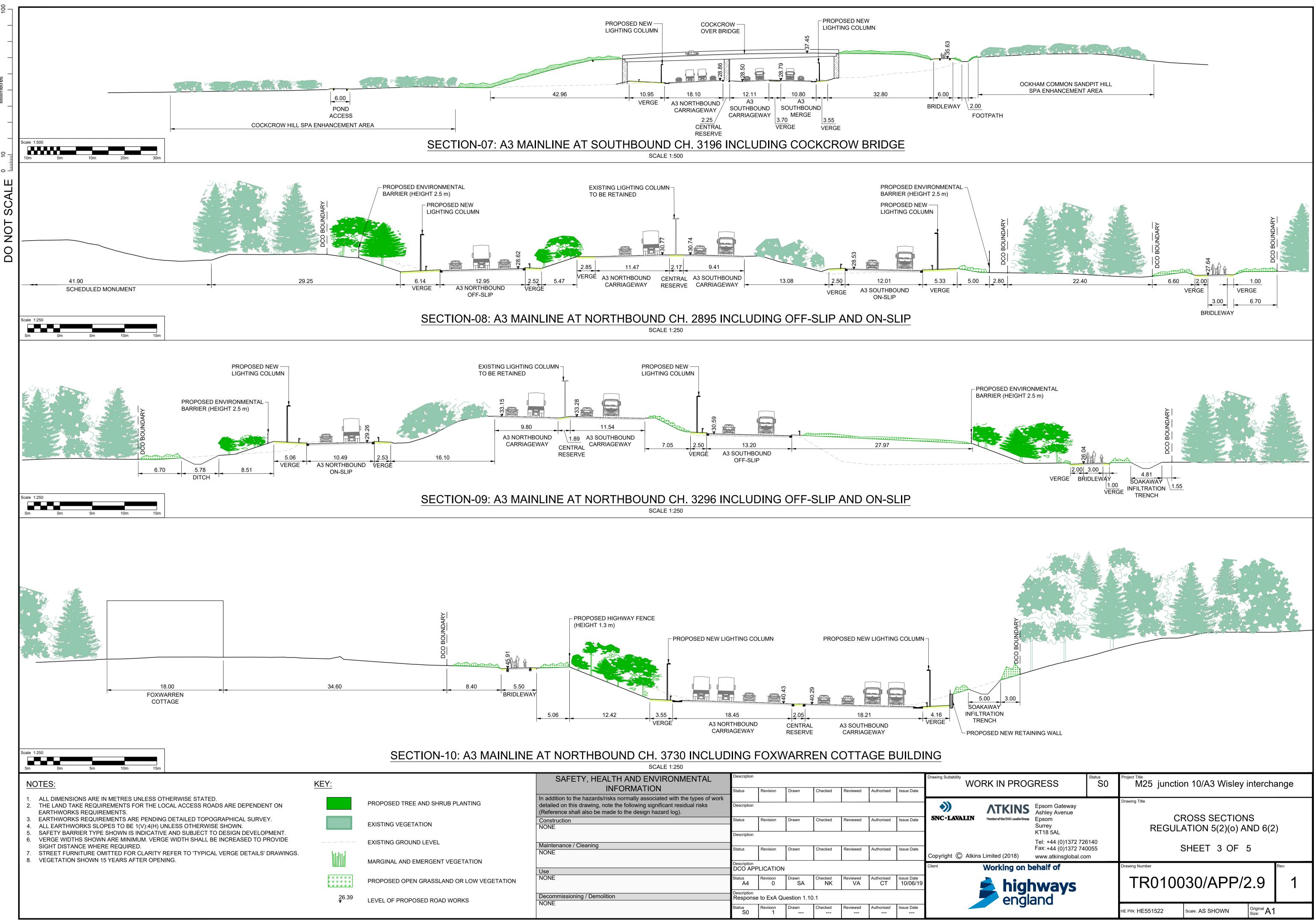


	SAFETY, HEALTH AND ENVIRONMENTAL INFORMATION										
	In addition to the hazards/risks normally associated with the types of work detailed on this drawing, note the following significant residual risks	Status Description	Revision	Drawn	Checked	Reviewed	Authorised	Issue Date		ΛΤΚ	
	(Reference shall also be made to the design hazard log). Construction NONE	Status	Revision	Drawn	Checked	Reviewed	Authorised	Issue Date	SNC · LAVALIN	Member of the SN	
	Maintenance / Cleaning NONE	Description Status	Revision	Drawn	Checked	Reviewed	Authorised	Issue Date	Convergent Atlan	- Limited (20	
	Use	Description DCO APF							Copyright © Atkins	Workin	
TATION	NONE	Status A4	Revision 0	Drawn SA	Checked NK	Reviewed VA	Authorised CT	Issue Date 10/06/19		差 h	
	Decommissioning / Demolition NONE	Description Response Status S0	e to ExA Qu Revision 1	Drawn	D.1 Checked 	Reviewed	Authorised	Issue Date		e	

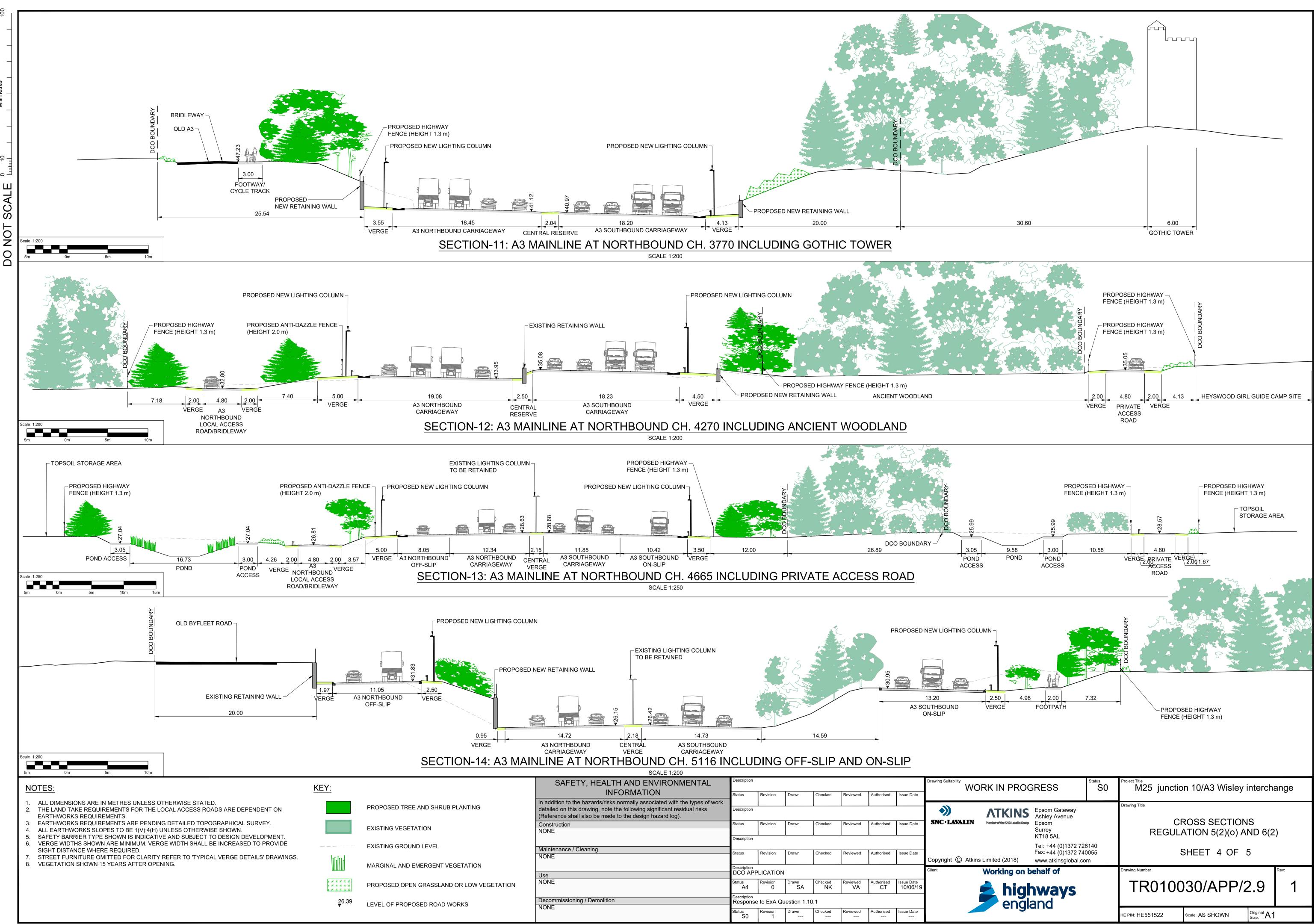


	SAFETY, HEALTH AND ENVIRONMENTAL INFORMATION	Description Status	Revision	Drawn	Checked	Reviewed	Authorised	Issue Date	Drawing Suitability	ORK IN	
	In addition to the hazards/risks normally associated with the types of work detailed on this drawing, note the following significant residual risks (Reference shall also be made to the design hazard log).	Description	TREVISION		Checked	Treviewed	Autorised		•))	VL	
	Construction NONE	Status	Revision	Drawn	Checked	Reviewed	Authorised	Issue Date	SNC+LAVALIN	Member of the	
	Maintenance / Cleaning NONE	Description Status	Revision	Drawn	Checked	Reviewed	Authorised	Issue Date			
	Use	Description DCO APF							Copyright © Atkin	s Limited (2 Worki	
TATION	NONE	Status A4	Revision 0	Drawn SA	Checked NK	Reviewed VA	Authorised CT	Issue Date 10/06/19			
	Decommissioning / Demolition NONE	•		uestion 1.1			.				
		Status S0	Revision 1	Drawn 	Checked	Reviewed	Authorised 	Issue Date 			

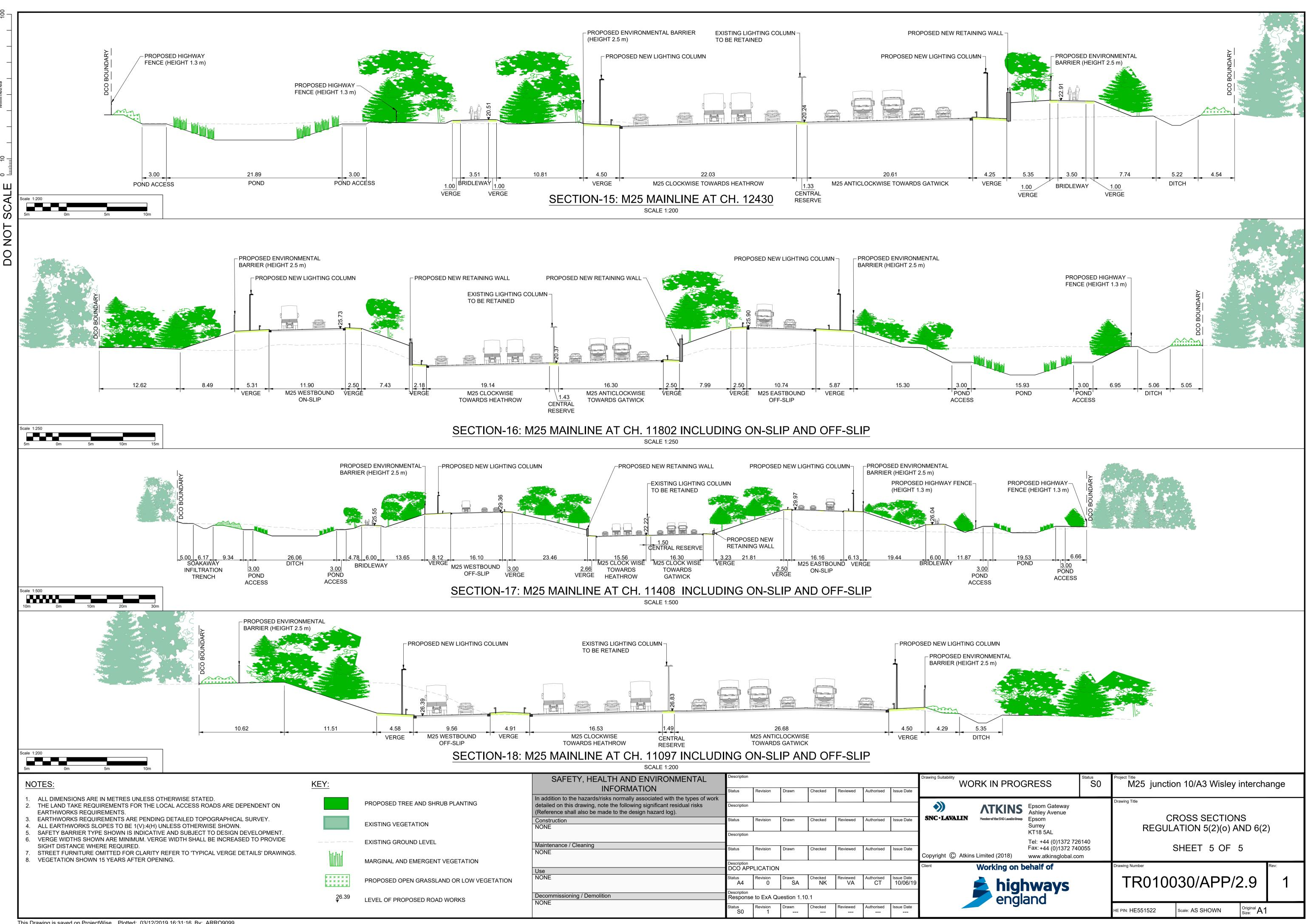
HE PIN: HE551522



	SCALE 1:250									
	SAFETY, HEALTH AND ENVIRONMENTAL	Description		Drawing Suitability						
	INFORMATION	Status	Revision	Drawn	Checked	Reviewed	Authorised	Issue Date		
	In addition to the hazards/risks normally associated with the types of work									
	detailed on this drawing, note the following significant residual risks (Reference shall also be made to the design hazard log).	Description							•))	ΛΤΚ
	Construction	Status	Revision	Drawn	Checked	Reviewed	Authorised	Issue Date	SNC · LAVALIN	Member of the SNC
	NONE									
		Description								
	Maintenance / Cleaning		1	1-		1	.			
	NONE	Status	Revision	Drawn	Checked	Reviewed	Authorised	Issue Date	Copyright C Atkins	s Limited (20
	Use	Description DCO APF	PLICATION	l					Client	Working
TATION	NONE	Status A4	Revision 0	Drawn SA	Checked NK	Reviewed VA	Authorised CT	Issue Date 10/06/19		差 h
	Decommissioning / Demolition		Description Response to ExA Question 1.10.1							e
	NONE	Status S0	Revision 1	Drawn 	Checked	Reviewed	Authorised	Issue Date		
				•	•	•	•	•		



This Drawing is saved on ProjectWise. Plotted: 03/12/2019 16:30:59 By: ARRO9099



This Drawing is saved on ProjectWise. Plotted: 03/12/2019 16:31:16 By: ARRO9099

	SAFETY, HEALTH AND ENVIRONMENTAL	Description			Drawing Suitability) RK IN I				
	INFORMATION	Status	Revision	Drawn	Checked	Reviewed	Authorised	Issue Date		
	In addition to the hazards/risks normally associated with the types of work detailed on this drawing, note the following significant residual risks (Reference shall also be made to the design hazard log).	Description							•))	ΛΤΚ
	Construction NONE	Status	Revision	Drawn	Checked	Reviewed	Authorised	Issue Date	SNC+LAVALIN	Member of the SN
		Description								
	Maintenance / Cleaning NONE	- Status	Revision	Drawn	Checked	Reviewed	Authorised	Issue Date	Copyright © Atkin	s Limited (20
	Use	Description DCO APF			•		•		Client	Workin
TATION	NONE	Status A4	Revision 0	Drawn SA	Checked NK	Reviewed VA	Authorised CT	Issue Date 10/06/19		📥 h
	Decommissioning / Demolition		Description Response to ExA Question 1.10.1							e
	NONE	Status S0	Revision 1	Drawn 	Checked	Reviewed	Authorised	Issue Date		

© Crown copyright (2019).

You may re-use this information (not including logos) free of charge in any format or medium, under the terms of the Open Government Licence. To view this licence:

visit **www.nationalarchives.gov.uk/doc/open-government-licence/** write to the Information Policy Team, **The National Archives, Kew, London TW9 4DU**, or email **psi@nationalarchives.gsi.gov.uk**.

Printed on paper from well-managed forests and other controlled sources.

Registered office Bridge House, 1 Walnut Tree Close, Guildford GU1 4LZ Highways England Company Limited registered in England and Wales number 09346363