

## M25 junction 28 improvement scheme

TR010029

10.11 Landscape and visual figures photomontages viewpoint D Changes 1-4

Regulation 5(2)(a)

Planning Act 2008

Infrastructure Planning (Applications: Prescribed Forms and Procedure)
Regulations 2009

Volume 10

February 2021



### Infrastructure Planning

### **Planning Act 2008**

# The Infrastructure Planning (Applications: Prescribed Forms and Procedure) Regulations 2009

#### M25 junction 28 scheme Development Consent Order 202[x]

## 10.11 LANDSCAPE AND VISUAL FIGURES PHOTOMONTAGES VIEWPOINT D CHANGES 1-4

Regulation Number:	Regulation 5(2)(a)
Planning Inspectorate Scheme Reference:	TR010029
Application Document Reference:	TR010029/EXAM/10.11
Author:	M25 junction 28 scheme, Project Team, Highways England

Version	Date	Status of Version
0	18 February 2021	Deadline 3a Change Request



## **Table of contents**

Chapter		Pages
1.	Introduction	4
2.	Schedule of figures included in this application document	5



#### 1. Introduction

- 1.1.1 This document has been produced in response to the Examining Authority's (ExA) Procedural Decision following Issue of Acceptance Decision (PD-004), dated 25 June 2020, requesting the submission of photomontages depicting the Proposed Development. The summer photomontages were submitted to and accepted by the ExA in July 2020 (AS-002 to AS-006) and the winter photomontages were submitted to and accepted by the ExA in January 2021 (REP1-019 to REP1-022).
- 1.1.2 This document forms part of the change request documentation by the Applicant (TR010029/EXAM/10.1) for Changes 1-4.
- 1.1.3 This document shows the location of viewpoint D selected for the photomontages. The summer and winter photomontages for viewpoint D should be read as additional figures in support of the Environmental Statement Chapter 9: Landscape and Visual (APP-044).
- 1.1.4 These photomontages should be read in conjunction with the photomontage methodology (REP1-017).

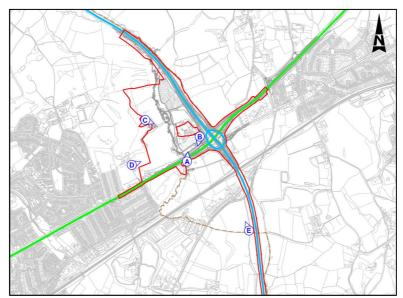



# 2. Schedule of figures included in this application document


Document title	Document number	Revision
Figure 9.55 – Viewpoint D (Maylands Cottages), baseline photo (summer)	TR010029/APP/6.2	0
Figure 9.56 – Viewpoint D (Maylands Cottages), opening year photomontage (summer)	TR010029/APP/6.2	0
Figure 9.57 - Viewpoint D (Maylands Cottages), year 1 photomontage (summer)	TR010029/APP/6.2	0
Figure 9.58 - Viewpoint D (Maylands Cottages), year 15 photomontage (summer)	TR010029/APP/6.2	0
Figure 9.59 – Viewpoint D (Maylands Cottages), baseline photo (winter)	TR010029/APP/6.2	0
Figure 9.60 – Viewpoint D (Maylands Cottages), opening year photomontage (winter)	TR010029/APP/6.2	0
Figure 9.61 - Viewpoint D (Maylands Cottages), year 1 photomontage (winter)	TR010029/APP/6.2	0
Figure 9.62 - Viewpoint D (Maylands Cottages), year 15 photomontage (winter)	TR010029/APP/6.2	0


#### Note:


Photomontage viewpoint location plan is in Figure 9.14 (AS-007) and an inset plan is presented below:























#### © Crown copyright (2021).

You may re-use this information (not including logos) free of charge in any format or medium, under the terms of the Open Government Licence. To view this licence:

visit www.nationalarchives.gov.uk/doc/open-government-licence/ write to the Information Policy Team, The National Archives, Kew, London TW9 4DU, or email psi@nationalarchives.gsi.gov.uk.

Printed on paper from well-managed forests and other controlled sources.

Registered office Bridge House, 1 Walnut Tree Close, Guildford GU1 4LZ Highways England Company Limited registered in England and Wales number 09346363