

# M25 junction 28 improvement scheme TR010029

# 10.2 Proposed Scheme Changes 1-4 Drawings

Regulation 5(2)(q)

Planning Act 2008

Infrastructure Planning (Applications: Prescribed Forms and Procedure)
Regulations 2009

Volume 10

February 2021



#### Infrastructure Planning

#### **Planning Act 2008**

The Infrastructure Planning (Applications: Prescribed Forms and Procedure) Regulations 2009

### M25 junction 28 improvement scheme Development Consent Order 202[x]

#### 10.2 PROPOSED SCHEME CHANGES 1-4 - DRAWINGS

Regulation Number:	Regulation 5(2)(q)
Planning Inspectorate Scheme Reference	TR010029
Application Document Reference	TR010029/EXAM/10.2
Author:	M25 junction 28 scheme, Project Team, Highways England

Version	Date	Status of Version
0	18 February 2021	Deadline 3a Change Request



### **Table of contents**

Chapter		Pages
1.	Introduction	4
1.1	Purpose of this Document	4
1.2	Drawings showing Changes 1 to 4	4
Арр	endices	6
Appe	ndix A. Land Plans	7
Appe	ndix B. Works Plans	g
Appe	ndix C. Scheme Layout Plans	12
Appendix D. Engineering Drawings and Sections		15
Appe	ndix E. Figure 2.2 Preliminary Environmental Design	20



#### 1. Introduction

#### 1.1 Purpose of this Document

- 1.1.1 Highways England made an application under section 37 of the Planning Act 2008 for an order granting development consent (DCO) for the proposed M25 junction 28 improvement scheme ("the Scheme"). That application ("the Application") was submitted to the Examining Authority on 27 May 2020 and was accepted for examination on 24 June 2020. The Application is being considered by an examining authority (ExA) appointed by the Secretary of State.
- 1.1.2 Since submission of the Application, Highways England has continued to engage with stakeholders and to undertake further design work to develop plans for the implementation and construction of the Scheme. As a result of this work, and following consideration of the representations which have been made by interested parties, Highways England identified four changes to the Scheme (the Proposed Changes or Changes 1-4) as described in the accompanying written report (TR010029/APP/10.1).
- 1.1.3 This document lists the versions of the plans, drawings and sections which would be revised as a result of the Scheme changes should the Proposed Changes be accepted. Table 1.1 provides a list of the drawings revised by Changes 1 to 4.
- 1.1.4 Should the request for the Proposed Changes be accepted, the revised drawings will become examination documents, to be submitted by Highways England at a future deadline. This would be accompanied by an updated Guide to the Application.

#### 1.2 Drawings showing Changes 1 to 4

1.2.1 The drawings in Part 1 (listed in Table 1.1 below) show the Scheme if Changes 1 to 4 were to be accepted.

Table 1.1: Changes 1 to 4 Revised drawings plans and sections

Document Title	Document Number	Rev.	Appendix		
Land Plans – Regulation 5(2)(i)					
Land Plans – Regulation 5(2)(i) – Sheet 1 of 4	TR010029/APP/2.2	2	Appendix A		
Works Plans - Regulation 5(2)(j)					
Works Plans - Regulation 5(2)(j) - Sheet 1 of 4	TR010029/APP/2.3	1	Appendix B		
Works Plans - Regulation 5(2)(j) - Sheet 3 of 4	TR010029/APP/2.3	1	Appendix B		
Scheme Layout Plans – Regulation 5(2)(o)					
Scheme Layout Plans - Regulation 5(2)(o) - Sheet 1 of 4	TR010029/APP/2.7	1	Appendix C		
Scheme Layout Plans - Regulation 5(2)(o) – Sheet 3 of 4	TR010029/APP/2.7	1	Appendix C		

Planning Inspectorate scheme reference: TR010029 Application document reference: TR010029/EXAM/10.2

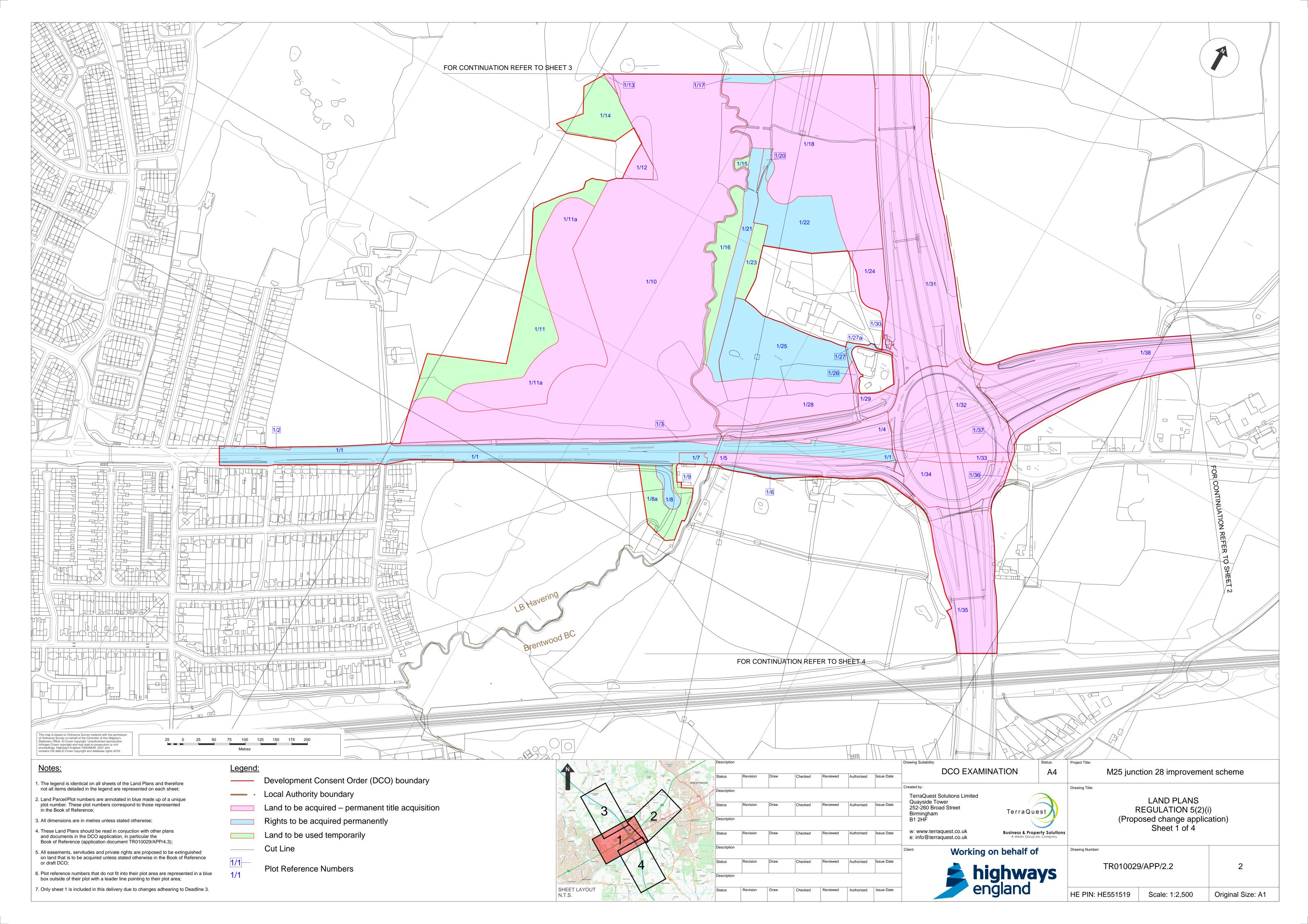


Document Title	Document Number	Rev.	Appendix			
Engineering Drawings and Sections – Regulation 5(2)(o) and Regulation 6(2)						
Engineering sections - Regulations 5(2)(o) and 6(2) – Section location plan Sheet 1 of 4	TR010029/APP/2.8	1	Appendix D			
Engineering sections - Regulations 5(2)(o) and 6(2) – Section location plan Sheet 3 of 4	TR010029/APP/2.8	1	Appendix D			
Engineering sections Typical cross sections - Regulations 5(2)(o) and 6(2) - Sheet 1 of 6	TR010029/APP/2.8	1	Appendix D			
Engineering sections Typical cross sections - Regulations 5(2)(o) and 6(2) – Sheet 6 of 6	TR010029/APP/2.8	1	Appendix D			
Figure 2.2 Preliminary Environmental Design						
Figure 2.2 Preliminary Environmental Design – Key	TR010029/APP/6.2	1	Appendix E			
Figure 2.2 Preliminary Environmental Design – Sheet 1 of 4	TR010029/APP/6.2	1	Appendix E			
Figure 2.2 Preliminary Environmental Design – Sheet 1 of 4	TR010029/APP/6.2	1	Appendix E			

# Appendices

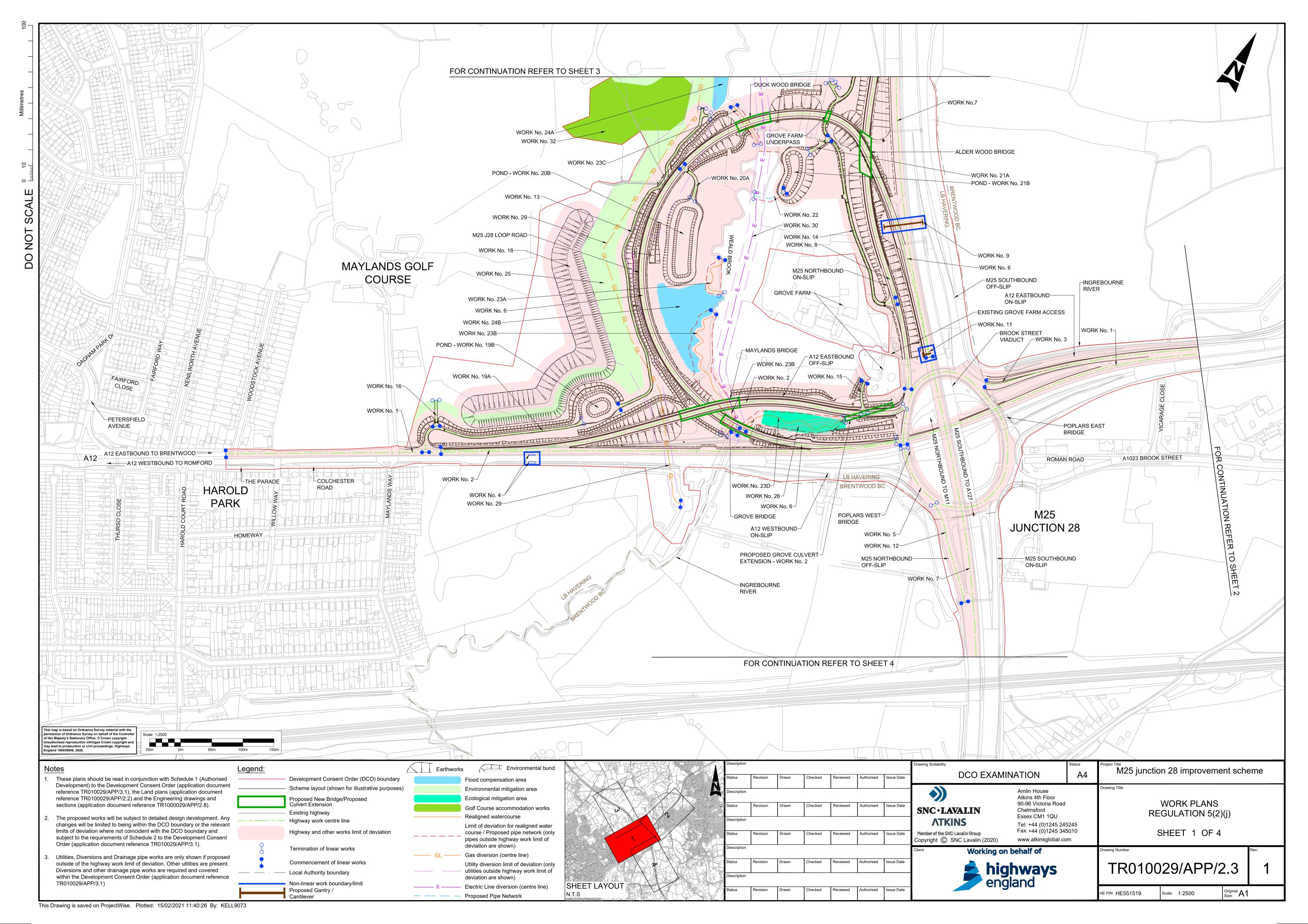


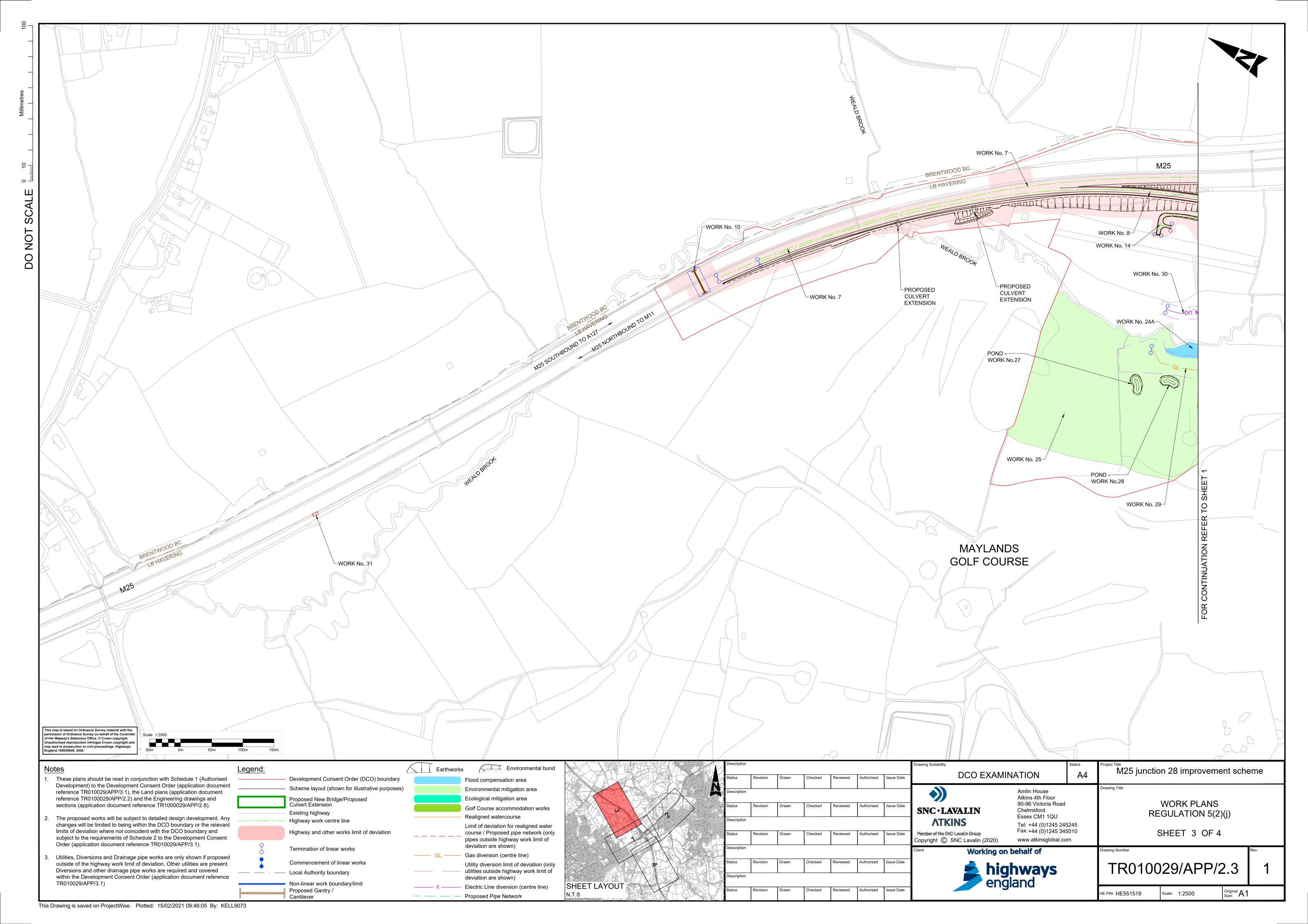
## **Appendix A. Land Plans**





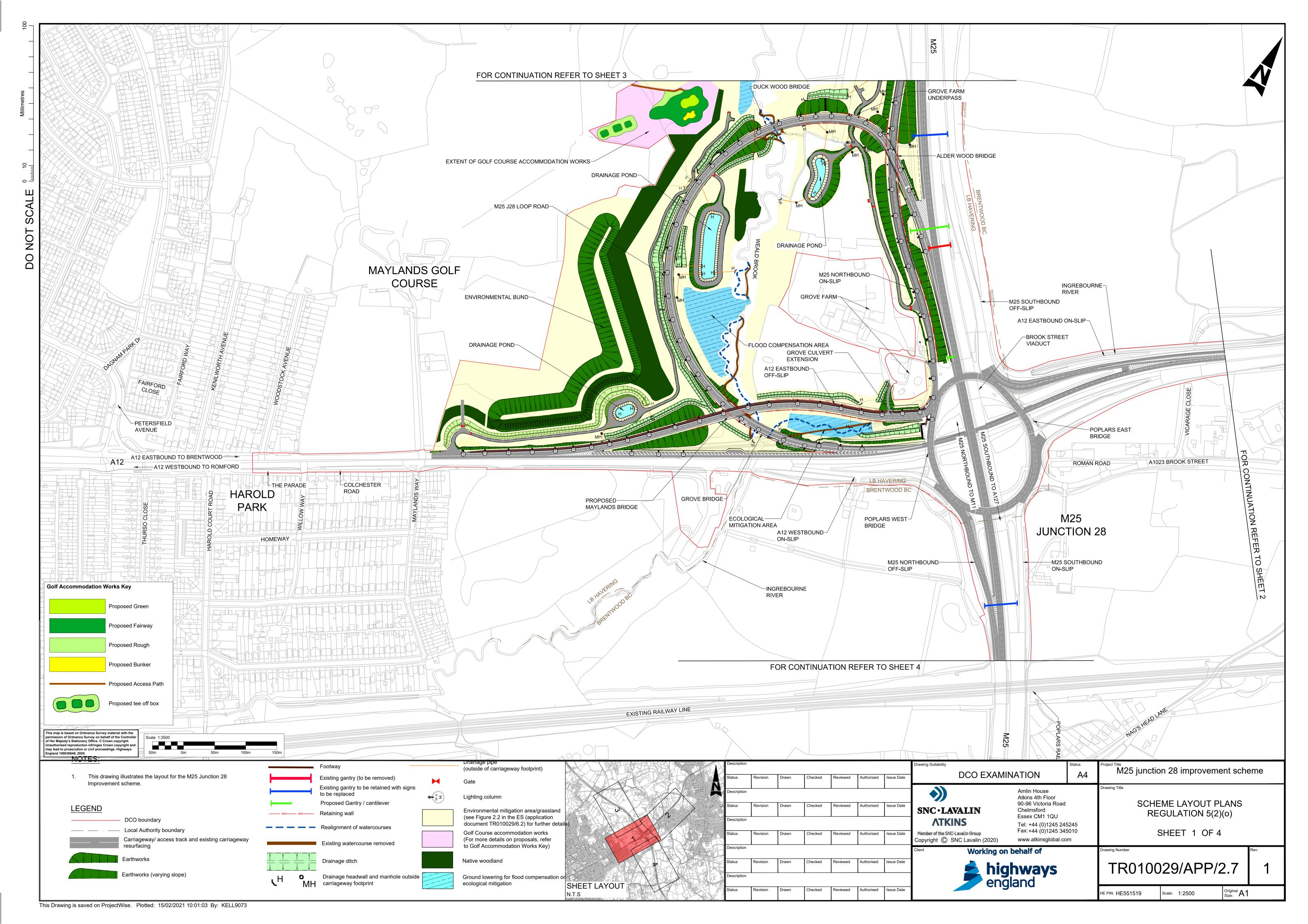
## **Appendix B. Works Plans**

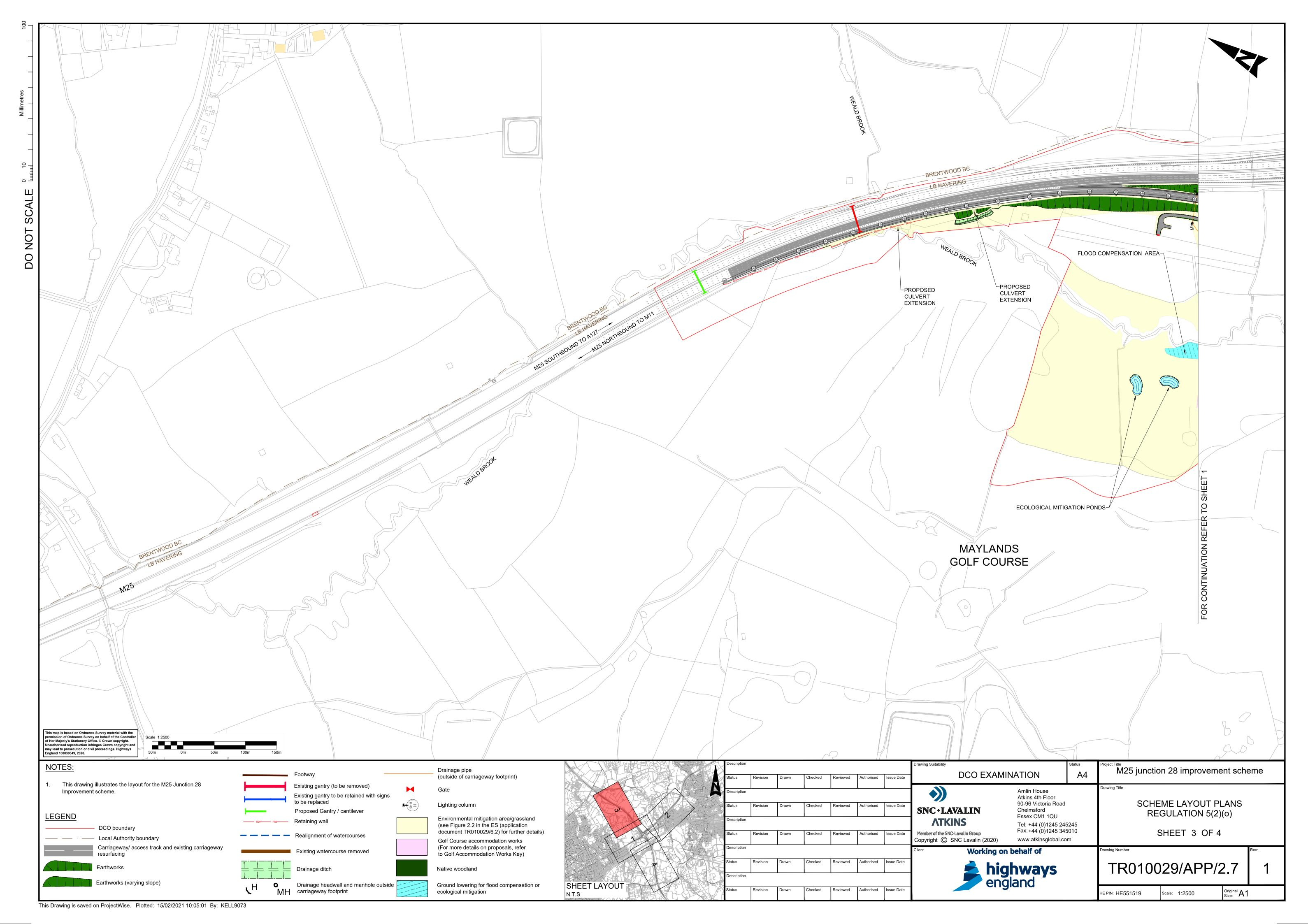






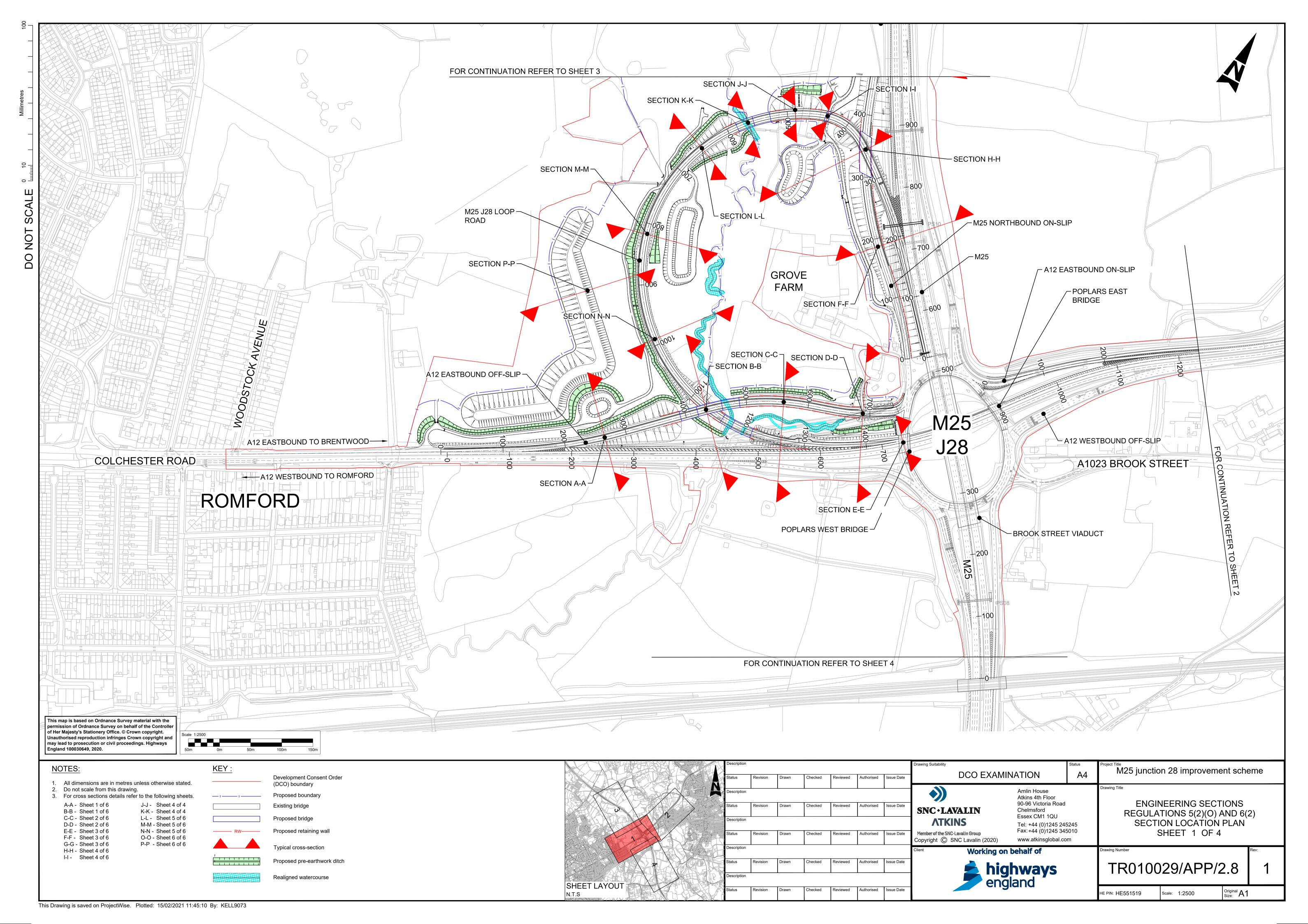
## **Appendix C. Scheme Layout Plans**

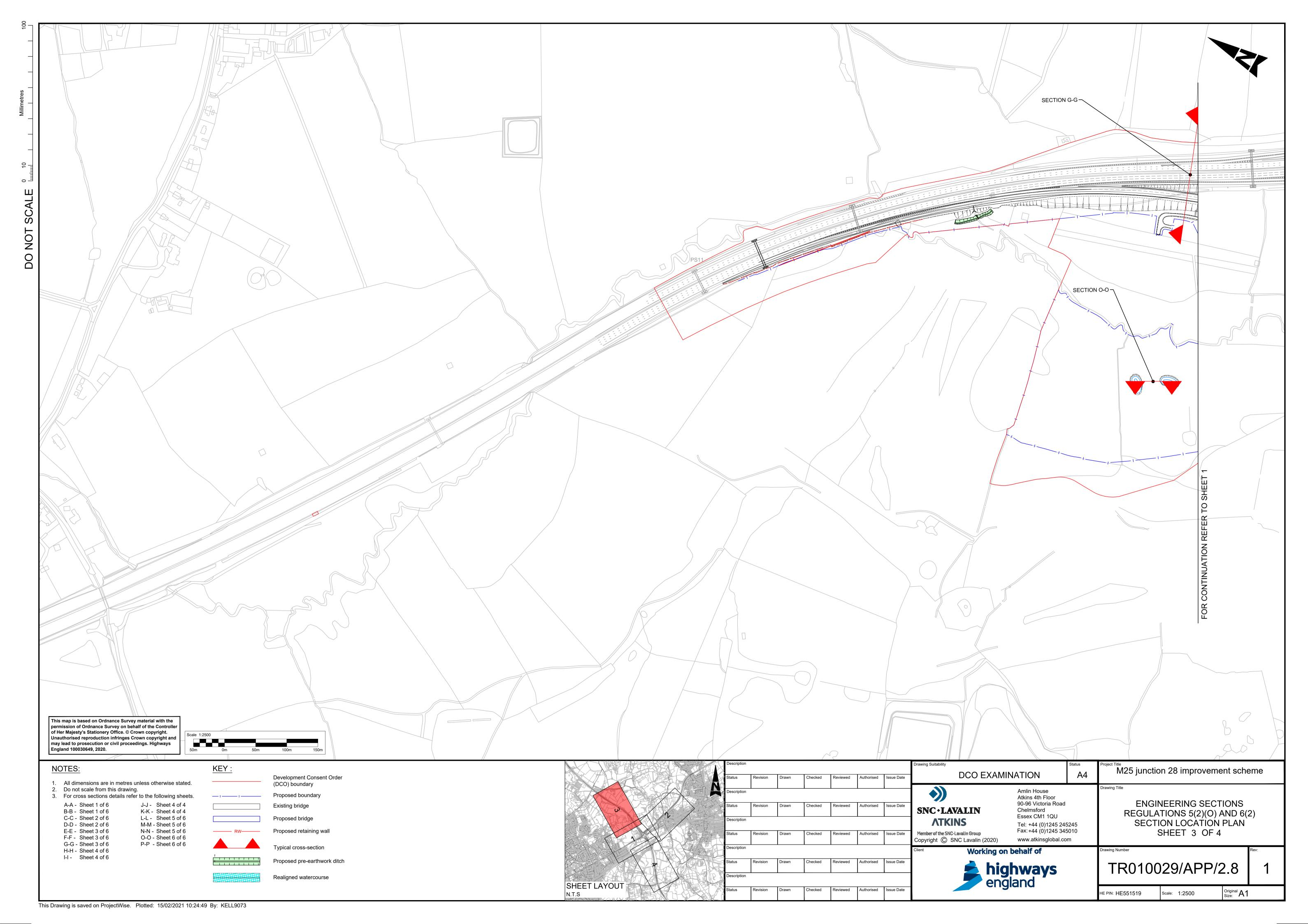


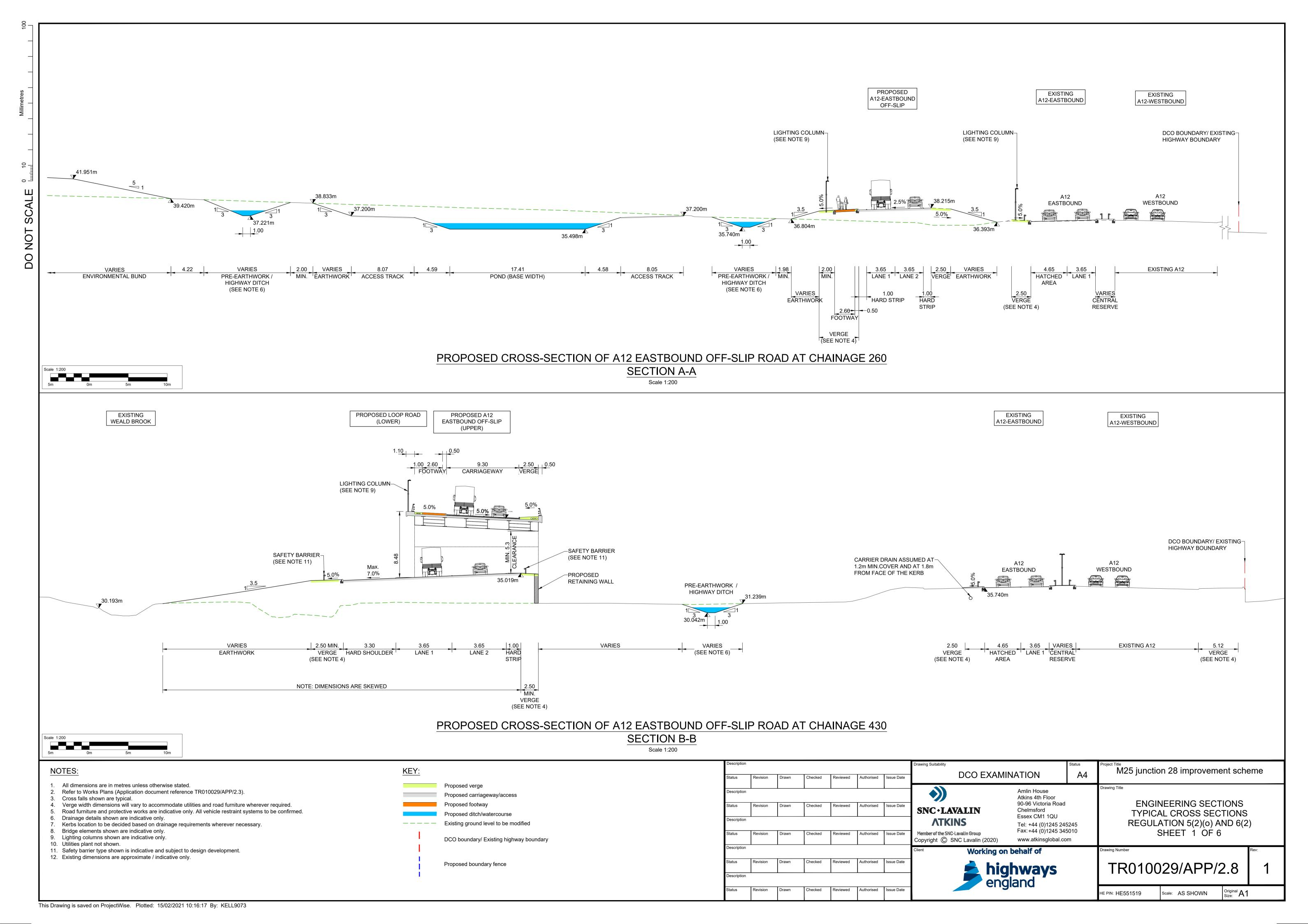


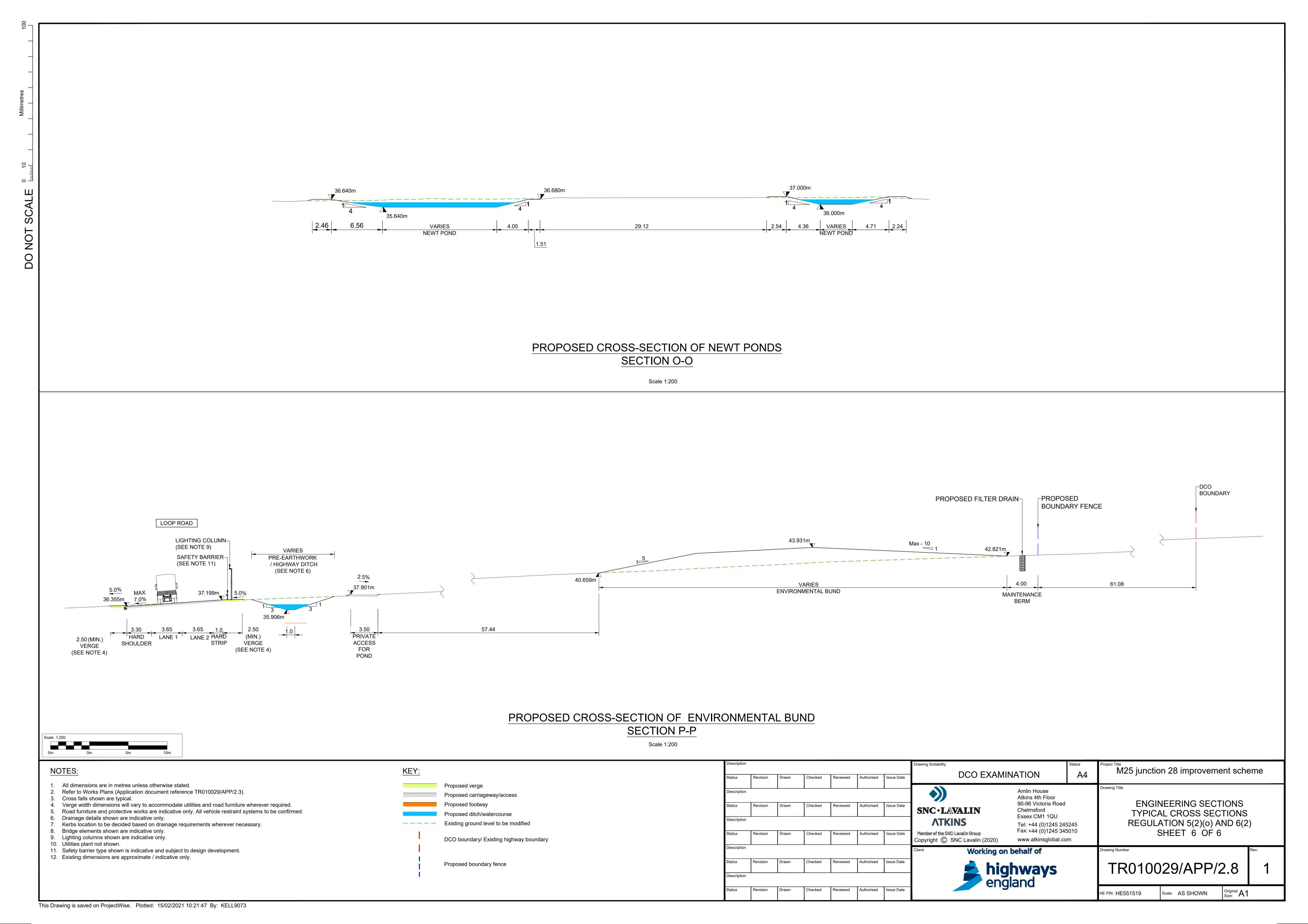


# **Appendix D. Engineering Drawings and Sections**





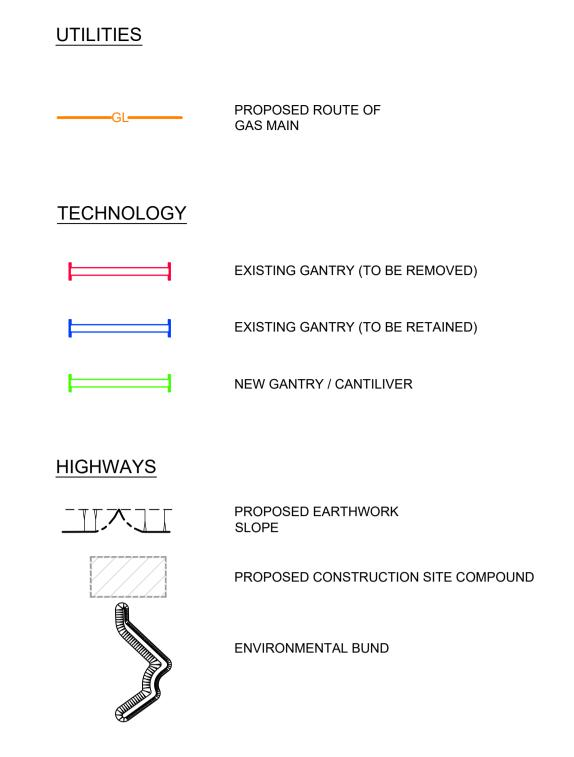


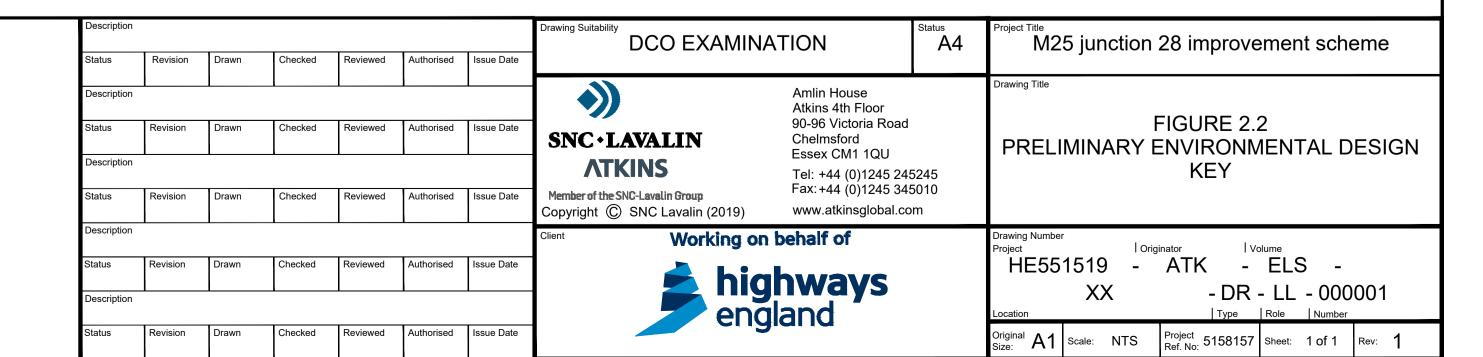


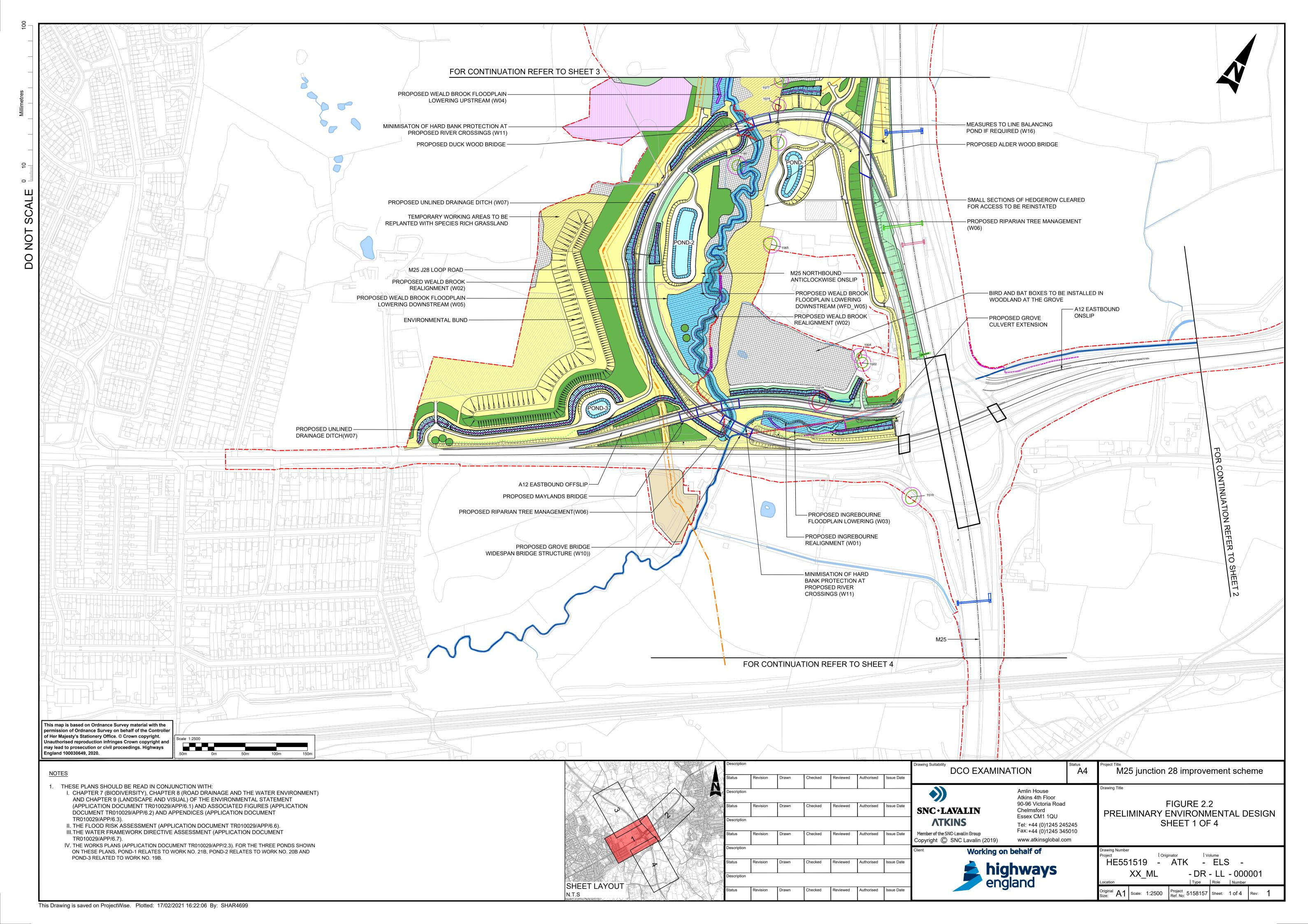


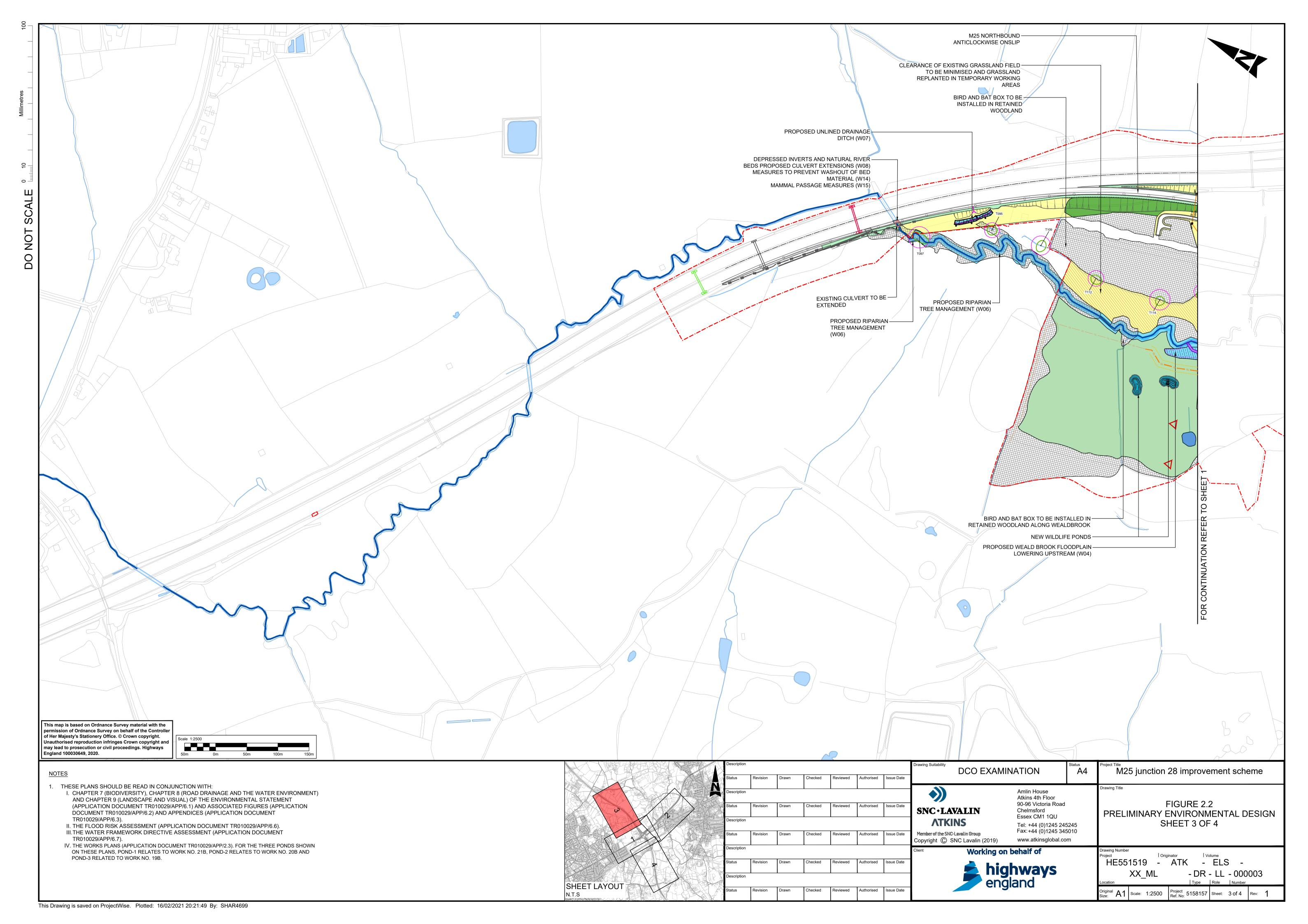
# Appendix E. Figure 2.2 Preliminary Environmental Design











#### © Crown copyright (2021).

You may re-use this information (not including logos) free of charge in any format or medium, under the terms of the Open Government Licence. To view this licence:

visit www.nationalarchives.gov.uk/doc/open-government-licence/ write to the Information Policy Team, The National Archives, Kew, London TW9 4DU, or email psi@nationalarchives.gsi.gov.uk.

Printed on paper from well-managed forests and other controlled sources.

Registered office Bridge House, 1 Walnut Tree Close, Guildford GU1 4LZ Highways England Company Limited registered in England and Wales number 09346363