

Viking CCS Pipeline

3.3 Book of Reference - Revision B - Clean



Document Reference: EN070008/APP/3.3

Applicant: Chrysaor Production (U.K.) Limited,

a Harbour Energy Company PINS Reference: EN070008 Planning Act 2008 (as amended)

The Infrastructure Planning (Applications: Prescribed Forms and Procedure) Regulations 2009 - Regulation 5(2)(d)

Date: January 2024







## Infrastructure Planning

## Planning Act 2008

## The Infrastructure Planning (Applications: Prescribed Forms and Procedure) Regulations 2009

## Viking CCS Pipeline Development Consent Order 2023

# Book of Reference

Regulation Number:	Regulation 5(2)(d)
Planning Inspectorate Scheme	EN070008
Reference	
<b>Application Document Reference</b>	EN070008/APP/3.3
Author:	Viking CCS Pipeline Project Team

Version	Date	Status of Version
1	06/10/2023	Final sign off version
2	16/01/2024	Updated BoR



## Table of contents

## Chapter

1.	INTRODUCTION	4
1.1.	Purpose of this document	4
2.	BOOK OF REFERENCE DESCRIPTION	5
2.1.	PART 1 DESCRIPTION	5
2.2.	PART 2 DESCRIPTION	5
2.3.	PART 3 DESCRIPTION	6
2.4.	PART 4 DESCRIPTION	6
2.5.	PART 5 DESCRIPTION	7
3.	BOOK OF REFERENCE NOTES	8
Table	3-1 Relationship with the Land Plans and DCO	8
3.2.	How to use this Book of Reference	9
Table	3-2 How to use this Book of Reference	9
4.	BOOK OF REFERENCE – PARTS 1 TO 5	10
PART	1: Names and addresses for service of each person within Categories 1 at 2 as defined in Section 57 of the 2008 Act	
PART	2: Names and addresses for service of each person within Category 3 that would or might make a relevant claim as defined by Section 57 of the 200 Act.	80
PART	3: Names and addresses of those persons whose entitlement to enjoy private easements or rights may be extinguished, suspended or interfere with	
PART	4: Crown Land interests7	'36
PART	5: Special Parliamentary Procedure, Special Category or Replacement La	



#### 1. INTRODUCTION

#### 1.1. Purpose of this document

- 1.1.1. This Book of Reference relates to an application made by Chrysoar Production (U.K) Limited, A Harbour Energy Company (the "Applicant") to the Secretary of State for Energy Security and Net Zero via the Planning Inspectorate under section 37 of the Planning Act 2008 (the "2008 Act") for a Development Consent Order ("DCO"). If made, the DCO would grant consent for the Applicant to undertake the Viking CCS Pipeline (the "Scheme").
- 1.1.2. This Book of Reference lists the plots of land over which the Applicant is seeking powers of compulsory acquisition and powers of temporary possession in the DCO for the purposes of the Scheme. For each plot it identifies whether the Applicant is seeking the power to acquire that plot outright, the power to create and/or acquire permanent rights, or the power to create and/or acquire temporary rights of possession and use. It also lists the persons with land outside the DCO boundary who may be entitled to make a relevant claim for compensation due to the effects of construction or when the Scheme is complete.
- 1.1.3. This Book of Reference has been prepared and submitted in compliance with Regulation 5(2)(d) of the Infrastructure Planning (Applications: Prescribed Forms and Procedure) Regulations 2009 (the "2009 Regulations"), as amended, and in accordance with the Department for Levelling-Up, Housing and Communities 'Planning Act 2008: Guidance related to procedures for compulsory acquisition' (September 2013).
- 1.1.4. As this Book of Reference is part of the application documents it should be read in conjunction with the Lands Plans (Application document 4.3), the Crown Land Plans (Application document 4.4), the Special Category Land Plans (Application document 4.5), the Statement of Reasons (Application document 3.2) and the draft DCO (Application document 2.1).
- 1.1.5. This Book of Reference is divided into five parts as prescribed by Regulation 7(1) of the 2009 Regulations. Each of the five Parts are summarised in the next chapter, together with a brief commentary on how the requirements in the Regulations have been interpreted and applied to the collation of each Part of the Book of Reference.
- 1.1.6. A detailed description of the Scheme can be found in the 'I in chapter No.3 of the Environmental Statement (Application document 6.1).



#### 2. BOOK OF REFERENCE DESCRIPTION

#### 2.1. PART 1 DESCRIPTION

2.1.1. Regulation 7(1)(a) of the 2009 Regulations states;

Part 1 contains the names and addresses for service of each person within Categories 1 and 2 as set out in section 57 (categories for purposes of section 56(2)(d)) in respect of any land which it is proposed shall be subject to:

- i. powers of compulsory acquisition
- ii. rights to use land, including the right to attach brackets or other equipment to buildings
- iii. rights to carry out protective works to buildings
- 2.1.2. Part 1 of this Book of Reference contains the names and addresses for service for every person who is known, after making diligent inquiry, to be an owner, lessee, tenant or occupier of the plot (known as Category 1 persons) or, is interested in or, has the power to sell, convey or release the land (known as Category 2 persons).
- 2.1.3. A person is within Category 1 if the Applicant after making diligent inquiry, knows that they are an owner, lessee, tenant (whatever the tenancy period), or occupier of the land to which the application for development consent related; see section 57(1) and (7) of the 2008 Act.
- 2.1.4. A person is within Category 2 if the Applicant, after making diligent inquiry, knows that they are interested in the land or have the power to sell and convey or release the land. This includes mortgagees, cautioners and beneficiaries that may have an interest in the land to which the application for development consent related.
- 2.1.5. Parties recorded in Part 3 of this Book of Reference have also been included in Part 1.
- 2.1.6. The Applicant has taken the cautious approach of seeking powers of compulsory acquisition (or rights of use) in respect of all plots of land required for the Scheme even where it already holds an interest or presumes it holds an interest in the land. This approach has been taken to ensure that it has the right to acquire the interests it needs in the whole of the DCO land even where an unidentified owner later asserts an interest in land which the Applicant believes it owns.

#### 2.2. PART 2 DESCRIPTION

2.2.1. Regulation 7(1)(b) of the 2009 Regulations states;

Part 2 contains the names and addresses for service of each person within Category 3 as set out in section 57.

2.2.2. Part 2 of this Book of Reference contains the names and addresses (if known by the Applicant) of each person within Category 3, as defined by Section 57 of the 2008 Act.



- 2.2.3. A person is within Category 3 if the Applicant, having made diligent inquiry, believes that, if the DCO were to be made and fully implemented, they would or might be entitled to make a relevant claim as defined in section 57(6) of the 2008 Act. A relevant claim is a claim under section 10 of the Compulsory Acquisition Act 1965 (compensation where satisfaction is not made for the taking or injurious affection of land subject to compulsory purchase), a claim under part 1 of the Land Compensation Act 1973 (compensation for depreciation of land value by physical factors caused by the use of public works), or a claim under section 152(3) of the 2008 Act where land is injuriously affected by the carrying out of the authorised works. No Category 3 parties outside of the order limits have been identified following diligent inquires.
- 2.2.4. It is considered that Category 3 also includes:
  - i. Certain Category 1 'Owners'
  - ii. All Category 1 'Lessees and Tenants'
  - iii. Any Category 2 interests for land within the DCO boundary

#### 2.3. PART 3 DESCRIPTION

2.3.1. Regulation 7(1)(c) of the 2009 Regulations states:

Part 3 contains the names of all those entitled to enjoy easements or other private rights over land (including private rights of navigation over water) which it is proposed shall be extinguished, suspended or interfered with

- 2.3.2. Part 3 of this Book of Reference contains the names of all those with easements or other private rights over land which it is proposed shall be extinguished, suspended or interfered with as part of the DCO.
- 2.3.3. Category 2 persons included within Part 1 of this Book of Reference have also been included within Part 3 where their rights may be affected. Examples include tenants of the land, or statutory undertakers with services in or under the land, and whose rights over the land are likely to be affected whether the land is required permanently or temporarily.
- 2.3.4. Parties recorded in Part 3 of this Book of Reference have also been included in Part 1.

#### 2.4. PART 4 DESCRIPTION

2.4.1. Regulation 7(1)(d) of the 2009 Regulations states;

Part 4 specifies the owner of any Crown interest in the land which is proposed to be used for the purposes of the order for which application is being made

2.4.2. "Crown land" is defined in section 227 of the 2008 Act and includes interests belonging to Government departments among other Crown interests.



#### 2.5. PART 5 DESCRIPTION

2.5.1. Regulation 7(1)(e) of the 2009 Regulations states:

Part 5 specifies land -

- i. the acquisition of which is subject to special parliamentary procedure
- ii. which is special category land
- iii. which is replacement land
- 2.5.2. Part 5 of this Book of Reference specifies land that as part of the DCO is acquired subject to special parliamentary procedure and special category land; no replacement land is required.



#### 3. BOOK OF REFERENCE NOTES

- 3.1.1. Part 1 of this Book of Reference provides the area in square metres of all land included in the DCO. Areas have not been repeated in Parts 2 to 5 of this Book of Reference.
- 3.1.2. The term 'approximately' is used before all plot area measurements as these measurements are given in square metres and each measurement is rounded up to the nearest whole square metre.
- 3.1.3. Each plot of land shown in this Book of Reference has been given a unique reference. The first number relates to the Land Plans sheet on which the plot is located. The second differentiates between each plot sequentially on the sheet.
- 3.1.4. The description of each plot of land includes reference to the principal land use power(s) sought in the draft DCO in respect of that plot. The table below is provided to explain the relationship between this Book of Reference, the draft Development Consent Order (Application document 2.1), and the Land Plans (Application document 4.3) and to clarify the powers sought in relation to compulsory acquisition and temporary possession.

Table 1-1 Relationship with the Land Plans and DCO

Colour of the plot on Land Plans	Description of the plot in the Book of reference	Principal land use of power sought	Principal relevant DCO Article
Pink	"Permanent acquisition"	Compulsory acquisition of all interests and rights in land (including as required, subsoil, surface land or airspace)	Article 22
Orange	"Permanent acquisition of subsurface in"	Compulsory acquisition of all subsurface only interests and rights in land	Article 24 and article 29
Blue	"Permanent rights and temporary use of"	Creation and compulsory acquisition of new rights (including where necessary, a right to impose restrictive covenants)	Article 24
Green	"Temporary possession and use of"	Temporary possession and use of land	Article 32



#### 3.2. How to use this Book of Reference

3.2.1. The table below provides a step-by-step guide to enable any person with an interest in the land to identify how the Applicant's proposals may affect the land in which they have an interest.

#### Table 1-2 How to use this Book of Reference

#### Step One

Look at the Land Plans (Application document 4.3) and find the area (plot(s)) of land in which you have an interest

#### **Step Two**

Note the colour and the number of the plot(s)

Using table 3.1 above, the colour of the plot(s) will tell you of the purpose for which it is required

#### Step three

Use the plot(s) number to identify where the land is referred to in other DCO application documents:

This Book of Reference -

Which provides a brief description of each plot (including an approximate area measurement) and details of persons who own, lease or otherwise occupy or have an interest in the land

The Statement of reasons (application document (3.2) –

Which provides details of the purpose for which compulsory acquisition and temporary possession powers are sought and reference each plot in the book of reference to these purposes

The draft Development Consent Order (DCO) (Application document 2.1) – Which contains the powers needed to carry out the Scheme, and includes the powers of compulsory acquisition to assemble the land required that are listed in Table 3.1



#### 4. BOOK OF REFERENCE - PARTS 1 TO 5



PART 1: Names and addresses for service of each person within Categories 1 and 2 as defined in Section 57 of the 2008 Act

Plans	Plot Ref	nes and addresses for service Description of Land		Category 1		
Sheet No.			Owners	Lessees or Tenants	Occupiers	Category 2
1	1/1	Permanent acquisition of subsurface in approximately 656 square metres of railway track (BRI2 Brocklesby to Immingham Branch), embankment and hedgerow (north of Humber Road, A160, South Killingholme)	Network Rail Limited Waterloo General Office London SE1 8SW	None	Network Rail Limited Waterloo General Office London SE1 8SW	Air Products (BR) Limited Hersham Place Molesey Road Walton on Thames Surrey KT12 4RZ (in respect of a Caution dated 26 January 2009)
1	1/2	Permanent acquisition of subsurface in approximately 30 square metres of railway track (BRI2 Brocklesby to Immingham Branch), embankment, underground pipeline and hedgerow (north of Humber Road, A160, South Killingholme)	Network Rail Limited Waterloo General Office London SE1 8SW	None	Network Rail Limited Waterloo General Office London SE1 8SW	Air Products (BR) Limited Hersham Place Molesey Road Walton on Thames Surrey KT12 4RZ (in respect of a Caution dated 26 January 2009)  Phillips 66 Limited 7th Floor 200-202 Aldersgate Street Barbican London EC1A 4HD (in respect of a Caution dated 9 February 2011)



Plans	Plot Ref	<b>Description of Land</b>		Category 1			
Sheet No.			Owners	Lessees or Tenants	Occupiers		
1	1/3	Permanent acquisition of subsurface in approximately 630 square metres of overground pipelines, industrial apparatus and hardstanding (north of Humber Road, A160, South Killingholme)	Phillips 66 Limited 7th Floor 200-202 Aldersgate Street Barbican London EC1A 4HD	VPI Immingham LLP 4th Floor Nova South 160 Victoria Street London SW1E 5LB	Phillips 66 Limited 7th Floor 200-202 Aldersgate Street Barbican London EC1A 4HD  VPI Immingham LLP 4th Floor Nova South 160 Victoria Street London SW1E 5LB	Air Products (BR) Limited Hersham Place Molesey Road Walton on Thames Surrey KT12 4RZ (in respect of rights granter by a Deed dated 20 May 1995)  Lloyds Bank plc 25 Gresham Street London EC2V 7HN (as Mortgagee for VPI Immingham LLP) (in respect of land on the south-west side of Rosper Road, South Killingholme, Immingham)  National Grid Electricity Transmission plc 1-3 The Strand London WC2N 5EH (in respect of rights granter by a Deed dated 14 December 2001)	



Plans	Plot Ref	<b>Description of Land</b>		Category 1		
Sheet No.			Owners	Lessees or Tenants	Occupiers	
1	1/4	Permanent acquisition of subsurface in approximately 2716 square metres of overground pipelines, drain and access track (north of Humber Road, A160, South Killingholme)	Phillips 66 Limited 7th Floor 200-202 Aldersgate Street Barbican London EC1A 4HD Unknown (in respect of mines and minerals)	None	North East Lindsey Drainage Board Witham House Meadow Lane North Hykeham Lincoln LN6 9GJ (in respect of drain)  Phillips 66 Limited 7th Floor 200-202 Aldersgate Street Barbican London EC1A 4HD	Able Humber Port Service Limited Able House Billingham Reach Industria Estate Haverton Hill Road Billingham Teeside TS23 1PX (in respect of rights reserved by a Deed dated 22 December 2011)  Air Products (BR) Limited Hersham Place Molesey Road Walton on Thames Surrey KT12 4RZ (in respect of rights grante by a Deed dated 20 May 1995 and in respect of rights granted by a Deed of Easement dated 12 July 2022 and in respect of rights granted by a License dated 12 July 2022  Prax Downstream UK Limited Harvest House Horizon Business Village 1 Brooklands Road



Plans	Plot Ref	nes and addresses for service Description of Land		Category 1		Category 2
Sheet No.	o.	Owners	Lessees or Tenants	Occupiers		
						Weybridge Surrey KT13 0TJ (in respect of rights granted by a Deed dated 8 September 1999)
1	1/5	Permanent acquisition of subsurface in approximately 3491 square metres of railway track (BRI2 Brocklesby to Immingham Branch), overground pipelines, embankment and drain (north of Humber Road, A160, South Killingholme)	Network Rail Limited Waterloo General Office London SE1 8SW	None	Network Rail Limited Waterloo General Office London SE1 8SW  North East Lindsey Drainage Board Witham House Meadow Lane North Hykeham Lincoln LN6 9GJ (in respect of drain)	Air Products (BR) Limited Hersham Place Molesey Road Walton on Thames Surrey KT12 4RZ (in respect of a Caution dated 26 January 2009)  Phillips 66 Limited 7th Floor 200-202 Aldersgate Street Barbican London EC1A 4HD (in respect of apparatus)
1	1/6	Permanent acquisition of subsurface in approximately 5060 square metres of hardstanding, industrial apparatus and overground pipelines (north of Humber Road, A160, South Killingholme)	Phillips 66 Limited 7th Floor 200-202 Aldersgate Street Barbican London EC1A 4HD	None	Phillips 66 Limited 7th Floor 200-202 Aldersgate Street Barbican London EC1A 4HD	Air Products (BR) Limited Hersham Place Molesey Road Walton on Thames Surrey KT12 4RZ (in respect of rights granted by a Deed dated 20 May



Plans	Plot Ref	<b>Description of Land</b>	Category 1			Category 2
Sheet No.			Owners	Lessees or Tenants	Occupiers	
						1995 in respect of rights granted by a Deed of Easement dated 12 July 2022  BT Limited 1 Braham Street London E1 8EE (in respect of apparatus)
1	1/7	Permanent acquisition of approximately 447 square metres of shrubland and access track (north of Humber Road, A160, South Killingholme)	Phillips 66 Limited 7th Floor 200-202 Aldersgate Street Barbican London EC1A 4HD  Unknown (in respect of mines and minerals)	None	Phillips 66 Limited 7th Floor 200-202 Aldersgate Street Barbican London EC1A 4HD	Able Humber Port Services Limited Able House Billingham Reach Industria Estate Haverton Hill Road Billingham Teeside TS23 1PX (in respect of rights reserved by a Deed dated 22 December 2011)  Air Products (BR) Limited Hersham Place Molesey Road Walton on Thames Surrey KT12 4RZ



Plans	Plot Ref	<b>Description of Land</b>	Category 1			Category 2
Sheet No.			Owners	Lessees or Tenants	Occupiers	
						(in respect of rights granted by a Deed dated 20 May 1995)
1	1/8	Permanent acquisition of subsurface in approximately 102 square metres of railway track (BRI2 Brocklesby to Immingham Branch), embankment and hedgerow (north of Humber Road, A160, South Killingholme)	Network Rail Limited Waterloo General Office London SE1 8SW	None	Network Rail Limited Waterloo General Office London SE1 8SW	Air Products (BR) Limited Hersham Place Molesey Road Walton on Thames Surrey KT12 4RZ (in respect of a Caution dated 26 January 2009)  VPI Immingham B Limited 4th Floor Nova South 160 Victoria Street London SW1E 5LB (in respect of a Caution dated 21 June 2023)  VPI Immingham Energy Park A Limited 4th Floor Nova South 160 Victoria Street London



Plans	Plot Ref	Description of Land		Category 1		
Sheet No.			Owners	Lessees or Tenants	Occupiers	
						(in respect of a Caution dated 21 June 2023)
						VPI Immingham LLP 4th Floor Nova South 160 Victoria Street London SW1E 5LB (in respect of a Caution dated 24 April 2003)  VPI Pipeline Company Limited 4th Floor Nova South 160 Victoria Street London SW1E 5LB (in respect of a Caution dated 21 June 2023)
1	1/9	Permanent acquisition of approximately 74 square metres of shrubland, underground pipeline and access track (north of Humber Road, A160, South Killingholme)	Phillips 66 Limited 7th Floor 200-202 Aldersgate Street Barbican London EC1A 4HD	VPI Immingham LLP 4th Floor Nova South 160 Victoria Street London SW1E 5LB (in respect of subsoil)	Phillips 66 Limited 7th Floor 200-202 Aldersgate Street Barbican London EC1A 4HD  VPI Immingham LLP 4th Floor	Able Humber Port Service Limited Able House Billingham Reach Industri Estate Haverton Hill Road Billingham Teeside TS23 1PX



Plans	Plot Ref	Description of Land		Category 1			
Sheet No.			Owners	Lessees or Tenants	Occupiers	Category 2	
					Nova South 160 Victoria Street London SW1E 5LB (in respect of subsoil)	(in respect of rights reserved by a Deed dated 22 December 2011)  Air Products (BR) Limited Hersham Place Molesey Road Walton on Thames Surrey KT12 4RZ (in respect of rights grante by a Deed dated 20 May 1995)  Lloyds Bank plc 25 Gresham Street London EC2V 7HN (as Mortgagee for VPI Immingham LLP) (in respect of a pipeline at The Humber Oil Refinery, South Killingholme)  Prax Downstream UK Limited Harvest House Horizon Business Village 1 Brooklands Road Weybridge Surrey KT13 0TJ	



Plans	Plot Ref	<b>Description of Land</b>		Category 1		Category 2
Sheet No.			Owners	Lessees or Tenants	Occupiers	
						(in respect of rights grante by a Deed dated 8 September 1999)
1	1/10	Permanent acquisition of subsurface in approximately 65 square metres of overground and underground pipelines, access track and hedgerow (north of Humber Road, A160, South Killingholme)	Phillips 66 Limited 7th Floor 200-202 Aldersgate Street Barbican London EC1A 4HD	VPI Immingham LLP 4th Floor Nova South 160 Victoria Street London SW1E 5LB (in respect of subsoil)	Phillips 66 Limited 7th Floor 200-202 Aldersgate Street Barbican London EC1A 4HD  VPI Immingham LLP 4th Floor Nova South 160 Victoria Street London SW1E 5LB (in respect of subsoil)	Able Humber Port Services Limited Able House Billingham Reach Industria Estate Haverton Hill Road Billingham Teeside TS23 1PX (in respect of rights reserved by a Deed dated 22 December 2011)  Air Products (BR) Limited Hersham Place Molesey Road Walton on Thames Surrey KT12 4RZ (in respect of rights grante by a Deed dated 20 May 1995 and in respect of rights granted by a Deed of Easement dated 12 July 2022 and in respect of rights granted by a Licens dated 12 July 2022



Plans	Part 1: Nam	Description of Land	ce of each person with		defined in Section 57	of the 2008 Act  Category 2
Sheet No.		Josephon of Lana	Owners	Category 1 Lessees or Tenants	Occupiers	Category 2
						Lloyds Bank plc 25 Gresham Street London EC2V 7HN (as Mortgagee for VPI Immingham LLP) (in respect of a pipeline at The Humber Oil Refinery, South Killingholme)  Prax Downstream UK Limited Harvest House Horizon Business Village 1 Brooklands Road Weybridge Surrey KT13 0TJ (in respect of rights granted by a Deed dated 8 September 1999)
1	1/11	Permanent acquisition of subsurface in approximately 1230 square metres of railway track (BRI2 Brocklesby to Immingham Branch), embankment and hedgerow (north of	Network Rail Limited Waterloo General Office London SE1 8SW	None	Network Rail Limited Waterloo General Office London SE1 8SW	Air Products (BR) Limited Hersham Place Molesey Road Walton on Thames Surrey KT12 4RZ (in respect of a Caution dated 26 January 2009)



Plans	Plot Ref	Description of Land		Category 1		Category 2
Sheet No.			Owners	<b>Lessees or Tenants</b>	Occupiers	
		Humber Road, A160, South Killingholme)				
1	1/12	Permanent acquisition of subsurface in approximately 539 square metres of overground pipeline, access track and hedgerow (north of Humber Road, A160, South Killingholme)	Phillips 66 Limited 7th Floor 200-202 Aldersgate Street Barbican London EC1A 4HD Unknown (in respect of mines and minerals)	None	Phillips 66 Limited 7th Floor 200-202 Aldersgate Street Barbican London EC1A 4HD	Able Humber Port Service Limited Able House Billingham Reach Industrestate Haverton Hill Road Billingham Teeside TS23 1PX (in respect of rights reserved by a Deed dated 22 December 2011)  Air Products (BR) Limited Hersham Place Molesey Road Walton on Thames Surrey KT12 4RZ (in respect of rights grant by a Deed dated 20 May 1995 and in respect of rights granted by a Deed Easement dated 12 July 2022 and in respect of rights granted by a Licens dated 12 July 2022
						Prax Downstream UK Limited



Plans	Plot Ref	<b>Description of Land</b>		Category 1		Category 2
Sheet No.			Owners	Lessees or Tenants	Occupiers	
						Harvest House Horizon Business Village 1 Brooklands Road Weybridge Surrey KT13 0TJ (in respect of rights granted by a Deed dated 8 September 1999)
1	1/13	Permanent acquisition of subsurface in approximately 164 square metres of overground and underground pipelines and hardstanding (north of Humber Road, A160, South Killingholme)	Phillips 66 Limited 7th Floor 200-202 Aldersgate Street Barbican London EC1A 4HD	VPI Immingham LLP 4th Floor Nova South 160 Victoria Street London SW1E 5LB (in respect of subsoil)	Phillips 66 Limited 7th Floor 200-202 Aldersgate Street Barbican London EC1A 4HD  VPI Immingham LLP 4th Floor Nova South 160 Victoria Street London SW1E 5LB (in respect of subsoil)	Air Products (BR) Limited Hersham Place Molesey Road Walton on Thames Surrey KT12 4RZ (in respect of rights granted by a Deed dated 20 May 1995 and in respect of rights granted by a Deed of Easement dated 12 July 2022)
1	1/14	Permanent acquisition of subsurface in approximately 41 square metres of railway track (BRI2 Brocklesby to Immingham Branch), embankment, underground	Network Rail Limited Waterloo General Office London SE1 8SW	None	Network Rail Limited Waterloo General Office London SE1 8SW	Air Products (BR) Limited Hersham Place Molesey Road Walton on Thames Surrey KT12 4RZ



Plans	Plot Ref	Description of Land		Category 1		Category 2
Sheet No.			Owners	Lessees or Tenants	Occupiers	
		pipelines and hedgerow (north of Humber Road, A160, South Killingholme)				(in respect of a Caution dated 26 January 2009)  Phillips 66 Limited 7th Floor 200-202 Aldersgate Stree Barbican London EC1A 4HD (in respect of a Caution dated 9 February 2011)
1	1/15	Permanent acquisition of subsurface in approximately 12 square metres of overground pipelines and hedgerow (north of Humber Road, A160, South Killingholme)	Phillips 66 Limited 7th Floor 200-202 Aldersgate Street Barbican London EC1A 4HD	None	Phillips 66 Limited 7th Floor 200-202 Aldersgate Street Barbican London EC1A 4HD	PD Port Services Limited 17-27 Queens Square Middlesborough TS2 1AH (in respect of rights reserved by a Transfer dated 16th January 2012)  VPI Immingham LLP 4th Floor Nova South 160 Victoria Street London SW1E 5LB (in respect of rights grante by Leases dated 23 July 2013 and 29 August 2013



Plans	Plot Ref	<b>Description of Land</b>		Category 1		Category 2
Sheet No.			Owners	Lessees or Tenants	Occupiers	
1	1/16	Permanent acquisition of subsurface in approximately 3183 square metres of hardstanding, overground pipelines and industrial apparatus (north of Humber Road, A160, South Killingholme)	Phillips 66 Limited 7th Floor 200-202 Aldersgate Street Barbican London EC1A 4HD	None	Phillips 66 Limited 7th Floor 200-202 Aldersgate Street Barbican London EC1A 4HD	Air Products (BR) Limited Hersham Place Molesey Road Walton on Thames Surrey KT12 4RZ (in respect of rights granted by a Deed dated 20 May 1995 and in respect of rights granted by a Deed of Easement dated 12 July 2022 and in respect of rights granted by a License dated 12 July 2022)  BT Limited 1 Braham Street London E1 8EE (in respect of apparatus)
1	1/17	Permanent acquisition of subsurface in approximately 195 square metres of hardstanding, overground pipelines and industrial apparatus (north of Humber Road, A160, South Killingholme)	Phillips 66 Limited 7th Floor 200-202 Aldersgate Street Barbican London EC1A 4HD	None	Phillips 66 Limited 7th Floor 200-202 Aldersgate Street Barbican London EC1A 4HD	Air Products (BR) Limited Hersham Place Molesey Road Walton on Thames Surrey KT12 4RZ (in respect of rights granted by a Deed dated 20 May 1995) BT Limited



Plans	Plot Ref	<b>Description of Land</b>		Category 1		Category 2
Sheet No.			Owners	Lessees or Tenants	Occupiers	
						1 Braham Street London E1 8EE (in respect of apparatus)  Prax Downstream UK Limited Harvest House Horizon Business Village 1 Brooklands Road Weybridge Surrey KT13 0TJ (in respect of apparatus)
1	1/18	Permanent acquisition of subsurface in approximately 64 square metres of overground and underground pipelines and hardstanding (north of Humber Road, A160, South Killingholme)	Phillips 66 Limited 7th Floor 200-202 Aldersgate Street Barbican London EC1A 4HD	VPI Immingham LLP 4th Floor Nova South 160 Victoria Street London SW1E 5LB (in respect of subsoil)	Phillips 66 Limited 7th Floor 200-202 Aldersgate Street Barbican London EC1A 4HD  VPI Immingham LLP 4th Floor Nova South 160 Victoria Street London SW1E 5LB (in respect of subsoil)	Air Products (BR) Limited Hersham Place Molesey Road Walton on Thames Surrey KT12 4RZ (in respect of rights granted by a Deed dated 20 May 1995)  BT Limited 1 Braham Street London E1 8EE (in respect of apparatus)



	Part 1: Nan	nes and addresses for servi	ce of each person with	Categories 1 and 2 as	defined in Section 57	of the 2008 Act
Plans	Plot Ref	<b>Description of Land</b>		Category 1		Category 2
Sheet No.			Owners	Lessees or Tenants	Occupiers	
1	1/19	Permanent acquisition of subsurface in approximately 72 square metres of drain and verge (north of Humber Road, A160, South Killingholme)	Phillips 66 Limited 7th Floor 200-202 Aldersgate Street Barbican London EC1A 4HD	None	Phillips 66 Limited 7th Floor 200-202 Aldersgate Street Barbican London EC1A 4HD	Air Products (BR) Limited Hersham Place Molesey Road Walton on Thames Surrey KT12 4RZ (in respect of rights granted by a Deed dated 20 May 1995 and in respect of rights granted by a License dated 12 July 2022)  Prax Downstream UK Limited Harvest House Horizon Business Village 1 Brooklands Road Weybridge Surrey KT13 0TJ (in respect of apparatus)
1	1/20	Permanent acquisition of subsurface in approximately 520 square metres of public road (Humber Road, A160), shrubland and verge (South Killingholme)	National Highways Limited Bridge House 1 Walnut Tree Close Guildford GU1 4LZ (as highway authority) Phillips 66 Limited	None	National Highways Limited Bridge House 1 Walnut Tree Close Guildford GU1 4LZ (as highway authority)	BT Limited 1 Braham Street London E1 8EE (in respect of apparatus)  Northern Powergrid Limited Lloyds Court 78 Grey Street



Plans	Plot Ref	Description of Land		Category 1		Category 2
Sheet No.			Owners	Lessees or Tenants	Occupiers	
			7th Floor 200-202 Aldersgate Street Barbican London EC1A 4HD (in respect of subsoil up to half width)			Newcastle upon Tyne NE1 6AF (in respect of apparatus)  Prax Downstream UK Limited Harvest House Horizon Business Village 1 Brooklands Road Weybridge Surrey KT13 0TJ (in respect of apparatus)  Air Products (BR) Limited Hersham Place Molesey Road Walton on Thames Surrey KT12 4RZ (in respect of rights granted by a License dated 12 July 2022)
1	1/21	Permanent acquisition of subsurface in approximately 144 square metres of public road (Humber Road, A160), verge and hedgerow (South Killingholme)	National Highways Limited Bridge House 1 Walnut Tree Close Guildford GU1 4LZ (as highway authority) Phillips 66 Limited	None	National Highways Limited Bridge House 1 Walnut Tree Close Guildford GU1 4LZ (as highway authority)	Air Products (BR) Limited Hersham Place Molesey Road Walton on Thames Surrey KT12 4RZ (in respect of rights granted by a Deed dated 20 May 1995 and in respect of



Plans	Plot Ref	<b>Description of Land</b>		Category 1		Category 2
Sheet No.			Owners	Lessees or Tenants	Occupiers	
			7th Floor 200-202 Aldersgate Street Barbican London EC1A 4HD (in respect of subsoil)			rights granted by a License dated 12 July 2022)  Prax Downstream UK Limited Harvest House Horizon Business Village 1 Brooklands Road Weybridge Surrey KT13 0TJ (in respect of apparatus) (in respect of rights granted by a Deed dated 8 September 1999)  Unknown (in respect of rights contained in a Conveyance dated 30 November 1957)  VPI Immingham LLP 4th Floor Nova South 160 Victoria Street London SW1E 5LB (in respect of rights granted by Leases dated 23 July 2013, 29 August 2013 and 16 February 2005)



Plans	Plot Ref	<b>Description of Land</b>		Category 1		Category 2
Sheet No.			Owners	Lessees or Tenants	Occupiers	
1	1/22	Permanent acquisition of subsurface in approximately 52 square metres of hardstanding and overground pipelines (south of Humber Road, A160, South Killingholme)	Phillips 66 Limited 7th Floor 200-202 Aldersgate Street Barbican London EC1A 4HD	None	Phillips 66 Limited 7th Floor 200-202 Aldersgate Street Barbican London EC1A 4HD	Air Products (BR) Limited Hersham Place Molesey Road Walton on Thames Surrey KT12 4RZ (in respect of rights granted by a Deed dated 20 May 1995)  Prax Downstream UK Limited Harvest House Horizon Business Village 1 Brooklands Road Weybridge Surrey KT13 0TJ (in respect of apparatus) (in respect of rights granted by a Deed dated 8 September 1999)  Unknown (in respect of rights contained in a Conveyance dated 30 November 1957)  VPI Immingham LLP 4th Floor Nova South



Plans	Plot Ref	Description of Land		Category 1		Category 2
Sheet No.			Owners	Lessees or Tenants	Occupiers	
						London SW1E 5LB (in respect of rights granted by Leases dated 23 July 2013, 29 August 2013 and 16 February 2005)
1	1/23	Permanent acquisition of subsurface in approximately 273 square metres of public road (Humber Road, A160) verge and hedgerow (South Killingholme)	National Highways Limited Bridge House 1 Walnut Tree Close Guildford GU1 4LZ (as highway authority)  Phillips 66 Limited 7th Floor 200-202 Aldersgate Street Barbican London EC1A 4HD (in respect of subsoil)	None	National Highways Limited Bridge House 1 Walnut Tree Close Guildford GU1 4LZ (as highway authority)	Air Products (BR) Limited Hersham Place Molesey Road Walton on Thames Surrey KT12 4RZ (in respect of rights granted by a Deed dated 20 May 1995 and in respect of rights granted by a License dated 12 July 2022)  BT Limited 1 Braham Street London E1 8EE (in respect of apparatus)  Prax Downstream UK Limited Harvest House Horizon Business Village 1 Brooklands Road Weybridge



Plans Sheet No.	Plot Ref	Description of Land		Category 2		
			Owners	Lessees or Tenants	Occupiers	
						Surrey KT13 0TJ (in respect of rights granted by a Deed dated 8 September 1999)  Unknown (in respect of rights contained in a Conveyance dated 30 November 1957)
1	1/24	Permanent acquisition of subsurface in approximately 766 square metres of hardstanding, overground pipelines and industrial apparatus (south of Humber Road, A160, South Killingholme)	Phillips 66 Limited 7th Floor 200-202 Aldersgate Street Barbican London EC1A 4HD	None	Phillips 66 Limited 7th Floor 200-202 Aldersgate Street Barbican London EC1A 4HD	Air Products (BR) Limited Hersham Place Molesey Road Walton on Thames Surrey KT12 4RZ (in respect of rights grante by a Deed dated 20 May 1995)  Prax Downstream UK Limited Harvest House Horizon Business Village 1 Brooklands Road Weybridge Surrey KT13 0TJ (in respect of apparatus)



Plans	Plot Ref	Description of Land	ce or each person with	defined in Section 57	Category 2	
Sheet No.			Owners	Category 1 Lessees or Tenants	Occupiers	Category 2
						(in respect of rights granted by a Deed dated 8 September 1999)  Unknown (in respect of rights contained in a Conveyance dated 30 November 1957)  VPI Immingham LLP 4th Floor Nova South 160 Victoria Street London SW1E 5LB (in respect of rights granted by Leases dated 23 July 2013, 29 August 2013 and 16 February 2005)
1	1/25	Temporary possession and use of approximately 748 square metres of hardstanding, overground pipelines and industrial apparatus (south of Humber Road, A160, South Killingholme)	Phillips 66 Limited 7th Floor 200-202 Aldersgate Street Barbican London EC1A 4HD	None	Phillips 66 Limited 7th Floor 200-202 Aldersgate Street Barbican London EC1A 4HD	Air Products (BR) Limited Hersham Place Molesey Road Walton on Thames Surrey KT12 4RZ (in respect of rights granted by a Deed dated 20 May 1995)



Plans Sheet No.	Plot Ref	Description of Land		Category 2		
			Owners	Category 1 Lessees or Tenants	Occupiers	
						BT Limited 1 Braham Street London E1 8EE (in respect of apparatus)  Prax Downstream UK Limited Harvest House Horizon Business Village 1 Brooklands Road Weybridge Surrey KT13 0TJ (in respect of rights grante by a Deed dated 8 September 1999)  Unknown (in respect of rights contained in a Conveyand dated 30 November 1957)  VPI Immingham LLP 4th Floor Nova South 160 Victoria Street London SW1E 5LB (in respect of rights grante by Leases dated 23 July 2013, 29 August 2013 and 16 February 2005



Plans Sheet No.	Plot Ref	<b>Description of Land</b>		Category 2		
			Owners	Lessees or Tenants	Occupiers	
1	1/26	Permanent acquisition of subsurface in approximately 157 square metres of private road, overground and underground pipelines and hardstanding (south of Humber Road, A160, South Killingholme)	Phillips 66 Limited 7th Floor 200-202 Aldersgate Street Barbican London EC1A 4HD	VPI Immingham LLP 4th Floor Nova South 160 Victoria Street London SW1E 5LB (in respect of subsoil)	Phillips 66 Limited 7th Floor 200-202 Aldersgate Street Barbican London EC1A 4HD  VPI Immingham LLP 4th Floor Nova South 160 Victoria Street London SW1E 5LB (in respect of subsoil)	Lloyds Bank plc 25 Gresham Street London EC2V 7HN (as Mortgagee for VPI Immingham LLP) (in respect of a pipeline at The Humber Oil Refinery, South Killingholme)  Prax Downstream UK Limited Harvest House Horizon Business Village 1 Brooklands Road Weybridge Surrey KT13 0TJ (in respect of apparatus)
1	1/27	Temporary possession and use of approximately 339 square metres of overground and underground pipelines, hardstanding and drain (south of Humber Road, A160, South Killingholme)	Phillips 66 Limited 7th Floor 200-202 Aldersgate Street Barbican London EC1A 4HD	VPI Immingham LLP 4th Floor Nova South 160 Victoria Street London SW1E 5LB (in respect of subsoil)	Phillips 66 Limited 7th Floor 200-202 Aldersgate Street Barbican London EC1A 4HD  VPI Immingham LLP 4th Floor Nova South 160 Victoria Street	BT Limited 1 Braham Street London E1 8EE (in respect of apparatus)  Lloyds Bank plc 25 Gresham Street London EC2V 7HN (as Mortgagee for VPI Immingham LLP)



Plans Sheet No.	Plot Ref	Description of Land		Category 2		
			Owners	Category 1 Lessees or Tenants	Occupiers	
					London SW1E 5LB (in respect of subsoil)	(in respect of a pipeline at The Humber Oil Refinery, South Killingholme)
1	1/28	Permanent acquisition of subsurface in approximately 5710 square metres of railway track (BRI2 Brocklesby to Immingham Branch), embankment, underground pipeline and hedgerow (north of Humber Road, A160, South Killingholme)	Network Rail Limited Waterloo General Office London SE1 8SW	None	Network Rail Limited Waterloo General Office London SE1 8SW	Air Products (BR) Limited Hersham Place Molesey Road Walton on Thames Surrey KT12 4RZ (in respect of a Caution dated 26 January 2009 and in respect of rights granted by a Deed of Easement dated 12 July 2022 and in respect of rights granted by a License dated 12 July 2022)
1	1/29	Temporary possession and use of approximately 93 square metres of private road, hardstanding and verge (south of Humber Road, A160, South Killingholme)	Phillips 66 Limited 7th Floor 200-202 Aldersgate Street Barbican London EC1A 4HD	None	Phillips 66 Limited 7th Floor 200-202 Aldersgate Street Barbican London EC1A 4HD	Air Products (BR) Limited Hersham Place Molesey Road Walton on Thames Surrey KT12 4RZ (in respect of rights granted by a Deed dated 20 May 1995)



Plans Sheet No.	Plot Ref	Description of Land	Category 1			Category 2
			Owners	Lessees or Tenants	Occupiers	
						BT Limited 1 Braham Street London E1 8EE (in respect of apparatus)  Prax Downstream UK Limited Harvest House Horizon Business Village 1 Brooklands Road Weybridge Surrey KT13 0TJ (in respect of rights grant by a Deed dated 8 September 1999)  Unknown (in respect of rights contained in a Conveyandated 30 November 1957  VPI Immingham LLP 4th Floor Nova South 160 Victoria Street London SW1E 5LB (in respect of rights grant by Leases dated 23 July 2013, 29 August 2013 and 16 February 2005)



Plans	Plot Ref	<b>Description of Land</b>		Category 1		Category 2
Sheet No.			Owners	Lessees or Tenants	Occupiers	
1	1/30	Temporary possession and use of approximately 8485 square metres of industrial apparatus, overground pipelines, private road, drains and hardstanding (south of Humber Road, A160, South Killingholme)	Phillips 66 Limited 7th Floor 200-202 Aldersgate Street Barbican London EC1A 4HD	None	Phillips 66 Limited 7th Floor 200-202 Aldersgate Street Barbican London EC1A 4HD	Air Products (BR) Limited Hersham Place Molesey Road Walton on Thames Surrey KT12 4RZ (in respect of rights grante by a Deed dated 20 May 1995)  BT Limited 1 Braham Street London E1 8EE (in respect of apparatus)  Prax Downstream UK Limited Harvest House Horizon Business Village 1 Brooklands Road Weybridge Surrey KT13 0TJ (in respect of apparatus) (in respect of rights grante by a Deed dated 8th September 1999)



Plans	Plot Ref	<b>Description of Land</b>		Category 1		Category 2
Sheet No.			Owners	Lessees or Tenants	Occupiers	
1	1/31	Permanent acquisition of subsurface in approximately 386 square metres of private road, underground pipeline, drain and hardstanding (south of Humber Road, A160, South Killingholme)	Phillips 66 Limited 7th Floor 200-202 Aldersgate Street Barbican London EC1A 4HD	VPI Immingham LLP 4th Floor Nova South 160 Victoria Street London SW1E 5LB (in respect of subsoil)	Phillips 66 Limited 7th Floor 200-202 Aldersgate Street Barbican London EC1A 4HD  VPI Immingham LLP 4th Floor Nova South 160 Victoria Street London SW1E 5LB (in respect of subsoil)	BT Limited 1 Braham Street London E1 8EE (in respect of apparatus)  Lloyds Bank plc 25 Gresham Street London EC2V 7HN (as Mortgagee for VPI Immingham LLP) (in respect of a pipeline a The Humber Oil Refinery, South Killingholme)
1	1/32	Permanent acquisition of approximately 33703 square metres of shrubland, access track and hedgerow (west of Rosper Road, South Killingholme)	Phillips 66 Limited 7th Floor 200-202 Aldersgate Street Barbican London EC1A 4HD Unknown (in respect of mines and minerals)	None	Phillips 66 Limited 7th Floor 200-202 Aldersgate Street Barbican London EC1A 4HD	Able Humber Port Service Limited Able House Billingham Reach Industri Estate Haverton Hill Road Billingham Teeside TS23 1PX (in respect of rights reserved by a Deed dated 22 December 2011) Air Products (BR) Limited Hersham Place Molesey Road



Plans	Plot Ref	Description of Land		Category 1		Category 2
Sheet No.			Owners	Lessees or Tenants	Occupiers	
						Walton on Thames Surrey KT12 4RZ (in respect of rights grante by a Deed dated 20 May 1995 and in respect of rights granted by a Deed of Easement dated 12 July 2022 and in respect of rights granted by a Licens dated 12 July 2022)
1	1/33	Permanent acquisition of subsurface in approximately 18779 square metres of industrial apparatus, overground pipelines, private road, drains and hardstanding (south of Humber Road, A160, South Killingholme)	Phillips 66 Limited 7th Floor 200-202 Aldersgate Street Barbican London EC1A 4HD	None	Phillips 66 Limited 7th Floor 200-202 Aldersgate Street Barbican London EC1A 4HD	Air Products (BR) Limited Hersham Place Molesey Road Walton on Thames Surrey KT12 4RZ (in respect of rights grante by a Deed dated 20 May 1995 Air Products (BR) Limited Hersham Place Molesey Road Walton on Thames Surrey KT12 4RZ (in respect of rights grante by a Deed dated 20 May 1995 and in respect of



_		nes and addresses for service	ce of each person with	Categories 1 and 2 as	defined in Section 57	of the 2008 Act
Plans Sheet No.	Plot Ref	f Description of Land		Category 1		
Sheet No.			Owners	<b>Lessees or Tenants</b>	Occupiers	
						rights granted by a License dated 12 July 2022)
						BT Limited 1 Braham Street London E1 8EE (in respect of apparatus)  Prax Downstream UK Limited Harvest House Horizon Business Village 1 Brooklands Road Weybridge Surrey KT13 0TJ (in respect of rights granted by a Deed dated 8th September 1999)
1	1/34	Temporary possession and use of approximately 11424 square metres of shrubland, pond and hedgerow (south of Humber Road, A160, South Killingholme)	Phillips 66 Limited 7th Floor 200-202 Aldersgate Street Barbican London EC1A 4HD	None	Phillips 66 Limited 7th Floor 200-202 Aldersgate Street Barbican London EC1A 4HD	Air Products (BR) Limited Hersham Place Molesey Road Walton on Thames Surrey KT12 4RZ (in respect of rights granted by a Deed dated 20 May 1995)



Plans	Plot Ref	Description of Land		Category 1		Category 2
Sheet No.			Owners	<b>Lessees or Tenants</b>	Occupiers	
						Prax Downstream UK Limited Harvest House Horizon Business Village 1 Brooklands Road Weybridge Surrey KT13 0TJ (in respect of rights grante by a Deed dated 8th September 1999)
1	1/35	Permanent acquisition of subsurface in approximately 105 square metres of embankment, access track and hedgerow (north of Humber Road, A160, South Killingholme)	Network Rail Limited Waterloo General Office London SE1 8SW	None	Network Rail Limited Waterloo General Office London SE1 8SW	None
1	1/36	Permanent acquisition of subsurface in approximately 5 square metres of verge (west of Rosper Road, South Killingholme)	North Lincolnshire Borough Council Church Square House 30-40 High Street Scunthorpe DN15 6NL (as highway authority)  Phillips 66 Limited 7th Floor 200-202 Aldersgate Street	None	North Lincolnshire Borough Council Church Square House 30-40 High Street Scunthorpe DN15 6NL (as highway authority)	Northern Powergrid Limited Lloyds Court 78 Grey Street Newcastle upon Tyne NE1 6AF (in respect of apparatus)



Plans	Plot Ref	<b>Description of Land</b>		Category 1		Category 2
Sheet No.			Owners	<b>Lessees or Tenants</b>	Occupiers	
			Barbican London EC1A 4HD (in respect of subsoil)			
1	1/37	Permanent acquisition of subsurface in approximately 507 square metres of public road (Rosper Road), verge and hedgerow (South Killingholme)	National Highways Limited Bridge House 1 Walnut Tree Close Guildford GU1 4LZ (as highway authority) Phillips 66 Limited 7th Floor 200-202 Aldersgate Street Barbican London EC1A 4HD (in respect of subsoil)	None	National Highways Limited Bridge House 1 Walnut Tree Close Guildford GU1 4LZ (as highway authority)	BT Limited 1 Braham Street London E1 8EE (in respect of apparatus)  PD Port Services Limited 17-27 Queens Square Middlesborough TS2 1AH (in respect of rights reserved by a Transfer dated 16th January 2012  VPI Immingham LLP 4th Floor Nova South 160 Victoria Street London SW1E 5LB (in respect of rights grant by Leases dated 23 July 2013 and 29 August 2013
1	1/38	Permanent acquisition of subsurface in approximately 20 square	Network Rail Limited Waterloo General Office	None	Network Rail Limited Waterloo General Office	None



Plans	Plot Ref	Description of Land		Category 1		Category 2
Sheet No.			Owners	Lessees or Tenants	Occupiers	
		metres of embankment and private staircase (west of Rosper Road, South Killingholme)	London SE1 8SW (in respect of subsoil)  North Lincolnshire Borough Council Church Square House 30-40 High Street Scunthorpe DN15 6NL (as highway authority)  Phillips 66 Limited 7th Floor 200-202 Aldersgate Street Barbican London EC1A 4HD (in respect of subsoil to half width)		London SE1 8SW (in respect of subsoil)  North Lincolnshire Borough Council Church Square House 30-40 High Street Scunthorpe DN15 6NL (as highway authority)	
1	1/39	Permanent acquisition of subsurface in approximately 611 square metres of railway track (BRI2 Brocklesby to Immingham Branch), embankment, telecommunication apparatus, hardstanding and hedgerow (west of	Network Rail Limited Waterloo General Office London SE1 8SW	None	Network Rail Limited Waterloo General Office London SE1 8SW	Mobile Broadband Netwo Limited Sixth Floor Thames Tower Station Road Reading RG1 1LX (in respect of apparatus)



Plans	Plot Ref	<b>Description of Land</b>	Category 1			Category 2
Sheet No.			Owners	<b>Lessees or Tenants</b>	Occupiers	
		Rosper Road, South Killingholme)				
1	1/40	Permanent acquisition of subsurface in approximately 43 square metres of public road (Ropser Road) and embankment (South Killingholme)	Network Rail Limited Waterloo General Office London SE1 8SW (in respect of subsoil to half width)  North Lincolnshire Borough Council Church Square House 30-40 High Street Scunthorpe DN15 6NL (as highway authority)  Phillips 66 Limited 7th Floor 200-202 Aldersgate Street Barbican London EC1A 4HD (in respect of subsoil to half width)	None	North Lincolnshire Borough Council Church Square House 30-40 High Street Scunthorpe DN15 6NL (as highway authority)	None
1	1/41	Permanent acquisition of subsurface in approximately 158 square metres of shrubland (north east of Manby	National Highways Limited Bridge House 1 Walnut Tree Close Guildford	None	National Highways Limited Bridge House 1 Walnut Tree Close Guildford	BT Limited 1 Braham Street London E1 8EE (in respect of apparatu



	Part 1: Nam	nes and addresses for servi	ce of each person with	Categories 1 and 2 as	defined in Section 57 of	of the 2008 Act
Plans	Plot Ref	Description of Land		Category 1		Category 2
Sheet No.			Owners	Lessees or Tenants	Occupiers	
		Roundabout, South Killingholme)	GU1 4LZ (as highway authority)  North Lincolnshire Borough Council Church Square House 30-40 High Street Scunthorpe DN15 6NL (as highway authority)  Phillips 66 Limited 7th Floor 200-202 Aldersgate Street Barbican London EC1A 4HD (in respect of subsoil to half width)		GU1 4LZ (as highway authority)  North Lincolnshire Borough Council Church Square House 30-40 High Street Scunthorpe DN15 6NL (as highway authority)	Northern Powergrid Limited Lloyds Court 78 Grey Street Newcastle upon Tyne NE1 6AF (in respect of apparatus)
1	1/42	Permanent acquisition of subsurface in approximately 17 square metres of verges and hedgerow (north east of Manby Roundabout, South Killingholme)	National Highways Limited Bridge House 1 Walnut Tree Close Guildford GU1 4LZ (as highway authority)  North Lincolnshire Borough Council Church Square House 30-40 High Street	None	National Highways Limited Bridge House 1 Walnut Tree Close Guildford GU1 4LZ (as highway authority)	Unknown (in respect of rights reserved by a Conveyance dated 30 November 1957)



Plans	Plot Ref	<b>Description of Land</b>		Category 1		Category 2
Sheet No.			Owners	<b>Lessees or Tenants</b>	Occupiers	
			Scunthorpe DN15 6NL (in respect of subsoil)			
1	1/43	Permanent rights and temporary use of approximately 15117 square metres of scrubland, hardstanding and drain (west of Rosper Road, South Killingholme)	Phillips 66 Limited 7th Floor 200-202 Aldersgate Street Barbican London EC1A 4HD Unknown (in respect of mines and minerals)	None	North East Lindsey Drainage Board Witham House Meadow Lane North Hykeham Lincoln LN6 9GJ (in respect of drain)  Phillips 66 Limited 7th Floor 200-202 Aldersgate Street Barbican London EC1A 4HD	Able Humber Port Services Limited Able House Billingham Reach Industric Estate Haverton Hill Road Billingham Teeside TS23 1PX (in respect of rights reserved by a Deed dated 22 December 2011)  Air Products (BR) Limited Hersham Place Molesey Road Walton on Thames Surrey KT12 4RZ (in respect of rights grante by a Deed dated 20 May 1995)  Prax Downstream UK Limited Harvest House Horizon Business Village 1 Brooklands Road



Plans	Plot Ref	<b>Description of Land</b>		Category 1		
Sheet No.			Owners	Lessees or Tenants	Occupiers	
						Surrey KT13 0TJ (in respect of rights grante by a Deed dated 8 September 1999)
1	1/44	Permanent acquisition of subsurface in approximately 670 square metres of public road (Rosper Road), bridge carrying railway track (BRI2 Brocklesby to Immingham Branch) and verge (South Killingholme)	Network Rail Limited Waterloo General Office London SE1 8SW (in respect of railways tracks and in respect of subsoil)  North Lincolnshire Borough Council Church Square House 30-40 High Street Scunthorpe DN15 6NL (as highway authority)  Phillips 66 Limited 7th Floor 200-202 Aldersgate Street Barbican London EC1A 4HD (in respect of subsoil	None	Network Rail Limited Waterloo General Office London SE1 8SW (in respect of railway tracks and in respect of subsoil)  North Lincolnshire Borough Council Church Square House 30-40 High Street Scunthorpe DN15 6NL (as highway authority)	None



Plans	Plot Ref	<b>Description of Land</b>		Category 1		Category 2
Sheet No.			Owners	Lessees or Tenants	Occupiers	
1	1/45	Permanent acquisition of subsurface in approximately 32 square metres of public road (Humber Road, South Killingholme)	National Highways Limited Bridge House 1 Walnut Tree Close Guildford GU1 4LZ (as highway authority)  North Lincolnshire Borough Council Church Square House 30-40 High Street Scunthorpe DN15 6NL (in respect of subsoil)	None	National Highways Limited Bridge House 1 Walnut Tree Close Guildford GU1 4LZ (as highway authority)	BT Limited 1 Braham Street London E1 8EE (in respect of apparatus)  Unknown (in respect of rights reserved by a Conveyance dated 30 November 1957)
1	1/46	Permanent acquisition of subsurface in approximately 1893 square metres of public road (Rosper Road), shrubland and verge (South Killingholme)	National Highways Limited Bridge House 1 Walnut Tree Close Guildford GU1 4LZ (as highway authority)  Phillips 66 Limited 7th Floor 200-202 Aldersgate Street Barbican London EC1A 4HD (in respect of subsoil)	None	National Highways Limited Bridge House 1 Walnut Tree Close Guildford GU1 4LZ (as highway authority)	BT Limited 1 Braham Street London E1 8EE (in respect of apparatus)  Northern Powergrid Limited Lloyds Court 78 Grey Street Newcastle upon Tyne NE1 6AF (in respect of apparatus)  PD Port Services Limited 17-27 Queens Square Middlesborough



Plans	Plot Ref	<b>Description of Land</b>		Category 1		Category 2
Sheet No.			Owners	Lessees or Tenants	Occupiers	
						TS2 1AH (in respect of rights reserved by a Transfer dated 16th January 2012)  VPI Immingham LLP 4th Floor Nova South 160 Victoria Street London SW1E 5LB (in respect of rights grante by Leases dated 23 July 2013 and 29 August 2013)
1	1/47	Permanent acquisition of subsurface in approximately 26 square metres of verges and hedgerow (east of Humber Road, South Killingholme)	National Highways Limited Bridge House 1 Walnut Tree Close Guildford GU1 4LZ (as highway authority)  North Lincolnshire Borough Council Church Square House 30-40 High Street Scunthorpe DN15 6NL (in respect of subsoil)	None	National Highways Limited Bridge House 1 Walnut Tree Close Guildford GU1 4LZ (as highway authority)  North Lincolnshire Borough Council Church Square House 30-40 High Street Scunthorpe DN15 6NL (in respect of subsoil)	BT Limited 1 Braham Street London E1 8EE (in respect of apparatus) Unknown (in respect of rights reserved by a Conveyance dated 30 November 1957)



Plans	Plot Ref	<b>Description of Land</b>		Category 1		Category 2
Sheet No.			Owners	Lessees or Tenants	Occupiers	
1	1/48	Permanent acquisition of subsurface in approximately 39 square metres of verge (east of Humber Road, South Killingholme)	National Highways Limited Bridge House 1 Walnut Tree Close Guildford GU1 4LZ (as highway authority)  North Lincolnshire Borough Council Church Square House 30-40 High Street Scunthorpe DN15 6NL (in respect of subsoil)	None	National Highways Limited Bridge House 1 Walnut Tree Close Guildford GU1 4LZ (as highway authority)  North Lincolnshire Borough Council Church Square House 30-40 High Street Scunthorpe DN15 6NL (in respect of subsoil)	BT Limited 1 Braham Street London E1 8EE (in respect of apparatus)
1	1/49	Permanent acquisition of subsurface in approximately 70 square metres of verge and hedgerow (east of Humber Road, South Killingholme)	National Highways Limited Bridge House 1 Walnut Tree Close Guildford GU1 4LZ (as highway authority)  North Lincolnshire Borough Council Church Square House 30-40 High Street Scunthorpe DN15 6NL (in respect of subsoil)	None	National Highways Limited Bridge House 1 Walnut Tree Close Guildford GU1 4LZ (as highway authority)	BT Limited 1 Braham Street London E1 8EE (in respect of apparatus)  Northern Powergrid Limited Lloyds Court 78 Grey Street Newcastle upon Tyne NE1 6AF (in respect of apparatus)  Unknown (in respect of rights reserved by a Conveyance dated 30 November 1957)



Plans	Plot Ref	Description of Land		Category 1		Category 2
Sheet No.			Owners	Lessees or Tenants	Occupiers	
1	1/50	Permanent acquisition of subsurface in approximately 2261 square metres of public roads (Ropser Road and Humber Road), private road, scrubland and hedgerow (South Killingholme)	Associated British Ports 25 Bedford Street London WC2E 9ES (in respect of subsoil to half width)  Driver and Vehicle Standards Agency 1 Unity Square Nottingham NG2 1AY (in respect of subsoil to half width)  North Lincolnshire Borough Council Church Square House 30-40 High Street Scunthorpe DN15 6NL (as highway authority)  Phillips 66 Limited 7th Floor 200-202 Aldersgate Street Barbican London EC1A 4HD	None	North Lincolnshire Borough Council Church Square House 30-40 High Street Scunthorpe DN15 6NL (as highway authority)	BT Limited 1 Braham Street London E1 8EE (in respect of apparatus)  Northern Powergrid Limit Lloyds Court 78 Grey Street Newcastle upon Tyne NE1 6AF (in respect of apparatus)



Plans	Plot Ref	Description of Land		Category 1		Category 2
Sheet No.			Owners	Lessees or Tenants	Occupiers	
			(in respect of subsoil to half width)			
1	1/51	Permanent acquisition of subsurface in approximately 1016 square metres of public road (Humber Road), private road and shrubland (South Killingholme)	Associated British Ports 25 Bedford Street London WC2E 9ES (in respect of mines and minerals)  North Lincolnshire Borough Council Church Square House 30-40 High Street Scunthorpe DN15 6NL	None	North Lincolnshire Borough Council Church Square House 30-40 High Street Scunthorpe DN15 6NL	BT Limited 1 Braham Street London E1 8EE (in respect of apparatus)  Northern Powergrid Limited Lloyds Court 78 Grey Street Newcastle upon Tyne NE1 6AF (in respect of apparatus)
1	1/52	Permanent rights and temporary use of approximately 1731 square metres of hedgerow, drain and access splay (west of Rosper Road, South Killingholme)	North Lincolnshire Borough Council Church Square House 30-40 High Street Scunthorpe DN15 6NL	None	North East Lindsey Drainage Board Witham House Meadow Lane North Hykeham Lincoln LN6 9GJ (in respect of drain)  North Lincolnshire Borough Council Church Square House 30-40 High Street Scunthorpe DN15 6NL	BT Limited 1 Braham Street London E1 8EE (in respect of apparatus)  Northern Powergrid Limited Lloyds Court 78 Grey Street Newcastle upon Tyne NE1 6AF (in respect of apparatus)  Unknown



Plans	Plot Ref	nes and addresses for service Description of Land	por out with	Category 1		Category 2
Sheet No.			Owners	Lessees or Tenants	Occupiers	category 2
						(in respect of drainage rights dated 16 November 2006)
						Unknown (in respect of gas rights dated 16 November 2006)
						Unknown (in respect of electricity rights dated 16 November 2006)
						Unknown (in respect of water rights dated 16 November 2006)
1	1/53	Permanent acquisition of subsurface in approximately 7206 square metres of public road (Rosper Road), private road, shrubland and verge (South Killingholme)	North Lincolnshire Borough Council Church Square House 30-40 High Street Scunthorpe DN15 6NL (as highway authority) Phillips 66 Limited 7th Floor 200-202 Aldersgate	None	North Lincolnshire Borough Council Church Square House 30-40 High Street Scunthorpe DN15 6NL (as highway authority)	Able Humber Port Services Limited Able House Billingham Reach Industrial Estate Haverton Hill Road Billingham Teeside TS23 1PX (in respect of rights reserved by a Deed dated
			Street Barbican London EC1A 4HD			22 December 2011)



Plans	Plot Ref	Description of Land		Category 1		Category 2
Sheet No.			Owners	Lessees or Tenants	Occupiers	
			(in respect of subsoil)  Unknown (in respect of mines and minerals)			Air Products (BR) Limited Hersham Place Molesey Road Walton on Thames Surrey KT12 4RZ (in respect of rights granted by a Deed dated 20 May 1995 and in respect of rights granted by a Deed of Easement dated 12 July 2022)  Northern Powergrid Limited Lloyds Court 78 Grey Street Newcastle upon Tyne NE1 6AF (in respect of apparatus)
1	1/54	Permanent acquisition of subsurface in approximately 2927 square metres of railway track (BRI2 Brocklesby to Immingham Branch), embankment, hedgerow and shrubland (east of Rosper Road, South Killingholme)	Network Rail Limited Waterloo General Office London SE1 8SW	None	Network Rail Limited Waterloo General Office London SE1 8SW	Northern Powergrid Limited Lloyds Court 78 Grey Street Newcastle upon Tyne NE1 6AF (in respect of apparatus)
1	1/55	Permanent rights and temporary use of	North East Lindsey Drainage Board	None	North Lincolnshire Borough Council	BT Limited 1 Braham Street



Plans	Plot Ref	Description of Land		Category 1		Category 2
Sheet No.			Owners	Lessees or Tenants	Occupiers	
		approximately 3294 square metres of public road (Rosper Road), verge and hedgerow (South Killingholme)	Witham House Meadow Lane North Hykeham Lincoln LN6 9GJ (in respect of subsoil to half width)  North Lincolnshire Borough Council Church Square House 30-40 High Street Scunthorpe DN15 6NL (as highway authority)		Church Square House 30-40 High Street Scunthorpe DN15 6NL (as highway authority)	London E1 8EE (in respect of apparatus)  Northern Powergrid Limit Lloyds Court 78 Grey Street Newcastle upon Tyne NE1 6AF (in respect of apparatus)
1	1/56	Permanent rights and temporary use of approximately 275 square metres of hedgerow, verge and drain (east of Rosper Road, South Killingholme)	North East Lindsey Drainage Board Witham House Meadow Lane North Hykeham Lincoln LN6 9GJ	None	North East Lindsey Drainage Board Witham House Meadow Lane North Hykeham Lincoln LN6 9GJ	Environment Agency Horizon House Deanery Road Bristol BS1 5AH (in respect of rights reserved by a Transfer dated 7 May 2015)  Northern Powergrid Limite Lloyds Court 78 Grey Street Newcastle upon Tyne NE1 6AF (in respect of apparatus)



Plans	Plot Ref	Description of Land	or caon person with	Category 1	definited in Oction 37	Category 2
Sheet No.		i i	Owners	Lessees or Tenants	Occupiers	Category 2
1	1/57	Permanent acquisition of approximately 4152 square metres of shrubland and hedgerow (west of Rosper Road, South Killingholme)	Phillips 66 Limited 7th Floor 200-202 Aldersgate Street Barbican London EC1A 4HD Unknown (in respect of mines and minerals)	None	Phillips 66 Limited 7th Floor 200-202 Aldersgate Street Barbican London EC1A 4HD	Able Humber Port Services Limited Able House Billingham Reach Industrial Estate Haverton Hill Road Billingham Teeside TS23 1PX (in respect of rights reserved by a Deed dated 22 December 2011)  Air Products (BR) Limited Hersham Place Molesey Road Walton on Thames Surrey KT12 4RZ (in respect of rights granted by a Deed dated 20 May 1995)
1	1/58	Permanent acquisition of subsurface in approximately 30 square metres of electricity substation and hedgerow (north of Humber Road, South Killingholme)	Phillips 66 Limited 7th Floor 200-202 Aldersgate Street Barbican London EC1A 4HD	Northern Powergrid (Yorkshire) Plc Lloyds Court 78 Grey Street Newcastle upon Tyne NE1 6AF	Northern Powergrid (Yorkshire) Plc Lloyds Court 78 Grey Street Newcastle upon Tyne NE1 6AF	PD Port Services Limited 17-27 Queens Square Middlesborough TS2 1AH (in respect of positive covenants contained in a Transfer dated 16th January 2012)



Plans	Plot Ref	Description of Land		Category 1		Category 2
Sheet No.			Owners	<b>Lessees or Tenants</b>	Occupiers	
						VPI Immingham LLP 4th Floor Nova South 160 Victoria Street London SW1E 5LB (in respect of rights grante by Leases dated 23 July 2013 and 29 August 2013
1	1/59	Permanent acquisition of approximately 6792 square metres of shrubland and private access track (west of Rosper Road, South Killingholme)	Phillips 66 Limited 7th Floor 200-202 Aldersgate Street Barbican London EC1A 4HD Unknown (in respect of mines and minerals)	None	Phillips 66 Limited 7th Floor 200-202 Aldersgate Street Barbican London EC1A 4HD	Able Humber Port Services Limited Able House Billingham Reach Industria Estate Haverton Hill Road Billingham Teeside TS23 1PX (in respect of rights reserved by a Deed dated 22 December 2011)  Air Products (BR) Limited Hersham Place Molesey Road Walton on Thames Surrey KT12 4RZ (in respect of rights grante by a Deed dated 20 May



Plans	Plot Ref	Description of Land		Category 1		Category 2
Sheet No.			Owners	Lessees or Tenants	Occupiers	
						Northern Powergrid Limited Lloyds Court 78 Grey Street Newcastle upon Tyne NE1 6AF (in respect of apparatus)
1	1/60	Permanent acquisition of subsurface in approximately 5 square metres of shrubland (south of Humber Road, South Killingholme)	Associated British Ports 25 Bedford Street London WC2E 9ES (in respect of subsoil to half width)  Driver and Vehicle Standards Agency 1 Unity Square Nottingham NG2 1AY (in respect of subsoil to half width)  National Highways Limited Bridge House 1 Walnut Tree Close Guildford GU1 4LZ (as highway authority)	None	National Highways Limited Bridge House 1 Walnut Tree Close Guildford GU1 4LZ (as highway authority)  North Lincolnshire Borough Council Church Square House 30-40 High Street Scunthorpe DN15 6NL (as highway authority)	Northern Powergrid Limited Lloyds Court 78 Grey Street Newcastle upon Tyne NE1 6AF (in respect of apparatus)



Plans	Plot Ref	Description of Land		Category 1		Category 2
Sheet No.			Owners	Lessees or Tenants	Occupiers	
			North Lincolnshire Borough Council Church Square House 30-40 High Street Scunthorpe DN15 6NL (as highway authority)			
	1/61	Permanent acquisition of subsurface in approximately 1216 square metres of hedgerow and shrubland (north of Manby Road, A1173, South Killingholme)	Associated British Ports 25 Bedford Street London WC2E 9ES (in respect of subsoil to half width)  North Lincolnshire Borough Council Church Square House 30-40 High Street Scunthorpe DN15 6NL (as highway authority)	None	North Lincolnshire Borough Council Church Square House 30-40 High Street Scunthorpe DN15 6NL (as highway authority)	BT Limited 1 Braham Street London E1 8EE (in respect of apparatus) Northern Powergrid Limit Lloyds Court 78 Grey Street Newcastle upon Tyne NE1 6AF (in respect of apparatus) Air Products (BR) Limited Hersham Place Molesey Road Walton on Thames Surrey KT12 4RZ (in respect of rights gran by a License dated 12 Ju 2022)



Plans	Plot Ref	Description of Land		Category 1		Category 2
Sheet No.			Owners	Lessees or Tenants	Occupiers	
1	1/62	Permanent rights and temporary use of approximately 3694 square metres of public road (Rosper Road) shrubland and verge (South Killingholme)	North Lincolnshire Borough Council Church Square House 30-40 High Street Scunthorpe DN15 6NL (as highway authority)  Phillips 66 Limited 7th Floor 200-202 Aldersgate Street Barbican London EC1A 4HD (in respect of subsoil)  Unknown (in respect of mines and minerals)	None	North Lincolnshire Borough Council Church Square House 30-40 High Street Scunthorpe DN15 6NL (as highway authority)	Able Humber Port Services Limited Able House Billingham Reach Industrial Estate Haverton Hill Road Billingham Teeside TS23 1PX (in respect of rights reserved by a Deed dated 22 December 2011)  Air Products (BR) Limited Hersham Place Molesey Road Walton on Thames Surrey KT12 4RZ (in respect of rights granted by a Deed dated 20 May 1995)
1	1/63	Permanent rights and temporary use of approximately 90 square metres of public road (Rosper Road), verge and access splay (South Killingholme)	North Lincolnshire Borough Council Church Square House 30-40 High Street Scunthorpe DN15 6NL (as highway authority)	None	North Lincolnshire Borough Council Church Square House 30-40 High Street Scunthorpe DN15 6NL (as highway authority)	BT Limited 1 Braham Street London E1 8EE (in respect of apparatus)



Plans	Plot Ref	<b>Description of Land</b>		Category 1		Category 2
Sheet No.			Owners	Lessees or Tenants	Occupiers	
			Phillips 66 Limited 7th Floor 200-202 Aldersgate Street Barbican London EC1A 4HD (in respect of subsoil)			Northern Powergrid Limited Lloyds Court 78 Grey Street Newcastle upon Tyne NE1 6AF (in respect of apparatus)
1	1/64	Permanent acquisition of subsurface in approximately 58 square metres of verge and hedgerow (north of Manby Road, A1173, South Killingholme)	North Lincolnshire Borough Council Church Square House 30-40 High Street Scunthorpe DN15 6NL	None	North Lincolnshire Borough Council Church Square House 30-40 High Street Scunthorpe DN15 6NL	Northern Powergrid Limited Lloyds Court 78 Grey Street Newcastle upon Tyne NE1 6AF (in respect of apparatus) Unknown (in respect of rights reserved by a Conveyance dated 30 November 1957)
1	1/65	Permanent rights and temporary use of approximately 43 square metres of hedgerow (east of Rosper Road, South Killingholme)	North East Lindsey Drainage Board Witham House Meadow Lane North Hykeham Lincoln LN6 9GJ	None	North East Lindsey Drainage Board Witham House Meadow Lane North Hykeham Lincoln LN6 9GJ	Environment Agency Horizon House Deanery Road Bristol BS1 5AH (in respect of rights reserved by a Transfer dated 7 May 2015)



Plans	Plot Ref	<b>Description of Land</b>		Category 2		
Sheet No.			Owners	Lessees or Tenants	Occupiers	
						Northern Powergrid Limit Lloyds Court 78 Grey Street Newcastle upon Tyne NE1 6AF (in respect of apparatus)
1	1/66	Permanent rights and temporary use of approximately 192 square metres of public road (Rosper Road) and verge (South Killingholme)	North Lincolnshire Borough Council Church Square House 30-40 High Street Scunthorpe DN15 6NL	None	North Lincolnshire Borough Council Church Square House 30-40 High Street Scunthorpe DN15 6NL	BT Limited 1 Braham Street London E1 8EE (in respect of apparatus)  Unknown (in respect of drainage rights dated 16 November 2006)  Unknown (in respect of gas rights dated 16 November 2006)  Unknown (in respect of electricity rights dated 16 November 2006)  Unknown (in respect of electricity rights dated 16 November 2006)  Unknown (in respect of water rights dated 16 November 2006)



	Part 1: Nan	nes and addresses for servi	ce of each person wit	h Categories 1 and 2 as	defined in Section 57	of the 2008 Act
Plans	Plot Ref	<b>Description of Land</b>		Category 1		Category 2
Sheet No.			Owners	Lessees or Tenants	Occupiers	
1	1/67	Permanent acquisition of subsurface in approximately 14379 square metres of private road, shrubland, hardstanding and hedgerow (north of Manby Road, A1173, South Killingholme)	Driver and Vehicle Standards Agency 1 Unity Square Nottingham NG2 1AY	None	Driver and Vehicle Standards Agency 1 Unity Square Nottingham NG2 1AY	BT Limited 1 Braham Street London E1 8EE (in respect of apparatus)  Northern Powergrid Limited Lloyds Court 78 Grey Street Newcastle upon Tyne NE1 6AF (in respect of apparatus)  Air Products (BR) Limited Hersham Place Molesey Road Walton on Thames Surrey KT12 4RZ (in respect of rights granted by a License dated 12 July 2022)
1	1/68	Permanent acquisition of subsurface in approximately 37 square metres of hedgerow and drain (west of Manby Road, A1173, South Killingholme)	Phillips 66 Limited 7th Floor 200-202 Aldersgate Street Barbican London EC1A 4HD	None	Phillips 66 Limited 7th Floor 200-202 Aldersgate Street Barbican London EC1A 4HD	VPI Immingham LLP 4th Floor Nova South 160 Victoria Street London SW1E 5LB (in respect of rights granted by Leases dated 23 July 2013 and 29 August 2013)



Plans	Plot Ref	<b>Description of Land</b>		Category 2		
Sheet No.			Owners	Lessees or Tenants	Occupiers	
						Air Products (BR) Limited Hersham Place Molesey Road Walton on Thames Surrey KT12 4RZ (in respect of rights grante by a License dated 12 July 2022)
1	1/69	Permanent acquisition of subsurface in approximately 3 square metres of hedgerow and overground pipeline (west of Manby Road, A1173, South Killingholme)	Phillips 66 Limited 7th Floor 200-202 Aldersgate Street Barbican London EC1A 4HD	None	Phillips 66 Limited 7th Floor 200-202 Aldersgate Street Barbican London EC1A 4HD	VPI Immingham LLP 4th Floor Nova South 160 Victoria Street London SW1E 5LB (in respect of rights grante by Leases dated 23 July 2013 and 29 August 2013)  Air Products (BR) Limited Hersham Place Molesey Road Walton on Thames Surrey KT12 4RZ (in respect of rights grante by a License dated 12 July 2022)



Plans	Plot Ref	<b>Description of Land</b>			Category 2	
Sheet No.			Owners	Lessees or Tenants	Occupiers	
1	1/70	Permanent acquisition of subsurface in approximately 1 square metres of hedgerow and overground pipeline (west of Manby Road, A1173, South Killingholme)	Phillips 66 Limited 7th Floor 200-202 Aldersgate Street Barbican London EC1A 4HD	None	Phillips 66 Limited 7th Floor 200-202 Aldersgate Street Barbican London EC1A 4HD	Air Products (BR) Limited Hersham Place Molesey Road Walton on Thames Surrey KT12 4RZ (in respect of rights granted by a Deed dated 20 May 1995)
1	1/71	Permanent acquisition of subsurface in approximately 3500 square metres of hardstanding and hedgerow (north of Manby Road, A1173, South Killingholme)	Driver and Vehicle Standards Agency 1 Unity Square Nottingham NG2 1AY	None	Driver and Vehicle Standards Agency 1 Unity Square Nottingham NG2 1AY	BT Limited 1 Braham Street London E1 8EE (in respect of apparatus)  Air Products (BR) Limited Hersham Place Molesey Road Walton on Thames Surrey KT12 4RZ (in respect of rights granted by a License dated 12 July 2022)
1	1/72	Permanent acquisition of subsurface in approximately 4847 square metres of public road (Manby Road, A1173),	North Lincolnshire Borough Council Church Square House 30-40 High Street Scunthorpe DN15 6NL	None	North Lincolnshire Borough Council Church Square House 30-40 High Street Scunthorpe DN15 6NL	BT Limited 1 Braham Street London E1 8EE (in respect of apparatus)



	Part 1: Nan	nes and addresses for service	ce of each person with	Categories 1 and 2 as	defined in Section 57	of the 2008 Act
Plans	Plot Ref	<b>Description of Land</b>		Category 1		Category 2
Sheet No.			Owners	Lessees or Tenants	Occupiers	
		verge and hedgerow (South Killingholme)				Northern Powergrid Limited Lloyds Court 78 Grey Street Newcastle upon Tyne NE1 6AF (in respect of apparatus)  Unknown (in respect of rights reserved by a Conveyance dated 30 November 1957)  Air Products (BR) Limited Hersham Place Molesey Road Walton on Thames Surrey KT12 4RZ (in respect of rights granted by a License dated 12 July 2022)
1	1/73	Permanent acquisition of subsurface in approximately 7884 square metres of public road (Manby Road, A1173), verge, private road and drain (South Killingholme)	Associated British Ports 25 Bedford Street London WC2E 9ES (in respect of subsoil to half width)  Calor Gas Limited Athena House Athena Drive	None	North East Lindsey Drainage Board Witham House Meadow Lane North Hykeham Lincoln LN6 9GJ (in respect of drain)  North Lincolnshire Borough Council	BT Limited 1 Braham Street London E1 8EE (in respect of apparatus)  Northern Powergrid Limited Lloyds Court 78 Grey Street Newcastle upon Tyne NE1 6AF



Plans	Plot Ref	<b>Description of Land</b>		Category 2		
Sheet No.			Owners	Lessees or Tenants	Occupiers	
			Tachbrook Park Warwick CV34 6RL (in respect of subsoil to half width)  North Lincolnshire Borough Council Church Square House 30-40 High Street Scunthorpe DN15 6NL (as highway authority)		Church Square House 30-40 High Street Scunthorpe DN15 6NL (as highway authority)	(in respect of apparatus)  Air Products (BR) Limited Hersham Place Molesey Road Walton on Thames Surrey KT12 4RZ (in respect of rights grante by a License dated 12 Jul 2022)
1	1/74	Permanent acquisition of subsurface in approximately 55091 square metres of shrubland, hardstanding, overground pipelines, verge, private road and drain (north of Manby Road, A1173, South Killingholme)	Associated British Ports 25 Bedford Street London WC2E 9ES	None	Associated British Ports 25 Bedford Street London WC2E 9ES  North East Lindsey Drainage Board Witham House Meadow Lane North Hykeham Lincoln LN6 9GJ (in respect of drain)	Air Products (BR) Limited Hersham Place Molesey Road Walton on Thames Surrey KT12 4RZ (in respect of rights grante by a Deed dated 21 Augu 1995 and in respect of rights granted by a Licens dated 12 July 2022)  BT Limited 1 Braham Street London E1 8EE (in respect of apparatus)



Plans	Plot Ref	Description of Land		Categories 1 and 2 as  Category 1		Category 2
Sheet No.			Owners	Lessees or Tenants	Occupiers	,
						Northern Powergrid (Yorkshire) Plc Lloyds Court 78 Grey Street Newcastle upon Tyne NE1 6AF (in respect of rights granted by a Deed dated 24 October 1966)  Northern Powergrid Limited Lloyds Court 78 Grey Street Newcastle upon Tyne NE1 6AF (in respect of apparatus)  Openreach Limited Kelvin House 123 Judd Street WC1H 9NP (in respect of apparatus)
1	1/75	Permanent acquisition of subsurface in approximately 3223 square metres of agricultural land (south west of Manby Road, A1173, South Killingholme)	Tennants Consolidated Limited 35 Queen Anne Street London W1G 9HZ	Manby Farms Limited Thorganby Hall Thorganby Grimsby DN37 0SR	Manby Farms Limited Thorganby Hall Thorganby Grimsby DN37 0SR	BT Limited 1 Braham Street London E1 8EE (in respect of apparatus)



Plans	Plans Plot Ref De Sheet No.	<b>Description of Land</b>		Category 2		
Sheet No.			Owners	Lessees or Tenants	Occupiers	
						Unknown (in respect of rights reserved by a Deed dated 31 May 1965)
1	1/76	Permanent acquisition of subsurface in approximately 553 square metres of agricultural land and hedgerow (south west of Manby Road, A1173, South Killingholme)	Tennants Consolidated Limited 35 Queen Anne Street London W1G 9HZ	Manby Farms Limited Thorganby Hall Thorganby Grimsby DN37 0SR	Manby Farms Limited Thorganby Hall Thorganby Grimsby DN37 0SR	BT Limited 1 Braham Street London E1 8EE (in respect of apparatus)  Unknown (in respect of rights reserved by a Deed dated 31 May 1965)
1	1/77	Permanent acquisition of subsurface in approximately 2011 square metres of public road (Manby Road, A1173), verge and hedgerow (South Killingholme)	North East Lincolnshire Borough Council Municipal Offices Town Hall Square Grimsby Lincolnshire DN31 1HU	None	North East Lincolnshire Borough Council Municipal Offices Town Hall Square Grimsby Lincolnshire DN31 1HU	BT Limited 1 Braham Street London E1 8EE (in respect of apparatus)  Northern Powergrid Limited Lloyds Court 78 Grey Street Newcastle upon Tyne NE1 6AF (in respect of apparatus)



	Part 1: Nan	nes and addresses for servi	ce of each person with	Categories 1 and 2 as	defined in Section 57	of the 2008 Act
Plans	Plot Ref	<b>Description of Land</b>		Category 1		Category 2
Sheet No.			Owners	<b>Lessees or Tenants</b>	Occupiers	
1	1/78	Permanent acquisition of subsurface in approximately 1011 square metres of public road (Manby Road, A1173) and verge (South Killingholme)	Associated British Ports 25 Bedford Street London WC2E 9ES (in respect of subsoil to half width) North East	None	North East Lincolnshire Borough Council Municipal Offices Town Hall Square Grimsby Lincolnshire DN31 1HU (as highway authority)	Tennants Consolidated Limited 35 Queen Anne Street London W1G 9HZ (in respect of rights reserved by a Conveyance dated 5 April 1967)  Northern Powergrid Limited Lloyds Court 78 Grey Street Newcastle upon Tyne NE1 6AF (in respect of apparatus)
1	1/79	Permanent acquisition of subsurface in approximately 782 square	Lincolnshire Borough Council Municipal Offices Town Hall Square Grimsby Lincolnshire DN31 1HU (as highway authority)  Associated British Ports 25 Bedford Street	None	Associated British Ports 25 Bedford Street	Air Products (BR) Limited Hersham Place Molesey Road
		metres of shrubland, verge and access splay (north of	London WC2E 9ES		London WC2E 9ES	Walton on Thames Surrey



Sheet No.  Manby Road, A South Killinghold	Category 1  Lessees or Tenants	Occupiers	KT12 4RZ (in respect of rights grante by a Deed dated 21 Augus 1995)  BT Limited 1 Braham Street London E1 8EE
			(in respect of rights grante by a Deed dated 21 Augus 1995)  BT Limited 1 Braham Street London
			(in respect of apparatus)  Northern Powergrid (Yorkshire) Plc Lloyds Court 78 Grey Street Newcastle upon Tyne NE1 6AF (in respect of rights grante by a Deed dated 24 October 1966)  Northern Powergrid Limite Lloyds Court 78 Grey Street Newcastle upon Tyne
			NE1 6AF (in respect of apparatus)  Openreach Limited Kelvin House 123 Judd Street



Plans	Plot Ref	<b>Description of Land</b>			Category 2	
Sheet No.			Owners	Lessees or Tenants	Occupiers	
2	2/1	Permanent acquisition of subsurface in approximately 15962 square metres of agricultural land (north of Mill Lane, Immingham)	Sir Francis George Windham Brooke The Estate Office Brocklesby Park Grimsby DN41 8PN (as trustee for the 7th Will Trust - George Pelham Fund)  The Right Honourable Charles John Pelham Eighth Earl of Yarborough The Estate Office Brocklesby Park Grimsby DN41 8PN (as trustee for the 7th Will Trust - George Pelham Fund)  The Right Honourable Kenneth Peter Lyle Earl of Inchcape The Estate Office Brocklesby Park Grimsby DN41 8PN (as trustee for the 7th Will Trust - George Pelham Fund)  (as trustee for the 7th Will Trust - George Pelham Fund)	Richard Larder Hollies Farm South Street Grimsby South Humberside DN41 8HE	Richard Larder Hollies Farm South Street Grimsby South Humberside DN41 8HE	Anglian Water Services Limited Lancaster House Lancaster Way Ermine Business Park Huntingdon Cambridgeshire PE29 6XU (in respect of rights granted by Deed dated 9 March 1977)  Crude Oil Terminals (Humber) Limited 7th Floor 200-202 Aldersgate Street London EC1A 4HD (trading as Phillips 66 Limited) (in respect of rights granted by a Deed dated 3 April 1969)  National Gas Transmission plc National Grid House Warwick Technology Park Gallows Hill Warwick CV34 6DA (in respect of rights granted by Deeds dated 4



Plans	Plot Ref	<b>Description of Land</b>		Category 1		Category 2
Sheet No.			Owners	Lessees or Tenants	Occupiers	
			Owners	Lessees or Tenants	Occupiers	September 1972 and 14 November 2011)  National Highways Limited Bridge House 1 Walnut Tree Close Guildford GU1 4LZ (in respect of rights granted by a Conveyance dated 10 December 1985)  Unknown (in respect of rights
						reserved by a Conveyance dated 5 April 1961)  Unknown (in respect of rights grante by a Transfer dated 4 February 2003)  Unknown (in respect of rights grante by a Deed dated 23 September 1985)  Phillips 66 Limited 7th Floor 200-202 Aldersgate Street Barbican



Plans	Plot Ref	<b>Description of Land</b>		Category 1		Category 2
Sheet No.			Owners	Lessees or Tenants	Occupiers	
						EC1A 4HD (in respect of apparatus)
2	2/2	Permanent acquisition of subsurface in approximately 15146 square metres of agricultural land, public footpath (No.13), drain and hedgerow (north of Mill Lane, Immingham)	Sir Francis George Windham Brooke The Estate Office Brocklesby Park Grimsby DN41 8PN (as trustee for the 7th Will Trust - George Pelham Fund)  The Right Honourable Charles John Pelham Eighth Earl of Yarborough The Estate Office Brocklesby Park Grimsby DN41 8PN (as trustee for the 7th Will Trust - George Pelham Fund)  The Right Honourable Kenneth Peter Lyle Earl of Inchcape The Estate Office Brocklesby Park Grimsby DN41 8PN	Richard Larder Hollies Farm South Street Grimsby South Humberside DN41 8HE	North East Lincolnshire Borough Council Municipal Offices Town Hall Square Grimsby Lincolnshire DN31 1HU (in respect of public footpaths No.13)  North East Lindsey Drainage Board Witham House Meadow Lane North Hykeham Lincoln LN6 9GJ (in respect of drain)  Richard Larder Hollies Farm South Street Grimsby South Humberside DN41 8HE	Anglian Water Services Limited Lancaster House Lancaster Way Ermine Business Park Huntingdon Cambridgeshire PE29 6XU (in respect of rights granted by Deed dated 9 March 1977)  Crude Oil Terminals (Humber) Limited 7th Floor 200-202 Aldersgate Street London EC1A 4HD (trading as Phillips 66 Limited) (in respect of rights granted by a Deed dated 3 April 1969)  National Gas Transmission plc National Grid House Warwick Technology Park Gallows Hill Warwick



Plans	Plot Ref	<b>Description of Land</b>		Category 1		Category 2
Sheet No.			Owners	Lessees or Tenants	Occupiers	
Sheet No.			(as trustee for the 7th Will Trust - George Pelham Fund)		Occupiers	CV34 6DA (in respect of rights granted by Deeds dated 4 September 1972 and 14 November 2011)  National Highways Limited Bridge House 1 Walnut Tree Close Guildford GU1 4LZ (in respect of rights granted by a Conveyance dated 10 December 1985)  Unknown (in respect of rights reserved by a Conveyance dated 5 April 1961)  Unknown (in respect of rights granted by a Transfer dated 4 February 2003)  Unknown (in respect of rights granted by a Transfer dated 4 February 2003)
						by a Deed dated 23 September 1985)
						Phillips 66 Limited 7th Floor



Plans	Plot Ref	<b>Description of Land</b>		Category 1		Category 2
Sheet No.			Owners	Lessees or Tenants	Occupiers	
						Barbican London EC1A 4HD (in respect of apparatus)
2	2/3	Permanent acquisition of subsurface in approximately 7904 square metres of agricultural land (north of Mill Lane, Immingham)	Sir Francis George Windham Brooke The Estate Office Brocklesby Park Grimsby DN41 8PN (as trustee for the 7th Will Trust - George Pelham Fund)  The Right Honourable Charles John Pelham Eighth Earl of Yarborough The Estate Office Brocklesby Park Grimsby DN41 8PN (as trustee for the 7th Will Trust - George Pelham Fund)  The Right Honourable Kenneth Peter Lyle Earl of Inchcape	Richard Larder Hollies Farm South Street Grimsby South Humberside DN41 8HE	Richard Larder Hollies Farm South Street Grimsby South Humberside DN41 8HE	Anglian Water Services Limited Lancaster House Lancaster Way Ermine Business Park Huntingdon Cambridgeshire PE29 6XU (in respect of rights grante by Deed dated 9 March 1977)  Crude Oil Terminals (Humber) Limited 7th Floor 200-202 Aldersgate Street London EC1A 4HD (trading as Phillips 66 Limited) (in respect of rights grante by a Deed dated 3 April 1969)  National Gas Transmissio



Plans	Part 1: Nan Plot Ref	Description of Land		_	Category 1	
Sheet No.			Owners	Lessees or Tenants	Occupiers	Category 2
			Brocklesby Park Grimsby DN41 8PN (as trustee for the 7th Will Trust - George Pelham Fund)			National Grid House Warwick Technology Park Gallows Hill Warwick CV34 6DA (in respect of rights granted by Deeds dated 4 September 1972 and 14 November 2011)  National Highways Limited Bridge House 1 Walnut Tree Close Guildford GU1 4LZ (in respect of rights granted by a Conveyance dated 10 December 1985)  Unknown (in respect of rights reserved by a Conveyance dated 5 April 1961)  Unknown (in respect of rights granted by a Transfer dated 4 February 2003)  Unknown (in respect of rights granted by a Deed dated 23



Plans Sheet No.	Plot Ref	Description of Land	ce of each person with	Category 1		Category 2
Sneet No.			Owners	Lessees or Tenants	Occupiers	
2	2/4	Permanent acquisition of subsurface in approximately 653 square metres of agricultural land and underground pipeline (north of Mill Lane, Immingham)	Sir Francis George Windham Brooke The Estate Office Brocklesby Park Grimsby DN41 8PN (as trustee for the 7th Will Trust - George Pelham Fund)  The Right Honourable Charles John Pelham Eighth Earl of Yarborough The Estate Office Brocklesby Park Grimsby DN41 8PN (as trustee for the 7th Will Trust - George Pelham Fund)  The Right Honourable Kenneth Peter Lyle Earl of Inchcape The Estate Office Brocklesby Park Grimsby DN41 8PN	Prax Downstream UK Limited Harvest House Horizon Business Village 1 Brooklands Road Weybridge Surrey KT13 0TJ (in respect of subsoil) Richard Larder Hollies Farm South Street Grimsby South Humberside DN41 8HE	Prax Downstream UK Limited Harvest House Horizon Business Village 1 Brooklands Road Weybridge Surrey KT13 0TJ (in respect of subsoil) Richard Larder Hollies Farm South Street Grimsby South Humberside DN41 8HE	Anglian Water Services Limited Lancaster House Lancaster Way Ermine Business Park Huntingdon Cambridgeshire PE29 6XU (in respect of rights granted by Deeds dated 5 October 1962 and 9 March 1977)  Crude Oil Terminals (Humber) Limited 7th Floor 200-202 Aldersgate Street London EC1A 4HD (in respect of rights granted by a Deed dated 3 April 1969)  Phillips 66 Limited 7th Floor 200-202 Aldersgate Street Barbican London EC1A 4HD (in respect of rights granted by a Deed dated 23 July 1971)



Plans	Plot Ref	Description of Land		Category 1		Category 2
Sheet No.			Owners	Lessees or Tenants	Occupiers	
			(as trustee for the 7th Will Trust - George Pelham Fund)			
2	2/5	Permanent acquisition of subsurface in approximately 3167 square metres of agricultural land and woodland (north of Mill Lane, Immingham)	Sir Francis George Windham Brooke The Estate Office Brocklesby Park Grimsby DN41 8PN (as trustee for the 7th Will Trust - George Pelham Fund)  The Right Honourable Charles John Pelham Eighth Earl of Yarborough The Estate Office Brocklesby Park Grimsby DN41 8PN (as trustee for the 7th Will Trust - George Pelham Fund)  The Right Honourable Kenneth Peter Lyle Earl of Inchcape The Estate Office Brocklesby Park Grimsby	Richard Larder Hollies Farm South Street Grimsby South Humberside DN41 8HE	Richard Larder Hollies Farm South Street Grimsby South Humberside DN41 8HE	Anglian Water Services Limited Lancaster House Lancaster Way Ermine Business Park Huntingdon Cambridgeshire PE29 6XU (in respect of rights grante by Deed dated 9 March 1977)  Crude Oil Terminals (Humber) Limited 7th Floor 200-202 Aldersgate Street London EC1A 4HD (trading as Phillips 66 Limited) (in respect of rights grante by a Deed dated 3 April 1969)  National Gas Transmissio plc National Grid House Warwick Technology Park



Plans	Plot Ref	<b>Description of Land</b>		Category 1		Category 2
Sheet No.			Owners	Lessees or Tenants	Occupiers	
			(as trustee for the 7th Will Trust - George Pelham Fund)			Warwick CV34 6DA (in respect of rights grante by Deeds dated 8 Februar 1965, 4 September 1972, 6 May 1980 and 14 November 2011)  National Highways Limited Bridge House 1 Walnut Tree Close Guildford GU1 4LZ (in respect of rights grante by a Conveyance dated 10 December 1985)  Unknown (in respect of rights reserved by a Conveyance dated 5 April 1961)  Unknown (in respect of rights grante by a Transfer dated 4 February 2003)  Unknown (in respect of rights grante by a Deed dated 23 September 1985)



Plans	Plot Ref	Description of Land		Category 1		Category 2
Sheet No.			Owners	Lessees or Tenants	Occupiers	
2	2/6	Permanent acquisition of subsurface in approximately 13927 square metres of woodland, access track, public footpath (No.13) and drain (north of Mill Lane, Immingham)	Phillips 66 Limited 7th Floor 200-202 Aldersgate Street Barbican London EC1A 4HD	None	North East Lincolnshire Borough Council Municipal Offices Town Hall Square Grimsby Lincolnshire DN31 1HU (in respect of public footpath No.13)  North East Lindsey Drainage Board Witham House Meadow Lane North Hykeham Lincoln LN6 9GJ (in respect of drain)  Phillips 66 Limited 7th Floor 200-202 Aldersgate Street Barbican London EC1A 4HD	None
2	2/7	Permanent acquisition of subsurface in approximately 2913 square metres of woodland and public footpath (No.13)	Phillips 66 Limited 7th Floor 200-202 Aldersgate Street Barbican	None	North East Lincolnshire Borough Council Municipal Offices Town Hall Square	None



Plans	Plot Ref	nes and addresses for service Description of Land		Category 1		Category 2
Sheet No.			Owners	Lessees or Tenants	Occupiers	
		(north of Mill Lane, Immingham)	London EC1A 4HD		Grimsby Lincolnshire DN31 1HU (in respect of public footpath No.13)  Phillips 66 Limited 7th Floor 200-202 Aldersgate Street Barbican London EC1A 4HD	
2	2/8	Permanent acquisition of subsurface in approximately 152 square metres of woodland and drain (north of Mill Lane, Immingham)	Phillips 66 Limited 7th Floor 200-202 Aldersgate Street Barbican London EC1A 4HD (as riparian owner)	None	Phillips 66 Limited 7th Floor 200-202 Aldersgate Street Barbican London EC1A 4HD (as riparian owner)	None
2	2/9	Permanent acquisition of subsurface in approximately 364 square metres of woodland, public footpath (No.13) and underground pipeline (north of Mill Lane, Immingham)	Phillips 66 Limited 7th Floor 200-202 Aldersgate Street Barbican London EC1A 4HD	Prax Downstream UK Limited Harvest House Horizon Business Village 1 Brooklands Road Weybridge Surrey KT13 0TJ (in respect of subsoil)	North East Lincolnshire Borough Council Municipal Offices Town Hall Square Grimsby Lincolnshire DN31 1HU (in respect of public footpath No.13)	None



Plans	Plot Ref	<b>Description of Land</b>		Category 1		Category 2
Sheet No.			Owners	Lessees or Tenants	Occupiers	
					Phillips 66 Limited 7th Floor 200-202 Aldersgate Street Barbican London EC1A 4HD  Prax Downstream UK Limited Harvest House Horizon Business Village 1 Brooklands Road Weybridge Surrey KT13 0TJ (in respect of subsoil)	
2	2/10	Permanent acquisition of subsurface in approximately 241 square metres of private road, hardstanding and underground pipeline (west of Manby Road, A1173, Immingham)	Phillips 66 Limited 7th Floor 200-202 Aldersgate Street Barbican London EC1A 4HD	VPI Immingham LLP 4th Floor Nova South 160 Victoria Street London SW1E 5LB (in respect of subsoil)	Phillips 66 Limited 7th Floor 200-202 Aldersgate Street Barbican London EC1A 4HD  VPI Immingham LLP 4th Floor Nova South 160 Victoria Street London	Lloyds Bank plc 25 Gresham Street London EC2V 7HN (as Mortgagee for VPI Immingham LLP) (in respect of a pipeline The Humber Oil Refiner South Killingholme)



Plans	Plot Ref	<b>Description of Land</b>		Category 1		Category 2
Sheet No.			Owners	Lessees or Tenants	Occupiers	
					SW1E 5LB (in respect of subsoil)	
2	2/11	Permanent acquisition of subsurface in approximately 57934 square metres of woodland, hardstanding, private road, industrial apparatus, drains and hedgerow (west of Manby Road, A1173, Immingham)	Phillips 66 Limited 7th Floor 200-202 Aldersgate Street Barbican London EC1A 4HD	None	Phillips 66 Limited 7th Floor 200-202 Aldersgate Street Barbican London EC1A 4HD	Air Products (BR) Limited Hersham Place Molesey Road Walton on Thames Surrey KT12 4RZ (in respect of rights granted by a Deed dated 20 May 1995)  Prax Downstream UK Limited Harvest House Horizon Business Village 1 Brooklands Road Weybridge Surrey KT13 0TJ (in respect of rights granted by a Deed dated 8th September 1999)
2	2/12	Permanent acquisition of subsurface in approximately 34645 square metres of woodland and public footpath (No.13) (west of Manby Road, A1173, Immingham)	Phillips 66 Limited 7th Floor 200-202 Aldersgate Street Barbican London EC1A 4HD	None	North East Lincolnshire Borough Council Municipal Offices Town Hall Square Grimsby Lincolnshire	None



Plans	Plot Ref	Description of Land		Category 1		Category 2
Sheet No.			Owners	Lessees or Tenants	Occupiers	
					DN31 1HU (in respect of public footpath No.13)  Phillips 66 Limited 7th Floor 200-202 Aldersgate Street Barbican London EC1A 4HD	
2	2/13	Permanent acquisition of subsurface in approximately 231 square metres of drain (west of Manby Road, A1173, Immingham)	North East Lincolnshire Borough Council Municipal Offices Town Hall Square Grimsby Lincolnshire DN31 1HU (as riparian owner up to half width)  Phillips 66 Limited 7th Floor 200-202 Aldersgate Street Barbican London EC1A 4HD (as riparian owner up to half width)	None	North East Lincolnshire Borough Council Municipal Offices Town Hall Square Grimsby Lincolnshire DN31 1HU (as riparian owner up to half width)  Phillips 66 Limited 7th Floor 200-202 Aldersgate Street Barbican London EC1A 4HD (as riparian owner up to half width)	None



Plans	Plot Ref	<b>Description of Land</b>		Category 1		Category 2
Sheet No.			Owners	Lessees or Tenants	Occupiers	
2	2/14	Permanent acquisition of subsurface in approximately 17165 square metres of golf course (Immingham Golf Club, Immingham)	North East Lincolnshire Borough Council Municipal Offices Town Hall Square Grimsby Lincolnshire DN31 1HU	Salt & Foam Golf Courses Ltd 23 Orega St. Pauls House 23 Park Square South Leeds West Yorkshire LS1 2ND (except mines and minerals)	Salt & Foam Golf Courses Ltd 23 Orega St. Pauls House 23 Park Square South Leeds West Yorkshire LS1 2ND (except mines and minerals)	Huddle SPV 12 Ltd 10 Park Place Leeds LS1 2RU (as Mortgagee for Salt & Foam Golf Courses Ltd) (in respect of Immingham Golf Club, St Andrews Lane, Church Lane, Immingham (DN40 2EU)
2	2/15	Permanent acquisition of subsurface in approximately 405 square metres of drain (west of Manby Road, A1173, Immingham)	Albert George Ronald Larder Hollies Farm South Street Grimsby South Humberside DN41 8HE (as riparian owner up to half width)  North East Lincolnshire Borough Council Municipal Offices Town Hall Square Grimsby Lincolnshire DN31 1HU (as riparian owner up to half width)	None	Albert George Ronald Larder Hollies Farm South Street Grimsby South Humberside DN41 8HE (as riparian owner up to half width)  North East Lincolnshire Borough Council Municipal Offices Town Hall Square Grimsby Lincolnshire DN31 1HU (as riparian owner up to half width)	None



	Part 1: Name	es and addresses for service	ce of each person with	Categories 1 and 2 as	defined in Section 57 of	of the 2008 Act
Plans	Plot Ref	<b>Description of Land</b>		Category 1		Category 2
Sheet No.			Owners	Lessees or Tenants	Occupiers	
2	2/16	Permanent acquisition of subsurface in approximately 35334 square metres of agricultural land (west of Manby Road, A1173, Immingham)	Albert George Ronald Larder Hollies Farm South Street Grimsby South Humberside DN41 8HE	None	Albert George Ronald Larder Hollies Farm South Street Grimsby South Humberside DN41 8HE	None
2	2/17	Permanent acquisition of subsurface in approximately 243 square metres of hedgerow and drain (west of Manby Road, A1173, Immingham)	Albert George Ronald Larder Hollies Farm South Street Grimsby South Humberside DN41 8HE (as riparian owner up to half width)  Tennants Consolidated Limited 35 Queen Anne Street London W1G 9HZ (as riparian owner up to half width)	None	Albert George Ronald Larder Hollies Farm South Street Grimsby South Humberside DN41 8HE (as riparian owner up to half width)  Tennants Consolidated Limited 35 Queen Anne Street London W1G 9HZ (as riparian owner up to half width)	None
2	2/18	Permanent acquisition of subsurface in approximately 2537 square metres of agricultural land (west of Manby Road, A1173, Immingham)	Tennants Consolidated Limited 35 Queen Anne Street London W1G 9HZ	Manby Farms Limited Thorganby Hall Thorganby Grimsby DN37 0SR	Manby Farms Limited Thorganby Hall Thorganby Grimsby DN37 0SR	Unknown (in respect of rights reserved by a Deed dated 31 May 1965)



Plans	Plot Ref	Description of Land		Category 1		Category 2
Sheet No.			Owners	Lessees or Tenants	Occupiers	
2	2/19	Permanent acquisition of subsurface in approximately 6983 square metres of agricultural land and hedgerow (west of Manby Road, A1773, Immingham)	Tennants Consolidated Limited 35 Queen Anne Street London W1G 9HZ	Manby Farms Limited Thorganby Hall Thorganby Grimsby DN37 0SR	Manby Farms Limited Thorganby Hall Thorganby Grimsby DN37 0SR	Unknown (in respect of rights reserved by a Deed dated 31 May 1965)
2	2/20	Permanent acquisition of subsurface in approximately 239 square metres of agricultural land (west of Manby Road, A1773, Immingham)	Tennants Consolidated Limited 35 Queen Anne Street London W1G 9HZ	Manby Farms Limited Thorganby Hall Thorganby Grimsby DN37 0SR	Manby Farms Limited Thorganby Hall Thorganby Grimsby DN37 0SR	Unknown (in respect of rights reserved by a Deed dated 31 May 1965)
2	2/21	Permanent acquisition of subsurface in approximately 5517 square metres of agricultural land (west of Manby Road, A1173, Immingham)	Tennants Consolidated Limited 35 Queen Anne Street London W1G 9HZ	Manby Farms Limited Thorganby Hall Thorganby Grimsby DN37 0SR	Manby Farms Limited Thorganby Hall Thorganby Grimsby DN37 0SR	Unknown (in respect of rights reserved by a Deed dated 31 May 1965)
3	3/1	Permanent acquisition of subsurface in approximately 41165 square metres of agricultural land and access track (north west of Mill Lane, Immingham)	Church Commissioners for England Church House Great Smith Street London SW1P 3AZ (in respect of mines and minerals)  Elizabeth Angela Greetham Guilers Guilers Lane	Robert Greetham The Grange Faulding Lane South Killingholme Immingham DN40 3EE	Robert Greetham The Grange Faulding Lane South Killingholme Immingham DN40 3EE	Cadent Gas Limited Pilot Way Ansty Park Ansty Coventry CV7 9JU (in respect of apparatus)  National Gas Transmissic plc National Grid House Warwick Technology Park Gallows Hill Warwick



		nes and addresses for servi	ce of each person with	Categories 1 and 2 as	defined in Section 57	of the 2008 Act
Plans	Plot Ref	<b>Description of Land</b>		Category 1		Category 2
Sheet No.			Owners	Lessees or Tenants	Occupiers	
			Wymondham NR18 9JX			CV34 6DA (in respect of rights granted by Deeds dated 10 October 1972 and 29 June 1979)  Optimus Wind Limited 5 Howick Place London SW1P 1WG (Beneficiary of a Unilateral Notice dated 23 November 2012 and in respect rights granted by a Deed dated 6 August 2021)
3	3/2	Permanent acquisition of subsurface in approximately 13852 square metres of agricultural land, public footpath (No.11) and drain (north of Mill Lane, Immingham)	Sir Francis George Windham Brooke The Estate Office Brocklesby Park Grimsby DN41 8PN (as trustee for the 7th Will Trust - George Pelham Fund) The Right Honourable Charles John Pelham Eighth Earl of Yarborough The Estate Office Brocklesby Park	Richard Larder Hollies Farm South Street Grimsby South Humberside DN41 8HE	North East Lincolnshire Borough Council Municipal Offices Town Hall Square Grimsby Lincolnshire DN31 1HU (in respect of public footpath No.11)  North East Lindsey Drainage Board Witham House Meadow Lane North Hykeham	Anglian Water Services Limited Lancaster House Lancaster Way Ermine Business Park Huntingdon Cambridgeshire PE29 6XU (in respect of rights granted by Deed dated 9 March 1977)  CityFibre Limited 15 Bedford Street London WC2E 9HE



Plans	Plot Ref	Description of Land		Category 1		Category 2
Sheet No.			Owners	<b>Lessees or Tenants</b>	Occupiers	
			Grimsby DN41 8PN (as trustee for the 7th Will Trust - George Pelham Fund)  The Right Honourable Kenneth Peter Lyle Earl of Inchcape The Estate Office Brocklesby Park Grimsby DN41 8PN (as trustee for the 7th Will Trust - George Pelham Fund)		Lincoln LN6 9GJ (in respect of drain)  Richard Larder Hollies Farm South Street Grimsby South Humberside DN41 8HE	(in respect of apparatus)  Crude Oil Terminals (Humber) Limited 7th Floor 200-202 Aldersgate Street London EC1A 4HD (trading as Phillips 66 Limited) (in respect of rights grante by a Deed dated 3 April 1969)  National Gas Transmissio plc National Grid House Warwick Technology Park Gallows Hill Warwick CV34 6DA (in respect of rights grante by Deeds dated 4 September 1972 and 14 November 2011)  National Highways Limited Bridge House 1 Walnut Tree Close Guildford GU1 4LZ



	Part 1: Nan	nes and addresses for servi	ce of each person with	Categories 1 and 2 as	defined in Section 57	of the 2008 Act
Plans	Plot Ref	<b>Description of Land</b>		Category 1		Category 2
Sheet No.			Owners	<b>Lessees or Tenants</b>	Occupiers	
						(in respect of rights granted by a Conveyance dated 10 December 1985)  Unknown (in respect of rights reserved by a Conveyance dated 5 April 1961)  Unknown (in respect of rights granted by a Transfer dated 4 February 2003)  Unknown (in respect of rights granted by a Deed dated 23 September 1985)
3	3/3	Permanent acquisition of subsurface in approximately 671 square metres of agricultural land, access track and underground pipeline (north of Mill Lane, Immingham)	Sir Francis George Windham Brooke The Estate Office Brocklesby Park Grimsby DN41 8PN (as trustee for the 7th Will Trust - George Pelham Fund) The Right Honourable Charles John Pelham	Prax Downstream UK Limited Harvest House Horizon Business Village 1 Brooklands Road Weybridge Surrey KT13 0TJ (in respect of subsoil) Richard Larder Hollies Farm	Prax Downstream UK Limited Harvest House Horizon Business Village 1 Brooklands Road Weybridge Surrey KT13 0TJ (in respect of subsoil) Richard Larder Hollies Farm	Anglian Water Services Limited Lancaster House Lancaster Way Ermine Business Park Huntingdon Cambridgeshire PE29 6XU (in respect of rights granted by Deeds dated 5 October 1962 and 9 March 1977)



	Part 1: Nam	es and addresses for service	ce of each person with	Categories 1 and 2 as	defined in Section 57	of the 2008 Act
Plans	Plot Ref	<b>Description of Land</b>		Category 1		Category 2
Sheet No.			Owners	Lessees or Tenants	Occupiers	
			Eighth Earl of Yarborough The Estate Office Brocklesby Park Grimsby DN41 8PN (as trustee for the 7th Will Trust - George Pelham Fund)  The Right Honourable Kenneth Peter Lyle Earl of Inchcape The Estate Office Brocklesby Park Grimsby DN41 8PN (as trustee for the 7th Will Trust - George Pelham Fund)	South Street Grimsby South Humberside DN41 8HE	South Street Grimsby South Humberside DN41 8HE	Crude Oil Terminals (Humber) Limited 7th Floor 200-202 Aldersgate Street London EC1A 4HD (in respect of rights granted by a Deed dated 3 April 1969)  Northern Powergrid Limited Lloyds Court 78 Grey Street Newcastle upon Tyne NE1 6AF (in respect of apparatus)  Phillips 66 Limited 7th Floor 200-202 Aldersgate Street Barbican London EC1A 4HD (in respect of rights granted by a Deed dated 23 July 1971)
3	3/4	Permanent acquisition of subsurface in approximately 8455 square metres of agricultural land	Sir Francis George Windham Brooke The Estate Office Brocklesby Park Grimsby	Richard Larder Hollies Farm South Street Grimsby South Humberside	Richard Larder Hollies Farm South Street Grimsby South Humberside	Anglian Water Services Limited Lancaster House Lancaster Way Ermine Business Park



Plans	Plot Ref	Description of Land		Category 1		Category 2
Sheet No.			Owners	Lessees or Tenants	Occupiers	
		(north of Mill Lane, Immingham)	DN41 8PN (as trustee for the 7th Will Trust - George Pelham Fund)  The Right Honourable Charles John Pelham Eighth Earl of Yarborough The Estate Office Brocklesby Park Grimsby DN41 8PN (as trustee for the 7th Will Trust - George Pelham Fund)  The Right Honourable Kenneth Peter Lyle Earl of Inchcape The Estate Office Brocklesby Park Grimsby DN41 8PN (as trustee for the 7th Will Trust - George Pelham Fund)	DN41 8HE	DN41 8HE	Huntingdon Cambridgeshire PE29 6XU (in respect of rights grants by Deed dated 9 March 1977)  Crude Oil Terminals (Humber) Limited 7th Floor 200-202 Aldersgate Street London EC1A 4HD (trading as Phillips 66 Limited) (in respect of rights grants by a Deed dated 3 April 1969)  National Gas Transmission plc National Grid House Warwick Technology Parl Gallows Hill Warwick CV34 6DA (in respect of rights grants by Deeds dated 8 Februal 1965, 4 September 1972, May 1980 and 14 November 2011)



Plans	Part 1: Nan Plot Ref	Description of Land	ce or each person with		defined in Section 57	
Sheet No.	r lot iver	Description of Land	Owners	Category 1 Lessees or Tenants	Occupiers	Category 2
						National Highways Limited Bridge House 1 Walnut Tree Close Guildford GU1 4LZ (in respect of rights granted by a Conveyance dated 10 December 1985)  Unknown (in respect of rights granted by a Deed dated 23 September 1985)  Unknown (in respect of rights granted by a Transfer dated 4 February 2003)  Unknown (in respect of rights granted by a Transfer dated 4 February 2003)
3	3/5	Permanent acquisition of subsurface in approximately 1732 square metres of public road (Habrough Road, B1210), drain and hedgerow (Immingham)	Alexander Jonathan Hilton Top Farm Grasby Barnetby North Lincolnshire DN38 6AG (in respect of subsoil)	None	North East Lincolnshire Borough Council Municipal Offices Town Hall Square Grimsby Lincolnshire DN31 1HU	BT Limited 1 Braham Street London E1 8EE (in respect of apparatus)  Northern Powergrid Limited Lloyds Court



Plans	Plot Ref	<b>Description of Land</b>		Category 1		Category 2
Sheet No.			Owners	Lessees or Tenants	Occupiers	
			Andrew Jonathan Hilton Top Farm Grasby Barnetby North Lincolnshire DN38 6AG (in respect of subsoil)  North East Lincolnshire Borough Council Municipal Offices Town Hall Square Grimsby Lincolnshire DN31 1HU (as highway authority)  Ronald Hilton Top Farm Grasby Barnetby North Lincolnshire DN38 6AG (in respect of subsoil)		(as highway authority)	78 Grey Street Newcastle upon Tyne NE1 6AF (in respect of apparatus)  Virgin Media Limited 500 Brook Drive Reading RG2 6UU (in respect of apparatus)
3	3/6	Permanent acquisition of subsurface in approximately 9926 square metres of agricultural land	Alexander Jonathan Hilton Top Farm Grasby Barnetby	None	Alexander Jonathan Hilton Top Farm Grasby Barnetby	Anglian Water Services Limited Lancaster House Lancaster Way Ermine Business Park



Plans	Plot Ref	Description of Land		Category 1		Category 2
Sheet No.			Owners	Lessees or Tenants	Occupiers	
		(north of Habrough Road, B1210, Immingham)	North Lincolnshire DN38 6AG  Andrew Jonathan Hilton Top Farm Grasby Barnetby North Lincolnshire DN38 6AG  Ronald Hilton Top Farm Grasby Barnetby North Lincolnshire DN38 6AG		North Lincolnshire DN38 6AG  Andrew Jonathan Hilton Top Farm Grasby Barnetby North Lincolnshire DN38 6AG  Ronald Hilton Top Farm Grasby Barnetby North Lincolnshire DN38 6AG	Huntingdon Cambridgeshire PE29 6XU (in respect of rights granted by a Deed dated 26 November 1965 and 2 November 1977)  Crude Oil Terminals (Humber) Limited 7th Floor 200-202 Aldersgate Street London EC1A 4HD (in respect of rights granted by a Deed dated 1 April 1969)  Phillips 66 Limited 7th Floor 200-202 Aldersgate Street Barbican London EC1A 4HD (in respect of rights granted by a Deed dated 6 December 1971)
3	3/7	Permanent acquisition of subsurface in approximately 8018 square metres of agricultural land	Alexander Jonathan Hilton Top Farm Grasby	None	Alexander Jonathan Hilton Top Farm Grasby	Anglian Water Services Limited Lancaster House



Plans	Plot Ref	Description of Land		Category 1		Category 2
Sheet No.			Owners	Lessees or Tenants	Occupiers	
		(south of Habrough Road, B1210, Immingham)	Barnetby North Lincolnshire DN38 6AG  Andrew Jonathan Hilton Top Farm Grasby Barnetby North Lincolnshire DN38 6AG  Ronald Hilton Top Farm Grasby Barnetby North Lincolnshire DN38 6AG		Barnetby North Lincolnshire DN38 6AG  Andrew Jonathan Hilton Top Farm Grasby Barnetby North Lincolnshire DN38 6AG  Ronald Hilton Top Farm Grasby Barnetby North Lincolnshire DN38 6AG	Lancaster Way Ermine Business Park Huntingdon Cambridgeshire PE29 6XU (in respect of rights grante by a Deed dated 26 November 1965 and 2 November 1977)  Crude Oil Terminals (Humber) Limited 7th Floor 200-202 Aldersgate Street London EC1A 4HD (in respect of rights grante by a Deed dated 1 April 1969)  Phillips 66 Limited 7th Floor 200-202 Aldersgate Street Barbican London EC1A 4HD (in respect of rights grante Barbican London EC1A 4HD (in respect of rights grante Barbican London EC1A 4HD (in respect of rights grante by a Deed dated 6 December 1971)



Plans	Plot Ref	<b>Description of Land</b>		Category 1		Category 2
Sheet No.			Owners	Lessees or Tenants	Occupiers	
3	3/8	Permanent acquisition of subsurface in approximately 1263 square metres of public road (Mill Lane) and verge (Immingham)	Alexander Jonathan Hilton Top Farm Grasby Barnetby North Lincolnshire DN38 6AG (in respect of subsoil to half width)  Andrew Jonathan Hilton Top Farm Grasby Barnetby North Lincolnshire DN38 6AG (in respect of subsoil to half width)  North East Lincolnshire Borough Council Municipal Offices Town Hall Square Grimsby Lincolnshire DN31 1HU (as highway authority)  Ronald Hilton Top Farm	None	North East Lincolnshire Borough Council Municipal Offices Town Hall Square Grimsby Lincolnshire DN31 1HU (as highway authority)	None



Plans	Plot Ref	Description of Land		Category 1		Category 2
Sheet No.			Owners	Lessees or Tenants	Occupiers	
			Barnetby North Lincolnshire DN38 6AG (in respect of subsoil to half width)  Sir Francis George Windham Brooke The Estate Office Brocklesby Park Grimsby DN41 8PN (in respect of subsoil to half width)  The Right Honourable Charles John Pelham Eighth Earl of Yarborough The Estate Office Brocklesby Park Grimsby DN41 8PN (in respect of subsoil to half width)			
			The Right Honourable Kenneth Peter Lyle Earl of Inchcape The Estate Office Brocklesby Park Grimsby			



Plans	Plot Ref	<b>Description of Land</b>		Category 1		Category 2
Sheet No.			Owners	Lessees or Tenants	Occupiers	
			(in respect of subsoil to half width)			
3	3/9	Permanent acquisition of subsurface in approximately 32182 square metres of agricultural land (south of Mill Lane, Immingham)	Alexander Jonathan Hilton Top Farm Grasby Barnetby North Lincolnshire DN38 6AG  Andrew Jonathan Hilton Top Farm Grasby Barnetby North Lincolnshire DN38 6AG  Ronald Hilton Top Farm Grasby Barnetby North Lincolnshire DN38 6AG	None	Alexander Jonathan Hilton Top Farm Grasby Barnetby North Lincolnshire DN38 6AG  Andrew Jonathan Hilton Top Farm Grasby Barnetby North Lincolnshire DN38 6AG  Ronald Hilton Top Farm Grasby Barnetby North Lincolnshire DN38 6AG	Anglian Water Services Limited Lancaster House Lancaster Way Ermine Business Park Huntingdon Cambridgeshire PE29 6XU (in respect of rights grante by a Deed dated 26 November 1965 and 2 November 1977)  Cadent Gas Limited Pilot Way Ansty Park Ansty Coventry CV7 9JU (in respect of apparatus)  Crude Oil Terminals (Humber) Limited 7th Floor 200-202 Aldersgate Street London EC1A 4HD (in respect of rights grante by a Deed dated 1 April 1969)



	Part 1: Nan	nes and addresses for servi	ce of each person with	Categories 1 and 2 as	defined in Section 57	of the 2008 Act
Plans	Plot Ref	<b>Description of Land</b>		Category 1		Category 2
Sheet No.			Owners	Lessees or Tenants	Occupiers	
						National Gas Transmission plc National Grid House Warwick Technology Park Gallows Hill Warwick CV34 6DA (in respect of rights granted by a Deed dated 29 June 1979)  Phillips 66 Limited 7th Floor 200-202 Aldersgate Street Barbican London EC1A 4HD (in respect of rights granted by a Deed dated 6 December 1971)
3	3/10	Permanent acquisition of subsurface in approximately 25179 square metres of agricultural land, public footpath (No.11) and hedgerow (north of Mill Lane, Immingham)	Sir Francis George Windham Brooke The Estate Office Brocklesby Park Grimsby DN41 8PN (as trustee for the 7th Will Trust - George Pelham Fund)	Richard Larder Hollies Farm South Street Grimsby South Humberside DN41 8HE	North East Lincolnshire Borough Council Municipal Offices Town Hall Square Grimsby Lincolnshire DN31 1HU (in respect of public footpath No.11)	Anglian Water Services Limited Lancaster House Lancaster Way Ermine Business Park Huntingdon Cambridgeshire PE29 6XU



Plans	Plot Ref	<b>Description of Land</b>		Category 1		Category 2
Sheet No.			Owners	Lessees or Tenants	Occupiers	
			The Right Honourable Charles John Pelham Eighth Earl of Yarborough The Estate Office Brocklesby Park Grimsby DN41 8PN (as trustee for the 7th Will Trust - George Pelham Fund)  The Right Honourable Kenneth Peter Lyle Earl of Inchcape The Estate Office Brocklesby Park Grimsby DN41 8PN (as trustee for the 7th Will Trust - George Pelham Fund)		Richard Larder Hollies Farm South Street Grimsby South Humberside DN41 8HE	(in respect of rights granted by Deed dated 9 March 1977)  CityFibre Limited 15 Bedford Street London WC2E 9HE (in respect of apparatus)  Crude Oil Terminals (Humber) Limited 7th Floor 200-202 Aldersgate Street London EC1A 4HD (trading as Phillips 66 Limited) (in respect of rights granted by a Deed dated 3 April 1969)  National Gas Transmission plc National Grid House Warwick Technology Park Gallows Hill Warwick CV34 6DA (in respect of rights granted by Deeds dated 4 September 1972 and 14 November 2011)



Plans	Plot Ref	<b>Description of Land</b>		Category 1		Category 2	
Sheet No.			Owners	Lessees or Tenants	Occupiers		
						National Highways Limited Bridge House 1 Walnut Tree Close Guildford GU1 4LZ (in respect of rights granted by a Conveyance dated 10 December 1985)  Northern Powergrid Limited Lloyds Court 78 Grey Street Newcastle upon Tyne NE1 6AF (in respect of apparatus)  Unknown (in respect of rights reserved by a Conveyanced dated 5 April 1961)  Unknown (in respect of rights granted by a Transfer dated 4 February 2003)  Unknown (in respect of rights granted by a Deed dated 23 September 1985)	



Plans	Plot Ref	Description of Land		Category 1		Category 2
Sheet No.			Owners	Lessees or Tenants	Occupiers	
3	3/11	Permanent acquisition of subsurface in approximately 8042 square metres of agricultural land (north of Mill Lane, Immingham)	Sir Francis George Windham Brooke The Estate Office Brocklesby Park Grimsby DN41 8PN (as trustee for the 7th Will Trust - George Pelham Fund)  The Right Honourable Charles John Pelham Eighth Earl of Yarborough The Estate Office Brocklesby Park Grimsby DN41 8PN (as trustee for the 7th Will Trust - George Pelham Fund)  The Right Honourable Kenneth Peter Lyle Earl of Inchcape The Estate Office Brocklesby Park Grimsby DN41 8PN (as trustee for the 7th Will Trust - George Pelham Fund)  (as trustee for the 7th Will Trust - George Pelham Fund)	Richard Larder Hollies Farm South Street Grimsby South Humberside DN41 8HE	Richard Larder Hollies Farm South Street Grimsby South Humberside DN41 8HE	Anglian Water Services Limited Lancaster House Lancaster Way Ermine Business Park Huntingdon Cambridgeshire PE29 6XU (in respect of rights granted by Deed dated 9 March 1977)  Crude Oil Terminals (Humber) Limited 7th Floor 200-202 Aldersgate Street London EC1A 4HD (trading as Phillips 66 Limited) (in respect of rights granted by a Deed dated 3 April 1969)  National Gas Transmission plc National Grid House Warwick Technology Park Gallows Hill Warwick CV34 6DA (in respect of rights granted by Deeds dated 4



Plans	Plot Ref	Description of Land		Category 1		Category 2
Sheet No.			Owners	Lessees or Tenants	Occupiers	
						September 1972 and 14 November 2011)  National Highways Limited Bridge House 1 Walnut Tree Close Guildford GU1 4LZ (in respect of rights granted by a Conveyance dated 10 December 1985)  Unknown (in respect of rights reserved by a Conveyance dated 5 April 1961)  Unknown (in respect of rights granted by a Transfer dated 4 February 2003)  Unknown (in respect of rights granted by a Deed dated 23 September 1985)
4	4/1	Temporary possession and use of approximately 18999 square metres of agricultural land (south of	Anthony Roger Dinsdale Elm Tree Farm 11 School Road South Killingholme	None	Anthony Roger Dinsdale Elm Tree Farm 11 School Road South Killingholme	BT Limited 1 Braham Street London E1 8EE (in respect of apparatus)



Plans	Plot Ref	<b>Description of Land</b>	Category 1			Category 2
Sheet No.			Owners	Lessees or Tenants	Occupiers	
		Habrough Roundabout, South Killingholme)	North Lincolnshire DN40 3HS  Vivienne Patricia Dinsdale Elm Tree Farm 11 School Road South Killingholme North Lincolnshire DN40 3HS		North Lincolnshire DN40 3HS  Vivienne Patricia Dinsdale Elm Tree Farm 11 School Road South Killingholme North Lincolnshire DN40 3HS	Cadent Gas Limited Pilot Way Ansty Park Ansty Coventry CV7 9JU (in respect of rights granted by a Deed dated 24 September 2018)  Diamond Transmission Partners Hornsea One Limited Mid City Place 71 High Holborn London WC1V 6BA (as Beneficiary of an Optical Agreement dated 5 November 2012)  National Gas Transmission Partners Hornsea One Limited Mid City Place 71 High Holborn London WC1V 6BA (as Beneficiary of an Optical Agreement dated 5 November 2012)  National Gas Transmission Place National Grid House Warwick Technology Part Gallows Hill Warwick CV34 6DA (in respect of rights granted by a Deed dated 4 September 1964)



Plans	Plot Ref	<b>Description of Land</b>		Category 1		Category 2
Sheet No.			Owners	Lessees or Tenants	Occupiers	
						Northern Powergrid Limited Lloyds Court 78 Grey Street Newcastle upon Tyne NE1 6AF (in respect of apparatus)
4	4/2	Temporary possession and use of approximately 3214 square metres of agricultural land and underground pipeline (south of Habrough Roundabout, South Killingholme)	Anthony Roger Dinsdale Elm Tree Farm 11 School Road South Killingholme North Lincolnshire DN40 3HS  Vivienne Patricia Dinsdale Elm Tree Farm 11 School Road South Killingholme North Lincolnshire DN40 3HS	Diamond Transmission Partners Hornsea One Limited Mid City Place 71 High Holborn London WC1V 6BA (in respect of subsoil)	Anthony Roger Dinsdale Elm Tree Farm 11 School Road South Killingholme North Lincolnshire DN40 3HS  Diamond Transmission Partners Hornsea One Limited Mid City Place 71 High Holborn London WC1V 6BA (in respect of subsoil)  Vivienne Patricia Dinsdale Elm Tree Farm 11 School Road South Killingholme North Lincolnshire DN40 3HS	Northern Powergrid Limited Lloyds Court 78 Grey Street Newcastle upon Tyne NE1 6AF (in respect of apparatus)  Optimus Wind Limited 5 Howick Place London SW1P 1WG (as Beneficiary of Unilateral Notices dated 5 November 2012 and 13 February 2015)  Ørsted (UK) Limited 5 Howick Place London SW1P 1WG (in respect of apparatus)



Plans	Plot Ref	es and addresses for service  Description of Land	POLOGIA MILI	Category 1		Category 2
Sheet No.			Owners	Lessees or Tenants	Occupiers	Gategory 2
4	4/3	Temporary possession and use of approximately 8991 square metres of agricultural land (south of Habrough Roundabout, South Killingholme)	Anthony Roger Dinsdale Elm Tree Farm 11 School Road South Killingholme North Lincolnshire DN40 3HS  Vivienne Patricia Dinsdale Elm Tree Farm 11 School Road South Killingholme North Lincolnshire DN40 3HS	None	Anthony Roger Dinsdale Elm Tree Farm 11 School Road South Killingholme North Lincolnshire DN40 3HS  Vivienne Patricia Dinsdale Elm Tree Farm 11 School Road South Killingholme North Lincolnshire DN40 3HS	Northern Powergrid Limited Lloyds Court 78 Grey Street Newcastle upon Tyne NE1 6AF (in respect of apparatus) Ørsted (UK) Limited 5 Howick Place London SW1P 1WG (in respect of apparatus)
4	4/4	Temporary possession and use of approximately 3 square metres of access splay and track (south of Habrough Road, South Killingholme)	Elizabeth Angela Greetham Guilers Guilers Lane Wymondham NR18 9JX (in respect of subsoil)  North Lincolnshire Borough Council Church Square House 30-40 High Street Scunthorpe DN15 6NL (as highway authority)	None	North Lincolnshire Borough Council Church Square House 30-40 High Street Scunthorpe DN15 6NL (as highway authority)	Optimus Wind Limited 5 Howick Place London SW1P 1WG (as Beneficiary of a Unilateral Notice dated 23 November 2012)



Plans	Plot Ref	<b>Description of Land</b>		Category 1		Category 2
Sheet No.			Owners	Lessees or Tenants	Occupiers	
4	4/5	Temporary possession and use of approximately 138 square metres of public road (Habrough Road) access splay and access track (South Killingholme)	National Highways Limited Bridge House 1 Walnut Tree Close Guildford GU1 4LZ	None	National Highways Limited Bridge House 1 Walnut Tree Close Guildford GU1 4LZ	Cadent Gas Limited Pilot Way Ansty Park Ansty Coventry CV7 9JU (in respect of rights granted by a Deed dated 24 September 2018)  Northern Powergrid Limited Lloyds Court 78 Grey Street Newcastle upon Tyne NE1 6AF (in respect of apparatus)
4	4/6	Temporary possession and use of approximately 838 square metres of public road (Habrough Road) access splay, access track and verge (South Killingholme)	National Highways Limited Bridge House 1 Walnut Tree Close Guildford GU1 4LZ	None	National Highways Limited Bridge House 1 Walnut Tree Close Guildford GU1 4LZ	Cadent Gas Limited Pilot Way Ansty Park Ansty Coventry CV7 9JU (in respect of rights granted by a Deed dated 24 September 2018)  Northern Powergrid Limited Lloyds Court 78 Grey Street Newcastle upon Tyne NE1 6AF



Plans	Plot Ref	Description of Land		Category 1		Category 2
Sheet No.			Owners	Lessees or Tenants	Occupiers	
						(in respect of apparatus)
4	4/7	Temporary possession and use of approximately 103 square metres of public road (Habrough Road) (South Killingholme)	National Highways Limited Bridge House 1 Walnut Tree Close Guildford GU1 4LZ (in respect of subsoil to half width)  North Lincolnshire Borough Council Church Square House 30-40 High Street Scunthorpe DN15 6NL (as highway authority)	None	North Lincolnshire Borough Council Church Square House 30-40 High Street Scunthorpe DN15 6NL (as highway authority)	BT Limited 1 Braham Street London E1 8EE (in respect of apparatus)  Northern Powergrid Limited Lloyds Court 78 Grey Street Newcastle upon Tyne NE1 6AF (in respect of apparatus)
4	4/8	Temporary possession and use of approximately 8 square metres of public road (Habrough Road) (South Killingholme)	Elizabeth Angela Greetham Guilers Guilers Lane Wymondham NR18 9JX (in respect of subsoil)  North Lincolnshire Borough Council Church Square House 30-40 High Street Scunthorpe	None	North Lincolnshire Borough Council Church Square House 30-40 High Street Scunthorpe DN15 6NL (as highway authority)	Optimus Wind Limited 5 Howick Place London SW1P 1WG (as Beneficiary of a Unilateral Notice dated 23 November 2012)



Plans	Plot Ref	Description of Land		Category 1		Category 2
Sheet No.			Owners	Lessees or Tenants	Occupiers	
			DN15 6NL (as highway authority)			
4	4/9	Temporary possession and use of approximately 46 square metres of public road (Habrough Road) and verge (South Killingholme)	Elizabeth Angela Greetham Guilers Guilers Lane Wymondham NR18 9JX (in respect of subsoil)  North Lincolnshire Borough Council Church Square House 30-40 High Street Scunthorpe DN15 6NL (as highway authority)	None	North Lincolnshire Borough Council Church Square House 30-40 High Street Scunthorpe DN15 6NL (as highway authority)	Optimus Wind Limited 5 Howick Place London SW1P 1WG (as Beneficiary of a Unilateral Notice dated 23 November 2012)
4	4/10	Temporary possession and use of approximately 151 square metres of verge (north of Habrough Road, South Killingholme)	National Highways Limited Bridge House 1 Walnut Tree Close Guildford GU1 4LZ	None	National Highways Limited Bridge House 1 Walnut Tree Close Guildford GU1 4LZ	Cadent Gas Limited Pilot Way Ansty Park Ansty Coventry CV7 9JU (in respect of rights grante by a Deed dated 24 September 2018)  Northern Powergrid Limite Lloyds Court 78 Grey Street Newcastle upon Tyne



Plans	Plot Ref	Description of Land	Category 1			Category 2
Sheet No.			Owners	Lessees or Tenants	Occupiers	
						NE1 6AF (in respect of apparatus)
4	4/11	Temporary possession and use of approximately 2 square metres of verge (north of Habrough Road, South Killingholme)	National Highways Limited Bridge House 1 Walnut Tree Close Guildford GU1 4LZ	None	National Highways Limited Bridge House 1 Walnut Tree Close Guildford GU1 4LZ	Cadent Gas Limited Pilot Way Ansty Park Ansty Coventry CV7 9JU (in respect of rights grant by a Deed dated 24 September 2018)
4	4/12	Temporary possession and use of approximately 687 square metres of verge (north of Habrough Road, South Killingholme)	Elizabeth Angela Greetham Guilers Guilers Lane Wymondham NR18 9JX (in respect of subsoil to half width)  National Highways Limited Bridge House 1 Walnut Tree Close Guildford GU1 4LZ (in respect of subsoil to half width)	None	North Lincolnshire Borough Council Church Square House 30-40 High Street Scunthorpe DN15 6NL (as highway authority)	BT Limited 1 Braham Street London E1 8EE (in respect of apparatus)  Northern Powergrid Limite Lloyds Court 78 Grey Street Newcastle upon Tyne NE1 6AF (in respect of apparatus)



Plans	Plot Ref	Description of Land		Category 1		Category 2
Sheet No.			Owners	Lessees or Tenants	Occupiers	
			North Lincolnshire Borough Council Church Square House 30-40 High Street Scunthorpe DN15 6NL (as highway authority)			
4	4/13	Temporary possession and use of approximately 47 square metres of verge (north of Habrough Road, South Killingholme)	Elizabeth Angela Greetham Guilers Guilers Lane Wymondham NR18 9JX (in respect of subsoil)  North Lincolnshire Borough Council Church Square House 30-40 High Street Scunthorpe DN15 6NL (as highway authority)	None	North Lincolnshire Borough Council Church Square House 30-40 High Street Scunthorpe DN15 6NL (as highway authority)	Optimus Wind Limited 5 Howick Place London SW1P 1WG (as Beneficiary of a Unilateral Notice dated 23 November 2012)
4	4/14	Temporary possession and use of approximately 222 square metres of public road (Habrough Road) (South Killingholme)	Elizabeth Angela Greetham Guilers Guilers Lane Wymondham NR18 9JX (in respect of subsoil)	None	North Lincolnshire Borough Council Church Square House 30-40 High Street Scunthorpe DN15 6NL (as highway authority)	Optimus Wind Limited 5 Howick Place London SW1P 1WG (as Beneficiary of a Unilateral Notice dated 23 November 2012)



Plans	Plot Ref	<b>Description of Land</b>		Category 1		Category 2
Sheet No.			Owners	Lessees or Tenants	Occupiers	
			North Lincolnshire Borough Council Church Square House 30-40 High Street Scunthorpe DN15 6NL (as highway authority)			
4	4/15	Temporary possession and use of approximately 24 square metres of public road (Habrough Road) and grass verge (South Killingholme)	Elizabeth Angela Greetham Guilers Guilers Lane Wymondham NR18 9JX (in respect of subsoil to half width)  North Lincolnshire Borough Council Church Square House 30-40 High Street Scunthorpe DN15 6NL (as highway authority)	None	North Lincolnshire Borough Council Church Square House 30-40 High Street Scunthorpe DN15 6NL (as highway authority)	BT Limited 1 Braham Street London E1 8EE (in respect of apparatus)
5	5/1	Permanent acquisition of subsurface in approximately 5012 square metres of agricultural land (north of A180, Immingham)	Alexander Jonathan Hilton Top Farm Grasby Barnetby North Lincolnshire DN38 6AG	None	Alexander Jonathan Hilton Top Farm Grasby Barnetby North Lincolnshire DN38 6AG	Anglian Water Services Limited Lancaster House Lancaster Way Ermine Business Park Huntingdon Cambridgeshire PE29 6XU



Plans	Plot Ref	<b>Description of Land</b>		Category 1		Category 2
Sheet No.			Owners	Lessees or Tenants	Occupiers	
			Andrew Jonathan Hilton Top Farm Grasby Barnetby North Lincolnshire DN38 6AG Ronald Hilton Top Farm Grasby Barnetby North Lincolnshire DN38 6AG		Andrew Jonathan Hilton Top Farm Grasby Barnetby North Lincolnshire DN38 6AG  Ronald Hilton Top Farm Grasby Barnetby North Lincolnshire DN38 6AG	(in respect of rights granted by a Deed dated 26 November 1965 and 2 November 1977)  Crude Oil Terminals (Humber) Limited 7th Floor 200-202 Aldersgate Street London EC1A 4HD (in respect of rights granted by a Deed dated 1 April 1969)  Phillips 66 Limited 7th Floor 200-202 Aldersgate Street Barbican London EC1A 4HD (in respect of rights granted by a Deed dated 6 December 1971)
5	5/2	Permanent acquisition of subsurface in approximately 32037 square metres of agricultural land (north of A180, Immingham)	Alexander Jonathan Hilton Top Farm Grasby Barnetby North Lincolnshire DN38 6AG	None	Alexander Jonathan Hilton Top Farm Grasby Barnetby North Lincolnshire DN38 6AG	Anglian Water Services Limited Lancaster House Lancaster Way Ermine Business Park Huntingdon Cambridgeshire



Plans	Plot Ref	<b>Description of Land</b>		Category 1		Category 2
Sheet No.			Owners	Lessees or Tenants	Occupiers	
			Andrew Jonathan Hilton Top Farm Grasby Barnetby North Lincolnshire DN38 6AG Ronald Hilton Top Farm Grasby Barnetby North Lincolnshire DN38 6AG		Andrew Jonathan Hilton Top Farm Grasby Barnetby North Lincolnshire DN38 6AG  Ronald Hilton Top Farm Grasby Barnetby North Lincolnshire DN38 6AG	PE29 6XU (in respect of rights granted by a Deed dated 26 November 1965 and 2 November 1977)  Crude Oil Terminals (Humber) Limited 7th Floor 200-202 Aldersgate Street London EC1A 4HD (in respect of rights granted by a Deed dated 1 April 1969)  Northern Powergrid Limited Lloyds Court 78 Grey Street Newcastle upon Tyne NE1 6AF (in respect of apparatus)  Phillips 66 Limited 7th Floor 200-202 Aldersgate Street Barbican London EC1A 4HD (in respect of rights granted by a Deed dated 6 December 1971)



	Part 1: Nam	es and addresses for service	ce of each person with	Categories 1 and 2 as	defined in Section 57 of	of the 2008 Act
Plans	Plot Ref	<b>Description of Land</b>		Category 1		Category 2
Sheet No.			Owners	Lessees or Tenants	Occupiers	
5	5/3	Permanent acquisition of subsurface in approximately 374 square metres of grassland and drain (south of A180, Immingham)	Ascona Retail Limited Growth Unit 12 Pembrokeshire Science and Technology Park Pembroke Dock SA72 6UN (trading as Ascona Group)	None	Ascona Retail Limited Growth Unit 12 Pembrokeshire Science and Technology Park Pembroke Dock SA72 6UN (trading as Ascona Group)	Anglian Water Services Limited Lancaster House Lancaster Way Ermine Business Park Huntingdon Cambridgeshire PE29 6XU (in respect of rights reserved by a Deed dated 2 November 1977)  Crestline Europe, LLP Fourth Floor Phoenix House 1 Station Hill Reading RG1 1NB (as Mortgagee for Ascona Retail Limited) (in respect of land lying to the South of Habrough Road, Habrough)
5	5/4	Permanent acquisition of subsurface in approximately 4562 square metres of public road (A180), verges and grassland (Immingham)	National Highways Limited Bridge House 1 Walnut Tree Close Guildford GU1 4LZ	None	National Highways Limited Bridge House 1 Walnut Tree Close Guildford GU1 4LZ	None



Plans	Plot Ref	<b>Description of Land</b>		Category 1		Category 2
Sheet No.			Owners	Lessees or Tenants	Occupiers	
5	5/5	Permanent acquisition of subsurface in approximately 725 square metres of public highway (A180) and verges (Immingham)	National Highways Limited Bridge House 1 Walnut Tree Close Guildford GU1 4LZ Unknown (in respect of mines and minerals)	None	National Highways Limited Bridge House 1 Walnut Tree Close Guildford GU1 4LZ	Anglian Water Services Limited Lancaster House Lancaster Way Ermine Business Park Huntingdon Cambridgeshire PE29 6XU (in respect of rights grante by a Deed of Easement dated 5 October 1962)  Crude Oil Terminals (Humber) Limited 7th Floor 200-202 Aldersgate Stree London EC1A 4HD (in respect of rights grante by a Deed dated 3 April 1969)  Phillips 66 Limited 7th Floor 200-202 Aldersgate Stree Barbican London EC1A 4HD (in respect of rights grante by a Deed dated 23 July 1971)



Plans	Plot Ref	Description of Land		Category 1		Category 2
Sheet No.			Owners	<b>Lessees or Tenants</b>	Occupiers	
						Unknown (in respect of a Transfer dated 10 December 1985)
5	5/6	Permanent acquisition of subsurface in approximately 97434 square metres of agricultural land, hedgerow and drains (south of A180, Immingham)	Sir Francis George Windham Brooke The Estate Office Brocklesby Park Grimsby DN41 8PN (as trustee for the 7th Will Trust - George Pelham Fund)  The Right Honourable Charles John Pelham Eighth Earl of Yarborough The Estate Office Brocklesby Park Grimsby DN41 8PN (as trustee for the 7th Will Trust - George Pelham Fund)  The Right Honourable Kenneth Peter Lyle Earl of Inchcape The Estate Office Brocklesby Park Grimsby Park Grimsby	Richard Larder Hollies Farm South Street Grimsby South Humberside DN41 8HE	Richard Larder Hollies Farm South Street Grimsby South Humberside DN41 8HE	Anglian Water Services Limited Lancaster House Lancaster Way Ermine Business Park Huntingdon Cambridgeshire PE29 6XU (in respect of rights grante by a Deeds dated 5 October 1962 and 20 February 1973)  Crude Oil Terminals (Humber) Limited 7th Floor 200-202 Aldersgate Street London EC1A 4HD (trading as Phillips 66 Limited) (in respect of rights grante by a Deed dated 24 July 1985)  National Highways Limited Bridge House 1 Walnut Tree Close



Plans	Plot Ref	Description of Land		Category 1		Category 2
Sheet No.			Owners	Lessees or Tenants	Occupiers	
			DN41 8PN (as trustee for the 7th Will Trust - George Pelham Fund)			Guildford GU1 4LZ (in respect of rights grante by a Conveyance dated 10 December 1985)  Unknown (in respect of rights reserved by a Conveyance dated 5 April 1961)
5	5/7	Permanent acquisition of subsurface in approximately 7115 square metres of agricultural land (east of Roxton Road, Immingham)	Sir Francis George Windham Brooke The Estate Office Brocklesby Park Grimsby DN41 8PN (as trustee for the 7th Will Trust - George Pelham Fund)  The Right Honourable Charles John Pelham Eighth Earl of Yarborough The Estate Office Brocklesby Park Grimsby DN41 8PN (as trustee for the 7th Will Trust - George	Richard Larder Hollies Farm South Street Grimsby South Humberside DN41 8HE	Richard Larder Hollies Farm South Street Grimsby South Humberside DN41 8HE	Northern Powergrid Limited Lloyds Court 78 Grey Street Newcastle upon Tyne NE1 6AF (in respect of apparatus)



Plans	Plot Ref	Description of Land		Category 1		Category 2
Sheet No.			Owners	Lessees or Tenants	Occupiers	
			The Right Honourable Kenneth Peter Lyle Earl of Inchcape The Estate Office Brocklesby Park Grimsby DN41 8PN (as trustee for the 7th Will Trust - George Pelham Fund)			
5	5/8	Permanent acquisition of subsurface in approximately 1525 square metres of public road (Roxton Road) and verge (Immingham)	Linda Pickering Legion House Bank Lane Caistor Market Rasen LN7 6UE (in respect of subsoil to half width)  North East Lincolnshire Borough Council Municipal Offices Town Hall Square Grimsby Lincolnshire DN31 1HU (as highway authority)	None	North East Lincolnshire Borough Council Municipal Offices Town Hall Square Grimsby Lincolnshire DN31 1HU (as highway authority)	BT Limited 1 Braham Street London E1 8EE (in respect of apparatus



	Part 1: Nam	nes and addresses for servi	ice of each person with	Categories 1 and 2 as	defined in Section 57	of the 2008 Act
Plans	Plot Ref	Description of Land		Category 1		Category 2
Sheet No.			Owners	<b>Lessees or Tenants</b>	Occupiers	
			The Estate Office Brocklesby Park Grimsby DN41 8PN (in respect of subsoil to half width)  The Right Honourable Charles John Pelham Eighth Earl of Yarborough The Estate Office Brocklesby Park Grimsby DN41 8PN (in respect of subsoil to half width)  The Right Honourable Kenneth Peter Lyle Earl of Inchcape The Estate Office Brocklesby Park Grimsby DN41 8PN (in respect of subsoil to half width)  (in respect of subsoil to half width)			
5	5/9	Permanent acquisition of subsurface in approximately 22483 square metres of agricultural land and	Linda Pickering Legion House Bank Lane Caistor Market Rasen	V Wilkins & Sons Limited Carr Farm Carr Road Ulceby	V Wilkins & Sons Limited Carr Farm Carr Road Ulceby	Northern Powergrid Limited Lloyds Court 78 Grey Street Newcastle upon Tyne NE1 6AF



Plans	Plot Ref	<b>Description of Land</b>		Category 1		Category 2
Sheet No.			Owners	Lessees or Tenants	Occupiers	
		access track (south of Roxton Road, Immingham)	LN7 6UE	DN39 6TX	DN39 6TX	(in respect of apparatus)  Unknown (in respect of rights reserved by a Conveyance dated 4 April 1986)
5	5/10	Permanent acquisition of subsurface in approximately 9456 square metres of verge and agricultural land (south of Roxton Road, Immingham)	Linda Pickering Legion House Bank Lane Caistor Market Rasen LN7 6UE	V Wilkins & Sons Limited Carr Farm Carr Road Ulceby DN39 6TX	V Wilkins & Sons Limited Carr Farm Carr Road Ulceby DN39 6TX	Unknown (in respect of rights reserved by a Conveyance dated 4 April 1986)
6	6/1	Temporary possession and use of approximately 204 square metres of public road (Roxton Road), verge and access splay (Immingham)	North East Lincolnshire Borough Council Municipal Offices Town Hall Square Grimsby Lincolnshire DN31 1HU (as highway authority) Sir Francis George Windham Brooke The Estate Office Brocklesby Park Grimsby DN41 8PN	None	North East Lincolnshire Borough Council Municipal Offices Town Hall Square Grimsby Lincolnshire DN31 1HU (as highway authority)	BT Limited 1 Braham Street London E1 8EE (in respect of apparatus)



		nes and addresses for service	ce of each person with	Categories 1 and 2 as	defined in Section 57 of	of the 2008 Act
Plans	Plot Ref	Description of Land		Category 1		Category 2
Sheet No.			Owners	<b>Lessees or Tenants</b>	Occupiers	
			(as trustee for the 7th Will Trust - George Pelham Fund) (in respect of subsoil)  The Right Honourable Charles John Pelham Eighth Earl of Yarborough The Estate Office Brocklesby Park Grimsby DN41 8PN (as trustee for the 7th Will Trust - George Pelham Fund) (in respect of subsoil)  The Right Honourable Kenneth Peter Lyle Earl of Inchcape The Estate Office Brocklesby Park Grimsby DN41 8PN (as trustee for the 7th Will Trust - George Pelham Fund) (in respect of subsoil)			
6	6/2	Temporary possession and use of approximately 3321 square metres of	Sir Francis George Windham Brooke The Estate Office	James Dixon Roxton Farm Roxton Road	James Dixon Roxton Farm Roxton Road	BT Limited 1 Braham Street London



Plans	Plot Ref	Description of Land		Category 1		Category 2
Sheet No.			Owners	Lessees or Tenants	Occupiers	
		agricultural land and private road (east of Roxton Road, Immingham)	Brocklesby Park Grimsby DN41 8PN (as trustee for the 7th Will Trust - George Pelham Fund)  The Right Honourable Charles John Pelham Eighth Earl of Yarborough The Estate Office Brocklesby Park Grimsby DN41 8PN (as trustee for the 7th Will Trust - George Pelham Fund)  The Right Honourable Kenneth Peter Lyle Earl of Inchcape The Estate Office Brocklesby Park Grimsby DN41 8PN (as trustee for the 7th Will Trust - George Pelham Fund)	Immingham DN40 1NS (trading as A T Dixon & Son)	Immingham DN40 1NS (trading as A T Dixon & Son)	E1 8EE (in respect of apparatus)  Diamond Transmission Partners Hornsea One Limited Mid City Place 71 High Holborn London WC1V 6BA (as Beneficiary of an Optic Agreement dated 31 October 2012)  National Gas Transmissio plc National Grid House Warwick Technology Park Gallows Hill Warwick CV34 6DA (in respect of rights grante by a Deed dated 9 April 1996)  Unknown (in respect of rights reserved by a Conveyance dated 5 April 1961)



Plans	Plot Ref	<b>Description of Land</b>		Category 1		Category 2
Sheet No.			Owners	Lessees or Tenants	Occupiers	
6	6/3	Permanent acquisition of subsurface in approximately 104 square metres of agricultural land and underground pipeline (east of Roxton Road, Immingham)	Sir Francis George Windham Brooke The Estate Office Brocklesby Park Grimsby DN41 8PN (as trustee for the 7th Will Trust - George Pelham Fund)  The Right Honourable Charles John Pelham Eighth Earl of Yarborough The Estate Office Brocklesby Park Grimsby DN41 8PN (as trustee for the 7th Will Trust - George Pelham Fund)  The Right Honourable Kenneth Peter Lyle Earl of Inchcape The Estate Office Brocklesby Park Grimsby DN41 8PN (as trustee for the 7th Will Trust - George The Estate Office Brocklesby Park Grimsby DN41 8PN (as trustee for the 7th Will Trust - George Pelham Fund)	Diamond Transmission Partners Hornsea One Limited Mid City Place 71 High Holborn London WC1V 6BA (in respect of subsoil) Richard Larder Hollies Farm South Street Grimsby South Humberside DN41 8HE	Diamond Transmission Partners Hornsea One Limited Mid City Place 71 High Holborn London WC1V 6BA (in respect of subsoil) Richard Larder Hollies Farm South Street Grimsby South Humberside DN41 8HE	Crude Oil Terminals (Humber) Limited 7th Floor 200-202 Aldersgate Street London EC1A 4HD (trading as Phillips 66 Limited) (in respect of rights grante by Deeds dated 3 April 1969 and 24 July 1985)  Mizuho Bank, Ltd Otemachi Tower 1-5-5 Otemachi Chiyoda-Ku Tokyo 100-8176 (as Mortgagee for Diamon Transmission Partners Hornsea One Limited) (in respect of subsoil beneath Grange Farm, Roxton Road, Imminghan (DN40 1NS))  National Highways Limite Bridge House 1 Walnut Tree Close Guildford GU1 4LZ



Plans	Plot Ref	Description of Land		Category 1		Category 2
Sheet No.			Owners	Lessees or Tenants	Occupiers	
						(in respect of rights granted by a Conveyance dated 10 December 1985)
						Optimus Wind Limited 5 Howick Place London SW1P 1WG (as Beneficiary of Unilatera Notices dated 31 October 2012, 9 August 2013 and 3 February 2015)
						Unknown (in respect of rights reserved by a Conveyance dated 5 April 1961)
						Ørsted (UK) Limited 5 Howick Place London SW1P 1WG (in respect of apparatus)
6	6/4	Permanent acquisition of subsurface in approximately 2393 square metres of agricultural land, public footpath (No.4) and verge (east of Roxton Road, Immingham)	Sir Francis George Windham Brooke The Estate Office Brocklesby Park Grimsby DN41 8PN (as trustee for the 7th Will Trust - George Pelham Fund)	Richard Larder Hollies Farm South Street Grimsby South Humberside DN41 8HE	North East Lincolnshire Borough Council Municipal Offices Town Hall Square Grimsby Lincolnshire DN31 1HU	Cadent Gas Limited Pilot Way Ansty Park Ansty Coventry CV7 9JU (in respect of apparatus) Ørsted (UK) Limited



Plans	Plot Ref	<b>Description of Land</b>		Category 1		Category 2
Sheet No.			Owners	Lessees or Tenants	Occupiers	
			The Right Honourable Charles John Pelham Eighth Earl of Yarborough The Estate Office Brocklesby Park Grimsby DN41 8PN (as trustee for the 7th Will Trust - George Pelham Fund)  The Right Honourable Kenneth Peter Lyle Earl of Inchcape The Estate Office Brocklesby Park Grimsby DN41 8PN (as trustee for the 7th Will Trust - George Pelham Fund)		(in respect of public footpath No.4)  Richard Larder Hollies Farm South Street Grimsby South Humberside DN41 8HE	5 Howick Place London SW1P 1WG (in respect of apparatus)
6	6/5	Permanent acquisition of subsurface in approximately 1727 square metres of railway track (Habrough to Grimsby), public footpath (No.4) and verge (east of Roxton Road, Immingham)	Network Rail Limited Waterloo General Office London SE1 8SW	None	Network Rail Limited Waterloo General Office London SE1 8SW  North East Lincolnshire Borough Council	Optimus Wind Limited 5 Howick Place London SW1P 1WG (trading as Breesea Limited, Soundmark Wind Limited & Sonningmay Wind Limited (joint tenants))



Plans	Plot Ref	Description of Land		Category 1		Category 2
Sheet No.			Owners	Lessees or Tenants	Occupiers	
					Municipal Offices Town Hall Square Grimsby Lincolnshire DN31 1HU (in respect of public footpath No.4)	(as Beneficiary of an option agreement for a Deed of Easement dated 15 December 2014)  Ørsted (UK) Limited 5 Howick Place London SW1P 1WG (in respect of apparatus)
6	6/6	Permanent acquisition of subsurface in approximately 2141 square metres of agricultural land (east of Roxton Road, Immingham)	Sir Francis George Windham Brooke The Estate Office Brocklesby Park Grimsby DN41 8PN (as trustee for the 7th Will Trust - George Pelham Fund)  The Right Honourable Charles John Pelham Eighth Earl of Yarborough The Estate Office Brocklesby Park Grimsby DN41 8PN (as trustee for the 7th Will Trust - George	Richard Larder Hollies Farm South Street Grimsby South Humberside DN41 8HE	Richard Larder Hollies Farm South Street Grimsby South Humberside DN41 8HE	Ørsted (UK) Limited 5 Howick Place London SW1P 1WG (in respect of apparatus)



Plans	Plot Ref	<b>Description of Land</b>		Category 1		Category 2
Sheet No.			Owners	Lessees or Tenants	Occupiers	
			The Right Honourable Kenneth Peter Lyle Earl of Inchcape The Estate Office Brocklesby Park Grimsby DN41 8PN (as trustee for the 7th Will Trust - George Pelham Fund)			
6	6/7	Permanent acquisition of subsurface in approximately 2937 square metres of agricultural land, public footpath (No.4), underground pipeline and verge (east of Roxton Road, Immingham)	Sir Francis George Windham Brooke The Estate Office Brocklesby Park Grimsby DN41 8PN (as trustee for the 7th Will Trust - George Pelham Fund)  The Right Honourable Charles John Pelham Eighth Earl of Yarborough The Estate Office Brocklesby Park Grimsby DN41 8PN (as trustee for the 7th Will Trust - George Pelham Fund)	Diamond Transmission Partners Hornsea One Limited Mid City Place 71 High Holborn London WC1V 6BA (in respect of subsoil)  Richard Larder Hollies Farm South Street Grimsby South Humberside DN41 8HE	Diamond Transmission Partners Hornsea One Limited Mid City Place 71 High Holborn London WC1V 6BA (in respect of subsoil)  North East Lincolnshire Borough Council Municipal Offices Town Hall Square Grimsby Lincolnshire DN31 1HU (in respect of public footpath No.4)	Cadent Gas Limited Pilot Way Ansty Park Ansty Coventry CV7 9JU (in respect of apparatus)  Crude Oil Terminals (Humber) Limited 7th Floor 200-202 Aldersgate Street London EC1A 4HD (trading as Phillips 66 Limited) (in respect of rights grant by Deeds dated 3 April 1969 and 24 July 1985)



Plans	Plot Ref	<b>Description of Land</b>		Category 1		Category 2
Sheet No.			Owners	Lessees or Tenants	Occupiers	
			The Right Honourable Kenneth Peter Lyle Earl of Inchcape The Estate Office Brocklesby Park Grimsby DN41 8PN (as trustee for the 7th Will Trust - George Pelham Fund)		Richard Larder Hollies Farm South Street Grimsby South Humberside DN41 8HE	Mizuho Bank, Ltd Otemachi Tower 1-5-5 Otemachi Chiyoda-Ku Tokyo 100-8176 (as Mortgagee for Diamon Transmission Partners Hornsea One Limited) (in respect of subsoil beneath Grange Farm, Roxton Road, Immingham (DN40 1NS))  National Highways Limited Bridge House 1 Walnut Tree Close Guildford GU1 4LZ (in respect of rights grante by a Conveyance dated 10 December 1985)  Optimus Wind Limited 5 Howick Place London SW1P 1WG (as Beneficiary of Unilatera Notices dated 31 October 2012, 9 August 2013 and 3 February 2015)



Plans	Plot Ref	<b>Description of Land</b>		Category 1		Category 2
Sheet No.			Owners	Lessees or Tenants	Occupiers	
						Unknown (in respect of rights reserved by a Conveyance dated 5 April 1961)  Ørsted (UK) Limited 5 Howick Place London SW1P 1WG (in respect of apparatus)
6	6/8	Permanent acquisition of subsurface in approximately 1972 square metres of agricultural land and underground pipeline (east of Roxton Road, Immingham)	Sir Francis George Windham Brooke The Estate Office Brocklesby Park Grimsby DN41 8PN (as trustee for the 7th Will Trust - George Pelham Fund)  The Right Honourable Charles John Pelham Eighth Earl of Yarborough The Estate Office Brocklesby Park Grimsby DN41 8PN (as trustee for the 7th Will Trust - George Pelham Fund)	Optimus Wind Limited 5 Howick Place London SW1P 1WG (trading as Breesea Limited, Soundmark Wind Limited & Sonningmay Wind Limited) (in respect of subsoil)  Richard Larder Hollies Farm South Street Grimsby South Humberside DN41 8HE	Optimus Wind Limited 5 Howick Place London SW1P 1WG (trading as Breesea Limited, Soundmark Wind Limited & Sonningmay Wind Limited) (in respect of subsoil)  Richard Larder Hollies Farm South Street Grimsby South Humberside DN41 8HE	Crude Oil Terminals (Humber) Limited 7th Floor 200-202 Aldersgate Stree London EC1A 4HD (trading as Phillips 66 Limited) (in respect of rights grante by Deeds dated 3 April 1969 and 24 July 1985)  National Highways Limited Bridge House 1 Walnut Tree Close Guildford GU1 4LZ (in respect of rights grante by a Conveyance dated 1 December 1985)



Plans	Plot Ref	Description of Land		Category 1		Category 2
Sheet No.			Owners	<b>Lessees or Tenants</b>	Occupiers	
			The Right Honourable Kenneth Peter Lyle Earl of Inchcape The Estate Office Brocklesby Park Grimsby DN41 8PN (as trustee for the 7th Will Trust - George Pelham Fund)			Unknown (in respect of rights reserved by a Conveyance dated 5 April 1961)  Ørsted (UK) Limited 5 Howick Place London SW1P 1WG (in respect of apparatus)
6	6/9	Permanent acquisition of subsurface in approximately 418 square metres of agricultural land and underground pipeline (east of Roxton Road, Immingham)	Sir Francis George Windham Brooke The Estate Office Brocklesby Park Grimsby DN41 8PN (as trustee for the 7th Will Trust - George Pelham Fund)  The Right Honourable Charles John Pelham Eighth Earl of Yarborough The Estate Office Brocklesby Park Grimsby DN41 8PN (as trustee for the 7th Will Trust - George Pelham Fund)	Diamond Transmission Partners Hornsea One Limited Mid City Place 71 High Holborn London WC1V 6BA (in respect of subsoil)  James Dixon Roxton Farm Roxton Road Immingham DN40 1NS (trading as A T Dixon & Son)	Diamond Transmission Partners Hornsea One Limited Mid City Place 71 High Holborn London WC1V 6BA (in respect of subsoil)  James Dixon Roxton Farm Roxton Road Immingham DN40 1NS (trading as A T Dixon & Son)	Mizuho Bank, Ltd Otemachi Tower 1-5-5 Otemachi Chiyoda-Ku Tokyo 100-8176 (as Mortgagee for Diamon Transmission Hornsea On Limited) (in respect of subsoil beneath Roxton Farm, Roxton Road, Immingham (DN40 1NS))  Unknown (in respect of rights reserved by a Conveyance dated 4 April 1961)  Ørsted (UK) Limited 5 Howick Place



Plans	Plot Ref	Description of Land		Category 1		Category 2
Sheet No.			Owners	Lessees or Tenants	Occupiers	
			The Right Honourable Kenneth Peter Lyle Earl of Inchcape The Estate Office Brocklesby Park Grimsby DN41 8PN (as trustee for the 7th Will Trust - George Pelham Fund)			SW1P 1WG (in respect of apparatus)
6	6/10	Permanent acquisition of subsurface in approximately 587 square metres of agricultural land (east of Roxton Road, Immingham)	Sir Francis George Windham Brooke The Estate Office Brocklesby Park Grimsby DN41 8PN (as trustee for the 7th Will Trust - George Pelham Fund)  The Right Honourable Charles John Pelham Eighth Earl of Yarborough The Estate Office Brocklesby Park Grimsby DN41 8PN (as trustee for the 7th Will Trust - George Pelham Fund)	Richard Larder Hollies Farm South Street Grimsby South Humberside DN41 8HE	Richard Larder Hollies Farm South Street Grimsby South Humberside DN41 8HE	Ørsted (UK) Limited 5 Howick Place London SW1P 1WG (in respect of apparatus)



Plans	Plot Ref	Description of Land		Category 1		
Sheet No.			Owners	Lessees or Tenants	Occupiers	
			The Right Honourable Kenneth Peter Lyle Earl of Inchcape The Estate Office Brocklesby Park Grimsby DN41 8PN (as trustee for the 7th Will Trust - George Pelham Fund)			
6	6/11	Permanent acquisition of subsurface in approximately 2113 square metres of agricultural land (east of Roxton Road, Immingham)	Sir Francis George Windham Brooke The Estate Office Brocklesby Park Grimsby DN41 8PN (as trustee for the 7th Will Trust - George Pelham Fund)  The Right Honourable Charles John Pelham Eighth Earl of Yarborough The Estate Office Brocklesby Park Grimsby DN41 8PN (as trustee for the 7th Will Trust - George Pelham Fund)	Richard Larder Hollies Farm South Street Grimsby South Humberside DN41 8HE	Richard Larder Hollies Farm South Street Grimsby South Humberside DN41 8HE	Ørsted (UK) Limited 5 Howick Place London SW1P 1WG (in respect of apparatus



Plans	Plot Ref	<b>Description of Land</b>		Category 1		
Sheet No.			Owners	<b>Lessees or Tenants</b>	Occupiers	
			The Right Honourable Kenneth Peter Lyle Earl of Inchcape The Estate Office Brocklesby Park Grimsby DN41 8PN (as trustee for the 7th Will Trust - George Pelham Fund)			
6	6/12	Permanent acquisition of subsurface in approximately 68093 square metres of agricultural land, private road and drain (east of Roxton Road, Immingham)	Sir Francis George Windham Brooke The Estate Office Brocklesby Park Grimsby DN41 8PN (as trustee for the 7th Will Trust - George Pelham Fund)  The Right Honourable Charles John Pelham Eighth Earl of Yarborough The Estate Office Brocklesby Park Grimsby DN41 8PN (as trustee for the 7th Will Trust - George Pelham Fund)	James Dixon Roxton Farm Roxton Road Immingham DN40 1NS (trading as A T Dixon & Son)	James Dixon Roxton Farm Roxton Road Immingham DN40 1NS (trading as A T Dixon & Son)	Diamond Transmission Partners Hornsea One Limited Mid City Place 71 High Holborn London WC1V 6BA (as Beneficiary of an Opti Agreement dated 31 October 2012)  National Gas Transmission plc National Grid House Warwick Technology Par Gallows Hill Warwick CV34 6DA (in respect of apparatus) (in respect of rights grant by a Deed dated 9 April



Plans	Plot Ref	<b>Description of Land</b>		Category 1		Category 2
Sheet No.			Owners	Lessees or Tenants	Occupiers	
			The Right Honourable Kenneth Peter Lyle Earl of Inchcape The Estate Office Brocklesby Park Grimsby DN41 8PN (as trustee for the 7th Will Trust - George Pelham Fund)			Unknown (in respect of rights reserved by a Conveyance dated 5 April 1961)  Ørsted (UK) Limited 5 Howick Place London SW1P 1WG (in respect of apparatus)
6	6/13	Permanent acquisition of subsurface in approximately 31949 square metres of agricultural land (north west of Keelby Road, Little London)	S.H. Somerscales Limited Roxton Lane Keelby Grimsby DN41 8JB	None	S.H. Somerscales Limited Roxton Lane Keelby Grimsby DN41 8JB	CityFibre Limited 15 Bedford Street London WC2E 9HE (in respect of apparatus)  National Grid Electricity Transmission plc 1-3 The Strand London WC2N 5EH (in respect of apparatus)
6	6/14	Permanent acquisition of subsurface in approximately 46685 square metres of agricultural land and drains (west of Keelby Road, Little London)	S.H. Somerscales Limited Roxton Lane Keelby Grimsby DN41 8JB	None	S.H. Somerscales Limited Roxton Lane Keelby Grimsby DN41 8JB	National Grid Electricity Transmission plc 1-3 The Strand London WC2N 5EH (in respect of rights granted by a Deed dated 12 January 2022)



	Part 1: Nam	es and addresses for service	ce of each person with	Categories 1 and 2 as	defined in Section 57 of	of the 2008 Act
Plans	Plot Ref	<b>Description of Land</b>		Category 1		Category 2
Sheet No.			Owners	<b>Lessees or Tenants</b>	Occupiers	
6	6/15	Permanent acquisition of subsurface in approximately 5735 square metres of agricultural land (west of Keelby Road, Little London)	Steven Shepherd Bungalow Greenlands Farm Stallingborough Road Grimsby DN41 8JD	None	Steven Shepherd Bungalow Greenlands Farm Stallingborough Road Grimsby DN41 8JD	National Grid Electricity Transmission plc 1-3 The Strand London WC2N 5EH (in respect of rights granted by a Deed dated 12 January 2022)  Optimus Wind Limited 5 Howick Place London SW1P 1WG (as Beneficiary of Unilateral Notices dated 30 October 2012 and 15 January 2015)  Ørsted (UK) Limited 5 Howick Place London SW1P 1WG (in respect of apparatus)
7	7/1	Permanent acquisition of subsurface in approximately 788 square metres of agricultural land and hedgerow (north of Keelby Road, Little London)	Steven Shepherd Bungalow Greenlands Farm Stallingborough Road Grimsby DN41 8JD	None	Steven Shepherd Bungalow Greenlands Farm Stallingborough Road Grimsby DN41 8JD	Cadent Gas Limited Pilot Way Ansty Park Ansty Coventry CV7 9JU (in respect of apparatus)



Plans	Plot Ref	Description of Land		Category 1		Category 2
Sheet No.			Owners	Lessees or Tenants	Occupiers	
						National Gas Transmissi plc National Grid House Warwick Technology Par Gallows Hill Warwick CV34 6DA (in respect of rights grant by a Deed dated 2 May 1969)  National Grid Electricity Transmission plc 1-3 The Strand London WC2N 5EH (in respect of rights grant by a Deed dated 12 January 2022)  Northern Powergrid Limit Lloyds Court 78 Grey Street Newcastle upon Tyne NE1 6AF (in respect of apparatus)  Optimus Wind Limited 5 Howick Place London SW1P 1WG



Plans	Plot Ref	<b>Description of Land</b>		Category 1		Category 2
Sheet No.			Owners	Lessees or Tenants	Occupiers	
						(as Beneficiary of Unilatera Notices dated 30 October 2012 and 15 January 2015
7	7/2	Permanent acquisition of subsurface in approximately 4807 square metres of agricultural land and hedgerow (north of Keelby Road, Little London)	Steven Shepherd Bungalow Greenlands Farm Stallingborough Road Grimsby DN41 8JD	None	Steven Shepherd Bungalow Greenlands Farm Stallingborough Road Grimsby DN41 8JD	Cadent Gas Limited Pilot Way Ansty Park Ansty Coventry CV7 9JU (in respect of apparatus)  National Gas Transmission plc National Grid House Warwick Technology Park Gallows Hill Warwick CV34 6DA (in respect of rights grante by a Deed dated 2 May 1969)  National Grid Electricity Transmission plc 1-3 The Strand London WC2N 5EH (in respect of rights grante by a Deed dated 12 January 2022)



	Part 1: Nan	nes and addresses for servi	ce of each person with	Categories 1 and 2 as	defined in Section 57	of the 2008 Act
Plans	Plot Ref	<b>Description of Land</b>		Category 1		Category 2
Sheet No.			Owners	<b>Lessees or Tenants</b>	Occupiers	
						Northern Powergrid Limited Lloyds Court 78 Grey Street Newcastle upon Tyne NE1 6AF (in respect of apparatus)  Optimus Wind Limited 5 Howick Place London SW1P 1WG (as Beneficiary of Unilateral Notices dated 30 October 2012 and 15 January 2015)  Ørsted (UK) Limited 5 Howick Place London SW1P 1WG (in respect of apparatus)
7	7/3	Permanent acquisition of subsurface in approximately 630 square metres of public road (Keelby Road) and verge (Little London)	North East Lincolnshire Borough Council Municipal Offices Town Hall Square Grimsby Lincolnshire DN31 1HU (as highway authority)  S.H. Somerscales Limited	None	North East Lincolnshire Borough Council Municipal Offices Town Hall Square Grimsby Lincolnshire DN31 1HU (as highway authority)	BT Limited 1 Braham Street London E1 8EE (in respect of apparatus)  Northern Powergrid Limited Lloyds Court 78 Grey Street Newcastle upon Tyne NE1 6AF (in respect of apparatus)



Plans	Plot Ref	Description of Land		Category 1		Category 2
Sheet No.			Owners	Lessees or Tenants	Occupiers	
			Roxton Lane Keelby Grimsby DN41 8JB (in respect of subsoil to half width) Steven Shepherd Bungalow Greenlands Farm Stallingborough Road Grimsby DN41 8JD (in respect of subsoil to half width)			
7	7/4	Permanent acquisition of subsurface in approximately 528 square metres of public road (Keelby Road) and verges (Little London)	North East Lincolnshire Borough Council Municipal Offices Town Hall Square Grimsby Lincolnshire DN31 1HU (as highway authority)  S.H. Somerscales Limited Roxton Lane Keelby Grimsby DN41 8JB	None	North East Lincolnshire Borough Council Municipal Offices Town Hall Square Grimsby Lincolnshire DN31 1HU (as highway authority)	BT Limited 1 Braham Street London E1 8EE (in respect of apparatus)  Northern Powergrid Limited Lloyds Court 78 Grey Street Newcastle upon Tyne NE1 6AF (in respect of apparatus)  Ørsted (UK) Limited 5 Howick Place London SW1P 1WG



Plans	Plot Ref	Description of Land		Category 1		Category 2
Sheet No.			Owners	Lessees or Tenants	Occupiers	
			(in respect of subsoil to half width)  Steven Shepherd Bungalow Greenlands Farm Stallingborough Road Grimsby DN41 8JD (in respect of subsoil to half width)			(in respect of apparatus)
7	7/5	Permanent acquisition of subsurface in approximately 466 square metres of agricultural land (south of Keelby Road, Little London)	S.H. Somerscales Limited Roxton Lane Keelby Grimsby DN41 8JB	None	S.H. Somerscales Limited Roxton Lane Keelby Grimsby DN41 8JB	National Grid Electricity Transmission plc 1-3 The Strand London WC2N 5EH (in respect of rights grante by a Deed dated 12 January 2022)  Ørsted (UK) Limited 5 Howick Place London SW1P 1WG (in respect of apparatus)
7	7/6	Permanent acquisition of subsurface in approximately 8881 square metres of agricultural land (south of Keelby Road, Little London)	S.H. Somerscales Limited Roxton Lane Keelby Grimsby DN41 8JB	None	S.H. Somerscales Limited Roxton Lane Keelby Grimsby DN41 8JB	National Grid Electricity Transmission plc 1-3 The Strand London WC2N 5EH



Plans	Plot Ref	Description of Land		Category 1		Category 2
Sheet No.			Owners	Lessees or Tenants	Occupiers	
7	7/7	Permanent acquisition of subsurface in approximately 41387 square metres of agricultural land, drain and hedgerow (south of Keelby Road, Little London)	S.H. Somerscales Limited Roxton Lane Keelby Grimsby DN41 8JB	None	S.H. Somerscales Limited Roxton Lane Keelby Grimsby DN41 8JB	(in respect of rights granted by a Deed dated 12 January 2022)  Ørsted (UK) Limited 5 Howick Place London SW1P 1WG (in respect of apparatus)  National Grid Electricity Transmission plc 1-3 The Strand London WC2N 5EH (in respect of rights granted by a Deed dated 12 January 2022)  Northern Powergrid Limited Lloyds Court 78 Grey Street Newcastle upon Tyne NE1 6AF (in respect of apparatus)
7	7/8	Permanent acquisition of subsurface in approximately 10672 square metres of agricultural land, telecommunication	S.H. Somerscales Limited Roxton Lane Keelby Grimsby DN41 8JB	None	North East Lincolnshire Borough Council Municipal Offices Town Hall Square Grimsby	National Grid Electricity Transmission plc 1-3 The Strand London WC2N 5EH (in respect of apparatus)



Plans	Plot Ref	<b>Description of Land</b>		Category 1		
Sheet No.			Owners	Lessees or Tenants	Occupiers	
		apparatus and public footpath (No.26) (south of Keelby Road, Little London)			Lincolnshire DN31 1HU (in respect of public footpath No.26)  S.H. Somerscales Limited Roxton Lane Keelby Grimsby DN41 8JB	
7	7/9	Permanent acquisition of subsurface in approximately 394 square metres of drain (North Beck Drain), public footpath (No.26), footbridge and hedgerow (south east of Keelby Road, Little London)	Jennifer Barbara Burt Field House Grimsby DN37 8NN (as riparian owner up to half width)  Mark Needham Burt Riby Grange Grimsby DN37 8NT (as riparian owner up to half width)  S.H. Somerscales Limited Roxton Lane Keelby Grimsby	None	North East Lincolnshire Borough Council Municipal Offices Town Hall Square Grimsby Lincolnshire DN31 1HU (in respect of public footpath No.26)  North East Lindsey Drainage Board Witham House Meadow Lane North Hykeham Lincoln LN6 9GJ (in respect of drain)	National Grid Electricity Transmission plc 1-3 The Strand London WC2N 5EH (in respect of apparatus



Plans	Plot Ref	<b>Description of Land</b>		Category 1		
Sheet No.			Owners	<b>Lessees or Tenants</b>	Occupiers	
			(as riparian owner up to half width)			
7	7/10	Permanent acquisition of subsurface in approximately 81717 square metres of agricultural land, drain (North Beck Drain), footbridge, public footpath (No.26) and hedgerow (west of Riby Road, A1173, Little London)	Jennifer Barbara Burt Field House Grimsby DN37 8NN  Mark Needham Burt Riby Grange Grimsby DN37 8NT  Unknown (in respect of subsoil)	J.G. Fisher Limited Gunnerby Farm Hatcliffe Grimsby North East Lincolnshire DN37 0SP	J.G. Fisher Limited Gunnerby Farm Hatcliffe Grimsby North East Lincolnshire DN37 0SP  North East Lincolnshire Borough Council Municipal Offices Town Hall Square Grimsby Lincolnshire DN31 1HU (in respect of public footpath No.26)  North East Lindsey Drainage Board Witham House Meadow Lane North Hykeham Lincoln LN6 9GJ (in respect of drain)	Crude Oil Terminals (Humber) Limited 7th Floor 200-202 Aldersgate Street London EC1A 4HD (trading as Phillips 66 Limited) (in respect of rights grante by a Deed dated 31 March 1969)  Lloyds Bank plc 25 Gresham Street London EC2V 7HN (as Mortgagee for Elaine Mary Burt, Mark Needham Burt and Jennifer Barbara Burt) (in respect of Grange Farr Riby Road, Stallingborough, Grimsby, DN41 8BU)  National Grid Electricity Transmission plc 1-3 The Strand London WC2N 5EH



Plans	Plot Ref	<b>Description of Land</b>		Category 1		Category 2
Sheet No.			Owners	Lessees or Tenants	Occupiers	
						(in respect of apparatus)  Unknown (in respect of rights granted by a Conveyance dated 2 July 1964)
8	8/1	Permanent acquisition of subsurface in approximately 5215 square metres of agricultural land and access track (north west of Riby Road, Stallingborough)	Jennifer Barbara Burt Field House Grimsby DN37 8NN  Mark Needham Burt Riby Grange Grimsby DN37 8NT  Unknown (in respect of subsoil)	J.G. Fisher Limited Gunnerby Farm Hatcliffe Grimsby North East Lincolnshire DN37 0SP	J.G. Fisher Limited Gunnerby Farm Hatcliffe Grimsby North East Lincolnshire DN37 0SP	Crude Oil Terminals (Humber) Limited 7th Floor 200-202 Aldersgate Street London EC1A 4HD (trading as Phillips 66 Limited) (in respect of rights granted by a Deed dated 31 March 1969)  Lloyds Bank plc 25 Gresham Street London EC2V 7HN (as Mortgagee for Elaine Mary Burt, Mark Needham Burt and Jennifer Barbara Burt) (in respect of Grange Farm Riby Road, Stallingborough, Grimsby, DN41 8BU)



Plans	Plot Ref	<b>Description of Land</b>	Category 1			Category 2
Sheet No.			Owners	<b>Lessees or Tenants</b>	Occupiers	
3	8/2	Permanent acquisition of subsurface in approximately 43516 square metres of agricultural land, access track and hedgerow (northwest of Riby Road, A1173, Stallingborough)	Jennifer Barbara Burt Field House Grimsby DN37 8NN Mark Needham Burt Riby Grange Grimsby DN37 8NT Unknown (in respect of subsoil)	J.G. Fisher Limited Gunnerby Farm Hatcliffe Grimsby North East Lincolnshire DN37 0SP	J.G. Fisher Limited Gunnerby Farm Hatcliffe Grimsby North East Lincolnshire DN37 0SP	National Grid Electricity Transmission plc 1-3 The Strand London WC2N 5EH (in respect of apparatus)  Unknown (in respect of rights gran by a Conveyance dated July 1964)  Crude Oil Terminals (Humber) Limited 7th Floor 200-202 Aldersgate Stre London EC1A 4HD (trading as Phillips 66 Limited) (in respect of rights gran by a Deed dated 31 Man 1969)  Lloyds Bank plc 25 Gresham Street London EC2V 7HN (as Mortgagee for Elaine Mary Burt, Mark Needha Burt and Jennifer Barbar



		nes and addresses for service	ce of each person with	Categories 1 and 2 as	defined in Section 57 of	
Plans Sheet No.	Plot Ref	<b>Description of Land</b>		Category 1		Category 2
Sheet No.			Owners	<b>Lessees or Tenants</b>	Occupiers	
						(in respect of Grange Farm, Riby Road, Stallingborough, Grimsby, DN41 8BU)  National Grid Electricity Transmission plc 1-3 The Strand London WC2N 5EH (in respect of apparatus)  Unknown (in respect of rights granted by a Conveyance dated 2 July 1964)
8	8/3	Permanent acquisition of subsurface in approximately 2067 square metres of public road (Riby Road) and verge (Stallingborough)	Jennifer Barbara Burt Field House Grimsby DN37 8NN (in respect of subsoil)  Mark Needham Burt Riby Grange Grimsby DN37 8NT (in respect of subsoil)  North East Lincolnshire Borough Council	None	North East Lincolnshire Borough Council Municipal Offices Town Hall Square Grimsby Lincolnshire DN31 1HU (as highway authority)	None



Plans	Plot Ref	<b>Description of Land</b>		Category 1		Category 2
Sheet No.			Owners	Lessees or Tenants	Occupiers	
			Municipal Offices Town Hall Square Grimsby Lincolnshire DN31 1HU (as highway authority)			
8	8/4	Permanent acquisition of subsurface in approximately 1004 square metres of agricultural land and drain (east of Riby Road, Riby, Grimsby)	J.G. Fisher Limited Gunnerby Farm Hatcliffe Grimsby North East Lincolnshire DN37 0SP	None	J.G. Fisher Limited Gunnerby Farm Hatcliffe Grimsby North East Lincolnshire DN37 0SP	Handelsbanken plc 3 Thomas Moore Square London E1W 1WY (as Mortgagee for J G Fisher Limited) (in respect of land on the east side of Riby Road, Riby, Grimsby)  Unknown (in respect of rights reserved in a Transfer dated 18 December 2015)
8	8/5	Permanent acquisition of subsurface in approximately 8651 square metres of agricultural land and hedgerow (south of Riby Road, A1173, Stallingborough)	Jennifer Barbara Burt Field House Grimsby DN37 8NN Mark Needham Burt Riby Grange Grimsby DN37 8NT	J.G. Fisher Limited Gunnerby Farm Hatcliffe Grimsby North East Lincolnshire DN37 0SP	J.G. Fisher Limited Gunnerby Farm Hatcliffe Grimsby North East Lincolnshire DN37 0SP	Crude Oil Terminals (Humber) Limited 7th Floor 200-202 Aldersgate Street London EC1A 4HD (in respect of rights granted by a Deed dated 6 December 1968)



	Part 1: Nam	es and addresses for service	ce of each person with	Categories 1 and 2 as	defined in Section 57	of the 2008 Act
Plans	Plot Ref	Description of Land		Category 1		Category 2
Sheet No.			Owners	Lessees or Tenants	Occupiers	
						Lloyds Bank plc 25 Gresham Street London EC2V 7HN (as Mortgagee for Elaine Mary Burt, Mark Needham Burt and Jennifer Barbara Burt) (in respect of Grange Farm, Riby Road, Stallingborough, Grimsby (DN41 8BU))  Optimus Wind Limited 5 Howick Place London SW1P 1WG (as Beneficiary of a Unilateral Notice dated 5 November 2012)
8	8/6	Permanent acquisition of subsurface in approximately 194 square metres of agricultural land and hedgerow (south of Riby Road, A1173, Stallingborough)	Jennifer Barbara Burt Field House Grimsby DN37 8NN Mark Needham Burt Riby Grange Grimsby DN37 8NT	J.G. Fisher Limited Gunnerby Farm Hatcliffe Grimsby North East Lincolnshire DN37 0SP	J.G. Fisher Limited Gunnerby Farm Hatcliffe Grimsby North East Lincolnshire DN37 0SP	Crude Oil Terminals (Humber) Limited 7th Floor 200-202 Aldersgate Street London EC1A 4HD (in respect of rights granted by a Deed dated 6 December 1968)



		es and addresses for service	ce of each person with	Categories 1 and 2 as	defined in Section 57	
Plans Sheet No.	Plot Ref	Description of Land		Category 1		Category 2
Sneet No.			Owners	Lessees or Tenants	Occupiers	
						Lloyds Bank plc 25 Gresham Street London EC2V 7HN (as Mortgagee for Elaine Mary Burt, Mark Needham Burt and Jennifer Barbara Burt) (in respect of Grange Farm, Riby Road, Stallingborough, Grimsby (DN41 8BU))  Optimus Wind Limited 5 Howick Place London SW1P 1WG (as Beneficiary of a Unilateral Notice dated 5 November 2012)
8	8/7	Permanent acquisition of subsurface in approximately 292 square metres of agricultural land, drain and hedgerow (south of Riby Road, A1173, Stallingborough)	J.G. Fisher Limited Gunnerby Farm Hatcliffe Grimsby North East Lincolnshire DN37 0SP	None	J.G. Fisher Limited Gunnerby Farm Hatcliffe Grimsby North East Lincolnshire DN37 0SP	Handelsbanken plc 3 Thomas Moore Square London E1W 1WY (as Mortgagee for J G Fisher Limited) (in respect of land on the east side of Riby Road, Riby, Grimsby)



Plans	Plot Ref	<b>Description of Land</b>		Category 1		Category 2
Sheet No.			Owners	Lessees or Tenants	Occupiers	
						Unknown (in respect of rights reserved in a Transfer dated 18 December 2015
8	8/8	Permanent acquisition of subsurface in approximately 34555 square metres of agricultural land, hedgerow and drain (south of Riby Road, A1173, Stallingborough)	J.G. Fisher Limited Gunnerby Farm Hatcliffe Grimsby North East Lincolnshire DN37 0SP	None	J.G. Fisher Limited Gunnerby Farm Hatcliffe Grimsby North East Lincolnshire DN37 0SP	Handelsbanken plc 3 Thomas Moore Square London E1W 1WY (as Mortgagee for J G Fisher Limited) (in respect of land on the east side of Riby Road, Riby, Grimsby)  Unknown (in respect of rights reserved in a Transfer dated 18 December 2015)
8	8/9	Permanent acquisition of subsurface in approximately 28902 square metres of agricultural land, drain and hedgerow (north of Wells Road, Stallingborough)	Julie Mary Hoyes Brickfield House South Marsh Road Grimsby DN41 8BY  Philip John Hoyes Brickfield House South Marsh Road Grimsby DN41 8BY	None	Julie Mary Hoyes Brickfield House South Marsh Road Grimsby DN41 8BY  Philip John Hoyes Brickfield House South Marsh Road Grimsby DN41 8BY	None



Plans	Plot Ref	Description of Land	Category 1			Category 2
Sheet No.			Owners	Lessees or Tenants	Occupiers	
			Timothy James Hoyes Brickfield House South Marsh Road Grimsby DN41 8BY		Timothy James Hoyes Brickfield House South Marsh Road Grimsby DN41 8BY	
8	8/10	Permanent acquisition of subsurface in approximately 1059 square metres of public road (Wells Road) verge and hedgerow (Stallingborough)	Aylesby Manor Farms Limited Manor Farm Grimsby DN37 7AW (in respect of subsoil to half width)  Julie Mary Hoyes Brickfield House South Marsh Road Grimsby DN41 8BY (in respect of subsoil to half width)  Philip John Hoyes Brickfield House South Marsh Road Grimsby DN41 8BY (in respect of subsoil to half width)	None	Lincolnshire County Council County Offices Newland Lincoln LN1 1YL (as highway authority)	None



Plans Sheet No.	Plot Ref	<b>Description of Land</b>		Category 1		Category 2
Sneet No.			Owners	<b>Lessees or Tenants</b>	Occupiers	
			Timothy James Hoyes Brickfield House South Marsh Road Grimsby DN41 8BY (in respect of subsoil to half width)  Lincolnshire County Council County Offices Newland Lincoln LN1 1YL (as highway authority)			
8	8/11	Permanent acquisition of subsurface in approximately 32218 square metres of agricultural land and hedgerow (south of Wells Road, Stallingborough)	Aylesby Manor Farms Limited Manor Farm Grimsby DN37 7AW	None	Aylesby Manor Farms Limited Manor Farm Grimsby DN37 7AW	Aura Power Solar UK 5 Ltd 30 Queen Square Penthouse Office Bristol BS1 4ND (as Beneficiary of an Option Agreement dated 30 September 2020) Lloyds Bank plc 25 Gresham Street London EC2V 7HN (as Mortgagee for Aylesby Manor Farms Limited)



Plans	Plot Ref	Description of Land		Category 1		Category 2
Sheet No.			Owners	Lessees or Tenants	Occupiers	
						(in respect of land on the south east side of Wells Road, Riby, Grimsby)  Peter Vergette Limited Regent's Court Princess Street Hull HU2 8BA (in respect of rights reserved by a Transfer dated 18 December 2015
9	9/1	Temporary possession and use of approximately 350 square metres of access splay, lay-by and verge (north of Barton Street, A18, Aylesby)	David Andrew John Spilman The Coach House Aylesby Manor Farms Grimsby DN37 7AW (in respect of subsoil)  Joanna Claire Spilman 420 Brentwood Road Gidea Park Romford RM2 6DH (in respect of subsoil)  Lincolnshire County Council County Offices Newland	None	Lincolnshire County Council County Offices Newland Lincoln LN1 1YL (as highway authority)	BT Limited 1 Braham Street London E1 8EE (in respect of apparatus)  Northern Powergrid Limite Lloyds Court 78 Grey Street Newcastle upon Tyne NE1 6AF (in respect of apparatus)



Plans	Plot Ref	Description of Land		Category 1		Category 2
Sheet No.			Owners	Lessees or Tenants	Occupiers	
			Lincoln LN1 1YL (as highway authority)			
9	9/2	Permanent acquisition of subsurface in approximately 5601 square metres of agricultural land (north of Barton Street, A18, Stallingborough)	Aylesby Manor Farms Limited Manor Farm Grimsby DN37 7AW	None	Aylesby Manor Farms Limited Manor Farm Grimsby DN37 7AW	Aura Power Solar UK 5 Ltd 30 Queen Square Penthouse Office Bristol BS1 4ND (as Beneficiary of an Option Agreement dated 30 September 2020)  Lloyds Bank plc 25 Gresham Street London EC2V 7HN (as Mortgagee for Aylesby Manor Farms Limited) (in respect of land on the south east side of Wells Road, Riby, Grimsby)  Peter Vergette Limited Regent's Court Princess Street Hull HU2 8BA (in respect of rights reserved by a Transfer dated 18 December 2015)



Plans	Plot Ref	<b>Description of Land</b>		Category 1		Category 2
Sheet No.			Owners	Lessees or Tenants	Occupiers	
9	9/3	Temporary possession and use of approximately 38 square metres of public road (Barton Street, A18) and verge (Aylesby)	Lincolnshire County Council County Offices Newland Lincoln LN1 1YL	None	Lincolnshire County Council County Offices Newland Lincoln LN1 1YL	None
9	9/4	Permanent acquisition of subsurface in approximately 22390 square metres of agricultural land and hedgerow (south of Barton Street, A18, Aylesby)	David Andrew John Spilman The Coach House Aylesby Manor Farms Grimsby DN37 7AW  Joanna Claire Spilman 420 Brentwood Road Gidea Park Romford RM2 6DH	None	David Andrew John Spilman The Coach House Aylesby Manor Farms Grimsby DN37 7AW  Joanna Claire Spilman 420 Brentwood Road Gidea Park Romford RM2 6DH	Aura Power Solar UK 5 Ltd 30 Queen Square Penthouse Office Bristol BS1 4ND (as Beneficiary of an Option Agreement dated 30 September 2020)  Unknown (in respect of rights granted by a Deed dated 1 September 1990)  Unknown (in respect of rights granted by a Deed dated 1 June 1987)  Unknown (in respect of rights granted by a Deed dated 1 June 1987)  Unknown (in respect of rights granted by a Deed dated 1 September 1990)



Plans	Plot Ref	<b>Description of Land</b>		Category 1		Category 2
Sheet No.			Owners	Lessees or Tenants	Occupiers	
9	9/5	Permanent acquisition of subsurface in approximately 142 square metres of public road (Barton Street, A18) hedegrow and verge (Aylesby)	North East Lincolnshire Borough Council Municipal Offices Town Hall Square Grimsby Lincolnshire DN31 1HU	None	North East Lincolnshire Borough Council Municipal Offices Town Hall Square Grimsby Lincolnshire DN31 1HU	BT Limited 1 Braham Street London E1 8EE (in respect of apparatus)
9	9/6	Temporary possession and use of approximately 2 square metres of public road (Barton Street, A18) and verge (Aylesby)	Lincolnshire County Council County Offices Newland Lincoln LN1 1YL	None	Lincolnshire County Council County Offices Newland Lincoln LN1 1YL	None
9	9/7	Permanent acquisition of subsurface in approximately 29 square metres of lay-by and verge (north of Barton Street, A18, Aylesby)	David Andrew John Spilman The Coach House Aylesby Manor Farms Grimsby DN37 7AW (in respect of subsoil to half width)  Joanna Claire Spilman 420 Brentwood Road Gidea Park Romford RM2 6DH	None	Lincolnshire County Council County Offices Newland Lincoln LN1 1YL (as highway authority)	BT Limited 1 Braham Street London E1 8EE (in respect of apparatus)  Northern Powergrid Limited Lloyds Court 78 Grey Street Newcastle upon Tyne NE1 6AF (in respect of apparatus)



Plans	Plot Ref	<b>Description of Land</b>		Category 1		Category 2
Sheet No.			Owners	Lessees or Tenants	Occupiers	
			(in respect of subsoil to half width)  Lincolnshire County Council County Offices Newland Lincoln LN1 1YL (as highway authority)			
9	9/8	Permanent acquisition of subsurface in approximately 86 square metres of lay-by and verge (north of Barton Street, A18, Aylesby)	David Andrew John Spilman The Coach House Aylesby Manor Farms Grimsby DN37 7AW (in respect of subsoil to half width)  Joanna Claire Spilman 420 Brentwood Road Gidea Park Romford RM2 6DH (in respect of subsoil to half width)  North East Lincolnshire Borough Council	None	North East Lincolnshire Borough Council Municipal Offices Town Hall Square Grimsby Lincolnshire DN31 1HU (as highway authority)	BT Limited 1 Braham Street London E1 8EE (in respect of apparatus)  Northern Powergrid Limite Lloyds Court 78 Grey Street Newcastle upon Tyne NE1 6AF (in respect of apparatus)



Plans	Plot Ref	<b>Description of Land</b>		Category 1		Category 2
Sheet No.			Owners	Lessees or Tenants	Occupiers	
			Grimsby Lincolnshire DN31 1HU (as highway authority)			
9	9/9	Permanent acquisition of subsurface in approximately 3670 square metres of public road (Barton Street, A18) and verge (Aylesby)	North East Lincolnshire Borough Council Municipal Offices Town Hall Square Grimsby Lincolnshire DN31 1HU	None	North East Lincolnshire Borough Council Municipal Offices Town Hall Square Grimsby Lincolnshire DN31 1HU	BT Limited 1 Braham Street London E1 8EE (in respect of apparatus)
9	9/10	Permanent acquisition of subsurface in approximately 1532 square metres of lay-by and verge (north of Barton Street, A18, Aylesby)	David Andrew John Spilman The Coach House Aylesby Manor Farms Grimsby DN37 7AW (in respect of subsoil to half width)  Joanna Claire Spilman 420 Brentwood Road Gidea Park Romford RM2 6DH (in respect of subsoil to half width)	None	North East Lincolnshire Borough Council Municipal Offices Town Hall Square Grimsby Lincolnshire DN31 1HU (as highway authority)	Northern Powergrid Limite Lloyds Court 78 Grey Street Newcastle upon Tyne NE1 6AF (in respect of apparatus)



Plans	Plot Ref	<b>Description of Land</b>		Category 1		Category 2
Sheet No.			Owners	Lessees or Tenants	Occupiers	
			North East Lincolnshire Borough Council Municipal Offices Town Hall Square Grimsby Lincolnshire DN31 1HU (as highway authority)			
9	9/11	Permanent acquisition of subsurface in approximately 97524 square metres of agricultural land, copse, hedgerows and drain (north of Barton Street, A18, Aylesby)	Aylesby Manor Farms Limited Manor Farm Grimsby DN37 7AW	None	Aylesby Manor Farms Limited Manor Farm Grimsby DN37 7AW	Aura Power Solar UK 5 Ltd 30 Queen Square Penthouse Office Bristol BS1 4ND (as Beneficiary of an Option Agreement dated 30 September 2020)  Lloyds Bank plc 25 Gresham Street London EC2V 7HN (as Mortgagee for Aylesby Manor Farms Limited) (in respect of land on the south east side of Wells Road, Riby, Grimsby)  Peter Vergette Limited Regent's Court



Plans	Plot Ref	Description of Land		Category 1		Category 2
Sheet No.			Owners	Lessees or Tenants	Occupiers	
						HU2 8BA (in respect of rights reserved by a Transfer dated 18 December 2015)
9	9/12	Permanent acquisition of subsurface in approximately 16060 square metres of agricultural land, public footpath (No.116) and hedgerow (north of Barton Street, A18, Aylesby)	David Andrew John Spilman The Coach House Aylesby Manor Farms Grimsby DN37 7AW  Joanna Claire Spilman 420 Brentwood Road Gidea Park Romford RM2 6DH	None	David Andrew John Spilman The Coach House Aylesby Manor Farms Grimsby DN37 7AW  Joanna Claire Spilman 420 Brentwood Road Gidea Park Romford RM2 6DH  North East Lincolnshire Borough Council Municipal Offices Town Hall Square Grimsby Lincolnshire DN31 1HU (in respect of public footpath No.116)	Aura Power Solar UK 5 Ltd 30 Queen Square Penthouse Office Bristol BS1 4ND (as Beneficiary of an Option Agreement dated 30 September 2020)  Diamond Transmission Partners Hornsea One Limited Mid City Place 71 High Holborn London WC1V 6BA (as Beneficiary of an Option Agreement dated 30 October 2012)  Optimus Wind Limited 5 Howick Place London SW1P 1WG (as Beneficiary of a Unilateral Notice dated 30 October 2012)



Plans	Plot Ref	<b>Description of Land</b>		Category 1		Category 2
Sheet No.			Owners	Lessees or Tenants	Occupiers	
						Unknown (in respect of rights grante by a Deed dated 1 June 1987)  Unknown (in respect of rights reserved in a Deed dated September 1990)
9	9/13	Temporary possession and use of approximately 977 square metres of lay-by and grass verge (north of Barton Street, A18, Aylesby)	David Andrew John Spilman The Coach House Aylesby Manor Farms Grimsby DN37 7AW (in respect of subsoil)  Joanna Claire Spilman 420 Brentwood Road Gidea Park Romford RM2 6DH (in respect of subsoil)  North East Lincolnshire Borough Council Municipal Offices Town Hall Square Grimsby	None	North East Lincolnshire Borough Council Municipal Offices Town Hall Square Grimsby Lincolnshire DN31 1HU (as highway authority)	BT Limited 1 Braham Street London E1 8EE (in respect of apparatus)  Northern Powergrid Limite Lloyds Court 78 Grey Street Newcastle upon Tyne NE1 6AF (in respect of apparatus)



Plans	Plot Ref	<b>Description of Land</b>		Category 1		Category 2
Sheet No.			Owners	Lessees or Tenants	Occupiers	
10	10/1	Permanent acquisition of	Lincolnshire DN31 1HU (as highway authority) David Andrew John	None	David Andrew John	Aura Power Solar UK 5 L
		subsurface in approximately 3166 square metres of agricultural land (west of Barton Street, A18, Aylesby)	Spilman The Coach House Aylesby Manor Farms Grimsby DN37 7AW  Joanna Claire Spilman 420 Brentwood Road Gidea Park Romford RM2 6DH		Spilman The Coach House Aylesby Manor Farms Grimsby DN37 7AW  Joanna Claire Spilman 420 Brentwood Road Gidea Park Romford RM2 6DH	30 Queen Square Penthouse Office Bristol BS1 4ND (as Beneficiary of an Opti Agreement dated 30 September 2020)  Unknown (in respect of rights grante by a Deed dated 1 September 1990)  Unknown (in respect of rights grante by a Deed dated 1 June 1987)  Unknown (in respect of rights grante by a Deed dated 1 June 1987)  Unknown (in respect of rights reserved in a Deed dated September 1990)



	Part 1: Nan	nes and addresses for service	ce of each person with	Categories 1 and 2 as	defined in Section 57 of	of the 2008 Act
Plans	Plot Ref	<b>Description of Land</b>		Category 1		Category 2
Sheet No.			Owners	<b>Lessees or Tenants</b>	Occupiers	
10	10/2	Permanent acquisition of subsurface in approximately 26486 square metres of agricultural land (west of Barton Street, A18, Aylesby)	David Andrew John Spilman The Coach House Aylesby Manor Farms Grimsby DN37 7AW  Joanna Claire Spilman 420 Brentwood Road Gidea Park Romford RM2 6DH	None	David Andrew John Spilman The Coach House Aylesby Manor Farms Grimsby DN37 7AW Joanna Claire Spilman 420 Brentwood Road Gidea Park Romford RM2 6DH	Aura Power Solar UK 5 Ltd 30 Queen Square Penthouse Office Bristol BS1 4ND (as Beneficiary of an Option Agreement dated 30 September 2020)  Unknown (in respect of rights granted by a Deed dated 1 September 1990)  Unknown (in respect of rights granted by a Deed dated 1 June 1987)  Unknown (in respect of rights granted by a Deed dated 1 June 1987)  Unknown (in respect of rights reserved in a Deed dated 1 September 1990)
10	10/3	Permanent acquisition of subsurface in approximately 9735 square metres of agricultural land and hedgerow (west of Barton Street, A18, Aylesby)	David Andrew John Spilman The Coach House Aylesby Manor Farms Grimsby DN37 7AW	None	David Andrew John Spilman The Coach House Aylesby Manor Farms Grimsby DN37 7AW	Aura Power Solar UK 5 Ltd 30 Queen Square Penthouse Office Bristol BS1 4ND (as Beneficiary of an Option Agreement dated 30 September 2020)



Plans	Plot Ref	<b>Description of Land</b>		Category 1		Category 2
Sheet No.			Owners	Lessees or Tenants	Occupiers	
			Joanna Claire Spilman 420 Brentwood Road Gidea Park Romford RM2 6DH		Joanna Claire Spilman 420 Brentwood Road Gidea Park Romford RM2 6DH	Unknown (in respect of rights granted by a Deed dated 1 September 1990)  Unknown (in respect of rights granted by a Deed dated 1 June 1987)  Unknown (in respect of rights reserved in a Deed dated 1 September 1990)
10	10/4	Permanent acquisition of subsurface in approximately 852 square metres of public road (Washingdales Lane) and verge (Aylesby)	David Andrew John Spilman The Coach House Aylesby Manor Farms Grimsby DN37 7AW (in respect of subsoil)  Joanna Claire Spilman 420 Brentwood Road Gidea Park Romford RM2 6DH (in respect of subsoil)	None	North East Lincolnshire Borough Council Municipal Offices Town Hall Square Grimsby Lincolnshire DN31 1HU (as highway authority)	Aura Power Solar UK 5 Ltd 30 Queen Square Penthouse Office Bristol BS1 4ND (as Beneficiary of an Option Agreement dated 30 September 2020)  Unknown (in respect of rights granted by a Deed dated 1 June 1987)  Unknown



Plans	Plot Ref	<b>Description of Land</b>		Category 1		Category 2
Sheet No.			Owners	<b>Lessees or Tenants</b>	Occupiers	
			North East Lincolnshire Borough Council Municipal Offices Town Hall Square Grimsby Lincolnshire DN31 1HU (as highway authority)			(in respect of rights granted by a Deed dated 1 September 1990)  Unknown (in respect of rights reserved in a Deed dated 1 September 1990)
10	10/5	Permanent acquisition of approximately 393 square metres of public road (Washingdales Lane), verge and hedgerow (Aylesby)	David Andrew John Spilman The Coach House Aylesby Manor Farms Grimsby DN37 7AW (in respect of subsoil)  Joanna Claire Spilman 420 Brentwood Road Gidea Park Romford RM2 6DH (in respect of subsoil)  North East Lincolnshire Borough Council Municipal Offices Town Hall Square Grimsby Lincolnshire DN31 1HU	None	North East Lincolnshire Borough Council Municipal Offices Town Hall Square Grimsby Lincolnshire DN31 1HU (as highway authority)	Aura Power Solar UK 5 Ltd 30 Queen Square Penthouse Office Bristol BS1 4ND (as Beneficiary of an Option Agreement dated 30 September 2020)  BT Limited 1 Braham Street London E1 8EE (in respect of apparatus)  Northern Powergrid Limited Lloyds Court 78 Grey Street Newcastle upon Tyne NE1 6AF (in respect of apparatus)



Plans	Plot Ref	<b>Description of Land</b>		Category 1		Category 2
Sheet No.			Owners	Lessees or Tenants	Occupiers	
			(as highway authority)			Unknown (in respect of rights granted by a Deed dated 1 June 1987)  Unknown (in respect of rights granted by a Deed dated 1 September 1990)  Unknown (in respect of rights reserved in a Deed dated 2 September 1990)
10	10/6	Permanent acquisition of approximately 10089 square metres of agricultural land and hedgerow (west of Barton Street, A18, Aylesby)	David Andrew John Spilman The Coach House Aylesby Manor Farms Grimsby DN37 7AW Joanna Claire Spilman 420 Brentwood Road Gidea Park Romford RM2 6DH	None	David Andrew John Spilman The Coach House Aylesby Manor Farms Grimsby DN37 7AW Joanna Claire Spilman 420 Brentwood Road Gidea Park Romford RM2 6DH	None
10	10/7	Permanent acquisition of subsurface in approximately 71759 square metres of	David Andrew John Spilman The Coach House Aylesby Manor Farms	None	David Andrew John Spilman The Coach House Aylesby Manor Farms	None



Plans	Plot Ref	Description of Land		Category 1		Category 2
Sheet No.			Owners	<b>Lessees or Tenants</b>	Occupiers	
		agricultural land and drain (west of Barton Street, A18, Aylesby)	Grimsby DN37 7AW  Joanna Claire Spilman 420 Brentwood Road Gidea Park Romford RM2 6DH		Grimsby DN37 7AW  Joanna Claire Spilman 420 Brentwood Road Gidea Park Romford RM2 6DH	
10	10/8	Permanent rights and temporary use of approximately 3869 square metres of public road (Washingdales Lane) and verges (Aylesby)	David Andrew John Spilman The Coach House Aylesby Manor Farms Grimsby DN37 7AW (in respect of subsoil)  Joanna Claire Spilman 420 Brentwood Road Gidea Park Romford RM2 6DH (in respect of subsoil)  North East Lincolnshire Borough Council Municipal Offices Town Hall Square Grimsby Lincolnshire DN31 1HU	None	North East Lincolnshire Borough Council Municipal Offices Town Hall Square Grimsby Lincolnshire DN31 1HU (as highway authority)	Aura Power Solar UK 5 Ltd 30 Queen Square Penthouse Office Bristol BS1 4ND (as Beneficiary of an Optice Agreement dated 30 September 2020)  BT Limited 1 Braham Street London E1 8EE (in respect of apparatus)  Northern Powergrid Limite Lloyds Court 78 Grey Street Newcastle upon Tyne NE1 6AF (in respect of apparatus)



Plans	Plot Ref	<b>Description of Land</b>		Category 1		Category 2
Sheet No.			Owners	Lessees or Tenants	Occupiers	
						(in respect of rights granted by a Deed dated 1 June 1987)
						Unknown (in respect of rights granted by a Deed dated 1 September 1990)
						Unknown (in respect of rights reserved in a Deed dated 1 September 1990)
10	10/9	Permanent rights and temporary use of approximately 128 square metres of public road (Washingdales Lane) and verges (Aylesby)	David Andrew John Spilman The Coach House Aylesby Manor Farms Grimsby DN37 7AW (in respect of subsoil to half width)  Joanna Claire Spilman 420 Brentwood Road Gidea Park Romford RM2 6DH (in respect of subsoil to half width)	None	North East Lincolnshire Borough Council Municipal Offices Town Hall Square Grimsby Lincolnshire DN31 1HU (as highway authority)	BT Limited 1 Braham Street London E1 8EE (in respect of apparatus)  Northern Powergrid Limited Lloyds Court 78 Grey Street Newcastle upon Tyne NE1 6AF (in respect of apparatus)



Plans	Plot Ref	<b>Description of Land</b>		Category 1		Category 2
Sheet No.			Owners	Lessees or Tenants	Occupiers	
			North East Lincolnshire Borough Council Municipal Offices Town Hall Square Grimsby Lincolnshire DN31 1HU (as highway authority)			
10	10/10	Permanent acquisition of subsurface in approximately 19729 square metres of agricultural land, public bridleway (No.130) and drain (west of Barton Street, A18, Aylesby)	John Ellerker Spilman Aylesby Manor Grimsby DN37 7AW	None	John Ellerker Spilman Aylesby Manor Grimsby DN37 7AW  North East Lincolnshire Borough Council Municipal Offices Town Hall Square Grimsby Lincolnshire DN31 1HU (in respect of public bridleway No.130)	Aylesby Manor Farms Limited Manor Farm Grimsby DN37 7AW (in respect of rights granter in a Deed dated 26 October 2018)  CityFibre Limited 15 Bedford Street London WC2E 9HE (in respect of apparatus)  Heyhill Land Limited 1-3 High Street Dunmow Essex CM6 1UU (as Beneficiary of an Option Agreement dated 13 January 2017)



	Part 1: Nan	nes and addresses for servi	ce of each person with	Categories 1 and 2 as	defined in Section 57	of the 2008 Act
Plans	Plot Ref	<b>Description of Land</b>		Category 1		Category 2
Sheet No.			Owners	Lessees or Tenants	Occupiers	
						Lloyds Bank plc 25 Gresham Street London EC2V 7HN (as Mortgagee for John Ellerker Spilman) (in respect of land at Aylesby, Grimsby)  Unknown (in respect of rights reserved in a Deed dated 25 April 1963)  Unknown (in respect of rights reserved in a Deed dated 12 June 1963)
10	10/11	Permanent acquisition of subsurface in approximately 937 square metres of agricultural land and hedgerow (west of Barton Street, A18, Aylesby)	Jane Elizabeth Clayton The Crofts Barton Street Grimsby DN37 7LW (trading as R, J E & R E Clayton)  Robert Edward Clayton New Farm House	Paul Davey Girsby Grange Farm Burgh-on-Bain Market Rasen LN8 6LA (trading as R.M. & E.F. Davey)	Paul Davey Girsby Grange Farm Burgh-on-Bain Market Rasen LN8 6LA (trading as R.M. & E.F. Davey)	The Agricultural Mortgage Corporation plc Keens House Anton Mill Road Andover Hampshire SP10 2NQ (as Mortgagee for Roger Clayton, Jane Elizabeth Clayton and Robert Edward Clayton)



Plans	Plot Ref	Description of Land		Category 1		Category 2
Sheet No.			Owners	Lessees or Tenants	Occupiers	
			Lopham Lane Grimsby DN37 7JF (trading as R, J E & R E Clayton)  Roger Clayton The Crofts Barton Street Grimsby DN37 7LW (trading as R, J E & R E Clayton)			(in regards of land on the East and West side of Barton Street, Laceby, Grimsby)
10	10/12	Permanent acquisition of subsurface in approximately 14499 square metres of agricultural land and hedgerow (west of Barton Street, A18, Aylesby)	Jane Elizabeth Clayton The Crofts Barton Street Grimsby DN37 7LW (trading as R, J E & R E Clayton)  Robert Edward Clayton New Farm House Lopham Lane Grimsby DN37 7JF (trading as R, J E & R E Clayton)	Paul Davey Girsby Grange Farm Burgh-on-Bain Market Rasen LN8 6LA (trading as R.M. & E.F. Davey)	Paul Davey Girsby Grange Farm Burgh-on-Bain Market Rasen LN8 6LA (trading as R.M. & E.F. Davey)	None



Plans	Plot Ref	Description of Land		Category 1		Category 2
Sheet No.			Owners	Lessees or Tenants	Occupiers	
			Roger Clayton The Crofts Barton Street Grimsby DN37 7LW (trading as R, J E & R E Clayton)			
10	10/13	Permanent rights and temporary use of approximately 4269 square metres of public road (Barton Street, A18) drain, public bridleway (No.130) and verge (Aylesby)	North East Lincolnshire Borough Council Municipal Offices Town Hall Square Grimsby Lincolnshire DN31 1HU	None	North East Lincolnshire Borough Council Municipal Offices Town Hall Square Grimsby Lincolnshire DN31 1HU (in respect of public bridleway No.130)  North East Lincolnshire Borough Council Municipal Offices Town Hall Square Grimsby Lincolnshire DN31 1HU	None
10	10/14	Permanent rights and temporary use of approximately 1127 square metres of public road	North East Lincolnshire Borough Council Municipal Offices Town Hall Square	None	North East Lincolnshire Borough Council Municipal Offices Town Hall Square	None



Plans	Plot Ref	<b>Description of Land</b>		Category 1		Category 2
Sheet No.			Owners	Lessees or Tenants	Occupiers	
		(Barton Street, A18) and verge (Aylesby)	Grimsby Lincolnshire DN31 1HU		Grimsby Lincolnshire DN31 1HU	
10	10/15	Permanent rights and temporary use of approximately 433 square metres of public road (Barton Street, A18), access splay and verge (Aylesby)	North East Lincolnshire Borough Council Municipal Offices Town Hall Square Grimsby Lincolnshire DN31 1HU	None	North East Lincolnshire Borough Council Municipal Offices Town Hall Square Grimsby Lincolnshire DN31 1HU	None
10	10/16	Permanent rights and temporary use of approximately 77 square metres of public road (Barton Street, A18) and verge (Aylesby)	North East Lincolnshire Borough Council Municipal Offices Town Hall Square Grimsby Lincolnshire DN31 1HU	None	North East Lincolnshire Borough Council Municipal Offices Town Hall Square Grimsby Lincolnshire DN31 1HU	BT Limited 1 Braham Street London E1 8EE (in respect of apparatus
11	11/1	Permanent acquisition of subsurface in approximately 2155 square metres of agricultural land (north of A46, Irby Upon Humber)	Jane Elizabeth Clayton The Crofts Barton Street Grimsby DN37 7LW (trading as R, J E & R E Clayton)	Paul Davey Girsby Grange Farm Burgh-on-Bain Market Rasen LN8 6LA (trading as R.M. & E.F. Davey)	Paul Davey Girsby Grange Farm Burgh-on-Bain Market Rasen LN8 6LA (trading as R.M. & E.F. Davey)	None



Plans	Plot Ref	Description of Land		Category 1		
Sheet No.			Owners	Lessees or Tenants	Occupiers	
			Robert Edward Clayton New Farm House Lopham Lane Grimsby DN37 7JF (trading as R, J E & R E Clayton)  Roger Clayton The Crofts Barton Street Grimsby DN37 7LW (trading as R, J E & R E Clayton)			
11	11/2	Permanent acquisition of subsurface in approximately 34871 square metres of agricultural land, public footpath (No.119), hedgerow and drain (north of A46, Irby Upon Humber)	Jane Elizabeth Clayton The Crofts Barton Street Grimsby DN37 7LW (trading as R, J E & R E Clayton)  Robert Edward Clayton New Farm House Lopham Lane Grimsby DN37 7JF	Paul Davey Girsby Grange Farm Burgh-on-Bain Market Rasen LN8 6LA (trading as R.M. & E.F. Davey)	North East Lincolnshire Borough Council Municipal Offices Town Hall Square Grimsby Lincolnshire DN31 1HU (in respect of public footpath No.119)  Paul Davey Girsby Grange Farm Burgh-on-Bain Market Rasen LN8 6LA	CityFibre Limited 15 Bedford Street London WC2E 9HE (in respect of apparatus



Plans	Plot Ref	Description of Land		Category 1		Category 2
Sheet No.			Owners	Lessees or Tenants	Occupiers	
			(trading as R, J E & R E Clayton)  Roger Clayton The Crofts Barton Street Grimsby DN37 7LW (trading as R, J E & R E Clayton)		(trading as R.M. & E.F. Davey)	
11	11/3	Permanent acquisition of subsurface in approximately 15585 square metres of agricultural land, drain and hedgerow (north of A46, Irby Upon Humber)	Hugh Christopher Bourn The Old Rectory Louth Road Market Rasen Lincolnshire LN8 5LF	None	Hugh Christopher Bourn The Old Rectory Louth Road Market Rasen Lincolnshire LN8 5LF	National Gas Transmission plc National Grid House Warwick Technology Park Gallows Hill Warwick CV34 6DA (in respect of rights grante by a Deed dated 23 February 1956)  The Agricultural Mortgage Corporation plc Keens House Anton Mill Road Andover Hampshire SP10 2NQ (as Mortgagee for Hugh Christopher Bourn) (in respect of Dales Farm



Plans	Plot Ref	<b>Description of Land</b>		Category 1		Category 2
Sheet No.			Owners	Lessees or Tenants	Occupiers	
						Unknown (in respect of rights reserved by a Conveyance dated 17 March 1995)  Unknown (in respect of rights granted by a Deed dated 13 March 2006)
11	11/4	Permanent acquisition of subsurface in approximately 9985 square metres of agricultural land (north of A46, Irby Upon Humber)	Hugh Christopher Bourn The Old Rectory Louth Road Market Rasen Lincolnshire LN8 5LF	None	Hugh Christopher Bourn The Old Rectory Louth Road Market Rasen Lincolnshire LN8 5LF	The Agricultural Mortgage Corporation plc Keens House Anton Mill Road Andover Hampshire SP10 2NQ (as Mortgagee for Hugh Christopher Bourn) (in respect of Dales Farm and Walk Farm, Irby)  Unknown (in respect of rights granted by a Deed dated 13 March 2006)  Unknown (in respect of rights reserved by a Conveyance



Plans	Plot Ref	Description of Land		Category 1		Category 2
Sheet No.			Owners	Lessees or Tenants	Occupiers	
11	11/5	Permanent acquisition of subsurface in approximately 368 square metres of verge and hedgerow (north of A46, Irby Upon Humber)	Lisa Jane Howes The Maltings 11-15 Brayford Wharf East Lincoln LN5 7AY (in respect of subsoil)  North East Lincolnshire Borough Council Municipal Offices Town Hall Square Grimsby Lincolnshire DN31 1HU (as highway authority)  Forrester Boyd Trustees Limited 26 South St.Marys Gate Grimsby DN31 1LW (in respect of subsoil)	None	North East Lincolnshire Borough Council Municipal Offices Town Hall Square Grimsby Lincolnshire DN31 1HU (as highway authority)	None
11	11/6	Permanent acquisition of subsurface in approximately 2557 square metres of public road (A46), verge and hedgerow (Irby Upon Humber)	Hugh Christopher Bourn The Old Rectory Louth Road Market Rasen Lincolnshire LN8 5LF	None	North East Lincolnshire Borough Council Municipal Offices Town Hall Square Grimsby Lincolnshire	BT Limited 1 Braham Street London E1 8EE (in respect of apparatus



Plans	Plot Ref	<b>Description of Land</b>		Category 1		Category 2
Sheet No.			Owners	Lessees or Tenants	Occupiers	
			(in respect of subsoil up to half width)  Lisa Jane Howes The Maltings 11-15 Brayford Wharf East Lincoln LN5 7AY (in respect of subsoil to half width)  North East Lincolnshire Borough Council Municipal Offices Town Hall Square Grimsby Lincolnshire DN31 1HU (as highway authority)  Sir Richard Sutton Limited Regent House 41 Great Pulteney Street London W1F 9NZ (in respect of subsoil to half width)	Lessees of Terrants	DN31 1HU (as highway authority)	



Plans	Plot Ref	Description of Land		Category 1		Category 2
Sheet No.			Owners	Lessees or Tenants	Occupiers	
			Forrester Boyd Trustees Limited 26 South St.Marys Gate Grimsby DN31 1LW (in respect of subsoil to half width)			
11	11/7	Permanent acquisition of subsurface in approximately 6198 square metres of agricultural land and hedgerow (south of A46, Irby Upon Humber)	Sir Richard Sutton Limited Regent House 41 Great Pulteney Street London W1F 9NZ	None	Sir Richard Sutton Limited Regent House 41 Great Pulteney Street London W1F 9NZ	None
11	11/8	Permanent acquisition of subsurface in approximately 156 square metres of verge and hedgerow (south of Old Main Road, Irby Upon Humber)	North East Lincolnshire Borough Council Municipal Offices Town Hall Square Grimsby Lincolnshire DN31 1HU (as highway authority) Sir Richard Sutton Limited Regent House 41 Great Pulteney Street London	None	North East Lincolnshire Borough Council Municipal Offices Town Hall Square Grimsby Lincolnshire DN31 1HU (as highway authority)	BT Limited 1 Braham Street London E1 8EE (in respect of apparatus



Plans	Plot Ref	Description of Land		Category 1		Category 2
Sheet No.			Owners	Lessees or Tenants	Occupiers	
			W1F 9NZ (in respect of subsoil)			
11	11/9	Permanent acquisition of subsurface in approximately 1443 square metres of public road (Old Main Road) and verge (Irby Upon Humber)	North East Lincolnshire Borough Council Municipal Offices Town Hall Square Grimsby Lincolnshire DN31 1HU (as highway authority) Sir Richard Sutton Limited Regent House 41 Great Pulteney Street London W1F 9NZ (in respect of subsoil)	None	North East Lincolnshire Borough Council Municipal Offices Town Hall Square Grimsby Lincolnshire DN31 1HU (as highway authority)	BT Limited 1 Braham Street London E1 8EE (in respect of apparatus)
11	11/10	Temporary possession and use of approximately 205 square metres of agricultural land (north of A46, Irby Upon Humber)	Hugh Christopher Bourn The Old Rectory Louth Road Market Rasen Lincolnshire LN8 5LF	None	Hugh Christopher Bourn The Old Rectory Louth Road Market Rasen Lincolnshire LN8 5LF	National Gas Transmission plc National Grid House Warwick Technology Park Gallows Hill Warwick CV34 6DA (in respect of rights grante by a Deed dated 23 February 1956)



Plans	Plot Ref	nes and addresses for service Description of Land	or ducir percent with	Category 1	<u></u>	Category 2
Sheet No.			Owners	Lessees or Tenants	Occupiers	
						The Agricultural Mortgage Corporation plc Keens House Anton Mill Road Andover Hampshire SP10 2NQ (as Mortgagee for Hugh Christopher Bourn) (in respect of Dales Farm and Walk Farm, Irby)  Unknown (in respect of rights reserved by a Conveyance dated 17 March 1995)  Unknown (in respect of rights granted by a Deed dated 13 March 2006)
11	11/11	Permanent acquisition of subsurface in approximately 9820 square metres of agricultural land, verge and hedgerow (south of Old Main Road, Irby Upon Humber)	Sir Richard Sutton Limited Regent House 41 Great Pulteney Street London W1F 9NZ	None	Sir Richard Sutton Limited Regent House 41 Great Pulteney Street London W1F 9NZ	Natural England 2nd Floor Ceres House 2 Searby Road Lincoln Lincolnshire LN2 4DW (in respect of AONB)



Plans	Plot Ref	Description of Land		Category 1		Category 2
Sheet No.			Owners	Lessees or Tenants	Occupiers	
11	11/12	Temporary possession and use of approximately 328 square metres of verge and hedgerow (north of A46, Irby Upon Humber)	Hugh Christopher Bourn The Old Rectory Louth Road Market Rasen Lincolnshire LN8 5LF (in respect of subsoil)  North East Lincolnshire Borough Council Municipal Offices Town Hall Square Grimsby Lincolnshire DN31 1HU (as highway authority)	None	North East Lincolnshire Borough Council Municipal Offices Town Hall Square Grimsby Lincolnshire DN31 1HU (as highway authority)	Unknown (in respect of rights contained in a Conveyand dated 30 November 1957  Unknown (in respect of rights reserved by a Transfer dated 27 October 2011)  None



Plans	Plot Ref	Description of Land		Category 1		Category 2
Sheet No.			Owners	Lessees or Tenants	Occupiers	
11	11/13	Permanent acquisition of subsurface in approximately 110518 square metres of agricultural land, public bridleway (No.161a), private road and hedgerow (south of Old Main Road, Irby Upon Humber)	Sir Richard Sutton Limited Regent House 41 Great Pulteney Street London W1F 9NZ	None	North East Lincolnshire Borough Council Municipal Offices Town Hall Square Grimsby Lincolnshire DN31 1HU (in respect of public bridleway No.161a)  Sir Richard Sutton Limited Regent House 41 Great Pulteney Street London W1F 9NZ	Cadent Gas Limited Pilot Way Ansty Park Ansty Coventry CV7 9JU (in respect of apparatus)  Natural England 2nd Floor Ceres House 2 Searby Road Lincoln Lincolnshire LN2 4DW (in respect of AONB)  Uniper UK Gas Limited Compton House 2300 The Crescent Birmingham Business Pa Birmingham B37 7YE (in respect of rights contained in a Deed date 23 February 1956)  Unknown (in respect of rights contained in a Conveyan dated 30 November 1957



Plans	Plot Ref	<b>Description of Land</b>		Category 1		Category 2
Sheet No.			Owners	Lessees or Tenants	Occupiers	
						Unknown (in respect of rights reserved by a Transfer dated 27 October 2011)
12	12/1	Permanent acquisition of subsurface in approximately 9095 square metres of agricultural land (west of Barton Street, A18, Irby Upon Humber)	Sir Richard Sutton Limited Regent House 41 Great Pulteney Street London W1F 9NZ	None	Sir Richard Sutton Limited Regent House 41 Great Pulteney Street London W1F 9NZ	Natural England 2nd Floor Ceres House 2 Searby Road Lincoln Lincolnshire LN2 4DW (in respect of AONB)  Northern Powergrid Limited Lloyds Court 78 Grey Street Newcastle upon Tyne NE1 6AF (in respect of apparatus)  Unknown (in respect of rights contained in a Conveyance dated 30 November 1957)
12	12/2	Permanent acquisition of subsurface in approximately 72389 square metres of agricultural land, hedgerow, public footpath	Sir Richard Sutton Limited Regent House 41 Great Pulteney Street London	None	North East Lincolnshire Borough Council Municipal Offices Town Hall Square Grimsby	Natural England 2nd Floor Ceres House 2 Searby Road Lincoln Lincolnshire



Plans	Plot Ref	Description of Land		Category 1		Category 2
Sheet No.			Owners	Lessees or Tenants	Occupiers	
		(No.124) and drain (west of Barton Street, A18, Irby Upon Humber)	W1F 9NZ		Lincolnshire DN31 1HU (in respect of public footpath No.124)  Sir Richard Sutton Limited Regent House 41 Great Pulteney Street London W1F 9NZ	LN2 4DW (in respect of AONB)  Unknown (in respect of rights contained in a Conveyar dated 30 November 195)  Unknown (in respect of rights reserved by a Transfer dated 27 October 2011)
2	12/3	Permanent acquisition of subsurface in approximately 32050 square metres of agricultural land, hedgerow and drain (west of Barton Street, A18, Irby Upon Humber)	Hugh Christopher Bourn The Old Rectory Louth Road Market Rasen Lincolnshire LN8 5LF	None	Hugh Christopher Bourn The Old Rectory Louth Road Market Rasen Lincolnshire LN8 5LF	Clydesdale Bank plc 30 St Vincent Place Glasgow G1 2HL (as Mortgagee for Hugh Christopher Bourn) (in respect of land at Da Farm and Walk Farm, Irl  Gareth James Wilson Dales Farm Irby Upon Humber DN37 7LA (in respect of rights gran by a Deed dated 29 Mar 2010)



Plans	Plot Ref	<b>Description of Land</b>		Category 1		Category 2
Sheet No.			Owners	Lessees or Tenants	Occupiers	
						Natural England 2nd Floor Ceres House 2 Searby Road Lincoln Lincolnshire LN2 4DW (in respect of AONB)  Unknown (in respect of rights reserved by a Conveyance dated 30 November 1957)  Unknown (in respect of rights reserved by a Conveyance dated 17 March 1995)  Unknown (in respect of rights reserved by a Conveyance dated 17 March 1995)  Unknown (in respect of rights granted by a Deed dated 13 March 2006)
12	12/4	Permanent acquisition of subsurface in approximately 1148 square metres of public road (Barton Street, A18) and verge (Barnoldby Le Beck)	Hugh Christopher Bourn The Old Rectory Louth Road Market Rasen Lincolnshire LN8 5LF	None	North East Lincolnshire Borough Council Municipal Offices Town Hall Square Grimsby Lincolnshire DN31 1HU	None



Plans	Plot Ref	<b>Description of Land</b>		Category 1		Category 2
Sheet No.			Owners	Lessees or Tenants	Occupiers	
			(in respect of subsoil to half width)  North East Lincolnshire Borough Council Municipal Offices Town Hall Square Grimsby Lincolnshire DN31 1HU (as highway authority)  Sir Richard Sutton		(as highway authority)	
			Limited Regent House 41 Great Pulteney Street London W1F 9NZ (in respect of subsoil to half width)			
12	12/5	Permanent acquisition of subsurface in approximately 12164 square metres of agricultural land and verge (east of Barton Street, A18, Barnoldby Le Beck)	Sir Richard Sutton Limited Regent House 41 Great Pulteney Street London W1F 9NZ	None	Sir Richard Sutton Limited Regent House 41 Great Pulteney Street London W1F 9NZ	Unknown (in respect of rights contained in a Conveyan dated 30 November 1957



		nes and addresses for service	ce of each person with	Categories 1 and 2 as	defined in Section 57 of	of the 2008 Act
Plans Sheet No.	Plot Ref	Description of Land		Category 1		Category 2
Sneet No.			Owners	<b>Lessees or Tenants</b>	Occupiers	
12	12/6	Temporary possession and use of approximately 2354 square metres of public road (Barton Street, A18) and verge (Barnoldby Le Beck)	James Arthur Fussey Westfield Farm College Road East Halton South Humberside DN40 3PN (in respect of subsoil)  Mark William Fussey Westfield Farm College Road East Halton South Humberside DN40 3PN (in respect of subsoil)  North East Lincolnshire Borough Council Municipal Offices Town Hall Square Grimsby Lincolnshire DN31 1HU (as highway authority)	None	North East Lincolnshire Borough Council Municipal Offices Town Hall Square Grimsby Lincolnshire DN31 1HU (as highway authority)	None
12	12/7	Permanent acquisition of subsurface in approximately 18921 square metres of agricultural land, drain (Laceby Beck) and verge	Hugh Christopher Bourn The Old Rectory Louth Road Market Rasen Lincolnshire LN8 5LF	George Sanderson Westgate Carr Road North Kelsey Market Rasen LN7 6LG	George Sanderson Westgate Carr Road North Kelsey Market Rasen LN7 6LG	CityFibre Limited 15 Bedford Street London WC2E 9HE (in respect of apparatus) Clydesdale Bank plc



Plans	Plot Ref	Description of Land		Category 1		Category 2
Sheet No.			Owners	Lessees or Tenants	Occupiers	
		(east of Barton Street, A18, Barnoldby Le Beck)			North East Lindsey Drainage Board Witham House Meadow Lane North Hykeham Lincoln LN6 9GJ (in respect of drain)	30 St Vincent Place Glasgow G1 2HL (as Mortgagee for Hugh Christopher Bourn) (in respect of land associated with Mount Farm, Irby, Grimsby, DN3 7JR)  M J Wilson Group Limited Charlton Street Grimsby DN31 1SQ (in respect of rights reserved by a Transfer dated 14 March 2006)  Unknown (in respect of rights reserved by a Conveyance dated 24 August 1981)  Unknown (in respect of rights reserved by a Conveyance dated 16 May 1985)  Unknown (in respect of rights reserved by a Transfer 29



Plans	Part 1: Nan Plot Ref	Description of Land	ce of each person with		defined in Section 57	Category 2
Sheet No.			Owners	Category 1 Lessees or Tenants	Occupiers	Category 2
						Unknown (in respect of rights reserved by a Conveyance dated 29 August 1996)
12	12/8	Temporary possession and use of approximately 27775 square metres of agricultural land and hedgerow (east of Barton Street, A18, Barnoldby Le Beck)	James Arthur Fussey Westfield Farm College Road East Halton South Humberside DN40 3PN (trading as W.A Fussey)  Mark William Fussey Westfield Farm College Road East Halton South Humberside DN40 3PN (trading as W.A Fussey)	None	James Arthur Fussey Westfield Farm College Road East Halton South Humberside DN40 3PN (trading as W.A Fussey)  Mark William Fussey Westfield Farm College Road East Halton South Humberside DN40 3PN (trading as W.A Fussey)	Unknown (in respect of rights granted by a Deed dated 20 September 1641)
12	12/9	Permanent acquisition of subsurface in approximately 48393 square metres of agricultural land, drain and access track (east of Barton Street, A18, Barnoldby Le Beck)	James Arthur Fussey Westfield Farm College Road East Halton South Humberside DN40 3PN (trading as W.A Fussey)	None	James Arthur Fussey Westfield Farm College Road East Halton South Humberside DN40 3PN (trading as W.A Fussey)	Northern Powergrid Limited Lloyds Court 78 Grey Street Newcastle upon Tyne NE1 6AF (in respect of apparatus) Unknown



Plans	Plot Ref	Description of Land		Category 1		Category 2
Sheet No.			Owners	Lessees or Tenants	Occupiers	
			Mark William Fussey Westfield Farm College Road East Halton South Humberside DN40 3PN (trading as W.A Fussey)		Mark William Fussey Westfield Farm College Road East Halton South Humberside DN40 3PN (trading as W.A Fussey)	(in respect of rights granted by a Deed dated 20 September 1641)
13	13/1	Temporary possession and use of approximately 519 square metres of public road (Barton Street, A18) and verge (Barnoldby Le Beck)	James Arthur Fussey Westfield Farm College Road East Halton South Humberside DN40 3PN (in respect of subsoil)  Mark William Fussey Westfield Farm College Road East Halton South Humberside DN40 3PN (in respect of subsoil)  North East Lincolnshire Borough Council Municipal Offices Town Hall Square Grimsby	None	North East Lincolnshire Borough Council Municipal Offices Town Hall Square Grimsby Lincolnshire DN31 1HU (as highway authority)	None



Plans	Plot Ref	<b>Description of Land</b>		Category 1		Category 2
Sheet No.			Owners	Lessees or Tenants	Occupiers	
			DN31 1HU (as highway authority)			
13	13/2	Temporary possession and use of approximately 1162 square metres of access track, hedgerow, drain and verge (east of Barton Street, A18, Barnoldby Le Beck)	James Arthur Fussey Westfield Farm College Road East Halton South Humberside DN40 3PN (trading as W.A Fussey)  Mark William Fussey Westfield Farm College Road East Halton South Humberside DN40 3PN (trading as W.A Fussey)	None	James Arthur Fussey Westfield Farm College Road East Halton South Humberside DN40 3PN (trading as W.A Fussey)  Mark William Fussey Westfield Farm College Road East Halton South Humberside DN40 3PN (trading as W.A Fussey)	Unknown (in respect of rights granted by a Deed dated 20 September 1641)
13	13/3	Temporary possession and use of approximately 76 square metres of agricultural land, access track, hedgerow and verge (east of Barton Street, A18, Barnoldby Le Beck)	James Arthur Fussey Westfield Farm College Road East Halton South Humberside DN40 3PN (trading as W.A Fussey) Mark William Fussey Westfield Farm College Road	None	James Arthur Fussey Westfield Farm College Road East Halton South Humberside DN40 3PN (trading as W.A Fussey)  Mark William Fussey Westfield Farm College Road	Unknown (in respect of rights granted by a Deed dated 20 September 1641)



Plans	Plot Ref	<b>Description of Land</b>		Category 1		Category 2
Sheet No.			Owners	Lessees or Tenants	Occupiers	
			East Halton South Humberside DN40 3PN (trading as W.A Fussey)		East Halton South Humberside DN40 3PN (trading as W.A Fussey)	
13	13/4	Permanent acquisition of subsurface in approximately 6856 square metres of agricultural land and access track (east of Barton Street, A18, Barnoldby Le Beck)	James Arthur Fussey Westfield Farm College Road East Halton South Humberside DN40 3PN (trading as W.A Fussey)  Mark William Fussey Westfield Farm College Road East Halton South Humberside DN40 3PN (trading as W.A Fussey)	None	James Arthur Fussey Westfield Farm College Road East Halton South Humberside DN40 3PN (trading as W.A Fussey)  Mark William Fussey Westfield Farm College Road East Halton South Humberside DN40 3PN (trading as W.A Fussey)	Northern Powergrid Limited Lloyds Court 78 Grey Street Newcastle upon Tyne NE1 6AF (in respect of apparatus)  Unknown (in respect of rights granted by a Deed dated 20 September 1641)
13	13/5	Permanent acquisition of subsurface in approximately 93970 square metres of agricultural land and hedgerow (east of Barton Street, A18, Barnoldby Le Beck)	James Arthur Fussey Westfield Farm College Road East Halton South Humberside DN40 3PN (trading as W.A Fussey)	None	James Arthur Fussey Westfield Farm College Road East Halton South Humberside DN40 3PN (trading as W.A Fussey)	Northern Powergrid Limited Lloyds Court 78 Grey Street Newcastle upon Tyne NE1 6AF (in respect of apparatus) Unknown



Plans	Plot Ref	<b>Description of Land</b>		Category 1		Category 2
Sheet No.			Owners	Lessees or Tenants	Occupiers	
			Mark William Fussey Westfield Farm College Road East Halton South Humberside DN40 3PN (trading as W.A Fussey)		Mark William Fussey Westfield Farm College Road East Halton South Humberside DN40 3PN (trading as W.A Fussey)	(in respect of rights grante by a Deed dated 20 September 1641)
13	13/6	Temporary possession and use of approximately 8184 square metres of public road (Barton Street, A18) and verge (Barnoldby Le Beck)	James Arthur Fussey Westfield Farm College Road East Halton South Humberside DN40 3PN (in respect of subsoil to half width)  Mark William Fussey Westfield Farm College Road East Halton South Humberside DN40 3PN (in respect of subsoil to half width)  North East Lincolnshire Borough Council Municipal Offices Town Hall Square	None	North East Lincolnshire Borough Council Municipal Offices Town Hall Square Grimsby Lincolnshire DN31 1HU (as highway authority)	None



Plans	Plot Ref	<b>Description of Land</b>		Category 1		Category 2
Sheet No.			Owners	Lessees or Tenants	Occupiers	
			Lincolnshire DN31 1HU (as highway authority)			
13	13/7	Permanent acquisition of subsurface in approximately 9948 square metres of agricultural land, hedgerow and telecommunications apparatus (north east of Barton Street, A18, Barnoldby Le Beck)	James Arthur Fussey Westfield Farm College Road East Halton South Humberside DN40 3PN (trading as W.A Fussey)  Mark William Fussey Westfield Farm College Road East Halton South Humberside DN40 3PN (trading as W.A Fussey)	None	James Arthur Fussey Westfield Farm College Road East Halton South Humberside DN40 3PN (trading as W.A Fussey)  Mark William Fussey Westfield Farm College Road East Halton South Humberside DN40 3PN (trading as W.A Fussey)	Northern Powergrid Limited Lloyds Court 78 Grey Street Newcastle upon Tyne NE1 6AF (in respect of apparatus) Unknown (in respect of rights granted by a Deed dated 20 September 1641)
13	13/8	Permanent acquisition of subsurface in approximately 2098 square metres of public road (Beelsby Road) and verges (Barnoldby Le Beck)	James Arthur Fussey Westfield Farm College Road East Halton South Humberside DN40 3PN (in respect of subsoil to half width)  James Marshall Fenwick	None	North East Lincolnshire Borough Council Municipal Offices Town Hall Square Grimsby Lincolnshire DN31 1HU (as highway authority)	BT Limited 1 Braham Street London E1 8EE (in respect of apparatus)  Northern Powergrid Limited Lloyds Court 78 Grey Street Newcastle upon Tyne NE1 6AF



Plans	Ref Description of Land		Category 1		Category 2
Sheet No.		Owners	Lessees or Tenants	Occupiers	
		Beelsby Hall Grimsby North East Lincolnshire DN37 0TN (in respect of subsoil to half width)  Leonard Ross Fenwick Beelsby Hall Grimsby North East Lincolnshire DN37 0TN (in respect of subsoil to half width)  Mark William Fussey Westfield Farm College Road East Halton South Humberside DN40 3PN (in respect of subsoil to half width)  North East Lincolnshire Borough Council Municipal Offices Town Hall Square			(in respect of apparatus



Plans	Plot Ref	Description of Land		Category 1		Category 2
Sheet No.			Owners	Lessees or Tenants	Occupiers	
			Lincolnshire DN31 1HU (as highway authority)			
13	13/9	Permanent acquisition of subsurface in approximately 30596 square metres of agricultural land, public footpath (No.94) and hedgerow (north east of Barton Street, A18, Barnoldby Le Beck)	James Marshall Fenwick Beelsby Hall Grimsby North East Lincolnshire DN37 0TN (trading as Beelsby Farming Partners)  Leonard Ross Fenwick Beelsby Hall Grimsby North East Lincolnshire DN37 0TN (trading as Beelsby Farming Partners)	None	James Marshall Fenwick Beelsby Hall Grimsby North East Lincolnshire DN37 0TN (trading as Beelsby Farming Partners)  Joseph Ross Fenwick Beelsby Hall Grimsby North East Lincolnshire DN37 0TN (trading as Beelsby Farming Partners)  Leonard Ross Fenwick Beelsby Hall Grimsby North East Lincolnshire DN37 0TN (trading as Beelsby Farming Partners)	BT Limited 1 Braham Street London E1 8EE (in respect of apparatus)  Cherry Tree Land Investments LLP Badger Hills Main Road Beelby Grimsby DN37 0TN (in respect of rights reserved by a Transfer dated 20 January 2009)  Northern Powergrid (Yorkshire) Plc Lloyds Court 78 Grey Street Newcastle upon Tyne NE1 6AF (in respect of an Agreemer dated 25 May 1948)  Northern Powergrid Limiter Lloyds Court 78 Grey Street Newcastle upon Tyne Net Lloyds Court Northern Powergrid Limiter Lloyds Court Northern Powergrid Limiter Lloyds Court Newcastle upon Tyne



Plans	Plot Ref	Description of Land		Category 1		Category 2
Sheet No.			Owners	Lessees or Tenants	Occupiers	3.7
					North East Lincolnshire Borough Council Municipal Offices Town Hall Square Grimsby Lincolnshire DN31 1HU (in respect of public footpath No.94)  Philip Donald Fenwick Beelsby Hall Grimsby North East Lincolnshire DN37 0TN (trading as Beelsby Farming Partners)	NE1 6AF (in respect of apparatus)
13	13/10	Permanent acquisition of subsurface in approximately 14397 square metres of agricultural land, access track, public footpath (No.94) and hedgerows (north east of Barton Street, A18, Barnoldby Le Beck)	Angela Hilary Cook Manor House Cherry Cobb Lane Barnoldby-le-Beck Grimsby DN37 0AX  Ronald Richard John Cook Manor House Cherry Cobb Lane Barnoldby-le-Beck Grimsby	None	Angela Hilary Cook Manor House Cherry Cobb Lane Barnoldby-le-Beck Grimsby DN37 0AX  North East Lincolnshire Borough Council Municipal Offices Town Hall Square Grimsby	Northern Powergrid Limited Lloyds Court 78 Grey Street Newcastle upon Tyne NE1 6AF (in respect of apparatus) Unknown (in respect of rights granted by a Transfer dated 3 April 1997)



Plans	Plot Ref	<b>Description of Land</b>		Category 1		Category 2
Sheet No.			Owners	Lessees or Tenants	Occupiers	
			DN37 0AX		Lincolnshire DN31 1HU (in respect of public footpath No.94)  Ronald Richard John Cook Manor House Cherry Cobb Lane Barnoldby-le-Beck Grimsby DN37 0AX	
13	13/11	Permanent acquisition of subsurface in approximately 12020 square metres of agricultural land and drain (east of Barton Street, A18, Barnoldby Le Beck)	George Peter Strawson East Ravendale Farm Grimsby North East Lincolnshire DN37 0RX  Pauline Elizabeth Strawson East Ravendale Farm Grimsby North East Lincolnshire DN37 0RX	None	George Peter Strawson East Ravendale Farm Grimsby North East Lincolnshire DN37 0RX  Pauline Elizabeth Strawson East Ravendale Farm Grimsby North East Lincolnshire DN37 0RX	CityFibre Limited 15 Bedford Street London WC2E 9HE (in respect of apparatus
14	14/1	Permanent acquisition of subsurface in approximately 12718 square metres of	George Peter Strawson East Ravendale Farm Grimsby	None	George Peter Strawson East Ravendale Farm Grimsby	None



Plans	Plot Ref	Description of Land		Category 1		Category 2
Sheet No.			Owners	Lessees or Tenants	Occupiers	
		agricultural land, copse, hedgerows and drain (north of Barton Street, A18, Barnoldby Le Beck)	North East Lincolnshire DN37 0RX  Pauline Elizabeth Strawson East Ravendale Farm Grimsby North East Lincolnshire DN37 0RX		North East Lincolnshire DN37 0RX  Pauline Elizabeth Strawson East Ravendale Farm Grimsby North East Lincolnshire DN37 0RX	
14	14/2	Permanent acquisition of subsurface in approximately 102319 square metres of agricultural land, copse, hedgerows and drain (north east of Barton Street, A18, Barnoldby Le Beck)	George Peter Strawson East Ravendale Farm Grimsby North East Lincolnshire DN37 0RX  Pauline Elizabeth Strawson East Ravendale Farm Grimsby North East Lincolnshire DN37 0RX	None	George Peter Strawson East Ravendale Farm Grimsby North East Lincolnshire DN37 0RX  Pauline Elizabeth Strawson East Ravendale Farm Grimsby North East Lincolnshire DN37 0RX	None
14	14/3	Temporary possession and use of approximately 70 square metres of watercourse (Waithe Beck, Brigsley)	George Peter Strawson East Ravendale Farm Grimsby	None	George Peter Strawson East Ravendale Farm Grimsby	CityFibre Limited 15 Bedford Street London WC2E 9HE (in respect of apparatu



Plans	Plot Ref	<b>Description of Land</b>		Category 1		Category 2
Sheet No.			Owners	Lessees or Tenants	Occupiers	
			North East		North East	
			Lincolnshire		Lincolnshire	
			DN37 0RX		DN37 0RX	
			(as riparian owner up		(as riparian owner up	
			to half width)		to half width)	
			Ian Robinson		Ian Robinson	
			Haverstoe Cottage		Haverstoe Cottage	
			Wendover Lane		Wendover Lane	
			Humberston		Humberston	
			North East		North East	
			Lincolnshire		Lincolnshire	
			DN36 4HX		DN36 4HX	
			(as riparian owner up		(as riparian owner up	
			to half width)		to half width)	
			Pauline Elizabeth		Pauline Elizabeth	
			Strawson		Strawson	
			East Ravendale Farm		East Ravendale Farm	
			Grimsby		Grimsby	
			North East		North East	
			Lincolnshire		Lincolnshire	
			DN37 0RX		DN37 0RX	
			(as riparian owner up		(as riparian owner up	
			to half width)		to half width)	
			Susan Margaret		Susan Margaret	
			Preston		Preston	
			Haverstoe Cottage		Haverstoe Cottage	
			Wendover Lane		Wendover Lane	
			Humberston		Humberston	
			Grimsby		Grimsby	



Plans	Plot Ref	<b>Description of Land</b>		Category 1		Category 2
Sheet No.			Owners	Lessees or Tenants	Occupiers	
			North East Lincolnshire DN36 4HX (as riparian owner up to half width)		North East Lincolnshire DN36 4HX (as riparian owner up to half width) Environment Agency Horizon House Deanery Road Bristol BS1 5AH (in respect of watercourse)	
14	14/4	Temporary possession and use of approximately 1373 square metres of agricultural land (east of Barton Street, A18, Brigsley)	George Peter Strawson East Ravendale Farm Grimsby North East Lincolnshire DN37 0RX  Pauline Elizabeth Strawson East Ravendale Farm Grimsby North East Lincolnshire DN37 0RX	None	George Peter Strawson East Ravendale Farm Grimsby North East Lincolnshire DN37 0RX  Pauline Elizabeth Strawson East Ravendale Farm Grimsby North East Lincolnshire DN37 0RX	None



Plans	Plot Ref	<b>Description of Land</b>		Category 1		Category 2
Sheet No.			Owners	Lessees or Tenants	Occupiers	
14	14/5	Temporary possession and use of approximately 2350 square metres of agricultural land, hedgerow and drain (east of Barton Street, A18, Brigsley)	Ian Robinson Haverstoe Cottage Wendover Lane Humberston North East Lincolnshire DN36 4HX  Susan Margaret Preston Haverstoe Cottage Wendover Lane Humberston Grimsby North East Lincolnshire DN36 4HX	None	Ian Robinson Haverstoe Cottage Wendover Lane Humberston North East Lincolnshire DN36 4HX  Susan Margaret Preston Haverstoe Cottage Wendover Lane Humberston Grimsby North East Lincolnshire DN36 4HX	Barclays Security Trusted Limited 1 Churchill Place London E14 5HP (as Mortgagee for Arthur Walter Robinson, Ian Robinson and Susan Margaret Preston) (in respect of Moorhouse Farm, Brigsley Road, Ashby-cum-Fenby, DN370QN) Unknown (in respect of rights reserved by a Conveyand dated 29 September 197
14	14/6	Permanent acquisition of subsurface in approximately 443 square metres of watercourse (Waithe Beck, Brigsley)	George Peter Strawson East Ravendale Farm Grimsby North East Lincolnshire DN37 0RX (as riparian owner up to half width)  Ian Robinson Haverstoe Cottage Wendover Lane	None	George Peter Strawson East Ravendale Farm Grimsby North East Lincolnshire DN37 0RX (as riparian owner up to half width)  Ian Robinson Haverstoe Cottage Wendover Lane	CityFibre Limited 15 Bedford Street London WC2E 9HE (in respect of apparatus)



Plans	Plot Ref	<b>Description of Land</b>		Category 1		Category 2
Sheet No.			Owners	Lessees or Tenants	Occupiers	
			Humberston North East Lincolnshire DN36 4HX (as riparian owner up to half width)  Pauline Elizabeth Strawson East Ravendale Farm Grimsby North East Lincolnshire DN37 0RX (as riparian owner up to half width)  Susan Margaret Preston Haverstoe Cottage Wendover Lane Humberston		Humberston North East Lincolnshire DN36 4HX (as riparian owner up to half width)  Pauline Elizabeth Strawson East Ravendale Farm Grimsby North East Lincolnshire DN37 0RX (as riparian owner up to half width)  Susan Margaret Preston Haverstoe Cottage Wendover Lane Humberston	
			Grimsby North East Lincolnshire DN36 4HX (as riparian owner up to half width)		Grimsby North East Lincolnshire DN36 4HX (as riparian owner up to half width)  Environment Agency Horizon House Deanery Road	



Plans	Plot Ref	<b>Description of Land</b>		Category 1		Category 2
Sheet No.			Owners	Lessees or Tenants	Occupiers	
					BS1 5AH (in respect of watercourse)	
14	14/7	Permanent acquisition of subsurface in approximately 47078 square metres of agricultural land and hedgerow (east of Barton Street, A18, Brigsley)	Ian Robinson Haverstoe Cottage Wendover Lane Humberston North East Lincolnshire DN36 4HX  Susan Margaret Preston Haverstoe Cottage Wendover Lane Humberston Grimsby North East Lincolnshire DN36 4HX	None	Ian Robinson Haverstoe Cottage Wendover Lane Humberston North East Lincolnshire DN36 4HX  Susan Margaret Preston Haverstoe Cottage Wendover Lane Humberston Grimsby North East Lincolnshire DN36 4HX	Barclays Security Truster Limited 1 Churchill Place London E14 5HP (as Mortgagee for Arthur Walter Robinson, Ian Robinson and Susan Margaret Preston) (in respect of Moorhous Farm, Brigsley Road, Ashby-cum-Fenby, DN3 0QN)  CityFibre Limited 15 Bedford Street London WC2E 9HE (in respect of apparatus)  Unknown (in respect of rights reserved by a Conveyar dated 29 September 19



Plans	Plot Ref	<b>Description of Land</b>		Category 1		Category 2
Sheet No.			Owners	Lessees or Tenants	Occupiers	
14	14/8	Permanent acquisition of subsurface in approximately 10624 square metres of agricultural land and hedgerow (east of Barton Street, A18, Brigsley)	Ian Robinson Haverstoe Cottage Wendover Lane Humberston North East Lincolnshire DN36 4HX  Susan Margaret Preston Haverstoe Cottage Wendover Lane Humberston Grimsby North East Lincolnshire DN36 4HX	None	Ian Robinson Haverstoe Cottage Wendover Lane Humberston North East Lincolnshire DN36 4HX  Susan Margaret Preston Haverstoe Cottage Wendover Lane Humberston Grimsby North East Lincolnshire DN36 4HX	Barclays Bank plc Residential Mortgages Barclays UK Mortgage Services POBOX 8575 Leicester LE18 9AW (as Mortgagee for Arthur Walter Robinson, Ian Robinson and Susan Margaret Preston) (in respect of land at the back of Chestnut Farm, Brigsley Road, Ashby cum Fenby)
15	15/1	Permanent acquisition of subsurface in approximately 7874 square metres of agricultural land (north of Ashby Hill, B1203, Brigsley)	Ian Robinson Haverstoe Cottage Wendover Lane Humberston North East Lincolnshire DN36 4HX  Susan Margaret Preston Haverstoe Cottage Wendover Lane Humberston Grimsby	None	Ian Robinson Haverstoe Cottage Wendover Lane Humberston North East Lincolnshire DN36 4HX  Susan Margaret Preston Haverstoe Cottage Wendover Lane Humberston Grimsby	Barclays Bank plc Residential Mortgages Barclays UK Mortgage Services POBOX 8575 Leicester LE18 9AW (as Mortgagee for Arthur Walter Robinson, Ian Robinson and Susan Margaret Preston) (in respect of land at the back of Chestnut Farm, Brigsley Road, Ashby cum Fenby)



Plans	Plot Ref	Description of Land		Category 1		Category 2
Sheet No.			Owners	Lessees or Tenants	Occupiers	
			North East Lincolnshire DN36 4HX		North East Lincolnshire DN36 4HX	
15	15/2	Permanent acquisition of subsurface in approximately 20723 square metres of agricultural land and hedgerow (north of Ashby Hill, B1203, Brigsley)	Ian Robinson Haverstoe Cottage Wendover Lane Humberston North East Lincolnshire DN36 4HX  Susan Margaret Preston Haverstoe Cottage Wendover Lane Humberston Grimsby North East Lincolnshire DN36 4HX	None	Ian Robinson Haverstoe Cottage Wendover Lane Humberston North East Lincolnshire DN36 4HX  Susan Margaret Preston Haverstoe Cottage Wendover Lane Humberston Grimsby North East Lincolnshire DN36 4HX	Barclays Bank plc Residential Mortgages Barclays UK Mortgage Services POBOX 8575 Leicester LE18 9AW (as Mortgagee for Arthur Walter Robinson, Ian Robinson and Susan Margaret Preston) (in respect of land at the back of Chestnut Farm, Brigsley Road, Ashby cu Fenby)
15	15/3	Permanent acquisition of subsurface in approximately 15340 square metres of agricultural land and hedgerows (north east of Ashby Hill, B1203, Brigsley)	Wienerberger Limited Wienerberger House Brooks Drive Cheadle SK8 3SA	Ian Robinson Haverstoe Cottage Wendover Lane Humberston North East Lincolnshire DN36 4HX	Ian Robinson Haverstoe Cottage Wendover Lane Humberston North East Lincolnshire DN36 4HX	Unknown (in respect of rights reserved by a Transfer dated 19 December 2001  Unknown (in respect of rights reserved by a Conveyand of dated 29 September 1978)



Plans	Plot Ref	<b>Description of Land</b>		Category 1		Category 2
Sheet No.			Owners	Lessees or Tenants	Occupiers	
15	15/4	Permanent acquisition of subsurface in approximately 1364 square metres of public road (Waltham Road, B1203) and verges (Brigsley)	Andrew Richard Cartwright 3 Shaws Farm Bungalow Ashby-cum-Fenby Grimsby DN37 0RT (in respect of subsoil to half width)  North East Lincolnshire Borough Council Municipal Offices Town Hall Square Grimsby Lincolnshire DN31 1HU (as highway authority)  Wienerberger Limited Wienerberger House Brooks Drive Cheadle SK8 3SA (in respect of subsoil to half width)	None	North East Lincolnshire Borough Council Municipal Offices Town Hall Square Grimsby Lincolnshire DN31 1HU (as highway authority)	BT Limited 1 Braham Street London E1 8EE (in respect of apparatus)  Northern Powergrid Limited Lloyds Court 78 Grey Street Newcastle upon Tyne NE1 6AF (in respect of apparatus)
15	15/5	Permanent acquisition of subsurface in approximately 78 square metres of verge and drain	North East Lincolnshire Borough Council Municipal Offices Town Hall Square	None	Lindsey Marsh Internal Drainage Board Wellington House Manby Park	None



Plans	Plot Ref	<b>Description of Land</b>		Category 1		Category 2
Sheet No.			Owners	Lessees or Tenants	Occupiers	
		(north of Waltham Road, B1203, Brigsley)	Grimsby Lincolnshire DN31 1HU (as highway authority) Wienerberger Limited Wienerberger House Brooks Drive Cheadle SK8 3SA (in respect of subsoil)		Manby Louth LN11 8UU (in respect of drain)  North East Lincolnshire Borough Council Municipal Offices Town Hall Square Grimsby Lincolnshire DN31 1HU (as highway authority)	
15	15/6	Permanent acquisition of subsurface in approximately 28897 square metres of agricultural land, public footpaths (No.81 and No.82) and drain (north of Ashby Lane, Brigsley)	Andrew Richard Cartwright 3 Shaws Farm Bungalow Ashby-cum-Fenby Grimsby DN37 0RT	Mark James Buckley Chequers Farm Pear Tree Lane Fulstow Louth LN11 0XY (trading as Buckley Bros)  Stephen Edward Buckley Chequers Farm Pear Tree Lane Fulstow Louth LN11 0XY (trading as Buckley Bros)	Mark James Buckley Chequers Farm Pear Tree Lane Fulstow Louth LN11 0XY (trading as Buckley Bros)  Stephen Edward Buckley Chequers Farm Pear Tree Lane Fulstow Louth LN11 0XY (trading as Buckley Bros)	Unknown (in respect of rights grante by a Deed dated 5 Janua 1987)



Plans	Plot Ref	<b>Description of Land</b>	Category 1			Category 2
Sheet No.			Owners	Lessees or Tenants	Occupiers	
					North East Lincolnshire Borough Council Municipal Offices Town Hall Square Grimsby Lincolnshire DN31 1HU (in respect of public footpaths No.81 and No.82)	
15	15/7	Permanent acquisition of subsurface in approximately 220 square metres of drain, public footpaths (No.81 and No.82) and hedgerow (north of Ashby Lane, Ashby Cum Fenby)	Andrew Richard Cartwright 3 Shaws Farm Bungalow Ashby-cum-Fenby Grimsby DN37 ORT (as riparian owner up to half width)  R.M.Cottingham Limited The Office Hoe Hill Farm Swinhope Binbrook Lincoln LN3 6HX (as riparian owner up	None	Andrew Richard Cartwright 3 Shaws Farm Bungalow Ashby-cum-Fenby Grimsby DN37 ORT (as riparian owner up to half width)  North East Lincolnshire Borough Council Municipal Offices Town Hall Square Grimsby Lincolnshire DN31 1HU	None



Plans	Plot Ref	<b>Description of Land</b>		Category 1		Category 2
Sheet No.			Owners	Lessees or Tenants	Occupiers	
					(in respect of public footpaths No.81 and No.82)	
					R.M.Cottingham Limited The Office Hoe Hill Farm Swinhope Binbrook Lincoln LN3 6HX (as riparian owner up to half width)	
15	15/8	Permanent acquisition of subsurface in approximately 43184 square metres of agricultural land, public footpath (No.85), drain and hedgerows (north of Ashby Lane, Ashby Cum Fenby)	R.M.Cottingham Limited The Office Hoe Hill Farm Swinhope Binbrook Lincoln LN3 6HX	None	North East Lincolnshire Borough Council Municipal Offices Town Hall Square Grimsby Lincolnshire DN31 1HU (in respect of public footpath No.85)	HSBC UK Bank plc 1 Centenary Square Birmingham B1 1HQ (as Mortgagee for R.M.Cottingham Limited (in respect of land at Ha Farm, Ashby cum Fenb
					R.M.Cottingham Limited The Office Hoe Hill Farm Swinhope Binbrook Lincoln	



Plans	Plot Ref	f Description of Land		Category 1		Category 2
Sheet No.			Owners	Lessees or Tenants	Occupiers	
					LN3 6HX	
15	15/9	Permanent acquisition of subsurface in approximately 467 square metres of agricultural land, public footpath (No.85) and woodland (north east of Main Road, Ashby Cum Fenby)	Jonathan Arthur Durrant The Grange Ashby Lane Ashby-Cum-Fenby Grimsby DN37 0RT  Joseph Durrant The Grange Ashby Lane Ashby-Cum-Fenby Grimsby DN37 0RT  Matthew Peter Durrant The Grange Ashby Lane Ashby-Cum-Fenby Grimsby DN37 0RT  Sally Wright The Grange Ashby Lane Ashby-Cum-Fenby Grimsby DN37 0RT	None	Jonathan Arthur Durrant The Grange Ashby Lane Ashby-Cum-Fenby Grimsby DN37 ORT  Joseph Durrant The Grange Ashby Lane Ashby-Cum-Fenby Grimsby DN37 ORT  Matthew Peter Durrant The Grange Ashby Lane Ashby-Cum-Fenby Grimsby DN37 ORT  Sally Wright The Grange Ashby Lane Ashby-Cum-Fenby Grimsby DN37 ORT	Unknown (in respect of rights reserved by a Conveyance dated 25 August 1995)
			Sarah Mabel Durrant The Grange		Sarah Mabel Durrant The Grange	



Plans	Plot Ref	<b>Description of Land</b>		Category 1		Category 2
Sheet No.			Owners	Lessees or Tenants	Occupiers	
			Ashby Lane Ashby-Cum-Fenby Grimsby DN37 0RT		Ashby Lane Ashby-Cum-Fenby Grimsby DN37 0RT  North East Lincolnshire Borough Council Municipal Offices Town Hall Square Grimsby Lincolnshire DN31 1HU (in respect of public footpath No.85)	
15	15/10	Permanent acquisition of subsurface in approximately 57244 square metres of agricultural land, access track, public footpath (No.85) and pond (north east of Main Road, Ashby Cum Fenby)	Grainsby Farms Limited The Estate Office Grainsby Lane Grainsby Grimsby DN36 5PU	None	Grainsby Farms Limited The Estate Office Grainsby Lane Grainsby Grimsby DN36 5PU  North East Lincolnshire Borough Council Municipal Offices Town Hall Square Grimsby Lincolnshire DN31 1HU	The Agricultural Mortgage Corporation plc Keens House Anton Mill Road Andover Hampshire SP10 2NQ (as Mortgagee for Grainsb Farms Limited) (in respect of land on the east side of Main Road, Ashby Cum Fenby, Grimsby) Unknown



Plans	Plot Ref	Description of Land		Category 1		Category 2
Sheet No.			Owners	Lessees or Tenants	Occupiers	
					(in respect of public footpath No.85)	(in respect of rights granted by a Conveyance dated 4 May 1949)  Unknown (in respect of rights granted by a Conveyance dated 12 April 1991)  Unknown (in respect of rights granted by a Conveyance dated 3 July 1992)  Unknown (in respect of rights reserved by a Conveyance dated 30 March 1994)  Unknown (in respect of rights reserved by a Conveyance dated 30 March 1994)  Unknown (in respect of rights reserved by a Conveyance dated 25 August 1995)
16	16/1	Permanent acquisition of subsurface in approximately 8027 square metres of agricultural land, access track and verges (north of Thoroughfare, Ashby Cum Fenby)	Grainsby Farms Limited The Estate Office Grainsby Lane Grainsby Grimsby DN36 5PU	None	Grainsby Farms Limited The Estate Office Grainsby Lane Grainsby Grimsby DN36 5PU	The Agricultural Mortgage Corporation plc Keens House Anton Mill Road Andover Hampshire SP10 2NQ



Plans	Plot Ref	<b>Description of Land</b>		Category 1		Category 2
Sheet No.			Owners	Lessees or Tenants	Occupiers	
			Cumore		Сосирыс	(as Mortgagee for Grainsb Farms Limited) (in respect of land on the east side of Main Road, Ashby Cum Fenby, Grimsby)  Unknown (in respect of rights grante by a Conveyance dated 4 May 1949)
						Unknown (in respect of rights grante by a Conveyance dated 12 April 1991)
						Unknown (in respect of rights grante by a Conveyance dated 3 July 1992)
						Unknown (in respect of rights reserved by a Conveyance dated 30 March 1994)
						Unknown (in respect of rights reserved by a Conveyance dated 25 August 1995)



	Part 1: Nam	nes and addresses for service	ce of each person wi	th Categories 1 and 2 as	defined in Section 57	of the 2008 Act
Plans	Plot Ref	<b>Description of Land</b>		Category 1		Category 2
Sheet No.			Owners	Lessees or Tenants	Occupiers	
16	16/2	Permanent acquisition of subsurface in approximately 61267 square metres of agricultural land, public footpaths (No.85 and No.86), hedgerows and track (north of Thoroughfare, Ashby Cum Fenby)	Grainsby Farms Limited The Estate Office Grainsby Lane Grainsby Grimsby DN36 5PU	None	Grainsby Farms Limited The Estate Office Grainsby Lane Grainsby DN36 5PU  North East Lincolnshire Borough Council Municipal Offices Town Hall Square Grimsby Lincolnshire DN31 1HU (in respect of public footpaths No.85 and No.86)	Northern Powergrid Limited Lloyds Court 78 Grey Street Newcastle upon Tyne NE1 6AF (in respect of apparatus)  The Agricultural Mortgage Corporation plc Keens House Anton Mill Road Andover Hampshire SP10 2NQ (as Mortgagee for Grainsby Farms Limited) (in respect of land on the east side of Main Road, Ashby Cum Fenby, Grimsby)  Unknown (in respect of rights granted by a Conveyance dated 4 May 1949)  Unknown (in respect of rights granted by a Conveyance dated 12 April 1991)  Unknown



Plans	Plot Ref	Description of Land		Category 1		Category 2
Sheet No.			Owners	Lessees or Tenants	Occupiers	
						(in respect of rights granted by a Conveyance dated 3 July 1992)  Unknown (in respect of rights reserved by a Conveyance dated 30 March 1994)  Unknown (in respect of rights reserved by a Conveyance dated 25 August 1995)
16	16/3	Permanent acquisition of subsurface in approximately 759 square metres of public road (Thoroughfare) and verge (Ashby Cum Fenby)	Grainsby Farms Limited The Estate Office Grainsby Lane Grainsby Grimsby DN36 5PU (in respect of subsoil to half width)  Janet Mary Haigh The Grange Grainsby Grimsby Lincolnshire DN36 5PU (trading as Haigh First Estate Settlement)	None	North East Lincolnshire Borough Council Municipal Offices Town Hall Square Grimsby Lincolnshire DN31 1HU (as highway authority)	None



Plans	Plot Ref	<b>Description of Land</b>		Category 1		Category 2
Sheet No.			Owners	Lessees or Tenants	Occupiers	
			(in respect of subsoil to half width)			
			Joseph John Wootton The Staithe Home Piece Church Road Diss Norfolk IP22 2PH (in respect of subsoil to half width)			
			North East Lincolnshire Borough Council Municipal Offices Town Hall Square Grimsby Lincolnshire DN31 1HU (as highway authority)			
			Steven Andrew Czornyj Field House Church Road Old Bolingbroke Spilsby Lincolnshire PE23 4HF			



Plans	Plot Ref	f Description of Land		Category 1		Category 2
Sheet No.			Owners	Lessees or Tenants	Occupiers	
16	16/4	Permanent acquisition of approximately 471 square metres of public road (Thoroughfare) and hedgerow (Ashby Cum Fenby)	Janet Mary Haigh The Grange Grainsby Grimsby Lincolnshire DN36 5PU (trading as Haigh First Estate Settlement) (in respect of subsoil to half width)  Joseph John Wootton The Staithe Home Piece Church Road Diss Norfolk IP22 2PH (in respect of subsoil to half width)  North East Lincolnshire Borough Council Municipal Offices Town Hall Square Grimsby Lincolnshire DN31 1HU (as highway authority)	Grainsby Farms Limited The Estate Office Grainsby Lane Grainsby Grimsby DN36 5PU	Grainsby Farms Limited The Estate Office Grainsby Lane Grainsby Grimsby DN36 5PU  North East Lincolnshire Borough Council Municipal Offices Town Hall Square Grimsby Lincolnshire DN31 1HU (as highway authority)	None



Plans	Plot Ref	Description of Land		Category 1		Category 2
Sheet No.			Owners	Lessees or Tenants	Occupiers	
			Steven Andrew Czornyj Field House Church Road Old Bolingbroke Spilsby Lincolnshire PE23 4HF (in respect of subsoil to half width)			
16	16/5	Permanent acquisition of approximately 11363 square metres of agricultural land and hedgerow (south of Thoroughfare, Ashby Cum Fenby)	Janet Mary Haigh The Grange Grainsby Grimsby Lincolnshire DN36 5PU (trading as Haigh First Estate Settlement)  Joseph John Wootton The Staithe Home Piece Church Road Diss Norfolk IP22 2PH	Grainsby Farms Limited The Estate Office Grainsby Lane Grainsby Grimsby DN36 5PU	Grainsby Farms Limited The Estate Office Grainsby Lane Grainsby Grimsby DN36 5PU	Unknown (in respect of rights reserved in a Deed dated 16 August 1968)
			Steven Andrew Czornyj Field House Church Road Old Bolingbroke			



Plans	Plot Ref	Description of Land		Category 1		Category 2
Sheet No.			Owners	Lessees or Tenants	Occupiers	
			Spilsby Lincolnshire PE23 4HF			
16	16/6	Permanent acquisition of subsurface in approximately 36 square metres of drain, verge and hedgerow (north of Thoroughfare, Ashby Cum Fenby)	Grainsby Farms Limited The Estate Office Grainsby Lane Grainsby Grimsby DN36 5PU (as riparian owner)	None	Grainsby Farms Limited The Estate Office Grainsby Lane Grainsby Grimsby DN36 5PU (as riparian owner)	None
16	16/7	Permanent rights and temporary use of approximately 179 square metres of drain, public footpath (No.85), verge and hedgerow (north of Thoroughfare, Ashby Cum Fenby)	Grainsby Farms Limited The Estate Office Grainsby Lane Grainsby Grimsby DN36 5PU (as riparian owner)	None	Grainsby Farms Limited The Estate Office Grainsby Lane Grainsby Grimsby DN36 5PU (as riparian owner)  North East Lincolnshire Borough Council Municipal Offices Town Hall Square Grimsby Lincolnshire DN31 1HU (in respect of public footpath No.85)	Northern Powergrid Limit Lloyds Court 78 Grey Street Newcastle upon Tyne NE1 6AF (in respect of apparatus)



Plans	Plot Ref	<b>Description of Land</b>		Category 1		Category 2
Sheet No.			Owners	Lessees or Tenants	Occupiers	
16	16/8	Permanent rights and temporary use of approximately 890 square metres of public road (Thoroughfare), public footpath (No.85) and verge (Ashby Cum Fenby)	Grainsby Farms Limited The Estate Office Grainsby Lane Grainsby Grimsby DN36 5PU (in respect of subsoil to half width)  Janet Mary Haigh The Grange Grainsby Grimsby Lincolnshire DN36 5PU (trading as Haigh First Estate Settlement) (in respect of subsoil to half width)  Joseph John Wootton The Staithe Home Piece Church Road Diss Norfolk IP22 2PH (in respect of subsoil to half width)	None	North East Lincolnshire Borough Council Municipal Offices Town Hall Square Grimsby Lincolnshire DN31 1HU (as highway authority)  North East Lincolnshire Borough Council Municipal Offices Town Hall Square Grimsby Lincolnshire DN31 1HU (in respect of public footpath No.85)	Northern Powergrid Limite Lloyds Court 78 Grey Street Newcastle upon Tyne NE1 6AF (in respect of apparatus)



Plans	Plot Ref	<b>Description of Land</b>		Category 1		Category 2
Sheet No.			Owners	Lessees or Tenants	Occupiers	
			North East Lincolnshire Borough Council Municipal Offices Town Hall Square Grimsby Lincolnshire DN31 1HU (as highway authority) Steven Andrew Czornyj Field House Church Road Old Bolingbroke Spilsby Lincolnshire PE23 4HF (in respect of subsoil to half width)			
16	16/9	Temporary possession and use of approximately 336 square metres of private road, public footpath (No.85), verge and hedgerow (south of Thoroughfare, Ashby Cum Fenby)	Janet Mary Haigh The Grange Grainsby Grimsby Lincolnshire DN36 5PU (trading as Haigh First Estate Settlement)  Joseph John Wootton The Staithe Home Piece	Grainsby Farms Limited The Estate Office Grainsby Lane Grainsby Grimsby DN36 5PU	Grainsby Farms Limited The Estate Office Grainsby Lane Grainsby Grimsby DN36 5PU  North East Lincolnshire Borough Council Municipal Offices	Unknown (in respect of rights reserved in a Deed dated 16 August 1968)



Plans	Plot Ref	Description of Land		Category 1		Category 2
Sheet No.			Owners	Lessees or Tenants	Occupiers	
			Church Road Diss Norfolk IP22 2PH Steven Andrew Czornyj Field House Church Road Old Bolingbroke Spilsby Lincolnshire PE23 4HF		Town Hall Square Grimsby Lincolnshire DN31 1HU (in respect of public footpath No.85)	
16	16/10	Permanent acquisition of subsurface in approximately 59350 square metres of agricultural land and private road (south of Thoroughfare, Ashby Cum Fenby)	Janet Mary Haigh The Grange Grainsby Grimsby Lincolnshire DN36 5PU (trading as Haigh First Estate Settlement)  Joseph John Wootton The Staithe Home Piece Church Road Diss Norfolk IP22 2PH	Grainsby Farms Limited The Estate Office Grainsby Lane Grainsby Grimsby DN36 5PU	Grainsby Farms Limited The Estate Office Grainsby Lane Grainsby Grimsby DN36 5PU	Unknown (in respect of rights reserved in a Deed date 16 August 1968)



Plans	Plot Ref	Description of Land		Category 1		Category 2
Sheet No.			Owners	Lessees or Tenants	Occupiers	
			Field House Church Road Old Bolingbroke Spilsby Lincolnshire PE23 4HF			
17	17/1	Permanent acquisition of subsurface in approximately 151798 square metres of agricultural land, copse, hedgerow, public bridleway (No.87) and drain (east of Barton Street, A18, Grainsby)	Janet Mary Haigh The Grange Grainsby Grimsby Lincolnshire DN36 5PU (trading as Haigh First Estate Settlement)  Joseph John Wootton The Staithe Home Piece Church Road Diss Norfolk IP22 2PH  Steven Andrew Czornyj Field House Church Road Old Bolingbroke Spilsby Lincolnshire PE23 4HF	Grainsby Farms Limited The Estate Office Grainsby Lane Grainsby DN36 5PU	Grainsby Farms Limited The Estate Office Grainsby Lane Grainsby DN36 5PU  North East Lincolnshire Borough Council Municipal Offices Town Hall Square Grimsby Lincolnshire DN31 1HU (in respect of public bridleway No.87)	Northern Powergrid Limited Lloyds Court 78 Grey Street Newcastle upon Tyne NE1 6AF (in respect of apparatus) Unknown (in respect of rights reserved in a Deed dated 16 August 1968)



Plans	Plot Ref	Description of Land		Category 1		Category 2
Sheet No.			Owners	Lessees or Tenants	Occupiers	
17	17/2	Permanent acquisition of subsurface in approximately 11362 square metres of agricultural land and drain (north east of Barton Street, A18, Grainsby)	Janet Mary Haigh The Grange Grainsby Grimsby Lincolnshire DN36 5PU (trading as Haigh First Estate Settlement)  Joseph John Wootton The Staithe Home Piece Church Road Diss Norfolk IP22 2PH  Steven Andrew Czornyj Field House Church Road Old Bolingbroke Spilsby Lincolnshire PE23 4HF	Grainsby Farms Limited The Estate Office Grainsby Lane Grainsby Grimsby DN36 5PU	Grainsby Farms Limited The Estate Office Grainsby Lane Grainsby Grimsby DN36 5PU	Unknown (in respect of rights reserved in a Deed dated 16 August 1968)
18	18/1	Permanent acquisition of subsurface in approximately 10929 square metres of agricultural land and hedgerow (north of Grainsby Lane, Grainsby)	Janet Mary Haigh The Grange Grainsby Grimsby Lincolnshire DN36 5PU	Grainsby Farms Limited The Estate Office Grainsby Lane Grainsby Grimsby DN36 5PU	Grainsby Farms Limited The Estate Office Grainsby Lane Grainsby Grimsby DN36 5PU	Unknown (in respect of rights reserved in a Deed dated 16 August 1968)



Plans	Plot Ref	Description of Land		Category 1		Category 2
Sheet No.			Owners	Lessees or Tenants	Occupiers	
			(trading as Haigh First Estate Settlement)  Joseph John Wootton The Staithe Home Piece Church Road Diss Norfolk IP22 2PH  Steven Andrew Czornyj Field House Church Road Old Bolingbroke Spilsby Lincolnshire PE23 4HF			
18	18/2	Permanent acquisition of subsurface in approximately 832 square metres of agricultural land and hedgerow (north of Grainsby Lane, Grainsby)	Janet Mary Haigh The Grange Grainsby Grimsby Lincolnshire DN36 5PU (trading as Haigh First Estate Settlement)  Joseph John Wootton The Staithe Home Piece Church Road	Grainsby Farms Limited The Estate Office Grainsby Lane Grainsby Grimsby DN36 5PU	Grainsby Farms Limited The Estate Office Grainsby Lane Grainsby Grimsby DN36 5PU	Unknown (in respect of rights reserved in a Deed dated 16 August 1968)



Plans	Plot Ref	Description of Land		Category 1		
Sheet No.			Owners	Lessees or Tenants	Occupiers	
			Diss Norfolk IP22 2PH  Steven Andrew Czornyj Field House Church Road Old Bolingbroke Spilsby Lincolnshire PE23 4HF			
18	18/3	Permanent acquisition of subsurface in approximately 559 square metres of public road (Grainsby Lane) and verge (Grainsby)	Janet Mary Haigh The Grange Grainsby Grimsby Lincolnshire DN36 5PU (trading as Haigh First Estate Settlement) (in respect of subsoil)  Joseph John Wootton The Staithe Home Piece Church Road Diss Norfolk IP22 2PH (in respect of subsoil)	None	Lincolnshire County Council County Offices Newland Lincoln LN1 1YL (as highway authority)	BT Limited 1 Braham Street London E1 8EE (in respect of apparatus



Plans	Plot Ref	Description of Land		Category 1		Category 2
Sheet No.			Owners	Lessees or Tenants	Occupiers	
			Lincolnshire County Council County Offices Newland Lincoln LN1 1YL (as highway authority) Steven Andrew Czornyj Field House Church Road Old Bolingbroke Spilsby Lincolnshire PE23 4HF (in respect of subsoil)			
18	18/4	Permanent acquisition of subsurface in approximately 446 square metres of public road (Grainsby Lane) and verge (Grainsby)	Janet Mary Haigh The Grange Grainsby Grimsby Lincolnshire DN36 5PU (trading as Haigh First Estate Settlement) (in respect of subsoil)  Joseph John Wootton The Staithe Home Piece Church Road Diss	None	Lincolnshire County Council County Offices Newland Lincoln LN1 1YL (as highway authority)	BT Limited 1 Braham Street London E1 8EE (in respect of apparatus)



		nes and addresses for servi	ce of each person with	Categories 1 and 2 as	defined in Section 57	of the 2008 Act
Plans	Plot Ref	Description of Land		Category 1		Category 2
Sheet No.			Owners	<b>Lessees or Tenants</b>	Occupiers	
			Norfolk IP22 2PH (in respect of subsoil)  Lincolnshire County Council County Offices Newland Lincoln LN1 1YL (as highway authority)  Steven Andrew Czornyj Field House Church Road Old Bolingbroke Spilsby Lincolnshire PE23 4HF (in respect of subsoil)			
18	18/5	Permanent acquisition of subsurface in approximately 496 square metres of agricultural land and hedgerow (south of Grainsby Lane, Grainsby)	Janet Mary Haigh The Grange Grainsby Grimsby Lincolnshire DN36 5PU  Joseph John Wootton The Staithe Home Piece Church Road	Grainsby Farms Limited The Estate Office Grainsby Lane Grainsby Grimsby DN36 5PU	Grainsby Farms Limited The Estate Office Grainsby Lane Grainsby Grimsby DN36 5PU	Unknown (in respect of rights reserved in a Deed dated 16 August 1968)



Plans	Plot Ref	Description of Land	Category 1			Category 2	
Sheet No.			Owners	Lessees or Tenants	Occupiers		
			Diss Norfolk IP22 2PH				
			Steven Andrew Czornyj Field House Church Road Old Bolingbroke Spilsby Lincolnshire PE23 4HF				
18	18/6	Permanent acquisition of subsurface in approximately 19779 square metres of agricultural land and hedgerow (south of Grainsby Lane, Grainsby)	Janet Mary Haigh The Grange Grainsby Grimsby Lincolnshire DN36 5PU  Joseph John Wootton The Staithe Home Piece Church Road Diss Norfolk IP22 2PH	Grainsby Farms Limited The Estate Office Grainsby Lane Grainsby Grimsby DN36 5PU	Grainsby Farms Limited The Estate Office Grainsby Lane Grainsby Grimsby DN36 5PU	Unknown (in respect of rights reserved in a Deed date 16 August 1968)	
			Steven Andrew Czornyj Field House Church Road Old Bolingbroke				



Plans	Plot Ref	<b>Description of Land</b>		Category 1		Category 2
Sheet No.			Owners	Lessees or Tenants	Occupiers	
			Spilsby Lincolnshire PE23 4HF			
18	18/7	Permanent acquisition of subsurface in approximately 30020 square metres of agricultural land, drain and hedgerow (east of Barton Street, A18, Grainsby)	Mark Robert Casswell Eastfield House Farm Station Road Grimsby DN36 5QU	None	Mark Robert Casswell Eastfield House Farm Station Road Grimsby DN36 5QU	HSBC Bank plc 8 Canada Square London E14 5HQ (as Mortgagee for Mark Robert Casswell) (in respect of land at Hawerby Hall Farm, Hawerby, Grimsby) Unknown (in respect of rights contained in a Conveyanc dated 11 March 1977)
18	18/8	Permanent acquisition of subsurface in approximately 99231 square metres of agricultural land, private road, access track, verge, drains and hedgerows (east of Barton Street, A18, Grainsby)	Janet Mary Haigh The Grange Grainsby Grimsby Lincolnshire DN36 5PU (trading as Haigh First Estate Settlement)  Joseph John Wootton The Staithe Home Piece Church Road	Grainsby Farms Limited The Estate Office Grainsby Lane Grainsby Grimsby DN36 5PU	Grainsby Farms Limited The Estate Office Grainsby Lane Grainsby Grimsby DN36 5PU	BT Limited 1 Braham Street London E1 8EE (in respect of apparatus)  Northern Powergrid Limite Lloyds Court 78 Grey Street Newcastle upon Tyne NE1 6AF (in respect of apparatus)



Plans	Plot Ref	<b>Description of Land</b>		Category 1		Category 2
Sheet No.			Owners	Lessees or Tenants	Occupiers	
			Diss Norfolk IP22 2PH  Steven Andrew Czornyj Field House Church Road Old Bolingbroke Spilsby Lincolnshire PE23 4HF			
18	18/9	Permanent acquisition of subsurface in approximately 2250 square metres of agricultural land, private road, verge, drain and underground pipeline (east of Barton Street, A18, North Thoresby)	Janet Mary Haigh The Grange Grainsby Grimsby Lincolnshire DN36 5PU (trading as Haigh First Estate Settlement)  Joseph John Wootton The Staithe Home Piece Church Road Diss Norfolk IP22 2PH  Steven Andrew Czornyj	Grainsby Farms Limited The Estate Office Grainsby Lane Grainsby Grimsby DN36 5PU	Grainsby Farms Limited The Estate Office Grainsby Lane Grainsby Grimsby DN36 5PU  Uniper UK Gas Limited Compton House 2300 The Crescent Birmingham Business Park Birmingham B37 7YE (in respect of subsoil)	BT Limited 1 Braham Street London E1 8EE (in respect of apparatus)  Northern Powergrid Limite Lloyds Court 78 Grey Street Newcastle upon Tyne NE1 6AF (in respect of apparatus)



Plans	Plot Ref	Description of Land		Category 1		Category 2
Sheet No.			Owners	Lessees or Tenants	Occupiers	
			Church Road Old Bolingbroke Spilsby Lincolnshire PE23 4HF  Uniper UK Gas Limited Compton House 2300 The Crescent Birmingham Business Park Birmingham B37 7YE (in respect of subsoil)			
18	18/10	Permanent acquisition of subsurface in approximately 8051 square metres of agricultural land, private road, verge and drain (east of Barton Street, A18, North Thoresby)	Janet Mary Haigh The Grange Grainsby Grimsby Lincolnshire DN36 5PU (trading as Haigh First Estate Settlement)  Joseph John Wootton The Staithe Home Piece Church Road Diss Norfolk IP22 2PH	Grainsby Farms Limited The Estate Office Grainsby Lane Grainsby Grimsby DN36 5PU	Grainsby Farms Limited The Estate Office Grainsby Lane Grainsby Grimsby DN36 5PU	BT Limited 1 Braham Street London E1 8EE (in respect of apparatus)  Northern Powergrid Limite Lloyds Court 78 Grey Street Newcastle upon Tyne NE1 6AF (in respect of apparatus)



Plans	Plot Ref	Description of Land		Category 1		Category 2
Sheet No.			Owners	Lessees or Tenants	Occupiers	
			Steven Andrew Czornyj Field House Church Road Old Bolingbroke Spilsby Lincolnshire PE23 4HF			
18	18/11	Permanent acquisition of subsurface in approximately 1619 square metres of agricultural land (east of Barton Street, A18, North Thoresby)	Janet Mary Haigh The Grange Grainsby Grimsby Lincolnshire DN36 5PU  Joseph John Wootton The Staithe Home Piece Church Road Diss Norfolk IP22 2PH  Steven Andrew Czornyj Field House Church Road Old Bolingbroke Spilsby Lincolnshire PE23 4HF	Grainsby Farms Limited The Estate Office Grainsby Lane Grainsby Grimsby DN36 5PU	Grainsby Farms Limited The Estate Office Grainsby Lane Grainsby Grimsby DN36 5PU	Unknown (in respect of rights reserved in a Deed date 16 August 1968)



	Part 1: Nan	nes and addresses for servi	ce of each person with	Categories 1 and 2 as	defined in Section 57	of the 2008 Act
Plans	Plot Ref	<b>Description of Land</b>		Category 1		Category 2
Sheet No.			Owners	Lessees or Tenants	Occupiers	
19	19/1	Permanent acquisition of subsurface in approximately 23 square metres of agricultural land (north of Whites Road, North Thoresby)	Janet Mary Haigh The Grange Grainsby Grimsby Lincolnshire DN36 5PU (trading as Haigh First Estate Settlement)  Joseph John Wootton The Staithe Home Piece Church Road Diss Norfolk IP22 2PH  Steven Andrew Czornyj Field House Church Road Old Bolingbroke Spilsby Lincolnshire PE23 4HF	Grainsby Farms Limited The Estate Office Grainsby Lane Grainsby Grimsby DN36 5PU	Grainsby Farms Limited The Estate Office Grainsby Lane Grainsby Grimsby DN36 5PU	Northern Powergrid Limited Lloyds Court 78 Grey Street Newcastle upon Tyne NE1 6AF (in respect of apparatus)
19	19/2	Permanent acquisition of subsurface in approximately 24 square metres of agricultural land and underground pipeline (north of Whites Road, North Thoresby)	Janet Mary Haigh The Grange Grainsby Grimsby Lincolnshire DN36 5PU	Grainsby Farms Limited The Estate Office Grainsby Lane Grainsby Grimsby DN36 5PU	Grainsby Farms Limited The Estate Office Grainsby Lane Grainsby Grimsby DN36 5PU	Northern Powergrid Limited Lloyds Court 78 Grey Street Newcastle upon Tyne NE1 6AF (in respect of apparatus)



Plans	Plot Ref	<b>Description of Land</b>		Category 1		Category 2
Sheet No.			Owners	Lessees or Tenants	Occupiers	
			(trading as Haigh First Estate Settlement)  Joseph John Wootton The Staithe Home Piece Church Road Diss Norfolk IP22 2PH  Steven Andrew Czornyj Field House Church Road Old Bolingbroke Spilsby Lincolnshire PE23 4HF  Uniper UK Gas Limited Compton House 2300 The Crescent Birmingham Business Park Birmingham B37 7YE (in respect of subsoil)		Uniper UK Gas Limited Compton House 2300 The Crescent Birmingham Business Park Birmingham B37 7YE (in respect of subsoil)	



Plans	Plot Ref	<b>Description of Land</b>		Category 1		Category 2
Sheet No.			Owners	Lessees or Tenants	Occupiers	
19	19/3	Permanent acquisition of subsurface in approximately 284 square metres of agricultural land (north of Whites Road, North Thoresby)	Janet Mary Haigh The Grange Grainsby Grimsby Lincolnshire DN36 5PU (trading as Haigh First Estate Settlement)  Joseph John Wootton The Staithe Home Piece Church Road Diss Norfolk IP22 2PH  Steven Andrew Czornyj Field House Church Road Old Bolingbroke Spilsby Lincolnshire PE23 4HF	Grainsby Farms Limited The Estate Office Grainsby Lane Grainsby Grimsby DN36 5PU	Grainsby Farms Limited The Estate Office Grainsby Lane Grainsby Grimsby DN36 5PU	Northern Powergrid Limited Lloyds Court 78 Grey Street Newcastle upon Tyne NE1 6AF (in respect of apparatus)
19	19/4	Permanent acquisition of subsurface in approximately 4630 square metres of agricultural land (north of Whites Road, North Thoresby)	Janet Mary Haigh The Grange Grainsby Grimsby Lincolnshire DN36 5PU	Grainsby Farms Limited The Estate Office Grainsby Lane Grainsby Grimsby DN36 5PU	Grainsby Farms Limited The Estate Office Grainsby Lane Grainsby Grimsby DN36 5PU	Unknown (in respect of rights reserved in a Deed dated 16 August 1968)



Plans	Plot Ref	<b>Description of Land</b>		Category 1		Category 2
Sheet No.			Owners	Lessees or Tenants	Occupiers	
			Joseph John Wootton The Staithe Home Piece Church Road Diss Norfolk IP22 2PH  Steven Andrew Czornyj Field House Church Road Old Bolingbroke Spilsby Lincolnshire PE23 4HF			
19	19/5	Permanent acquisition of subsurface in approximately 207 square metres of agricultural land and underground pipeline (north of Whites Road, North Thoresby)	Janet Mary Haigh The Grange Grainsby Grimsby Lincolnshire DN36 5PU  Joseph John Wootton The Staithe Home Piece Church Road Diss Norfolk IP22 2PH	Grainsby Farms Limited The Estate Office Grainsby Lane Grainsby Grimsby DN36 5PU	Grainsby Farms Limited The Estate Office Grainsby Lane Grainsby Grimsby DN36 5PU  Uniper UK Gas Limited Compton House 2300 The Crescent Birmingham Business Park Birmingham B37 7YE	None



Plans	Plot Ref	Description of Land		Category 1		Category 2
Sheet No.			Owners	Lessees or Tenants	Occupiers	
			Steven Andrew Czornyj Field House Church Road Old Bolingbroke Spilsby Lincolnshire PE23 4HF Uniper UK Gas Limited Compton House 2300 The Crescent Birmingham Business Park Birmingham B37 7YE (in respect of subsoil)		(in respect of subsoil)	
19	19/6	Permanent acquisition of subsurface in approximately 822 square metres of agricultural land (north of Whites Road, North Thoresby)	Janet Mary Haigh The Grange Grainsby Grimsby Lincolnshire DN36 5PU (trading as Haigh First Estate Settlement)  Joseph John Wootton The Staithe Home Piece Church Road Diss	Grainsby Farms Limited The Estate Office Grainsby Lane Grainsby Grimsby DN36 5PU	Grainsby Farms Limited The Estate Office Grainsby Lane Grainsby Grimsby DN36 5PU	None



Plans	Plot Ref	Description of Land		Category 1		Category 2
Sheet No.			Owners	Lessees or Tenants	Occupiers	
			Norfolk IP22 2PH  Steven Andrew Czornyj Field House Church Road Old Bolingbroke Spilsby Lincolnshire PE23 4HF			
19	19/7	Permanent acquisition of subsurface in approximately 132 square metres of agricultural land (north of Whites Road, North Thoresby)	Janet Mary Haigh The Grange Grainsby Grimsby Lincolnshire DN36 5PU (trading as Haigh First Estate Settlement)  Joseph John Wootton The Staithe Home Piece Church Road Diss Norfolk IP22 2PH	Grainsby Farms Limited The Estate Office Grainsby Lane Grainsby Grimsby DN36 5PU	Grainsby Farms Limited The Estate Office Grainsby Lane Grainsby Grimsby DN36 5PU	None
			Steven Andrew Czornyj Field House Church Road			



Plans	Plot Ref	Description of Land		Category 1		Category 2
Sheet No.			Owners	Lessees or Tenants	Occupiers	
			Old Bolingbroke Spilsby Lincolnshire PE23 4HF			
19	19/8	Permanent acquisition of subsurface in approximately 109 square metres of agricultural land (north of Whites Road, North Thoresby)	Janet Mary Haigh The Grange Grainsby Grimsby Lincolnshire DN36 5PU (trading as Haigh First Estate Settlement)  Joseph John Wootton The Staithe Home Piece Church Road Diss Norfolk IP22 2PH  Steven Andrew Czornyj Field House Church Road Old Bolingbroke Spilsby Lincolnshire PE23 4HF	Grainsby Farms Limited The Estate Office Grainsby Lane Grainsby Grimsby DN36 5PU	Grainsby Farms Limited The Estate Office Grainsby Lane Grainsby Grimsby DN36 5PU	None



Plans	Plot Ref	<b>Description of Land</b>		Category 1		Category 2
Sheet No.			Owners	Lessees or Tenants	Occupiers	
19	19/9	Permanent acquisition of subsurface in approximately 110 square metres of agricultural land and underground pipeline (north of Whites Road, North Thoresby)	Janet Mary Haigh The Grange Grainsby Grimsby Lincolnshire DN36 5PU  Joseph John Wootton The Staithe Home Piece Church Road Diss Norfolk IP22 2PH  Steven Andrew Czornyj Field House Church Road Old Bolingbroke Spilsby Lincolnshire PE23 4HF  Uniper UK Gas Limited Compton House 2300 The Crescent Birmingham Business Park Birmingham B37 7YE (in respect of subsoil)	Grainsby Farms Limited The Estate Office Grainsby Lane Grainsby Grimsby DN36 5PU	Grainsby Farms Limited The Estate Office Grainsby Lane Grainsby Grimsby DN36 5PU  Uniper UK Gas Limited Compton House 2300 The Crescent Birmingham Business Park Birmingham B37 7YE (in respect of subsoil)	None



Plans	Plot Ref	nes and addresses for service Description of Land	or such person with	Category 1	<u></u>	Category 2
Sheet No.			Owners	Lessees or Tenants	Occupiers	
19	19/10	Permanent acquisition of subsurface in approximately 5218 square metres of agricultural land (north of Whites Road, North Thoresby)	Janet Mary Haigh The Grange Grainsby Grimsby Lincolnshire DN36 5PU  Joseph John Wootton The Staithe Home Piece Church Road Diss Norfolk IP22 2PH  Steven Andrew Czornyj Field House Church Road Old Bolingbroke Spilsby Lincolnshire PE23 4HF	Grainsby Farms Limited The Estate Office Grainsby Lane Grainsby Grimsby DN36 5PU	Grainsby Farms Limited The Estate Office Grainsby Lane Grainsby Grimsby DN36 5PU	Unknown (in respect of rights reserved in a Deed dated 16 August 1968)
19	19/11	Permanent acquisition of subsurface in approximately 2170 square metres of agricultural land and hedgerow (north of Whites Road, North Thoresby)	Janet Mary Haigh The Grange Grainsby Grimsby Lincolnshire DN36 5PU (trading as Haigh First Estate Settlement)	Grainsby Farms Limited The Estate Office Grainsby Lane Grainsby Grimsby DN36 5PU	Grainsby Farms Limited The Estate Office Grainsby Lane Grainsby Grimsby DN36 5PU	None



Plans	Plot Ref	<b>Description of Land</b>		Category 1		Category 2
Sheet No.			Owners	Lessees or Tenants	Occupiers	
			Joseph John Wootton The Staithe Home Piece Church Road Diss Norfolk IP22 2PH Steven Andrew Czornyj Field House Church Road Old Bolingbroke Spilsby Lincolnshire PE23 4HF			
19	19/12	Permanent acquisition of subsurface in approximately 328 square metres of agricultural land, underground pipeline and hedgerow (north of Whites Road, North Thoresby)	Janet Mary Haigh The Grange Grainsby Grimsby Lincolnshire DN36 5PU  Joseph John Wootton The Staithe Home Piece Church Road Diss Norfolk IP22 2PH	Grainsby Farms Limited The Estate Office Grainsby Lane Grainsby Grimsby DN36 5PU	Grainsby Farms Limited The Estate Office Grainsby Lane Grainsby Grimsby DN36 5PU  Uniper UK Gas Limited Compton House 2300 The Crescent Birmingham Business Park Birmingham B37 7YE	None



Plans	Plot Ref	Description of Land		Category 1		Category 2
Sheet No.			Owners	Lessees or Tenants	Occupiers	
			Steven Andrew Czornyj Field House Church Road Old Bolingbroke Spilsby Lincolnshire PE23 4HF  Uniper UK Gas Limited Compton House 2300 The Crescent Birmingham Business Park Birmingham B37 7YE (in respect of subsoil)		(in respect of subsoil)	
19	19/13	Permanent acquisition of subsurface in approximately 800 square metres of public road (Whites Road) and verges (North Thoresby)	Janet Mary Haigh The Grange Grainsby Grimsby Lincolnshire DN36 5PU (trading as Haigh First Estate Settlement) (in respect of subsoil to half width)  Jill Lindsay Parker Highfield Farm The Heath	None	Lincolnshire County Council County Offices Newland Lincoln LN1 1YL (as highway authority)	BT Limited 1 Braham Street London E1 8EE (in respect of apparatus



Plans	Plot Ref	<b>Description of Land</b>		Category 1		Category 2
Sheet No.			Owners	Lessees or Tenants	Occupiers	
			Metheringham			
			Lincoln			
			LN4 3DF			
			(in respect of subsoil			
			to half width)			
			Joseph John Wootton			
			The Staithe			
			Home Piece			
			Church Road			
			Diss			
			Norfolk			
			IP22 2PH			
			(in respect of subsoil to half width)			
			to riali widiri)			
			Lincolnshire County			
			Council			
			County Offices			
			Newland			
			Lincoln			
			LN1 1YL			
			(as highway authority)			
			R.Caudwell (Produce)			
			Limited			
			Estate Office			
			Ludborough			
			Grimsby			
			Lincolnshire			
			DN36 5SG			
			(in respect of subsoil			
			to half width)			



Plans	Plot Ref	Description of Land		Category 1		Category 2
Sheet No.			Owners	Lessees or Tenants	Occupiers	
			Steven Andrew Czornyj Field House Church Road Old Bolingbroke Spilsby Lincolnshire PE23 4HF (in respect of subsoil to half width)			
19	19/14	Permanent acquisition of subsurface in approximately 1897 square metres of agricultural land and hedgerow (north of Whites Road, North Thoresby)	Janet Mary Haigh The Grange Grainsby Grimsby Lincolnshire DN36 5PU  Joseph John Wootton The Staithe Home Piece Church Road Diss Norfolk IP22 2PH  Steven Andrew	Grainsby Farms Limited The Estate Office Grainsby Lane Grainsby Grimsby DN36 5PU	Grainsby Farms Limited The Estate Office Grainsby Lane Grainsby Grimsby DN36 5PU	BT Limited 1 Braham Street London E1 8EE (in respect of apparatus Unknown (in respect of rights reserved in a Deed date 16 August 1968)
			Czornyj Field House Church Road Old Bolingbroke Spilsby			



Plans	Plot Ref	Description of Land		Category 1		Category 2
Sheet No.			Owners	Lessees or Tenants	Occupiers	
			Lincolnshire PE23 4HF			
19	19/15	Permanent acquisition of subsurface in approximately 3058 square metres of agricultural land, hedgerow and drain (south of Whites Road, North Thoresby)	Jill Lindsay Parker Highfield Farm The Heath Metheringham Lincoln LN4 3DF  R.Caudwell (Produce) Limited Estate Office Ludborough Grimsby Lincolnshire DN36 5SG	None	Jill Lindsay Parker Highfield Farm The Heath Metheringham Lincoln LN4 3DF  R.Caudwell (Produce) Limited Estate Office Ludborough Grimsby Lincolnshire DN36 5SG	Lunette Services Three Limited Brook Farm Hambleton Road Egleton Oakham LE15 8AE (in respect of rights grante by a Transfer dated 15 November 1979 and in respect of rights granted in a Deed dated 23 April 2002)  Northern Powergrid (Yorkshire) Plc Lloyds Court 78 Grey Street Newcastle upon Tyne NE1 6AF (in respect of rights grante in a Lease dated 1 May 1973)
19	19/16	Permanent acquisition of subsurface in approximately 40 square metres of public road (Whites Road)	Janet Mary Haigh The Grange Grainsby Grimsby Lincolnshire	None	Lincolnshire County Council County Offices Newland Lincoln	BT Limited 1 Braham Street London E1 8EE (in respect of apparatus)



Plans	Plot Ref Description	of Land	Category 1		Category 2
Sheet No.		Owne	rs Lessees or Tenants	Occupiers	
	underground verge (North		nent) subsoil  Wootton  subsoil  County s  uthority)  Produce)	LN1 1YL (as highway authority)  Uniper UK Gas Limited Compton House 2300 The Crescent Birmingham Business Park Birmingham B37 7YE (in respect of subsoil)	



Plans	Plot Ref	<b>Description of Land</b>		Category 1		Category 2
Sheet No.			Owners	Lessees or Tenants	Occupiers	
			Steven Andrew Czornyj Field House Church Road Old Bolingbroke Spilsby Lincolnshire PE23 4HF (in respect of subsoil to half width)  Uniper UK Gas Limited Compton House 2300 The Crescent Birmingham Business Park Birmingham B37 7YE (in respect of subsoil)			
19	19/17	Permanent acquisition of subsurface in approximately 17 square metres of drain and hedgerow (south of Whites Road, North Thoresby)	R.Caudwell (Produce) Limited Estate Office Ludborough Grimsby Lincolnshire DN36 5SG (as riparian owner)	None	R.Caudwell (Produce) Limited Estate Office Ludborough Grimsby Lincolnshire DN36 5SG (as riparian owner)	None



Plans	Plot Ref	<b>Description of Land</b>		Category 1		Category 2
Sheet No.			Owners	Lessees or Tenants	Occupiers	
19	19/18	Permanent acquisition of subsurface in approximately 7 square metres of public road (Whites road), underground pipeline and verge (North Thoresby)	Janet Mary Haigh The Grange Grainsby Grimsby Lincolnshire DN36 5PU (in respect of subsoil to half width)  Joseph John Wootton The Staithe Home Piece Church Road Diss Norfolk IP22 2PH (in respect of subsoil to half width)  Lincolnshire County Council County Offices Newland Lincoln LN1 1YL (as highway authority)  R.Caudwell (Produce) Limited Estate Office Ludborough Grimsby Lincolnshire	None	Joseph John Wootton The Staithe Home Piece Church Road Diss Norfolk IP22 2PH (in respect of subsoil to half width)  Lincolnshire County Council County Offices Newland Lincoln LN1 1YL (as highway authority)  Uniper UK Gas Limited Compton House 2300 The Crescent Birmingham Business Park Birmingham B37 7YE (in respect of subsoil)	BT Limited 1 Braham Street London E1 8EE (in respect of apparatus) Unknown (in respect of rights reserved by a Transfer dated 7 October 1992)



Plans	Plot Ref	Description of Land	Category 1			Category 2
Sheet No.			Owners	Lessees or Tenants	Occupiers	
			DN36 5SG (in respect of subsoil to half width)  Steven Andrew Czornyj Field House Church Road Old Bolingbroke Spilsby Lincolnshire PE23 4HF (in respect of subsoil to half width)  Uniper UK Gas Limited Compton House 2300 The Crescent Birmingham Business Park Birmingham B37 7YE			
			(in respect of subsoil)			
19	19/19	Permanent acquisition of subsurface in approximately 4 square metres of drain, underground pipeline and hedgerow (south of Whites Road, North Thoresby)	R.Caudwell (Produce) Limited Estate Office Ludborough Grimsby Lincolnshire DN36 5SG (as riparian owner)	Uniper UK Gas Limited Compton House 2300 The Crescent Birmingham Business Park Birmingham B37 7YE	R.Caudwell (Produce) Limited Estate Office Ludborough Grimsby Lincolnshire DN36 5SG (as riparian owner)	None



Plans	Plot Ref	Description of Land		Category 2		
Sheet No.			Owners	Lessees or Tenants	Occupiers	
				(in respect of subsoil)	Uniper UK Gas Limited Compton House 2300 The Crescent Birmingham Business Park Birmingham B37 7YE (in respect of subsoil)	
19	19/20	Permanent acquisition of subsurface in approximately 407 square metres of public road (Whites Road) verge and access splay (North Thoresby)	Janet Mary Haigh The Grange Grainsby Grimsby Lincolnshire DN36 5PU (trading as Haigh First Estate Settlement) (in respect of subsoil to half width)  Joseph John Wootton The Staithe Home Piece Church Road Diss Norfolk IP22 2PH (in respect of subsoil to half width)	None	Lincolnshire County Council County Offices Newland Lincoln LN1 1YL (as highway authority)	BT Limited 1 Braham Street London E1 8EE (in respect of apparatus)



Plans	Plot Ref	<b>Description of Land</b>		Category 1		Category 2
Sheet No.			Owners	Lessees or Tenants	Occupiers	
			Lincolnshire County Council County Offices Newland Lincoln LN1 1YL (as highway authority)  R.Caudwell (Produce) Limited Estate Office Ludborough Grimsby Lincolnshire DN36 5SG (in respect of subsoil to half width)  Steven Andrew Czornyj Field House Church Road Old Bolingbroke Spilsby Lincolnshire PE23 4HF (in respect of subsoil to half width)			



Plans	Plot Ref	Description of Land	Se of each person with		defined in Section 37 (	
Sheet No.	T lot ito	becomplied of Edite	Owners	Category 1 Lessees or Tenants	Occupiers	Category 2
19	19/21	Permanent acquisition of subsurface in approximately 181 square metres of private road, drain, verge and hedgerow (north of Whites Road, North Thoresby)	Janet Mary Haigh The Grange Grainsby Grimsby Lincolnshire DN36 5PU  Joseph John Wootton The Staithe Home Piece Church Road Diss Norfolk IP22 2PH  Steven Andrew Czornyj Field House Church Road Old Bolingbroke Spilsby Lincolnshire PE23 4HF	Grainsby Farms Limited The Estate Office Grainsby Lane Grainsby Grimsby DN36 5PU	Grainsby Farms Limited The Estate Office Grainsby Lane Grainsby Grimsby DN36 5PU	Unknown (in respect of rights reserved in a Deed dated 16 August 1968)
19	19/22	Permanent acquisition of subsurface in approximately 83 square metres of drain and hedgerow (south of Whites Road, North Thoresby)	R.Caudwell (Produce) Limited Estate Office Ludborough Grimsby Lincolnshire DN36 5SG (as riparian owner)	None	R.Caudwell (Produce) Limited Estate Office Ludborough Grimsby Lincolnshire DN36 5SG (as riparian owner)	None



	Part 1: Nam	nes and addresses for service	ce of each person with	Categories 1 and 2 as	defined in Section 57 of	of the 2008 Act
Plans	Plot Ref	<b>Description of Land</b>		Category 1		Category 2
Sheet No.			Owners	Lessees or Tenants	Occupiers	
19	19/23	Permanent acquisition of subsurface in approximately 133 square metres of agricultural land, hedgerow and underground pipeline (south of Whites Road, North Thoresby)	R.Caudwell (Produce) Limited Estate Office Ludborough Grimsby Lincolnshire DN36 5SG	Uniper UK Gas Limited Compton House 2300 The Crescent Birmingham Business Park Birmingham B37 7YE (in respect of subsoil)	R.Caudwell (Produce) Limited Estate Office Ludborough Grimsby Lincolnshire DN36 5SG  Uniper UK Gas Limited Compton House 2300 The Crescent Birmingham Business Park Birmingham B37 7YE (in respect of subsoil)	Unknown (in respect of rights granted by a Transfer dated 15 November 1979)
19	19/24	Permanent acquisition of subsurface in approximately 2948 square metres of agricultural land and hedgerow (south of Whites Road, North Thoresby)	R.Caudwell (Produce) Limited Estate Office Ludborough Grimsby Lincolnshire DN36 5SG	None	R.Caudwell (Produce) Limited Estate Office Ludborough Grimsby Lincolnshire DN36 5SG	Unknown (in respect of rights granted by a Transfer dated 15 November 1979)
19	19/25	Permanent acquisition of subsurface in approximately 3785 square metres of agricultural land and hedgerow (south of Whites Road, North Thoresby)	R.Caudwell (Produce) Limited Estate Office Ludborough Grimsby Lincolnshire DN36 5SG	None	R.Caudwell (Produce) Limited Estate Office Ludborough Grimsby Lincolnshire DN36 5SG	Unknown (in respect of rights granted by a Transfer dated 15 November 1979)



Plans	Plot Ref	<b>Description of Land</b>		Category 1		Category 2
Sheet No.			Owners	Lessees or Tenants	Occupiers	
19	19/26	Permanent acquisition of subsurface in approximately 7888 square metres of agricultural land (south of Whites Road, North Thoresby)	R.Caudwell (Produce) Limited Estate Office Ludborough Grimsby Lincolnshire DN36 5SG	None	R.Caudwell (Produce) Limited Estate Office Ludborough Grimsby Lincolnshire DN36 5SG	Unknown (in respect of rights granted by a Transfer dated 15 November 1979)
19	19/27	Permanent acquisition of subsurface in approximately 473 square metres of agricultural land and underground pipeline (south of Whites Road, North Thoresby)	R.Caudwell (Produce) Limited Estate Office Ludborough Grimsby Lincolnshire DN36 5SG	Uniper UK Gas Limited Compton House 2300 The Crescent Birmingham Business Park Birmingham B37 7YE (in respect of subsoil)	R.Caudwell (Produce) Limited Estate Office Ludborough Grimsby Lincolnshire DN36 5SG  Uniper UK Gas Limited Compton House 2300 The Crescent Birmingham Business Park Birmingham B37 7YE (in respect of subsoil)	Unknown (in respect of rights granted by a Transfer dated 15 November 1979)
19	19/28	Permanent acquisition of subsurface in approximately 21992 square metres of agricultural land and verge (south of Whites Road, North Thoresby)	R.Caudwell (Produce) Limited Estate Office Ludborough Grimsby Lincolnshire DN36 5SG	None	R.Caudwell (Produce) Limited Estate Office Ludborough Grimsby Lincolnshire DN36 5SG	Northern Powergrid Limited Lloyds Court 78 Grey Street Newcastle upon Tyne NE1 6AF (in respect of apparatus)



Plans	Plot Ref	<b>Description of Land</b>		Category 1		Category 2
Sheet No.			Owners	Lessees or Tenants	Occupiers	
						Unknown (in respect of rights granted by a Transfer dated 15 November 1979)
19	19/29	Permanent acquisition of subsurface in approximately 720 square metres of private road (Autby Drive), hedgerow and verge (North Thoresby)	Lunette Services Three Limited Brook Farm Hambleton Road Egleton Oakham LE15 8AE	None	Lunette Services Three Limited Brook Farm Hambleton Road Egleton Oakham LE15 8AE	BT Limited 1 Braham Street London E1 8EE (in respect of apparatus)  J. and A Young (Leicester) Limited 15 Saxon Way East Corby NN18 9EY (in respect of rights of access)
19	19/30	Permanent acquisition of subsurface in approximately 46897 square metres of agricultural land, drain (Black Leg Drain) and hedgerow (south of Whites Road, North Thoresby)	R.Caudwell (Produce) Limited Estate Office Ludborough Grimsby Lincolnshire DN36 5SG	None	R.Caudwell (Produce) Limited Estate Office Ludborough Grimsby Lincolnshire DN36 5SG	Cadent Gas Limited Pilot Way Ansty Park Ansty Coventry CV7 9JU (in respect of apparatus)  Unknown (in respect of rights granted by a Transfer dated 15 November 1979)



Diama		es and addresses for service	ce of each person with		defined in Section 57 of	
Plans Sheet No.	Plot Ref	Description of Land		Category 1	T	Category 2
oneet No.			Owners	Lessees or Tenants	Occupiers	
19	19/31	Permanent acquisition of subsurface in approximately 621 square metres of drain (Black Leg Drain) hedgerow and underground pipeline (south of Whites Road, North Thoresby)	R.Caudwell (Produce) Limited Estate Office Ludborough Grimsby Lincolnshire DN36 5SG	Uniper UK Gas Limited Compton House 2300 The Crescent Birmingham Business Park Birmingham B37 7YE (in respect of subsoil)	R.Caudwell (Produce) Limited Estate Office Ludborough Grimsby Lincolnshire DN36 5SG  Uniper UK Gas Limited Compton House 2300 The Crescent Birmingham Business Park Birmingham B37 7YE (in respect of subsoil)	Cadent Gas Limited Pilot Way Ansty Park Ansty Coventry CV7 9JU (in respect of apparatus) Unknown (in respect of rights granted by a Transfer dated 15 November 1979)
19	19/32	Permanent acquisition of subsurface in approximately 12483 square metres of agricultural land, drain (Black Leg Drain) verge and hedgerow (south of Whites Road, North Thoresby)	R.Caudwell (Produce) Limited Estate Office Ludborough Grimsby Lincolnshire DN36 5SG	None	R.Caudwell (Produce) Limited Estate Office Ludborough Grimsby Lincolnshire DN36 5SG	Cadent Gas Limited Pilot Way Ansty Park Ansty Coventry CV7 9JU (in respect of apparatus) Unknown (in respect of rights granted by a Transfer dated 15 November 1979)



	Part 1: Nan	nes and addresses for servi	ce of each person with	Categories 1 and 2 as	defined in Section 57	of the 2008 Act
Plans	Plot Ref	Description of Land		Category 1		Category 2
Sheet No.			Owners	Lessees or Tenants	Occupiers	
19	19/33	Permanent acquisition of subsurface in approximately 243 square metres of private road (Authy Drive), public bridleway (No.113/1), verge and hedgerow (North Thoresby)	Lunette Services Three Limited Brook Farm Hambleton Road Egleton Oakham LE15 8AE	J. and A Young (Leicester) Limited 15 Saxon Way East Corby NN18 9EY	J. and A Young (Leicester) Limited 15 Saxon Way East Corby NN18 9EY  Lincolnshire County Council County Offices Newland Lincoln LN1 1YL (in respect of public bridleway No.113/1)  Lunette Services Three Limited Brook Farm Hambleton Road Egleton Oakham LE15 8AE	BT Limited 1 Braham Street London E1 8EE (in respect of apparatus)  Jill Lindsay Parker Highfield Farm The Heath Metheringham Lincoln LN4 3DF (in respect of rights reserved by a Deed dated 23 April 2002)  Unknown (in respect of rights contained in a Conveyance dated 15 November 1979)
19	19/34	Permanent acquisition of subsurface in approximately 11 square metres of private road (Autby Drive), public bridleway (No.113/1), underground pipeline, verge and hedgerow (North Thoresby)	Lunette Services Three Limited Brook Farm Hambleton Road Egleton Oakham LE15 8AE	Uniper UK Gas Limited Compton House 2300 The Crescent Birmingham Business Park Birmingham B37 7YE (in respect of subsoil)	Lincolnshire County Council County Offices Newland Lincoln LN1 1YL (in respect of public bridleway No.113/1)	BT Limited 1 Braham Street London E1 8EE (in respect of apparatus)  J. and A Young (Leicester) Limited 15 Saxon Way East Corby



Plans	Plot Ref	<b>Description of Land</b>		Category 1		Category 2
Sheet No.			Owners	Lessees or Tenants	Occupiers	
					Lunette Services Three Limited Brook Farm Hambleton Road Egleton Oakham LE15 8AE  Uniper UK Gas Limited Compton House 2300 The Crescent Birmingham Business Park Birmingham B37 7YE (in respect of subsoil)	NN18 9EY (in respect of rights of access)  Jill Lindsay Parker Highfield Farm The Heath Metheringham Lincoln LN4 3DF (in respect of rights reserved by a Deed dated 23 April 2002)  Unknown (in respect of rights contained in a Conveyand dated 15 November 1979)
19	19/35	Permanent acquisition of subsurface in approximately 1419 square metres of agricultural land, drain (Black Leg Drain) and hedgerow (north west of Black Leg Drain, North Thoresby)	R.Caudwell (Produce) Limited Estate Office Ludborough Grimsby Lincolnshire DN36 5SG	None	R.Caudwell (Produce) Limited Estate Office Ludborough Grimsby Lincolnshire DN36 5SG	Bluestone Ludborough 2 Ltd 44-50 High Street Rayleigh SS6 7EA (in respect of an Option Agreement dated 18 April 2023)



Plans	Plot Ref	nes and addresses for service Description of Land	be of each person with		defined in Section 57 (	
Sheet No.	FIOU NEI	Description of Land		Category 1		Category 2
			Owners	Lessees or Tenants	Occupiers	
19	19/36	Permanent acquisition of subsurface in approximately 481 square metres of private road (Autby Drive), public bridleway (No.113/1), verge and hedgerow (North Thoresby)	Lunette Services Three Limited Brook Farm Hambleton Road Egleton Oakham LE15 8AE	None	Lincolnshire County Council County Offices Newland Lincoln LN1 1YL (in respect of public bridleway No.113/1)  Lunette Services Three Limited Brook Farm Hambleton Road Egleton Oakham LE15 8AE	BT Limited 1 Braham Street London E1 8EE (in respect of apparatus)  J. and A Young (Leicester) Limited 15 Saxon Way East Corby NN18 9EY (in respect of rights of access)  Unknown (in respect of rights granted by a Transfer dated 15 November 1979)
19	19/37	Permanent acquisition of subsurface in approximately 7359 square metres of agricultural land, access track, hedgerow and drain (south of Black Leg Drain, North Thoresby)	R.Caudwell (Produce) Limited Estate Office Ludborough Grimsby Lincolnshire DN36 5SG	None	R.Caudwell (Produce) Limited Estate Office Ludborough Grimsby Lincolnshire DN36 5SG	Northern Powergrid Limited Lloyds Court 78 Grey Street Newcastle upon Tyne NE1 6AF (in respect of apparatus) Unknown (in respect of rights granted by a Transfer dated 15 November 1979)



Plans	Plot Ref	<b>Description of Land</b>		Category 1		Category 2
Sheet No.			Owners	Lessees or Tenants	Occupiers	
19	19/38	Permanent acquisition of subsurface in approximately 319 square metres of agricultural land, hedgerow, drain and underground pipeline (south of Black Leg Drain, North Thoresby)	R.Caudwell (Produce) Limited Estate Office Ludborough Grimsby Lincolnshire DN36 5SG	Uniper UK Gas Limited Compton House 2300 The Crescent Birmingham Business Park Birmingham B37 7YE (in respect of subsoil)	R.Caudwell (Produce) Limited Estate Office Ludborough Grimsby Lincolnshire DN36 5SG  Uniper UK Gas Limited Compton House 2300 The Crescent Birmingham Business Park Birmingham B37 7YE (in respect of subsoil)	Northern Powergrid Limited Lloyds Court 78 Grey Street Newcastle upon Tyne NE1 6AF (in respect of apparatus) Unknown (in respect of rights granted by a Transfer dated 15 November 1979)
19	19/39	Permanent acquisition of subsurface in approximately 15472 square metres of agricultural land, hedgerow and drain (south of Black Leg Drain, North Thoresby)	R.Caudwell (Produce) Limited Estate Office Ludborough Grimsby Lincolnshire DN36 5SG	None	R.Caudwell (Produce) Limited Estate Office Ludborough Grimsby Lincolnshire DN36 5SG	Northern Powergrid Limited Lloyds Court 78 Grey Street Newcastle upon Tyne NE1 6AF (in respect of apparatus) Unknown (in respect of rights granted by a Transfer dated 15 November 1979)



Plans	Plot Ref	<b>Description of Land</b>		Category 1		Category 2
Sheet No.			Owners	Lessees or Tenants	Occupiers	
19	19/40	Permanent acquisition of subsurface in approximately 411 square metres of agricultural land and verge (south of Black Leg Drain, North Thoresby)	R.Caudwell (Produce) Limited Estate Office Ludborough Grimsby Lincolnshire DN36 5SG  Unknown (in respect of mines and minerals)	None	R.Caudwell (Produce) Limited Estate Office Ludborough Grimsby Lincolnshire DN36 5SG	Northern Powergrid (Yorkshire) Plc Lloyds Court 78 Grey Street Newcastle upon Tyne NE1 6AF (in respect of rights granted by a Deed dated 15 October 1999)  Unknown (in respect of rights granted by a Transfer dated 15 November 1979)  Unknown (in respect of rights granted by a Transfer dated 15 November 1979)  Unknown (in respect of rights granted by a Conveyance dated 17 September 1969)
19	19/41	Permanent acquisition of subsurface in approximately 56 square metres of agricultural land, verge and underground pipeline (south of Black Leg Drain, North Thoresby)	R.Caudwell (Produce) Limited Estate Office Ludborough Grimsby Lincolnshire DN36 5SG	Uniper UK Gas Limited Compton House 2300 The Crescent Birmingham Business Park Birmingham B37 7YE (in respect of subsoil)	R.Caudwell (Produce) Limited Estate Office Ludborough Grimsby Lincolnshire DN36 5SG  Uniper UK Gas Limited Compton House 2300 The Crescent	The Agricultural Mortgage Corporation plc Keens House Anton Mill Road Andover Hampshire SP10 2NQ (as Mortgagee for R.Caudwell (Produce) Limited)



Plans	Plot Ref	<b>Description of Land</b>		Category 1		Category 2
Sheet No.			Owners	Lessees or Tenants	Occupiers	
					Birmingham Business Park Birmingham B37 7YE (in respect of subsoil)	(in respect of land on the west side of the A16, Autby)  Unknown (in respect of rights grante by a Transfer dated 15 November 1979)
19	19/42	Permanent acquisition of subsurface in approximately 7399 square metres of agricultural land and verge (south of Black Leg Drain, North Thoresby)	R.Caudwell (Produce) Limited Estate Office Ludborough Grimsby Lincolnshire DN36 5SG  Unknown (in respect of mines and minerals)	None	R.Caudwell (Produce) Limited Estate Office Ludborough Grimsby Lincolnshire DN36 5SG	Northern Powergrid (Yorkshire) Plc Lloyds Court 78 Grey Street Newcastle upon Tyne NE1 6AF (in respect of rights grante by a Deed dated 15 October 1999)  Unknown (in respect of rights grante by a Conveyance dated 17 September 1969)  Unknown (in respect of rights grante by a Transfer dated 15 November 1979)



Plans	Plot Ref	Description of Land		Category 1		Category 2
Sheet No.			Owners	Lessees or Tenants	Occupiers	
19	19/43	Permanent acquisition of subsurface in approximately 2545 square metres of agricultural land and verge (south of Black Leg Drain, North Thoresby)	Church Commissioners for England Church House Great Smith Street London SW1P 3AZ (in respect of mines and minerals)  R.Caudwell (Produce) Limited Estate Office Ludborough Grimsby Lincolnshire DN36 5SG	None	R.Caudwell (Produce) Limited Estate Office Ludborough Grimsby Lincolnshire DN36 5SG	Northern Powergrid (Yorkshire) Plc Lloyds Court 78 Grey Street Newcastle upon Tyne NE1 6AF (in respect of rights grante by a Deed dated 15 October 1999)  The Agricultural Mortgage Corporation plc Keens House Anton Mill Road Andover Hampshire SP10 2NQ (as Mortgagee for R.Caudwell (Produce) Limited) (in respect of Ludborough House Farm, Ludborough Unknown (in respect of rights grante by a Transfer dated 15 November 1979)



Plans	Plot Ref	<b>Description of Land</b>		Category 1		Category 2
Sheet No.			Owners	Lessees or Tenants	Occupiers	
19	19/44	Permanent acquisition of subsurface in approximately 177 square metres of agricultural land and underground pipeline (south of Black Leg Drain, North Thoresby)	Church Commissioners for England Church House Great Smith Street London SW1P 3AZ (in respect of mines and minerals)  R.Caudwell (Produce) Limited Estate Office Ludborough Grimsby Lincolnshire DN36 5SG	Uniper UK Gas Limited Compton House 2300 The Crescent Birmingham Business Park Birmingham B37 7YE (in respect of subsoil)	R.Caudwell (Produce) Limited Estate Office Ludborough Grimsby Lincolnshire DN36 5SG  Uniper UK Gas Limited Compton House 2300 The Crescent Birmingham Business Park Birmingham B37 7YE (in respect of subsoil)	Northern Powergrid (Yorkshire) Plc Lloyds Court 78 Grey Street Newcastle upon Tyne NE1 6AF (in respect of rights granted by a Deed dated 15 October 1999)  The Agricultural Mortgage Corporation plc Keens House Anton Mill Road Andover Hampshire SP10 2NQ (as Mortgagee for R.Caudwell (Produce) Limited) (in respect of Ludborough House Farm, Ludborough)  Unknown (in respect of rights granted by a Transfer dated 15 November 1979)



Plans	Plot Ref	<b>Description of Land</b>		Category 1		Category 2
Sheet No.			Owners	Lessees or Tenants	Occupiers	
19	19/45	Permanent acquisition of subsurface in approximately 6163 square metres of agricultural land (south of Black Leg Drain, North Thoresby)	Church Commissioners for England Church House Great Smith Street London SW1P 3AZ (in respect of mines and minerals)  R.Caudwell (Produce) Limited Estate Office Ludborough Grimsby Lincolnshire DN36 5SG	None	R.Caudwell (Produce) Limited Estate Office Ludborough Grimsby Lincolnshire DN36 5SG	Northern Powergrid (Yorkshire) Plc Lloyds Court 78 Grey Street Newcastle upon Tyne NE1 6AF (in respect of rights granted by a Deed dated 15 October 1999)  The Agricultural Mortgage Corporation plc Keens House Anton Mill Road Andover Hampshire SP10 2NQ (as Mortgagee for R.Caudwell (Produce) Limited) (in respect of Ludborough House Farm, Ludborough)  Unknown (in respect of rights granted by a Transfer dated 15 November 1979)



Plans	Plot Ref	<b>Description of Land</b>		Category 1		Category 2
Sheet No.			Owners	Lessees or Tenants	Occupiers	
20	20/1	Permanent acquisition of subsurface in approximately 488 square metres of agricultural land (west of A16, Ludborough)	Church Commissioners for England Church House Great Smith Street London SW1P 3AZ (in respect of mines and minerals)  R.Caudwell (Produce) Limited Estate Office Ludborough Grimsby Lincolnshire DN36 5SG	None	R.Caudwell (Produce) Limited Estate Office Ludborough Grimsby Lincolnshire DN36 5SG	Northern Powergrid (Yorkshire) Plc Lloyds Court 78 Grey Street Newcastle upon Tyne NE1 6AF (in respect of rights granted by a Deed dated 15 October 1999)  The Agricultural Mortgage Corporation plc Keens House Anton Mill Road Andover Hampshire SP10 2NQ (as Mortgagee for R.Caudwell (Produce) Limited) (in respect of Ludborough House Farm, Ludborough)  Unknown (in respect of rights granted by a Transfer dated 15 November 1979)



Plans	Plot Ref	Description of Land		Category 1		Category 2
Sheet No.			Owners	Lessees or Tenants	Occupiers	
20	20/2	Permanent acquisition of subsurface in approximately 4997 square metres of agricultural land (west of A16, Ludborough)	Church Commissioners for England Church House Great Smith Street London SW1P 3AZ (in respect of mines and minerals)  R.Caudwell (Produce) Limited Estate Office Ludborough Grimsby Lincolnshire DN36 5SG	None	R.Caudwell (Produce) Limited Estate Office Ludborough Grimsby Lincolnshire DN36 5SG	Northern Powergrid (Yorkshire) Plc Lloyds Court 78 Grey Street Newcastle upon Tyne NE1 6AF (in respect of rights granted by a Deed dated 15 October 1999)  The Agricultural Mortgage Corporation plc Keens House Anton Mill Road Andover Hampshire SP10 2NQ (as Mortgagee for R.Caudwell (Produce) Limited) (in respect of Ludborough House Farm, Ludborough)  Unknown (in respect of rights granted by a Transfer dated 15 November 1979)



Plans	Plot Ref	<b>Description of Land</b>		Category 1		Category 2
Sheet No.			Owners	Lessees or Tenants	Occupiers	
20	20/3	Permanent acquisition of subsurface in approximately 84 square metres of agricultural land and underground pipeline (west of A16, Ludborough)	Church Commissioners for England Church House Great Smith Street London SW1P 3AZ (in respect of mines and minerals)  R.Caudwell (Produce) Limited Estate Office Ludborough Grimsby Lincolnshire DN36 5SG	Uniper UK Gas Limited Compton House 2300 The Crescent Birmingham Business Park Birmingham B37 7YE (in respect of subsoil)	R.Caudwell (Produce) Limited Estate Office Ludborough Grimsby Lincolnshire DN36 5SG  Uniper UK Gas Limited Compton House 2300 The Crescent Birmingham Business Park Birmingham B37 7YE (in respect of subsoil)	Northern Powergrid (Yorkshire) Plc Lloyds Court 78 Grey Street Newcastle upon Tyne NE1 6AF (in respect of rights grante by a Deed dated 15 October 1999)  The Agricultural Mortgage Corporation plc Keens House Anton Mill Road Andover Hampshire SP10 2NQ (as Mortgagee for R.Caudwell (Produce) Limited) (in respect of Ludborough House Farm, Ludborough Unknown (in respect of rights grante by a Transfer dated 15 November 1979)



Plans	Plot Ref	<b>Description of Land</b>		Category 1		Category 2
Sheet No.			Owners	Lessees or Tenants	Occupiers	
20	20/4	Permanent acquisition of subsurface in approximately 27354 square metres of agricultural land, access track, drain and hedgerow (west of A16, Ludborough)	Church Commissioners for England Church House Great Smith Street London SW1P 3AZ (in respect of mines and minerals)  R.Caudwell (Produce) Limited Estate Office Ludborough Grimsby Lincolnshire DN36 5SG	None	R.Caudwell (Produce) Limited Estate Office Ludborough Grimsby Lincolnshire DN36 5SG	BT Limited 1 Braham Street London E1 8EE (in respect of apparatus)  Northern Powergrid (Yorkshire) Plc Lloyds Court 78 Grey Street Newcastle upon Tyne NE1 6AF (in respect of rights grante by a Deed dated 15 October 1999)  The Agricultural Mortgage Corporation plc Keens House Anton Mill Road Andover Hampshire SP10 2NQ (as Mortgagee for R.Caudwell (Produce) Limited) (in respect of Ludborough House Farm, Ludborough)  Unknown (in respect of rights grante by a Transfer dated 15 November 1979)



Plans	Plot Ref	<b>Description of Land</b>		Category 1		Category 2
Sheet No.			Owners	Lessees or Tenants	Occupiers	
20	20/5	Permanent acquisition of subsurface in approximately 577 square metres of agricultural land, access track, drain, underground pipeline and hedgerow (west of A16, Ludborough)	Church Commissioners for England Church House Great Smith Street London SW1P 3AZ (in respect of mines and minerals)  R.Caudwell (Produce) Limited Estate Office Ludborough Grimsby Lincolnshire DN36 5SG	Uniper UK Gas Limited Compton House 2300 The Crescent Birmingham Business Park Birmingham B37 7YE (in respect of subsoil)	R.Caudwell (Produce) Limited Estate Office Ludborough Grimsby Lincolnshire DN36 5SG  Uniper UK Gas Limited Compton House 2300 The Crescent Birmingham Business Park Birmingham B37 7YE (in respect of subsoil)	Northern Powergrid (Yorkshire) Plc Lloyds Court 78 Grey Street Newcastle upon Tyne NE1 6AF (in respect of rights granted by a Deed dated 15 October 1999)  The Agricultural Mortgage Corporation plc Keens House Anton Mill Road Andover Hampshire SP10 2NQ (as Mortgagee for R.Caudwell (Produce) Limited) (in respect of Ludborough House Farm, Ludborough)  Unknown (in respect of rights granted by a Transfer dated 15 November 1979)



		nes and addresses for service	e of each person with	Categories 1 and 2 as	defined in Section 57 of	of the 2008 Act
Plans	Plot Ref	<b>Description of Land</b>		Category 1		Category 2
Sheet No.			Owners	Lessees or Tenants	Occupiers	
20	20/6	Temporary possession and use of approximately 1546 square metres of access track, drain and verge (west of A16, Ludborough)	Church Commissioners for England Church House Great Smith Street London SW1P 3AZ (in respect of mines and minerals)  R.Caudwell (Produce) Limited Estate Office Ludborough Grimsby Lincolnshire DN36 5SG	None	R.Caudwell (Produce) Limited Estate Office Ludborough Grimsby Lincolnshire DN36 5SG	Northern Powergrid (Yorkshire) Plc Lloyds Court 78 Grey Street Newcastle upon Tyne NE1 6AF (in respect of rights granted by a Deed dated 15 October 1999)  The Agricultural Mortgage Corporation plc Keens House Anton Mill Road Andover Hampshire SP10 2NQ (as Mortgagee for R.Caudwell (Produce) Limited) (in respect of Ludborough House Farm, Ludborough)  Unknown (in respect of rights granted by a Transfer dated 15 November 1979)
20	20/7	Temporary possession and use of approximately 85 square metres of drain and	R.Caudwell (Produce) Limited Estate Office Ludborough	None	R.Caudwell (Produce) Limited Estate Office Ludborough	None



Plans Sheet No.	Plot Ref	<b>Description of Land</b>		Category 1		Category 2
Sheet No.			Owners	<b>Lessees or Tenants</b>	Occupiers	
		verge (west of A16, Ludborough)	Grimsby Lincolnshire DN36 5SG (as riparian owner)		Grimsby Lincolnshire DN36 5SG (as riparian owner)	
20	20/8	Permanent acquisition of subsurface in approximately 20411 square metres of agricultural land, access track, drains and hedgerow (west of A16, Ludborough)	Church Commissioners for England Church House Great Smith Street London SW1P 3AZ (in respect of mines and minerals)  R.Caudwell (Produce) Limited Estate Office Ludborough Grimsby Lincolnshire DN36 5SG	None	R.Caudwell (Produce) Limited Estate Office Ludborough Grimsby Lincolnshire DN36 5SG	BT Limited 1 Braham Street London E1 8EE (in respect of apparatus)  Northern Powergrid (Yorkshire) Plc Lloyds Court 78 Grey Street Newcastle upon Tyne NE1 6AF (in respect of rights grante by a Deed dated 15 October 1999)  The Agricultural Mortgage Corporation plc Keens House Anton Mill Road Andover Hampshire SP10 2NQ (as Mortgagee for R.Caudwell (Produce) Limited) (in respect of Ludborough House Farm, Ludborough



Plans	Plot Ref	<b>Description of Land</b>		Category 1		Category 2
Sheet No.			Owners	Lessees or Tenants	Occupiers	
						Unknown (in respect of rights granted by a Transfer dated 15 November 1979)
20	20/9	Temporary possession and use of approximately 505 square metres of public road (A16), verge and access splay (Ludborough)	Lincolnshire County Council County Offices Newland Lincoln LN1 1YL (as highway authority)  R.Caudwell (Produce) Limited Estate Office Ludborough Grimsby Lincolnshire DN36 5SG (in respect of subsoil)	None	Lincolnshire County Council County Offices Newland Lincoln LN1 1YL (as highway authority)	BT Limited 1 Braham Street London E1 8EE (in respect of apparatus)
20	20/10	Temporary possession and use of approximately 575 square metres of public road (A16), verge and access splay (Ludborough)	Lincolnshire County Council County Offices Newland Lincoln LN1 1YL (as highway authority)	None	Lincolnshire County Council County Offices Newland Lincoln LN1 1YL (as highway authority)	BT Limited 1 Braham Street London E1 8EE (in respect of apparatus)



Plans	Plot Ref	Description of Land		Category 1		Category 2
Sheet No.			Owners	Lessees or Tenants	Occupiers	
			R.Caudwell (Produce) Limited Estate Office Ludborough Grimsby Lincolnshire DN36 5SG (in respect of subsoil)			
20	20/11	Temporary possession and use of approximately 3498 square metres of agricultural land, access track, drain and verge (east of A16, Ludborough)	R.Caudwell (Produce) Limited Estate Office Ludborough Grimsby Lincolnshire DN36 5SG	None	R.Caudwell (Produce) Limited Estate Office Ludborough Grimsby Lincolnshire DN36 5SG	None
20	20/12	Permanent acquisition of subsurface in approximately 1896 square metres of public road (A16) and verge (Ludborough)	Lincolnshire County Council County Offices Newland Lincoln LN1 1YL (as highway authority)  R.Caudwell (Produce) Limited Estate Office Ludborough Grimsby Lincolnshire DN36 5SG (in respect of subsoil)	None	Lincolnshire County Council County Offices Newland Lincoln LN1 1YL (as highway authority)	BT Limited 1 Braham Street London E1 8EE (in respect of apparatus



	Part 1: Nam	nes and addresses for service	ce of each person with	Categories 1 and 2 as	defined in Section 57	of the 2008 Act
Plans	Plot Ref	<b>Description of Land</b>		Category 1		Category 2
Sheet No.			Owners	Lessees or Tenants	Occupiers	
20	20/13	Temporary possession and use of approximately 42 square metres of agricultural land and underground pipeline (east of A16, Ludborough)	R.Caudwell (Produce) Limited Estate Office Ludborough Grimsby Lincolnshire DN36 5SG	Uniper UK Gas Limited Compton House 2300 The Crescent Birmingham Business Park Birmingham B37 7YE (in respect of subsoil)	R.Caudwell (Produce) Limited Estate Office Ludborough Grimsby Lincolnshire DN36 5SG  Uniper UK Gas Limited Compton House 2300 The Crescent Birmingham Business Park Birmingham B37 7YE (in respect of subsoil)	Church Commissioners for England Church House Great Smith Street London SW1P 3AZ (in respect of rights reserved by a Conveyance dated 1 July 1986)
20	20/14	Temporary possession and use of approximately 633 square metres of agricultural land (east of A16, Ludborough)	R.Caudwell (Produce) Limited Estate Office Ludborough Grimsby Lincolnshire DN36 5SG	None	R.Caudwell (Produce) Limited Estate Office Ludborough Grimsby Lincolnshire DN36 5SG	Unknown (in respect of rights reserved by a Conveyance dated 1 July 1986)
20	20/15	Permanent acquisition of subsurface in approximately 3752 square metres of agricultural land and hedgerow (east of A16, Ludborough)	R.Caudwell (Produce) Limited Estate Office Ludborough Grimsby Lincolnshire DN36 5SG	None	R.Caudwell (Produce) Limited Estate Office Ludborough Grimsby Lincolnshire DN36 5SG	Unknown (in respect of rights reserved by a Conveyance dated 1 July 1986)



Plans	Plot Ref	<b>Description of Land</b>		Category 1		Category 2
Sheet No.			Owners	Lessees or Tenants	Occupiers	
20	20/16	Permanent acquisition of subsurface in approximately 44820 square metres of agricultural land, access track, verge and drain (east of A16, Ludborough)	R.Caudwell (Produce) Limited Estate Office Ludborough Grimsby Lincolnshire DN36 5SG	None	R.Caudwell (Produce) Limited Estate Office Ludborough Grimsby Lincolnshire DN36 5SG	BT Limited 1 Braham Street London E1 8EE (in respect of apparatus)  Unknown (in respect of rights reserved by a Conveyance dated 1 July 1986)
20	20/17	Permanent acquisition of subsurface in approximately 1492 square metres of agricultural land, drain, access track, verge and underground pipeline (east of A16, Ludborough)	R.Caudwell (Produce) Limited Estate Office Ludborough Grimsby Lincolnshire DN36 5SG	Uniper UK Gas Limited Compton House 2300 The Crescent Birmingham Business Park Birmingham B37 7YE (in respect of subsoil)	R.Caudwell (Produce) Limited Estate Office Ludborough Grimsby Lincolnshire DN36 5SG  Uniper UK Gas Limited Compton House 2300 The Crescent Birmingham Business Park Birmingham B37 7YE (in respect of subsoil)	BT Limited 1 Braham Street London E1 8EE (in respect of apparatus)  Church Commissioners fo England Church House Great Smith Street London SW1P 3AZ (in respect of rights reserved by a Conveyance dated 1 July 1986)



Plans	Plot Ref	Ref Description of Land		Category 1		Category 2
Sheet No.			Owners	Lessees or Tenants	Occupiers	
20	20/18	Permanent acquisition of subsurface in approximately 17648 square metres of agricultural land, access track, verge and drain (east of A16, Ludborough)	R.Caudwell (Produce) Limited Estate Office Ludborough Grimsby Lincolnshire DN36 5SG	None	R.Caudwell (Produce) Limited Estate Office Ludborough Grimsby Lincolnshire DN36 5SG	BT Limited 1 Braham Street London E1 8EE (in respect of apparatus)
20	20/19	Permanent acquisition of subsurface in approximately 8571 square metres of agricultural land and drains (east of A16, Ludborough)	David Wrisdale Wilsons Farm Gilda Livesey Road Ludborough Grimsby DN36 5SF  Gillian Mary Wrisdale Wilsons Farm Gilda Livesey Road Ludborough Grimsby DN36 5SF	Mark James Buckley Chequers Farm Pear Tree Lane Fulstow Louth LN11 0XY (trading as Buckley Bros)  Stephen Edward Buckley Chequers Farm Pear Tree Lane Fulstow Louth LN11 0XY (trading as Buckley Bros)	Mark James Buckley Chequers Farm Pear Tree Lane Fulstow Louth LN11 0XY (trading as Buckley Bros)  Stephen Edward Buckley Chequers Farm Pear Tree Lane Fulstow Louth LN11 0XY (trading as Buckley Bros)	Unknown (in respect of rights granted by a Conveyance dated 10 December 1964)  Unknown (in respect of rights granted by a Conveyance dated 16 August 1968)
20	20/20	Permanent acquisition of subsurface in approximately 382 square metres of agricultural land, drains and underground	David Wrisdale Wilsons Farm Gilda Livesey Road Ludborough	Uniper UK Gas Limited Compton House 2300 The Crescent	Uniper UK Gas Limited Compton House 2300 The Crescent	Unknown (in respect of rights granted by a Conveyance dated 10 December 1964)



Plans	Plot Ref	Description of Land		Category 1		Category 2
Sheet No.			Owners	Lessees or Tenants	Occupiers	
		pipeline (east of A16, Ludborough)	Grimsby DN36 5SF  Gillian Mary Wrisdale Wilsons Farm Gilda Livesey Road Ludborough Grimsby DN36 5SF	Birmingham Business Park Birmingham B37 7YE (in respect of subsoil)  Mark James Buckley Chequers Farm Pear Tree Lane Fulstow Louth LN11 0XY (trading as Buckley Bros)  Stephen Edward Buckley Chequers Farm Pear Tree Lane Fulstow Louth LN11 0XY (trading as Buckley Chequers Farm Pear Tree Lane Fulstow Louth LN11 0XY (trading as Buckley Bros)	Birmingham Business Park Birmingham B37 7YE (in respect of subsoil)  Mark James Buckley Chequers Farm Pear Tree Lane Fulstow Louth LN11 0XY (trading as Buckley Bros)  Stephen Edward Buckley Chequers Farm Pear Tree Lane Fulstow Louth LN11 0XY (trading as Buckley Chequers Farm Pear Tree Lane Fulstow Louth LN11 0XY (trading as Buckley Bros)	
20	20/21	Permanent acquisition of subsurface in approximately 4464 square metres of agricultural land and drains (east of A16, Ludborough)	David Wrisdale Wilsons Farm Gilda Livesey Road Ludborough Grimsby DN36 5SF	Mark James Buckley Chequers Farm Pear Tree Lane Fulstow Louth LN11 0XY	Mark James Buckley Chequers Farm Pear Tree Lane Fulstow Louth LN11 0XY	Unknown (in respect of rights grant by a Conveyance dated December 1964) Unknown



Plans	Plot Ref	Description of Land		Category 1		Category 2
Sheet No.			Owners	Lessees or Tenants	Occupiers	
			Gillian Mary Wrisdale Wilsons Farm Gilda Livesey Road Ludborough Grimsby DN36 5SF	(trading as Buckley Bros)  Stephen Edward Buckley Chequers Farm Pear Tree Lane Fulstow Louth LN11 0XY (trading as Buckley Bros)	(trading as Buckley Bros)  Stephen Edward Buckley Chequers Farm Pear Tree Lane Fulstow Louth LN11 0XY (trading as Buckley Bros)	(in respect of rights granted by a Conveyance dated 16 August 1968)
20	20/22	Permanent acquisition of subsurface in approximately 346 square metres of access track and verge (east of A16, Ludborough)	Brian Mager Limited Laburnum Farm Ludborough Grimsby Lincolnshire DN36 5SF (as assumed freeholder)  David Wrisdale Wilsons Farm Gilda Livesey Road Ludborough Grimsby DN36 5SF (as assumed freeholder)	None	Brian Mager Limited Laburnum Farm Ludborough Grimsby Lincolnshire DN36 5SF (as assumed freeholder)  David Wrisdale Wilsons Farm Gilda Livesey Road Ludborough Grimsby DN36 5SF (as assumed freeholder)	Mark James Buckley Chequers Farm Pear Tree Lane Fulstow Louth LN11 0XY (in respect of rights of access)  Stephen Edward Buckley Chequers Farm Pear Tree Lane Fulstow Louth LN11 0XY (in respect of rights of access)



Plans	Plot Ref	<b>Description of Land</b>		Category 1		Category 2
Sheet No.			Owners	Lessees or Tenants	Occupiers	
20	20/23	Permanent acquisition of subsurface in approximately 18 square metres of access track, verge and underground pipeline (east of A16, Ludborough)	Gillian Mary Wrisdale Wilsons Farm Gilda Livesey Road Ludborough Grimsby DN36 5SF (trading as Buckley Bros) (as assumed freeholder)  Unknown  Brian Mager Limited Laburnum Farm Ludborough Grimsby Lincolnshire DN36 5SF (as assumed freeholder)  David Wrisdale Wilsons Farm Gilda Livesey Road Ludborough Grimsby DN36 5SF (as assumed freeholder)	Uniper UK Gas Limited Compton House 2300 The Crescent Birmingham Business Park Birmingham B37 7YE (in respect of subsoil)	Gillian Mary Wrisdale Wilsons Farm Gilda Livesey Road Ludborough Grimsby DN36 5SF (trading as Buckley Bros) (as assumed freeholder)  Unknown  Brian Mager Limited Laburnum Farm Ludborough Grimsby Lincolnshire DN36 5SF (as assumed freeholder)  David Wrisdale Wilsons Farm Gilda Livesey Road Ludborough Grimsby DN36 5SF (as assumed freeholder)	Mark James Buckley Chequers Farm Pear Tree Lane Fulstow Louth LN11 0XY (in respect of rights of access) Stephen Edward Buckle Chequers Farm Pear Tree Lane Fulstow Louth LN11 0XY (in respect of rights of access)



Plans	Plot Ref	<b>Description of Land</b>		Category 1		Category 2
Sheet No.			Owners	Lessees or Tenants	Occupiers	
			Gillian Mary Wrisdale Wilsons Farm Gilda Livesey Road Ludborough Grimsby DN36 5SF (as assumed freeholder) Unknown		Gillian Mary Wrisdale Wilsons Farm Gilda Livesey Road Ludborough Grimsby DN36 5SF (as assumed freeholder)  Uniper UK Gas Limited Compton House 2300 The Crescent Birmingham Business Park Birmingham B37 7YE (in respect of subsoil)  Unknown	
20	20/24	Permanent acquisition of subsurface in approximately 179 square metres of access track and verges (east of A16, Ludborough)	Brian Mager Limited Laburnum Farm Ludborough Grimsby Lincolnshire DN36 5SF (as assumed freeholder)  David Wrisdale Wilsons Farm	None	Brian Mager Limited Laburnum Farm Ludborough Grimsby Lincolnshire DN36 5SF (as assumed freeholder)  David Wrisdale Wilsons Farm	Mark James Buckley Chequers Farm Pear Tree Lane Fulstow Louth LN11 0XY (in respect of rights of access) Stephen Edward Buckle Chequers Farm



Plans	Plot Ref	<b>Description of Land</b>		Category 1		Category 2
Sheet No.			Owners	Lessees or Tenants	Occupiers	
			Gilda Livesey Road Ludborough Grimsby DN36 5SF (as assumed freeholder)  Gillian Mary Wrisdale Wilsons Farm Gilda Livesey Road Ludborough Grimsby DN36 5SF (as assumed freeholder)  Unknown		Gilda Livesey Road Ludborough Grimsby DN36 5SF (as assumed freeholder)  Gillian Mary Wrisdale Wilsons Farm Gilda Livesey Road Ludborough Grimsby DN36 5SF (as assumed freeholder)  Unknown	Pear Tree Lane Fulstow Louth LN11 0XY (in respect of rights of access)
20	20/25	Permanent acquisition of subsurface in approximately 17530 square metres of drain and agricultural land (east of A16, Ludborough)	Brian Mager Limited Laburnum Farm Ludborough Grimsby Lincolnshire DN36 5SF	None	Brian Mager Limited Laburnum Farm Ludborough Grimsby Lincolnshire DN36 5SF	None
20	20/26	Permanent acquisition of subsurface in approximately 804 square metres of agricultural land, underground pipeline and drain (east of A16, Ludborough)	Brian Mager Limited Laburnum Farm Ludborough Grimsby Lincolnshire DN36 5SF	Uniper UK Gas Limited Compton House 2300 The Crescent Birmingham Business Park Birmingham	Brian Mager Limited Laburnum Farm Ludborough Grimsby Lincolnshire DN36 5SF	None



Plans	Plot Ref	<b>Description of Land</b>		Category 1		Category 2
Sheet No.			Owners	Lessees or Tenants	Occupiers	
				B37 7YE (in respect of subsoil)	Uniper UK Gas Limited Compton House 2300 The Crescent Birmingham Business Park Birmingham B37 7YE (in respect of subsoil)	
20	20/27	Permanent acquisition of subsurface in approximately 10123 square metres of agricultural land and drains (east of A16, Ludborough)	Brian Mager Limited Laburnum Farm Ludborough Grimsby Lincolnshire DN36 5SF	None	Brian Mager Limited Laburnum Farm Ludborough Grimsby Lincolnshire DN36 5SF	None
20	20/28	Permanent acquisition of subsurface in approximately 4454 square metres of agricultural land and drain (east of A16, Ludborough)	Brenda Patricia Smith Glebe Farm Station Road Ludborough Grimsby DN36 5SQ (trading as S G Smith & Partners)  Diana Jean Smith Glebe Farm	None	Brenda Patricia Smith Glebe Farm Station Road Ludborough Grimsby DN36 5SQ (trading as S G Smith & Partners)  Diana Jean Smith Glebe Farm	None
			Station Road Ludborough Grimsby DN36 5SQ		Station Road Ludborough Grimsby DN36 5SQ	



Plans	Plot Ref	Description of Land		Category 1		Category 2
Sheet No.			Owners	Lessees or Tenants	Occupiers	
		(trading as S G Smith & Partners)  Unknown (in respect of mines and minerals)		(trading as S G Smith & Partners)		
20	20/29	Permanent acquisition of subsurface in approximately 85 square metres of agricultural land, drain and underground pipeline (east of A16, Ludborough)	Brenda Patricia Smith Glebe Farm Station Road Ludborough Grimsby DN36 5SQ (trading as S G Smith & Partners)  Diana Jean Smith Glebe Farm Station Road Ludborough Grimsby DN36 5SQ (trading as S G Smith & Partners)  Unknown (in respect of mines and minerals)	Uniper UK Gas Limited Compton House 2300 The Crescent Birmingham Business Park Birmingham B37 7YE (in respect of subsoil)	Brenda Patricia Smith Glebe Farm Station Road Ludborough Grimsby DN36 5SQ (trading as S G Smith & Partners)  Diana Jean Smith Glebe Farm Station Road Ludborough Grimsby DN36 5SQ (trading as S G Smith & Partners)  Uniper UK Gas Limited Compton House 2300 The Crescent Birmingham Business Park Birmingham	None



Plans	Plot Ref	<b>Description of Land</b>		Category 1		Category 2
Sheet No.			Owners	Lessees or Tenants	Occupiers	
					(in respect of subsoil)	
20	20/30	Permanent acquisition of subsurface in approximately 956 square metres of agricultural land, drain and hedgerow (east of A16, Ludborough)	Brenda Patricia Smith Glebe Farm Station Road Ludborough Grimsby DN36 5SQ (trading as S G Smith & Partners)  Diana Jean Smith Glebe Farm Station Road Ludborough Grimsby DN36 5SQ (trading as S G Smith & Partners)  Unknown (in respect of mines and minerals)	None	Brenda Patricia Smith Glebe Farm Station Road Ludborough Grimsby DN36 5SQ (trading as S G Smith & Partners)  Diana Jean Smith Glebe Farm Station Road Ludborough Grimsby DN36 5SQ (trading as S G Smith & Partners)	None
21	21/1	Permanent acquisition of subsurface in approximately 4030 square metres of agricultural land and hedgerow (north of Station Road, Ludborough)	Brenda Patricia Smith Glebe Farm Station Road Ludborough Grimsby DN36 5SQ (trading as S G Smith & Partners)	None	Brenda Patricia Smith Glebe Farm Station Road Ludborough Grimsby DN36 5SQ (trading as S G Smith & Partners)	Northern Powergrid Limited Lloyds Court 78 Grey Street Newcastle upon Tyne NE1 6AF (in respect of apparatus)



	<b>Description of Land</b>	Category 1			Category 2
		Owners	Lessees or Tenants	Occupiers	
		Diana Jean Smith Glebe Farm Station Road Ludborough Grimsby DN36 5SQ (trading as S G Smith & Partners) Unknown (in respect of mines and minerals)		Diana Jean Smith Glebe Farm Station Road Ludborough Grimsby DN36 5SQ (trading as S G Smith & Partners)	
21/2	Permanent acquisition of subsurface in approximately 189 square metres of agricultural land and underground pipeline (north of Station Road, Ludborough)	Brenda Patricia Smith Glebe Farm Station Road Ludborough Grimsby DN36 5SQ (trading as S G Smith & Partners)  Diana Jean Smith Glebe Farm Station Road Ludborough Grimsby DN36 5SQ (trading as S G Smith & Partners)	Uniper UK Gas Limited Compton House 2300 The Crescent Birmingham Business Park Birmingham B37 7YE (in respect of subsoil)	Brenda Patricia Smith Glebe Farm Station Road Ludborough Grimsby DN36 5SQ (trading as S G Smith & Partners)  Diana Jean Smith Glebe Farm Station Road Ludborough Grimsby DN36 5SQ (trading as S G Smith & Partners)	None
	21/2	subsurface in approximately 189 square metres of agricultural land and underground pipeline (north of Station Road,	Station Road Ludborough Grimsby DN36 5SQ (trading as S G Smith & Partners)  Unknown (in respect of mines and minerals)  Permanent acquisition of subsurface in approximately 189 square metres of agricultural land and underground pipeline (north of Station Road, Ludborough)  Brenda Patricia Smith Glebe Farm Station Road Ludborough Grimsby DN36 5SQ (trading as S G Smith & Partners)  Diana Jean Smith Glebe Farm Station Road Ludborough Grimsby DN36 5SQ (trading as S G Smith	Station Road Ludborough Grimsby DN36 5SQ (trading as S G Smith & Partners)  Unknown (in respect of mines and minerals)  Permanent acquisition of subsurface in approximately 189 square metres of agricultural land and underground pipeline (north of Station Road, Ludborough)  Brenda Patricia Smith Glebe Farm Station Road Ludborough Grimsby DN36 5SQ (trading as S G Smith & Partners)  Diana Jean Smith Glebe Farm Station Road Ludborough Grimsby DN36 5SQ (trading as S G Smith & Partners)  Diana Jean Smith Glebe Farm Station Road Ludborough Grimsby DN36 5SQ (trading as S G Smith & Partners)	Station Road Ludborough Grimsby DN36 5SQ (trading as S G Smith & Partners)  Unknown (in respect of mines and minerals)  Permanent acquisition of subsurface in approximately 189 square metres of agricultural land and underground pipeline (north of Station Road, Ludborough)  Undborough Grimsby DN36 5SQ (trading as S G Smith & Partners)  Brenda Patricia Smith Glebe Farm Station Road Ludborough Grimsby DN36 5SQ (trading as S G Smith & Partners)  Diana Jean Smith Glebe Farm Station Road Ludborough Grimsby DN36 5SQ (trading as S G Smith & Partners)  Diana Jean Smith Glebe Farm Station Road Ludborough Grimsby DN36 5SQ (trading as S G Smith & Partners)  Diana Jean Smith Glebe Farm Station Road Ludborough Grimsby DN36 5SQ (trading as S G Smith & Partners)  Diana Jean Smith Glebe Farm Station Road Ludborough Grimsby DN36 5SQ (trading as S G Smith & Partners)  Diana Jean Smith Glebe Farm Station Road Ludborough Grimsby DN36 5SQ (trading as S G Smith & Partners)  Diana Jean Smith Glebe Farm Station Road Ludborough Grimsby DN36 5SQ (trading as S G Smith & Partners)



Plans	Plot Ref	Description of Land		Category 1		Category 2
Sheet No.			Owners	Lessees or Tenants	Occupiers	
			(in respect of mines and minerals)		Compton House 2300 The Crescent Birmingham Business Park Birmingham B37 7YE (in respect of subsoil)	
21	21/3	Permanent acquisition of subsurface in approximately 6002 square metres of agricultural land (north of Station Road, Ludborough)	Brenda Patricia Smith Glebe Farm Station Road Ludborough Grimsby DN36 5SQ (trading as S G Smith & Partners)  Diana Jean Smith Glebe Farm Station Road Ludborough Grimsby DN36 5SQ (trading as S G Smith & Partners)  Unknown (in respect of mines and minerals)	None	Brenda Patricia Smith Glebe Farm Station Road Ludborough Grimsby DN36 5SQ (trading as S G Smith & Partners)  Diana Jean Smith Glebe Farm Station Road Ludborough Grimsby DN36 5SQ (trading as S G Smith & Partners)	None
21	21/4	Permanent acquisition of subsurface in	Brenda Patricia Smith Glebe Farm	None	Brenda Patricia Smith Glebe Farm	Northern Powergrid Lim Lloyds Court



	Part 1: Nam	nes and addresses for service	ce of each person with	Categories 1 and 2 as	defined in Section 57 of	of the 2008 Act
Plans	Plot Ref	<b>Description of Land</b>		Category 1		Category 2
Sheet No.			Owners	Lessees or Tenants	Occupiers	
		approximately 8498 square metres of agricultural land (north of Station Road, Ludborough)	Station Road Ludborough Grimsby DN36 5SQ (trading as S G Smith & Partners)  Diana Jean Smith Glebe Farm Station Road Ludborough Grimsby DN36 5SQ (trading as S G Smith & Partners)  Unknown (in respect of mines and minerals)		Station Road Ludborough Grimsby DN36 5SQ (trading as S G Smith & Partners)  Diana Jean Smith Glebe Farm Station Road Ludborough Grimsby DN36 5SQ (trading as S G Smith & Partners)	78 Grey Street Newcastle upon Tyne NE1 6AF (in respect of apparatus)
21	21/5	Permanent acquisition of subsurface in approximately 470 square metres of agricultural land and underground pipeline (north of Station Road, Ludborough)	Brenda Patricia Smith Glebe Farm Station Road Ludborough Grimsby DN36 5SQ (trading as S G Smith & Partners)  Diana Jean Smith Glebe Farm Station Road Ludborough	Uniper UK Gas Limited Compton House 2300 The Crescent Birmingham Business Park Birmingham B37 7YE (in respect of subsoil)	Brenda Patricia Smith Glebe Farm Station Road Ludborough Grimsby DN36 5SQ (trading as S G Smith & Partners)  Diana Jean Smith Glebe Farm Station Road Ludborough	Northern Powergrid Limited Lloyds Court 78 Grey Street Newcastle upon Tyne NE1 6AF (in respect of apparatus)



Plans	Plot Ref	Description of Land		Category 1		Category 2
Sheet No.			Owners	Lessees or Tenants	Occupiers	
			Grimsby DN36 5SQ (trading as S G Smith & Partners)  Unknown (in respect of mines and minerals)		Grimsby DN36 5SQ (trading as S G Smith & Partners)  Uniper UK Gas Limited Compton House 2300 The Crescent Birmingham Business Park Birmingham B37 7YE (in respect of subsoil)	
21	21/6	Permanent acquisition of subsurface in approximately 22385 square metres of agricultural land, drain and hedgerow (north of Station Road, Ludborough)	Brenda Patricia Smith Glebe Farm Station Road Ludborough Grimsby DN36 5SQ (trading as S G Smith & Partners)  Diana Jean Smith Glebe Farm Station Road Ludborough Grimsby DN36 5SQ (trading as S G Smith & Partners)	None	Brenda Patricia Smith Glebe Farm Station Road Ludborough Grimsby DN36 5SQ (trading as S G Smith & Partners)  Diana Jean Smith Glebe Farm Station Road Ludborough Grimsby DN36 5SQ (trading as S G Smith & Partners)	Northern Powergrid Lim Lloyds Court 78 Grey Street Newcastle upon Tyne NE1 6AF (in respect of apparatus)



Plans	Plot Ref	Description of Land		Category 1		Category 2
Sheet No.			Owners	Lessees or Tenants	Occupiers	
			Unknown (in respect of mines and minerals)			
21	21/7	Permanent acquisition of subsurface in approximately 2023 square metres of public road (Station Road), drains and verge (Ludborough)	Brenda Patricia Smith Glebe Farm Station Road Ludborough Grimsby DN36 5SQ (trading as S G Smith & Partners) (in respect of subsoil)  Diana Jean Smith Glebe Farm Station Road Ludborough Grimsby DN36 5SQ (trading as S G Smith & Partners) (in respect of subsoil)  Lincolnshire County Council County Offices Newland Lincoln LN1 1YL (as highway authority)	None	Lincolnshire County Council County Offices Newland Lincoln LN1 1YL (as highway authority)	BT Limited 1 Braham Street London E1 8EE (in respect of apparatus)  Northern Powergrid Limited Lloyds Court 78 Grey Street Newcastle upon Tyne NE1 6AF (in respect of apparatus)



Plans	Plot Ref	Description of Land		Category 1		Category 2
Sheet No.			Owners	Lessees or Tenants	Occupiers	
21	21/8	Permanent acquisition of subsurface in approximately 51126 square metres of agricultural land and hedgerows (south of Station Road, Ludorough)	Brenda Patricia Smith Glebe Farm Station Road Ludborough Grimsby DN36 5SQ (trading as S G Smith & Partners)  Diana Jean Smith Glebe Farm Station Road Ludborough Grimsby DN36 5SQ (trading as S G Smith & Partners)	None	Brenda Patricia Smith Glebe Farm Station Road Ludborough Grimsby DN36 5SQ (trading as S G Smith & Partners)  Diana Jean Smith Glebe Farm Station Road Ludborough Grimsby DN36 5SQ (trading as S G Smith & Partners)	BT Limited 1 Braham Street London E1 8EE (in respect of apparatus)
21	21/9	Permanent acquisition of subsurface in approximately 23386 square metres of agricultural land and hedgerows (north of Pear Tree Lane, Ludborough)	Mark Robert Casswell Eastfield House Farm Station Road Grimsby DN36 5QU	None	Mark Robert Casswell Eastfield House Farm Station Road Grimsby DN36 5QU	Unknown (in respect of rights reserved by a Conveyance dated 21 June 1967)  Unknown (in respect of rights reserved by a Conveyance dated 9 October 1970)



Plans	Plot Ref	<b>Description of Land</b>		Category 1		Category 2
Sheet No.			Owners	Lessees or Tenants	Occupiers	
21	21/10	Permanent acquisition of subsurface in approximately 168 square metres of embankment and hedgerow (north of Pear Tree Lane, Ludborough)	Great Northern & East Lincolnshire Railway Limited 2 Russell Court Cleethorpes South Humberside DN35 0NT (as assumed freeholder)  Mark Robert Casswell Eastfield House Farm Station Road Grimsby DN36 5QU (as assumed freeholder)	None	Great Northern & East Lincolnshire Railway Limited 2 Russell Court Cleethorpes South Humberside DN35 0NT (as assumed freeholder)  Mark Robert Casswell Eastfield House Farm Station Road Grimsby DN36 5QU (as assumed freeholder)	None
21	21/11	Permanent acquisition of subsurface in approximately 2286 square metres of dismantled railway track and embankment (north of Pear Tree Lane, Ludborough)	Great Northern & East Lincolnshire Railway Limited 2 Russell Court Cleethorpes South Humberside DN35 0NT (trading as Lincolnshire Wolds Railway) (excluding mines and minerals)	None	Great Northern & East Lincolnshire Railway Limited 2 Russell Court Cleethorpes South Humberside DN35 0NT (trading as Lincolnshire Wolds Railway) (excluding mines and minerals)	Northern Powergrid Limite Lloyds Court 78 Grey Street Newcastle upon Tyne NE1 6AF (in respect of apparatus)  Unknown (in respect of rights reserved by a Conveyanc dated 1 March 1847)



Plans	Plot Ref	<b>Description of Land</b>		Category 1		Category 2
Sheet No.			Owners	Lessees or Tenants	Occupiers	
21	21/12	Permanent acquisition of subsurface in approximately 139 square metres of embankment and hedgerow (north of Pear Tree Lane, Ludborough)	Great Northern & East Lincolnshire Railway Limited 2 Russell Court Cleethorpes South Humberside DN35 0NT (as assumed freeholder)  Mark James Buckley Chequers Farm Pear Tree Lane Fulstow Louth LN11 0XY (trading as Buckley Bros) (as assumed freeholder)  Stephen Edward Buckley Chequers Farm Pear Tree Lane Fulstow Louth LN11 0XY (trading as Buckley Bros) (as assumed freeholder)  Stephen Edward Buckley Chequers Farm Pear Tree Lane Fulstow Louth LN11 0XY (trading as Buckley Bros) (as assumed freeholder)	None	Great Northern & East Lincolnshire Railway Limited 2 Russell Court Cleethorpes South Humberside DN35 0NT (as assumed freeholder)  Mark James Buckley Chequers Farm Pear Tree Lane Fulstow Louth LN11 0XY (trading as Buckley Bros) (as assumed freeholder)  Stephen Edward Buckley Chequers Farm Pear Tree Lane Fulstow Louth LN11 0XY (trading as Buckley Bros) (as assumed freeholder)  Stephen Edward Buckley Chequers Farm Pear Tree Lane Fulstow Louth LN11 0XY (trading as Buckley Bros) (as assumed freeholder)	None



Plans	Plot Ref	<b>Description of Land</b>		Category 1		Category 2
Sheet No.			Owners	Lessees or Tenants	Occupiers	
21	21/13	Permanent acquisition of subsurface in approximately 51367 square metres of agricultural land, hedgerows and drain (north of Pear Tree lane, Ludborough)	Mark James Buckley Chequers Farm Pear Tree Lane Fulstow Louth LN11 0XY (trading as Buckley Bros)  Stephen Edward Buckley Chequers Farm Pear Tree Lane Fulstow Louth LN11 0XY (trading as Buckley Bros)	None	Mark James Buckley Chequers Farm Pear Tree Lane Fulstow Louth LN11 0XY (trading as Buckley Bros)  Stephen Edward Buckley Chequers Farm Pear Tree Lane Fulstow Louth LN11 0XY (trading as Buckley Bros)	HSBC Bank plc 8 Canada Square London E14 5HQ (as Mortgagee for Stephen Edward Buckley and Mark James Buckley) (in respect of land on the north side of Pear Tree Lane, Fulstow, Louth)  Northern Powergrid Limited Lloyds Court 78 Grey Street Newcastle upon Tyne NE1 6AF (in respect of apparatus)
21	21/14	Permanent acquisition of subsurface in approximately 1258 square metres of public road (Pear Tree Lane), drain and verge (Ludborough)	Lincolnshire County Council County Offices Newland Lincoln LN1 1YL (as highway authority)  Mark James Buckley Chequers Farm Pear Tree Lane Fulstow Louth LN11 0XY	None	Lincolnshire County Council County Offices Newland Lincoln LN1 1YL (as highway authority)	BT Limited 1 Braham Street London E1 8EE (in respect of apparatus)



Plans	Plot Ref	<b>Description of Land</b>		Category 1		Category 2
Sheet No.			Owners	Lessees or Tenants	Occupiers	
			(in respect of subsoil)  Stephen Edward Buckley Chequers Farm Pear Tree Lane Fulstow Louth LN11 0XY (in respect of subsoil)			
21	21/15	Permanent acquisition of subsurface in approximately 10144 square metres of agricultural land, drain and hedgerow (south of Pear Tree lane, Ludborough)	Mark James Buckley Chequers Farm Pear Tree Lane Fulstow Louth LN11 0XY (trading as Buckley Bros)  Stephen Edward Buckley Chequers Farm Pear Tree Lane Fulstow Louth LN11 0XY (trading as Buckley Bros)	None	Mark James Buckley Chequers Farm Pear Tree Lane Fulstow Louth LN11 0XY (trading as Buckley Bros)  Stephen Edward Buckley Chequers Farm Pear Tree Lane Fulstow Louth LN11 0XY (trading as Buckley Bros)	None
21	21/16	Permanent acquisition of subsurface in approximately 15 square	Mark James Buckley Chequers Farm Pear Tree Lane	None	Mark James Buckley Chequers Farm Pear Tree Lane	None



Plans	Plot Ref	<b>Description of Land</b>		Category 1		Category 2
Sheet No.			Owners	Lessees or Tenants	Occupiers	
		metres of hedgerow and drain (south of Pear Tree Lane, Ludborough)	Fulstow Louth LN11 0XY (trading as Buckley Bros)  Stephen Edward Buckley Chequers Farm Pear Tree Lane Fulstow Louth LN11 0XY (trading as Buckley Bros)		Fulstow Louth LN11 0XY (trading as Buckley Bros)  Stephen Edward Buckley Chequers Farm Pear Tree Lane Fulstow Louth LN11 0XY (trading as Buckley Bros)	
21	21/17	Permanent acquisition of subsurface in approximately 3837 square metres of agricultural land and hedgerow (south of Pear Tree Lane, Ludborough)	Mark James Buckley Chequers Farm Pear Tree Lane Fulstow Louth LN11 0XY (trading as Buckley Bros)  Stephen Edward Buckley Chequers Farm Pear Tree Lane	None	Mark James Buckley Chequers Farm Pear Tree Lane Fulstow Louth LN11 0XY (trading as Buckley Bros)  Stephen Edward Buckley Chequers Farm Pear Tree Lane	None



Plans	Plot Ref	<b>Description of Land</b>		Category 1		Category 2
Sheet No.			Owners	Lessees or Tenants	Occupiers	
			(trading as Buckley Bros)		(trading as Buckley Bros)	
21	21/18	Permanent acquisition of subsurface in approximately 46 square metres of agricultural land and hedgerow (south of Pear Tree Lane, Ludborough)	Mark James Buckley Chequers Farm Pear Tree Lane Fulstow Louth LN11 0XY (trading as Buckley Bros)  Stephen Edward Buckley Chequers Farm Pear Tree Lane Fulstow Louth LN11 0XY (trading as Buckley Bros)	None	Mark James Buckley Chequers Farm Pear Tree Lane Fulstow Louth LN11 0XY (trading as Buckley Bros)  Stephen Edward Buckley Chequers Farm Pear Tree Lane Fulstow Louth LN11 0XY (trading as Buckley Bros)	None
22	22/1	Permanent acquisition of subsurface in approximately 978 square metres of agricultural land and hedgerow (north west of Chequers Farm, Utterby)	Mark James Buckley Chequers Farm Pear Tree Lane Fulstow Louth LN11 0XY (trading as Buckley Bros)  Stephen Edward Buckley	None	Mark James Buckley Chequers Farm Pear Tree Lane Fulstow Louth LN11 0XY (trading as Buckley Bros) Stephen Edward Buckley	None



Plans	Plot Ref	<b>Description of Land</b>		Category 1		Category 2
Sheet No.			Owners	Lessees or Tenants	Occupiers	
			Chequers Farm Pear Tree Lane Fulstow Louth LN11 0XY (trading as Buckley Bros)		Chequers Farm Pear Tree Lane Fulstow Louth LN11 0XY (trading as Buckley Bros)	
22	22/2	Permanent acquisition of subsurface in approximately 8953 square metres of agricultural land and hedgerow (north west of Chequers Farm, Utterby)	Mark James Buckley Chequers Farm Pear Tree Lane Fulstow Louth LN11 0XY (trading as Buckley Bros)  Stephen Edward Buckley Chequers Farm Pear Tree Lane Fulstow Louth LN11 0XY (trading as Buckley Bros)	None	Mark James Buckley Chequers Farm Pear Tree Lane Fulstow Louth LN11 0XY (trading as Buckley Bros)  Stephen Edward Buckley Chequers Farm Pear Tree Lane Fulstow Louth LN11 0XY (trading as Buckley Bros)	None
22	22/3	Permanent acquisition of subsurface in approximately 39084 square metres of agricultural land and hedgerow (north west of Chequers Farm, Utterby)	Mark James Buckley Chequers Farm Pear Tree Lane Fulstow Louth LN11 0XY	None	Mark James Buckley Chequers Farm Pear Tree Lane Fulstow Louth LN11 0XY	None



Plans	Plot Ref	Description of Land		Category 1		Category 2
Sheet No.			Owners	Lessees or Tenants	Occupiers	
			(trading as Buckley Bros)		(trading as Buckley Bros)	
			Stephen Edward Buckley Chequers Farm Pear Tree Lane Fulstow Louth LN11 0XY (trading as Buckley Bros)		Stephen Edward Buckley Chequers Farm Pear Tree Lane Fulstow Louth LN11 0XY (trading as Buckley Bros)	
22	22/4	Permanent acquisition of subsurface in approximately 17625 square metres of agricultural land, drains and hedgerow (west of Chequers Farm, Utterby)	Mark James Buckley Chequers Farm Pear Tree Lane Fulstow Louth LN11 0XY (trading as Buckley Bros)  Stephen Edward Buckley Chequers Farm Pear Tree Lane Fulstow	None	Mark James Buckley Chequers Farm Pear Tree Lane Fulstow Louth LN11 0XY (trading as Buckley Bros) Stephen Edward Buckley Chequers Farm Pear Tree Lane Fulstow	None
			Louth LN11 0XY (trading as Buckley Bros)		Louth LN11 0XY (trading as Buckley Bros)	



Plans	Plot Ref	<b>Description of Land</b>		Category 1		Category 2
Sheet No.			Owners	Lessees or Tenants	Occupiers	
22	22/5	Permanent acquisition of subsurface in approximately 19586 square metres of agricultural land, hedgerows and drain (north of Grove Farm, Utterby)	Christopher Charles Waller Grove Farm Holywell Lane Utterby Louth LN11 0TU (trading as C Waller and Sons)	None	Christopher Charles Waller Grove Farm Holywell Lane Utterby Louth LN11 0TU (trading as C Waller and Sons)	The Agricultural Mortgage Corporation plc Keens House Anton Mill Road Andover Hampshire SP10 2NQ (as Mortgagee for Christopher Charles Waller) (in respect of land on the south side of Church Lane, the north side of Ings Lane and lying to the north of Grove Farm, Utterby)
22	22/6	Permanent acquisition of subsurface in approximately 24095 square metres of agricultural land, hedgerow and drain (southwest of Chequers Farm, Utterby)	Mark James Buckley Chequers Farm Pear Tree Lane Fulstow Louth LN11 0XY (trading as Buckley Bros)  Stephen Edward Buckley Chequers Farm Pear Tree Lane Fulstow Louth LN11 0XY	None	Mark James Buckley Chequers Farm Pear Tree Lane Fulstow Louth LN11 0XY (trading as Buckley Bros)  Stephen Edward Buckley Chequers Farm Pear Tree Lane Fulstow Louth LN11 0XY	Northern Powergrid Limited Lloyds Court 78 Grey Street Newcastle upon Tyne NE1 6AF (in respect of apparatus)



Plans	Plot Ref	Description of Land		Category 1		Category 2
Sheet No.			Owners	Lessees or Tenants	Occupiers	
			(trading as Buckley Bros)		(trading as Buckley Bros)	
22	22/7	Permanent acquisition of subsurface in approximately 55974 square metres of agricultural land, public bridleways (No.83/1 and No.83/2), public footpath (No. 78/1), hedgerow and drain (east of Grove Farm, Utterby)	Christopher Charles Waller Grove Farm Holywell Lane Utterby Louth LN11 0TU (trading as C Waller and Sons)	None	Christopher Charles Waller Grove Farm Holywell Lane Utterby Louth LN11 0TU (trading as C Waller and Sons)  Lincolnshire County Council County Offices Newland Lincoln LN1 1YL (in respect of public bridleways No.83/1 and No.83/2 and public footpath No.78/1)	None
23	23/1	Permanent acquisition of subsurface in approximately 7361 square metres of agricultural land (north of Ings Lane, Covenham St Mary)	Christopher Charles Waller Grove Farm Holywell Lane Utterby Louth LN11 0TU	None	Christopher Charles Waller Grove Farm Holywell Lane Utterby Louth LN11 0TU	None



Plans	Plot Ref	<b>Description of Land</b>		Category 1		Category 2
Sheet No.			Owners	Lessees or Tenants	Occupiers	
			(trading as C Waller and Sons)		(trading as C Waller and Sons)	
23	23/2	Permanent acquisition of subsurface in approximately 9278 square metres of agricultural land and hedgerow (north of Ings Lane, Covenham St Mary)	Christopher Charles Waller Grove Farm Holywell Lane Utterby Louth LN11 0TU (trading as C Waller and Sons)	None	Christopher Charles Waller Grove Farm Holywell Lane Utterby Louth LN11 0TU (trading as C Waller and Sons)	None
23	23/3	Permanent acquisition of subsurface in approximately 42550 square metres of agricultural land, hedgerow and drain (north of Ings Lane, Covenham St Mary)	Charles Christian Nicholson BT Turners Green Farm Turners Green Lane Hook Hampshire RG27 8BE (trading as North Ormsby Farm Partnership)  Gordon Ernest Lee-	None	Charles Christian Nicholson BT Turners Green Farm Turners Green Lane Hook Hampshire RG27 8BE (trading as North Ormsby Farm Partnership)  Gordon Ernest Lee-	None
			Steere c/o The Elvetham Estate Office Hook Hampshire RG27 8AW		Steere c/o The Elvetham Estate Office Hook Hampshire RG27 8AW	



Plans	Plot Ref	Description of Land	Category 1			Category 2
Sheet No.			Owners	Lessees or Tenants	Occupiers	
			(trading as North Ormsby Farm Partnership)		(trading as North Ormsby Farm Partnership)	
			Martha Rodmandon Nicholson c/o The Elvetham Estate Office Hook Hampshire RG27 8AW (trading as North Ormsby Farm Partnership)		Martha Rodmandon Nicholson c/o The Elvetham Estate Office Hook Hampshire RG27 8AW (trading as North Ormsby Farm Partnership)	
23	23/4	Permanent acquisition of subsurface in approximately 897 square metres of public road (Ings Lane), drain and verges (Covenham St Mary)	Andrew James Overton Brader Manor Farm Little Grimsby Louth LN11 OUU (in respect of subsoil to half width)  Charles Christian Nicholson BT Turners Green Farm Turners Green Lane Hook Hampshire	None	Lincolnshire County Council County Offices Newland Lincoln LN1 1YL (as highway authority)	None



Plans	Plot Ref	<b>Description of Land</b>		Category 1		Category 2
Sheet No.			Owners	Lessees or Tenants	Occupiers	
			Gordon Ernest Lee- Steere c/o The Elvetham Estate Office Hook Hampshire RG27 8AW (in respect of subsoil to half width)  Julie Denise Brader Manor Farm Little Grimsby Louth LN11 0UU (in respect of subsoil to half width)  Lincolnshire County Council County Offices Newland			
			Lincoln LN1 1YL (as highway authority)  Martha Rodmandon Nicholson			
			c/o The Elvetham Estate Office Hook			



Plans	Plot Ref	Description of Land		Category 1		Category 2
Sheet No.			Owners	Lessees or Tenants	Occupiers	
			RG27 8AW (in respect of subsoil to half width)  Robert Michael Brader Manor Farm Little Grimsby Louth LN11 0UN (in respect of subsoil to half width)			
23	23/5	Permanent acquisition of subsurface in approximately 30698 square metres of agricultural land and hedgerow (south of Ings Lane, Covenham St Mary)	Andrew James Overton Brader Manor Farm Little Grimsby Louth LN11 0UU  Julie Denise Brader Manor Farm Little Grimsby Louth LN11 0UU  Robert Michael Brader Manor Farm Little Grimsby Louth LN11 0UU	None	Andrew James Overton Brader Manor Farm Little Grimsby Louth LN11 0UU  Julie Denise Brader Manor Farm Little Grimsby Louth LN11 0UU  Robert Michael Brader Manor Farm Little Grimsby Louth LN11 0UU	Marcus James Waumsley Grange View Bungalow Little Grimsby Louth Lincolnshire LN11 0TZ (in respect of rights grante by a Transfer dated 1 April 2010)  Unknown (in respect of rights reserved by a Transfer dated 21 November 1997)
23	23/6	Permanent acquisition of subsurface in	Roy Scaman Grange Farm	None	Roy Scaman Grange Farm	None



Plans	Plot Ref	<b>Description of Land</b>		Category 1		Category 2
Sheet No.			Owners	Lessees or Tenants	Occupiers	
		approximately 16733 square metres of agricultural land, drain and hedgerow (south of Ings Lane, Covenham St Mary)	Little Grimsby Louth Lincolnshire LN11 0TZ (trading as R. Scaman Farms)		Little Grimsby Louth Lincolnshire LN11 0TZ (trading as R. Scaman Farms)	
23	23/7	Permanent acquisition of subsurface in approximately 1097 square metres of agricultural land, hedgerow and drain (south of Ings Lane, Covenham St Mary)	Roy Scaman Grange Farm Little Grimsby Louth Lincolnshire LN11 0TZ (trading as R. Scaman Farms)	None	Roy Scaman Grange Farm Little Grimsby Louth Lincolnshire LN11 0TZ (trading as R. Scaman Farms)	None
23	23/8	Permanent acquisition of subsurface in approximately 39080 square metres of agricultural land, hedgerow and drain (north of Little Grimsby Lane, Covenham St Mary)	Roy Scaman Grange Farm Little Grimsby Louth Lincolnshire LN11 0TZ (trading as R. Scaman Farms)	None	Roy Scaman Grange Farm Little Grimsby Louth Lincolnshire LN11 0TZ (trading as R. Scaman Farms)	The Agricultural Mortgage Corporation plc Keens House Anton Mill Road Andover Hampshire SP10 2NQ (as Mortgagee for Roy Scaman) (in respect of land at Little Grimsby)
23	23/9	Permanent acquisition of subsurface in approximately 1146 square	Janet Mary Wallis Willdamere Little Grimsby	None	Lincolnshire County Council County Offices	None



Plans	Plot Ref	Description of Land		Category 1		Category 2
Sheet No.			Owners	Lessees or Tenants	Occupiers	
		metres of public road (Little Grimsby Lane), drain and verge (Covenham St Mary)	Louth LN11 0UU (in respect of subsoil to half width)  John Leslie Wallis Willdamere Little Grimsby Louth LN11 0UU (in respect of subsoil to half width)  Lincolnshire County Council County Offices Newland Lincoln LN1 1YL (as highway authority)  Margaret Anne Brader Manor Farm Little Grimsby Louth LN11 0UU (in respect of subsoil to half width)		Newland Lincoln LN1 1YL (as highway authority)	
			Roy Scaman Grange Farm			



Plans	Plot Ref	<b>Description of Land</b>		Category 1		Category 2
Sheet No.			Owners	<b>Lessees or Tenants</b>	Occupiers	
			Louth Lincolnshire LN11 0TZ (in respect of subsoil to half width)			
23	23/10	Permanent acquisition of subsurface in approximately 3441 square metres of agricultural land and hedgerow (south of Little Grimsby Lane, Covenham St Mary)	Janet Mary Wallis Willdamere Little Grimsby Louth LN11 0UU  John Leslie Wallis Willdamere Little Grimsby Louth LN11 0UU  Margaret Anne Brader Manor Farm Little Grimsby Louth LN11 0UU	None	Janet Mary Wallis Willdamere Little Grimsby Louth LN11 0UU  John Leslie Wallis Willdamere Little Grimsby Louth LN11 0UU  Margaret Anne Brader Manor Farm Little Grimsby Louth LN11 0UU	Robert Michael Brader Manor Farm Little Grimsby Louth LN11 0UN (in respect of rights grante by a Transfer dated 1 July 2013) Unknown (in respect of rights reserved by a Conveyance dated 6 April 1978) Unknown (in respect of rights grante by a Deed dated 21 December 2005)
23	23/11	Permanent acquisition of subsurface in approximately 108 square metres of drain, hedgerow and verge (south of Little Grimsby Lane, Covenham St Mary)	Janet Mary Wallis Willdamere Little Grimsby Louth LN11 0UU (as riparian owner)	None	Lincolnshire County Council County Offices Newland Lincoln LN1 1YL (as highway authority)	None



Plans	Plot Ref	nes and addresses for servi Description of Land		Category 1		Category 2
Sheet No.			Owners	Lessees or Tenants	Occupiers	
			John Leslie Wallis Willdamere Little Grimsby Louth LN11 0UU (as riparian owner)  Lincolnshire County Council County Offices Newland Lincoln LN1 1YL (as highway authority)  Margaret Anne Brader Manor Farm Little Grimsby Louth LN11 0UU (as riparian owner)			
23	23/12	Permanent acquisition of subsurface in approximately 16506 square metres of agricultural land (south of Little Grimsby Lane, Covenham St Mary)	Janet Mary Wallis Willdamere Little Grimsby Louth LN11 0UU  John Leslie Wallis Willdamere Little Grimsby Louth LN11 0UU	None	Janet Mary Wallis Willdamere Little Grimsby Louth LN11 0UU  John Leslie Wallis Willdamere Little Grimsby Louth LN11 0UU	Robert Michael Brader Manor Farm Little Grimsby Louth LN11 0UN (in respect of rights granted by a Transfer dated 1 July 2013) Unknown



Plans	Plot Ref	<b>Description of Land</b>		Category 1		Category 2
Sheet No.			Owners	Lessees or Tenants	Occupiers	
			Margaret Anne Brader Manor Farm Little Grimsby Louth LN11 0UU		Margaret Anne Brader Manor Farm Little Grimsby Louth LN11 0UU	(in respect of rights granted by a Conveyance dated 6 December 1989)  Unknown (in respect of rights reserved by a Conveyance dated 6 April 1978)  Unknown (in respect of rights granted by a Deed dated 21 December 2005)
24	24/1	Permanent acquisition of subsurface in approximately 5184 square metres of agricultural land and hedgerow (west of Brackenborough Road, Little Grimsby)	Janet Mary Wallis Willdamere Little Grimsby Louth LN11 0UU  John Leslie Wallis Willdamere Little Grimsby Louth LN11 0UU  Margaret Anne Brader Manor Farm Little Grimsby Louth LN11 0UU	None	Janet Mary Wallis Willdamere Little Grimsby Louth LN11 0UU  John Leslie Wallis Willdamere Little Grimsby Louth LN11 0UU  Margaret Anne Brader Manor Farm Little Grimsby Louth LN11 0UU	Robert Michael Brader Manor Farm Little Grimsby Louth LN11 0UN (in respect of rights granted by a Transfer dated 1 July 2013) Unknown (in respect of rights granted by a Conveyance dated 6 December 1989) Unknown (in respect of rights reserved by a Conveyance dated 6 April 1978)



Plans	Plot Ref	<b>Description of Land</b>	Category 1			Category 2
Sheet No.			Owners	Lessees or Tenants	Occupiers	
						Unknown (in respect of rights grante by a Deed dated 21 December 2005)
24	24/2	Permanent acquisition of subsurface in approximately 46612 square metres of agricultural land, public bridleway (No.77/1) and hedgerow (west of Brackenborough Road, Little Grimsby)	Janet Mary Wallis Willdamere Little Grimsby Louth LN11 0UU  John Leslie Wallis Willdamere Little Grimsby Louth LN11 0UU  Margaret Anne Brader Manor Farm Little Grimsby Louth LN11 0UU	None	Janet Mary Wallis Willdamere Little Grimsby Louth LN11 0UU  John Leslie Wallis Willdamere Little Grimsby Louth LN11 0UU  Lincolnshire County Council County Offices Newland Lincoln LN1 1YL (in respect of public bridleway No.77/1)  Margaret Anne Brader Manor Farm Little Grimsby Louth LN11 0UU	Robert Michael Brader Manor Farm Little Grimsby Louth LN11 0UN (in respect of rights grante by a Transfer dated 1 July 2013) Unknown (in respect of rights grante by a Conveyance dated 6 December 1989)  Unknown (in respect of rights reserved by a Conveyance dated 6 April 1978)  Unknown (in respect of rights reserved by a Conveyance dated 6 April 1978)  Unknown (in respect of rights grante by a Deed dated 21 December 2005)



Plans	Plot Ref	Description of Land		Category 1		Category 2
Sheet No.			Owners	Lessees or Tenants	Occupiers	
24	24/3	Permanent acquisition of subsurface in approximately 408 square metres of watercourse (Yarburgh Beck) and hedgerow (west of Brackenborough Road, Little Grimsby)	Janet Mary Wallis Willdamere Little Grimsby Louth LN11 0UU (as riparian owner up to half width)  John Leslie Wallis Willdamere Little Grimsby Louth LN11 0UU (as riparian owner up to half width)  Margaret Anne Brader Manor Farm Little Grimsby Louth LN11 0UU (as riparian owner up to half width)	None	Janet Mary Wallis Willdamere Little Grimsby Louth LN11 0UU (as riparian owner up to half width)  John Leslie Wallis Willdamere Little Grimsby Louth LN11 0UU (as riparian owner up to half width)  Margaret Anne Brader Manor Farm Little Grimsby Louth LN11 0UU (as riparian owner up to half width)	None
			Paul Joseph Bennett Brackenborough Hall Brackenborough Louth		Paul Joseph Bennett Brackenborough Hall Brackenborough Louth	



Plans	Plot Ref	nes and addresses for service Description of Land	or such person with	Category 1		Category 2
Sheet No.			Owners	Lessees or Tenants	Occupiers	
			(as riparian owner up to half width)		(as riparian owner up to half width)	
24	24/4	Temporary possession and use of approximately 427 square metres of agricultural land, drain and hedgerow (west of Brackenborough Road, Little Grimsby)	Janet Mary Wallis Willdamere Little Grimsby Louth LN11 0UU  John Leslie Wallis Willdamere Little Grimsby Louth LN11 0UU  Margaret Anne Brader Manor Farm Little Grimsby Louth LN11 0UU	None	Janet Mary Wallis Willdamere Little Grimsby Louth LN11 0UU  John Leslie Wallis Willdamere Little Grimsby Louth LN11 0UU  Margaret Anne Brader Manor Farm Little Grimsby Louth LN11 0UU	Robert Michael Brader Manor Farm Little Grimsby Louth LN11 0UN (in respect of rights granted by a Transfer dated 1 July 2013)  Unknown (in respect of rights granted by a Conveyance dated 6 December 1989)  Unknown (in respect of rights reserved by a Conveyance dated 6 April 1978)  Unknown (in respect of rights granted by a Deed dated 21 December 2005)
24	24/5	Temporary possession and use of approximately 182 square metres of verge,	Janet Mary Wallis Willdamere Little Grimsby	None	Lincolnshire County Council County Offices	None



Plans	Plot Ref	<b>Description of Land</b>		Category 1		Category 2
Sheet No.			Owners	Lessees or Tenants	Occupiers	
		hedgerow and drain (west of Brackenborough Road, Little Grimsby)	Louth LN11 0UU (in respect of subsoil)  John Leslie Wallis Willdamere Little Grimsby Louth LN11 0UU (in respect of subsoil)  Lincolnshire County Council County Offices Newland Lincoln LN1 1YL (as highway authority)  Margaret Anne Brader Manor Farm Little Grimsby Louth LN11 0UU (in respect of subsoil)		Newland Lincoln LN1 1YL (as highway authority)	
24	24/6	Temporary possession and use of approximately 368 square metres of agricultural land and hedgerow (west of Brackenborough Road, Little Grimsby)	Paul Joseph Bennett Brackenborough Hall Brackenborough Louth LN11 0NS (trading as C.R.H. Bennett & Co.)	None	Paul Joseph Bennett Brackenborough Hall Brackenborough Louth LN11 ONS (trading as C.R.H. Bennett & Co.)	None



Plans	Plot Ref	Description of Land		Category 1		Category 2
Sheet No.			Owners	Lessees or Tenants	Occupiers	
24	24/7	Temporary possession and use of approximately 71 square metres of verge and hedgerow (west of Brackenborough Road, Little Grimsby)	Lincolnshire County Council County Offices Newland Lincoln LN1 1YL (as highway authority)  Paul Joseph Bennett Brackenborough Hall Brackenborough Louth LN11 0NS (trading as C.R.H. Bennett & Co.) (in respect of subsoil)	None	Lincolnshire County Council County Offices Newland Lincoln LN1 1YL (as highway authority)	None
24	24/8	Permanent acquisition of subsurface in approximately 57523 square metres of agricultural land and hedgerow (west of Brackenborough Road, Little Grimsby)	Paul Joseph Bennett Brackenborough Hall Brackenborough Louth LN11 0NS (trading as C.R.H. Bennett & Co.)	None	Paul Joseph Bennett Brackenborough Hall Brackenborough Louth LN11 0NS (trading as C.R.H. Bennett & Co.)	None
24	24/9	Permanent acquisition of subsurface in approximately 1303 square metres of public road (Brackenborough Road) and verge (Little Grimsby)	Lincolnshire County Council County Offices Newland Lincoln LN1 1YL (as highway authority)	None	Lincolnshire County Council County Offices Newland Lincoln LN1 1YL (as highway authority)	Northern Powergrid Limite Lloyds Court 78 Grey Street Newcastle upon Tyne NE1 6AF (in respect of apparatus)



Plans	Plot Ref	Description of Land		Category 1		Category 2
Sheet No.			Owners	Lessees or Tenants	Occupiers	,
			Mark Stewart Pridgeon Northfield Farm Fanthorpe Lane Louth LN11 0SU (trading as Little Beck Farm) (in respect of subsoil to half width)  Paul Joseph Bennett Brackenborough Hall Brackenborough Louth LN11 0NS (trading as C.R.H. Bennett & Co.) (in respect of subsoil to half width)			
24	24/10	Permanent acquisition of subsurface in approximately 34840 square metres of agricultural land, hedgerow and drains (south of Brackenborough Road, Little Grimsby)	Mark Stewart Pridgeon Northfield Farm Fanthorpe Lane Louth LN11 0SU (trading as Little Beck Farm)	None	Mark Stewart Pridgeon Northfield Farm Fanthorpe Lane Louth LN11 0SU (trading as Little Beck Farm)	Lloyds Bank plc 25 Gresham Street London EC2V 7HN (as Mortgagee for Mark Stewart Pridgeon) (in respect of land at Westfield Road, Yarburgh, Louth)



Plans	Plot Ref	<b>Description of Land</b>		Category 1		Category 2
Sheet No.			Owners	Lessees or Tenants	Occupiers	o ,
24	24/11	Permanent acquisition of subsurface in approximately 24049 square metres of agricultural land, access track, drain and hedgerow (south of Brackenborough Road, Little Grimsby)	Mark Stewart Pridgeon Northfield Farm Fanthorpe Lane Louth LN11 0SU (trading as Little Beck Farm)	None	Mark Stewart Pridgeon Northfield Farm Fanthorpe Lane Louth LN11 0SU (trading as Little Beck Farm)	Lloyds Bank plc 25 Gresham Street London EC2V 7HN (as Mortgagee for Mark Stewart Pridgeon) (in respect of land at Westfield road, Yarburgh, Louth) Unknown (in respect of rights granted by a Transfer dated 19 July 2019)
25	25/1	Permanent acquisition of subsurface in approximately 5137 square metres of agricultural land and hedgerow (north west of Alvingham Road, Alvingham)	Mark Stewart Pridgeon Northfield Farm Fanthorpe Lane Louth LN11 0SU (trading as Little Beck Farm)	None	Mark Stewart Pridgeon Northfield Farm Fanthorpe Lane Louth LN11 0SU (trading as Little Beck Farm)	Lloyds Bank plc 25 Gresham Street London EC2V 7HN (as Mortgagee for Mark Stewart Pridgeon) (in respect of land at Westfield road, Yarburgh, Louth) Unknown (in respect of rights granted by a Transfer dated 19 July 2019)



Plans	Plot Ref	<b>Description of Land</b>		Category 1		Category 2
Sheet No.			Owners	Lessees or Tenants	Occupiers	
25	25/2	Permanent acquisition of subsurface in approximately 2413 square metres of agricultural land and hedgerow (north west of Alvingham Road, Alvingham)	Mark Stewart Pridgeon Northfield Farm Fanthorpe Lane Louth LN11 0SU (trading as Little Beck Farm)	None	Mark Stewart Pridgeon Northfield Farm Fanthorpe Lane Louth LN11 0SU (trading as Little Beck Farm)	Lloyds Bank plc 25 Gresham Street London EC2V 7HN (as Mortgagee for Mark Stewart Pridgeon) (in respect of land at Westfield road, Yarburgh, Louth) Unknown (in respect of rights granted by a Transfer dated 19 July 2019)
25	25/3	Permanent acquisition of subsurface in approximately 320 square metres of agricultural land, access track and hedgerow (north west of Alvingham Road, Alvingham)	John Harold Pridgeon River Farm Keddington Corner Louth LN11 7DX (trading as JH & JF Pridgeon)	None	John Harold Pridgeon River Farm Keddington Corner Louth LN11 7DX (trading as JH & JF Pridgeon)	None
25	25/4	Permanent acquisition of subsurface in approximately 52002 square metres of agricultural land, access track, hedgerow and drain (north west of Alvingham Road, Alvingham)	John Harold Pridgeon River Farm Keddington Corner Louth LN11 7DX (trading as JH & JF Pridgeon)	None	John Harold Pridgeon River Farm Keddington Corner Louth LN11 7DX (trading as JH & JF Pridgeon)	Northern Powergrid Limited Lloyds Court 78 Grey Street Newcastle upon Tyne NE1 6AF (in respect of apparatus)



Plans	Plot Ref	Description of Land		Category 1		Category 2
Sheet No.			Owners	Lessees or Tenants	Occupiers	
25	25/5	Permanent acquisition of subsurface in approximately 68 square metres of drain and hedgerow (north west of Alvingham Road, Alvingham)	John Harold Pridgeon River Farm Keddington Corner Louth LN11 7DX (trading as JH & JF Pridgeon) (as riparian owner up to half width)  Thomas Stuart Shucksmith High Street House High Street Alvingham Louth LN11 0QA (as riparian owner up to half width)	None	John Harold Pridgeon River Farm Keddington Corner Louth LN11 7DX (trading as JH & JF Pridgeon) (as riparian owner up to half width)  Thomas Stuart Shucksmith High Street House High Street Alvingham Louth LN11 0QA (as riparian owner up to half width)	None
25	25/6	Permanent acquisition of subsurface in approximately 1689 square metres of agricultural land, access track and hedgerow (north west of Alvingham Road, Alvingham)	John Harold Pridgeon River Farm Keddington Corner Louth LN11 7DX (trading as JH & JF Pridgeon)	None	John Harold Pridgeon River Farm Keddington Corner Louth LN11 7DX (trading as JH & JF Pridgeon)	Barclays Security Trustee Limited 1 Churchill Place London E14 5HP (as Mortgagee for John Harold Pridgeon) (in respect of land at Keddington) Unknown



Plans	Plot Ref	<b>Description of Land</b>		Category 1		Category 2
Sheet No.			Owners	Lessees or Tenants	Occupiers	
						(in respect of rights contained in a Transfer dated 23 September 1994)
25	25/7	Permanent acquisition of subsurface in approximately 85797 square metres of agricultural land, hedgerows and drain (north of Alvingham Road, Alvingham)	Thomas Stuart Shucksmith High Street House High Street Alvingham Louth LN11 0QA	None	Thomas Stuart Shucksmith High Street House High Street Alvingham Louth LN11 0QA	National Gas Transmission plc National Grid House Warwick Technology Park Gallows Hill Warwick CV34 6DA (in respect of rights granted by Deeds dated 16 February 1973 and 26 June 1973)
25	25/8	Permanent rights and temporary use of approximately 16578 square metres of public road (Alvingham Road) verges and drain (Alvingham)	John Harold Pridgeon River Farm Keddington Corner Louth LN11 7DX (in respect of subsoil to half width)  Lincolnshire County Council County Offices Newland Lincoln LN1 1YL (as highway authority)	None	Lincolnshire County Council County Offices Newland Lincoln LN1 1YL (as highway authority)	Northern Powergrid Limited Lloyds Court 78 Grey Street Newcastle upon Tyne NE1 6AF (in respect of apparatus)



Plans	Plot Ref	f Description of Land	Category 1			Category 2
Sheet No.			Owners	Lessees or Tenants	Occupiers	
			Patricia Mary Sharpley Boswell House Boswell Louth LN11 0SG (in respect of subsoil to half width)  Roger Frank Henry Sharpley Boswell House Boswell Louth LN11 0SG (in respect of subsoil to half width)  Rowe Agricultural Limited 22 Mount Ephraim Tunbridge Wells TN4 8AS (in respect of subsoil to half width)			
			Thomas Stuart Shucksmith High Street House High Street Alvingham			



Plans	Plot Ref	Description of Land		Category 1		Category 2
Sheet No.			Owners	Lessees or Tenants	Occupiers	
			(in respect of subsoil to half width)			
25	25/9	Permanent rights and temporary use of approximately 2527 square metres of public road (Alvingham Road) and verges (Alvingham)	Lincolnshire County Council County Offices Newland Lincoln LN1 1YL (as highway authority)  Thomas Stuart Shucksmith High Street House High Street Alvingham Louth LN11 0QA (in respect of subsoil)	None	Lincolnshire County Council County Offices Newland Lincoln LN1 1YL (as highway authority)	None
25	25/10	Permanent acquisition of approximately 5620 square metres of agricultural land (north of Alvingham Road, Alvingham)	Thomas Stuart Shucksmith High Street House High Street Alvingham Louth LN11 0QA	None	Thomas Stuart Shucksmith High Street House High Street Alvingham Louth LN11 0QA	None
26	26/1	Permanent rights and temporary use of approximately 616 square metres of public road (Alvingham Road) and	Lincolnshire County Council County Offices Newland Lincoln	None	Lincolnshire County Council County Offices Newland Lincoln	None



Plans	Plot Ref	<b>Description of Land</b>		Category 1		Category 2
Sheet No.			Owners	Lessees or Tenants	Occupiers	
		verges (North Cockerington)	LN1 1YL (as highway authority)  Thomas Stuart Shucksmith High Street House High Street Alvingham Louth LN11 0QA (in respect of subsoil)		LN1 1YL (as highway authority)	
26	26/2	Permanent acquisition of approximately 8955 square metres of agricultural land and hedgerow (north of Alvingham Road, North Cockerington)	Thomas Stuart Shucksmith High Street House High Street Alvingham Louth LN11 0QA	None	Thomas Stuart Shucksmith High Street House High Street Alvingham Louth LN11 0QA	None
26	26/3	Permanent acquisition of approximately 455 square metres of verge and hedgerow (north of Alvingham Road, North Cockerington)	Lincolnshire County Council County Offices Newland Lincoln LN1 1YL (as highway authority) Thomas Stuart Shucksmith High Street House High Street Alvingham	None	Lincolnshire County Council County Offices Newland Lincoln LN1 1YL (as highway authority)	None



Plans	Plot Ref	Description of Land		Category 1		Category 2
Sheet No.			Owners	Lessees or Tenants	Occupiers	
			Louth LN11 0QA (in respect of subsoil)			
26	26/4	Permanent acquisition of subsurface in approximately 877 square metres of public road (Alvingham Road) and verge (North Cockerington)	Lincolnshire County Council County Offices Newland Lincoln LN1 1YL (as highway authority)  Thomas Stuart Shucksmith High Street House High Street Alvingham Louth LN11 0QA (in respect of subsoil)	None	Lincolnshire County Council County Offices Newland Lincoln LN1 1YL (as highway authority)	None
26	26/5	Permanent acquisition of subsurface in approximately 9801 square metres of agricultural land and hedgerow (south of Alvingham Road, North Cockerington)	Thomas Stuart Shucksmith High Street House High Street Alvingham Louth LN11 0QA	None	Thomas Stuart Shucksmith High Street House High Street Alvingham Louth LN11 0QA	National Gas Transmission plc National Grid House Warwick Technology Park Gallows Hill Warwick CV34 6DA (in respect of rights grante by Deeds dated 16 February 1973 and 26 June



Plans	Plot Ref	<b>Description of Land</b>		Category 1		
Sheet No.			Owners	Lessees or Tenants	Occupiers	
26	26/6	Permanent acquisition of subsurface in approximately 29966 square metres of agricultural land and hedgerows (south of Alvingham Road, North Cockerington)	Thomas Stuart Shucksmith High Street House High Street Alvingham Louth LN11 0QA	None	Thomas Stuart Shucksmith High Street House High Street Alvingham Louth LN11 0QA	None
26	26/7	Permanent acquisition of subsurface in approximately 2741 square metres of canal (Louth Navigation) and verge (south of Alvingham Road, North Cockerington)	Anglian Water Services Limited Lancaster House Lancaster Way Ermine Business Park Huntingdon Cambridgeshire PE29 6XU (as riparian owner up to half width)  Thomas Stuart Shucksmith High Street House High Street Alvingham Louth LN11 0QA (as riparian owner up to half width)	None	Environment Agency Horizon House Deanery Road Bristol BS1 5AH (in respect of Louth Navigation canal)	None
26	26/8	Permanent acquisition of subsurface in approximately 5864 square	Anglian Water Services Limited Lancaster House	None	Anglian Water Services Limited Lancaster House	None



Plans	Plot Ref	<b>Description of Land</b>		Category 1		Category 2
Sheet No.			Owners	Lessees or Tenants	Occupiers	
		metres of agricultural land, public footpath (No.343/4) and hedgerow (south of Alvingham Road, North Cockerington)	Lancaster Way Ermine Business Park Huntingdon Cambridgeshire PE29 6XU		Lancaster Way Ermine Business Park Huntingdon Cambridgeshire PE29 6XU  Lincolnshire County Council County Offices Newland Lincoln LN1 1YL (in respect of public footpath No.343/4)	
26	26/9	Permanent acquisition of subsurface in approximately 23341 square metres of agricultural land, public footpath (No.343/4) and hedgerow (south of Alvingham Road, North Cockerington)	Anglian Water Services Limited Lancaster House Lancaster Way Ermine Business Park Huntingdon Cambridgeshire PE29 6XU	Richard Christopher Parker Manor Farm Church Lane Alvingham Louth LN11 0PY	Lincolnshire County Council County Offices Newland Lincoln LN1 1YL (in respect of public footpath No.343/4)  Richard Christopher Parker Manor Farm Church Lane Alvingham Louth LN11 0PY	None



Plans	Plot Ref	<b>Description of Land</b>		Category 1		Category 2
Sheet No.			Owners	Lessees or Tenants	Occupiers	
26	26/10	Permanent acquisition of subsurface in approximately 647 square metres of bed and banks of River Ludd (south of Alvingham Road, North Cockerington)	Anglian Water Services Limited Lancaster House Lancaster Way Ermine Business Park Huntingdon Cambridgeshire PE29 6XU (as riparian owner up to half width)  Elizabeth Angela Greetham Guilers Guilers Lane Wymondham NR18 9JX (as riparian owner up to half width)	None	Environment Agency Horizon House Deanery Road Bristol BS1 5AH (in respect of River Ludd)	None
26	26/11	Permanent acquisition of subsurface in approximately 149393 square metres of agricultural land, access track, drain (Green Dike), public bridleway (No.67/1), public footpath (No.68/1) and hedgerow (north of Louth Road, North Cockerington)	Elizabeth Angela Greetham Guilers Guilers Lane Wymondham NR18 9JX	None	J.R. Greenfield Limited Highfield House Louth Road North Cockerington Louth LN11 7DY  Lincolnshire County Council County Offices Newland Lincoln	Anglian Water Services Limited Lancaster House Lancaster Way Ermine Business Park Huntingdon Cambridgeshire PE29 6XU (in respect of rights gran by a Deed dated 12 November 1976)  Northern Powergrid Limi



Plans	Plot Ref	Description of Land	be or each person with		definied in Oction 37 (	
Sheet No.	I lot itel	Description of Land	0	Category 1	0	Category 2
			Owners	Lessees or Tenants	Occupiers	Llaurda Cauret
					LN1 1YL (in respect of public bridleway No.67/1 and public footpath No.68/1)	Lloyds Court 78 Grey Street Newcastle upon Tyne NE1 6AF (in respect of apparatus)  Unknown (in respect of rights reserved by a Conveyance dated 11 October 1993)  Unknown (in respect of right reserved by a Conveyance dated 31 May 1985)  Unknown (in respect of rights granted by a Conveyance dated 7 March 1962)  Unknown (in respect of rights granted by a Conveyance dated 7 March 1962)  Unknown (in respect of rights reserved by a Conveyance dated 6 April 1964)
	00/40		B: 1 101 : 1	N	Bit 101 it 1	N
26	26/12	Permanent acquisition of subsurface in approximately 1051 square metres of agricultural land, drain and verge (north of	Richard Christopher Parker Manor Farm Church Lane Alvingham Louth	None	Richard Christopher Parker Manor Farm Church Lane Alvingham Louth	None



Plans	Plot Ref	<b>Description of Land</b>		Category 1		Category 2
Sheet No.			Owners	Lessees or Tenants	Occupiers	
		Louth Road, North Cockerington)	LN11 0PY		LN11 0PY	
26	26/13	Permanent acquisition of subsurface in approximately 754 square metres of agricultural land, drain, verge and hedgerow (north of Louth Road, North Cockerington)	J.R. Greenfield Limited Highfield House Louth Road North Cockerington Louth LN11 7DY	None	J.R. Greenfield Limited Highfield House Louth Road North Cockerington Louth LN11 7DY	None
26	26/14	Permanent acquisition of subsurface in approximately 5245 square metres of agricultural land and hedgerow (north of Louth Road, North Cockerington)	J. W. Needham Limited Scupholme House Farm Scupholme Louth Lincolnshire LN11 7EJ	None	J. W. Needham Limited Scupholme House Farm Scupholme Louth Lincolnshire LN11 7EJ	National Gas Transmission plc National Grid House Warwick Technology Park Gallows Hill Warwick CV34 6DA (in respect of rights granted by a Deed dated 22 May 1973)
27	27/1	Permanent acquisition of subsurface in approximately 5055 square metres of agricultural land (north of Louth Road, North Cockerington)	J. W. Needham Limited Scupholme House Farm Scupholme Louth Lincolnshire LN11 7EJ	None	J. W. Needham Limited Scupholme House Farm Scupholme Louth Lincolnshire LN11 7EJ	National Gas Transmission plc National Grid House Warwick Technology Park Gallows Hill Warwick CV34 6DA (in respect of rights granted by a Deed dated 22 May 1973)



Plans	Plot Ref	Description of Land		Category 1		Category 2
Sheet No.			Owners	Lessees or Tenants	Occupiers	
27	27/2	Permanent acquisition of subsurface in approximately 4001 square metres of agricultural land and hedgerow (north of Louth Road, North Cockerington)	J. W. Needham Limited Scupholme House Farm Scupholme Louth Lincolnshire LN11 7EJ	None	J. W. Needham Limited Scupholme House Farm Scupholme Louth Lincolnshire LN11 7EJ	National Gas Transmission plc National Grid House Warwick Technology Park Gallows Hill Warwick CV34 6DA (in respect of rights granted by a Deed dated 22 May 1973)
27	27/3	Permanent acquisition of subsurface in approximately 20358 square metres of agricultural land and hedgerow (north of Louth Road, North Cockerington)	Barbara Marion Needham The Hollies South Cockerington Louth Lincolnshire LN11 7EA  Philip Henry Needham The Hollies South Cockerington Louth Lincolnshire LN11 7EA	Christine Margaret Wells The Rookery Louth Road South Somercotes Louth LN11 7BW  Kenneth Alan Wells The Rookery Louth Road South Somercotes Louth LN11 7BW	Christine Margaret Wells The Rookery Louth Road South Somercotes Louth LN11 7BW  Kenneth Alan Wells The Rookery Louth Road South Somercotes Louth LN11 7BW	National Gas Transmission plc National Grid House Warwick Technology Park Gallows Hill Warwick CV34 6DA (in respect of rights granted by a Deed dated 8 February 1973)  Northern Powergrid Limited Lloyds Court 78 Grey Street Newcastle upon Tyne NE1 6AF
				Simon Alan Wells The Rookery Louth Road South Somercotes	Simon Alan Wells The Rookery Louth Road South Somercotes	(in respect of apparatus)



Plans	Plot Ref	<b>Description of Land</b>		Category 1		Category 2
Sheet No.			Owners	Lessees or Tenants	Occupiers	
				Louth LN11 7BW	Louth LN11 7BW	
27	27/4	Permanent acquisition of subsurface in approximately 9897 square metres of agricultural land (north of Louth Road, North Cockerington)	Barbara Marion Needham The Hollies South Cockerington Louth Lincolnshire LN11 7EA  Philip Henry Needham The Hollies South Cockerington Louth Lincolnshire LN11 7EA	Christine Margaret Wells The Rookery Louth Road South Somercotes Louth LN11 7BW  Kenneth Alan Wells The Rookery Louth Road South Somercotes Louth LN11 7BW  Simon Alan Wells The Rookery Louth Road South Somercotes Louth LN11 7BW	Christine Margaret Wells The Rookery Louth Road South Somercotes Louth LN11 7BW  Kenneth Alan Wells The Rookery Louth Road South Somercotes Louth LN11 7BW  Simon Alan Wells The Rookery Louth Road South Somercotes Louth Road South Somercotes Louth Road South Somercotes Louth Road South Somercotes Louth LN11 7BW	National Gas Transmission plc National Grid House Warwick Technology Park Gallows Hill Warwick CV34 6DA (in respect of rights granted by a Deed dated 8 February 1973)
27	27/5	Permanent acquisition of subsurface in approximately 295 square metres of hedgerow and access track (north of Louth Road, North Cockerington)	Barbara Marion Needham The Hollies South Cockerington Louth Lincolnshire LN11 7EA	Christine Margaret Wells The Rookery Louth Road South Somercotes Louth LN11 7BW	Christine Margaret Wells The Rookery Louth Road South Somercotes Louth LN11 7BW	National Gas Transmission plc National Grid House Warwick Technology Park Gallows Hill Warwick CV34 6DA



Plans	Plot Ref	<b>Description of Land</b>		Category 1		Category 2
Sheet No.			Owners	Lessees or Tenants	Occupiers	
			Philip Henry Needham The Hollies South Cockerington Louth Lincolnshire LN11 7EA	Kenneth Alan Wells The Rookery Louth Road South Somercotes Louth LN11 7BW  Simon Alan Wells The Rookery Louth Road South Somercotes Louth LN11 7BW	Kenneth Alan Wells The Rookery Louth Road South Somercotes Louth LN11 7BW  Simon Alan Wells The Rookery Louth Road South Somercotes Louth LN11 7BW	(in respect of rights granted by a Deed dated 8 February 1973)
27	27/6	Permanent acquisition of subsurface in approximately 1497 square metres of public road (Louth Road), verge and hedgerow (North Cockerington)	Barbara Marion Needham The Hollies South Cockerington Louth Lincolnshire LN11 7EA (in respect of subsoil to half width)  Lincolnshire County Council County Offices Newland Lincoln LN1 1YL (as highway authority)  Philip Henry Needham	None	Lincolnshire County Council County Offices Newland Lincoln LN1 1YL (as highway authority)	BT Limited 1 Braham Street London E1 8EE (in respect of apparatus)  Northern Powergrid Limite Lloyds Court 78 Grey Street Newcastle upon Tyne NE1 6AF (in respect of apparatus)



Plans	Plot Ref	Description of Land		Category 1		Category 2
Sheet No.			Owners	Lessees or Tenants	Occupiers	
			The Hollies South Cockerington Louth Lincolnshire LN11 7EA (in respect of subsoil to half width)  R & A Needham Farms Limited Hill House Farm Pedlar Lane South Cockerington Louth Lincolnshire LN11 7EX (trading as R & A Needham Farms Ltd) (in respect of subsoil to half width)			
27	27/7	Permanent acquisition of subsurface in approximately 10201 square metres of agricultural land, access track and hedgerows (south of Louth Road, North Cockerington)	R & A Needham Farms Limited Hill House Farm Pedlar Lane South Cockerington Louth Lincolnshire LN11 7EX (trading as R & A Needham Farms Ltd)	None	R & A Needham Farms Limited Hill House Farm Pedlar Lane South Cockerington Louth Lincolnshire LN11 7EX (trading as R & A Needham Farms Ltd)	None



Plans	Plot Ref	Ref Description of Land		Category 1		Category 2
Sheet No.			Owners	Lessees or Tenants	Occupiers	
27	27/8	Permanent acquisition of subsurface in approximately 1953 square metres of public road (Mill Hill Way), verge, drain and access splay (North Cockerington)	Barbara Marion Needham The Hollies South Cockerington Louth Lincolnshire LN11 7EA (in respect of subsoil to half width)  Lincolnshire County Council County Offices Newland Lincoln LN1 1YL (as highway authority)  Philip Henry Needham The Hollies South Cockerington Louth Lincolnshire LN11 7EA (in respect of subsoil to half width)  R & A Needham Farms Limited Hill House Farm Pedlar Lane South Cockerington Louth	None	Lincolnshire County Council County Offices Newland Lincoln LN1 1YL (as highway authority)	BT Limited 1 Braham Street London E1 8EE (in respect of apparatus)  Northern Powergrid Limite Lloyds Court 78 Grey Street Newcastle upon Tyne NE1 6AF (in respect of apparatus)



Plans	Plot Ref	Description of Land		Category 1		Category 2
Sheet No.			Owners	Lessees or Tenants	Occupiers	
			Lincolnshire LN11 7EX (trading as R & A Needham Farms Ltd) (in respect of subsoil to half width)			
27	27/9	Permanent acquisition of subsurface in approximately 37383 square metres of agricultural land and hedgerow (south of Red Leas Lane, North Cockerington)	Barbara Marion Needham The Hollies South Cockerington Louth Lincolnshire LN11 7EA  Philip Henry Needham The Hollies South Cockerington Louth Lincolnshire LN11 7EA	Christine Margaret Wells The Rookery Louth Road South Somercotes Louth LN11 7BW  Kenneth Alan Wells The Rookery Louth Road South Somercotes Louth LN11 7BW  Simon Alan Wells The Rookery Louth Road South Somercotes Louth LN11 7BW	Christine Margaret Wells The Rookery Louth Road South Somercotes Louth LN11 7BW  Kenneth Alan Wells The Rookery Louth Road South Somercotes Louth LN11 7BW  Simon Alan Wells The Rookery Louth Road South Somercotes Louth LN11 7BW	National Gas Transmission plc National Grid House Warwick Technology Park Gallows Hill Warwick CV34 6DA (in respect of rights granted by a Deed dated 8 February 1973)  Northern Powergrid Limited Lloyds Court 78 Grey Street Newcastle upon Tyne NE1 6AF (in respect of apparatus)
27	27/10	Permanent acquisition of subsurface in approximately 17140 square metres of	Barbara Marion Needham The Hollies South Cockerington	Christine Margaret Wells The Rookery Louth Road	Christine Margaret Wells The Rookery Louth Road	None



Plans	Plot Ref	<b>Description of Land</b>		Category 1		Category 2
Sheet No.			Owners	Lessees or Tenants	Occupiers	
		agricultural land and hedgerow (south of Red Leas Lane, North Cockerington)	Louth Lincolnshire LN11 7EA  Philip Henry Needham The Hollies South Cockerington Louth Lincolnshire LN11 7EA	South Somercotes Louth LN11 7BW  Kenneth Alan Wells The Rookery Louth Road South Somercotes Louth LN11 7BW  Simon Alan Wells	South Somercotes Louth LN11 7BW  Kenneth Alan Wells The Rookery Louth Road South Somercotes Louth LN11 7BW  Simon Alan Wells	
				The Rookery Louth Road South Somercotes Louth LN11 7BW	The Rookery Louth Road South Somercotes Louth LN11 7BW	
27	27/11	Permanent acquisition of subsurface in approximately 25289 square metres of agricultural land, drain and hedgerow (south of Red Leas Lane, North Cockerington)	David Laughton The Cedars Back Lane North Cockerington Louth LN11 7EW (trading as C. Laughton & Sons)	None	David Laughton The Cedars Back Lane North Cockerington Louth LN11 7EW (trading as C. Laughton & Sons)	None
			John Wilfred Laughton Field House Grange Lane North Cockerington Louth Lincolnshire		John Wilfred Laughton Field House Grange Lane North Cockerington Louth Lincolnshire	



Plans	Plot Ref	<b>Description of Land</b>		Category 1		Category 2
Sheet No.			Owners	Lessees or Tenants	Occupiers	
			LN11 7EN (trading as C. Laughton & Sons)		LN11 7EN (trading as C. Laughton & Sons)	
27	27/12	Permanent acquisition of subsurface in approximately 27090 square metres of agricultural land and hedgerow (south of Red Leas Lane, North Cockerington)	Barbara Marion Needham The Hollies South Cockerington Louth Lincolnshire LN11 7EA  Philip Henry Needham The Hollies South Cockerington Louth Lincolnshire LN11 7EA	Christine Margaret Wells The Rookery Louth Road South Somercotes Louth LN11 7BW  Kenneth Alan Wells The Rookery Louth Road South Somercotes Louth LN11 7BW  Simon Alan Wells The Rookery Louth Road South Somercotes Louth LN11 7BW	Christine Margaret Wells The Rookery Louth Road South Somercotes Louth LN11 7BW  Kenneth Alan Wells The Rookery Louth Road South Somercotes Louth LN11 7BW  Simon Alan Wells The Rookery Louth Road South Somercotes Louth LN11 7BW	National Gas Transmission plc National Grid House Warwick Technology Park Gallows Hill Warwick CV34 6DA (in respect of rights granted by a Deed dated 8 February 1973)
27	27/13	Permanent acquisition of subsurface in approximately 1159 square metres of agricultural land and hedgerow (south of	Lincoln Diocesan Trust and Board of Finance Limited Edward King House Minster Yard Lincoln	Charles Edward Nicholson Grove Farm Grimoldby Louth Lincolnshire	Charles Edward Nicholson Grove Farm Grimoldby Louth Lincolnshire	None



Plans	Plot Ref	<b>Description of Land</b>		Category 1		Category 2
Sheet No.			Owners	<b>Lessees or Tenants</b>	Occupiers	
		Red Leas Lane, North Cockerington)	LN2 1PU	LN11 9QD  Jake Nicholson Grove Farm Grimoldby Louth Lincolnshire LN11 8HE  Robert James Nicholson Grove Farm Grimoldby Louth Lincolnshire LN11 8HE	LN11 9QD  Jake Nicholson Grove Farm Grimoldby Louth Lincolnshire LN11 8HE  Robert James Nicholson Grove Farm Grimoldby Louth Lincolnshire LN11 8HE	
28	28/1	Permanent acquisition of subsurface in approximately 1254 square metres of agricultural land, drain and hedgerow (south of Red Leas Lane, South Cockerington)	Barbara Marion Needham The Hollies South Cockerington Louth Lincolnshire LN11 7EA  Philip Henry Needham The Hollies South Cockerington Louth Lincolnshire LN11 7EA	Christine Margaret Wells The Rookery Louth Road South Somercotes Louth LN11 7BW  Kenneth Alan Wells The Rookery Louth Road South Somercotes Louth LN11 7BW  Simon Alan Wells	Christine Margaret Wells The Rookery Louth Road South Somercotes Louth LN11 7BW  Kenneth Alan Wells The Rookery Louth Road South Somercotes Louth LN11 7BW  Simon Alan Wells	National Gas Transmission plc National Grid House Warwick Technology Park Gallows Hill Warwick CV34 6DA (in respect of rights granted by a Deed dated 8 February 1973)



Plans	Plot Ref	ot Ref Description of Land		Category 1		Category 2
Sheet No.			Owners	Lessees or Tenants	Occupiers	
				The Rookery Louth Road South Somercotes Louth LN11 7BW	The Rookery Louth Road South Somercotes Louth LN11 7BW	
28	28/2	Permanent acquisition of subsurface in approximately 9385 square metres of agricultural land, drain and hedgerow (south of Red Leas Lane, South Cockerington)	Lincoln Diocesan Trust and Board of Finance Limited Edward King House Minster Yard Lincoln LN2 1PU	Charles Edward Nicholson Grove Farm Grimoldby Louth Lincolnshire LN11 9QD  Jake Nicholson Grove Farm Grimoldby Louth Lincolnshire LN11 8HE  Robert James Nicholson Grove Farm Grimoldby Louth Lincolnshire LN11 8HE	Charles Edward Nicholson Grove Farm Grimoldby Louth Lincolnshire LN11 9QD  Jake Nicholson Grove Farm Grimoldby Louth Lincolnshire LN11 8HE  Robert James Nicholson Grove Farm Grimoldby Louth Lincolnshire LN11 8HE	None
28	28/3	Permanent acquisition of subsurface in approximately 22023 square metres of	Lincoln Diocesan Trust and Board of Finance Limited Edward King House	Charles Edward Nicholson Grove Farm Grimoldby	Charles Edward Nicholson Grove Farm Grimoldby	None



Plans	Plot Ref	<b>Description of Land</b>		Category 1		Category 2
Sheet No.			Owners	Lessees or Tenants	Occupiers	
		agricultural land and hedgerow (south of Red Leas Lane, South Cockerington)	Minster Yard Lincoln LN2 1PU	Louth Lincolnshire LN11 9QD  Jake Nicholson Grove Farm Grimoldby Louth Lincolnshire LN11 8HE  Robert James Nicholson Grove Farm Grimoldby Louth Lincolnshire LN11 8HE	Louth Lincolnshire LN11 9QD  Jake Nicholson Grove Farm Grimoldby Louth Lincolnshire LN11 8HE  Robert James Nicholson Grove Farm Grimoldby Louth Lincolnshire LN11 8HE	
28	28/4	Permanent acquisition of subsurface in approximately 16036 square metres of agricultural land and hedgerow (south of Red Leas Lane, South Cockerington)	J. W. Needham Limited Scupholme House Farm Scupholme Louth Lincolnshire LN11 7EJ	None	J. W. Needham Limited Scupholme House Farm Scupholme Louth Lincolnshire LN11 7EJ	Northern Powergrid Limited Lloyds Court 78 Grey Street Newcastle upon Tyne NE1 6AF (in respect of apparatus)
28	28/5	Permanent acquisition of subsurface in approximately 16835 square metres of agricultural land and hedgerow (south of Red	Betty Needham c/o Andrew Teanby Scupholme House Farm Scupholme Louth	Andrew Teanby Scupholme House Farm Scupholme Louth Lincolnshire	Andrew Teanby Scupholme House Farm Scupholme Louth Lincolnshire	Northern Powergrid Limited Lloyds Court 78 Grey Street Newcastle upon Tyne NE1 6AF (in respect of apparatus)



Plans	Plot Ref	nes and addresses for service Description of Land	se of each person with		defined in Section 57 (	
Sheet No.	1 lot itel	Docomption of Land	Owners	Category 1  Lessees or Tenants	Occupiers	Category 2
		Leas Lane, South Cockerington)	Lincolnshire LN11 7EJ (trading as J.W. Needham & Co.)  Peter Alfred Teanby c/o Andrew Teanby Scupholme House Farm Scupholme Louth Lincolnshire LN11 7EJ (trading as J.W. Needham & Co)	LN11 7EJ (trading as J.W. Needham & Co.)	LN11 7EJ (trading as J.W. Needham & Co.)  Betty Needham c/o Andrew Teanby Scupholme House Farm Scupholme Louth Lincolnshire LN11 7EJ (trading as J.W. Needham & Co.)  Peter Alfred Teanby c/o Andrew Teanby Scupholme House Farm Scupholme House Farm Scupholme Louth Lincolnshire LN11 7EJ (trading as J.W. Needham & Co.)	
28	28/6	Permanent acquisition of subsurface in approximately 1424 square metres of public road (Red Leas Lane), drain and verge (South Cockerington)	Betty Needham c/o Andrew Teanby Scupholme House Farm Scupholme Louth Lincolnshire	None	Lincolnshire County Council County Offices Newland Lincoln LN1 1YL (as highway authority)	BT Limited 1 Braham Street London E1 8EE (in respect of apparatus)



Plans	Plot Ref	<b>Description of Land</b>		Category 1		Category 2
Sheet No.			Owners	Lessees or Tenants	Occupiers	
			LN11 7EJ			
			(in respect of subsoil			
			to half width)			
			Lincolnshire County			
			Council			
			County Offices			
			Newland			
			Lincoln			
			LN1 1YL			
			(as highway authority)			
			Peter Alfred Teanby			
			c/o Andrew Teanby			
			Scupholme House			
			Farm			
			Scupholme			
			Louth			
			Lincolnshire			
			LN11 7EJ			
			(in respect of subsoil			
			to half width)			
			R & A Needham			
			Farms Limited			
			Hill House Farm			
			Pedlar Lane			
			South Cockerington			
			Louth			
			Lincolnshire			
			LN11 7EX			
			(in respect of subsoil			
			to half width)			



Plans	Plot Ref	<b>Description of Land</b>		Category 1		Category 2
Sheet No.			Owners	Lessees or Tenants	Occupiers	
28	28/7	Temporary possession and use of approximately 167 square metres of agricultural land and verge (south of Red Leas Lane, South Cockerington)	Betty Needham c/o Andrew Teanby Scupholme House Farm Scupholme Louth Lincolnshire LN11 7EJ (trading as J.W. Needham & Co.)  Peter Alfred Teanby c/o Andrew Teanby Scupholme House Farm Scupholme Louth Lincolnshire LN11 7EJ (trading as J.W. Needham & Co)	Andrew Teanby Scupholme House Farm Scupholme Louth Lincolnshire LN11 7EJ (trading as J.W. Needham & Co.)	Andrew Teanby Scupholme House Farm Scupholme Louth Lincolnshire LN11 7EJ (trading as J.W. Needham & Co.)  Betty Needham c/o Andrew Teanby Scupholme House Farm Scupholme Louth Lincolnshire LN11 7EJ (trading as J.W. Needham & Co.)  Peter Alfred Teanby c/o Andrew Teanby Scupholme House Farm Scupholme Louth Lincolnshire LN11 7EJ (trading as J.W. Needham & Co.)	None



Plans	Plot Ref	nes and addresses for service Description of Land		Category 1		Category 2
Sheet No.			Owners	Lessees or Tenants	Occupiers	
28	28/8	Permanent acquisition of subsurface in approximately 11659 square metres of agricultural land, drain (Harrowsea Drain), verge and hedgerow (north of Red Leas Lane, South Cockerington)	R & A Needham Farms Limited Hill House Farm Pedlar Lane South Cockerington Louth Lincolnshire LN11 7EX (trading as R & A Needham Farms Ltd)	None	Lindsey Marsh Internal Drainage Board Wellington House Manby Park Manby Louth LN11 8UU (in respect of drain)  R & A Needham Farms Limited Hill House Farm Pedlar Lane South Cockerington Louth Lincolnshire LN11 7EX (trading as R & A Needham Farms Ltd)	None
28	28/9	Temporary possession and use of approximately 323 square metres of public road (Red Leas Lane), drain (Harrowsea Drain) and verge (South Cockerington)	Betty Needham c/o Andrew Teanby Scupholme House Farm Scupholme Louth Lincolnshire LN11 7EJ (in respect of subsoil to half width)	None	Lincolnshire County Council County Offices Newland Lincoln LN1 1YL (as highway authority)  Lindsey Marsh Internal Drainage Board Wellington House	BT Limited 1 Braham Street London E1 8EE (in respect of apparatus)



Plans	Plot Ref	<b>Description of Land</b>		Category 1		Category 2
Sheet No.			Owners	Lessees or Tenants	Occupiers	
			Lincoln Diocesan		Manby Park	
			Trust and Board of Finance Limited		Manby Louth	
			Edward King House		LN11 8UU	
			Minster Yard		(in respect of drain)	
			Lincoln			
			LN2 1PU			
			(in respect of subsoil			
			to half width)			
			Lincolnshire County			
			Council			
			County Offices			
			Newland Lincoln			
			LN1 1YL			
			(as highway authority)			
			Peter Alfred Teanby			
			c/o Andrew Teanby			
			Scupholme House Farm			
			Scupholme			
			Louth			
			Lincolnshire			
			LN11 7EJ			
			(in respect of subsoil to half width)			
			to rian width)			
			R & A Needham			
			Farms Limited			
			Hill House Farm			
			Pedlar Lane		1	



Plans	Plot Ref	Description of Land		Category 1		Category 2
Sheet No.			Owners	Lessees or Tenants	Occupiers	
			South Cockerington Louth Lincolnshire LN11 7EX (in respect of subsoil to half width)			
28	28/10	Temporary possession and use of approximately 225 square metres of agricultural land, drain (Harrowsea Drain) and verge (north east of Red Leas Lane, South Cockerington)	R & A Needham Farms Limited Hill House Farm Pedlar Lane South Cockerington Louth Lincolnshire LN11 7EX (trading as R & A Needham Farms Ltd)	None	Lindsey Marsh Internal Drainage Board Wellington House Manby Park Manby Louth LN11 8UU (in respect of drain)  R & A Needham Farms Limited Hill House Farm Pedlar Lane South Cockerington Louth Lincolnshire LN11 7EX (trading as R & A Needham Farms Ltd)	None
28	28/11	Temporary possession and use of approximately 341 square metres of	Trust and Board of Finance Limited	Charles Edward Nicholson Grove Farm	Charles Edward Nicholson Grove Farm	None
		agricultural land and hedgerow (north east of	Edward King House Minster Yard	Grimoldby Louth	Grimoldby Louth	



Plans	Plot Ref	<b>Description of Land</b>		Category 1		Category 2
Sheet No.			Owners	Lessees or Tenants	Occupiers	
		Red Leas Lane, South Cockerington)	Lincoln LN2 1PU	Lincolnshire LN11 9QD	Lincolnshire LN11 9QD	
				Jake Nicholson Grove Farm Grimoldby Louth Lincolnshire LN11 8HE	Jake Nicholson Grove Farm Grimoldby Louth Lincolnshire LN11 8HE	
				Robert James Nicholson Grove Farm Grimoldby Louth Lincolnshire LN11 8HE	Robert James Nicholson Grove Farm Grimoldby Louth Lincolnshire LN11 8HE	
28	28/12	Permanent acquisition of subsurface in approximately 18 square metres of hedgerow and drain (north of Red Leas Lane, South Cockerington)	Nicolas James Denby Stain Hill Farm Stain Lane Withern Alford LN13 0PF (trading as T J Denby & Son)	None	Nicolas James Denby Stain Hill Farm Stain Lane Withern Alford LN13 0PF (trading as T J Denby & Son)	None
28	28/13	Permanent acquisition of subsurface in approximately 44230 square metres of agricultural land, drain and verge (north east of Red	Lincoln Diocesan Trust and Board of Finance Limited Edward King House Minster Yard Lincoln	Charles Edward Nicholson Grove Farm Grimoldby Louth Lincolnshire	Charles Edward Nicholson Grove Farm Grimoldby Louth Lincolnshire	None



Plans	Plot Ref	Description of Land		Category 1		Category 2
Sheet No.			Owners	Lessees or Tenants	Occupiers	
		Leas Lane, South Cockerington)	LN2 1PU	LN11 9QD  Jake Nicholson Grove Farm Grimoldby Louth Lincolnshire LN11 8HE  Robert James Nicholson Grove Farm Grimoldby Louth Lincolnshire LN11 8HE	LN11 9QD  Jake Nicholson Grove Farm Grimoldby Louth Lincolnshire LN11 8HE  Robert James Nicholson Grove Farm Grimoldby Louth Lincolnshire LN11 8HE	
28	28/14	Permanent acquisition of subsurface in approximately 3561 square metres of agricultural land, access splay and hedgerow (north of Marsh Lane, South Cockerington)	Lincoln Diocesan Trust and Board of Finance Limited Edward King House Minster Yard Lincoln LN2 1PU	Charles Edward Nicholson Grove Farm Grimoldby Louth Lincolnshire LN11 9QD  Jake Nicholson Grove Farm Grimoldby Louth Lincolnshire LN11 8HE	Charles Edward Nicholson Grove Farm Grimoldby Louth Lincolnshire LN11 9QD  Jake Nicholson Grove Farm Grimoldby Louth Lincolnshire LN11 8HE	None



Plans	Plot Ref	<b>Description of Land</b>		Category 1		Category 2
Sheet No.			Owners	Lessees or Tenants	Occupiers	
				Robert James Nicholson Grove Farm Grimoldby Louth Lincolnshire LN11 8HE	Robert James Nicholson Grove Farm Grimoldby Louth Lincolnshire LN11 8HE	
28	28/15	Permanent acquisition of subsurface in approximately 2270 square metres of public road (Marsh Lane), verge and hedgerow (South Cockerington)	Lincoln Diocesan Trust and Board of Finance Limited Edward King House Minster Yard Lincoln LN2 1PU (in respect of subsoil)  Lincolnshire County Council County Offices Newland Lincoln LN1 1YL (as highway authority)	None	Lincolnshire County Council County Offices Newland Lincoln LN1 1YL (as highway authority)	BT Limited 1 Braham Street London E1 8EE (in respect of apparatus)  Northern Powergrid Limited Lloyds Court 78 Grey Street Newcastle upon Tyne NE1 6AF (in respect of apparatus)
28	28/16	Permanent acquisition of subsurface in approximately 28451 square metres of agricultural land and drain (south of Marsh Lane, South Cockerington)	Lincoln Diocesan Trust and Board of Finance Limited Edward King House Minster Yard Lincoln LN2 1PU	Charles Edward Nicholson Grove Farm Grimoldby Louth Lincolnshire LN11 9QD	Charles Edward Nicholson Grove Farm Grimoldby Louth Lincolnshire LN11 9QD	Northern Powergrid Limited Lloyds Court 78 Grey Street Newcastle upon Tyne NE1 6AF (in respect of apparatus)



Plans	Plot Ref	<b>Description of Land</b>		Category 1		Category 2
Sheet No.			Owners	Lessees or Tenants	Occupiers	
				Jake Nicholson Grove Farm Grimoldby Louth Lincolnshire LN11 8HE  Robert James Nicholson Grove Farm Grimoldby Louth Lincolnshire LN11 8HE	Jake Nicholson Grove Farm Grimoldby Louth Lincolnshire LN11 8HE  Robert James Nicholson Grove Farm Grimoldby Louth Lincolnshire LN11 8HE	
28	28/17	Permanent acquisition of subsurface in approximately 13725 square metres of agricultural land and drain (south of Marsh Lane, South Cockerington)	Nicolas James Denby Stain Hill Farm Stain Lane Withern Alford LN13 0PF (trading as T J Denby & Son)	None	Nicolas James Denby Stain Hill Farm Stain Lane Withern Alford LN13 0PF (trading as T J Denby & Son)	None
29	29/1	Permanent acquisition of subsurface in approximately 9964 square metres of agricultural land and verge (west of Pick Hill Lane, Grimoldby)	Nicolas James Denby Stain Hill Farm Stain Lane Withern Alford LN13 0PF (trading as T J Denby & Son)	None	Nicolas James Denby Stain Hill Farm Stain Lane Withern Alford LN13 0PF (trading as T J Denby & Son)	None



Plans	Plot Ref	nes and addresses for service Description of Land	be of each person with		defined in Section 57 (	
Sheet No.	1 lot ito	Doosniphon of Land	Owners	Category 1 Lessees or Tenants	Occupiers	Category 2
29	29/2	Permanent acquisition of subsurface in approximately 175 square metres of drain (Grayfleet drain) (west of Pick Hill Lane, Grimoldby)	Nicolas James Denby Stain Hill Farm Stain Lane Withern Alford LN13 0PF (trading as T J Denby & Son) (as riparian owner)	None	Nicolas James Denby Stain Hill Farm Stain Lane Withern Alford LN13 0PF (trading as T J Denby & Son) (as riparian owner) Environment Agency Horizon House Deanery Road Bristol BS1 5AH (in respect of drain)	None
29	29/3	Temporary possession and use of approximately 508 square metres of agricultural land, drain and verge (west of Pick Hill Lane, Grimoldby)	Nicolas James Denby Stain Hill Farm Stain Lane Withern Alford LN13 0PF (trading as T J Denby & Son)	None	Nicolas James Denby Stain Hill Farm Stain Lane Withern Alford LN13 0PF (trading as T J Denby & Son)	None
29	29/4	Temporary possession and use of approximately 87 square metres of drain (Grayfleet Drain) and verge (west of Pick Hill Lane, Grimoldby)	Nicolas James Denby Stain Hill Farm Stain Lane Withern Alford LN13 0PF	None	Nicolas James Denby Stain Hill Farm Stain Lane Withern Alford LN13 0PF	None



Plans	Plot Ref	Description of Land		Category 1		Category 2
Sheet No.			Owners	Lessees or Tenants	Occupiers	
			(trading as T J Denby & Son) (as riparian owner)		(trading as T J Denby & Son) (as riparian owner) Environment Agency Horizon House Deanery Road Bristol BS1 5AH (in respect of drain)	
29	29/5	Temporary possession and use of approximately 742 square metres of agricultural land and verge (west of Pick Hill Lane, Grimoldby)	Nicolas James Denby Stain Hill Farm Stain Lane Withern Alford LN13 0PF (trading as T J Denby & Son)	None	Nicolas James Denby Stain Hill Farm Stain Lane Withern Alford LN13 0PF (trading as T J Denby & Son)	None
29	29/6	Permanent acquisition of subsurface in approximately 20991 square metres of agricultural land, drain (Grayfleet Drain) and verge (west of Pick Hill Lane, Grimoldby)	Nicolas James Denby Stain Hill Farm Stain Lane Withern Alford LN13 0PF (trading as T J Denby & Son)	None	Nicolas James Denby Stain Hill Farm Stain Lane Withern Alford LN13 0PF (trading as T J Denby & Son)	None
29	29/7	Temporary possession and use of approximately 210 square metres of drain (Grayfleet Drain) and verge	Lincolnshire County Council County Offices Newland	None	Lincolnshire County Council County Offices Newland	None



Plans	Plot Ref	<b>Description of Land</b>		Category 1		Category 2
Sheet No.			Owners	Lessees or Tenants	Occupiers	
		(west of Pick Hill Lane, Grimoldby)	Lincoln LN1 1YL (as highway authority)  Nicolas James Denby Stain Hill Farm Stain Lane Withern Alford LN13 0PF (trading as T J Denby & Son) (in respect of subsoil to half width)		Lincoln LN1 1YL (as highway authority)  Environment Agency Horizon House Deanery Road Bristol BS1 5AH (in respect of drain)	
29	29/8	Permanent acquisition of subsurface in approximately 8695 square metres of agricultural land, drain and hedgerow (north of Pick Hill Lane, Grimoldby)	Nicolas James Denby Stain Hill Farm Stain Lane Withern Alford LN13 0PF (trading as T J Denby & Son)	None	Nicolas James Denby Stain Hill Farm Stain Lane Withern Alford LN13 0PF (trading as T J Denby & Son)	None
29	29/9	Permanent acquisition of subsurface in approximately 2195 square metres of public road (Pick Hill Lane), drain, verges and hedgerow (Grimoldby)	Lincolnshire County Council County Offices Newland Lincoln LN1 1YL (as highway authority)	None	Lincolnshire County Council County Offices Newland Lincoln LN1 1YL (as highway authority)	BT Limited 1 Braham Street London E1 8EE (in respect of apparatus)  Northern Powergrid Limite Lloyds Court 78 Grey Street



Plans	Plot Ref	<b>Description of Land</b>		Category 1		Category 2
Sheet No.			Owners	Lessees or Tenants	Occupiers	
			Matthew Raymond Graves Pickhill Farm Pickhill Lane Grimoldby Louth LN11 8TH (trading as A E Graves & Son Limited) (in respect of subsoil to half width)  Nicolas James Denby Stain Hill Farm Stain Lane Withern Alford LN13 0PF (trading as T J Denby & Son) (in respect of subsoil to half width)			Newcastle upon Tyne NE1 6AF (in respect of apparatus)
29	29/10	Permanent acquisition of subsurface in approximately 52550 square metres of agricultural land and hedgerow (south of Pick Hill Lane, Grimoldby)	Matthew Raymond Graves Pickhill Farm Pickhill Lane Grimoldby Louth LN11 8TH (trading as A E Graves & Son Limited)	None	Matthew Raymond Graves Pickhill Farm Pickhill Lane Grimoldby Louth LN11 8TH (trading as A E Graves & Son Limited)	Lloyds Bank plc 25 Gresham Street London EC2V 7HN (as Mortgagee for Matthev Raymond Graves) (in respect of Pickhill Farm Pickhill Lane, Grimoldby, Louth, LN11 8TH)



Plans	Plot Ref	Description of Land		Category 2		
Sheet No.			Owners	Lessees or Tenants	Occupiers	
29	29/11	Permanent acquisition of subsurface in approximately 445 square metres of embankment and hedgerow (south east of Pick Hill Lane, Grimoldby)	Matthew Raymond Graves Pickhill Farm Pickhill Lane Grimoldby Louth LN11 8TH (trading as A E Graves & Son Limited) (as assumed freeholder)	None	Matthew Raymond Graves Pickhill Farm Pickhill Lane Grimoldby Louth LN11 8TH (trading as A E Graves & Son Limited) (as assumed freeholder)	None
29	29/12	Permanent acquisition of subsurface in approximately 678 square metres of embankment and shrubland (south east of Pick Hill Lane, Grimoldby)	Matthew Raymond Graves Pickhill Farm Pickhill Lane Grimoldby Louth LN11 8TH (trading as A E Graves & Son Limited) (as assumed freeholder)  R & A Needham Farms Limited Hill House Farm Pedlar Lane	None	Matthew Raymond Graves Pickhill Farm Pickhill Lane Grimoldby Louth LN11 8TH (trading as A E Graves & Son Limited) (as assumed freeholder)  R & A Needham Farms Limited Hill House Farm Pedlar Lane	None



Plans	Plot Ref	Description of Land		Category 1		
Sheet No.			Owners	<b>Lessees or Tenants</b>	Occupiers	
			LN11 7EX (trading as R & A Needham Farms Ltd) (as assumed freeholder)		LN11 7EX (trading as R & A Needham Farms Ltd) (as assumed freeholder)	
29	29/13	Permanent acquisition of subsurface in approximately 232 square metres of drain and hedgerow (south east of Pick Hill Lane, Grimoldby)	R & A Needham Farms Limited Hill House Farm Pedlar Lane South Cockerington Louth Lincolnshire LN11 7EX (trading as R & A Needham Farms Ltd) (as riparian owner)	None	Lindsey Marsh Internal Drainage Board Wellington House Manby Park Manby Louth LN11 8UU (in respect of drain)  R & A Needham Farms Limited Hill House Farm Pedlar Lane South Cockerington Louth Lincolnshire LN11 7EX (trading as R & A Needham Farms Ltd) (as riparian owner)	None
29	29/14	Permanent acquisition of subsurface in approximately 34993 square metres of	R & A Needham Farms Limited Hill House Farm Pedlar Lane	None	Lindsey Marsh Internal Drainage Board Wellington House	None



Plans	Plot Ref	<b>Description of Land</b>		Category 1		Category 2
Sheet No.			Owners	Lessees or Tenants	Occupiers	
		(south east of Pick Hill Lane, Grimoldby)	Louth Lincolnshire LN11 7EX (trading as R & A Needham Farms Ltd)		Manby Louth LN11 8UU (in respect of drain)  R & A Needham Farms Limited Hill House Farm Pedlar Lane South Cockerington Louth Lincolnshire LN11 7EX (trading as R & A Needham Farms Ltd)	
29	29/15	Permanent acquisition of subsurface in approximately 34440 square metres of agricultural land, access track, drain and hedgerow (south east of Pick Hill Lane, Grimoldby)	R & A Needham Farms Limited Hill House Farm Pedlar Lane South Cockerington Louth Lincolnshire LN11 7EX (trading as R & A Needham Farms Ltd)	None	R & A Needham Farms Limited Hill House Farm Pedlar Lane South Cockerington Louth Lincolnshire LN11 7EX (trading as R & A Needham Farms Ltd)	Anglian Water Services Limited Lancaster House Lancaster Way Ermine Business Park Huntingdon Cambridgeshire PE29 6XU (in respect of rights granted by a Deed dated 20 November 1980)  Network Rail Limited Waterloo General Office London SE1 8SW



Plans	Plot Ref	Description of Land		Category 1			
Sheet No.			Owners	Lessees or Tenants	Occupiers		
						(in respect of rights reserved by a Conveyance dated 28 January 1965)  Northern Powergrid Limite Lloyds Court 78 Grey Street Newcastle upon Tyne NE1 6AF (in respect of apparatus)	
30	30/1	Permanent acquisition of subsurface in approximately 6747 square metres of agricultural land and hedgerow (north of Manby Middlegate, B1200, Saltfleetby St Peter)	R & A Needham Farms Limited Hill House Farm Pedlar Lane South Cockerington Louth Lincolnshire LN11 7EX (trading as R & A Needham Farms Ltd)	None	R & A Needham Farms Limited Hill House Farm Pedlar Lane South Cockerington Louth Lincolnshire LN11 7EX (trading as R & A Needham Farms Ltd)	Anglian Water Services Limited Lancaster House Lancaster Way Ermine Business Park Huntingdon Cambridgeshire PE29 6XU (in respect of rights grante by a Deed dated 20 November 1980)  Network Rail Limited Waterloo General Office London SE1 8SW (in respect of rights reserved by a Conveyance dated 28 January 1965)	



Plans	Plot Ref	<b>Description of Land</b>		Category 1		Category 2
Sheet No.			Owners	Lessees or Tenants	Occupiers	
30	30/2	Permanent acquisition of subsurface in approximately 29708 square metres of agricultural land and hedgerow (north of Manby Middlegate, B1200, Saltfleetby St Peter)	R & A Needham Farms Limited Hill House Farm Pedlar Lane South Cockerington Louth Lincolnshire LN11 7EX (trading as R & A Needham Farms Ltd)	None	R & A Needham Farms Limited Hill House Farm Pedlar Lane South Cockerington Louth Lincolnshire LN11 7EX (trading as R & A Needham Farms Ltd)	Anglian Water Services Limited Lancaster House Lancaster Way Ermine Business Park Huntingdon Cambridgeshire PE29 6XU (in respect of rights granted by a Deed dated 20 November 1980)  Network Rail Limited Waterloo General Office London SE1 8SW (in respect of rights reserved by a Conveyance dated 28 January 1965)
30	30/3	Temporary possession and use of approximately 177 square metres of verge and drain (north of Manby Middlegate, B1200, Saltfleetby St Peter)	Lincolnshire County Council County Offices Newland Lincoln LN1 1YL (as highway authority)  R & A Needham Farms Limited Hill House Farm Pedlar Lane	None	Lincolnshire County Council County Offices Newland Lincoln LN1 1YL (as highway authority)  Lindsey Marsh Internal Drainage Board Wellington House	BT Limited 1 Braham Street London E1 8EE (in respect of apparatus)



Plans	Plot Ref	<b>Description of Land</b>		Category 1		
Sheet No.			Owners	Lessees or Tenants	Occupiers	
			South Cockerington Louth Lincolnshire LN11 7EX (trading as R & A Needham Farms Ltd) (in respect of subsoil)		Manby Park Manby Louth LN11 8UU (in respect of drain)	
30	30/4	Temporary possession and use of approximately 95 square metres of drain and verge (north of Manby Middlegate, B1200, Saltfleetby St Peter)	R & A Needham Farms Limited Hill House Farm Pedlar Lane South Cockerington Louth Lincolnshire LN11 7EX (as riparian owner)	None	Lindsey Marsh Internal Drainage Board Wellington House Manby Park Manby Louth LN11 8UU (in respect of drain)	BT Limited 1 Braham Street London E1 8EE (in respect of apparatus)
30	30/5	Temporary possession and use of approximately 519 square metres of agricultural land and verge (north of Manby Middlegate, B1200, Saltfleetby St Peter)	R & A Needham Farms Limited Hill House Farm Pedlar Lane South Cockerington Louth Lincolnshire LN11 7EX (trading as R & A Needham Farms Ltd)	None	R & A Needham Farms Limited Hill House Farm Pedlar Lane South Cockerington Louth Lincolnshire LN11 7EX (trading as R & A Needham Farms Ltd)	Anglian Water Services Limited Lancaster House Lancaster Way Ermine Business Park Huntingdon Cambridgeshire PE29 6XU (in respect of rights grante by a Deed dated 20 November 1980)  Network Rail Limited Waterloo General Office London



Plans	Plot Ref	<b>Description of Land</b>		Category 1			
Sheet No.			Owners	Lessees or Tenants	Occupiers		
						SE1 8SW (in respect of rights reserved by a Conveyance dated 28 January 1965)	
30	30/6	Permanent acquisition of subsurface in approximately 9998 square metres of agricultural land and verge (north of Manby Middlegate, B1200, Saltfleetby St Peter)	R & A Needham Farms Limited Hill House Farm Pedlar Lane South Cockerington Louth Lincolnshire LN11 7EX (trading as R & A Needham Farms Ltd)	None	R & A Needham Farms Limited Hill House Farm Pedlar Lane South Cockerington Louth Lincolnshire LN11 7EX (trading as R & A Needham Farms Ltd)	Anglian Water Services Limited Lancaster House Lancaster Way Ermine Business Park Huntingdon Cambridgeshire PE29 6XU (in respect of rights granted by a Deed dated 20 November 1980)  Network Rail Limited Waterloo General Office London SE1 8SW (in respect of rights reserved by a Conveyance dated 28 January 1965)	
30	30/7	Permanent acquisition of subsurface in approximately 524 square metres of agricultural land, hedgerow and drain (south of Manby Middlegate,	Charles Edward Nicholson Grove Farm Grimoldby Louth Lincolnshire	None	Charles Edward Nicholson Grove Farm Grimoldby Louth Lincolnshire	Unknown (in respect of rights reserved by a Transfer dated 29 September 1995)	



Plans	Plot Ref	<b>Description of Land</b>		Category 1		Category 2
Sheet No.			Owners	Lessees or Tenants	Occupiers	
		B1200, Saltfleetby St Peter)	LN11 9QD  Robert James Nicholson Grove Farm Grimoldby Louth Lincolnshire LN11 8HE		LN11 9QD  Lindsey Marsh Internal Drainage Board Wellington House Manby Park Manby Louth LN11 8UU (in respect of drain)  Robert James Nicholson Grove Farm Grimoldby Louth Lincolnshire LN11 8HE	
30	30/8	Permanent acquisition of subsurface in approximately 231 square metres of drain (north of Manby Middlegate, B1200, Saltfleetby St Peter)	R & A Needham Farms Limited Hill House Farm Pedlar Lane South Cockerington Louth Lincolnshire LN11 7EX (as riparian owner)	None	Lindsey Marsh Internal Drainage Board Wellington House Manby Park Manby Louth LN11 8UU (in respect of drain)	None
30	30/9	Permanent acquisition of subsurface in approximately 1831 square	Charles Edward Nicholson Grove Farm	None	Lincolnshire County Council County Offices	BT Limited 1 Braham Street London





Plans	Plot Ref	<b>Description of Land</b>		Category 1		
Sheet No.			Owners	Lessees or Tenants	Occupiers	
			Lincolnshire LN11 7EX (trading as R & A Needham Farms Ltd) (in respect of subsoil to half width)  Robert James Nicholson Grove Farm Grimoldby Louth Lincolnshire LN11 8HE (in respect of subsoil to half width)			
30	30/10	Permanent acquisition of subsurface in approximately 9311 square metres of agricultural land, hedgerow and drain (south of Manby Middlegate, B1200, Saltfleetby St Peter)	Frederick Winston Howell The Woodlands Main Road Theddlethorpe Mablethorpe Lincolnshire LN12 1NQ	Rick Howell Farms Limited The Woodlands Main Road Theddlethorpe Lincolnshire LN12 1NQ	Lindsey Marsh Internal Drainage Board Wellington House Manby Park Manby Louth LN11 8UU (in respect of drain)  Rick Howell Farms Limited The Woodlands Main Road Theddlethorpe Lincolnshire	None



Plans	Plot Ref	<b>Description of Land</b>		Category 1			
Sheet No.			Owners	Lessees or Tenants	Occupiers		
					LN12 1NQ		
30	30/11	Permanent acquisition of subsurface in approximately 6205 square metres of agricultural land and drain (south of Manby Middlegate, B1200, Saltfleetby St Peter)	Frederick Winston Howell The Woodlands Main Road Theddlethorpe Mablethorpe Lincolnshire LN12 1NQ	Rick Howell Farms Limited The Woodlands Main Road Theddlethorpe Lincolnshire LN12 1NQ	Rick Howell Farms Limited The Woodlands Main Road Theddlethorpe Lincolnshire LN12 1NQ	None	
30	30/12	Permanent acquisition of subsurface in approximately 3654 square metres of agricultural land (south of Manby Middlegate, B1200, Saltfleetby St Peter)	Lincoln Diocesan Trust and Board of Finance Limited Edward King House Minster Yard Lincoln LN2 1PU	Alan Willson Northfield Farm Little Carlton Louth LN11 8HN (trading as RA Willson & Sons)	Alan Willson Northfield Farm Little Carlton Louth LN11 8HN (trading as RA Willson & Sons)	None	
30	30/13	Temporary possession and use of approximately 72 square metres of agricultural land, drain and hedgerow (south of Manby Middlegate, B1200, Saltfleetby St Peter)	Lincoln Diocesan Trust and Board of Finance Limited Edward King House Minster Yard Lincoln LN2 1PU	Alan Willson Northfield Farm Little Carlton Louth LN11 8HN (trading as RA Willson & Sons)	Alan Willson Northfield Farm Little Carlton Louth LN11 8HN (trading as RA Willson & Sons)	None	
30	30/14	Temporary possession and use of approximately 223 square metres of agricultural land and drain (south of Manby	William Tym Morgan 2 Church Hill Combrook Warwickshire CV35 9HP	Alan Willson Northfield Farm Little Carlton Louth LN11 8HN	Alan Willson Northfield Farm Little Carlton Louth LN11 8HN	None	



Plans	Plot Ref	<b>Description of Land</b>		Category 1		Category 2
Sheet No.			Owners	Lessees or Tenants	Occupiers	1
		Middlegate, B1200, Saltfleetby St Peter)		(trading as RA Willson & Sons)	(trading as RA Willson & Sons)	
					Lindsey Marsh Internal Drainage Board Wellington House Manby Park Manby Louth LN11 8UU (in respect of drain)	
30	30/15	Temporary possession and use of approximately 9 square metres of agricultural land and drain (south of Manby Middlegate, B1200, Saltfleetby St Peter)	Frederick Winston Howell The Woodlands Main Road Theddlethorpe Mablethorpe Lincolnshire LN12 1NQ	Rick Howell Farms Limited The Woodlands Main Road Theddlethorpe Lincolnshire LN12 1NQ	Rick Howell Farms Limited The Woodlands Main Road Theddlethorpe Lincolnshire LN12 1NQ	None
30	30/16	Permanent acquisition of subsurface in approximately 24963 square metres of agricultural land and drain (south of Manby Middlegate, B1200, Saltfleetby St Peter)	Frederick Winston Howell The Woodlands Main Road Theddlethorpe Mablethorpe Lincolnshire LN12 1NQ	Rick Howell Farms Limited The Woodlands Main Road Theddlethorpe Lincolnshire LN12 1NQ	Rick Howell Farms Limited The Woodlands Main Road Theddlethorpe Lincolnshire LN12 1NQ	None
30	30/17	Permanent acquisition of subsurface in	William Tym Morgan 2 Church Hill	Alan Willson Northfield Farm	Alan Willson Northfield Farm	None



Plans	Plot Ref	<b>Description of Land</b>		Category 1		Category 2
Sheet No.			Owners	Lessees or Tenants	Occupiers	
		approximately 24837 square metres of agricultural land and drain (north of Green Lane, Saltfleetby St Peter)	Combrook Warwickshire CV35 9HP	Little Carlton Louth LN11 8HN (trading as RA Willson & Sons)	Little Carlton Louth LN11 8HN (trading as RA Willson & Sons) Lindsey Marsh Internal Drainage Board Wellington House Manby Park Manby Louth LN11 8UU (in respect of drain)	
30	30/18	Permanent acquisition of subsurface in approximately 14841 square metres of agricultural land, drain and hedgerow (north of Green Lane, Saltfleetby St Peter)	Frederick Winston Howell The Woodlands Main Road Theddlethorpe Mablethorpe Lincolnshire LN12 1NQ	Rick Howell Farms Limited The Woodlands Main Road Theddlethorpe Lincolnshire LN12 1NQ	Rick Howell Farms Limited The Woodlands Main Road Theddlethorpe Lincolnshire LN12 1NQ	None
30	30/19	Permanent acquisition of subsurface in approximately 245 square metres of agricultural land and drain (south of Green Lane, Saltfleetby St Peter)	Frederick Winston Howell The Woodlands Main Road Theddlethorpe Mablethorpe Lincolnshire LN12 1NQ	Rick Howell Farms Limited The Woodlands Main Road Theddlethorpe Lincolnshire LN12 1NQ	Rick Howell Farms Limited The Woodlands Main Road Theddlethorpe Lincolnshire LN12 1NQ	Lincoln Diocesan Trust and Board of Finance Limited Edward King House Minster Yard Lincoln LN2 1PU



Plans	Plot Ref	<b>Description of Land</b>		Category 1		Category 2
Sheet No.			Owners	Lessees or Tenants	Occupiers	
						(in respect of rights reserved by a Conveyance dated 10 October 2000)
30	30/20	Permanent acquisition of subsurface in approximately 1108 square metres of access track (Green Lane) and drains (Saltfleetby St Peter)	Darren Michael Joseph Howell Culloden House Pinfold Lane Little Cawthorpe Louth LN11 8FB  Frederick Winston Howell The Woodlands Main Road Theddlethorpe Mablethorpe Lincolnshire LN12 1NQ  Spencer Frederick Howell Cockerington Grange North Cockerington Louth LN11 7EN	Rick Howell Farms Limited The Woodlands Main Road Theddlethorpe Lincolnshire LN12 1NQ	Rick Howell Farms Limited The Woodlands Main Road Theddlethorpe Lincolnshire LN12 1NQ	None
30	30/21	Permanent acquisition of subsurface in approximately 15030	Darren Michael Joseph Howell Culloden House Pinfold Lane	Rick Howell Farms Limited The Woodlands Main Road	Rick Howell Farms Limited The Woodlands Main Road	None



Plans	Plot Ref	Description of Land		Category 1		Category 2
Sheet No.			Owners	Lessees or Tenants	Occupiers	
		agricultural land and drain (south of Green Lane, Saltfleetby St Peter)	Little Cawthorpe Louth LN11 8FB  Spencer Frederick Howell Cockerington Grange North Cockerington Louth LN11 7EN	Theddlethorpe Lincolnshire LN12 1NQ	Theddlethorpe Lincolnshire LN12 1NQ	
30	30/22	Permanent acquisition of subsurface in approximately 441 square metres of drain (south of Green Lane, Saltfleetby St Peter)	Darren Michael Joseph Howell Culloden House Pinfold Lane Little Cawthorpe Louth LN11 8FB (as riparian owner up to half width)  Frederick Winston Howell The Woodlands Main Road Theddlethorpe Mablethorpe Lincolnshire LN12 1NQ (as riparian owner up to half width)	None	Darren Michael Joseph Howell Culloden House Pinfold Lane Little Cawthorpe Louth LN11 8FB (as riparian owner up to half width) Frederick Winston Howell The Woodlands Main Road Theddlethorpe Mablethorpe Lincolnshire LN12 1NQ (as riparian owner up to half width)	None



Plans	Plot Ref	<b>Description of Land</b>		Category 1		Category 2
Sheet No.			Owners	Lessees or Tenants	Occupiers	
			Spencer Frederick Howell Cockerington Grange North Cockerington Louth LN11 7EN (as riparian owner up to half width)		Spencer Frederick Howell Cockerington Grange North Cockerington Louth LN11 7EN (as riparian owner up to half width)	
30	30/23	Permanent acquisition of subsurface in approximately 8717 square metres of agricultural land and drain (south of Green Lane, Saltfleetby St Peter)	Frederick Winston Howell The Woodlands Main Road Theddlethorpe Mablethorpe Lincolnshire LN12 1NQ	Rick Howell Farms Limited The Woodlands Main Road Theddlethorpe Lincolnshire LN12 1NQ	Rick Howell Farms Limited The Woodlands Main Road Theddlethorpe Lincolnshire LN12 1NQ	None
30	30/24	Permanent acquisition of subsurface in approximately 10973 square metres of agricultural land and drain (south of Green Lane, Saltfleetby St Peter)	Frederick Winston Howell The Woodlands Main Road Theddlethorpe Mablethorpe Lincolnshire LN12 1NQ	Rick Howell Farms Limited The Woodlands Main Road Theddlethorpe Lincolnshire LN12 1NQ	Rick Howell Farms Limited The Woodlands Main Road Theddlethorpe Lincolnshire LN12 1NQ	None
30	30/25	Permanent acquisition of subsurface in approximately 12063 square metres of agricultural land and drain	Frederick Winston Howell The Woodlands Main Road Theddlethorpe Mablethorpe	Rick Howell Farms Limited The Woodlands Main Road Theddlethorpe Lincolnshire	Rick Howell Farms Limited The Woodlands Main Road Theddlethorpe Lincolnshire	None



Plans	Plot Ref	Description of Land		Category 1		Category 2
Sheet No.			Owners	Lessees or Tenants	Occupiers	
		(south of Green Lane, Saltfleetby St Peter)	Lincolnshire LN12 1NQ	LN12 1NQ	LN12 1NQ	
31	31/1	Permanent acquisition of subsurface in approximately 16 square metres of agricultural land and drain (north of Willow Row Bank, Great Carlton)	Frederick Winston Howell The Woodlands Main Road Theddlethorpe Mablethorpe Lincolnshire LN12 1NQ	Rick Howell Farms Limited The Woodlands Main Road Theddlethorpe Lincolnshire LN12 1NQ	Rick Howell Farms Limited The Woodlands Main Road Theddlethorpe Lincolnshire LN12 1NQ	None
31	31/2	Permanent acquisition of subsurface in approximately 6 square metres of agricultural land (north of Willow Row Bank, Great Carlton)	Frederick Winston Howell The Woodlands Main Road Theddlethorpe Mablethorpe Lincolnshire LN12 1NQ	Rick Howell Farms Limited The Woodlands Main Road Theddlethorpe Lincolnshire LN12 1NQ	Rick Howell Farms Limited The Woodlands Main Road Theddlethorpe Lincolnshire LN12 1NQ	None
31	31/3	Permanent acquisition of subsurface in approximately 12 square metres of drain and hedgerow (north of Willow Row Bank, Great Carlton)	Frederick Winston Howell The Woodlands Main Road Theddlethorpe Mablethorpe Lincolnshire LN12 1NQ (as riparian owner)	None	Frederick Winston Howell The Woodlands Main Road Theddlethorpe Mablethorpe Lincolnshire LN12 1NQ (as riparian owner)	None
31	31/4	Permanent acquisition of subsurface in	Frederick Winston Howell	None	Lincolnshire County Council	None



Plans	Plot Ref	<b>Description of Land</b>		Category 1		Category 2
Sheet No.			Owners	<b>Lessees or Tenants</b>	Occupiers	
		approximately 281 square metres of public road (Willow Row Bank) and verges (Great Carlton)	The Woodlands Main Road Theddlethorpe Mablethorpe Lincolnshire LN12 1NQ (in respect of subsoil to half width)  Lincolnshire County Council County Offices Newland Lincoln LN1 1YL (as highway authority)  Rick Howell Farms Limited The Woodlands Main Road Theddlethorpe Lincolnshire LN12 1NQ (in respect of subsoil to half width)		County Offices Newland Lincoln LN1 1YL (as highway authority)	
31	31/5	Permanent acquisition of subsurface in approximately 76 square metres of drain (Head Dike Drain) and verge (south of	Rick Howell Farms Limited The Woodlands Main Road Theddlethorpe	None	Lindsey Marsh Internal Drainage Board Wellington House Manby Park	None



Plans	Plot Ref	Description of Land		Category 1		
Sheet No.			Owners	Lessees or Tenants	Occupiers	
		Willow Row Bank, Great Carlton)	LN12 1NQ (as riparian owner)		Louth LN11 8UU (in respect of drain)	
31	31/6	Permanent acquisition of subsurface in approximately 4698 square metres of agricultural land and drain (north of Willow Row Bank, Great Carlton)	Frederick Winston Howell The Woodlands Main Road Theddlethorpe Mablethorpe Lincolnshire LN12 1NQ	Rick Howell Farms Limited The Woodlands Main Road Theddlethorpe Lincolnshire LN12 1NQ	Rick Howell Farms Limited The Woodlands Main Road Theddlethorpe Lincolnshire LN12 1NQ	None
31	31/7	Permanent acquisition of subsurface in approximately 169 square metres of drain (north of Willow Row Bank, Great Carlton)	Frederick Winston Howell The Woodlands Main Road Theddlethorpe Mablethorpe Lincolnshire LN12 1NQ (as riparian owner)	None	Frederick Winston Howell The Woodlands Main Road Theddlethorpe Mablethorpe Lincolnshire LN12 1NQ (as riparian owner)	None
31	31/8	Permanent acquisition of subsurface in approximately 904 square metres of public road (Willow Row Bank) and verges (Great Carlton)	Frederick Winston Howell The Woodlands Main Road Theddlethorpe Mablethorpe Lincolnshire LN12 1NQ (in respect of subsoil to half width)	None	Lincolnshire County Council County Offices Newland Lincoln LN1 1YL (as highway authority)	None



Plans	Plot Ref	Description of Land		Category 1		Category 2
Sheet No.			Owners	Lessees or Tenants	Occupiers	
			Lincolnshire County Council County Offices Newland Lincoln LN1 1YL (as highway authority) Rick Howell Farms Limited The Woodlands Main Road Theddlethorpe Lincolnshire LN12 1NQ (in respect of subsoil to half width)			
31	31/9	Permanent acquisition of subsurface in approximately 145 square metres of drain (Head Dike Drain) and verge (south of Willow Bank Row, Great Carlton)	Rick Howell Farms Limited The Woodlands Main Road Theddlethorpe Lincolnshire LN12 1NQ (as riparian owner)	None	Lindsey Marsh Internal Drainage Board Wellington House Manby Park Manby Louth LN11 8UU (in respect of drain)	None
31	31/10	Permanent acquisition of subsurface in approximately 530 square metres of agricultural land	Rick Howell Farms Limited The Woodlands Main Road	None	Rick Howell Farms Limited The Woodlands Main Road	None



Plans	Plot Ref	Description of Land	Category 1			Category 2
Sheet No.			Owners	Lessees or Tenants	Occupiers	
		and hedgerow (south of Willow Row Bank, Great Carlton)	Theddlethorpe Lincolnshire LN12 1NQ		Theddlethorpe Lincolnshire LN12 1NQ	
31	31/11	Permanent acquisition of subsurface in approximately 22702 square metres of agricultural land, hedgerow and drain (south of Willow Row Bank, Great Carlton)	Rick Howell Farms Limited The Woodlands Main Road Theddlethorpe Lincolnshire LN12 1NQ	None	Rick Howell Farms Limited The Woodlands Main Road Theddlethorpe Lincolnshire LN12 1NQ	None
31	31/12	Permanent acquisition of subsurface in approximately 1768 square metres of bed and banks (River Long Eau) and embankment (south of Willow Row Bank, Great Carlton)	David Alwin Spetch Carlton Grange Saltfleetby Louth LN11 7TX (as riparian owner up to half width)  Rick Howell Farms Limited The Woodlands Main Road Theddlethorpe Lincolnshire LN12 1NQ (as riparian owner up to half width)  Thomas George	None	Environment Agency Horizon House Deanery Road Bristol BS1 5AH (in respect of River Long Eau)	None



Plans	Plot Ref	Description of Land		Category 1		Category 2
Sheet No.			Owners	Lessees or Tenants	Occupiers	
			Lordship Road Great Carlton Louth LN11 8JT (as riparian owner up to half width)			
31	31/13	Permanent acquisition of subsurface in approximately 5288 square metres of agricultural land, hedgerow and drain (south of Willow Row Bank, Great Carlton)	Thomas George Mountain Windswept Lordship Road Great Carlton Louth LN11 8JT (trading as RW & TG Mountain)	Robert William Mountain Walk Farm Lordship Road Great Carlton Louth Lincolnshire LN11 8JT (trading as RW & TG Mountain)	Robert William Mountain Walk Farm Lordship Road Great Carlton Louth Lincolnshire LN11 8JT (trading as RW & TG Mountain)	None
31	31/14	Permanent acquisition of subsurface in approximately 24685 square metres of agricultural land, embankment and drain (north of Thacker Bank, Great Carlton)	David Alwin Spetch Carlton Grange Saltfleetby Louth LN11 7TX	None	David Alwin Spetch Carlton Grange Saltfleetby Louth LN11 7TX	None
31	31/15	Permanent acquisition of subsurface in approximately 1201 square metres of public road (Thacker Bank), access splay and verge (Great Carlton)	David Alwin Spetch Carlton Grange Saltfleetby Louth LN11 7TX (in respect of subsoil)	None	David Alwin Spetch Carlton Grange Saltfleetby Louth LN11 7TX (in respect of subsoil)	Northern Powergrid Lim Lloyds Court 78 Grey Street Newcastle upon Tyne NE1 6AF (in respect of apparatus



Plans	Plot Ref	<b>Description of Land</b>		Category 1		Category 2
Sheet No.			Owners	<b>Lessees or Tenants</b>	Occupiers	
			Lincolnshire County Council County Offices Newland Lincoln LN1 1YL (as highway authority)		Lincolnshire County Council County Offices Newland Lincoln LN1 1YL (as highway authority)	
31	31/16	Permanent acquisition of subsurface in approximately 10091 square metres of agricultural land, hedgerow and drain (south east of Thacker Bank, Great Carlton)	David Alwin Spetch Carlton Grange Saltfleetby Louth LN11 7TX	None	David Alwin Spetch Carlton Grange Saltfleetby Louth LN11 7TX	The Agricultural Mortgage Corporation plc Keens House Anton Mill Road Andover Hampshire SP10 2NQ (as Mortgagee for David Alwin Spetch) (in respect of Carlton Grange, Saltfleetby, Louth LN11 7TX)
31	31/17	Permanent acquisition of subsurface in approximately 35035 square metres of agricultural land (south east of Thacker Bank, Great Carlton)	David Alwin Spetch Carlton Grange Saltfleetby Louth LN11 7TX	None	David Alwin Spetch Carlton Grange Saltfleetby Louth LN11 7TX	The Agricultural Mortgage Corporation plc Keens House Anton Mill Road Andover Hampshire SP10 2NQ (as Mortgagee for David Alwin Spetch)



Plans	Plot Ref	<b>Description of Land</b>		Category 1		Category 2
Sheet No.			Owners	Lessees or Tenants	Occupiers	
						(in respect of Carlton Grange, Saltfleetby, Louth LN11 7TX)
31	31/18	Permanent acquisition of subsurface in approximately 288 square metres of drain (The Cut) (south east of Thacker Bank, Great Carlton)	David Alwin Spetch Carlton Grange Saltfleetby Louth LN11 7TX (as riparian owner up to half width)  Thomas George Mountain Windswept Lordship Road Great Carlton Louth LN11 8JT (as riparian owner up to half width)	None	Lindsey Marsh Internal Drainage Board Wellington House Manby Park Manby Louth LN11 8UU (in respect of drain)	None
31	31/19	Permanent acquisition of subsurface in approximately 69666 square metres of agricultural land, hedgerow and drain (south east of Thacker Bank, Great Carlton)	Thomas George Mountain Windswept Lordship Road Great Carlton Louth LN11 8JT (trading as RW & TG Mountain)	Robert William Mountain Walk Farm Lordship Road Great Carlton Louth Lincolnshire LN11 8JT (trading as RW & TG Mountain)	Robert William Mountain Walk Farm Lordship Road Great Carlton Louth Lincolnshire LN11 8JT (trading as RW & TG Mountain)	None



	Part 1: Nan	nes and addresses for service	ce of each person with	n Categories 1 and 2 as	defined in Section 57	of the 2008 Act
Plans	Plot Ref	<b>Description of Land</b>		Category 1		Category 2
Sheet No.			Owners	Lessees or Tenants	Occupiers	
31	31/20	Permanent acquisition of subsurface in approximately 2563 square metres of agricultural land and drain (south east of Thacker Bank, Great Carlton)	David Alwin Spetch Carlton Grange Saltfleetby Louth LN11 7TX	None	David Alwin Spetch Carlton Grange Saltfleetby Louth LN11 7TX	The Agricultural Mortgage Corporation plc Keens House Anton Mill Road Andover Hampshire SP10 2NQ (as Mortgagee for David Alwin Spetch) (in respect of Carlton Grange, Saltfleetby, Louth, LN11 7TX)
31	31/21	Permanent acquisition of subsurface in approximately 276 square metres of embankment (south east of Thacker Bank, Great Carlton)	David Alwin Spetch Carlton Grange Saltfleetby Louth LN11 7TX	None	David Alwin Spetch Carlton Grange Saltfleetby Louth LN11 7TX	The Agricultural Mortgage Corporation plc Keens House Anton Mill Road Andover Hampshire SP10 2NQ (as Mortgagee for David Alwin Spetch) (in respect of Carlton Grange, Saltfleetby, Louth, LN11 7TX)
31	31/22	Permanent acquisition of subsurface in approximately 210 square	Charles Edward Stubbs Woodthorpe Hall	None	Lindsey Marsh Internal Drainage Board	None



		es and addresses for service	ce of each person with	Categories 1 and 2 as	defined in Section 57 of	of the 2008 Act
Plans Sheet No.	Plot Ref	<b>Description of Land</b>		Category 1	1	Category 2
Sheet No.			Owners	<b>Lessees or Tenants</b>	Occupiers	
		metres of drain (Two Mile Bank Drain) (south east of Thacker Bank, Great Carlton)	Woodthorpe Alford LN13 0DD (as riparian owner up to half width)  David Alwin Spetch Carlton Grange Saltfleetby Louth LN11 7TX (as riparian owner up to half width)  Robert John Stubbs Woodthorpe Hall Woodthorpe Alford LN13 0DD (as riparian owner up to half width)		Wellington House Manby Park Manby Louth LN11 8UU (in respect of drain)	
31	31/23	Permanent acquisition of subsurface in approximately 454 square metres of access track and public footpath (No.193/1) (south east of Thacker Bank, Great Carlton)	David Alwin Spetch Carlton Grange Saltfleetby Louth LN11 7TX	None	David Alwin Spetch Carlton Grange Saltfleetby Louth LN11 7TX  Lincolnshire County Council County Offices Newland Lincoln	The Agricultural Mortgage Corporation plc Keens House Anton Mill Road Andover Hampshire SP10 2NQ (as Mortgagee for David Alwin Spetch)



Plans	Plot Ref	<b>Description of Land</b>		Category 1		Category 2
Sheet No.			Owners	Lessees or Tenants	Occupiers	
					LN1 1YL (in respect of public footpath No.193/1)	(in respect of Carlton Grange, Saltfleetby, Louth, LN11 7TX)
31	31/24	Permanent acquisition of subsurface in approximately 11851 square metres of agricultural land, access track, embankment and hedgerow (south east of Thacker Bank, Great Carlton)	Charles Edward Stubbs Woodthorpe Hall Woodthorpe Alford LN13 0DD (trading as Woodthorpe Garden Centres)	Oliver Stubbs Woodthorpe Hall Woodthorpe Alford LN13 0DD (trading as Woodthorpe Garden Centres)	Charles Edward Stubbs Woodthorpe Hall Woodthorpe Alford LN13 0DD (trading as Woodthorpe Garden Centres)	HSBC UK Bank plc 1 Centenary Square Birmingham B1 1HQ (as Mortgagee for Charles Edward Stubbs and Robert John Stubbs) (in respect of land at Gayton Le Marsh, Alford)
			Robert John Stubbs Woodthorpe Hall Woodthorpe Alford LN13 0DD (trading as Woodthorpe Garden Centres)		Oliver Stubbs Woodthorpe Hall Woodthorpe Alford LN13 0DD (trading as Woodthorpe Garden Centres)  Robert John Stubbs Woodthorpe Hall Woodthorpe Alford LN13 0DD	National Gas Transmission plc National Grid House Warwick Technology Park Gallows Hill Warwick CV34 6DA (in respect of rights granted by a Deed dated 25 September 1987)



Plans	Plot Ref	Description of Land		Category 1		Category 2
Sheet No.			Owners	Lessees or Tenants	Occupiers	
					(trading as Woodthorpe Garden Centres)	
31	31/25	Permanent acquisition of subsurface in approximately 6333 square metres of agricultural land (south east of Thacker Bank, Great Carlton)	Charles Edward Stubbs Woodthorpe Hall Woodthorpe Alford LN13 0DD (trading as Woodthorpe Garden Centres)  Robert John Stubbs Woodthorpe Hall Woodthorpe Alford LN13 0DD (trading as Woodthorpe Garden Centres)	Oliver Stubbs Woodthorpe Hall Woodthorpe Alford LN13 0DD (trading as Woodthorpe Garden Centres)	Charles Edward Stubbs Woodthorpe Hall Woodthorpe Alford LN13 0DD (trading as Woodthorpe Garden Centres)  Oliver Stubbs Woodthorpe Hall Woodthorpe Alford LN13 0DD (trading as Woodthorpe Garden Centres)  Robert John Stubbs Woodthorpe Hall Woodthorpe Alford LN13 0DD (trading as Woodthorpe Alford LN13 0DD (trading as Woodthorpe Alford LN13 0DD (trading as Woodthorpe Garden Centres)	HSBC UK Bank plc 1 Centenary Square Birmingham B1 1HQ (as Mortgagee for Charles Edward Stubbs and Robel John Stubbs) (in respect of land at Gayton Le Marsh, Alford)  National Gas Transmissio plc National Grid House Warwick Technology Park Gallows Hill Warwick CV34 6DA (in respect of rights grante by a Deed dated 25 September 1987)



Plans	Plot Ref	<b>Description of Land</b>		Category 1		Category 2
Sheet No.			Owners	Lessees or Tenants	Occupiers	
32	32/1	Permanent acquisition of subsurface in approximately 91525 square metres of agricultural land, drains and hedgerow (north west of Slates Farm, Gayton Le Marsh)	Charles Edward Stubbs Woodthorpe Hall Woodthorpe Alford LN13 0DD (trading as Woodthorpe Garden Centres)  Robert John Stubbs Woodthorpe Hall Woodthorpe Alford LN13 0DD (trading as Woodthorpe Garden Centres)	Oliver Stubbs Woodthorpe Hall Woodthorpe Alford LN13 0DD (trading as Woodthorpe Garden Centres)	Charles Edward Stubbs Woodthorpe Hall Woodthorpe Alford LN13 0DD (trading as Woodthorpe Garden Centres)  Lindsey Marsh Internal Drainage Board Wellington House Manby Park Manby Louth LN11 8UU (in respect of drain)  Oliver Stubbs Woodthorpe Hall Woodthorpe Alford LN13 0DD (trading as Woodthorpe Garden Centres)  Robert John Stubbs Woodthorpe Alford	HSBC UK Bank plc 1 Centenary Square Birmingham B1 1HQ (as Mortgagee for Charles Edward Stubbs and Robe John Stubbs) (in respect of land at Gayton Le Marsh, Alford)  National Gas Transmissio plc National Grid House Warwick Technology Park Gallows Hill Warwick CV34 6DA (in respect of rights grante by a Deed dated 25 September 1987)



Plans	Plot Ref	<b>Description of Land</b>		Category 1		Category 2
Sheet No.			Owners	Lessees or Tenants	Occupiers	
					LN13 0DD (trading as Woodthorpe Garden Centres)	
32	32/2	Permanent acquisition of subsurface in approximately 92336 square metres of agricultural land, drains and hedgerow (north of Slates Farm, Gayton Le Marsh)	Roger George Pointon Common Farm Ansley Common Nuneaton CV10 0QL	Alistair Donald Harvey The Grange Strubby Alford LN13 0LS  Nicholas Harvey The Grange Strubby Alford LN13 0LS	Alistair Donald Harvey The Grange Strubby Alford LN13 0LS  Lindsey Marsh Internal Drainage Board Wellington House Manby Park Manby Louth LN11 8UU (in respect of drain)  Nicholas Harvey The Grange Strubby Alford LN13 0LS	British Rail Pension Truster Company Limited 100 Liverpool Street London EC2M 2AT (in respect of rights granted by a Conveyance dated 11 October 1982)
33	33/1	Permanent acquisition of subsurface in approximately 6396 square metres of agricultural land and drain (west of Great Eau, Will Row)	Roger George Pointon Common Farm Ansley Common Nuneaton CV10 0QL	Alistair Donald Harvey The Grange Strubby Alford LN13 0LS	Alistair Donald Harvey The Grange Strubby Alford LN13 0LS	British Rail Pension Trusted Company Limited 100 Liverpool Street London EC2M 2AT



Plans	Plot Ref	Description of Land		Category 1		Category 2
Sheet No.			Owners	Lessees or Tenants	Occupiers	
				Nicholas Harvey The Grange Strubby Alford LN13 0LS	Nicholas Harvey The Grange Strubby Alford LN13 0LS	(in respect of rights granted by a Conveyance dated 11 October 1982)
33	33/2	Permanent acquisition of subsurface in approximately 29688 square metres of agricultural land and drain (west of Great Eau, Will Row)	Roger George Pointon Common Farm Ansley Common Nuneaton CV10 0QL	Alistair Donald Harvey The Grange Strubby Alford LN13 0LS  Nicholas Harvey The Grange Strubby Alford LN13 0LS	Alistair Donald Harvey The Grange Strubby Alford LN13 0LS  Nicholas Harvey The Grange Strubby Alford LN13 0LS	British Rail Pension Trustee Company Limited 100 Liverpool Street London EC2M 2AT (in respect of rights granted by a Conveyance dated 11 October 1982)  National Gas Transmission plc National Grid House Warwick Technology Park Gallows Hill Warwick CV34 6DA (in respect of rights granted by a Deed dated 18 April 1973)
33	33/3	Permanent acquisition of subsurface in approximately 57086 square metres of agricultural land and drain (Old Engine Drain) and	Alistair Donald Harvey The Grange Strubby Alford LN13 0LS	Nicholas Harvey The Grange Strubby Alford LN13 0LS	Alistair Donald Harvey The Grange Strubby Alford LN13 0LS	Barclays Security Trustee Limited 1 Churchill Place London E14 5HP



Plans	Plot Ref	nes and addresses for service Description of Land	Do or edon person with	Category 1	delinied in occiton or (	Category 2
Sheet No.			Owners	Lessees or Tenants	Occupiers	Category 2
		hedgerow (west of Great Eau, Will Row)			Lindsey Marsh Internal Drainage Board Wellington House Manby Park Manby Louth LN11 8UU (in respect of drain)  Nicholas Harvey The Grange Strubby Alford LN13 0LS	(as Mortgagee for Alistair Donald Harvey) (in respect of land at Gayton Le Marsh, Alford)  National Gas Transmission plc National Grid House Warwick Technology Park Gallows Hill Warwick CV34 6DA (in respect of rights granted by Deeds dated 30 January 1973 and dated 28 February 1973)
33	33/4	Permanent acquisition of subsurface in approximately 2935 square metres of embankment and agricultural land (west of Great Eau, Will Row)	Roger George Pointon Common Farm Ansley Common Nuneaton CV10 0QL	Alistair Donald Harvey The Grange Strubby Alford LN13 0LS  Nicholas Harvey The Grange Strubby Alford LN13 0LS	Alistair Donald Harvey The Grange Strubby Alford LN13 0LS  Nicholas Harvey The Grange Strubby Alford LN13 0LS	British Rail Pension Trustee Company Limited 100 Liverpool Street London EC2M 2AT (in respect of rights granted by a Conveyance dated 11 October 1982)  National Gas Transmission plc National Grid House Warwick Technology Park Gallows Hill Warwick



Plans	Plot Ref	<b>Description of Land</b>		Category 1		Category 2
Sheet No.			Owners	<b>Lessees or Tenants</b>	Occupiers	
						CV34 6DA (in respect of rights granted by a Deed dated 18 April 1973)
33	33/5	Permanent acquisition of subsurface in approximately 1016 square metres of bed and banks (River Great Eau) (Will Row)	Benjamin Joseph Unsworth Wolfs End Grove Road Theddlethorpe Mablethorpe LN12 1PD (trading as RAD Unsworth Partnership) (as riparian owner up to half width)  Frederick Winston Howell The Woodlands Main Road Theddlethorpe Mablethorpe Lincolnshire LN12 1NQ (as riparian owner up to half width)	None	Environment Agency Horizon House Deanery Road Bristol BS1 5AH (in respect of River Great Eau)	None
			Lincolnshire LN12 1NQ (as riparian owner up			



Plans	Plot Ref	<b>Description of Land</b>		Category 1		Category 2
Sheet No.			Owners	Lessees or Tenants	Occupiers	
			Louth LN11 7SN (trading as RAD Unsworth Partnership) (as riparian owner up to half width)  Robert Unsworth White House Farm Main Road Saltfleetby Louth LN11 7SN (trading as RAD Unsworth Partnership) (as riparian owner up to half width)  Roger George Pointon Common Farm Ansley Common Nuneaton CV10 0QL (as riparian owner up to half width)			
33	33/6	Permanent acquisition of subsurface in approximately 1056 square metres of embankment, agricultural land and	Frederick Winston Howell The Woodlands Main Road Theddlethorpe	Rick Howell Farms Limited The Woodlands Main Road Theddlethorpe	Rick Howell Farms Limited The Woodlands Main Road Theddlethorpe	None
		hedgerow (west of Great Eau, Will Row)	Mablethorpe Lincolnshire	Lincolnshire LN12 1NQ	Lincolnshire LN12 1NQ	



Plans	Plot Ref	<b>Description of Land</b>		Category 1		Category 2
Sheet No.			Owners	Lessees or Tenants	Occupiers	
			LN12 1NQ			
			Unknown (in respect of mines and minerals)			
33	33/7	Permanent acquisition of subsurface in approximately 3437 square metres of agricultural land and access track (east of Great Eau, Will Row)	Benjamin Joseph Unsworth Wolfs End Grove Road Theddlethorpe Mablethorpe LN12 1PD  Irene Unsworth White House Farm Main Road Saltfleetby Louth LN11 7SN (trading as RAD Unsworth Partnership)  Robert Unsworth White House Farm Main Road Saltfleetby Louth LN11 7SN (trading as RAD Unsworth Partnership)	None	Benjamin Joseph Unsworth Wolfs End Grove Road Theddlethorpe Mablethorpe LN12 1PD  Irene Unsworth White House Farm Main Road Saltfleetby Louth LN11 7SN (trading as RAD Unsworth Partnership)  Robert Unsworth White House Farm Main Road Saltfleetby Louth LN11 7SN (trading as RAD Unsworth Partnership)	Lloyds Bank plc 25 Gresham Street London EC2V 7HN (as Mortgagee for Robert Anthony David Unsworth) (in respect of land at Never Farm, Grove Road, Theddlethorpe, Mablethorpe)  The Agricultural Mortgage Corporation plc Keens House Anton Mill Road Andover Hampshire SP10 2NQ (as Mortgagee for Robert Anthony David Unsworth) (in respect of land at Never Farm, Grove Road, Theddlethorpe, Mablethorpe)



Plans	Plot Ref	Description of Land	or carried with	Category 1		Category 2
Sheet No.			Owners	Lessees or Tenants	Occupiers	Category 2
33	33/8	Permanent acquisition of subsurface in approximately 274 square metres of drain (east of Great Eau, Will Row)	Benjamin Joseph Unsworth Wolfs End Grove Road Theddlethorpe Mablethorpe LN12 1PD (as riparian owner)  Irene Unsworth White House Farm Main Road Saltfleetby Louth LN11 7SN (as riparian owner)  Robert Unsworth White House Farm Main Road Saltfleetby Louth LN11 7SN (as riparian owner)  Robert Unsworth White House Farm Main Road Saltfleetby Louth LN11 7SN (as riparian owner)	None	Lindsey Marsh Internal Drainage Board Wellington House Manby Park Manby Louth LN11 8UU (in respect of drain)	None
33	33/9	Permanent acquisition of subsurface in approximately 39185 square metres of agricultural land, hedgerow, drain and private road (east of Great Eau, Will Row)	Benjamin Joseph Unsworth Wolfs End Grove Road Theddlethorpe Mablethorpe LN12 1PD	None	Benjamin Joseph Unsworth Wolfs End Grove Road Theddlethorpe Mablethorpe LN12 1PD	BT Limited 1 Braham Street London E1 8EE (in respect of apparatus)  Northern Powergrid Limited Lloyds Court



Plans	Plot Ref	<b>Description of Land</b>		Category 1		Category 2
Sheet No.			Owners	Lessees or Tenants	Occupiers	
			Irene Unsworth White House Farm Main Road Saltfleetby Louth LN11 7SN (trading as RAD Unsworth Partnership)  Robert Unsworth White House Farm Main Road Saltfleetby Louth LN11 7SN (trading as RAD Unsworth Partnership)		Irene Unsworth White House Farm Main Road Saltfleetby Louth LN11 7SN (trading as RAD Unsworth Partnership)  Robert Unsworth White House Farm Main Road Saltfleetby Louth LN11 7SN (trading as RAD Unsworth Partnership)	78 Grey Street Newcastle upon Tyne NE1 6AF (in respect of apparatus) The Agricultural Mortgage Corporation plc Keens House Anton Mill Road Andover Hampshire SP10 2NQ (as Mortgagee for Robert Anthony David Unsworth) (in respect of land on the South East side of Grove Road, Theddlethorpe)
33	33/10	Permanent acquisition of subsurface in approximately 3811 square metres of agricultural land, hedgerow and drain (south of Grove Road, Will Row)	Benjamin Joseph Unsworth Wolfs End Grove Road Theddlethorpe Mablethorpe LN12 1PD (trading as RAD Unsworth Partnership)  Irene Unsworth White House Farm Main Road	None	Benjamin Joseph Unsworth Wolfs End Grove Road Theddlethorpe Mablethorpe LN12 1PD (trading as RAD Unsworth Partnership)  Irene Unsworth White House Farm Main Road	Lloyds Bank plc 25 Gresham Street London EC2V 7HN (as Mortgagee for Robert Anthony David Unsworth) (in respect of land at Neve Farm, Grove Road, Theddlethorpe, Mablethorpe) The Agricultural Mortgage Corporation plc



Plans	Plot Ref	<b>Description of Land</b>		Category 1		Category 2
Sheet No.			Owners	Lessees or Tenants	Occupiers	
			Saltfleetby Louth LN11 7SN (trading as RAD Unsworth Partnership)  Robert Unsworth White House Farm Main Road Saltfleetby Louth LN11 7SN (trading as RAD Unsworth Partnership)		Saltfleetby Louth LN11 7SN (trading as RAD Unsworth Partnership)  Robert Unsworth White House Farm Main Road Saltfleetby Louth LN11 7SN (trading as RAD Unsworth Partnership)	Keens House Anton Mill Road Andover Hampshire SP10 2NQ (as Mortgagee for Robert Anthony David Unsworth) (in respect of land at Nev Farm, Grove Road, Theddlethorpe, Mablethorpe)
33	33/11	Permanent acquisition of subsurface in approximately 4425 square metres of agricultural land, drain and hedgerow (south of Grove Road, Will Row)	Adrian Joseph Howell Midmeadow Mablethorpe Road Theddlethorpe Mablethorpe LN12 1NQ (trading as JR Howell and Sons)  Julian Clive Howell The Grove Grove Road Theddlethorpe Mablethorpe LN12 1PD (trading as JR Howell and Sons)	None	Adrian Joseph Howell Midmeadow Mablethorpe Road Theddlethorpe Mablethorpe LN12 1NQ (trading as JR Howell and Sons)  Julian Clive Howell The Grove Grove Road Theddlethorpe Mablethorpe LN12 1PD (trading as JR Howell and Sons)	The Agricultural Mortgage Corporation plc Keens House Anton Mill Road Andover Hampshire SP10 2NQ (as Mortgagee for Simon Greville Howell, Adrian Joseph Howell and Julian Clive Howell) (in respect of land at Theddlethorpe, Mablethorpe)



Plans	Plot Ref	<b>Description of Land</b>		Category 1		Category 2
Sheet No.			Owners	Lessees or Tenants	Occupiers	
			Simon Greville Howell Ship Cottage Churchill Lane Theddlethorpe Mablethorpe LN12 1PQ (trading as JR Howell and Sons)		Simon Greville Howell Ship Cottage Churchill Lane Theddlethorpe Mablethorpe LN12 1PQ (trading as JR Howell and Sons)	
33	33/12	Permanent acquisition of subsurface in approximately 66 square metres of agricultural land and underground pipeline (south of Grove Road, Will Row)	Adrian Joseph Howell Midmeadow Mablethorpe Road Theddlethorpe Mablethorpe LN12 1NQ (trading as JR Howell and Sons)  Julian Clive Howell The Grove Grove Road Theddlethorpe Mablethorpe LN12 1PD (trading as JR Howell and Sons)	Uniper UK Gas Limited Compton House 2300 The Crescent Birmingham Business Park Birmingham B37 7YE (in respect of subsoil)	Adrian Joseph Howell Midmeadow Mablethorpe Road Theddlethorpe Mablethorpe LN12 1NQ (trading as JR Howell and Sons)  Julian Clive Howell The Grove Grove Road Theddlethorpe Mablethorpe LN12 1PD (trading as JR Howell and Sons)	The Agricultural Mortgage Corporation plc Keens House Anton Mill Road Andover Hampshire SP10 2NQ (as Mortgagee for Simon Greville Howell, Adrian Joseph Howell and Julian Clive Howell) (in respect of land at Theddlethorpe, Mablethorpe)
			Simon Greville Howell Ship Cottage Churchill Lane Theddlethorpe		Simon Greville Howell Ship Cottage Churchill Lane Theddlethorpe	



Plans	Plot Ref	Description of Land		Category 1		Category 2
Sheet No.			Owners	Lessees or Tenants	Occupiers	
			Mablethorpe LN12 1PQ (trading as JR Howell and Sons)		Mablethorpe LN12 1PQ (trading as JR Howell and Sons)  Uniper UK Gas Limited Compton House 2300 The Crescent Birmingham Business Park Birmingham B37 7YE (in respect of subsoil)	
33	33/13	Permanent acquisition of subsurface in approximately 2674 square metres of agricultural land (south of Grove Road, Will Row)	Adrian Joseph Howell Midmeadow Mablethorpe Road Theddlethorpe Mablethorpe LN12 1NQ (trading as JR Howell and Sons)  Julian Clive Howell The Grove Grove Road Theddlethorpe Mablethorpe LN12 1PD (trading as JR Howell and Sons)	None	Adrian Joseph Howell Midmeadow Mablethorpe Road Theddlethorpe Mablethorpe LN12 1NQ (trading as JR Howell and Sons)  Julian Clive Howell The Grove Grove Road Theddlethorpe Mablethorpe LN12 1PD (trading as JR Howell and Sons)	The Agricultural Mortgage Corporation plc Keens House Anton Mill Road Andover Hampshire SP10 2NQ (as Mortgagee for Simon Greville Howell, Adrian Joseph Howell and Julia Clive Howell) (in respect of land at Theddlethorpe, Mablethorpe)



Plans	Plot Ref	Description of Land		Category 1		Category 2
Sheet No.			Owners	Lessees or Tenants	Occupiers	
			Simon Greville Howell Ship Cottage Churchill Lane Theddlethorpe Mablethorpe LN12 1PQ (trading as JR Howell and Sons)		Simon Greville Howell Ship Cottage Churchill Lane Theddlethorpe Mablethorpe LN12 1PQ (trading as JR Howell and Sons)	
34	34/1	Permanent acquisition of subsurface in approximately 1357 square metres of agricultural land (south of Grove Road, Theddlethorpe All Saints)	Adrian Joseph Howell Midmeadow Mablethorpe Road Theddlethorpe Mablethorpe LN12 1NQ (trading as JR Howell and Sons)  Julian Clive Howell The Grove Grove Road Theddlethorpe Mablethorpe LN12 1PD (trading as JR Howell and Sons)	None	Adrian Joseph Howell Midmeadow Mablethorpe Road Theddlethorpe Mablethorpe LN12 1NQ (trading as JR Howell and Sons)  Julian Clive Howell The Grove Grove Road Theddlethorpe Mablethorpe LN12 1PD (trading as JR Howell and Sons)	The Agricultural Mortgag Corporation plc Keens House Anton Mill Road Andover Hampshire SP10 2NQ (as Mortgagee for Simon Greville Howell, Adrian Joseph Howell and Julian Clive Howell) (in respect of land at Theddlethorpe, Mablethorpe)
			Simon Greville Howell Ship Cottage Churchill Lane Theddlethorpe Mablethorpe LN12 1PQ		Simon Greville Howell Ship Cottage Churchill Lane Theddlethorpe Mablethorpe LN12 1PQ	



Plans	Plot Ref	<b>Description of Land</b>		Category 1		Category 2
Sheet No.			Owners	Lessees or Tenants	Occupiers	
			(trading as JR Howell and Sons)		(trading as JR Howell and Sons)	
34	34/2	Permanent acquisition of subsurface in approximately 36 square metres of agricultural land and underground pipeline (south of Grove Road, Theddlethorpe All Saints)	Adrian Joseph Howell Midmeadow Mablethorpe Road Theddlethorpe Mablethorpe LN12 1NQ (trading as JR Howell and Sons)  Julian Clive Howell The Grove Grove Road Theddlethorpe Mablethorpe LN12 1PD (trading as JR Howell and Sons)  Simon Greville Howell Ship Cottage Churchill Lane Theddlethorpe Mablethorpe Mablethorpe LN12 1PQ (trading as JR Howell and Sons)	Uniper UK Gas Limited Compton House 2300 The Crescent Birmingham Business Park Birmingham B37 7YE (in respect of subsoil)	Adrian Joseph Howell Midmeadow Mablethorpe Road Theddlethorpe Mablethorpe LN12 1NQ (trading as JR Howell and Sons)  Julian Clive Howell The Grove Grove Road Theddlethorpe Mablethorpe LN12 1PD (trading as JR Howell and Sons)  Simon Greville Howell Ship Cottage Churchill Lane Theddlethorpe Mablethorpe LN12 1PQ (trading as JR Howell and Sons)  Uniper UK Gas Limited Compton House	The Agricultural Mortgage Corporation plc Keens House Anton Mill Road Andover Hampshire SP10 2NQ (as Mortgagee for Simon Greville Howell, Adrian Joseph Howell and Julia Clive Howell) (in respect of land at Theddlethorpe, Mablethorpe)



Plans Sheet No.	Plot Ref	Description of Land	Category 1			Category 2
			Owners	<b>Lessees or Tenants</b>	Occupiers	
					2300 The Crescent Birmingham Business Park Birmingham B37 7YE (in respect of subsoil)	
34	34/3	Permanent acquisition of subsurface in approximately 4458 square metres of agricultural land, drain and hedgerow (south of Grove Road, Theddlethorpe All Saints)	Adrian Joseph Howell Midmeadow Mablethorpe Road Theddlethorpe Mablethorpe LN12 1NQ (trading as JR Howell and Sons)  Julian Clive Howell The Grove Grove Road Theddlethorpe Mablethorpe LN12 1PD (trading as JR Howell and Sons)  Simon Greville Howell Ship Cottage Churchill Lane Theddlethorpe	None	Adrian Joseph Howell Midmeadow Mablethorpe Road Theddlethorpe Mablethorpe LN12 1NQ (trading as JR Howell and Sons)  Julian Clive Howell The Grove Grove Road Theddlethorpe Mablethorpe LN12 1PD (trading as JR Howell and Sons)  Simon Greville Howell Ship Cottage Churchill Lane Theddlethorpe	The Agricultural Mortgag Corporation plc Keens House Anton Mill Road Andover Hampshire SP10 2NQ (as Mortgagee for Simon Greville Howell, Adrian Joseph Howell and Juliar Clive Howell) (in respect of land at Theddlethorpe, Mablethorpe)



Plans	Plot Ref	nes and addresses for service Description of Land		Category 1		Category 2
Sheet No.			Owners	Lessees or Tenants	Occupiers	,
34	34/4	Permanent acquisition of subsurface in approximately 272 square metres of agricultural land, drain and hedgerow (south of Grove Road, Theddlethorpe All Saints)	Adrian Joseph Howell Midmeadow Mablethorpe Road Theddlethorpe Mablethorpe LN12 1NQ (trading as JR Howell and Sons)  Julian Clive Howell The Grove Grove Road Theddlethorpe Mablethorpe LN12 1PD (trading as JR Howell and Sons)  Simon Greville Howell Ship Cottage Churchill Lane Theddlethorpe Mablethorpe Mablethorpe	None	Adrian Joseph Howell Midmeadow Mablethorpe Road Theddlethorpe Mablethorpe LN12 1NQ (trading as JR Howell and Sons)  Julian Clive Howell The Grove Grove Road Theddlethorpe Mablethorpe LN12 1PD (trading as JR Howell and Sons)  Simon Greville Howell Ship Cottage Churchill Lane Theddlethorpe Mablethorpe Mablethorpe	Lincoln Diocesan Trust and Board of Finance Limited Edward King House Minster Yard Lincoln LN2 1PU (in respect of rights reserved by a Transfer dated 12 October 2015)  The Agricultural Mortgage Corporation plc Keens House Anton Mill Road Andover Hampshire SP10 2NQ (as Mortgagee for Simon Greville Howell, Julian Clive Howell and Adrian Joseph Howell) (in respect of land on the south east side of Grove Road, Theddlethorpe)
			LN12 1PQ (trading as JR Howell and Sons)		LN12 1PQ (trading as JR Howell and Sons)	
34	34/5	Permanent acquisition of subsurface in approximately 422 square metres of agricultural land,	Adrian Joseph Howell Midmeadow Mablethorpe Road Theddlethorpe	None	Adrian Joseph Howell Midmeadow Mablethorpe Road Theddlethorpe	The Agricultural Mortgage Corporation plc Keens House Anton Mill Road



	Part 1: Nam	nes and addresses for service	ce of each person with	Categories 1 and 2 as	defined in Section 57 of	of the 2008 Act
Plans	Plot Ref	<b>Description of Land</b>		Category 1		Category 2
Sheet No.			Owners	<b>Lessees or Tenants</b>	Occupiers	
		drain and hedgerow (south of Grove Road, Theddlethorpe All Saints)	Mablethorpe LN12 1NQ (trading as JR Howell and Sons)  Julian Clive Howell The Grove Grove Road Theddlethorpe Mablethorpe LN12 1PD (trading as JR Howell and Sons)  Simon Greville Howell Ship Cottage Churchill Lane Theddlethorpe Mablethorpe Mablethorpe LN12 1PQ (trading as JR Howell and Sons)		Mablethorpe LN12 1NQ (trading as JR Howell and Sons)  Julian Clive Howell The Grove Grove Road Theddlethorpe Mablethorpe LN12 1PD (trading as JR Howell and Sons)  Simon Greville Howell Ship Cottage Churchill Lane Theddlethorpe Mablethorpe Mablethorpe LN12 1PQ (trading as JR Howell and Sons)	Andover Hampshire SP10 2NQ (as Mortgagee for Simon Greville Howell, Adrian Joseph Howell and Julian Clive Howell) (in respect of land at Theddlethorpe, Mablethorpe)
34	34/6	Permanent acquisition of subsurface in approximately 144 square metres of agricultural land, drain and hedgerow (south of Grove Road, Theddlethorpe All Saints)	Adrian Joseph Howell Midmeadow Mablethorpe Road Theddlethorpe Mablethorpe LN12 1NQ (trading as JR Howell and Sons) Julian Clive Howell	None	Adrian Joseph Howell Midmeadow Mablethorpe Road Theddlethorpe Mablethorpe LN12 1NQ (trading as JR Howell and Sons) Julian Clive Howell	The Agricultural Mortgage Corporation plc Keens House Anton Mill Road Andover Hampshire SP10 2NQ (as Mortgagee for Simon Greville Howell, Adrian



Plans	Plot Ref	<b>Description of Land</b>		Category 1		Category 2
Sheet No.			Owners	Lessees or Tenants	Occupiers	
			The Grove Grove Road Theddlethorpe Mablethorpe LN12 1PD (trading as JR Howell and Sons) Simon Greville Howell Ship Cottage Churchill Lane Theddlethorpe Mablethorpe LN12 1PQ (trading as JR Howell and Sons)		The Grove Grove Road Theddlethorpe Mablethorpe LN12 1PD (trading as JR Howell and Sons) Simon Greville Howell Ship Cottage Churchill Lane Theddlethorpe Mablethorpe LN12 1PQ (trading as JR Howell and Sons)	Joseph Howell and Julian Clive Howell) (in respect of land at Theddlethorpe, Mablethorpe)
34	34/7	Permanent acquisition of subsurface in approximately 11 square metres of agricultural land, underground pipeline, drain and hedgerow (south of Grove Road, Theddlethorpe All Saints)	Adrian Joseph Howell Midmeadow Mablethorpe Road Theddlethorpe Mablethorpe LN12 1NQ (trading as JR Howell and Sons)  Julian Clive Howell The Grove Grove Road Theddlethorpe Mablethorpe LN12 1PD	Uniper UK Gas Limited Compton House 2300 The Crescent Birmingham Business Park Birmingham B37 7YE (in respect of subsoil)	Adrian Joseph Howell Midmeadow Mablethorpe Road Theddlethorpe Mablethorpe LN12 1NQ (trading as JR Howell and Sons)  Julian Clive Howell The Grove Grove Road Theddlethorpe Mablethorpe LN12 1PD	The Agricultural Mortgage Corporation plc Keens House Anton Mill Road Andover Hampshire SP10 2NQ (as Mortgagee for Simon Greville Howell, Adrian Joseph Howell and Julian Clive Howell) (in respect of land at Theddlethorpe, Mablethorpe)



Plans	Plot Ref	<b>Description of Land</b>		Category 1		Category 2
Sheet No.			Owners	Lessees or Tenants	Occupiers	
			(trading as JR Howell and Sons)		(trading as JR Howell and Sons)	
			Simon Greville Howell Ship Cottage Churchill Lane Theddlethorpe Mablethorpe LN12 1PQ (trading as JR Howell and Sons)		Simon Greville Howell Ship Cottage Churchill Lane Theddlethorpe Mablethorpe LN12 1PQ (trading as JR Howell and Sons)  Uniper UK Gas Limited Compton House 2300 The Crescent Birmingham Business Park Birmingham B37 7YE	
34	34/8	Permanent acquisition of subsurface in approximately 25 square metres of agricultural land, drain and hedgerow (south of Grove Road, Theddlethorpe All Saints)	Adrian Joseph Howell Midmeadow Mablethorpe Road Theddlethorpe Mablethorpe LN12 1NQ (trading as JR Howell and Sons)  Julian Clive Howell The Grove	None	(in respect of subsoil)  Adrian Joseph Howell  Midmeadow  Mablethorpe Road  Theddlethorpe  Mablethorpe  LN12 1NQ  (trading as JR Howell and Sons)  Julian Clive Howell The Grove	Lincoln Diocesan Trust and Board of Finance Limited Edward King House Minster Yard Lincoln LN2 1PU (in respect of rights reserved by a Transfer dated 12 October 2015) The Agricultural Mortgage



Plans	Plot Ref	Description of Land		Category 1		Category 2
Sheet No.			Owners	Lessees or Tenants	Occupiers	
			Theddlethorpe Mablethorpe LN12 1PD (trading as JR Howell and Sons)  Simon Greville Howell Ship Cottage Churchill Lane Theddlethorpe Mablethorpe LN12 1PQ (trading as JR Howell and Sons)		Theddlethorpe Mablethorpe LN12 1PD (trading as JR Howell and Sons)  Simon Greville Howell Ship Cottage Churchill Lane Theddlethorpe Mablethorpe LN12 1PQ (trading as JR Howell and Sons)	Keens House Anton Mill Road Andover Hampshire SP10 2NQ (as Mortgagee for Simon Greville Howell, Julian Cliv Howell and Adrian Joseph Howell) (in respect of land on the south east side of Grove Road, Theddlethorpe)
34	34/9	Permanent acquisition of subsurface in approximately 8 square metres of agricultural land, hedgerow, drain and underground pipeline (south of Grove Road, Theddlethorpe All Saints)	Adrian Joseph Howell Midmeadow Mablethorpe Road Theddlethorpe Mablethorpe LN12 1NQ (trading as JR Howell and Sons)  Julian Clive Howell The Grove Grove Road Theddlethorpe Mablethorpe LN12 1PD (trading as JR Howell and Sons)	Uniper UK Gas Limited Compton House 2300 The Crescent Birmingham Business Park Birmingham B37 7YE (in respect of subsoil)	Adrian Joseph Howell Midmeadow Mablethorpe Road Theddlethorpe Mablethorpe LN12 1NQ (trading as JR Howell and Sons)  Julian Clive Howell The Grove Grove Road Theddlethorpe Mablethorpe LN12 1PD (trading as JR Howell and Sons)	None



Plans	Plot Ref	nes and addresses for service Description of Land		Category 1		Category 2
Sheet No.			Owners	Lessees or Tenants	Occupiers	
			Simon Greville Howell Ship Cottage Churchill Lane Theddlethorpe Mablethorpe LN12 1PQ (trading as JR Howell and Sons)		Simon Greville Howell Ship Cottage Churchill Lane Theddlethorpe Mablethorpe LN12 1PQ (trading as JR Howell and Sons)  Uniper UK Gas Limited Compton House 2300 The Crescent Birmingham Business Park Birmingham B37 7YE (in respect of subsoil)	
34	34/10	Permanent acquisition of subsurface in approximately 13140 square metres of agricultural land, drain and hedgerow (south of Grove Road, Theddlethorpe All Saints)	Adrian Joseph Howell Midmeadow Mablethorpe Road Theddlethorpe Mablethorpe LN12 1NQ (trading as JR Howell and Sons)  Julian Clive Howell The Grove Grove Road Theddlethorpe	None	Adrian Joseph Howell Midmeadow Mablethorpe Road Theddlethorpe Mablethorpe LN12 1NQ (trading as JR Howell and Sons)  Julian Clive Howell The Grove Grove Road Theddlethorpe	Lincoln Diocesan Trust and Board of Finance Limited Edward King House Minster Yard Lincoln LN2 1PU (in respect of rights reserved by a Transfer dated 12 October 2015) The Agricultural Mortgage Corporation plc Keens House



Plans	Plot Ref	<b>Description of Land</b>		Category 1		Category 2
Sheet No.			Owners	Lessees or Tenants	Occupiers	
			Mablethorpe LN12 1PD (trading as JR Howell and Sons)  Simon Greville Howell Ship Cottage Churchill Lane Theddlethorpe Mablethorpe LN12 1PQ (trading as JR Howell and Sons)		Mablethorpe LN12 1PD (trading as JR Howell and Sons)  Simon Greville Howell Ship Cottage Churchill Lane Theddlethorpe Mablethorpe LN12 1PQ (trading as JR Howell and Sons)	Anton Mill Road Andover Hampshire SP10 2NQ (as Mortgagee for Simon Greville Howell, Julian Cli Howell and Adrian Joseph Howell) (in respect of land on the south east side of Grove Road, Theddlethorpe)
34	34/11	Permanent acquisition of subsurface in approximately 7956 square metres of agricultural land, drain and hedgerow (south of Groves Road, Theddlethorpe All Saints)	Benjamin Joseph Unsworth Wolfs End Grove Road Theddlethorpe Mablethorpe LN12 1PD (trading as RAD Unsworth Partnership)  Irene Unsworth White House Farm Main Road Saltfleetby Louth LN11 7SN (trading as RAD Unsworth Partnership)	None	Benjamin Joseph Unsworth Wolfs End Grove Road Theddlethorpe Mablethorpe LN12 1PD (trading as RAD Unsworth Partnership)  Irene Unsworth White House Farm Main Road Saltfleetby Louth LN11 7SN (trading as RAD Unsworth Partnership)	The Agricultural Mortgage Corporation plc Keens House Anton Mill Road Andover Hampshire SP10 2NQ (as Mortgagee for Robert Anthony David Unsworth) (in respect of land on the South East side of Grove Road, Theddlethorpe)



Plans	Plot Ref	Description of Land		Category 1		Category 2
Sheet No.			Owners	Lessees or Tenants	Occupiers	
			Robert Unsworth White House Farm Main Road Saltfleetby Louth LN11 7SN (trading as RAD Unsworth Partnership)		Robert Unsworth White House Farm Main Road Saltfleetby Louth LN11 7SN (trading as RAD Unsworth Partnership)	
34	34/12	Permanent acquisition of subsurface in approximately 8194 square metres of agricultural land, drain and hedgerow (south of Grove Road, Theddlethorpe All Saints)	Adrian Joseph Howell Midmeadow Mablethorpe Road Theddlethorpe Mablethorpe LN12 1NQ (trading as JR Howell and Sons)  Julian Clive Howell The Grove Grove Road Theddlethorpe Mablethorpe LN12 1PD (trading as JR Howell and Sons)	None	Adrian Joseph Howell Midmeadow Mablethorpe Road Theddlethorpe Mablethorpe LN12 1NQ (trading as JR Howell and Sons)  Julian Clive Howell The Grove Grove Road Theddlethorpe Mablethorpe LN12 1PD (trading as JR Howell and Sons)	None
			Simon Greville Howell Ship Cottage Churchill Lane Theddlethorpe Mablethorpe LN12 1PQ		Simon Greville Howell Ship Cottage Churchill Lane Theddlethorpe Mablethorpe LN12 1PQ	



Plans	Plot Ref	<b>Description of Land</b>		Category 1		Category 2
Sheet No.			Owners	Lessees or Tenants	Occupiers	
			(trading as JR Howell and Sons)		(trading as JR Howell and Sons)	
34	34/13	Permanent acquisition of subsurface in approximately 10758 square metres of agricultural land, drain and hedgerow (south of Grove Road, Theddlethorpe All Saints)	Frederick Winston Howell The Woodlands Main Road Theddlethorpe Mablethorpe Lincolnshire LN12 1NQ  Julian Clive Howell The Grove Grove Road Theddlethorpe Mablethorpe LN12 1PD (trading as JR Howell and Sons)  Simon Greville Howell Ship Cottage Churchill Lane Theddlethorpe Mablethorpe LN12 1PQ (as executor for Joyce Rollinson Howell) (trading as JR Howell and Sons)	Rick Howell Farms Limited The Woodlands Main Road Theddlethorpe Lincolnshire LN12 1NQ	Julian Clive Howell The Grove Grove Road Theddlethorpe Mablethorpe LN12 1PD (trading as JR Howell and Sons)  Rick Howell Farms Limited The Woodlands Main Road Theddlethorpe Lincolnshire LN12 1NQ  Simon Greville Howell Ship Cottage Churchill Lane Theddlethorpe Mablethorpe LN12 1PQ (as executor for Joyce Rollinson Howell) (trading as JR Howell and Sons)	None



Plans	Plot Ref	<b>Description of Land</b>		Category 1		Category 2
Sheet No.			Owners	Lessees or Tenants	Occupiers	
34	34/14	Permanent acquisition of subsurface in approximately 8749 square metres of agricultural land, drain and hedgerow (south of Grove Road, Theddlethorpe All Saints)	Simon Greville Howell Ship Cottage Churchill Lane Theddlethorpe Mablethorpe LN12 1PQ (trading as JR Howell and Sons)	None	Simon Greville Howell Ship Cottage Churchill Lane Theddlethorpe Mablethorpe LN12 1PQ (trading as JR Howell and Sons)	None
34	34/15	Permanent acquisition of subsurface in approximately 11373 square metres of agricultural land, drain and hedgerow (west of Mill Road, Theddlethorpe All Saints)	Frederick Winston Howell The Woodlands Main Road Theddlethorpe Mablethorpe Lincolnshire LN12 1NQ  Julian Clive Howell The Grove Grove Road Theddlethorpe Mablethorpe LN12 1PD (trading as JR Howell and Sons)  Simon Greville Howell Ship Cottage Churchill Lane Theddlethorpe Mablethorpe	Rick Howell Farms Limited The Woodlands Main Road Theddlethorpe Lincolnshire LN12 1NQ	Julian Clive Howell The Grove Grove Road Theddlethorpe Mablethorpe LN12 1PD (trading as JR Howell and Sons)  Rick Howell Farms Limited The Woodlands Main Road Theddlethorpe Lincolnshire LN12 1NQ  Simon Greville Howell Ship Cottage Churchill Lane Theddlethorpe Mablethorpe LN12 1PQ	None



Plans	Plot Ref	<b>Description of Land</b>	Category 1			Category 2
Sheet No.			Owners	Lessees or Tenants	Occupiers	
			(as executor for Joyce Rollinson Howell) (trading as JR Howell and Sons)		(as executor for Joyce Rollinson Howell) (trading as JR Howell and Sons)	
34	34/16	Permanent acquisition of subsurface in approximately 3539 square metres of agricultural land, drain and hedgerow (west of Mill Road, Theddlethorpe All Saints)	Frederick Winston Howell The Woodlands Main Road Theddlethorpe Mablethorpe Lincolnshire LN12 1NQ  Julian Clive Howell The Grove Grove Road Theddlethorpe Mablethorpe LN12 1PD (trading as JR Howell and Sons)  Simon Greville Howell Ship Cottage Churchill Lane Theddlethorpe Mablethorpe LN12 1PQ (as executor for Joyce Rollinson Howell) (trading as JR Howell and Sons)	Rick Howell Farms Limited The Woodlands Main Road Theddlethorpe Lincolnshire LN12 1NQ	Julian Clive Howell The Grove Grove Road Theddlethorpe Mablethorpe LN12 1PD (trading as JR Howell and Sons)  Rick Howell Farms Limited The Woodlands Main Road Theddlethorpe Lincolnshire LN12 1NQ  Simon Greville Howell Ship Cottage Churchill Lane Theddlethorpe Mablethorpe LN12 1PQ (as executor for Joyce Rollinson Howell) (trading as JR Howell and Sons)	None



Plans	Plot Ref	Description of Land		Category 1		Category 2
Sheet No.			Owners	Lessees or Tenants	Occupiers	
34	34/17	Permanent acquisition of subsurface in approximately 931 square metres of public road (Mill Road), verges and hedgerow (Theddlethorpe All Saints)	Frederick Winston Howell The Woodlands Main Road Theddlethorpe Mablethorpe Lincolnshire LN12 1NQ (in respect of subsoil to half width)  Julian Clive Howell The Grove Grove Road Theddlethorpe Mablethorpe LN12 1PD (in respect of subsoil to half width)  Lincolnshire County Council County Offices Newland Lincoln LN1 1YL (as highway authority)  Simon Greville Howell Ship Cottage Churchill Lane Theddlethorpe	None	Lincolnshire County Council County Offices Newland Lincoln LN1 1YL (as highway authority)	BT Limited 1 Braham Street London E1 8EE (in respect of apparatus)



Plans	Plot Ref	<b>Description of Land</b>		Category 1		Category 2
Sheet No.			Owners	Lessees or Tenants	Occupiers	
			Mablethorpe LN12 1PQ (as executor for Joyce Rollinson Howell) (in respect of subsoil to half width)			
34	34/18	Permanent acquisition of subsurface in approximately 258 square metres of public road (Mill Road), verge, hedgerow and drain (Theddlethorpe All Saints)	Adrian Joseph Howell Midmeadow Mablethorpe Road Theddlethorpe Mablethorpe LN12 1NQ (trading as JR Howell and Sons) (in respect of subsoil to half width)  Dallas Charles Howell 98 Victoria Road Mablethorpe LN12 2AJ (in respect of subsoil to half width)  Julian Clive Howell The Grove Grove Road Theddlethorpe Mablethorpe LN12 1PD	None	Lincolnshire County Council County Offices Newland Lincoln LN1 1YL (as highway authority)	BT Limited 1 Braham Street London E1 8EE (in respect of apparatus)  Northern Powergrid Limit Lloyds Court 78 Grey Street Newcastle upon Tyne NE1 6AF (in respect of apparatus)



Plans	Plot Ref	Description of Land		Category 1		Category 2
Sheet No.			Owners	Lessees or Tenants	Occupiers	
			(in respect of subsoil to half width)			
			Lincolnshire County Council County Offices Newland Lincoln LN1 1YL (as highway authority)  Simon Greville Howell Ship Cottage Churchill Lane Theddlethorpe Mablethorpe LN12 1PQ (trading as JR Howell and Sons) (in respect of subsoil to half width)			
34	34/19	Permanent acquisition of subsurface in approximately 17256 square metres of agricultural land, drain and verge (east of Mill Road, Theddlethorpe All Saints)	Adrian Joseph Howell Midmeadow Mablethorpe Road Theddlethorpe Mablethorpe LN12 1NQ (trading as JR Howell and Sons) Dallas Charles Howell	None	Adrian Joseph Howell Midmeadow Mablethorpe Road Theddlethorpe Mablethorpe LN12 1NQ (trading as JR Howell and Sons) Julian Clive Howell	Unknown (in respect of rights reserved by a Transfer dated 13 October 2000)



Plans	Plot Ref	<b>Description of Land</b>		Category 1		Category 2
Sheet No.			Owners	Lessees or Tenants	Occupiers	
			Mablethorpe LN12 2AJ  Julian Clive Howell The Grove Grove Road Theddlethorpe Mablethorpe LN12 1PD (trading as JR Howell and Sons)  Simon Greville Howell Ship Cottage Churchill Lane Theddlethorpe Mablethorpe LN12 1PQ (trading as JR Howell and Sons)		Grove Road Theddlethorpe Mablethorpe LN12 1PD (trading as JR Howell and Sons)  Simon Greville Howell Ship Cottage Churchill Lane Theddlethorpe Mablethorpe LN12 1PQ (trading as JR Howell and Sons)	
34	34/20	Permanent acquisition of subsurface in approximately 13901 square metres of agricultural land, public footpath (No.250/2), drain and verge (east of Mill Road, Theddlethorpe All Saints)	Adrian Joseph Howell Midmeadow Mablethorpe Road Theddlethorpe Mablethorpe LN12 1NQ (trading as JR Howell and Sons)  Dallas Charles Howell 98 Victoria Road Mablethorpe	None	Adrian Joseph Howell Midmeadow Mablethorpe Road Theddlethorpe Mablethorpe LN12 1NQ (trading as JR Howell and Sons)  Julian Clive Howell The Grove Grove Road	None



Plans	Plot Ref	<b>Description of Land</b>		Category 1		Category 2
Sheet No.			Owners	Lessees or Tenants	Occupiers	
			Julian Clive Howell The Grove Grove Road Theddlethorpe Mablethorpe LN12 1PD (trading as JR Howell and Sons)  Simon Greville Howell Ship Cottage Churchill Lane Theddlethorpe Mablethorpe LN12 1PQ (trading as JR Howell and Sons)		Theddlethorpe Mablethorpe LN12 1PD (trading as JR Howell and Sons)  Lincolnshire County Council County Offices Newland Lincoln LN1 1YL (in respect of public footpath No.250/2)  Simon Greville Howell Ship Cottage Churchill Lane Theddlethorpe Mablethorpe LN12 1PQ (trading as JR Howell and Sons)	
34	34/21	Permanent acquisition of subsurface in approximately 256 square metres of agricultural land and underground pipeline (east of Mill Road, Theddlethorpe All Saints)	Adrian Joseph Howell Midmeadow Mablethorpe Road Theddlethorpe Mablethorpe LN12 1NQ (trading as JR Howell and Sons)	Saltfleetby Energy Limited Building 3 Chiswick Park 566 Chiswick High Road London W4 5YA (in respect of subsoil)	Adrian Joseph Howell Midmeadow Mablethorpe Road Theddlethorpe Mablethorpe LN12 1NQ (trading as JR Howell and Sons)	Law Debenture Trust Corporation P.L.C. (The) 8th Floor 100 Bishopsgate London EC2N 4AG (in respect of a registered charge contained in a



Plans	Plot Ref	<b>Description of Land</b>		Category 1		Category 2
Sheet No.			Owners	Lessees or Tenants	Occupiers	
			Dallas Charles Howell 98 Victoria Road Mablethorpe LN12 2AJ  Julian Clive Howell The Grove Grove Road Theddlethorpe Mablethorpe LN12 1PD (trading as JR Howell and Sons)  Simon Greville Howell Ship Cottage Churchill Lane Theddlethorpe Mablethorpe LN12 1PQ (trading as JR Howell and Sons)		Julian Clive Howell The Grove Grove Road Theddlethorpe Mablethorpe LN12 1PD (trading as JR Howell and Sons)  Saltfleetby Energy Limited Building 3 Chiswick Park 566 Chiswick High Road London W4 5YA (in respect of subsoil)  Simon Greville Howell Ship Cottage Churchill Lane Theddlethorpe Mablethorpe LN12 1PQ (trading as JR Howell and Sons)	Debenture dated 17 May 2021)
34	34/22	Permanent acquisition of subsurface in approximately 20033 square metres of agricultural land, drain and	Adrian Joseph Howell Midmeadow Mablethorpe Road Theddlethorpe Mablethorpe	None	Adrian Joseph Howell Midmeadow Mablethorpe Road Theddlethorpe Mablethorpe	Northern Powergrid Limite Lloyds Court 78 Grey Street Newcastle upon Tyne NE1 6AF



Plans	Plot Ref	<b>Description of Land</b>		Category 1		Category 2
Sheet No.			Owners	Lessees or Tenants	Occupiers	
		verge (east of Mill Road, Theddlethorpe All Saints)	LN12 1NQ (trading as JR Howell and Sons)  Dallas Charles Howell 98 Victoria Road Mablethorpe LN12 2AJ  Julian Clive Howell The Grove Grove Road Theddlethorpe LN12 1PD (trading as JR Howell and Sons)  Simon Greville Howell Ship Cottage Churchill Lane Theddlethorpe LN12 1PQ (trading as JR Howell and Sons)		LN12 1NQ (trading as JR Howell and Sons)  Julian Clive Howell The Grove Grove Road Theddlethorpe Mablethorpe LN12 1PD (trading as JR Howell and Sons)  Simon Greville Howell Ship Cottage Churchill Lane Theddlethorpe Mablethorpe LN12 1PQ (trading as JR Howell and Sons)	(in respect of apparatus)
34	34/23	Permanent acquisition of subsurface in approximately 5800 square metres of agricultural land, public footpath (No.249/1) and drain (east of Mill	Adrian Joseph Howell Midmeadow Mablethorpe Road Theddlethorpe Mablethorpe LN12 1NQ	None	Adrian Joseph Howell Midmeadow Mablethorpe Road Theddlethorpe Mablethorpe LN12 1NQ	Unknown (in respect of rights grand by a Conveyance dated of June 1989)



Plans	Plot Ref	Description of Land		Category 1		Category 2
Sheet No.			Owners	Lessees or Tenants	Occupiers	
		Road, Theddlethorpe All Saints)	(trading as JR Howell and Sons)		(trading as JR Howell and Sons)	
			Dallas Charles Howell 98 Victoria Road Mablethorpe LN12 2AJ  Julian Clive Howell The Grove Grove Road Theddlethorpe Mablethorpe LN12 1PD (trading as JR Howell and Sons)  Simon Greville Howell Ship Cottage Churchill Lane Theddlethorpe Mablethorpe LN12 1PQ (trading as JR Howell and Sons)		Julian Clive Howell The Grove Grove Road Theddlethorpe Mablethorpe LN12 1PD (trading as JR Howell and Sons)  Lincolnshire County Council County Offices Newland Lincoln LN1 1YL (in respect of public footpath No.249/1)  Simon Greville Howell Ship Cottage Churchill Lane Theddlethorpe Mablethorpe LN12 1PQ (trading as JR Howell and Sons)	
34	34/24	Permanent acquisition of subsurface in approximately 10984	Simon Greville Howell Ship Cottage Churchill Lane	None	Lincolnshire County Council County Offices	None



Plans	Plot Ref	<b>Description of Land</b>		Category 1		Category 2
Sheet No.			Owners	Lessees or Tenants	Occupiers	
		square metres of agricultural land, public footpath (No.249/1), verge and drain (east of Mill Road, Theddlethorpe All Saints)	Theddlethorpe Mablethorpe LN12 1PQ (trading as JR Howell and Sons)		Newland Lincoln LN1 1YL (in respect of public footpath No.249/1)  Lindsey Marsh Internal Drainage Board Wellington House Manby Park Manby Louth LN11 8UU (in respect of drain)  Simon Greville Howell Ship Cottage Churchill Lane Theddlethorpe Mablethorpe LN12 1PQ (trading as JR Howell and Sons)	
34	34/25	Permanent acquisition of subsurface in approximately 2166 square metres of agricultural land, drain and verge (east of Mill Road, Theddlethorpe All Saints)	Simon Greville Howell Ship Cottage Churchill Lane Theddlethorpe Mablethorpe LN12 1PQ (trading as JR Howell and Sons)	None	Lindsey Marsh Internal Drainage Board Wellington House Manby Park Manby Louth LN11 8UU	None



Plans	Plot Ref	Description of Land		Category 1		Category 2
Sheet No.			Owners	Lessees or Tenants	Occupiers	
					(in respect of drain)  Simon Greville Howell Ship Cottage Churchill Lane Theddlethorpe Mablethorpe LN12 1PQ (trading as JR Howell and Sons)	
34	34/26	Permanent acquisition of subsurface in approximately 2884 square metres of agricultural land and hedgerow (east of Mill Road, Theddlethorpe All Saints)	Simon Greville Howell Ship Cottage Churchill Lane Theddlethorpe Mablethorpe LN12 1PQ (trading as JR Howell and Sons)	None	Simon Greville Howell Ship Cottage Churchill Lane Theddlethorpe Mablethorpe LN12 1PQ (trading as JR Howell and Sons)	None
35	35/1	Permanent acquisition of subsurface in approximately 7085 square metres of agricultural land and hedgerow (west of Mablethorpe Road, A1031, Theddlethorpe St Helen)	Simon Greville Howell Ship Cottage Churchill Lane Theddlethorpe Mablethorpe LN12 1PQ (trading as JR Howell and Sons)	None	Simon Greville Howell Ship Cottage Churchill Lane Theddlethorpe Mablethorpe LN12 1PQ (trading as JR Howell and Sons)	None
35	35/2	Temporary possession and use of approximately 911 square metres of agricultural land (west of	Simon Greville Howell Ship Cottage Churchill Lane Theddlethorpe	None	Simon Greville Howell Ship Cottage Churchill Lane Theddlethorpe	None



Plans	Plot Ref	nes and addresses for service Description of Land		Category 1		Category 2
Sheet No.			Owners	Lessees or Tenants	Occupiers	3 ,
		Mablethorpe Road, A1031, Theddlethorpe St Helen)	Mablethorpe LN12 1PQ (trading as JR Howell and Sons)		Mablethorpe LN12 1PQ (trading as JR Howell and Sons)	
35	35/3	Temporary possession and use of approximately 766 square metres of access track, hardstanding and drain (west of Mablethorpe Road, A1031, Theddlethorpe St Helen)	Simon Greville Howell Ship Cottage Churchill Lane Theddlethorpe Mablethorpe LN12 1PQ (trading as JR Howell and Sons)	None	Lindsey Marsh Internal Drainage Board Wellington House Manby Park Manby Louth LN11 8UU (in respect of drain)  Simon Greville Howell Ship Cottage Churchill Lane Theddlethorpe Mablethorpe LN12 1PQ (trading as JR Howell and Sons)	None
35	35/4	Temporary possession and use of approximately 34 square metres of residential garden, drain and hedgerow (west of Mablethorpe Road, A1031, Theddlethorpe St Helen)	John Inniss The Poplars Mablethorpe Road Theddlethorpe Mablethorpe LN12 1NJ Theresa Waylitt The Poplars	None	John Inniss The Poplars Mablethorpe Road Theddlethorpe Mablethorpe LN12 1NJ	Northern Powergrid Limited Lloyds Court 78 Grey Street Newcastle upon Tyne NE1 6AF (in respect of apparatus)



Plans	Plot Ref	<b>Description of Land</b>		Category 1		Category 2
Sheet No.			Owners	Lessees or Tenants	Occupiers	
			Mablethorpe Road Theddlethorpe Mablethorpe LN12 1NJ		Lindsey Marsh Internal Drainage Board Wellington House Manby Park Manby Louth LN11 8UU (in respect of drain)  Theresa Waylitt The Poplars Mablethorpe Road Theddlethorpe Mablethorpe LN12 1NJ	
35	35/5	Permanent acquisition of subsurface in approximately 243 square metres of drain (west of Mablethorpe Road, A1031, Theddlethorpe St Helen)	Simon Greville Howell Ship Cottage Churchill Lane Theddlethorpe Mablethorpe LN12 1PQ (trading as JR Howell and Sons)	None	Lindsey Marsh Internal Drainage Board Wellington House Manby Park Manby Louth LN11 8UU (in respect of drain) Simon Greville Howell Ship Cottage Churchill Lane Theddlethorpe Mablethorpe LN12 1PQ	None



Plans	Plot Ref	f Description of Land		Category 1		Category 2
Sheet No.			Owners	Lessees or Tenants	Occupiers	
					(trading as JR Howell and Sons)	
35	35/6	Temporary possession and use of approximately 381 square metres of access splay and verges (west of Mablethorpe Road, A1031, Theddlethorpe St Helen)	John Inniss The Poplars Mablethorpe Road Theddlethorpe Mablethorpe LN12 1NJ (in respect of subsoil)  Lincolnshire County Council County Offices Newland Lincoln LN1 1YL (as highway authority)  Simon Greville Howell Ship Cottage Churchill Lane Theddlethorpe Mablethorpe LN12 1PQ (trading as JR Howell and Sons) (in respect of subsoil)  Theresa Waylitt The Poplars Mablethorpe Road Theddlethorpe	None	Lincolnshire County Council County Offices Newland Lincoln LN1 1YL (as highway authority)	BT Limited 1 Braham Street London E1 8EE (in respect of apparatus)  Northern Powergrid Limite Lloyds Court 78 Grey Street Newcastle upon Tyne NE1 6AF (in respect of apparatus)



Plans	Plot Ref	<b>Description of Land</b>		Category 1		Category 2
Sheet No.			Owners	Lessees or Tenants	Occupiers	
			Mablethorpe LN12 1NJ (in respect of subsoil)			
35	35/7	Permanent acquisition of subsurface in approximately 2029 square metres of public road (Mablethorpe Road, A1031) and verges (Theddlethorpe St Helen)	Lincolnshire County Council County Offices Newland Lincoln LN1 1YL (as highway authority)  Neil Tuxworth Silvadale Market Rasen Road South Elkington Louth LN11 ORU (as executor for Doris Elizabeth Tuxworth) (in respect of subsoil to half width)  Simon Greville Howell Ship Cottage Churchill Lane Theddlethorpe Mablethorpe LN12 1PQ (trading as JR Howell and Sons) (in respect of subsoil	None	Lincolnshire County Council County Offices Newland Lincoln LN1 1YL (as highway authority)	BT Limited 1 Braham Street London E1 8EE (in respect of apparatus



Plans	Plot Ref	<b>Description of Land</b>		Category 1		Category 2
Sheet No.			Owners	Lessees or Tenants	Occupiers	
35	35/8	Permanent acquisition of approximately 250 square metres of verge and hedgerow (east of Mablethorpe Road, A1031, Theddlethorpe St Helen)	Lincolnshire County Council County Offices Newland Lincoln LN1 1YL (as highway authority) Neil Tuxworth Silvadale Market Rasen Road South Elkington Louth LN11 ORU (as executor for Doris Elizabeth Tuxworth) (in respect of subsoil)	None	Lincolnshire County Council County Offices Newland Lincoln LN1 1YL (as highway authority)	None
35	35/9	Temporary possession and use of approximately 48 square metres of public road (Mablethorpe Road, A1031), verge and access splay (Theddlethorpe St Helen)	Andrew Paul Tempest Harpsbridge House Harps Bridge Lane Theddlethorpe Mablethorpe LN12 1NL (in respect of subsoil)  Jeanette Louise Tempest Harpsbridge House Harps Bridge Lane Theddlethorpe Mablethorpe	None	Lincolnshire County Council County Offices Newland Lincoln LN1 1YL (as highway authority)	BT Limited 1 Braham Street London E1 8EE (in respect of apparatus)



Plans	Plot Ref	<b>Description of Land</b>		Category 1		Category 2
Sheet No.			Owners	Lessees or Tenants	Occupiers	
			LN12 1NL			
			(in respect of subsoil)			
			Katherine Mary Barker			
			Olcote House			
			Harpsbridge Lane			
			Theddlethorpe			
			Mablethorpe Lincolnshire			
			LN12 1NL			
			(in respect of subsoil)			
			Lincolnshire County Council			
			County Offices			
			Newland			
			Lincoln			
			LN1 1YL			
			(as highway authority)			
			Paul Jarvis			
			Harpsbridge Cottage			
			Harpsbridge Lane			
			Theddlethorpe			
			Mablethorpe LN12 1NL			
			(in respect of subsoil)			
			,			
			Sharon Jarvis			
			Harpsbridge Cottage			
			Harpsbridge Lane Theddlethorpe			
			Mablethorpe			



Plans	Plot Ref	Description of Land		Category 1		Category 2
Sheet No.			Owners	Lessees or Tenants	Occupiers	
			LN12 1NL (in respect of subsoil)			
35	35/10	Temporary possession and use of approximately 40 square metres of drain (The Cut) and verge (east of Mablethorpe Road, A1031, Theddlethorpe St Helen)	Andrew Paul Tempest Harpsbridge House Harps Bridge Lane Theddlethorpe Mablethorpe LN12 1NL (as riparian owner up to half width)  Jeanette Louise Tempest Harpsbridge House Harps Bridge Lane Theddlethorpe Mablethorpe LN12 1NL (as riparian owner up to half width)  Katherine Mary Barker Olcote House Harpsbridge Lane Theddlethorpe Mablethorpe Mablethorpe Lincolnshire LN12 1NL (as riparian owner up to half width)  Neil Tuxworth	None	Lindsey Marsh Internal Drainage Board Wellington House Manby Park Manby Louth LN11 8UU (in respect of drain)	None



Plans	Plot Ref	Description of Land		Category 1		Category 2
Sheet No.			Owners	Lessees or Tenants	Occupiers	
			Silvadale Market Rasen Road South Elkington Louth LN11 ORU (as executor for Doris Elizabeth Tuxworth) (as riparian owner up to half width)  Paul Jarvis Harpsbridge Cottage Harpsbridge Lane Theddlethorpe Mablethorpe LN12 1NL (as riparian owner up to half width)  Sharon Jarvis Harpsbridge Cottage Harpsbridge Cottage Harpsbridge Cottage			
			Theddlethorpe Mablethorpe LN12 1NL (as riparian owner up to half width)			
35	35/11	Temporary possession and use of approximately 47 square metres of private road (Harpsbridge Lane) and verge (east of	Andrew Paul Tempest Harpsbridge House Harps Bridge Lane Theddlethorpe Mablethorpe	None	Andrew Paul Tempest Harpsbridge House Harps Bridge Lane Theddlethorpe Mablethorpe	BT Limited 1 Braham Street London E1 8EE (in respect of apparatus



Plans	ot Ref Description of Land	Description of Land	Category 1		Category 2
Sheet No.		Owners Le	essees or Tenants	Occupiers	
		Mablethorpe Road, A1031, Theddlethorpe St Helen)  LN12 1NL  Jeanette Louise Tempest Harpsbridge House Harps Bridge Lane Theddlethorpe Mablethorpe LN12 1NL  Katherine Mary Barker Olcote House Harpsbridge Lane Theddlethorpe Mablethorpe Lincolnshire LN12 1NL  Paul Jarvis Harpsbridge Cottage Harpsbridge Lane Theddlethorpe Mablethorpe LN12 1NL  Sharon Jarvis Harpsbridge Cottage Harpsbridge Cottage Harpsbridge Cottage Harpsbridge Cottage Harpsbridge Cottage Harpsbridge Lane Theddlethorpe Mablethorpe LN12 1NL		LN12 1NL  Jeanette Louise Tempest Harpsbridge House Harps Bridge Lane Theddlethorpe Mablethorpe LN12 1NL  Katherine Mary Barker Olcote House Harpsbridge Lane Theddlethorpe Mablethorpe Lincolnshire LN12 1NL  Paul Jarvis Harpsbridge Cottage Harpsbridge Lane Theddlethorpe Mablethorpe LN12 1NL  Sharon Jarvis Harpsbridge Cottage Harpsbridge Lane Theddlethorpe LN12 1NL  Sharon Jarvis Harpsbridge Lane Theddlethorpe LN12 1NL	



	Part 1: Nam	es and addresses for services	ce of each person with	Categories 1 and 2 as	defined in Section 57	of the 2008 Act
Plans	Plot Ref	<b>Description of Land</b>		Category 1		Category 2
Sheet No.			Owners	Lessees or Tenants	Occupiers	
35	35/12	Permanent acquisition of subsurface in approximately 28066 square metres of agricultural land and hedgerow (east of Mablethorpe Road, A1031, Theddlethorpe St Helen)	Neil Tuxworth Silvadale Market Rasen Road South Elkington Louth LN11 ORU (as executor for Doris Elizabeth Tuxworth)	Darren Michael Joseph Howell Culloden House Pinfold Lane Little Cawthorpe Louth LN11 8FB	Darren Michael Joseph Howell Culloden House Pinfold Lane Little Cawthorpe Louth LN11 8FB	Phillips 66 Limited 7th Floor 200-202 Aldersgate Street Barbican London EC1A 4HD (in respect of rights granted by a Deed dated 2 August 1971)
35	35/13	Permanent acquisition of approximately 11238 square metres of agricultural land and hedgerow (east of Mablethorpe Road, A1031, Theddlethorpe St Helen)	Neil Tuxworth Silvadale Market Rasen Road South Elkington Louth LN11 ORU (as executor for Doris Elizabeth Tuxworth)	Darren Michael Joseph Howell Culloden House Pinfold Lane Little Cawthorpe Louth LN11 8FB	Darren Michael Joseph Howell Culloden House Pinfold Lane Little Cawthorpe Louth LN11 8FB	Phillips 66 Limited 7th Floor 200-202 Aldersgate Street Barbican London EC1A 4HD (in respect of rights granted by a Deed dated 2 August 1971)
35	35/14	Permanent acquisition of approximately 20186 square metres of agricultural land and hedgerow (east of Mablethorpe Road, A1031, Theddlethorpe St Helen)	Neil Tuxworth Silvadale Market Rasen Road South Elkington Louth LN11 ORU (as executor for Doris Elizabeth Tuxworth)	Darren Michael Joseph Howell Culloden House Pinfold Lane Little Cawthorpe Louth LN11 8FB	Darren Michael Joseph Howell Culloden House Pinfold Lane Little Cawthorpe Louth LN11 8FB	Phillips 66 Limited 7th Floor 200-202 Aldersgate Street Barbican London EC1A 4HD (in respect of rights granted by a Deed dated 2 August 1971)



Plans	Plot Ref	Description of Land		Category 1		Category 2
Sheet No.			Owners	Lessees or Tenants	Occupiers	
35	35/15	Permanent acquisition of subsurface in approximately 190 square metres of hedgerow (east of Mablethorpe Road, A1031, Theddlethorpe St Helen)	Neil Tuxworth Silvadale Market Rasen Road South Elkington Louth LN11 ORU (as executor for Doris Elizabeth Tuxworth)	Darren Michael Joseph Howell Culloden House Pinfold Lane Little Cawthorpe Louth LN11 8FB	Darren Michael Joseph Howell Culloden House Pinfold Lane Little Cawthorpe Louth LN11 8FB	Phillips 66 Limited 7th Floor 200-202 Aldersgate Street Barbican London EC1A 4HD (in respect of rights granted by a Deed dated 2 August 1971)
35	35/16	Permanent acquisition of subsurface in approximately 29 square metres of hedgerow (east of Mablethorpe Road, A1031, Theddlethorpe St Helen)	Neil Tuxworth Silvadale Market Rasen Road South Elkington Louth LN11 ORU (as executor for Doris Elizabeth Tuxworth)	Darren Michael Joseph Howell Culloden House Pinfold Lane Little Cawthorpe Louth LN11 8FB	Darren Michael Joseph Howell Culloden House Pinfold Lane Little Cawthorpe Louth LN11 8FB	Phillips 66 Limited 7th Floor 200-202 Aldersgate Street Barbican London EC1A 4HD (in respect of rights granted by a Deed dated 2 August 1971)
35	35/17	Permanent acquisition of subsurface in approximately 738 square metres of drain (The Cut) and hedgerow (east of Mablethorpe Road, A1031, Theddlethorpe St Helen)	National Gas Transmission plc National Grid House Warwick Technology Park Gallows Hill Warwick CV34 6DA (as riparian owner up to half width)	None	Lindsey Marsh Internal Drainage Board Wellington House Manby Park Manby Louth LN11 8UU (in respect of drain)	None



Plans	Plot Ref	<b>Description of Land</b>			Category 2	
Sheet No.			Owners	Category 1 Lessees or Tenants	Occupiers	
			Neil Tuxworth Silvadale Market Rasen Road South Elkington Louth LN11 ORU (as executor for Doris Elizabeth Tuxworth) (as riparian owner up to half width)			
35	35/18	Permanent acquisition of subsurface in approximately 124 square metres of drain (The Cut) and hedgerow (east of Mablethorpe Road, A1031, Theddlethorpe St Helen)	National Gas Transmission plc National Grid House Warwick Technology Park Gallows Hill Warwick CV34 6DA (as riparian owner up to half width)  Neil Tuxworth Silvadale Market Rasen Road South Elkington Louth LN11 ORU (as executor for Doris Elizabeth Tuxworth) (as riparian owner up to half width)	None	Lindsey Marsh Internal Drainage Board Wellington House Manby Park Manby Louth LN11 8UU (in respect of drain)	None



Plans	Plot Ref	<b>Description of Land</b>		Category 1		Category 2
Sheet No.			Owners	Lessees or Tenants	Occupiers	
35	35/19	Permanent acquisition of subsurface in approximately 4776 square metres of agricultural land, copse and drain (east of Mablethorpe Road, A1031, Theddlethorpe St Helen)	National Gas Transmission plc National Grid House Warwick Technology Park Gallows Hill Warwick CV34 6DA	None	National Gas Transmission plc National Grid House Warwick Technology Park Gallows Hill Warwick CV34 6DA	Northern Powergrid (Yorkshire) Plc Lloyds Court 78 Grey Street Newcastle upon Tyne NE1 6AF (in respect of rights granted by Deeds dated 13 September 1971, 3 March 1972, 20 September 1984, 27 May 1986, 15 January 1987 and 22 November 1991)  Unknown (in respect of rights granted by a Deed dated 10 July 1992)
35	35/20	Permanent rights and temporary use of approximately 3150 square metres of private road, public footpath (No.253/1) drain (The Cut) and verge (east of Mablethorpe Road, A1031, Theddlethorpe St Helen)	National Gas Transmission plc National Grid House Warwick Technology Park Gallows Hill Warwick CV34 6DA	None	Lincolnshire County Council County Offices Newland Lincoln LN1 1YL (in respect of public footpath No.253/1)  National Gas Transmission plc	Angus Energy plc Building 3 Chiswick Park 566 Chiswick High Street London W4 5YA (in respect of apparatus)  Northern Powergrid (Yorkshire) Plc Lloyds Court 78 Grey Street Newcastle upon Tyne NE1 6AF



	Part 1: Nam	es and addresses for service	ce of each person with	Categories 1 and 2 as	defined in Section 57	of the 2008 Act
Plans	Plot Ref	<b>Description of Land</b>		Category 1		Category 2
Sheet No.			Owners	Lessees or Tenants	Occupiers	
					National Grid House Warwick Technology Park Gallows Hill Warwick CV34 6DA  Lindsey Marsh Internal Drainage Board Wellington House Manby Park Manby Louth LN11 8UU (in respect of drain)	(in respect of rights granted by Deeds dated 13 September 1971, 3 March 1972, 20 September 1984, 27 May 1986, 15 January 1987 and 22 November 1991)  Northern Powergrid Limited Lloyds Court 78 Grey Street Newcastle upon Tyne NE1 6AF (in respect of apparatus)  Unknown (in respect of rights granted by a Deed dated 10 July 1992)
35	35/21	Permanent acquisition of subsurface in approximately 863 square metres of agricultural land, copse, hedgerow and drain (east of Mablethorpe Road, A1031, Theddlethorpe St Helen)	National Gas Transmission plc National Grid House Warwick Technology Park Gallows Hill Warwick CV34 6DA	None	National Gas Transmission plc National Grid House Warwick Technology Park Gallows Hill Warwick CV34 6DA	Northern Powergrid (Yorkshire) Plc Lloyds Court 78 Grey Street Newcastle upon Tyne NE1 6AF (in respect of rights granted by Deeds dated 13 September 1971, 3 March 1972, 20 September 1984, 27 May 1986, 15 January



Plans	Plot Ref	Description of Land		Category 1		Category 2
Sheet No.			Owners	Lessees or Tenants	Occupiers	
						1987 and 22 November 1991)  Unknown (in respect of rights granted by a Deed dated 10 July
05	25/00	Downson and a socialities of	National Con	Mana	The Occupies	1992)
35	35/22	Permanent acquisition of subsurface in approximately 22190 square metres of agricultural land and drain (east of Mablethorpe Road, A1031, Theddlethorpe St Helen)	National Gas Transmission plc National Grid House Warwick Technology Park Gallows Hill Warwick CV34 6DA	None	The Occupier	None
35	35/23	Permanent acquisition of subsurface in approximately 3660 square metres of agricultural land and hedgerow (east of Mablethorpe Road, A1031, Theddlethorpe St Helen)	National Gas Transmission plc National Grid House Warwick Technology Park Gallows Hill Warwick CV34 6DA	None	The Occupier	None
35	35/24	Permanent rights and temporary use of approximately 90 square metres of private road and verge (east of Mablethorpe	National Gas Transmission plc National Grid House Warwick Technology Park Gallows Hill	None	National Gas Transmission plc National Grid House Warwick Technology Park Gallows Hill	Northern Powergrid (Yorkshire) Plc Lloyds Court 78 Grey Street Newcastle upon Tyne NE1 6AF



Plans	Plot Ref	Description of Land		Category 1		Category 2
Sheet No.			Owners	Lessees or Tenants	Occupiers	
		Road, A1031, Theddlethorpe St Helen)	Warwick CV34 6DA		Warwick CV34 6DA	(in respect of rights granted by Deeds dated 13 September 1971, 3 March 1972, 20 September 1984, 27 May 1986, 15 January 1987 and 22 November 1991) Unknown (in respect of rights granted by a Deed dated 10 July 1992)
35	35/25	Permanent rights and temporary use of approximately 4146 square metres of agricultural land and underground pipeline (east of Mablethorpe Road, A1031, Theddlethorpe St Helen)	National Gas Transmission plc National Grid House Warwick Technology Park Gallows Hill Warwick CV34 6DA	Uniper UK Gas Limited Compton House 2300 The Crescent Birmingham Business Park Birmingham B37 7YE (in respect of subsoil)	National Gas Transmission plc National Grid House Warwick Technology Park Gallows Hill Warwick CV34 6DA  Uniper UK Gas Limited Compton House 2300 The Crescent Birmingham Business Park Birmingham B37 7YE (in respect of subsoil)	Angus Energy plc Building 3 Chiswick Park 566 Chiswick High Street London W4 5YA (in respect of apparatus)  BT Limited 1 Braham Street London E1 8EE (in respect of apparatus)  Northern Powergrid (Yorkshire) Plc Lloyds Court 78 Grey Street Newcastle upon Tyne



	Part 1: Nam	es and addresses for service	ce of each person with	Categories 1 and 2 as	defined in Section 57	of the 2008 Act
Plans	Plot Ref	<b>Description of Land</b>		Category 1		Category 2
Sheet No.			Owners	<b>Lessees or Tenants</b>	Occupiers	
						NE1 6AF (in respect of rights granted by Deeds dated 13 September 1971, 3 March 1972, 20 September 1984, 27 May 1986, 15 January 1987 and 22 November 1991)  Northern Powergrid Limited Lloyds Court 78 Grey Street Newcastle upon Tyne NE1 6AF (in respect of apparatus)  Unknown (in respect of rights granted by a Deed dated 10 July 1992)
35	35/26	Permanent rights and temporary use of approximately 37 square metres of agricultural land and underground pipeline (east of Mablethorpe Road, A1031, Theddlethorpe St Helen)	National Gas Transmission plc National Grid House Warwick Technology Park Gallows Hill Warwick CV34 6DA	Saltfleetby Energy Limited Building 3 Chiswick Park 566 Chiswick High Road London W4 5YA (in respect of subsoil)	National Gas Transmission plc National Grid House Warwick Technology Park Gallows Hill Warwick CV34 6DA Saltfleetby Energy Limited	Northern Powergrid (Yorkshire) Plc Lloyds Court 78 Grey Street Newcastle upon Tyne NE1 6AF (in respect of rights granted by Deeds dated 13 September 1971, 3 March 1972, 20 September 1984, 27 May 1986, 15 January



Plans	Plot Ref	<b>Description of Land</b>		Category 1		
Sheet No.			Owners	Lessees or Tenants	Occupiers	
					Building 3 Chiswick Park 566 Chiswick High Road London W4 5YA (in respect of subsoil)	1987 and 22 November 1991)  Unknown (in respect of rights granted by a Deed dated 10 July 1992)
35	35/27	Permanent rights and temporary use of approximately 1800 square metres of hedgerow, verge, public footpath (No.253/1) and drain (The Cut) (east of Mablethorpe Road, A1031, Theddlethorpe St Helen)	National Gas Transmission plc National Grid House Warwick Technology Park Gallows Hill Warwick CV34 6DA	None	Lincolnshire County Council County Offices Newland Lincoln LN1 1YL (in respect of public footpath No.253/1)  National Gas Transmission plc National Grid House Warwick Technology Park Gallows Hill Warwick CV34 6DA  Lindsey Marsh Internal Drainage Board Wellington House Manby Park	Northern Powergrid (Yorkshire) Plc Lloyds Court 78 Grey Street Newcastle upon Tyne NE1 6AF (in respect of rights granted by Deeds dated 13 September 1971, 3 March 1972, 20 September 1984, 27 May 1986, 15 January 1987 and 22 November 1991) Unknown (in respect of rights granted by a Deed dated 10 July 1992)



Plans	Plot Ref	Description of Land		Category 1		Category 2
Sheet No.			Owners	Lessees or Tenants	Occupiers	
					Louth LN11 8UU (in respect of drain)	
35	35/28	Permanent rights and temporary use of approximately 1698 square metres of agricultural land and hedgerow (east of Mablethorpe Road, A1031, Theddlethorpe St Helen)	National Gas Transmission plc National Grid House Warwick Technology Park Gallows Hill Warwick CV34 6DA	None	The Occupier	None
35	35/29	Permanent rights and temporary use of approximately 3386 square metres of hardstanding, agricultural land, underground pipeline and hedgerow (east of Mablethorpe Road, A1031, Theddlethorpe St Helen)	National Gas Transmission plc National Grid House Warwick Technology Park Gallows Hill Warwick CV34 6DA	Uniper UK Gas Limited Compton House 2300 The Crescent Birmingham Business Park Birmingham B37 7YE (in respect of subsoil)	National Gas Transmission plc National Grid House Warwick Technology Park Gallows Hill Warwick CV34 6DA  Uniper UK Gas Limited Compton House 2300 The Crescent Birmingham Business Park Birmingham B37 7YE (in respect of subsoil)	Angus Energy plc Building 3 Chiswick Park 566 Chiswick High Street London W4 5YA (in respect of apparatus) BT Limited 1 Braham Street London E1 8EE (in respect of apparatus) Northern Powergrid (Yorkshire) Plc Lloyds Court 78 Grey Street Newcastle upon Tyne



	Part 1: Nan	nes and addresses for service	ce of each person with	Categories 1 and 2 as	defined in Section 57	of the 2008 Act
Plans	Plot Ref	<b>Description of Land</b>		Category 1		Category 2
Sheet No.			Owners	<b>Lessees or Tenants</b>	Occupiers	
						(in respect of rights granted by Deeds dated 13 September 1971, 3 March 1972, 20 September 1984, 27 May 1986, 15 January 1987 and 22 November 1991)  Northern Powergrid Limited Lloyds Court 78 Grey Street Newcastle upon Tyne NE1 6AF (in respect of apparatus)  Unknown (in respect of rights granted by a Deed dated 10 July 1992)
35	35/30	Permanent rights and temporary use of approximately 1175 square metres of private road, underground pipeline and verge (east of Mablethorpe Road, A1031, Theddlethorpe St Helen)	National Gas Transmission plc National Grid House Warwick Technology Park Gallows Hill Warwick CV34 6DA	Uniper UK Gas Limited Compton House 2300 The Crescent Birmingham Business Park Birmingham B37 7YE (in respect of subsoil)	National Gas Transmission plc National Grid House Warwick Technology Park Gallows Hill Warwick CV34 6DA Uniper UK Gas Limited Compton House	Angus Energy plc Building 3 Chiswick Park 566 Chiswick High Street London W4 5YA (in respect of apparatus)  BT Limited 1 Braham Street London E1 8EE (in respect of apparatus)



Plans	Plot Ref	Description of Land		Category 1		Category 2
Sheet No.			Owners	Lessees or Tenants	Occupiers	
					2300 The Crescent Birmingham Business Park Birmingham B37 7YE (in respect of subsoil)	Northern Powergrid (Yorkshire) Plc Lloyds Court 78 Grey Street Newcastle upon Tyne NE1 6AF (in respect of rights grante by Deeds dated 13 September 1971, 3 March 1972, 20 September 1982 27 May 1986, 15 January 1987 and 22 November 1991)  Northern Powergrid Limite Lloyds Court 78 Grey Street Newcastle upon Tyne NE1 6AF (in respect of apparatus)  Unknown (in respect of rights grante by a Deed dated 10 July 1992)
35	35/31	Permanent acquisition of subsurface in approximately 4576 square metres of agricultural land,	National Gas Transmission plc National Grid House Warwick Technology	None	National Gas Transmission plc National Grid House Warwick Technology	Northern Powergrid (Yorkshire) Plc Lloyds Court 78 Grey Street



Plans	Part 1: Nam	nes and addresses for service Description of Land	ce of each person with		defined in Section 57	
Sheet No.	FIOUREI	Description of Land		Category 1	T .	Category 2
			Owners	Lessees or Tenants	Occupiers	
		hardstanding (east of Mablethorpe Road, A1031, Theddlethorpe St Helen)	Gallows Hill Warwick CV34 6DA		Gallows Hill Warwick CV34 6DA	NE1 6AF (in respect of rights granted by Deeds dated 13 September 1971, 3 March 1972, 20 September 1984, 27 May 1986, 15 January 1987 and 22 November 1991)  Unknown (in respect of rights granted by a Deed dated 10 July 1992)
35	35/32	Permanent rights and temporary use of approximately 1336 square metres of hardstanding and hedgerow (east of Mablethorpe Road, A1031, Theddlethorpe St Helen)	National Gas Transmission plc National Grid House Warwick Technology Park Gallows Hill Warwick CV34 6DA	None	National Gas Transmission plc National Grid House Warwick Technology Park Gallows Hill Warwick CV34 6DA	Angus Energy plc Building 3 Chiswick Park 566 Chiswick High Street London W4 5YA (in respect of apparatus)
35	35/33	Permanent acquisition of subsurface in approximately 222 square metres of hardstanding (east of Mablethorpe Road, A1031, Theddlethorpe St Helen)	National Gas Transmission plc National Grid House Warwick Technology Park Gallows Hill Warwick CV34 6DA	None	National Gas Transmission plc National Grid House Warwick Technology Park Gallows Hill Warwick CV34 6DA	Northern Powergrid (Yorkshire) Plc Lloyds Court 78 Grey Street Newcastle upon Tyne NE1 6AF (in respect of rights granted by Deeds dated 13 September 1971, 3 March 1972, 20 September 1984,



Plans	Plot Ref	<b>Description of Land</b>		Category 1		Category 2
Sheet No.			Owners	Lessees or Tenants	Occupiers	
						27 May 1986, 15 January 1987 and 22 November 1991)
						Unknown (in respect of rights granted by a Deed dated 10 July 1992)
35	35/34	Permanent rights and temporary use of approximately 2172 square metres of private road, industrial apparatus and overground pipelines (east of Mablethorpe Road, A1031, Theddlethorpe St Helen)	National Gas Transmission plc National Grid House Warwick Technology Park Gallows Hill Warwick CV34 6DA	None	National Gas Transmission plc National Grid House Warwick Technology Park Gallows Hill Warwick CV34 6DA	Angus Energy plc Building 3 Chiswick Park 566 Chiswick High Street London W4 5YA (in respect of apparatus)
35	35/35	Permanent acquisition of approximately 19930 square metres of hardstanding, private road, industrial apparatus and overground pipelines (east of Mablethorpe Road, A1031, Theddlethorpe St Helen)	National Gas Transmission plc National Grid House Warwick Technology Park Gallows Hill Warwick CV34 6DA	None	National Gas Transmission plc National Grid House Warwick Technology Park Gallows Hill Warwick CV34 6DA	None
35	35/36	Permanent rights and temporary use of approximately 8686 square metres of private road, public footpath (No.253/1),	National Gas Transmission plc National Grid House Warwick Technology Park	None	Lincolnshire County Council County Offices Newland Lincoln	BT Limited 1 Braham Street London E1 8EE (in respect of apparatus)



Plans	Plot Ref	<b>Description of Land</b>		Category 1		Category 2
Sheet No.			Owners	Lessees or Tenants	Occupiers	
		footbridge, drain and verge (east of Mablethorpe Road, A1031, Theddlethorpe St Helen)	Gallows Hill Warwick CV34 6DA		LN1 1YL (in respect of public footpath No.253/1)  National Gas Transmission plc National Grid House Warwick Technology Park Gallows Hill Warwick CV34 6DA  Lindsey Marsh Internal Drainage Board Wellington House Manby Park Manby Louth LN11 8UU (in respect of drain)	National Grid Electricity Distribution plc Avonbank Feeder Road Bristol Avon BS2 0TB (in respect of apparatus)  Northern Powergrid (Yorkshire) Plc Lloyds Court 78 Grey Street Newcastle upon Tyne NE1 6AF (in respect of rights grante by Deeds dated 13 September 1971, 3 March 1972, 20 September 1984 27 May 1986, 15 January 1987 and 22 November 1991)  Northern Powergrid Limite Lloyds Court 78 Grey Street Newcastle upon Tyne NE1 6AF (in respect of apparatus)  Phillips 66 Limited 7th Floor



Plans	Plot Ref	<b>Description of Land</b>		Category 1		Category 2
Sheet No.			Owners	Lessees or Tenants	Occupiers	
35	35/37	Permanent acquisition of approximately 62374 square metres of industrial apparatus and hardstanding (east of Mablethorpe Road, A1031, Theddlethorpe St Helen)	National Gas Transmission plc National Grid House Warwick Technology Park Gallows Hill Warwick CV34 6DA	None	National Gas Transmission plc National Grid House Warwick Technology Park Gallows Hill Warwick CV34 6DA	200-202 Aldersgate Street Barbican London EC1A 4HD (in respect of rights grante by a Deed dated 2 Augus 1971)  Unknown (in respect of rights grante by a Deed dated 10 July 1992)  Northern Powergrid (Yorkshire) Plc Lloyds Court 78 Grey Street Newcastle upon Tyne NE1 6AF (in respect of rights grante by Deeds dated 13 September 1971, 3 March 1972, 20 September 1984 27 May 1986, 15 January 1987 and 22 November 1991)  Unknown (in respect of rights grante by a Deed dated 10 July 1992)



Plans	Plot Ref	<b>Description of Land</b>		Category 1		Category 2
Sheet No.			Owners	Lessees or Tenants	Occupiers	
35	35/38	Permanent acquisition of approximately 176 square metres of drain and hedgerow (north of Mablethorpe Road, A1031, Theddlethorpe St Helen)	National Gas Transmission plc National Grid House Warwick Technology Park Gallows Hill Warwick CV34 6DA (as assumed freeholder)	None	Lindsey Marsh Internal Drainage Board Wellington House Manby Park Manby Louth LN11 8UU (in respect of drain)	None
35	35/39	Permanent rights and temporary use of approximately 245 square metres of hedgerow and drain (north of Mablethorpe Road, A1031, Theddlethorpe St Helen)	National Gas Transmission plc National Grid House Warwick Technology Park Gallows Hill Warwick CV34 6DA	Susan Mary House Bleak House Farm North End Mablethorpe LN12 1QG	Susan Mary House Bleak House Farm North End Mablethorpe LN12 1QG  Lindsey Marsh Internal Drainage Board Wellington House Manby Park Manby Louth LN11 8UU (in respect of drain)	Northern Powergrid (Yorkshire) Plc Lloyds Court 78 Grey Street Newcastle upon Tyne NE1 6AF (in respect of rights grante by Deeds dated 13 September 1971, 3 March 1972, 20 September 1984 27 May 1986, 15 January 1987 and 22 November 1991)  Unknown (in respect of rights grante by a Deed dated 10 July 1992)
35	35/40	Permanent rights and temporary use of	Lincolnshire County Council	None	Lincolnshire County Council	None



Plans	Plot Ref	Description of Land		Category 1		Category 2
Sheet No.			Owners	Lessees or Tenants	Occupiers	
		approximately 106 square metres of public road (Crook Bank) and hedgerow (Theddlethorpe St Helen)	County Offices Newland Lincoln LN1 1YL (as highway authority) National Gas Transmission plc National Grid House Warwick Technology Park Gallows Hill Warwick CV34 6DA (in respect of subsoil)		County Offices Newland Lincoln LN1 1YL (as highway authority)	
35	35/41	Permanent rights and temporary use of approximately 2522 square metres of shrubland, drain and hedgerow (north of Mablethorpe Road, A1031, Theddlethorpe St Helen)	National Gas Transmission plc National Grid House Warwick Technology Park Gallows Hill Warwick CV34 6DA	Susan Mary House Bleak House Farm North End Mablethorpe LN12 1QG	Susan Mary House Bleak House Farm North End Mablethorpe LN12 1QG  Lindsey Marsh Internal Drainage Board Wellington House Manby Park Manby Louth LN11 8UU (in respect of drain)	Northern Powergrid (Yorkshire) Plc Lloyds Court 78 Grey Street Newcastle upon Tyne NE1 6AF (in respect of rights granted by Deeds dated 13 September 1971, 3 March 1972, 20 September 1984, 27 May 1986, 15 January 1987 and 22 November 1991) Unknown



Plans	Plot Ref	<b>Description of Land</b>		Category 1		Category 2
Sheet No.			Owners	Lessees or Tenants	Occupiers	
						(in respect of rights granted by a Deed dated 10 July 1992)
35	35/42	Temporary possession and use of approximately 12444 square metres of hardstanding, private road and hedgerow (east of Mablethorpe Road, A1031, Theddlethorpe St Helen)	National Gas Transmission plc National Grid House Warwick Technology Park Gallows Hill Warwick CV34 6DA	None	National Gas Transmission plc National Grid House Warwick Technology Park Gallows Hill Warwick CV34 6DA	BT Limited 1 Braham Street London E1 8EE (in respect of apparatus)  Northern Powergrid (Yorkshire) Plc Lloyds Court 78 Grey Street Newcastle upon Tyne NE1 6AF (in respect of rights granted by Deeds dated 13 September 1971, 3 March 1972, 20 September 1984, 27 May 1986, 15 January 1987 and 22 November 1991)  Unknown (in respect of rights granted by a Deed dated 10 July 1992)
36	36/1	Temporary possession and use of approximately 2404 square metres of	National Gas Transmission plc	None	National Gas Transmission plc	Northern Powergrid (Yorkshire) Plc Lloyds Court



Plans	Plot Ref	<b>Description of Land</b>		Category 1		Category 2
Sheet No.			Owners	Lessees or Tenants	Occupiers	
		hardstanding and private road (north west of Meers Bank, Theddlethorpe St Helen)	National Grid House Warwick Technology Park Gallows Hill Warwick CV34 6DA		National Grid House Warwick Technology Park Gallows Hill Warwick CV34 6DA	78 Grey Street Newcastle upon Tyne NE1 6AF (in respect of rights grante by Deeds dated 13 September 1971, 3 March 1972, 20 September 1984 27 May 1986, 15 January 1987 and 22 November 1991) Unknown (in respect of rights grante by a Deed dated 10 July 1992)
36	36/2	Permanent rights and temporary use of approximately 7890 square metres of shrubland, drain and pond (north of Meers Bank, Theddlethorpe St Helen)	National Gas Transmission plc National Grid House Warwick Technology Park Gallows Hill Warwick CV34 6DA	Susan Mary House Bleak House Farm North End Mablethorpe LN12 1QG	Susan Mary House Bleak House Farm North End Mablethorpe LN12 1QG  Lindsey Marsh Internal Drainage Board Wellington House Manby Park Manby Louth LN11 8UU (in respect of drain)	Northern Powergrid (Yorkshire) Plc Lloyds Court 78 Grey Street Newcastle upon Tyne NE1 6AF (in respect of rights granted by Deeds dated 13 September 1971, 3 March 1972, 20 September 1984, 27 May 1986, 15 January 1987 and 22 November 1991) Phillips 66 Limited 7th Floor



Plans	Plot Ref	<b>Description of Land</b>		Category 1		Category 2
Sheet No.			Owners	Lessees or Tenants	Occupiers	
36	36/3	Permanent rights and temporary use of approximately 98 square metres of hedgerow and verge (north of Meers Bank, Theddlethorpe St Helen)	David Thomas Walter House The Elms Stratford Road Mablethorpe LN12 1EX  Hilda Mary House 10 Kent Avenue Theddlethorpe Mablethorpe LN12 1QE  Susan Mary House Bleak House Farm North End Mablethorpe LN12 1QG	None	Susan Mary House Bleak House Farm North End Mablethorpe LN12 1QG	200-202 Aldersgate Stree Barbican London EC1A 4HD (in respect of rights grante by a Deed dated 2 August 1971) Unknown (in respect of rights grante by a Deed dated 10 July 1992)  None



Plans	Plot Ref	<b>Description of Land</b>		Category 1		Category 2
Sheet No.			Owners	Lessees or Tenants	Occupiers	
36	36/4	Permanent rights and temporary use of approximately 368 square metres of access splay and hedgerow (north of Meers Bank, Theddlethorpe St Helen)	David Thomas Walter House The Elms Stratford Road Mablethorpe LN12 1EX (in respect of subsoil)  Hilda Mary House 10 Kent Avenue Theddlethorpe Mablethorpe LN12 1QE (in respect of subsoil)  Joanna House Bleak House Farm North End Mablethorpe LN12 1QG (in respect of subsoil)  Lincolnshire County Council County Offices Newland Lincoln LN1 1YL (as highway authority)  Susan Mary House Bleak House Farm North End	None	Lincolnshire County Council County Offices Newland Lincoln LN1 1YL (as highway authority)	BT Limited 1 Braham Street London E1 8EE (in respect of apparatus) National Grid Electricity Distribution plc Avonbank Feeder Road Bristol Avon BS2 0TB (in respect of apparatus)



Plans	Plot Ref	Description of Land	Category 1			Category 2
Sheet No.			Owners	Lessees or Tenants	Occupiers	
			Mablethorpe LN12 1QG (in respect of subsoil)			
36	36/5	Permanent rights and temporary use of approximately 183 square metres of verge, hedgerow and drain (north of Meers Bank, Theddlethorpe St Helen)	David Thomas Walter House The Elms Stratford Road Mablethorpe LN12 1EX  Hilda Mary House 10 Kent Avenue Theddlethorpe Mablethorpe LN12 1QE  Susan Mary House Bleak House Farm North End Mablethorpe LN12 1QG	None	David Thomas Walter House The Elms Stratford Road Mablethorpe LN12 1EX  Hilda Mary House 10 Kent Avenue Theddlethorpe Mablethorpe LN12 1QE  Susan Mary House Bleak House Farm North End Mablethorpe LN12 1QG	None
36	36/6	Permanent rights and temporary use of approximately 1828 square metres of private road (North End), hedgerow, verge and drain (north of Meers Bank, Theddlethorpe St Helen)	Joanna House Bleak House Farm North End Mablethorpe LN12 1QG  Susan Mary House Bleak House Farm North End Mablethorpe	None	Joanna House Bleak House Farm North End Mablethorpe LN12 1QG Susan Mary House Bleak House Farm North End Mablethorpe	National Grid Electricity Distribution plc Avonbank Feeder Road Bristol Avon BS2 0TB (in respect of apparatus)



Plans	Plot Ref	<b>Description of Land</b>	Category 1			Category 2
Sheet No.			Owners	Lessees or Tenants	Occupiers	
			LN12 1QG		LN12 1QG	
36	36/7	Permanent rights and temporary use of approximately 1527 square metres of hedgerow and verge (north of Meers Bank, Theddlethorpe St Helen)	National Gas Transmission plc National Grid House Warwick Technology Park Gallows Hill Warwick CV34 6DA	Susan Mary House Bleak House Farm North End Mablethorpe LN12 1QG	Susan Mary House Bleak House Farm North End Mablethorpe LN12 1QG	None
36	36/8	Permanent acquisition of approximately 537 square metres of shrubland, hardstanding and industrial apparatus (north of Meers Bank, Theddlethorpe St Helen)	National Gas Transmission plc National Grid House Warwick Technology Park Gallows Hill Warwick CV34 6DA	Susan Mary House Bleak House Farm North End Mablethorpe LN12 1QG	Susan Mary House Bleak House Farm North End Mablethorpe LN12 1QG	Northern Powergrid (Yorkshire) Plc Lloyds Court 78 Grey Street Newcastle upon Tyne NE1 6AF (in respect of rights grant by Deeds dated 13 September 1971, 3 Marc 1972, 20 September 198- 27 May 1986, 15 January 1987 and 22 November 1991)  Phillips 66 Limited 7th Floor 200-202 Aldersgate Street Barbican



Plans	Plot Ref	<b>Description of Land</b>		Category 2		
Sheet No.			Owners	Lessees or Tenants	Occupiers	
						(in respect of rights granted by a Deed dated 2 August 1971) Unknown
						(in respect of rights granted by a Deed dated 10 July 1992)
36	36/9	Temporary possession and use of approximately 155 square metres of shrubland, private access track and hedgerow (north of Meers Bank, Theddlethorpe St Helen)	National Gas Transmission plc National Grid House Warwick Technology Park Gallows Hill Warwick CV34 6DA	Susan Mary House Bleak House Farm North End Mablethorpe LN12 1QG	Susan Mary House Bleak House Farm North End Mablethorpe LN12 1QG	Northern Powergrid (Yorkshire) Plc Lloyds Court 78 Grey Street Newcastle upon Tyne NE1 6AF (in respect of rights granted by Deeds dated 13 September 1971, 3 March 1972, 20 September 1984, 27 May 1986, 15 January 1987 and 22 November 1991)  Phillips 66 Limited 7th Floor 200-202 Aldersgate Street Barbican London EC1A 4HD (in respect of rights granted by a Deed dated 2 August



Plans	Plot Ref	<b>Description of Land</b>		Category 2		
Sheet No.			Owners	Lessees or Tenants	Occupiers	
						Unknown (in respect of rights granted by a Deed dated 10 July 1992)
36	36/10	Temporary possession and use of approximately 822 square metres of agricultural land (north of Meers Bank, Theddlethorpe St Helen)	National Gas Transmission plc National Grid House Warwick Technology Park Gallows Hill Warwick CV34 6DA	Susan Mary House Bleak House Farm North End Mablethorpe LN12 1QG	Susan Mary House Bleak House Farm North End Mablethorpe LN12 1QG	Northern Powergrid (Yorkshire) Plc Lloyds Court 78 Grey Street Newcastle upon Tyne NE1 6AF (in respect of rights granted by Deeds dated 13 September 1971, 3 March 1972, 20 September 1984, 27 May 1986, 15 January 1987 and 22 November 1991)  Phillips 66 Limited 7th Floor 200-202 Aldersgate Street Barbican London EC1A 4HD (in respect of rights granted by a Deed dated 2 August 1971)



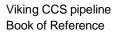
Plans	Plot Ref	<b>Description of Land</b>		Category 2		
Sheet No.			Owners	Lessees or Tenants	Occupiers	
						(in respect of rights granted by a Deed dated 10 July 1992)
36	36/11	Permanent rights and temporary use of approximately 4806 square metres of private road (North End), private access track, drain and verge (north of Meers Bank, Theddlethorpe St Helen)	National Gas Transmission plc National Grid House Warwick Technology Park Gallows Hill Warwick CV34 6DA	Susan Mary House Bleak House Farm North End Mablethorpe LN12 1QG	Susan Mary House Bleak House Farm North End Mablethorpe LN12 1QG	Northern Powergrid (Yorkshire) Plc Lloyds Court 78 Grey Street Newcastle upon Tyne NE1 6AF (in respect of rights granted by Deeds dated 13 September 1971, 3 March 1972, 20 September 1984, 27 May 1986, 15 January 1987 and 22 November 1991)  Phillips 66 Limited 7th Floor 200-202 Aldersgate Street Barbican London EC1A 4HD (in respect of rights granted by a Deed dated 2 August 1971)  Unknown (in respect of rights granted by a Deed dated 10 July



Plans	Plot Ref	Description of Land	Category 1			Category 2
Sheet No.			Owners	Lessees or Tenants	Occupiers	
36	36/12	Permanent rights and temporary use of	Natural England 2nd Floor	None	Natural England 2nd Floor	None
		approximately 6483 square metres of shrubland and hedgerow (north of Meers Bank, Theddlethorpe St Helen)	Ceres House 2 Searby Road Lincoln Lincolnshire LN2 4DW (as assumed freeholder)		Ceres House 2 Searby Road Lincoln Lincolnshire LN2 4DW (as assumed freeholder)	
			The King's Most Excellent Majesty in Right of His Crown 1 St James's Market London SW1Y 4AH		Unknown	
			Unknown			
36	36/13	Permanent rights and temporary use of approximately 7740 square metres of shrubland and foreshore (north east of Meers Bank, Theddlethorpe St Helen)	Natural England 2nd Floor Ceres House 2 Searby Road Lincoln Lincolnshire LN2 4DW	None	Natural England 2nd Floor Ceres House 2 Searby Road Lincoln Lincolnshire LN2 4DW	Chrysaor Production (U.K.) Limited 23 Lower Belgrave Street London SW1W 0NR (in respect of rights granted by a Deed dated 15 July 1987)



Plans	Plot Ref	<b>Description of Land</b>		Category 2		
Sheet No.			Owners	Lessees or Tenants	Occupiers	
						(in respect of rights reserved by a Conveyance dated 18 July 1935)
36	36/14	Permanent rights and temporary use of approximately 13096 square metres of foreshore (north east of Meers Bank, Theddlethorpe St Helen)	The King's Most Excellent Majesty in Right of His Crown 1 St James's Market London SW1Y 4AH	Natural England 2nd Floor Ceres House 2 Searby Road Lincoln Lincolnshire LN2 4DW	Natural England 2nd Floor Ceres House 2 Searby Road Lincoln Lincolnshire LN2 4DW	Chrysaor Production (U.K.) Limited 23 Lower Belgrave Street London SW1W 0NR (in respect of rights granted by a Deed dated 31 December 1992)
36	36/15	Permanent rights and temporary use of approximately 827 square metres of foreshore (north east of Meers Bank, Theddlethorpe St Helen)	The King's Most Excellent Majesty in Right of His Crown 1 St James's Market London SW1Y 4AH	None	The King's Most Excellent Majesty in Right of His Crown 1 St James's Market London SW1Y 4AH	None
36	36/16	Permanent rights and temporary use of approximately 956 square metres of foreshore (north east of Meers Bank, Theddlethorpe St Helen)	The King's Most Excellent Majesty in Right of His Crown 1 St James's Market London SW1Y 4AH	Natural England 2nd Floor Ceres House 2 Searby Road Lincoln Lincolnshire LN2 4DW	Natural England 2nd Floor Ceres House 2 Searby Road Lincoln Lincolnshire LN2 4DW	Chrysaor Production (U.K.) Limited 23 Lower Belgrave Street London SW1W 0NR (in respect of rights granted by a Deed dated 31 December 1992)







# PART 2: Names and addresses for service of each person within Category 3 that would or might make a relevant claim as defined by Section 57 of the 2008 Act.

Part 2: Names and addresses for service of each person within Category 3 that would or might make a relevant claim as defined by Section 57 of the 2008 Act

Name and Address	Description of the interest for which the person in the adjoining column is likely to make a claim
Lloyds Bank plc 25 Gresham Street London EC2V 7HN	in respect of land in plot(s) 1/3, 1/9, 1/10, 1/26, 1/27, 1/31, 2/10, 7/10, 8/1, 8/2, 8/5, 8/6, 8/11, 9/2, 9/11, 10/10, 24/10, 24/11, 25/1, 25/2, 29/10, 33/7, 33/10
National Grid Electricity Transmission plc 1-3 The Strand London WC2N 5EH	in respect of land in plot(s) 1/3, 6/13, 6/14, 6/15, 7/1, 7/2, 7/5, 7/6, 7/7, 7/8, 7/9, 7/10, 8/1, 8/2, 36/7
VPI Immingham B Limited 4th Floor Nova South 160 Victoria Street London SW1E 5LB	in respect of land in plot(s) 1/8
VPI Immingham Energy Park A Limited 4th Floor Nova South 160 Victoria Street London SW1E 5LB	in respect of land in plot(s) 1/8
VPI Pipeline Company Limited 4th Floor Nova South 160 Victoria Street London SW1E 5LB	in respect of land in plot(s) 1/8
BT Limited 1 Braham Street London E1 8EE	in respect of land in plot(s) 1/6, 1/16, 1/17, 1/18, 1/20, 1/23, 1/25, 1/27, 1/29, 1/30, 1/31, 1/33, 1/37, 1/41, 1/45, 1/46, 1/47, 1/48, 1/49, 1/50, 1/51, 1/52, 1/55, 1/61, 1/63, 1/66, 1/67, 1/71, 1/72, 1/73, 1/74, 1/75, 1/76, 1/77, 1/79, 3/5, 4/1, 4/7, 4/12, 4/15, 5/8, 6/1, 6/2, 7/3, 7/4, 9/1, 9/5, 9/7, 9/8, 9/9, 9/13, 10/5, 10/8,



Part 2: Names and addresses for service of each person within Category 3 that would or might make a relevant claim as defined by Section 57 of the 2008 Act

	of the 2008 Act
Name and Address	Description of the interest for which the person in the adjoining column is likely to make a claim
	10/9, 10/16, 11/6, 11/8, 11/9, 13/8, 13/9, 15/4, 18/3, 18/4, 18/8, 18/9, 18/10, 19/13, 19/14, 19/16, 19/18, 19/20, 19/29, 19/33, 19/34, 19/36, 20/4, 20/8, 20/9, 20/10, 20/12, 20/16, 20/17, 20/18, 21/7, 21/8, 21/14, 27/6, 27/8, 28/6, 28/9, 28/15, 29/9, 30/3, 30/4, 30/9, 33/9, 34/17, 34/18, 35/6, 35/7, 35/9, 35/11, 35/25, 35/29, 35/30, 35/36, 35/42, 36/4
Unknown	in respect of land in plot(s) 1/21, 1/22, 1/24, 1/25, 1/29
Unknown	in respect of land in plot(s) 1/23
Mobile Broadband Network Limited Sixth Floor Thames Tower Station Road Reading RG1 1LX	in respect of land in plot(s) 1/39
Able Humber Port Services Limited Able House Billingham Reach Industrial Estate Haverton Hill Road Billingham Teeside TS23 1PX	in respect of land in plot(s) 1/4, 1/7, 1/9, 1/10, 1/12, 1/32, 1/43, 1/53, 1/57, 1/59, 1/62
Air Products (BR) Limited Hersham Place Molesey Road Walton on Thames Surrey KT12 4RZ	in respect of land in plot(s) 1/1, 1/2, 1/3, 1/4, 1/5, 1/6, 1/7, 1/8, 1/9, 1/10, 1/11, 1/12, 1/13, 1/14, 1/16, 1/17, 1/18, 1/19, 1/20, 1/21, 1/22, 1/23, 1/24, 1/25, 1/28, 1/29, 1/30, 1/32, 1/33, 1/34, 1/43, 1/53, 1/57, 1/59, 1/61, 1/62, 1/67, 1/68, 1/69, 1/70, 1/71, 1/72, 1/73, 1/74, 1/79, 2/11
North East Lindsey Drainage Board	in respect of land in plot(s) 1/4, 1/5, 1/43, 1/52, 1/55, 1/56, 1/65, 1/73, 1/74, 2/2, 2/6, 3/2, 7/9, 7/10, 12/7



Part 2: Names and addresses for service of each person within Category 3 that would or might make a relevant claim as defined by Section 57 of the 2008 Act

Name and Address	Description of the interest for which the person in the adjoining column is likely to make a claim
Witham House Meadow Lane North Hykeham Lincoln LN6 9GJ	
Phillips 66 Limited 7th Floor 200-202 Aldersgate Street Barbican London EC1A 4HD	in respect of land in plot(s) 1/2, 1/5, 1/14, 1/20, 1/25, 1/29, 1/30, 1/34, 1/43, 1/62, 1/63, 2/1, 2/2, 2/4, 3/3, 3/6, 3/7, 3/9, 5/1, 5/2, 5/5, 35/12, 35/13, 35/14, 35/15, 35/16, 35/36, 36/2, 36/8, 36/9, 36/10, 36/11
Prax Downstream UK Limited Harvest House Horizon Business Village 1 Brooklands Road Weybridge Surrey KT13 0TJ	in respect of land in plot(s) 1/4, 1/9, 1/10, 1/12, 1/17, 1/19, 1/20, 1/21, 1/22, 1/23, 1/24, 1/25, 1/26, 1/29, 1/30, 1/33, 1/34, 1/43, 2/4, 2/9, 2/11, 3/3
Unknown	in respect of land in plot(s) 1/43, 1/62
Unknown	in respect of land in plot(s) 1/42, 1/45, 1/47, 1/49, 1/64, 1/72
PD Port Services Limited 17-27 Queens Square Middlesborough TS2 1AH	in respect of land in plot(s) 1/15, 1/37, 1/46, 1/58
	1



Part 2: Names and addresses for service of each person within Category 3 that would or might make a relevant claim as defined by Section 57 of the 2008 Act

	Of the 2000 Act
Name and Address	Description of the interest for which the person in the adjoining column is likely to make a claim
VPI Immingham LLP 4th Floor Nova South 160 Victoria Street London SW1E 5LB	in respect of land in plot(s) 1/3, 1/8, 1/9, 1/10, 1/13, 1/15, 1/18, 1/21, 1/22, 1/24, 1/25, 1/26, 1/27, 1/29, 1/31, 1/37, 1/46, 1/58, 1/69, 2/10
Northern Powergrid (Yorkshire) Plc Lloyds Court 78 Grey Street Newcastle upon Tyne NE1 6AF	in respect of land in plot(s) 1/58, 1/74, 1/79, 13/9, 19/15, 19/40, 19/42, 19/43, 19/44, 19/45, 20/1, 20/2, 20/3, 20/4, 20/5, 20/6, 20/8, 35/19, 35/20, 35/21, 35/24, 35/25, 35/26, 35/27, 35/29, 35/30, 35/31, 35/33, 35/36, 35/37, 35/39, 35/41, 35/42, 36/1, 36/2, 36/8, 36/9, 36/10, 36/11
Associated British Ports 25 Bedford Street London WC2E 9ES	in respect of land in plot(s) 1/51, 1/61, 1/73, 1/78
North Lincolnshire Borough Council Church Square House 30-40 High Street Scunthorpe DN15 6NL	in respect of land in plot(s) 1/52, 1/55, 1/62, 1/63, 1/66, 4/4, 4/7, 4/8, 4/9, 4/12, 4/13, 4/14, 4/15
Unknown	in respect of land in plot(s) 1/52, 1/66
Unknown	in respect of land in plot(s) 1/52, 1/66
Unknown	in respect of land in plot(s) 1/52, 1/66



Part 2: Names and addresses for service of each person within Category 3 that would or might make a relevant claim as defined by Section 57 of the 2008 Act

Name and Address	Description of the interest for which the person in the adjoining column is likely to make a claim
Unknown	in respect of land in plot(s) 1/52, 1/66, 36/12
Calor Gas Limited Athena House Athena Drive Tachbrook Park Warwick CV34 6RL	in respect of land in plot(s) 1/73
Openreach Limited Kelvin House 123 Judd Street WC1H 9NP	in respect of land in plot(s) 1/74, 1/79
Manby Farms Limited Thorganby Hall Thorganby Grimsby DN37 0SR	in respect of land in plot(s) 1/75, 1/76, 2/18, 2/19, 2/20, 2/21
Unknown	in respect of land in plot(s) 1/75, 1/76, 2/18, 2/19, 2/20, 2/21
Tennants Consolidated Limited 35 Queen Anne Street London W1G 9HZ	in respect of land in plot(s) 1/77
	L



Part 2: Names and addresses for service of each person within Category 3 that would or might make a relevant claim as defined by Section 57 of the 2008 Act

Name and Address	Description of the interest for which the person in the adjoining column is likely to make a claim
National Gas Transmission plc National Grid House Warwick Technology Park Gallows Hill Warwick CV34 6DA	in respect of land in plot(s) 2/1, 2/2, 2/3, 2/5, 3/1, 3/2, 3/4, 3/9, 3/10, 3/11, 4/1, 6/2, 6/12, 7/1, 7/2, 11/3, 11/10, 25/7, 26/5, 26/14, 27/1, 27/2, 27/3, 27/4, 27/5, 27/9, 27/12, 28/1, 31/24, 31/25, 32/1, 33/2, 33/4, 35/20, 35/24, 35/25, 35/26, 35/27, 35/28, 35/29, 35/30, 35/34, 35/36, 35/40, 35/42, 36/1
Richard Larder Hollies Farm South Street Grimsby South Humberside DN41 8HE	in respect of land in plot(s) 2/1, 2/2, 2/3, 2/4, 2/5, 3/2, 3/3, 3/4, 3/10, 3/11, 5/6, 5/7, 6/3, 6/4, 6/6, 6/7, 6/8, 6/10, 6/11
Sir Francis George Windham Brooke The Estate Office Brocklesby Park Grimsby DN41 8PN	in respect of land in plot(s) 2/1, 2/2, 2/3, 2/5, 3/2, 3/4, 3/8, 3/10, 3/11, 5/6, 5/7, 5/8, 6/1, 6/2, 6/4, 6/6, 6/9, 6/10, 6/11, 6/12
The Right Honourable Charles John Pelham Eighth Earl of Yarborough The Estate Office Brocklesby Park Grimsby DN41 8PN	in respect of land in plot(s) 2/1, 2/2, 2/3, 2/5, 3/2, 3/4, 3/8, 3/10, 3/11, 5/6, 5/7, 5/8, 6/1, 6/2, 6/4, 6/6, 6/9, 6/10, 6/11, 6/12
The Right Honourable Kenneth Peter Lyle Earl of Inchcape The Estate Office Brocklesby Park Grimsby DN41 8PN	in respect of land in plot(s) 2/1, 2/2, 2/3, 2/5, 3/2, 3/4, 3/8, 3/10, 3/11, 5/6, 5/7, 5/8, 6/1, 6/2, 6/4, 6/6, 6/9, 6/10, 6/11, 6/12



Part 2: Names and addresses for service of each person within Category 3 that would or might make a relevant claim as defined by Section 57 of the 2008 Act

Name and Address	Description of the interest for which the person in the adjoining column is likely to make a claim
Unknown	in respect of land in plot(s) 2/1, 2/2, 2/3, 2/5, 3/2, 3/4, 3/10, 3/11
Unknown	in respect of land in plot(s) 2/1, 2/2, 2/3, 2/5, 3/2, 3/4, 3/10, 3/11
Unknown	in respect of land in plot(s) 2/1, 2/2, 2/3, 2/5, 3/2, 3/4, 3/10, 3/11
Crude Oil Terminals (Humber) Limited 7th Floor 200-202 Aldersgate Street London EC1A 4HD	in respect of land in plot(s) 2/1, 2/2, 2/3, 2/4, 2/5, 3/2, 3/3, 3/4, 3/6, 3/7, 3/9, 3/10, 3/11, 5/1, 5/2, 5/5, 5/6, 6/3, 6/7, 6/8, 7/10, 8/1, 8/2, 8/5, 8/6
Huddle SPV 12 Ltd 10 Park Place Leeds LS1 2RU	in respect of land in plot(s) 2/14
North East Lincolnshire Borough Council Municipal Offices Town Hall Square Grimsby Lincolnshire DN31 1HU	in respect of land in plot(s) 2/2, 2/4, 2/5, 2/6, 2/7, 2/9, 2/12, 2/14, 3/2, 3/3, 3/4, 3/5, 3/10, 6/1, 6/4, 6/5, 6/7, 7/8, 7/9, 7/10, 9/1, 9/6, 9/10, 9/12, 9/13, 10/8, 10/9, 10/10, 10/13, 10/13, 10/14, 10/15, 10/16, 11/2, 11/13, 12/2, 12/6, 13/1, 13/6, 13/8, 13/9, 13/10, 15/4, 15/6, 15/7, 15/8, 15/9, 15/10, 16/2, 16/7, 16/8, 16/9, 17/1
Salt & Foam Golf Courses Ltd 23 Orega St. Pauls House 23 Park Square South Leeds West Yorkshire LS1 2ND	in respect of land in plot(s) 2/14



Part 2: Names and addresses for service of each person within Category 3 that would or might make a relevant claim as defined by Section 57 of the 2008 Act

Name and Address	Description of the interest for which the person in the adjoining column is likely to make a claim
Albert George Ronald Larder Hollies Farm South Street Grimsby South Humberside DN41 8HE	in respect of land in plot(s) 2/16
Church Commissioners for England Church House Great Smith Street London SW1P 3AZ	in respect of land in plot(s) 3/1, 20/6, 20/13, 20/17
Robert Greetham The Grange Faulding Lane South Killingholme Immingham DN40 3EE	in respect of land in plot(s) 3/1
Virgin Media Limited 500 Brook Drive Reading RG2 6UU	in respect of land in plot(s) 3/5
Alexander Jonathan Hilton Top Farm Grasby Barnetby North Lincolnshire DN38 6AG	in respect of land in plot(s) 3/6, 3/7, 3/8, 3/9, 5/1, 5/2
Andrew Jonathan Hilton Top Farm Grasby Barnetby North Lincolnshire DN38 6AG	in respect of land in plot(s) 3/6, 3/7, 3/8, 3/9, 5/1, 5/2



Part 2: Names and addresses for service of each person within Category 3 that would or might make a relevant claim as defined by Section 57 of the 2008 Act

Name and Address	Description of the interest for which the person in the adjoining column is likely to make a claim
Anglian Water Services Limited Lancaster House Lancaster Way Ermine	in respect of land in plot(s) 2/1, 2/2, 2/3, 2/4, 2/5, 3/2, 3/3, 3/4, 3/6, 3/7, 3/9, 3/10, 3/11, 5/1, 5/2, 5/3, 5/5,
Business Park Huntingdon Cambridgeshire PE29 6XU	5/6, 26/8, 26/9, 26/10, 26/11, 29/15, 30/1, 30/2, 30/5, 30/6
Ronald Hilton Top Farm Grasby Barnetby North	in respect of land in plat(a) 2/6 2/7 2/9 2/0 E/1 E/2
Lincolnshire DN38 6AG	in respect of land in plot(s) 3/6, 3/7, 3/8, 3/9, 5/1, 5/2
CityFibre Limited 15 Bedford Street London WC2E 9HE	in respect of land in plot(s) 3/2, 3/10, 6/13, 10/10, 11/2, 12/7, 13/11, 14/3, 14/6, 14/7
Anthony Roger Dinsdale Elm Tree Farm 11 School Road South Killingholme North Lincolnshire DN40 3HS	in respect of land in plot(s) 4/1, 4/2, 4/3
Cadent Gas Limited Pilot Way Ansty Park Ansty Coventry CV7	in respect of land in plot(s) 2/1 2/0 4/1 4/5 4/6 4/10 4/11 6/4 6/7 7/1 7/2 11/12 10/20 10/21 10/22
9JU	in respect of land in plot(s) 3/1, 3/9, 4/1, 4/5, 4/6, 4/10, 4/11, 6/4, 6/7, 7/1, 7/2, 11/13, 19/30, 19/31, 19/32
Diamond Transmission Partners Hornsea	
One Limited	in respect of land in plot(s) 4/1, 4/2, 6/2, 6/3, 6/7, 6/9, 6/12, 9/12



Part 2: Names and addresses for service of each person within Category 3 that would or might make a relevant claim as defined by Section 57 of the 2008 Act

Name and Address	Description of the interest for which the person in the adjoining column is likely to make a claim
Mid City Place 71 High Holborn London WC1V 6BA	
Vivienne Patricia Dinsdale Elm Tree Farm 11 School Road South Killingholme North Lincolnshire DN40 3HS	in respect of land in plot(s) 4/1, 4/2, 4/3
National Highways Limited Bridge House 1 Walnut Tree Close Guildford GU1 4LZ	in respect of land in plot(s) 1/42, 1/45, 1/47, 1/49, 2/1, 2/2, 2/3, 2/5, 3/2, 3/4, 3/10, 3/11, 4/5, 4/6, 4/7, 4/10, 4/11, 4/12, 5/6, 6/3, 6/7, 6/8
Elizabeth Angela Greetham Guilers Guilers Lane Wymondham NR18 9JX	in respect of land in plot(s) 4/4, 4/8, 4/9, 4/12, 4/13, 4/14, 4/15, 26/10, 26/11
Optimus Wind Limited 5 Howick Place London SW1P 1WG	in respect of land in plot(s) 3/1, 4/2, 4/4, 4/8, 4/9, 4/13, 4/14, 6/3, 6/5, 6/7, 6/8, 6/15, 7/1, 7/2, 8/5, 8/6, 9/12
Crestline Europe, LLP Fourth Floor Phoenix House 1 Station Hill Reading RG1 1NB	in respect of land in plot(s) 5/3



Part 2: Names and addresses for service of each person within Category 3 that would or might make a relevant claim as defined by Section 57 of the 2008 Act

Description of the interest for which the person in the adjoining column is likely to make a claim
in respect of land in plot(s) 5/5
in respect of land in plot(s) 5/5
in respect of land in plot(s) 5/6
in respect of land in plot(s) 5/8
in respect of land in plot(s) 5/9, 5/10
in respect of land in plot(s) 5/9, 5/10
in respect of land in plot(s) 6/2, 6/12



Part 2: Names and addresses for service of each person within Category 3 that would or might make a relevant claim as defined by Section 57 of the 2008 Act

Name and Address	Description of the interest for which the person in the adjoining column is likely to make a claim
Network Rail Limited Waterloo General Office London SE1 8SW	in respect of land in plot(s) 1/1, 1/2, 1/5, 1/8, 1/11, 6/5, 29/15, 30/1, 30/2, 30/5, 30/6
Mizuho Bank, Ltd Otemachi Tower 1-5-5 Otemachi Chiyoda- Ku Tokyo 100-8176	in respect of land in plot(s) 6/3, 6/7, 6/9
Unknown	in respect of land in plot(s) 6/3, 6/7, 6/8
James Dixon Roxton Farm Roxton Road Immingham DN40 1NS	in respect of land in plot(s) 6/2, 6/9, 6/12
Unknown	in respect of land in plot(s) 6/9
Steven Shepherd Bungalow Greenlands Farm Stallingborough Road Grimsby DN41 8JD	in respect of land in plot(s) 6/15, 7/1, 7/2, 7/3, 7/4
S.H. Somerscales Limited Roxton Lane Keelby Grimsby DN41 8JB	in respect of land in plot(s) 6/13, 7/3, 7/4, 7/5, 7/6, 7/7, 7/9



Part 2: Names and addresses for service of each person within Category 3 that would or might make a relevant claim as defined by Section 57 of the 2008 Act

Name and Address	Description of the interest for which the person in the adjoining column is likely to make a claim
Jennifer Barbara Burt Field House Grimsby DN37 8NN	in respect of land in plot(s) 7/9, 8/5, 8/6
Mark Needham Burt Riby Grange Grimsby DN37 8NT	in respect of land in plot(s) 7/9, 8/5, 8/6
J.G. Fisher Limited Gunnerby Farm Hatcliffe Grimsby North East Lincolnshire DN37 0SP	in respect of land in plot(s) 7/10, 8/1, 8/2, 8/4, 8/5, 8/6, 8/7, 8/8
Unknown	in respect of land in plot(s) 7/10, 8/1, 8/2
Handelsbanken plc 3 Thomas Moore Square London E1W 1WY	in respect of land in plot(s) 8/4, 8/7, 8/8
Unknown	in respect of land in plot(s) 8/4, 8/7, 8/8
Aylesby Manor Farms Limited	in respect of land in plot(s) 8/10, 10/10



Part 2: Names and addresses for service of each person within Category 3 that would or might make a relevant claim as defined by Section 57 of the 2008 Act

Description of the interest for which the person in the adjoining column is likely to make a claim
in respect of land in plot(s) 8/10
in respect of land in plot(s) 8/10
in respect of land in plot(s) 8/10
in respect of land in plot(s) 8/11, 9/2, 9/4, 9/11, 9/12, 10/1, 10/2, 10/3, 10/4, 10/5, 10/8
in respect of land in plot(s) 8/11, 9/2, 9/11



Part 2: Names and addresses for service of each person within Category 3 that would or might make a relevant claim as defined by Section 57 of the 2008 Act

Name and Address	Description of the interest for which the person in the adjoining column is likely to make a claim
David Andrew John Spilman The Coach House Aylesby Manor Farms Grimsby DN37 7AW	in respect of land in plot(s) 9/1, 9/4, 9/7, 9/8, 9/10, 9/13, 10/1, 10/2, 10/3, 10/8, 10/9
Joanna Claire Spilman 420 Brentwood Road Gidea Park Romford RM2 6DH	in respect of land in plot(s) 9/1, 9/4, 9/7, 9/8, 9/10, 9/13, 10/1, 10/2, 10/3, 10/8, 10/9
Unknown	in respect of land in plot(s) 9/4, 10/1, 10/2, 10/3, 10/4, 10/5, 10/8
Unknown	in respect of land in plot(s) 9/4, 9/12, 10/1, 10/2, 10/3, 10/4, 10/5, 10/8
Unknown	in respect of land in plot(s) 9/4, 9/12, 10/1, 10/2, 10/3, 10/4, 10/5, 10/8
Heyhill Land Limited 1-3 High Street Dunmow Essex CM6 1UU	in respect of land in plot(s) 10/10
Unknown	in respect of land in plot(s) 10/10



Part 2: Names and addresses for service of each person within Category 3 that would or might make a relevant claim as defined by Section 57 of the 2008 Act

Name and Address	Description of the interest for which the person in the adjoining column is likely to make a claim
Trains and Addition	Document of the interest for which the percent in the days image column to make a claim
Unknown	in respect of land in plot(s) 10/10
Paul Davey Girsby Grange Farm Burgh-on-Bain Market Rasen LN8 6LA	in respect of land in plot(s) 10/11, 10/12, 11/1, 11/2
The Agricultural Mortgage Corporation plc Keens House Anton Mill Road Andover Hampshire SP10 2NQ	in respect of land in plot(s) 10/11, 11/3, 11/4, 11/10, 15/10, 16/1, 16/2, 19/41, 19/43, 19/44, 19/45, 20/1, 20/2, 20/3, 20/4, 20/5, 20/6, 20/8, 22/5, 23/8, 31/16, 31/17, 31/20, 31/21, 31/23, 33/7, 33/9, 33/10, 33/11, 33/12, 33/13, 34/1, 34/2, 34/3, 34/4, 34/5, 34/6, 34/7, 34/8, 34/10, 34/11
Lisa Jane Howes The Maltings 11-15 Brayford Wharf East Lincoln LN5 7AY	in respect of land in plot(s) 11/6
Peter Stuart Fearn 26 Cheltenham Way Cleethorpes DN35 0UG	in respect of land in plot(s) 11/6
Sir Richard Sutton Limited Regent House 41 Great Pulteney Street London W1F 9NZ	in respect of land in plot(s) 11/6, 12/4



Part 2: Names and addresses for service of each person within Category 3 that would or might make a relevant claim as defined by Section 57 of the 2008 Act

Name and Address	Description of the interest for which the person in the adjoining column is likely to make a claim
Unknown	in respect of land in plot(s) 11/3, 11/4, 11/10
Unknown	in respect of land in plot(s) 11/3, 11/4, 11/10
Hugh Christopher Bourn The Old Rectory Louth Road Market Rasen Lincolnshire LN8 5LF	in respect of land in plot(s) 11/3, 11/4, 11/10, 11/12, 12/4
Unknown	in respect of land in plot(s) 11/11, 11/13, 12/2
Gareth James Wilson Dales Farm Irby Upon Humber DN37 7LA	in respect of land in plot(s) 12/3
Natural England 2nd Floor Ceres House 2 Searby Road Lincoln Lincolnshire LN2 4DW	in respect of land in plot(s) 11/11, 11/13, 12/1, 12/2, 12/3, 36/12, 36/13, 36/14, 36/16
Unknown	in respect of land in plot(s) 12/3



Part 2: Names and addresses for service of each person within Category 3 that would or might make a relevant claim as defined by Section 57 of the 2008 Act

Name and Address	Description of the interest for which the person in the adjoining column is likely to make a claim
Unknown	in respect of land in plot(s) 12/3
Unknown	in respect of land in plot(s) 12/3
Unknown	in respect of land in plot(s) 11/11, 11/13, 12/1, 12/2, 12/5
Clydesdale Bank plc 30 St Vincent Place Glasgow G1 2HL	in respect of land in plot(s) 12/3, 12/7
George Sanderson Westgate Carr Road North Kelsey Market Rasen LN7 6LG	in respect of land in plot(s) 12/7
M J Wilson Group Limited Charlton Street Grimsby DN31 1SQ	in respect of land in plot(s) 12/7
Unknown	in respect of land in plot(s) 12/7



Part 2: Names and addresses for service of each person within Category 3 that would or might make a relevant claim as defined by Section 57 of the 2008 Act

Unknown in respect of land in plot(s) 12/7  James Arthur Fussey Westfield Farm College Road East Halton South Humberside DN40 3PN in respect of land in plot(s) 12/6, 12/8, 12/9, 13/1, 13/2, 13/3, 13/4, 13/5, 13/6, 13/7  Mark William Fussey Westfield Farm College Road East Halton South Humberside DN40 3PN in respect of land in plot(s) 12/6, 12/8, 12/9, 13/1, 13/2, 13/3, 13/4, 13/5, 13/6, 13/7  Unknown in respect of land in plot(s) 12/8, 12/9, 13/2, 13/3, 13/4, 13/5, 13/7  Cherry Tree Land Investments LLP in respect of land in plot(s) 13/9		
Unknown  in respect of land in plot(s) 12/7  Unknown  in respect of land in plot(s) 12/7  James Arthur Fussey Westfield Farm College Road East Halton South Humberside DN40 3PN  in respect of land in plot(s) 12/6, 12/8, 12/9, 13/1, 13/2, 13/3, 13/4, 13/5, 13/6, 13/7  Mark William Fussey Westfield Farm College Road East Halton South Humberside DN40 3PN  in respect of land in plot(s) 12/6, 12/8, 12/9, 13/1, 13/2, 13/3, 13/4, 13/5, 13/6, 13/7  Unknown  in respect of land in plot(s) 12/8, 12/9, 13/2, 13/3, 13/4, 13/5, 13/7  Cherry Tree Land Investments LLP	Name and Address	Description of the interest for which the person in the adjoining column is likely to make a claim
Unknown in respect of land in plot(s) 12/7  James Arthur Fussey Westfield Farm College Road East Halton South Humberside DN40 3PN  in respect of land in plot(s) 12/6, 12/8, 12/9, 13/1, 13/2, 13/3, 13/4, 13/5, 13/6, 13/7  Mark William Fussey Westfield Farm College Road East Halton South Humberside DN40 3PN  in respect of land in plot(s) 12/6, 12/8, 12/9, 13/1, 13/2, 13/3, 13/4, 13/5, 13/6, 13/7  Unknown  in respect of land in plot(s) 12/8, 12/9, 13/1, 13/2, 13/3, 13/4, 13/5, 13/7  Cherry Tree Land Investments LLP	Unknown	in respect of land in plot(s) 12/7
Unknown in respect of land in plot(s) 12/7  James Arthur Fussey Westfield Farm College Road East Halton South Humberside DN40 3PN in respect of land in plot(s) 12/6, 12/8, 12/9, 13/1, 13/2, 13/3, 13/4, 13/5, 13/6, 13/7  Mark William Fussey Westfield Farm College Road East Halton South Humberside DN40 3PN in respect of land in plot(s) 12/6, 12/8, 12/9, 13/1, 13/2, 13/3, 13/4, 13/5, 13/6, 13/7  Unknown in respect of land in plot(s) 12/8, 12/9, 13/2, 13/3, 13/4, 13/5, 13/7		
James Arthur Fussey Westfield Farm College Road East Halton South Humberside DN40 3PN  Mark William Fussey Westfield Farm College Road East Halton South Humberside DN40 3PN  in respect of land in plot(s) 12/6, 12/8, 12/9, 13/1, 13/2, 13/3, 13/4, 13/5, 13/6, 13/7  Mark William Fussey Westfield Farm College Road East Halton South Humberside DN40 3PN  in respect of land in plot(s) 12/6, 12/8, 12/9, 13/1, 13/2, 13/3, 13/4, 13/5, 13/6, 13/7  Unknown  in respect of land in plot(s) 12/8, 12/9, 13/2, 13/3, 13/4, 13/5, 13/7	Unknown	in respect of land in plot(s) 12/7
Westfield Farm College Road East Halton South Humberside DN40 3PN  Mark William Fussey Westfield Farm College Road East Halton South Humberside DN40 3PN  in respect of land in plot(s) 12/6, 12/8, 12/9, 13/1, 13/2, 13/3, 13/4, 13/5, 13/6, 13/7  Unknown  in respect of land in plot(s) 12/6, 12/8, 12/9, 13/1, 13/2, 13/3, 13/4, 13/5, 13/6, 13/7  Cherry Tree Land Investments LLP	Unknown	in respect of land in plot(s) 12/7
Westfield Farm College Road East Halton South Humberside DN40 3PN  In respect of land in plot(s) 12/6, 12/8, 12/9, 13/1, 13/2, 13/3, 13/4, 13/5, 13/6, 13/7  Unknown  In respect of land in plot(s) 12/8, 12/9, 13/2, 13/3, 13/4, 13/5, 13/7  Cherry Tree Land Investments LLP	Westfield Farm College Road East Halton	in respect of land in plot(s) 12/6, 12/8, 12/9, 13/1, 13/2, 13/3, 13/4, 13/5, 13/6, 13/7
in respect of land in plot(s) 12/8, 12/9, 13/2, 13/3, 13/4, 13/5, 13/7  Cherry Tree Land Investments LLP	Westfield Farm College Road East Halton	in respect of land in plot(s) 12/6, 12/8, 12/9, 13/1, 13/2, 13/3, 13/4, 13/5, 13/6, 13/7
	Unknown	in respect of land in plot(s) 12/8, 12/9, 13/2, 13/3, 13/4, 13/5, 13/7
	Cherry Tree Land Investments LLP	in respect of land in plot(s) 13/9



Part 2: Names and addresses for service of each person within Category 3 that would or might make a relevant claim as defined by Section 57 of the 2008 Act

Name and Address	Description of the interest for which the person in the adjoining column is likely to make a claim
Badger Hills Main Road Beelby Grimsby DN37 0TN	
Joseph Ross Fenwick Beelsby Hall Grimsby North East Lincolnshire DN37 0TN	in respect of land in plot(s) 13/9
Northern Powergrid Limited Lloyds Court 78 Grey Street Newcastle upon Tyne NE1 6AF	in respect of land in plot(s) 1/20, 1/36, 1/41, 1/46, 1/49, 1/50, 1/51, 1/52, 1/53, 1/54, 1/55, 1/56, 1/59, 1/60, 1/61, 1/63, 1/64, 1/65, 1/67, 1/72, 1/73, 1/74, 1/77, 1/78, 1/79, 3/3, 3/5, 3/10, 4/1, 4/2, 4/3, 4/5, 4/6, 4/7, 4/10, 4/12, 5/2, 5/7, 5/9, 7/1, 7/2, 7/3, 7/4, 7/7, 9/1, 9/7, 9/8, 9/10, 9/13, 10/5, 10/8, 10/9, 12/1, 12/9, 13/4, 13/5, 13/7, 13/8, 13/9, 13/10, 15/4, 16/2, 16/7, 16/8, 17/1, 18/8, 18/9, 18/10, 19/1, 19/2, 19/3, 19/28, 19/37, 19/38, 19/39, 21/1, 21/4, 21/5, 21/6, 21/7, 21/11, 21/13, 22/6, 24/9, 25/4, 25/8, 26/11, 27/3, 27/6, 27/8, 27/9, 28/4, 28/5, 28/15, 28/16, 29/9, 29/15, 30/9, 31/15, 33/9, 34/18, 34/22, 35/4, 35/6, 35/20, 35/25, 35/29, 35/30, 35/36
Philip Donald Fenwick Beelsby Hall Grimsby North East Lincolnshire DN37 0TN	in respect of land in plot(s) 13/9
Angela Hilary Cook Manor House Cherry Cobb Lane Barnoldby- le-Beck Grimsby DN37 0AX	in respect of land in plot(s) 13/10
Ronald Richard John Cook	in respect of land in plot(s) 13/10
	in respect or land in plot(s) 10/10



Part 2: Names and addresses for service of each person within Category 3 that would or might make a relevant claim as defined by Section 57 of the 2008 Act

Name and Address	Description of the interest for which the person in the adjoining column is likely to make a claim
Manor House Cherry Cobb Lane Barnoldby- le-Beck Grimsby DN37 0AX	
Unknown	in respect of land in plot(s) 13/10
George Peter Strawson East Ravendale Farm Grimsby North East Lincolnshire DN37 0RX	in respect of land in plot(s) 14/3, 14/4
Pauline Elizabeth Strawson East Ravendale Farm Grimsby North East Lincolnshire DN37 0RX	in respect of land in plot(s) 14/3, 14/4
Barclays Security Trustee Limited 1 Churchill Place London E14 5HP	in respect of land in plot(s) 14/5, 14/7, 25/6, 33/3
lan Robinson Haverstoe Cottage Wendover Lane Humberston North East Lincolnshire DN36 4HX	In respect of land in plot(s) 14/3, 14/5, 14/8, 15/1, 15/2, 15/3



Part 2: Names and addresses for service of each person within Category 3 that would or might make a relevant claim as defined by Section 57 of the 2008 Act

Name and Address	Description of the interest for which the person in the adjoining column is likely to make a claim
Susan Margaret Preston Haverstoe Cottage Wendover Lane Humberston Grimsby North East Lincolnshire DN36 4HX	in respect of land in plot(s) 14/3, 14/5, 14/8, 15/1, 15/2
Unknown	in respect of land in plot(s) 14/5, 14/7
Barclays Bank plc Residential Mortgages Barclays UK Mortgage Services POBOX 8575 Leicester LE18 9AW	in respect of land in plot(s) 14/8, 15/1, 15/2
Unknown	in respect of land in plot(s) 15/3
Unknown	in respect of land in plot(s) 15/3
Wienerberger Limited Wienerberger House Brooks Drive Cheadle SK8 3SA	in respect of land in plot(s) 15/3, 15/4, 15/5



Part 2: Names and addresses for service of each person within Category 3 that would or might make a relevant claim as defined by Section 57 of the 2008 Act

Name and Address	Description of the interest for which the person in the adjoining column is likely to make a claim
Andrew Richard Cartwright 3 Shaws Farm Bungalow Ashby-cum-Fenby Grimsby DN37 0RT	in respect of land in plot(s) 15/4, 15/7
Unknown	in respect of land in plot(s) 15/6
HSBC UK Bank plc 1 Centenary Square Birmingham B1 1HQ	in respect of land in plot(s) 15/8, 31/24, 31/25, 32/1
R.M.Cottingham Limited The Office Hoe Hill Farm Swinhope Binbrook Lincoln LN3 6HX	in respect of land in plot(s) 15/7, 15/8
Jonathan Arthur Durrant The Grange Ashby Lane Ashby-Cum-Fenby Grimsby DN37 0RT	in respect of land in plot(s) 15/9
Joseph Durrant The Grange Ashby Lane Ashby-Cum-Fenby Grimsby DN37 0RT	in respect of land in plot(s) 15/9



Part 2: Names and addresses for service of each person within Category 3 that would or might make a relevant claim as defined by Section 57 of the 2008 Act

Name and Address	Description of the interest for which the person in the adjoining column is likely to make a claim	
Matthew Peter Durrant The Grange Ashby Lane Ashby-Cum-Fenby Grimsby DN37 0RT	in respect of land in plot(s) 15/9	
Sally Wright The Grange Ashby Lane Ashby-Cum-Fenby Grimsby DN37 0RT	in respect of land in plot(s) 15/9	
Sarah Mabel Durrant The Grange Ashby Lane Ashby-Cum-Fenby Grimsby DN37 0RT	in respect of land in plot(s) 15/9	
Unknown	in respect of land in plot(s) 15/9	
Unknown	in respect of land in plot(s) 15/10, 16/1, 16/2	
Unknown	in respect of land in plot(s) 15/10, 16/1, 16/2	
Unknown	in respect of land in plot(s) 15/10, 16/1, 16/2	



Part 2: Names and addresses for service of each person within Category 3 that would or might make a relevant claim as defined by Section 57 of the 2008 Act

Name and Address	Description of the interest for which the person in the adjoining column is likely to make a claim
Unknown	in respect of land in plot(s) 15/10, 16/1, 16/2
Unknown	in respect of land in plot(s) 15/10, 16/1, 16/2
Janet Mary Haigh The Grange Grainsby Grimsby Lincolnshire DN36 5PU	in respect of land in plot(s) 16/8, 16/9, 18/3, 18/4, 18/8, 18/9, 18/10, 19/1, 19/2, 19/3, 19/13, 19/16, 19/20
Joseph John Wootton The Staithe Home Piece Church Road Diss Norfolk IP22 2PH	in respect of land in plot(s) 16/8, 16/9, 18/3, 18/4, 18/8, 18/9, 18/10, 19/1, 19/2, 19/3, 19/13, 19/16, 19/20
Steven Andrew Czornyj Field House Church Road Old Bolingbroke Spilsby Lincolnshire PE23 4HF	in respect of land in plot(s) 16/8, 16/9, 18/3, 18/4, 18/8, 18/9, 18/10, 19/1, 19/2, 19/3, 19/13, 19/16, 19/20
Grainsby Farms Limited The Estate Office Grainsby Lane Grainsby Grimsby DN36 5PU	in respect of land in plot(s) 16/4, 16/5, 16/7, 16/8, 16/9, 16/10, 17/1, 17/2, 18/1, 18/2, 18/5, 18/6, 18/8, 18/9, 18/10, 18/11, 19/1, 19/2, 19/3, 19/4, 19/5, 19/6, 19/7, 19/8, 19/9, 19/10, 19/11, 19/12, 19/14, 19/21



Part 2: Names and addresses for service of each person within Category 3 that would or might make a relevant claim as defined by Section 57 of the 2008 Act

Name and Address	Description of the interest for which the person in the adjoining column is likely to make a claim	
Unknown	in respect of land in plot(s) 16/5, 16/9, 16/10, 17/1, 17/2, 18/1, 18/2, 18/5, 18/6, 18/11, 19/4, 19/10, 19/14, 19/21	
Lincolnshire County Council County Offices Newland Lincoln LN1 1YL	in respect of land in plot(s) 9/3, 18/3, 18/4, 19/13, 19/16, 19/18, 19/20, 19/33, 19/34, 19/36, 20/9, 20/10, 20/12, 21/7, 21/14, 22/7, 23/4, 24/2, 24/5, 24/7, 24/9, 25/8, 25/9, 26/1, 26/8, 26/9, 26/11, 27/6, 27/8, 28/6, 28/9, 28/15, 29/7, 29/9, 30/3, 30/9, 31/4, 31/8, 31/15, 31/23, 34/17, 34/20, 34/23, 34/24, 35/6, 35/9, 35/20, 35/27, 35/36, 35/40, 36/4	
HSBC Bank plc 8 Canada Square London E14 5HQ	in respect of land in plot(s) 18/7, 21/13	
Unknown	in respect of land in plot(s) 18/7	
Lunette Services Three Limited Brook Farm Hambleton Road Egleton Oakham LE15 8AE	in respect of land in plot(s) 19/15	
Unknown	in respect of land in plot(s) 19/18	
Unknown	in respect of land in plot(s) 19/23, 19/24, 19/25, 19/26, 19/27, 19/28, 19/30, 19/31, 19/32, 19/36, 19/37,	



Part 2: Names and addresses for service of each person within Category 3 that would or might make a relevant claim as defined by Section 57 of the 2008 Act

Name and Address	Description of the interest for which the person in the adjoining column is likely to make a claim
	19/38, 19/39, 19/40, 19/41, 19/42, 19/43, 19/44, 19/45, 20/1, 20/2, 20/3, 20/4, 20/5, 20/6, 20/8
J. and A Young (Leicester) Limited 15 Saxon Way East Corby NN18 9EY	in respect of land in plot(s) 19/29, 19/33, 19/34, 19/36
Jill Lindsay Parker Highfield Farm The Heath Metheringham Lincoln LN4 3DF	in respect of land in plot(s) 19/13, 19/33, 19/34
Unknown	in respect of land in plot(s) 19/33, 19/34
Bluestone Ludborough 2 Ltd 44-50 High Street Rayleigh SS6 7EA	in respect of land in plot(s) 19/35
R.Caudwell (Produce) Limited Estate Office Ludborough Grimsby Lincolnshire DN36 5SG	in respect of land in plot(s) 19/13, 19/16, 19/17, 19/20, 19/22, 19/23, 19/27, 19/35, 19/37, 19/38, 19/40, 19/41, 19/42, 20/6, 20/7, 20/9, 20/10, 20/11, 20/12, 20/13, 20/14, 20/15, 20/16, 20/17, 20/18
Unknown	in respect of land in plot(s) 19/40, 19/42



Part 2: Names and addresses for service of each person within Category 3 that would or might make a relevant claim as defined by Section 57 of the 2008 Act

Description of the interest for which the person in the adjoining column is likely to make a claim
in respect of land in plot(s) 19/40, 19/42
in respect of land in plot(s) 11/13, 19/19, 19/23, 19/27, 19/31, 19/34, 19/38, 19/41, 19/44, 20/3, 20/5, 20/13, 20/17, 20/20, 20/23, 20/26, 20/29, 21/2, 21/5, 33/12, 34/2, 34/7, 34/9, 35/25, 35/29, 35/30
in respect of land in plot(s) 20/14, 20/15, 20/16
in respect of land in plot(s) 20/20, 20/21, 20/22, 20/24
in respect of land in plot(s) 20/20, 20/21, 20/22, 20/24
in respect of land in plot(s) 20/19, 20/20, 20/21



Part 2: Names and addresses for service of each person within Category 3 that would or might make a relevant claim as defined by Section 57 of the 2008 Act

Name and Address	Description of the interest for which the person in the adjoining column is likely to make a claim
Unknown	in respect of land in plot(s) 20/19, 20/21
Unknown	in respect of land in plot(s) 20/22, 20/23, 20/24
Brian Mager Limited Laburnum Farm Ludborough Grimsby Lincolnshire DN36 5SF	in respect of land in plot(s) 20/24
Unknown	in respect of land in plot(s) 20/29, 21/2, 21/5
Mark Robert Casswell Eastfield House Farm Station Road Grimsby DN36 5QU	in respect of land in plot(s) 21/9
Unknown	in respect of land in plot(s) 21/9
Unknown	in respect of land in plot(s) 21/9



Part 2: Names and addresses for service of each person within Category 3 that would or might make a relevant claim as defined by Section 57 of the 2008 Act

Name and Address	Description of the interest for which the person in the adjoining column is likely to make a claim
Great Northern & East Lincolnshire Railway Limited 2 Russell Court Cleethorpes South Humberside DN35 0NT	in respect of land in plot(s) 21/11
Unknown	in respect of land in plot(s) 21/11
Mark James Buckley Chequers Farm Pear Tree Lane Fulstow Louth LN11 0XY	in respect of land in plot(s) 15/6, 20/20, 20/21, 20/22, 20/24, 21/13, 21/15, 21/16, 21/17, 21/18, 22/1, 22/2, 22/3, 22/4, 22/6
Stephen Edward Buckley Chequers Farm Pear Tree Lane Fulstow Louth LN11 0XY	in respect of land in plot(s) 15/6, 20/20, 20/21, 20/22, 20/24, 21/13, 21/15, 21/16, 21/17, 21/18, 22/1, 22/2, 22/3, 22/4, 22/6
Christopher Charles Waller Grove Farm Holywell Lane Utterby Louth LN11 0TU	in respect of land in plot(s) 22/5
Charles Christian Nicholson BT Turners Green Farm Turners Green Lane Hook Hampshire RG27 8BE	in respect of land in plot(s) 23/3, 23/4



Part 2: Names and addresses for service of each person within Category 3 that would or might make a relevant claim as defined by Section 57 of the 2008 Act

Name and Address	Description of the interest for which the person in the adjoining column is likely to make a claim
Gordon Ernest Lee-Steere c/o The Elvetham Estate Office Hook Hampshire RG27 8AW	in respect of land in plot(s) 23/3, 23/4
Martha Rodmandon Nicholson c/o The Elvetham Estate Office Hook Hampshire RG27 8AW	in respect of land in plot(s) 23/3, 23/4
Andrew James Overton Brader Manor Farm Little Grimsby Louth LN11 0UU	in respect of land in plot(s) 23/4
Julie Denise Brader Manor Farm Little Grimsby Louth LN11 0UU	in respect of land in plot(s) 23/4
Marcus James Waumsley Grange View Bungalow Little Grimsby Louth Lincolnshire LN11 0TZ	in respect of land in plot(s) 23/5
Unknown	in respect of land in plot(s) 23/5



Part 2: Names and addresses for service of each person within Category 3 that would or might make a relevant claim as defined by Section 57 of the 2008 Act

Description of the interest for which the person in the adjoining column is likely to make a claim
in respect of land in plot(s) 23/7
in respect of land in plot(s) 23/4, 23/10, 23/12, 24/1, 24/2, 24/4
in respect of land in plot(s) 23/10, 23/12, 24/1, 24/2, 24/4
in respect of land in plot(s) 23/10, 23/12, 24/1, 24/2, 24/4
in respect of land in plot(s) 23/12, 24/1, 24/2, 24/4
in respect of land in plot(s) 24/4, 24/5
in respect of land in plot(s) 24/3, 24/4, 24/5



Part 2: Names and addresses for service of each person within Category 3 that would or might make a relevant claim as defined by Section 57 of the 2008 Act

Name and Address	Description of the interest for which the person in the adjoining column is likely to make a claim
Margaret Anne Brader Manor Farm Little Grimsby Louth LN11 0UU	in respect of land in plot(s) 24/4, 24/5
Paul Joseph Bennett Brackenborough Hall Brackenborough Louth LN11 0NS	in respect of land in plot(s) 24/6, 24/7, 24/8
Mark Stewart Pridgeon Northfield Farm Fanthorpe Lane Louth LN11 0SU	in respect of land in plot(s) 24/9, 24/10, 24/11, 25/1, 25/2
Unknown	in respect of land in plot(s) 24/11, 25/1, 25/2
John Harold Pridgeon River Farm Keddington Corner Louth LN11 7DX	in respect of land in plot(s) 25/3, 25/4, 25/5, 25/6, 25/8
Unknown	in respect of land in plot(s) 25/6



Part 2: Names and addresses for service of each person within Category 3 that would or might make a relevant claim as defined by Section 57 of the 2008 Act

Name and Address	Description of the interest for which the person in the adjoining column is likely to make a claim
Patricia Mary Sharpley Boswell House Boswell Louth LN11 0SG	in respect of land in plot(s) 25/8
Roger Frank Henry Sharpley Boswell House Boswell Louth LN11 0SG	in respect of land in plot(s) 25/8
Rowe Agricultural Limited 22 Mount Ephraim Tunbridge Wells TN4 8AS	in respect of land in plot(s) 25/8
Thomas Stuart Shucksmith High Street House High Street Alvingham Louth LN11 0QA	in respect of land in plot(s) 25/8, 25/9, 26/1, 26/5, 26/6, 26/7,
Environment Agency Horizon House Deanery Road Bristol BS1 5AH	in respect of land in plot(s) 1/56, 1/65, 14/3, 14/6, 26/7, 26/10, 29/2, 29/4, 29/7, 31/12, 33/5
J.R. Greenfield Limited Highfield House Louth Road North Cockerington Louth LN11 7DY	in respect of land in plot(s) 26/11, 26/13



Part 2: Names and addresses for service of each person within Category 3 that would or might make a relevant claim as defined by Section 57 of the 2008 Act

Name and Address	Description of the interest for which the person in the adjoining column is likely to make a claim
Unknown	in respect of land in plot(s) 26/11
Unknown	in respect of land in plot(s) 26/11
Unknown	in respect of land in plot(s) 26/11
Unknown	in respect of land in plot(s) 26/11
Richard Christopher Parker Manor Farm Church Lane Alvingham Louth LN11 0PY	in respect of land in plot(s) 26/9, 26/12
R & A Needham Farms Limited Hill House Farm Pedlar Lane South Cockerington Louth Lincolnshire LN11 7EX	in respect of land in plot(s) 27/6, 27/7, 27/8, 28/6, 28/8, 28/9, 28/10, 29/14, 29/15, 30/1, 30/2, 30/3, 30/4, 30/5, 30/6, 30/8, 30/9
Barbara Marion Needham The Hollies South Cockerington Louth Lincolnshire LN11 7EA	in respect of land in plot(s) 27/3, 27/4, 27/5, 27/6, 27/8, 27/9, 27/10, 27/12, 28/1



Part 2: Names and addresses for service of each person within Category 3 that would or might make a relevant claim as defined by Section 57 of the 2008 Act

Name and Address	Description of the interest for which the person in the adjoining column is likely to make a claim
Christine Margaret Wells The Rookery Louth Road South Somercotes Louth LN11 7BW	in respect of land in plot(s) 27/3, 27/4, 27/5, 27/9, 27/10, 27/12, 28/1
Kenneth Alan Wells The Rookery Louth Road South Somercotes Louth LN11 7BW	in respect of land in plot(s) 27/3, 27/4, 27/5, 27/9, 27/10, 27/12, 28/1
Philip Henry Needham The Hollies South Cockerington Louth Lincolnshire LN11 7EA	in respect of land in plot(s) 27/3, 27/4, 27/5, 27/6, 27/8, 27/9, 27/10, 27/12, 28/1
Simon Alan Wells The Rookery Louth Road South Somercotes Louth LN11 7BW	in respect of land in plot(s) 27/3, 27/4, 27/5, 27/9, 27/10, 27/12, 28/1
Charles Edward Nicholson Grove Farm Grimoldby Louth Lincolnshire LN11 9QD	in respect of land in plot(s) 27/13, 28/2, 28/3, 28/11, 28/13, 28/14, 28/16, 30/9
Jake Nicholson Grove Farm Grimoldby Louth Lincolnshire LN11 8HE	in respect of land in plot(s) 27/13, 28/2, 28/3, 28/11, 28/13, 28/14, 28/16



Part 2: Names and addresses for service of each person within Category 3 that would or might make a relevant claim as defined by Section 57 of the 2008 Act

Name and Address	Description of the interest for which the person in the adjoining column is likely to make a claim
Lincoln Diocesan Trust and Board of Finance Limited Edward King House Minster Yard Lincoln LN2 1PU	in respect of land in plot(s) 27/13, 28/2, 28/3, 28/9, 28/11, 28/15, 30/12, 30/13, 30/19, 34/4, 34/8, 34/10
Robert James Nicholson Grove Farm Grimoldby Louth Lincolnshire LN11 8HE	in respect of land in plot(s) 27/13, 28/2, 28/3, 28/11, 28/13, 28/14, 28/16, 30/7, 30/9
Andrew Teanby Scupholme House Farm Scupholme Louth Lincolnshire LN11 7EJ	in respect of land in plot(s) 28/5, 28/7
Betty Needham c/o Andrew Teanby Scupholme House Farm Scupholme Louth Lincolnshire LN11 7EJ	in respect of land in plot(s) 28/5, 28/6, 28/7, 28/9
Peter Alfred Teanby c/o Andrew Teanby Scupholme House Farm Scupholme Louth Lincolnshire LN11 7EJ	in respect of land in plot(s) 28/6, 28/7, 28/9
Lindsey Marsh Internal Drainage Board Wellington House Manby Park Manby Louth LN11 8UU	in respect of land in plot(s) 15/5, 28/8, 28/9, 28/10, 29/13, 29/14, 30/3, 30/4, 30/7, 30/8, 30/9, 30/10, 30/14, 30/17, 31/5, 31/9, 31/18, 31/22, 32/1, 32/2, 33/3, 33/8, 34/24, 34/25, 35/3, 35/4, 35/5, 35/10, 35/17,



Part 2: Names and addresses for service of each person within Category 3 that would or might make a relevant claim as defined by Section 57 of the 2008 Act

	of the 2000 Act
Name and Address	Description of the interest for which the person in the adjoining column is likely to make a claim
	35/18, 35/19, 35/20, 35/21, 35/24, 35/25, 35/27, 35/29, 35/30, 35/31, 35/33, 35/36, 35/37, 35/38, 35/39, 35/41, 35/42, 36/1, 36/2
Nicolas James Denby Stain Hill Farm Stain Lane Withern Alford LN13 0PF	in respect of land in plot(s) 29/3, 29/4, 29/5, 29/7
Matthew Raymond Graves Pickhill Farm Pickhill Lane Grimoldby Louth LN11 8TH	in respect of land in plot(s) 29/9, 29/10
Unknown	in respect of land in plot(s) 30/7
Alan Willson Northfield Farm Little Carlton Louth LN11 8HN	in respect of land in plot(s) 30/12, 30/13, 30/14, 30/17
William Tym Morgan 2 Church Hill Combrook Warwickshire CV35 9HP	in respect of land in plot(s) 30/14
Frederick Winston Howell The Woodlands Main Road Theddlethorpe Mablethorpe Lincolnshire LN12 1NQ	in respect of land in plot(s) 30/9, 30/10, 30/11, 30/15, 30/16, 30/18, 30/19, 30/23, 30/24, 30/25, 31/1, 31/2, 31/3, 31/4, 31/6, 31/7, 31/8, 33/5, 33/6, 34/13, 34/15, 34/16, 34/17



Part 2: Names and addresses for service of each person within Category 3 that would or might make a relevant claim as defined by Section 57 of the 2008 Act

Name and Address	Description of the interest for which the person in the adjoining column is likely to make a claim
Darren Michael Joseph Howell Culloden House Pinfold Lane Little Cawthorpe Louth LN11 8FB	in respect of land in plot(s) 30/21, 35/12, 35/13, 35/14, 35/15, 35/16
Rick Howell Farms Limited The Woodlands Main Road Theddlethorpe Lincolnshire LN12 1NQ	in respect of land in plot(s) 30/10, 30/11, 30/15, 30/16, 30/18, 30/19, 30/20, 30/21, 30/23, 30/24, 30/25, 31/1, 31/2, 31/4, 31/5, 31/6, 31/8, 31/9, 31/10, 31/11, 33/6, 34/13, 34/15, 34/16
Robert William Mountain Walk Farm Lordship Road Great Carlton Louth Lincolnshire LN11 8JT	in respect of land in plot(s) 31/13, 31/19
Thomas George Mountain Windswept Lordship Road Great Carlton Louth LN11 8JT	in respect of land in plot(s) 31/13, 31/19
David Alwin Spetch Carlton Grange Saltfleetby Louth LN11 7TX	in respect of land in plot(s) 31/16, 31/17, 31/20, 31/21, 31/23
Charles Edward Stubbs Woodthorpe Hall Woodthorpe Alford LN13 0DD	in respect of land in plot(s) 31/24, 31/25, 32/1



Part 2: Names and addresses for service of each person within Category 3 that would or might make a relevant claim as defined by Section 57 of the 2008 Act

Description of the interest for which the person in the adjoining column is likely to make a claim
in respect of land in plot(s) 31/24, 31/25, 32/1
in respect of land in plot(s) 31/24, 31/25, 32/1
in respect of land in plot(s) 32/2, 33/1, 33/2, 33/4
in respect of land in plot(s) 32/2, 33/1, 33/2, 33/4
in respect of land in plot(s) 32/2, 33/1, 33/2, 33/3, 33/4
in respect of land in plot(s) 32/2, 33/1, 33/2, 33/4, 33/5



Part 2: Names and addresses for service of each person within Category 3 that would or might make a relevant claim as defined by Section 57 of the 2008 Act

Name and Address	Description of the interest for which the person in the adjoining column is likely to make a claim
Unknown	in respect of land in plot(s) 33/6
Benjamin Joseph Unsworth Wolfs End Grove Road Theddlethorpe Mablethorpe LN12 1PD	in respect of land in plot(s) 33/5, 33/7, 33/9, 33/10, 34/11
Irene Unsworth White House Farm Main Road Saltfleetby Louth LN11 7SN	in respect of land in plot(s) 33/5, 33/7, 33/9, 33/10, 34/11
Robert Unsworth White House Farm Main Road Saltfleetby Louth LN11 7SN	in respect of land in plot(s) 33/5, 33/7, 33/9, 33/10, 34/11
Simon Greville Howell Ship Cottage Churchill Lane Theddlethorpe Mablethorpe LN12 1PQ	in respect of land in plot(s) 33/11, 33/13, 34/1, 34/3, 34/4, 34/5, 34/6, 34/8, 34/9, 34/10, 34/12, 34/13, 34/14, 34/15, 34/16, 34/18, 34/19, 34/20, 34/21, 34/22, 34/23, 35/2, 35/3, 35/6
Unknown	in respect of land in plot(s) 34/19



Part 2: Names and addresses for service of each person within Category 3 that would or might make a relevant claim as defined by Section 57 of the 2008 Act

Name and Address	Description of the interest for which the person in the adjoining column is likely to make a claim
Law Debenture Trust Corporation P.L.C. (The) 8th Floor 100 Bishopsgate London EC2N 4AG	in respect of land in plot(s) 34/21
Saltfleetby Energy Limited Building 3 Chiswick Park 566 Chiswick High Road London W4 5YA	in respect of land in plot(s) 34/21, 35/26
Dallas Charles Howell 98 Victoria Road Mablethorpe LN12 2AJ	in respect of land in plot(s) 34/18, 34/19, 34/20, 34/21, 34/22, 34/23
Unknown	in respect of land in plot(s) 34/23
John Inniss The Poplars Mablethorpe Road Theddlethorpe Mablethorpe LN12 1NJ	in respect of land in plot(s) 35/4, 35/6
Theresa Waylitt The Poplars Mablethorpe Road Theddlethorpe Mablethorpe LN12 1NJ	in respect of land in plot(s) 35/4, 35/6



Part 2: Names and addresses for service of each person within Category 3 that would or might make a relevant claim as defined by Section 57 of the 2008 Act

Name and Address	Description of the interest for which the person in the adjoining column is likely to make a claim		
Andrew Paul Tempest Harpsbridge House Harps Bridge Lane Theddlethorpe Mablethorpe LN12 1NL	in respect of land in plot(s) 35/9, 35/10		
Jeanette Louise Tempest Harpsbridge House Harps Bridge Lane Theddlethorpe Mablethorpe LN12 1NL	in respect of land in plot(s) 35/9, 35/10		
Katherine Mary Barker Olcote House Harpsbridge Lane Theddlethorpe Mablethorpe Lincolnshire LN12 1NL	in respect of land in plot(s) 35/9, 35/10		
Paul Jarvis Harpsbridge Cottage Harpsbridge Lane Theddlethorpe Mablethorpe LN12 1NL	in respect of land in plot(s) 35/9, 35/10		
Sharon Jarvis Harpsbridge Cottage Harpsbridge Lane Theddlethorpe Mablethorpe LN12 1NL	in respect of land in plot(s) 35/9, 35/10		
Neil Tuxworth Silvadale Market Rasen Road South Elkington Louth LN11 ORU	in respect of land in plot(s) 35/10		



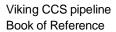
Part 2: Names and addresses for service of each person within Category 3 that would or might make a relevant claim as defined by Section 57 of the 2008 Act

Name and Address	Description of the interest for which the person in the adjoining column is likely to make a claim		
The Occupier	in respect of land in plot(s) 35/22, 35/23, 35/28		
Angus Energy plc Building 3 Chiswick Park 566 Chiswick High Street London W4 5YA	in respect of land in plot(s) 35/20, 35/25, 35/29, 35/30, 35/32, 35/34		
Unknown	in respect of land in plot(s) 35/19, 35/20, 35/21, 35/24, 35/25, 35/26, 35/27, 35/29, 35/30, 35/31, 35/33, 35/36, 35/37, 35/39, 35/41, 35/42, 36/1, 36/2, 36/8, 36/9, 36/10, 36/11		
David Thomas Walter House The Elms Stratford Road Mablethorpe LN12 1EX	in respect of land in plot(s) 36/3, 36/4, 36/5		
Hilda Mary House 10 Kent Avenue Theddlethorpe Mablethorpe LN12 1QE	in respect of land in plot(s) 36/3, 36/4, 36/5		
Susan Mary House Bleak House Farm North End Mablethorpe LN12 1QG	in respect of land in plot(s) 35/39, 35/41, 36/2, 36/3, 36/4, 36/5, 36/6, 36/7, 36/8, 36/9, 36/10, 36/11		



Part 2: Names and addresses for service of each person within Category 3 that would or might make a relevant claim as defined by Section 57 of the 2008 Act

Name and Address	Description of the interest for which the person in the adjoining column is likely to make a claim
Joanna House Bleak House Farm North End Mablethorpe LN12 1QG	in respect of land in plot(s) 36/4, 36/6
National Grid Electricity Distribution plc Avonbank Feeder Road Bristol Avon BS2 0TB	in respect of land in plot(s) 35/36, 36/4, 36/6
Unknown	in respect of land in plot(s) 36/13
The King's Most Excellent Majesty in Right of His Crown 1 St James's Market London SW1Y 4AH	in respect of land in plot(s) 36/12, 36/14, 36/15, 36/16
Chrysaor Production (U.K.) Limited 23 Lower Belgrave Street London SW1W 0NR	in respect of land in plot(s) 36/13, 36/14, 36/16
Ørsted (UK) Limited 5 Howick Place London SW1P 1WG	in respect of land in plot(s) 4/2, 4/3, 6/3, 6/4, 6/5, 6/6, 6/7, 6/7, 6/8, 6/9, 6/10, 6/11, 6/12, 6/15







# PART 3: Names and addresses of those persons whose entitlement to enjoy private easements or rights may be extinguished, suspended or interfered with

	Part 3: Names and addresses of those persons whose entitlement to enjoy private easements or rights may be extinguished, suspended, or interfered with			
Land Plans sheet No.	Plot Ref	Description of Land	Names of all those entitled to enjoy easements or other private rights over land (including private rights of navigation over water) which it is proposed shall be extinguished, suspended, or interfered with	
1	1/1	Permanent acquisition of subsurface in approximately 656 square metres of railway track (BRI2 Brocklesby to Immingham Branch), embankment and hedgerow (north of Humber Road, A160, South Killingholme)	Air Products (BR) Limited Hersham Place Molesey Road Walton on Thames Surrey KT12 4RZ (in respect of a Caution dated 26 January 2009)	
1	1/2	Permanent acquisition of subsurface in approximately 30 square metres of railway track (BRI2 Brocklesby to Immingham Branch), embankment, underground pipeline and hedgerow (north of Humber Road, A160, South Killingholme)	Air Products (BR) Limited Hersham Place Molesey Road Walton on Thames Surrey KT12 4RZ (in respect of a Caution dated 26 January 2009)  Phillips 66 Limited 7th Floor 200-202 Aldersgate Street Barbican London EC1A 4HD (in respect of a Caution dated 9 February 2011)	



	Part 3: Names and addresses of those persons whose entitlement to enjoy private easements or rights may be extinguished, suspended, or interfered with			
Land Plans sheet No.	Plot Ref	Description of Land	Names of all those entitled to enjoy easements or other private rights over land (including private rights of navigation over water) which it is proposed shall be extinguished, suspended, or interfered with	
1	1/3	Permanent acquisition of subsurface in approximately 630 square metres of overground pipelines, industrial apparatus and hardstanding (north of Humber Road, A160, South Killingholme)	Air Products (BR) Limited Hersham Place Molesey Road Walton on Thames Surrey KT12 4RZ (in respect of rights granted by a Deed dated 20 May 1995)  Lloyds Bank plc 25 Gresham Street London EC2V 7HN (as Mortgagee for VPI Immingham LLP) (in respect of land on the south-west side of Rosper Road, South Killingholme, Immingham)  National Grid Electricity Transmission plc 1-3 The Strand London WC2N 5EH (in respect of rights granted by a Deed dated 14 December 2001)	
1	1/4	Permanent acquisition of subsurface in approximately 2716 square metres of overground pipelines, drain and access track (north of Humber Road, A160, South Killingholme)	Able Humber Port Services Limited Able House Billingham Reach Industrial Estate Haverton Hill Road Billingham Teeside	



	Part 3: Names and addresses of those persons whose entitlement to enjoy private easements or rights may be extinguished, suspended, or interfered with		
Land Plans sheet No.	Plot Ref	Description of Land	Names of all those entitled to enjoy easements or other private rights over land (including private rights of navigation over water) which it is proposed shall be extinguished, suspended, or interfered with
			TS23 1PX (in respect of rights reserved by a Deed dated 22 December 2011)  Air Products (BR) Limited Hersham Place
			Molesey Road Walton on Thames Surrey KT12 4RZ
			(in respect of rights granted by a Deed dated 20 May 1995 and in respect of rights granted by a Deed of Easement dated 12 July 2022 and in respect of rights granted by a License dated 12 July 2022)
			Prax Downstream UK Limited Harvest House Horizon Business Village 1 Brooklands Road Weybridge Surrey
			KT13 0TJ (in respect of rights granted by a Deed dated 8 September 1999)
1	1/5	Permanent acquisition of subsurface in approximately 3491 square metres of railway track (BRI2 Brocklesby to Immingham Branch), overground pipelines, embankment and drain (north	Air Products (BR) Limited Hersham Place Molesey Road Walton on Thames Surrey KT12 4RZ

	Part 3: Names and addresses of those persons whose entitlement to enjoy private easements or rights may be extinguished, suspended, or interfered with			
Land Plans sheet No.	Plot Ref	Description of Land	Names of all those entitled to enjoy easements or other private rights over land (including private rights of navigation over water) which it is proposed shall be extinguished, suspended, or interfered with	
		of Humber Road, A160, South Killingholme)	(in respect of a Caution dated 26 January 2009)  Phillips 66 Limited 7th Floor 200-202 Aldersgate Street Barbican London EC1A 4HD (in respect of apparatus)	
1	1/6	Permanent acquisition of subsurface in approximately 5060 square metres of hardstanding, industrial apparatus and overground pipelines (north of Humber Road, A160, South Killingholme)	Air Products (BR) Limited Hersham Place Molesey Road Walton on Thames Surrey KT12 4RZ (in respect of rights granted by a Deed dated 20 May 1995 and in respect of rights granted by a Deed of Easement dated 12 July 2022)  BT Limited 1 Braham Street London E1 8EE (in respect of apparatus)	

	Part 3: Names and addresses of those persons whose entitlement to enjoy private easements or rights may be extinguished, suspended, or interfered with			
Land Plans sheet No.	Plot Ref	Description of Land	Names of all those entitled to enjoy easements or other private rights over land (including private rights of navigation over water) which it is proposed shall be extinguished, suspended, or interfered with	
1	1/7	Permanent acquisition of approximately 447 square metres of shrubland and access track (north of Humber Road, A160, South Killingholme)	Able Humber Port Services Limited Able House Billingham Reach Industrial Estate Haverton Hill Road Billingham Teeside TS23 1PX (in respect of rights reserved by a Deed dated 22 December 2011)  Air Products (BR) Limited Hersham Place Molesey Road Walton on Thames Surrey KT12 4RZ (in respect of rights granted by a Deed dated 20 May 1995)	
1	1/8	Permanent acquisition of subsurface in approximately 102 square metres of railway track (BRI2 Brocklesby to Immingham Branch), embankment and hedgerow (north of Humber Road, A160, South Killingholme)	Air Products (BR) Limited Hersham Place Molesey Road Walton on Thames Surrey KT12 4RZ (in respect of a Caution dated 26 January 2009)  VPI Immingham B Limited 4th Floor Nova South	

	Part 3: Names and addresses of those persons whose entitlement to enjoy private easements or rights may be extinguished, suspended, or interfered with		
Land Plans sheet No.	Plot Ref	Description of Land	Names of all those entitled to enjoy easements or other private rights over land (including private rights of navigation over water) which it is proposed shall be extinguished, suspended, or interfered with
			160 Victoria Street London SW1E 5LB (in respect of a Caution dated 21 June 2023)
			VPI Immingham Energy Park A Limited 4th Floor Nova South 160 Victoria Street London SW1E 5LB (in respect of a Caution dated 21 June 2023)
			VPI Immingham LLP 4th Floor Nova South 160 Victoria Street London SW1E 5LB (in respect of a Caution dated 24 April 2003)
			VPI Pipeline Company Limited 4th Floor Nova South 160 Victoria Street London SW1E 5LB (in respect of a Caution dated 21 June 2023)

	Part 3: Names and addresses of those persons whose entitlement to enjoy private easements or rights may be extinguished, suspended, or interfered with			
Land Plans sheet No.	Plot Ref	Description of Land	Names of all those entitled to enjoy easements or other private rights over land (including private rights of navigation over water) which it is proposed shall be extinguished, suspended, or interfered with	
1	1/9	Permanent acquisition of approximately 74 square metres of shrubland, underground pipeline and access track (north of Humber Road, A160, South Killingholme)	Able Humber Port Services Limited Able House Billingham Reach Industrial Estate Haverton Hill Road Billingham Teeside TS23 1PX (in respect of rights reserved by a Deed dated 22 December 2011)  Air Products (BR) Limited Hersham Place Molesey Road Walton on Thames Surrey KT12 4RZ (in respect of rights granted by a Deed dated 20 May 1995)  Lloyds Bank plc 25 Gresham Street London EC2V 7HN (as Mortgagee for VPI Immingham LLP) (in respect of a pipeline at The Humber Oil Refinery, South Killingholme)  Prax Downstream UK Limited Harvest House Horizon Business Village 1 Brooklands Road Weybridge	

Land Plans sheet No.	Plot Ref	Description of Land	Names of all those entitled to enjoy easements or other private rights over land (including private rights of navigation over water) which it is proposed shall be extinguished, suspended, or interfered with
			Surrey KT13 0TJ (in respect of rights granted by a Deed dated 8 September 1999)
1	1/10	Permanent acquisition of subsurface in approximately 65 square metres of overground and underground pipelines, access track and hedgerow (north of Humber Road, A160, South Killingholme)	Able Humber Port Services Limited Able House Billingham Reach Industrial Estate Haverton Hill Road Billingham Teeside TS23 1PX (in respect of rights reserved by a Deed dated 22 December 2011)  Air Products (BR) Limited Hersham Place Molesey Road Walton on Thames Surrey KT12 4RZ (in respect of rights granted by a Deed dated 20 May 1995 and in respect of rights granted by a Deed of Easement dated 12 July 2022 and in respect of rights granted by a License dated 12 July 2022)  Lloyds Bank plc 25 Gresham Street



	nes and add I, or interfer		nt to enjoy private easements or rights may be extinguished,
Land Plans sheet No.	Plot Ref	Description of Land	Names of all those entitled to enjoy easements or other private rights over land (including private rights of navigation over water) which it is proposed shall be extinguished, suspended, or interfered with
			EC2V 7HN (as Mortgagee for VPI Immingham LLP) (in respect of a pipeline at The Humber Oil Refinery, South Killingholme)  Prax Downstream UK Limited Harvest House Horizon Business Village 1 Brooklands Road Weybridge Surrey KT13 0TJ (in respect of rights granted by a Deed dated 8 September 1999)
1	1/11	Permanent acquisition of subsurface in approximately 1230 square metres of railway track (BRI2 Brocklesby to Immingham Branch), embankment and hedgerow (north of Humber Road, A160, South Killingholme)	Air Products (BR) Limited Hersham Place Molesey Road Walton on Thames Surrey KT12 4RZ (in respect of a Caution dated 26 January 2009)
1	1/12	Permanent acquisition of subsurface in approximately 539 square metres of overground pipeline, access track and hedgerow (north of Humber Road, A160, South Killingholme)	Able Humber Port Services Limited Able House Billingham Reach Industrial Estate Haverton Hill Road Billingham Teeside



	nes and add I, or interfere		nt to enjoy private easements or rights may be extinguished,
Land Plans sheet No.	Plot Ref	Description of Land	Names of all those entitled to enjoy easements or other private rights over land (including private rights of navigation over water) which it is proposed shall be extinguished, suspended, or interfered with
			TS23 1PX (in respect of rights reserved by a Deed dated 22 December 2011)
			Air Products (BR) Limited Hersham Place Molesey Road Walton on Thames Surrey KT12 4RZ (in respect of rights granted by a Deed dated 20 May 1995 and in respect of rights granted by a Deed of Easement dated 12 July 2022 and in respect of rights granted by a License dated 12 July 2022)  Prax Downstream UK Limited Harvest House Horizon Business Village 1 Brooklands Road Weybridge Surrey KT13 0TJ (in respect of rights granted by a Deed dated 8 September 1999)
1	1/13	Permanent acquisition of subsurface in approximately 164 square metres of overground and underground pipelines and hardstanding (north of Humber Road, A160, South Killingholme)	Air Products (BR) Limited Hersham Place Molesey Road Walton on Thames Surrey KT12 4RZ



	nes and add I, or interfere		ent to enjoy private easements or rights may be extinguished,
Land Plans sheet No.	Plot Ref	Description of Land	Names of all those entitled to enjoy easements or other private rights over land (including private rights of navigation over water) which it is proposed shall be extinguished, suspended, or interfered with
			(in respect of rights granted by a Deed dated 20 May 1995 and in respect of rights granted by a Deed of Easement dated 12 July 2022)
1	1/14	Permanent acquisition of subsurface in approximately 41 square metres of railway track (BRI2 Brocklesby to Immingham Branch), embankment, underground pipelines and hedgerow (north of Humber Road, A160, South Killingholme)	Air Products (BR) Limited Hersham Place Molesey Road Walton on Thames Surrey KT12 4RZ (in respect of a Caution dated 26 January 2009)  Phillips 66 Limited 7th Floor 200-202 Aldersgate Street Barbican London EC1A 4HD (in respect of a Caution dated 9 February 2011)
1	1/15	Permanent acquisition of subsurface in approximately 12 square metres of overground pipelines and hedgerow (north of Humber Road, A160, South Killingholme)	PD Port Services Limited 17-27 Queens Square Middlesborough TS2 1AH (in respect of rights reserved by a Transfer dated 16th January 2012)

Land Plans sheet No.	Plot Ref	Description of Land	Names of all those entitled to enjoy easements or other private rights over land (including private rights of navigation over water) which it is proposed shall be extinguished, suspended, or interfered with
			VPI Immingham LLP 4th Floor Nova South 160 Victoria Street London SW1E 5LB (in respect of rights granted by Leases dated 23 July 2013 and 29 August 2013)
1	1/16	Permanent acquisition of subsurface in approximately 3183 square metres of hardstanding, overground pipelines and industrial apparatus (north of Humber Road, A160, South Killingholme)	Air Products (BR) Limited Hersham Place Molesey Road Walton on Thames Surrey KT12 4RZ (in respect of rights granted by a Deed dated 20 May 1995 and in respect of rights granted by a Deed of Easement dated 12 July 2022 and in respect of rights granted by a License dated 12 July 2022)  BT Limited 1 Braham Street London E1 8EE (in respect of apparatus)

	nes and addr , or interfere		nt to enjoy private easements or rights may be extinguished,
Land Plans sheet No.	Plot Ref	Description of Land	Names of all those entitled to enjoy easements or other private rights over land (including private rights of navigation over water) which it is proposed shall be extinguished, suspended, or interfered with
1	1/17	Permanent acquisition of subsurface in approximately 195 square metres of hardstanding, overground pipelines and industrial apparatus (north of Humber Road, A160, South Killingholme)	Air Products (BR) Limited Hersham Place Molesey Road Walton on Thames Surrey KT12 4RZ (in respect of rights granted by a Deed dated 20 May 1995)  BT Limited 1 Braham Street London E1 8EE (in respect of apparatus)  Prax Downstream UK Limited Harvest House Horizon Business Village 1 Brooklands Road Weybridge Surrey KT13 0TJ (in respect of apparatus)
1	1/18	Permanent acquisition of subsurface in approximately 64 square metres of overground and underground pipelines and hardstanding (north of Humber Road, A160, South Killingholme)	Air Products (BR) Limited Hersham Place Molesey Road Walton on Thames Surrey



			N C II d C C C C C C C C C C C C C C C C
Land Plans sheet No.	Plot Ref	Description of Land	Names of all those entitled to enjoy easements or other private rights over land (including private rights of navigation over water) which it is proposed shall be extinguished, suspended, or interfered with
			KT12 4RZ
			(in respect of rights granted by a Deed dated 20 May 1995)
			BT Limited
			1 Braham Street
			London
			E1 8EE
			(in respect of apparatus)
	4/40		At D. J. (CDD) It is I
1	1/19	Permanent acquisition of subsurface in approximately 72 square metres of drain	Air Products (BR) Limited Hersham Place
		and verge (north of Humber Road, A160,	Molesey Road
		South Killingholme)	Walton on Thames
			Surrey KT12 4RZ
			(in respect of rights granted by a Deed dated 20 May 1995 and in respect
			of rights granted by a License dated 12 July 2022)
			Prax Downstream UK Limited
			Harvest House
			Horizon Business Village
			1 Brooklands Road Weybridge
			Surrey
			KT13 OTJ
			(in respect of apparatus)

	nes and addr , or interfere		nt to enjoy private easements or rights may be extinguished,
Land Plans sheet No.	Plot Ref	Description of Land	Names of all those entitled to enjoy easements or other private rights over land (including private rights of navigation over water) which it is proposed shall be extinguished, suspended, or interfered with
1	1/20	Permanent acquisition of subsurface in approximately 520 square metres of public road (Humber Road, A160), shrubland and verge (South Killingholme)	BT Limited 1 Braham Street London E1 8EE (in respect of apparatus)  Northern Powergrid Limited Lloyds Court 78 Grey Street Newcastle upon Tyne NE1 6AF (in respect of apparatus)  Prax Downstream UK Limited Harvest House Horizon Business Village 1 Brooklands Road Weybridge Surrey KT13 0TJ (in respect of apparatus)  Air Products (BR) Limited Hersham Place Molesey Road Walton on Thames Surrey KT12 4RZ (in respect of rights granted by a License dated 12 July 2022)



	nes and add , or interfer		nt to enjoy private easements or rights may be extinguished,
Land Plans sheet No.	Plot Ref	Description of Land	Names of all those entitled to enjoy easements or other private rights over land (including private rights of navigation over water) which it is proposed shall be extinguished, suspended, or interfered with
1	1/21	Permanent acquisition of subsurface in approximately 144 square metres of public road (Humber Road, A160), verge and hedgerow (South Killingholme)	Air Products (BR) Limited Hersham Place Molesey Road Walton on Thames Surrey KT12 4RZ (in respect of rights granted by a Deed dated 20 May 1995 and in respect of rights granted by a License dated 12 July 2022)
			Prax Downstream UK Limited Harvest House Horizon Business Village 1 Brooklands Road Weybridge Surrey KT13 0TJ (in respect of apparatus) (in respect of rights granted by a Deed dated 8 September 1999)
			Unknown (in respect of rights contained in a Conveyance dated 30 November 1957)  VPI Immingham LLP 4th Floor Nova South 160 Victoria Street London SW1E 5LB



	nes and add I, or interfer		ent to enjoy private easements or rights may be extinguished,
Land Plans sheet No.	Plot Ref	Description of Land	Names of all those entitled to enjoy easements or other private rights over land (including private rights of navigation over water) which it is proposed shall be extinguished, suspended, or interfered with
			(in respect of rights granted by Leases dated 23 July 2013, 29 August 2013 and 16 February 2005)
1	1/22	Permanent acquisition of subsurface in approximately 52 square metres of hardstanding and overground pipelines (south of Humber Road, A160, South Killingholme)	Air Products (BR) Limited Hersham Place Molesey Road Walton on Thames Surrey KT12 4RZ (in respect of rights granted by a Deed dated 20 May 1995)  Prax Downstream UK Limited Harvest House Horizon Business Village 1 Brooklands Road Weybridge Surrey KT13 0TJ (in respect of apparatus) (in respect of rights granted by a Deed dated 8 September 1999)  Unknown (in respect of rights contained in a Conveyance dated 30 November 1957)  VPI Immingham LLP 4th Floor Nova South 160 Victoria Street

	Part 3: Names and addresses of those persons whose entitlement to enjoy private easements or rights may be extinguished, suspended, or interfered with				
Land Plans sheet No.	Plot Ref	Description of Land	Names of all those entitled to enjoy easements or other private rights over land (including private rights of navigation over water) which it is proposed shall be extinguished, suspended, or interfered with		
			London SW1E 5LB (in respect of rights granted by Leases dated 23 July 2013, 29 August 2013 and 16 February 2005)		
1	1/23	Permanent acquisition of subsurface in approximately 273 square metres of public road (Humber Road, A160) verge and hedgerow (South Killingholme)	Air Products (BR) Limited Hersham Place Molesey Road Walton on Thames Surrey KT12 4RZ (in respect of rights granted by a Deed dated 20 May 1995 and in respect of rights granted by a License dated 12 July 2022)  BT Limited 1 Braham Street London E1 8EE (in respect of apparatus)  Prax Downstream UK Limited Harvest House Horizon Business Village 1 Brooklands Road Weybridge Surrey KT13 0TJ (in respect of rights granted by a Deed dated 8 September 1999)		



Land Plans sheet No.	Plot Ref	Description of Land	Names of all those entitled to enjoy easements or other private rights over land (including private rights of navigation over water) which it is proposed shall be extinguished, suspended, or interfered with
			Unknown (in respect of rights contained in a Conveyance dated 30 November 1957
1	1/24	Permanent acquisition of subsurface in approximately 766 square metres of hardstanding, overground pipelines and industrial apparatus (south of Humber Road, A160, South Killingholme)	Air Products (BR) Limited Hersham Place Molesey Road Walton on Thames Surrey KT12 4RZ (in respect of rights granted by a Deed dated 20 May 1995)  Prax Downstream UK Limited Harvest House Horizon Business Village 1 Brooklands Road Weybridge Surrey KT13 0TJ (in respect of apparatus) (in respect of rights granted by a Deed dated 8 September 1999)  Unknown (in respect of rights contained in a Conveyance dated 30 November 1957  VPI Immingham LLP 4th Floor

	Part 3: Names and addresses of those persons whose entitlement to enjoy private easements or rights may be extinguished, suspended, or interfered with				
Land Plans sheet No.	Plot Ref	Description of Land	Names of all those entitled to enjoy easements or other private rights over land (including private rights of navigation over water) which it is proposed shall be extinguished, suspended, or interfered with		
			160 Victoria Street London SW1E 5LB (in respect of rights granted by Leases dated 23 July 2013, 29 August 2013 and 16 February 2005)		
1	1/25	Temporary possession and use of approximately 748 square metres of hardstanding, overground pipelines and industrial apparatus (south of Humber Road, A160, South Killingholme)	Air Products (BR) Limited Hersham Place Molesey Road Walton on Thames Surrey KT12 4RZ (in respect of rights granted by a Deed dated 20 May 1995)  BT Limited 1 Braham Street London E1 8EE (in respect of apparatus)  Prax Downstream UK Limited Harvest House Horizon Business Village 1 Brooklands Road Weybridge Surrey KT13 0TJ (in respect of rights granted by a Deed dated 8 September 1999)		

	Part 3: Names and addresses of those persons whose entitlement to enjoy private easements or rights may be extinguished, suspended, or interfered with			
Land Plans sheet No.	Plot Ref	Description of Land	Names of all those entitled to enjoy easements or other private rights over land (including private rights of navigation over water) which it is proposed shall be extinguished, suspended, or interfered with	
			Unknown (in respect of rights contained in a Conveyance dated 30 November 1957)  VPI Immingham LLP 4th Floor Nova South 160 Victoria Street London SW1E 5LB (in respect of rights granted by Leases dated 23 July 2013, 29 August 2013 and 16 February 2005)	
1	1/26	Permanent acquisition of subsurface in approximately 157 square metres of private road, overground and underground pipelines and hardstanding (south of Humber Road, A160, South Killingholme)	Lloyds Bank plc 25 Gresham Street London EC2V 7HN (as Mortgagee for VPI Immingham LLP) (in respect of a pipeline at The Humber Oil Refinery, South Killingholme)  Prax Downstream UK Limited Harvest House Horizon Business Village 1 Brooklands Road Weybridge Surrey KT13 0TJ (in respect of apparatus)	



	nes and add I, or interfere		nt to enjoy private easements or rights may be extinguished,
Land Plans sheet No.	Plot Ref	Description of Land	Names of all those entitled to enjoy easements or other private rights over land (including private rights of navigation over water) which it is proposed shall be extinguished, suspended, or interfered with
1	1/27	Temporary possession and use of approximately 339 square metres of overground and underground pipelines, hardstanding and drain (south of Humber Road, A160, South Killingholme)	BT Limited 1 Braham Street London E1 8EE (in respect of apparatus)  Lloyds Bank plc 25 Gresham Street London EC2V 7HN (as Mortgagee for VPI Immingham LLP) (in respect of a pipeline at The Humber Oil Refinery, South Killingholme)
1	1/28	Permanent acquisition of subsurface in approximately 5710 square metres of railway track (BRI2 Brocklesby to Immingham Branch), embankment, underground pipeline and hedgerow (north of Humber Road, A160, South Killingholme)	Air Products (BR) Limited Hersham Place Molesey Road Walton on Thames Surrey KT12 4RZ (in respect of a Caution dated 26 January 2009 and in respect of rights granted by a Deed of Easement dated 12 July 2022 and in respect of rights granted by a License dated 12 July 2022)
1	1/29	Temporary possession and use of approximately 93 square metres of private road, hardstanding and verge (south of Humber Road, A160, South Killingholme)	Air Products (BR) Limited Hersham Place Molesey Road Walton on Thames Surrey KT12 4RZ

	Part 3: Names and addresses of those persons whose entitlement to enjoy private easements or rights may be extinguished, suspended, or interfered with			
Land Plans sheet No.	Plot Ref	Description of Land	Names of all those entitled to enjoy easements or other private rights over land (including private rights of navigation over water) which it is proposed shall be extinguished, suspended, or interfered with	
			(in respect of rights granted by a Deed dated 20 May 1995)  BT Limited 1 Braham Street London E1 8EE (in respect of apparatus)  Prax Downstream UK Limited Harvest House Horizon Business Village 1 Brooklands Road Weybridge Surrey KT13 0TJ (in respect of rights granted by a Deed dated 8 September 1999)  Unknown (in respect of rights contained in a Conveyance dated 30 November 1957)  VPI Immingham LLP 4th Floor Nova South 160 Victoria Street London SW1E 5LB (in respect of rights granted by Leases dated 23 July 2013, 29 August 2013 and 16 February 2005)	

	Part 3: Names and addresses of those persons whose entitlement to enjoy private easements or rights may be extinguished, suspended, or interfered with				
Land Plans sheet No.	Plot Ref	Description of Land	Names of all those entitled to enjoy easements or other private rights over land (including private rights of navigation over water) which it is proposed shall be extinguished, suspended, or interfered with		
1	1/30	Temporary possession and use of approximately 8485 square metres of industrial apparatus, overground pipelines, private road, drains and hardstanding (south of Humber Road, A160, South Killingholme)	Air Products (BR) Limited Hersham Place Molesey Road Walton on Thames Surrey KT12 4RZ (in respect of rights granted by a Deed dated 20 May 1995)  BT Limited 1 Braham Street London E1 8EE (in respect of apparatus)  Prax Downstream UK Limited Harvest House Horizon Business Village 1 Brooklands Road Weybridge Surrey KT13 0TJ (in respect of apparatus) (in respect of rights granted by a Deed dated 8th September 1999)		

	Part 3: Names and addresses of those persons whose entitlement to enjoy private easements or rights may be extinguished, suspended, or interfered with			
Land Plans sheet No.	Plot Ref	Description of Land	Names of all those entitled to enjoy easements or other private rights over land (including private rights of navigation over water) which it is proposed shall be extinguished, suspended, or interfered with	
1	1/31	Permanent acquisition of subsurface in approximately 386 square metres of private road, underground pipeline, drain and hardstanding (south of Humber Road, A160, South Killingholme)	BT Limited 1 Braham Street London E1 8EE (in respect of apparatus)  Lloyds Bank plc 25 Gresham Street London EC2V 7HN (as Mortgagee for VPI Immingham LLP) (in respect of a pipeline at The Humber Oil Refinery, South Killingholme)	
1	1/32	Permanent acquisition of approximately 33703 square metres of shrubland, access track and hedgerow (west of Rosper Road, South Killingholme)	Able Humber Port Services Limited Able House Billingham Reach Industrial Estate Haverton Hill Road Billingham Teeside TS23 1PX (in respect of rights reserved by a Deed dated 22 December 2011)  Air Products (BR) Limited Hersham Place Molesey Road Walton on Thames Surrey KT12 4RZ	

Land Plans sheet No.	Plot Ref	Description of Land	Names of all those entitled to enjoy easements or other private rights over land (including private rights of navigation over water) which it is proposed shall be extinguished, suspended, or interfered with
			(in respect of rights granted by a Deed dated 20 May 1995 and in respect of rights granted by a Deed of Easement dated 12 July 2022 and in respect of rights granted by a License dated 12 July 2022)
1	1/33	Permanent acquisition of subsurface in approximately 18779 square metres of industrial apparatus, overground pipelines, private road, drains and hardstanding (south of Humber Road, A160, South Killingholme)	Air Products (BR) Limited Hersham Place Molesey Road Walton on Thames Surrey KT12 4RZ (in respect of rights granted by a Deed dated 20 May 1995 and in respect of rights granted by a License dated 12 July 2022)
			BT Limited 1 Braham Street London E1 8EE (in respect of apparatus)
			Prax Downstream UK Limited Harvest House Horizon Business Village 1 Brooklands Road Weybridge Surrey KT13 0TJ



	nes and add I, or interfer		nt to enjoy private easements or rights may be extinguished,
Land Plans sheet No.	Plot Ref	Description of Land	Names of all those entitled to enjoy easements or other private rights over land (including private rights of navigation over water) which it is proposed shall be extinguished, suspended, or interfered with
			(in respect of rights granted by a Deed dated 8th September 1999)
1	1/34	Temporary possession and use of approximately 11424 square metres of shrubland, pond and hedgerow (south of Humber Road, A160, South Killingholme)	Air Products (BR) Limited Hersham Place Molesey Road Walton on Thames Surrey KT12 4RZ (in respect of rights granted by a Deed dated 20 May 1995)  Prax Downstream UK Limited Harvest House Horizon Business Village 1 Brooklands Road Weybridge Surrey KT13 0TJ (in respect of rights granted by a Deed dated 8th September 1999)
1	1/36	Permanent acquisition of subsurface in approximately 5 square metres of verge (west of Rosper Road, South Killingholme)	Northern Powergrid Limited Lloyds Court 78 Grey Street Newcastle upon Tyne NE1 6AF (in respect of apparatus)

	Part 3: Names and addresses of those persons whose entitlement to enjoy private easements or rights may be extinguished, suspended, or interfered with				
Land Plans sheet No.	Plot Ref	Description of Land	Names of all those entitled to enjoy easements or other private rights over land (including private rights of navigation over water) which it is proposed shall be extinguished, suspended, or interfered with		
1	1/37	Permanent acquisition of subsurface in approximately 507 square metres of public road (Rosper Road), verge and hedgerow (South Killingholme)	BT Limited 1 Braham Street London E1 8EE (in respect of apparatus)  PD Port Services Limited 17-27 Queens Square Middlesborough TS2 1AH (in respect of rights reserved by a Transfer dated 16th January 2012)  VPI Immingham LLP 4th Floor Nova South 160 Victoria Street London SW1E 5LB (in respect of rights granted by Leases dated 23 July 2013 and 29 August 2013)		
1	1/39	Permanent acquisition of subsurface in approximately 611 square metres of railway track (BRI2 Brocklesby to Immingham Branch), embankment, telecommunication apparatus, hardstanding and hedgerow (west of Rosper Road, South Killingholme)	Mobile Broadband Network Limited Sixth Floor Thames Tower Station Road Reading RG1 1LX (in respect of apparatus)		

	Part 3: Names and addresses of those persons whose entitlement to enjoy private easements or rights may be extinguished, suspended, or interfered with				
Land Plans sheet No.	Plot Ref	Description of Land	Names of all those entitled to enjoy easements or other private rights over land (including private rights of navigation over water) which it is proposed shall be extinguished, suspended, or interfered with		
1	1/41	Permanent acquisition of subsurface in approximately 158 square metres of shrubland (north east of Manby Roundabout, South Killingholme)	BT Limited 1 Braham Street London E1 8EE (in respect of apparatus)  Northern Powergrid Limited Lloyds Court 78 Grey Street Newcastle upon Tyne NE1 6AF (in respect of apparatus)		
1	1/42	Permanent acquisition of subsurface in approximately 17 square metres of verges and hedgerow (north east of Manby Roundabout, South Killingholme)	Unknown (in respect of rights reserved by a Conveyance dated 30 November 1957)		
1	1/43	Permanent rights and temporary use of approximately 15117 square metres of scrubland, hardstanding and drain (west of Rosper Road, South Killingholme)	Able Humber Port Services Limited Able House Billingham Reach Industrial Estate Haverton Hill Road Billingham Teeside TS23 1PX (in respect of rights reserved by a Deed dated 22 December 2011)		



	Part 3: Names and addresses of those persons whose entitlement to enjoy private easements or rights may be extinguished, suspended, or interfered with				
Land Plans sheet No.	Plot Ref	Description of Land	Names of all those entitled to enjoy easements or other private rights over land (including private rights of navigation over water) which it is proposed shall be extinguished, suspended, or interfered with		
			Air Products (BR) Limited Hersham Place Molesey Road Walton on Thames Surrey KT12 4RZ (in respect of rights granted by a Deed dated 20 May 1995)  Prax Downstream UK Limited Harvest House Horizon Business Village 1 Brooklands Road Weybridge Surrey KT13 0TJ (in respect of rights granted by a Deed dated 8 September 1999)		
1	1/45	Permanent acquisition of subsurface in approximately 32 square metres of public road (Humber Road, South Killingholme)	BT Limited 1 Braham Street London E1 8EE (in respect of apparatus) Unknown (in respect of rights reserved by a Conveyance dated 30 November 1957)		

	nes and addr l, or interfere		nt to enjoy private easements or rights may be extinguished,
Land Plans sheet No.	Plot Ref	Description of Land	Names of all those entitled to enjoy easements or other private rights over land (including private rights of navigation over water) which it is proposed shall be extinguished, suspended, or interfered with
1	1/46	Permanent acquisition of subsurface in approximately 1893 square metres of public road (Rosper Road), shrubland and verge (South Killingholme)	BT Limited 1 Braham Street London E1 8EE (in respect of apparatus)  Northern Powergrid Limited Lloyds Court 78 Grey Street Newcastle upon Tyne NE1 6AF (in respect of apparatus)  PD Port Services Limited 17-27 Queens Square Middlesborough TS2 1AH (in respect of rights reserved by a Transfer dated 16th January 2012)  VPI Immingham LLP 4th Floor Nova South 160 Victoria Street London SW1E 5LB (in respect of rights granted by Leases dated 23 July 2013 and 29 August 2013)



	nes and add l, or interfere		nt to enjoy private easements or rights may be extinguished,
Land Plans sheet No.	Plot Ref	Description of Land	Names of all those entitled to enjoy easements or other private rights over land (including private rights of navigation over water) which it is proposed shall be extinguished, suspended, or interfered with
1	1/47	Permanent acquisition of subsurface in approximately 26 square metres of verges and hedgerow (east of Humber Road, South Killingholme)	BT Limited 1 Braham Street London E1 8EE (in respect of apparatus) Unknown (in respect of rights reserved by a Conveyance dated 30 November 1957)
1	1/48	Permanent acquisition of subsurface in approximately 39 square metres of verge (east of Humber Road, South Killingholme)	BT Limited 1 Braham Street London E1 8EE (in respect of apparatus)
1	1/49	Permanent acquisition of subsurface in approximately 70 square metres of verge and hedgerow (east of Humber Road, South Killingholme)	BT Limited 1 Braham Street London E1 8EE (in respect of apparatus)  Northern Powergrid Limited Lloyds Court 78 Grey Street Newcastle upon Tyne NE1 6AF (in respect of apparatus)



	art 3: Names and addresses of those persons whose entitlement to enjoy private easements or rights may be extinguished, uspended, or interfered with			
Land Plans sheet No.	Plot Ref	Description of Land	Names of all those entitled to enjoy easements or other private rights over land (including private rights of navigation over water) which it is proposed shall be extinguished, suspended, or interfered with	
			Unknown (in respect of rights reserved by a Conveyance dated 30 November 1957)	
1	1/50	Permanent acquisition of subsurface in approximately 2261 square metres of public roads (Ropser Road and Humber Road), private road, scrubland and hedgerow (South Killingholme)	BT Limited 1 Braham Street London E1 8EE (in respect of apparatus)  Northern Powergrid Limited Lloyds Court 78 Grey Street Newcastle upon Tyne NE1 6AF (in respect of apparatus)	
1	1/51	Permanent acquisition of subsurface in approximately 1016 square metres of public road (Humber Road), private road and shrubland (South Killingholme)	BT Limited 1 Braham Street London E1 8EE (in respect of apparatus)  Northern Powergrid Limited Lloyds Court 78 Grey Street Newcastle upon Tyne	



	nes and add I, or interfer		nt to enjoy private easements or rights may be extinguished,
Land Plans sheet No.	Plot Ref	Description of Land	Names of all those entitled to enjoy easements or other private rights over land (including private rights of navigation over water) which it is proposed shall be extinguished, suspended, or interfere with
			NE1 6AF (in respect of apparatus)
1	1/52	Permanent rights and temporary use of approximately 1731 square metres of hedgerow, drain and access splay (west of Rosper Road, South Killingholme)	BT Limited 1 Braham Street London E1 8EE (in respect of apparatus)  Northern Powergrid Limited Lloyds Court 78 Grey Street Newcastle upon Tyne NE1 6AF (in respect of apparatus)  Unknown (in respect of drainage rights dated 16 November 2006)  Unknown (in respect of gas rights dated 16 November 2006)  Unknown (in respect of electricity rights dated 16 November 2006)  Unknown (in respect of water rights dated 16 November 2006)

	Part 3: Names and addresses of those persons whose entitlement to enjoy private easements or rights may be extinguished, suspended, or interfered with				
Land Plans sheet No.	Plot Ref	Description of Land	Names of all those entitled to enjoy easements or other private rights over land (including private rights of navigation over water) which it is proposed shall be extinguished, suspended, or interfered with		
1	1/53	Permanent acquisition of subsurface in approximately 7206 square metres of public road (Rosper Road), private road, shrubland and verge (South Killingholme)	Able Humber Port Services Limited Able House Billingham Reach Industrial Estate Haverton Hill Road Billingham Teeside TS23 1PX (in respect of rights reserved by a Deed dated 22 December 2011)  Air Products (BR) Limited Hersham Place Molesey Road Walton on Thames Surrey KT12 4RZ (in respect of rights granted by a Deed dated 20 May 1995 and in respect of rights granted by a Deed of Easement dated 12 July 2022)  Northern Powergrid Limited Lloyds Court 78 Grey Street Newcastle upon Tyne NE1 6AF (in respect of apparatus)		



	nes and add I, or interfere		nt to enjoy private easements or rights may be extinguished,
Land Plans sheet No.	Plot Ref	Description of Land	Names of all those entitled to enjoy easements or other private rights over land (including private rights of navigation over water) which it is proposed shall be extinguished, suspended, or interfered with
1	1/54	Permanent acquisition of subsurface in approximately 2927 square metres of railway track (BRI2 Brocklesby to Immingham Branch), embankment, hedgerow and shrubland (east of Rosper Road, South Killingholme)	Northern Powergrid Limited Lloyds Court 78 Grey Street Newcastle upon Tyne NE1 6AF (in respect of apparatus)
1	1/55	Permanent rights and temporary use of approximately 3294 square metres of public road (Rosper Road), verge and hedgerow (South Killingholme)	BT Limited 1 Braham Street London E1 8EE (in respect of apparatus)  Northern Powergrid Limited Lloyds Court 78 Grey Street Newcastle upon Tyne NE1 6AF (in respect of apparatus)
1	1/56	Permanent rights and temporary use of approximately 275 square metres of hedgerow, verge and drain (east of Rosper Road, South Killingholme)	Environment Agency Horizon House Deanery Road Bristol BS1 5AH (in respect of rights reserved by a Transfer dated 7 May 2015)

	Part 3: Names and addresses of those persons whose entitlement to enjoy private easements or rights may be extinguished, suspended, or interfered with			
Land Plans sheet No.	Plot Ref	Description of Land	Names of all those entitled to enjoy easements or other private rights over land (including private rights of navigation over water) which it is proposed shall be extinguished, suspended, or interfered with	
			Northern Powergrid Limited Lloyds Court 78 Grey Street Newcastle upon Tyne NE1 6AF (in respect of apparatus)	
1	1/57	Permanent acquisition of approximately 4152 square metres of shrubland and hedgerow (west of Rosper Road, South Killingholme)	Able Humber Port Services Limited Able House Billingham Reach Industrial Estate Haverton Hill Road Billingham Teeside TS23 1PX (in respect of rights reserved by a Deed dated 22 December 2011)  Air Products (BR) Limited Hersham Place Molesey Road Walton on Thames Surrey KT12 4RZ (in respect of rights granted by a Deed dated 20 May 1995)	

	Part 3: Names and addresses of those persons whose entitlement to enjoy private easements or rights may be extinguished, suspended, or interfered with			
Land Plans sheet No.	Plot Ref	Description of Land	Names of all those entitled to enjoy easements or other private rights over land (including private rights of navigation over water) which it is proposed shall be extinguished, suspended, or interfered with	
1	1/58	Permanent acquisition of subsurface in approximately 30 square metres of electricity substation and hedgerow (north of Humber Road, South Killingholme)	PD Port Services Limited 17-27 Queens Square Middlesborough TS2 1AH (in respect of positive covenants contained in a Transfer dated 16th January 2012)  VPI Immingham LLP 4th Floor Nova South 160 Victoria Street London SW1E 5LB (in respect of rights granted by Leases dated 23 July 2013 and 29 August 2013)	
1	1/59	Permanent acquisition of approximately 6792 square metres of shrubland and private access track (west of Rosper Road, South Killingholme)	Able Humber Port Services Limited Able House Billingham Reach Industrial Estate Haverton Hill Road Billingham Teeside TS23 1PX (in respect of rights reserved by a Deed dated 22 December 2011) Air Products (BR) Limited Hersham Place Molesey Road	



BOOK OF Referen	106		
	nes and add I, or interfer		nt to enjoy private easements or rights may be extinguished,
Land Plans sheet No.	Plot Ref	Description of Land	Names of all those entitled to enjoy easements or other private rights over land (including private rights of navigation over water) which it is proposed shall be extinguished, suspended, or interfered with
			Walton on Thames Surrey KT12 4RZ (in respect of rights granted by a Deed dated 20 May 1995)  Northern Powergrid Limited Lloyds Court 78 Grey Street Newcastle upon Tyne NE1 6AF (in respect of apparatus)
1	1/60	Permanent acquisition of subsurface in approximately 5 square metres of shrubland (south of Humber Road, South Killingholme)	Northern Powergrid Limited Lloyds Court 78 Grey Street Newcastle upon Tyne NE1 6AF (in respect of apparatus)
1	1/61	Permanent acquisition of subsurface in approximately 1216 square metres of hedgerow and shrubland (north of Manby Road, A1173, South Killingholme)	BT Limited 1 Braham Street London E1 8EE (in respect of apparatus)  Northern Powergrid Limited Lloyds Court

	nes and addr , or interfere		nt to enjoy private easements or rights may be extinguished,
Land Plans sheet No.	Plot Ref	Description of Land	Names of all those entitled to enjoy easements or other private rights over land (including private rights of navigation over water) which it is proposed shall be extinguished, suspended, or interfered with
			78 Grey Street Newcastle upon Tyne NE1 6AF (in respect of apparatus)  Air Products (BR) Limited Hersham Place Molesey Road Walton on Thames Surrey KT12 4RZ (in respect of rights granted by a License dated 12 July 2022)
1	1/62	Permanent rights and temporary use of approximately 3694 square metres of public road (Rosper Road) shrubland and verge (South Killingholme)	Able Humber Port Services Limited Able House Billingham Reach Industrial Estate Haverton Hill Road Billingham Teeside TS23 1PX (in respect of rights reserved by a Deed dated 22 December 2011)  Air Products (BR) Limited Hersham Place Molesey Road Walton on Thames Surrey KT12 4RZ (in respect of rights granted by a Deed dated 20 May 1995)

	nes and addi		nt to enjoy private easements or rights may be extinguished,
Land Plans sheet No.	Plot Ref	Description of Land	Names of all those entitled to enjoy easements or other private rights over land (including private rights of navigation over water) which it is proposed shall be extinguished, suspended, or interfered with
1	1/63	Permanent rights and temporary use of approximately 90 square metres of public road (Rosper Road), verge and access splay (South Killingholme)	BT Limited 1 Braham Street London E1 8EE (in respect of apparatus)  Northern Powergrid Limited Lloyds Court 78 Grey Street Newcastle upon Tyne NE1 6AF (in respect of apparatus)
1	1/64	Permanent acquisition of subsurface in approximately 58 square metres of verge and hedgerow (north of Manby Road, A1173, South Killingholme)	Northern Powergrid Limited Lloyds Court 78 Grey Street Newcastle upon Tyne NE1 6AF (in respect of apparatus) Unknown (in respect of rights reserved by a Conveyance dated 30 November 1957)
1	1/65	Permanent rights and temporary use of approximately 43 square metres of hedgerow (east of Rosper Road, South Killingholme)	Environment Agency Horizon House Deanery Road Bristol



Land Plans sheet No.	Plot Ref	Description of Land	Names of all those entitled to enjoy easements or other private rights over land (including private rights of navigation over water) which it is proposed shall be extinguished, suspended, or interfered with
			BS1 5AH (in respect of rights reserved by a Transfer dated 7 May 2015)
			Northern Powergrid Limited Lloyds Court 78 Grey Street Newcastle upon Tyne NE1 6AF (in respect of apparatus)
1	1/66	Permanent rights and temporary use of approximately 192 square metres of public road (Rosper Road) and verge (South Killingholme)	BT Limited 1 Braham Street London E1 8EE (in respect of apparatus)
			Unknown (in respect of drainage rights dated 16 November 2006)
			Unknown (in respect of gas rights dated 16 November 2006)
			Unknown (in respect of electricity rights dated 16 November 2006)
			Unknown (in respect of water rights dated 16 November 2006)

	Part 3: Names and addresses of those persons whose entitlement to enjoy private easements or rights may be extinguished, suspended, or interfered with			
Land Plans sheet No.	Plot Ref	Description of Land	Names of all those entitled to enjoy easements or other private rights over land (including private rights of navigation over water) which it is proposed shall be extinguished, suspended, or interfered with	
1	1/67	Permanent acquisition of subsurface in approximately 14379 square metres of private road, shrubland, hardstanding and hedgerow (north of Manby Road, A1173, South Killingholme)	BT Limited 1 Braham Street London E1 8EE (in respect of apparatus)  Northern Powergrid Limited Lloyds Court 78 Grey Street Newcastle upon Tyne NE1 6AF (in respect of apparatus)  Air Products (BR) Limited Hersham Place Molesey Road Walton on Thames Surrey KT12 4RZ (in respect of rights granted by a License dated 12 July 2022)	
1	1/68	Permanent acquisition of subsurface in approximately 37 square metres of hedgerow and drain (west of Manby Road, A1173, South Killingholme)	VPI Immingham LLP 4th Floor Nova South 160 Victoria Street London SW1E 5LB	



	ort 3: Names and addresses of those persons whose entitlement to enjoy private easements or rights may be extinguished, aspended, or interfered with				
Land Plans sheet No.	Plot Ref	Description of Land	Names of all those entitled to enjoy easements or other private rights over land (including private rights of navigation over water) which it is proposed shall be extinguished, suspended, or interfered with		
			(in respect of rights granted by Leases dated 23 July 2013 and 29 August 2013)  Air Products (BR) Limited Hersham Place Molesey Road Walton on Thames Surrey KT12 4RZ (in respect of rights granted by a License dated 12 July 2022)		
1	1/69	Permanent acquisition of subsurface in approximately 3 square metres of hedgerow and overground pipeline (west of Manby Road, A1173, South Killingholme)	VPI Immingham LLP 4th Floor Nova South 160 Victoria Street London SW1E 5LB (in respect of rights granted by Leases dated 23 July 2013 and 29 August 2013)  Air Products (BR) Limited Hersham Place Molesey Road Walton on Thames Surrey KT12 4RZ (in respect of rights granted by a License dated 12 July 2022)		



	nes and add , or interfere		nt to enjoy private easements or rights may be extinguished,
Land Plans sheet No.	Plot Ref	Description of Land	Names of all those entitled to enjoy easements or other private rights over land (including private rights of navigation over water) which it is proposed shall be extinguished, suspended, or interfered with
1	1/70	Permanent acquisition of subsurface in approximately 1 square metres of hedgerow and overground pipeline (west of Manby Road, A1173, South Killingholme)	Air Products (BR) Limited Hersham Place Molesey Road Walton on Thames Surrey KT12 4RZ (in respect of rights granted by a Deed dated 20 May 1995)
1	1/71	Permanent acquisition of subsurface in approximately 3500 square metres of hardstanding and hedgerow (north of Manby Road, A1173, South Killingholme)	BT Limited 1 Braham Street London E1 8EE (in respect of apparatus)  Air Products (BR) Limited Hersham Place Molesey Road Walton on Thames Surrey KT12 4RZ (in respect of rights granted by a License dated 12 July 2022)
1	1/72	Permanent acquisition of subsurface in approximately 4847 square metres of public road (Manby Road, A1173), verge and hedgerow (South Killingholme)	BT Limited 1 Braham Street London E1 8EE (in respect of apparatus)



-			
	nes and add I, or interfere		nt to enjoy private easements or rights may be extinguished,
Land Plans sheet No.	Plot Ref	Description of Land	Names of all those entitled to enjoy easements or other private rights over land (including private rights of navigation over water) which it is proposed shall be extinguished, suspended, or interfered with
			Northern Powergrid Limited Lloyds Court 78 Grey Street Newcastle upon Tyne NE1 6AF (in respect of apparatus)  Unknown (in respect of rights reserved by a Conveyance dated 30 November 1957)  Air Products (BR) Limited Hersham Place Molesey Road Walton on Thames Surrey KT12 4RZ (in respect of rights granted by a License dated 12 July 2022)
1	1/73	Permanent acquisition of subsurface in approximately 7884 square metres of public road (Manby Road, A1173), verge, private road and drain (South Killingholme)	BT Limited 1 Braham Street London E1 8EE (in respect of apparatus)  Northern Powergrid Limited Lloyds Court 78 Grey Street Newcastle upon Tyne



	art 3: Names and addresses of those persons whose entitlement to enjoy private easements or rights may be extinguished, uspended, or interfered with				
Land Plans sheet No.	Plot Ref	Description of Land	Names of all those entitled to enjoy easements or other private rights over land (including private rights of navigation over water) which it is proposed shall be extinguished, suspended, or interfered with		
			NE1 6AF (in respect of apparatus)  Air Products (BR) Limited Hersham Place Molesey Road Walton on Thames Surrey KT12 4RZ (in respect of rights granted by a License dated 12 July 2022)		
1	1/74	Permanent acquisition of subsurface in approximately 55091 square metres of shrubland, hardstanding, overground pipelines, verge, private road and drain (north of Manby Road, A1173, South Killingholme)	Air Products (BR) Limited Hersham Place Molesey Road Walton on Thames Surrey KT12 4RZ (in respect of rights granted by a Deed dated 21 August 1995 and in respect of rights granted by a License dated 12 July 2022)  BT Limited 1 Braham Street London E1 8EE (in respect of apparatus)		



Land Plans sheet No.	Plot Ref	Description of Land	Names of all those entitled to enjoy easements or other private rights over land (including private rights of navigation over water) which it is proposed shall be extinguished, suspended, or interfere with
			Northern Powergrid (Yorkshire) Plc Lloyds Court 78 Grey Street Newcastle upon Tyne NE1 6AF (in respect of rights granted by a Deed dated 24 October 1966)  Northern Powergrid Limited Lloyds Court 78 Grey Street Newcastle upon Tyne NE1 6AF (in respect of apparatus)  Openreach Limited Kelvin House 123 Judd Street WC1H 9NP (in respect of apparatus)
1	1/75	Permanent acquisition of subsurface in approximately 3223 square metres of agricultural land (south west of Manby Road, A1173, South Killingholme)	BT Limited 1 Braham Street London E1 8EE (in respect of apparatus)



Land Plans sheet No.	Plot Ref	Description of Land	Names of all those entitled to enjoy easements or other private rights over land (including private rights of navigation over water) which it is proposed shall be extinguished, suspended, or interfere with
			Unknown (in respect of rights reserved by a Deed dated 31 May 1965)
1	1/76	Permanent acquisition of subsurface in approximately 553 square metres of agricultural land and hedgerow (south west of Manby Road, A1173, South Killingholme)	BT Limited 1 Braham Street London E1 8EE (in respect of apparatus)  Unknown (in respect of rights reserved by a Deed dated 31 May 1965)
1	1/77	Permanent acquisition of subsurface in approximately 2011 square metres of public road (Manby Road, A1173), verge and hedgerow (South Killingholme)	BT Limited 1 Braham Street London E1 8EE (in respect of apparatus)  Northern Powergrid Limited Lloyds Court 78 Grey Street Newcastle upon Tyne NE1 6AF (in respect of apparatus)



	Part 3: Names and addresses of those persons whose entitlement to enjoy private easements or rights may be extinguished, suspended, or interfered with				
Land Plans sheet No.	Plot Ref	Description of Land	Names of all those entitled to enjoy easements or other private rights over land (including private rights of navigation over water) which it is proposed shall be extinguished, suspended, or interfere with		
			Tennants Consolidated Limited 35 Queen Anne Street London W1G 9HZ (in respect of rights reserved by a Conveyance dated 5 April 1967)		
1	1/78	Permanent acquisition of subsurface in approximately 1011 square metres of public road (Manby Road, A1173) and verge (South Killingholme)	Northern Powergrid Limited Lloyds Court 78 Grey Street Newcastle upon Tyne NE1 6AF (in respect of apparatus)		
1	1/79	Permanent acquisition of subsurface in approximately 782 square metres of shrubland, verge and access splay (north of Manby Road, A1173, South Killingholme)	Air Products (BR) Limited Hersham Place Molesey Road Walton on Thames Surrey KT12 4RZ (in respect of rights granted by a Deed dated 21 August 1995) BT Limited 1 Braham Street London E1 8EE (in respect of apparatus)		

	nes and addr , or interfere		nt to enjoy private easements or rights may be extinguished,
Land Plans sheet No.	Plot Ref	Description of Land	Names of all those entitled to enjoy easements or other private rights over land (including private rights of navigation over water) which it is proposed shall be extinguished, suspended, or interfered with
			Northern Powergrid (Yorkshire) Plc Lloyds Court 78 Grey Street Newcastle upon Tyne NE1 6AF (in respect of rights granted by a Deed dated 24 October 1966)  Northern Powergrid Limited Lloyds Court 78 Grey Street Newcastle upon Tyne NE1 6AF (in respect of apparatus)  Openreach Limited Kelvin House 123 Judd Street WC1H 9NP (in respect of apparatus)
2	2/1	Permanent acquisition of subsurface in approximately 15962 square metres of agricultural land (north of Mill Lane, Immingham)	Anglian Water Services Limited Lancaster House Lancaster Way Ermine Business Park Huntingdon Cambridgeshire PE29 6XU (in respect of rights granted by Deed dated 9 March 1977)



	nes and add , or interfer		entitlement to enjoy private easements or rights may be extinguished,
Land Plans sheet No.	Plot Ref	Description of Land	Names of all those entitled to enjoy easements or other private rights over land (including private rights of navigation over water) which it is proposed shall be extinguished, suspended, or interfered with
			Crude Oil Terminals (Humber) Limited 7th Floor 200-202 Aldersgate Street London EC1A 4HD (trading as Phillips 66 Limited) (in respect of rights granted by a Deed dated 3 April 1969)
			National Gas Transmission plc National Grid House Warwick Technology Park Gallows Hill Warwick CV34 6DA (in respect of rights granted by Deeds dated 4 September 1972 and 14 November 2011)
			National Highways Limited Bridge House 1 Walnut Tree Close Guildford GU1 4LZ (in respect of rights granted by a Conveyance dated 10 December 1985)
			Unknown (in respect of rights reserved by a Conveyance dated 5 April 1961)
			Unknown (in respect of rights granted by a Transfer dated 4 February 2003)



	art 3: Names and addresses of those persons whose entitlement to enjoy private easements or rights may be extinguished, uspended, or interfered with				
Land Plans sheet No.	Plot Ref	Description of Land	Names of all those entitled to enjoy easements or other private rights over land (including private rights of navigation over water) which it is proposed shall be extinguished, suspended, or interfered with		
			Unknown (in respect of rights granted by a Deed dated 23 September 1985)  Phillips 66 Limited 7th Floor 200-202 Aldersgate Street Barbican London EC1A 4HD (in respect of apparatus)		
2	2/2	Permanent acquisition of subsurface in approximately 15146 square metres of agricultural land, public footpath (No.13), drain and hedgerow (north of Mill Lane, Immingham)	Anglian Water Services Limited Lancaster House Lancaster Way Ermine Business Park Huntingdon Cambridgeshire PE29 6XU (in respect of rights granted by Deed dated 9 March 1977)  Crude Oil Terminals (Humber) Limited 7th Floor 200-202 Aldersgate Street London EC1A 4HD (trading as Phillips 66 Limited) (in respect of rights granted by a Deed dated 3 April 1969)		



Land Plans sheet No.	Plot Ref	Description of Land	Names of all those entitled to enjoy easements or other private rights over land (including private rights of navigation over water) which it is proposed shall be extinguished, suspended, or interfered with
			National Gas Transmission plc National Grid House Warwick Technology Park Gallows Hill Warwick CV34 6DA (in respect of rights granted by Deeds dated 4 September 1972 and 14 November 2011)
			National Highways Limited Bridge House 1 Walnut Tree Close Guildford GU1 4LZ (in respect of rights granted by a Conveyance dated 10 December 1985)
			Unknown (in respect of rights reserved by a Conveyance dated 5 April 1961)
			Unknown (in respect of rights granted by a Transfer dated 4 February 2003)
			Unknown (in respect of rights granted by a Deed dated 23 September 1985)
			Phillips 66 Limited 7th Floor 200-202 Aldersgate Street Barbican London



	Part 3: Names and addresses of those persons whose entitlement to enjoy private easements or rights may be extinguished, suspended, or interfered with				
Land Plans sheet No.	Plot Ref	Description of Land	Names of all those entitled to enjoy easements or other private rights over land (including private rights of navigation over water) which it is proposed shall be extinguished, suspended, or interfered with		
			EC1A 4HD (in respect of apparatus)		
2	2/3	Permanent acquisition of subsurface in approximately 7904 square metres of agricultural land (north of Mill Lane, Immingham)	Anglian Water Services Limited Lancaster House Lancaster Way Ermine Business Park Huntingdon Cambridgeshire PE29 6XU (in respect of rights granted by Deed dated 9 March 1977)  Crude Oil Terminals (Humber) Limited 7th Floor 200-202 Aldersgate Street London EC1A 4HD (trading as Phillips 66 Limited) (in respect of rights granted by a Deed dated 3 April 1969)  National Gas Transmission plc National Grid House Warwick Technology Park Gallows Hill Warwick CV34 6DA (in respect of rights granted by Deeds dated 4 September 1972 and 14 November 2011)		
			National Highways Limited Bridge House		



	Part 3: Names and addresses of those persons whose entitlement to enjoy private easements or rights may be extinguished, suspended, or interfered with				
Land Plans sheet No.	Plot Ref	Description of Land	Names of all those entitled to enjoy easements or other private rights over land (including private rights of navigation over water) which it is proposed shall be extinguished, suspended, or interfered with		
			1 Walnut Tree Close Guildford GU1 4LZ (in respect of rights granted by a Conveyance dated 10 December 1985)  Unknown (in respect of rights reserved by a Conveyance dated 5 April 1961)  Unknown (in respect of rights granted by a Transfer dated 4 February 2003)  Unknown (in respect of rights granted by a Deed dated 23 September 1985)		
2	2/4	Permanent acquisition of subsurface in approximately 653 square metres of agricultural land and underground pipeline (north of Mill Lane, Immingham)	Anglian Water Services Limited Lancaster House Lancaster Way Ermine Business Park Huntingdon Cambridgeshire PE29 6XU (in respect of rights granted by Deeds dated 5 October 1962 and 9 March 1977)  Crude Oil Terminals (Humber) Limited 7th Floor 200-202 Aldersgate Street London EC1A 4HD		



	art 3: Names and addresses of those persons whose entitlement to enjoy private easements or rights may be extinguished, uspended, or interfered with				
Land Plans sheet No.	Plot Ref	Description of Land	Names of all those entitled to enjoy easements or other private rights over land (including private rights of navigation over water) which it is proposed shall be extinguished, suspended, or interfered with		
			(in respect of rights granted by a Deed dated 3 April 1969)  Phillips 66 Limited 7th Floor 200-202 Aldersgate Street Barbican London EC1A 4HD (in respect of rights granted by a Deed dated 23 July 1971)		
2	2/5	Permanent acquisition of subsurface in approximately 3167 square metres of agricultural land and woodland (north of Mill Lane, Immingham)	Anglian Water Services Limited Lancaster House Lancaster Way Ermine Business Park Huntingdon Cambridgeshire PE29 6XU (in respect of rights granted by Deed dated 9 March 1977)  Crude Oil Terminals (Humber) Limited 7th Floor 200-202 Aldersgate Street London EC1A 4HD (trading as Phillips 66 Limited) (in respect of rights granted by a Deed dated 3 April 1969)  National Gas Transmission plc National Grid House Warwick Technology Park		



_			
	nes and add I, or interfere		nt to enjoy private easements or rights may be extinguished,
Land Plans sheet No.	Plot Ref	Description of Land	Names of all those entitled to enjoy easements or other private rights over land (including private rights of navigation over water) which it is proposed shall be extinguished, suspended, or interfered with
			Gallows Hill Warwick CV34 6DA (in respect of rights granted by Deeds dated 8 February 1965, 4 September 1972, 6 May 1980 and 14 November 2011)  National Highways Limited Bridge House 1 Walnut Tree Close Guildford GU1 4LZ (in respect of rights granted by a Conveyance dated 10 December 1985)  Unknown (in respect of rights reserved by a Conveyance dated 5 April 1961)  Unknown (in respect of rights granted by a Transfer dated 4 February 2003)  Unknown (in respect of rights granted by a Deed dated 23 September 1985)
2	2/10	Permanent acquisition of subsurface in approximately 241 square metres of private road, hardstanding and underground pipeline (west of Manby Road, A1173, Immingham)	Lloyds Bank plc 25 Gresham Street London EC2V 7HN (as Mortgagee for VPI Immingham LLP) (in respect of a pipeline at The Humber Oil Refinery, South Killingholme)

	Part 3: Names and addresses of those persons whose entitlement to enjoy private easements or rights may be extinguished, suspended, or interfered with			
Land Plans sheet No.	Plot Ref	Description of Land	Names of all those entitled to enjoy easements or other private rights over land (including private rights of navigation over water) which it is proposed shall be extinguished, suspended, or interfered with	
2	2/11	Permanent acquisition of subsurface in approximately 57934 square metres of woodland, hardstanding, private road, industrial apparatus, drains and hedgerow (west of Manby Road, A1173, Immingham)	Air Products (BR) Limited Hersham Place Molesey Road Walton on Thames Surrey KT12 4RZ (in respect of rights granted by a Deed dated 20 May 1995)  Prax Downstream UK Limited Harvest House Horizon Business Village 1 Brooklands Road Weybridge Surrey KT13 0TJ (in respect of rights granted by a Deed dated 8th September 1999)	
2	2/14	Permanent acquisition of subsurface in approximately 17165 square metres of golf course (Immingham Golf Club, Immingham)	Huddle SPV 12 Ltd 10 Park Place Leeds LS1 2RU (as Mortgagee for Salt & Foam Golf Courses Ltd) (in respect of Immingham Golf Club, St Andrews Lane, Church Lane, Immingham (DN40 2EU))	



	Part 3: Names and addresses of those persons whose entitlement to enjoy private easements or rights may be extinguished, suspended, or interfered with			
Land Plans sheet No.	Plot Ref	Description of Land	Names of all those entitled to enjoy easements or other private rights over land (including private rights of navigation over water) which it is proposed shall be extinguished, suspended, or interfered with	
2	2/18	Permanent acquisition of subsurface in approximately 2537 square metres of agricultural land (west of Manby Road, A1173, Immingham)	Unknown (in respect of rights reserved by a Deed dated 31 May 1965)	
2	2/19	Permanent acquisition of subsurface in approximately 6983 square metres of agricultural land and hedgerow (west of Manby Road, A1773, Immingham)	Unknown (in respect of rights reserved by a Deed dated 31 May 1965)	
2	2/20	Permanent acquisition of subsurface in approximately 239 square metres of agricultural land (west of Manby Road, A1773, Immingham)	Unknown (in respect of rights reserved by a Deed dated 31 May 1965)	
2	2/21	Permanent acquisition of subsurface in approximately 5517 square metres of agricultural land (west of Manby Road, A1173, Immingham)	Unknown (in respect of rights reserved by a Deed dated 31 May 1965)	
3	3/1	Permanent acquisition of subsurface in approximately 41165 square metres of agricultural land and access track (north west of Mill Lane, Immingham)	Cadent Gas Limited Pilot Way Ansty Park Ansty Coventry CV7 9JU (in respect of apparatus)  National Gas Transmission plc National Grid House Warwick Technology Park Gallows Hill Warwick	



	Part 3: Names and addresses of those persons whose entitlement to enjoy private easements or rights may be extinguished, suspended, or interfered with				
Land Plans sheet No.	Plot Ref	Description of Land	Names of all those entitled to enjoy easements or other private rights over land (including private rights of navigation over water) which it is proposed shall be extinguished, suspended, or interfered with		
			CV34 6DA (in respect of rights granted by Deeds dated 10 October 1972 and 29 June 1979)		
			Optimus Wind Limited 5 Howick Place London SW1P 1WG (Beneficiary of a Unilateral Notice dated 23 November 2012 and in respect rights granted by a Deed dated 6 August 2021)		
3	3/2	Permanent acquisition of subsurface in approximately 13852 square metres of agricultural land, public footpath (No.11) and drain (north of Mill Lane, Immingham)	Anglian Water Services Limited Lancaster House Lancaster Way Ermine Business Park Huntingdon Cambridgeshire PE29 6XU (in respect of rights granted by Deed dated 9 March 1977)  CityFibre Limited 15 Bedford Street London WC2E 9HE (in respect of apparatus)  Crude Oil Terminals (Humber) Limited 7th Floor 200-202 Aldersgate Street		



	nes and add , or interfer		entitlement to enjoy private easements or rights may be extinguished,
Land Plans sheet No.	Plot Ref	Description of Land	Names of all those entitled to enjoy easements or other private rights over land (including private rights of navigation over water) which it is proposed shall be extinguished, suspended, or interfered with
			London EC1A 4HD (trading as Phillips 66 Limited) (in respect of rights granted by a Deed dated 3 April 1969)
			National Gas Transmission plc National Grid House Warwick Technology Park Gallows Hill Warwick CV34 6DA (in respect of rights granted by Deeds dated 4 September 1972 and 14 November 2011)
			National Highways Limited Bridge House 1 Walnut Tree Close Guildford GU1 4LZ (in respect of rights granted by a Conveyance dated 10 December 1985)
			Unknown (in respect of rights reserved by a Conveyance dated 5 April 1961)
			Unknown (in respect of rights granted by a Transfer dated 4 February 2003)
			Unknown (in respect of rights granted by a Deed dated 23 September 1985)

	Part 3: Names and addresses of those persons whose entitlement to enjoy private easements or rights may be extinguished, suspended, or interfered with				
Land Plans sheet No.	Plot Ref	Description of Land	Names of all those entitled to enjoy easements or other private rights over land (including private rights of navigation over water) which it is proposed shall be extinguished, suspended, or interfered with		
3	3/3	Permanent acquisition of subsurface in approximately 671 square metres of agricultural land, access track and underground pipeline (north of Mill Lane, Immingham)	Anglian Water Services Limited Lancaster House Lancaster Way Ermine Business Park Huntingdon Cambridgeshire PE29 6XU (in respect of rights granted by Deeds dated 5 October 1962 and 9 March 1977)  Crude Oil Terminals (Humber) Limited 7th Floor 200-202 Aldersgate Street London EC1A 4HD (in respect of rights granted by a Deed dated 3 April 1969)  Northern Powergrid Limited Lloyds Court 78 Grey Street Newcastle upon Tyne NE1 6AF (in respect of apparatus)  Phillips 66 Limited 7th Floor 200-202 Aldersgate Street Barbican London EC1A 4HD		

	Part 3: Names and addresses of those persons whose entitlement to enjoy private easements or rights may be extinguished, suspended, or interfered with				
Land Plans sheet No.	Plot Ref	Description of Land	Names of all those entitled to enjoy easements or other private rights over land (including private rights of navigation over water) which it is proposed shall be extinguished, suspended, or interfered with		
			(in respect of rights granted by a Deed dated 23 July 1971)		
3	3/4	Permanent acquisition of subsurface in approximately 8455 square metres of agricultural land (north of Mill Lane, Immingham)	Anglian Water Services Limited Lancaster House Lancaster Way Ermine Business Park Huntingdon Cambridgeshire PE29 6XU (in respect of rights granted by Deed dated 9 March 1977)  Crude Oil Terminals (Humber) Limited 7th Floor 200-202 Aldersgate Street London EC1A 4HD (trading as Phillips 66 Limited) (in respect of rights granted by a Deed dated 3 April 1969)  National Gas Transmission plc National Grid House Warwick Technology Park Gallows Hill Warwick CV34 6DA (in respect of rights granted by Deeds dated 8 February 1965, 4 September 1972, 6 May 1980 and 14 November 2011)  National Highways Limited Bridge House 1 Walnut Tree Close		



	Part 3: Names and addresses of those persons whose entitlement to enjoy private easements or rights may be extinguished, suspended, or interfered with				
Land Plans sheet No.	Plot Ref	Description of Land	Names of all those entitled to enjoy easements or other private rights over land (including private rights of navigation over water) which it is proposed shall be extinguished, suspended, or interfered with		
			Guildford GU1 4LZ (in respect of rights granted by a Conveyance dated 10 December 1985)  Unknown (in respect of rights granted by a Deed dated 23 September 1985)  Unknown (in respect of rights granted by a Transfer dated 4 February 2003)  Unknown (in respect of rights reserved by a Conveyance dated 5 April 1961)		
3	3/5	Permanent acquisition of subsurface in approximately 1732 square metres of public road (Habrough Road, B1210), drain and hedgerow (Immingham)	BT Limited 1 Braham Street London E1 8EE (in respect of apparatus)  Northern Powergrid Limited Lloyds Court 78 Grey Street Newcastle upon Tyne NE1 6AF (in respect of apparatus)		



	Part 3: Names and addresses of those persons whose entitlement to enjoy private easements or rights may be extinguished, suspended, or interfered with				
Land Plans sheet No.	Plot Ref	Description of Land	Names of all those entitled to enjoy easements or other private rights over land (including private rights of navigation over water) which it is proposed shall be extinguished, suspended, or interfered with		
			Virgin Media Limited 500 Brook Drive Reading RG2 6UU (in respect of apparatus)		
3	3/6	Permanent acquisition of subsurface in approximately 9926 square metres of agricultural land (north of Habrough Road, B1210, Immingham)	Anglian Water Services Limited Lancaster House Lancaster Way Ermine Business Park Huntingdon Cambridgeshire PE29 6XU (in respect of rights granted by a Deed dated 26 November 1965 and 2 November 1977)  Crude Oil Terminals (Humber) Limited 7th Floor 200-202 Aldersgate Street London EC1A 4HD (in respect of rights granted by a Deed dated 1 April 1969)  Phillips 66 Limited 7th Floor 200-202 Aldersgate Street Barbican London EC1A 4HD		

	Part 3: Names and addresses of those persons whose entitlement to enjoy private easements or rights may be extinguished, suspended, or interfered with			
Land Plans sheet No.	Plot Ref	Description of Land	Names of all those entitled to enjoy easements or other private rights over land (including private rights of navigation over water) which it is proposed shall be extinguished, suspended, or interfered with	
			(in respect of rights granted by a Deed dated 6 December 1971)	
3	3/7	Permanent acquisition of subsurface in approximately 8018 square metres of agricultural land (south of Habrough Road, B1210, Immingham)	Anglian Water Services Limited Lancaster House Lancaster Way Ermine Business Park Huntingdon Cambridgeshire PE29 6XU (in respect of rights granted by a Deed dated 26 November 1965 and 2 November 1977)  Crude Oil Terminals (Humber) Limited 7th Floor 200-202 Aldersgate Street London EC1A 4HD (in respect of rights granted by a Deed dated 1 April 1969)  Phillips 66 Limited 7th Floor 200-202 Aldersgate Street Barbican London EC1A 4HD (in respect of rights granted by a Deed dated 6 December 1971)	



Land	Plot Ref	Description of Land	Names of all those entitled to enjoy accoments or other private
Plans sheet No.	Plot Ref	Description of Land	Names of all those entitled to enjoy easements or other private rights over land (including private rights of navigation over water) which it is proposed shall be extinguished, suspended, or interfered with
3	3/9	Permanent acquisition of subsurface in approximately 32182 square metres of agricultural land (south of Mill Lane, Immingham)	Anglian Water Services Limited Lancaster House Lancaster Way Ermine Business Park Huntingdon Cambridgeshire PE29 6XU (in respect of rights granted by a Deed dated 26 November 1965 and 2 November 1977)  Cadent Gas Limited Pilot Way Ansty Park Ansty Coventry CV7 9JU (in respect of apparatus)  Crude Oil Terminals (Humber) Limited 7th Floor 200-202 Aldersgate Street London EC1A 4HD (in respect of rights granted by a Deed dated 1 April 1969)  National Gas Transmission plc National Grid House Warwick Technology Park Gallows Hill Warwick CV34 6DA



	nes and addi I, or interfere		nt to enjoy private easements or rights may be extinguished,	
Land Plans sheet No.	Plot Ref	Description of Land	Names of all those entitled to enjoy easements or other private rights over land (including private rights of navigation over water) which it is proposed shall be extinguished, suspended, or interfered with	
			(in respect of rights granted by a Deed dated 29 June 1979)  Phillips 66 Limited 7th Floor 200-202 Aldersgate Street Barbican London EC1A 4HD (in respect of rights granted by a Deed dated 6 December 1971)	
3	3/10	Permanent acquisition of subsurface in approximately 25179 square metres of agricultural land, public footpath (No.11) and hedgerow (north of Mill Lane, Immingham)	Anglian Water Services Limited Lancaster House Lancaster Way Ermine Business Park Huntingdon Cambridgeshire PE29 6XU (in respect of rights granted by Deed dated 9 March 1977)  CityFibre Limited 15 Bedford Street London	
			WC2E 9HE (in respect of apparatus)  Crude Oil Terminals (Humber) Limited 7th Floor 200-202 Aldersgate Street London	

	Part 3: Names and addresses of those persons whose entitlement to enjoy private easements or rights may be extinguished, suspended, or interfered with			
Land Plans sheet No.	Plot Ref	Description of Land	Names of all those entitled to enjoy easements or other private rights over land (including private rights of navigation over water) which it is proposed shall be extinguished, suspended, or interfered with	
			EC1A 4HD (trading as Phillips 66 Limited) (in respect of rights granted by a Deed dated 3 April 1969)	
			National Gas Transmission plc National Grid House Warwick Technology Park Gallows Hill Warwick CV34 6DA (in respect of rights granted by Deeds dated 4 September 1972 and 14 November 2011)	
			National Highways Limited Bridge House 1 Walnut Tree Close Guildford GU1 4LZ (in respect of rights granted by a Conveyance dated 10 December 1985)	
			Northern Powergrid Limited Lloyds Court 78 Grey Street Newcastle upon Tyne NE1 6AF (in respect of apparatus)	
			Unknown (in respect of rights reserved by a Conveyance dated 5 April 1961)	



	Part 3: Names and addresses of those persons whose entitlement to enjoy private easements or rights may be extinguished, suspended, or interfered with			
Land Plans sheet No.	Plot Ref	Description of Land	Names of all those entitled to enjoy easements or other private rights over land (including private rights of navigation over water) which it is proposed shall be extinguished, suspended, or interfered with	
			Unknown (in respect of rights granted by a Transfer dated 4 February 2003)  Unknown (in respect of rights granted by a Deed dated 23 September 1985)	
3	3/11	Permanent acquisition of subsurface in approximately 8042 square metres of agricultural land (north of Mill Lane, Immingham)	Anglian Water Services Limited Lancaster House Lancaster Way Ermine Business Park Huntingdon Cambridgeshire PE29 6XU (in respect of rights granted by Deed dated 9 March 1977)  Crude Oil Terminals (Humber) Limited 7th Floor 200-202 Aldersgate Street London EC1A 4HD (trading as Phillips 66 Limited) (in respect of rights granted by a Deed dated 3 April 1969)  National Gas Transmission plc National Grid House Warwick Technology Park Gallows Hill Warwick CV34 6DA	



	Part 3: Names and addresses of those persons whose entitlement to enjoy private easements or rights may be extinguished, suspended, or interfered with			
Land Plans sheet No.	Plot Ref	Description of Land	Names of all those entitled to enjoy easements or other private rights over land (including private rights of navigation over water) which it is proposed shall be extinguished, suspended, or interfered with	
			(in respect of rights granted by Deeds dated 4 September 1972 and 14 November 2011)  National Highways Limited Bridge House 1 Walnut Tree Close Guildford GU1 4LZ (in respect of rights granted by a Conveyance dated 10 December 1985)  Unknown (in respect of rights reserved by a Conveyance dated 5 April 1961)  Unknown (in respect of rights granted by a Transfer dated 4 February 2003)  Unknown (in respect of rights granted by a Deed dated 23 September 1985)	
4	4/1	Temporary possession and use of approximately 18999 square metres of agricultural land (south of Habrough Roundabout, South Killingholme)	BT Limited 1 Braham Street London E1 8EE (in respect of apparatus)	



suspended, or interfe		
Land Plot Ref Plans sheet No.	Description of Land	Names of all those entitled to enjoy easements or other private rights over land (including private rights of navigation over water) which it is proposed shall be extinguished, suspended, or interfered with
		Cadent Gas Limited Pilot Way Ansty Park Ansty Coventry CV7 9JU (in respect of rights granted by a Deed dated 24 September 2018)  Diamond Transmission Partners Hornsea One Limited Mid City Place 71 High Holborn London WC1V 6BA (as Beneficiary of an Option Agreement dated 5 November 2012)  National Gas Transmission plc National Grid House Warwick Technology Park Gallows Hill Warwick CV34 6DA (in respect of rights granted by a Deed dated 4 September 1964)  Northern Powergrid Limited Lloyds Court 78 Grey Street Newcastle upon Tyne NE1 6AF (in respect of apparatus)

	Part 3: Names and addresses of those persons whose entitlement to enjoy private easements or rights may be extinguished, suspended, or interfered with			
Land Plans sheet No.	Plot Ref	Description of Land	Names of all those entitled to enjoy easements or other private rights over land (including private rights of navigation over water) which it is proposed shall be extinguished, suspended, or interfered with	
4	4/2	Temporary possession and use of approximately 3214 square metres of agricultural land and underground pipeline (south of Habrough Roundabout, South Killingholme)	Northern Powergrid Limited Lloyds Court 78 Grey Street Newcastle upon Tyne NE1 6AF (in respect of apparatus)  Optimus Wind Limited 5 Howick Place London SW1P 1WG (as Beneficiary of Unilateral Notices dated 5 November 2012 and 13 February 2015)  Ørsted (UK) Limited 5 Howick Place London SW1P 1WG (in respect of apparatus)	
4	4/3	Temporary possession and use of approximately 8991 square metres of agricultural land (south of Habrough Roundabout, South Killingholme)	Northern Powergrid Limited Lloyds Court 78 Grey Street Newcastle upon Tyne NE1 6AF (in respect of apparatus)  Ørsted (UK) Limited 5 Howick Place	



Land Plans sheet No.	Plot Ref	Description of Land	Names of all those entitled to enjoy easements or other private rights over land (including private rights of navigation over water) which it is proposed shall be extinguished, suspended, or interfere with
			London SW1P 1WG (in respect of apparatus)
4	4/4	Temporary possession and use of approximately 3 square metres of access splay and track (south of Habrough Road, South Killingholme)	Optimus Wind Limited 5 Howick Place London SW1P 1WG (as Beneficiary of a Unilateral Notice dated 23 November 2012)
4	4/5	Temporary possession and use of approximately 138 square metres of public road (Habrough Road) access splay and access track (South Killingholme)	Cadent Gas Limited Pilot Way Ansty Park Ansty Coventry CV7 9JU (in respect of rights granted by a Deed dated 24 September 2018)  Northern Powergrid Limited Lloyds Court 78 Grey Street Newcastle upon Tyne NE1 6AF (in respect of apparatus)

	Part 3: Names and addresses of those persons whose entitlement to enjoy private easements or rights may be extinguished, suspended, or interfered with			
Land Plans sheet No.	Plot Ref	Description of Land	Names of all those entitled to enjoy easements or other private rights over land (including private rights of navigation over water) which it is proposed shall be extinguished, suspended, or interfered with	
4	4/6	Temporary possession and use of approximately 838 square metres of public road (Habrough Road) access splay, access track and verge (South Killingholme)	Cadent Gas Limited Pilot Way Ansty Park Ansty Coventry CV7 9JU (in respect of rights granted by a Deed dated 24 September 2018)  Northern Powergrid Limited Lloyds Court 78 Grey Street Newcastle upon Tyne NE1 6AF (in respect of apparatus)	
4	4/7	Temporary possession and use of approximately 103 square metres of public road (Habrough Road) (South Killingholme)	BT Limited 1 Braham Street London E1 8EE (in respect of apparatus)  Northern Powergrid Limited Lloyds Court 78 Grey Street Newcastle upon Tyne NE1 6AF (in respect of apparatus)	

	Part 3: Names and addresses of those persons whose entitlement to enjoy private easements or rights may be extinguished, suspended, or interfered with			
Land Plans sheet No.	Plot Ref	Description of Land	Names of all those entitled to enjoy easements or other private rights over land (including private rights of navigation over water) which it is proposed shall be extinguished, suspended, or interfered with	
4	4/8	Temporary possession and use of approximately 8 square metres of public road (Habrough Road) (South Killingholme)	Optimus Wind Limited 5 Howick Place London SW1P 1WG (as Beneficiary of a Unilateral Notice dated 23 November 2012)	
4	4/9	Temporary possession and use of approximately 46 square metres of public road (Habrough Road) and verge (South Killingholme)	Optimus Wind Limited 5 Howick Place London SW1P 1WG (as Beneficiary of a Unilateral Notice dated 23 November 2012)	
4	4/10	Temporary possession and use of approximately 151 square metres of verge (north of Habrough Road, South Killingholme)	Cadent Gas Limited Pilot Way Ansty Park Ansty Coventry CV7 9JU (in respect of rights granted by a Deed dated 24 September 2018)  Northern Powergrid Limited Lloyds Court 78 Grey Street Newcastle upon Tyne NE1 6AF (in respect of apparatus)	

	Part 3: Names and addresses of those persons whose entitlement to enjoy private easements or rights may be extinguished, suspended, or interfered with			
Land Plans sheet No.	Plot Ref	Description of Land	Names of all those entitled to enjoy easements or other private rights over land (including private rights of navigation over water) which it is proposed shall be extinguished, suspended, or interfered with	
4	4/11	Temporary possession and use of approximately 2 square metres of verge (north of Habrough Road, South Killingholme)	Cadent Gas Limited Pilot Way Ansty Park Ansty Coventry CV7 9JU (in respect of rights granted by a Deed dated 24 September 2018)	
4	4/12	Temporary possession and use of approximately 687 square metres of verge (north of Habrough Road, South Killingholme)	BT Limited 1 Braham Street London E1 8EE (in respect of apparatus)  Northern Powergrid Limited Lloyds Court 78 Grey Street Newcastle upon Tyne NE1 6AF (in respect of apparatus)	
4	4/13	Temporary possession and use of approximately 47 square metres of verge (north of Habrough Road, South Killingholme)	Optimus Wind Limited 5 Howick Place London SW1P 1WG (as Beneficiary of a Unilateral Notice dated 23 November 2012)	

	l, or interfer		nt to enjoy private easements or rights may be extinguished,
Land Plans sheet No.	Plot Ref	Description of Land	Names of all those entitled to enjoy easements or other private rights over land (including private rights of navigation over water) which it is proposed shall be extinguished, suspended, or interfered with
4	4/14	Temporary possession and use of approximately 222 square metres of public road (Habrough Road) (South Killingholme)	Optimus Wind Limited 5 Howick Place London SW1P 1WG (as Beneficiary of a Unilateral Notice dated 23 November 2012)
4	4/15	Temporary possession and use of approximately 24 square metres of public road (Habrough Road) and grass verge (South Killingholme)	BT Limited 1 Braham Street London E1 8EE (in respect of apparatus)
5	5/1	Permanent acquisition of subsurface in approximately 5012 square metres of agricultural land (north of A180, Immingham)	Anglian Water Services Limited Lancaster House Lancaster Way Ermine Business Park Huntingdon Cambridgeshire PE29 6XU (in respect of rights granted by a Deed dated 26 November 1965 and 2 November 1977)  Crude Oil Terminals (Humber) Limited 7th Floor 200-202 Aldersgate Street London EC1A 4HD (in respect of rights granted by a Deed dated 1 April 1969)

	Part 3: Names and addresses of those persons whose entitlement to enjoy private easements or rights may be extinguished, suspended, or interfered with				
Land Plans sheet No.	Plot Ref	Description of Land	Names of all those entitled to enjoy easements or other private rights over land (including private rights of navigation over water) which it is proposed shall be extinguished, suspended, or interfered with		
			Phillips 66 Limited 7th Floor 200-202 Aldersgate Street Barbican London EC1A 4HD (in respect of rights granted by a Deed dated 6 December 1971)		
5	5/2	Permanent acquisition of subsurface in approximately 32037 square metres of agricultural land (north of A180, Immingham)	Anglian Water Services Limited Lancaster House Lancaster Way Ermine Business Park Huntingdon Cambridgeshire PE29 6XU (in respect of rights granted by a Deed dated 26 November 1965 and 2 November 1977)  Crude Oil Terminals (Humber) Limited 7th Floor 200-202 Aldersgate Street London EC1A 4HD (in respect of rights granted by a Deed dated 1 April 1969)  Northern Powergrid Limited Lloyds Court 78 Grey Street		

	Part 3: Names and addresses of those persons whose entitlement to enjoy private easements or rights may be extinguished, suspended, or interfered with				
Land Plans sheet No.	Plot Ref	Description of Land	Names of all those entitled to enjoy easements or other private rights over land (including private rights of navigation over water) which it is proposed shall be extinguished, suspended, or interfered with		
			Newcastle upon Tyne NE1 6AF (in respect of apparatus)  Phillips 66 Limited 7th Floor 200-202 Aldersgate Street Barbican London EC1A 4HD (in respect of rights granted by a Deed dated 6 December 1971)		
5	5/3	Permanent acquisition of subsurface in approximately 374 square metres of grassland and drain (south of A180, Immingham)	Anglian Water Services Limited Lancaster House Lancaster Way Ermine Business Park Huntingdon Cambridgeshire PE29 6XU (in respect of rights reserved by a Deed dated 2 November 1977)  Crestline Europe, LLP Fourth Floor Phoenix House 1 Station Hill Reading RG1 1NB (as Mortgagee for Ascona Retail Limited) (in respect of land lying to the South of Habrough Road, Habrough)		

	Part 3: Names and addresses of those persons whose entitlement to enjoy private easements or rights may be extinguished, suspended, or interfered with				
Land Plans sheet No.	Plot Ref	Description of Land	Names of all those entitled to enjoy easements or other private rights over land (including private rights of navigation over water) which it is proposed shall be extinguished, suspended, or interfered with		
5	5/5	Permanent acquisition of subsurface in approximately 725 square metres of public highway (A180) and verges (Immingham)	Anglian Water Services Limited Lancaster House Lancaster Way Ermine Business Park Huntingdon Cambridgeshire PE29 6XU (in respect of rights granted by a Deed of Easement dated 5 October 1962)  Crude Oil Terminals (Humber) Limited 7th Floor 200-202 Aldersgate Street London EC1A 4HD (in respect of rights granted by a Deed dated 3 April 1969)  Phillips 66 Limited 7th Floor 200-202 Aldersgate Street Barbican London EC1A 4HD (in respect of rights granted by a Deed dated 23 July 1971)  Unknown (in respect of a Transfer dated 10 December 1985)		

	Part 3: Names and addresses of those persons whose entitlement to enjoy private easements or rights may be extinguished, suspended, or interfered with				
Land Plans sheet No.	Plot Ref	Description of Land	Names of all those entitled to enjoy easements or other private rights over land (including private rights of navigation over water) which it is proposed shall be extinguished, suspended, or interfered with		
5	5/6	Permanent acquisition of subsurface in approximately 97434 square metres of agricultural land, hedgerow and drains (south of A180, Immingham)	Anglian Water Services Limited Lancaster House Lancaster Way Ermine Business Park Huntingdon Cambridgeshire PE29 6XU (in respect of rights granted by a Deeds dated 5 October 1962 and 20 February 1973)  Crude Oil Terminals (Humber) Limited 7th Floor 200-202 Aldersgate Street London EC1A 4HD (trading as Phillips 66 Limited) (in respect of rights granted by a Deed dated 24 July 1985)  National Highways Limited Bridge House 1 Walnut Tree Close Guildford GU1 4LZ (in respect of rights granted by a Conveyance dated 10 December 1985)  Unknown (in respect of rights reserved by a Conveyance dated 5 April 1961)		

	Part 3: Names and addresses of those persons whose entitlement to enjoy private easements or rights may be extinguished, suspended, or interfered with				
Land Plans sheet No.	Plot Ref	Description of Land	Names of all those entitled to enjoy easements or other private rights over land (including private rights of navigation over water) which it is proposed shall be extinguished, suspended, or interfered with		
5	5/7	Permanent acquisition of subsurface in approximately 7115 square metres of agricultural land (east of Roxton Road, Immingham)	Northern Powergrid Limited Lloyds Court 78 Grey Street Newcastle upon Tyne NE1 6AF (in respect of apparatus)		
5	5/8	Permanent acquisition of subsurface in approximately 1525 square metres of public road (Roxton Road) and verge (Immingham)	BT Limited 1 Braham Street London E1 8EE (in respect of apparatus)		
5	5/9	Permanent acquisition of subsurface in approximately 22483 square metres of agricultural land and access track (south of Roxton Road, Immingham)	Northern Powergrid Limited Lloyds Court 78 Grey Street Newcastle upon Tyne NE1 6AF (in respect of apparatus) Unknown (in respect of rights reserved by a Conveyance dated 4 April 1986)		



	Part 3: Names and addresses of those persons whose entitlement to enjoy private easements or rights may be extinguished, uspended, or interfered with			
Land Plans sheet No.	Plot Ref	Description of Land	Names of all those entitled to enjoy easements or other private rights over land (including private rights of navigation over water) which it is proposed shall be extinguished, suspended, or interfered with	
5	5/10	Permanent acquisition of subsurface in approximately 9456 square metres of verge and agricultural land (south of Roxton Road, Immingham)	Unknown (in respect of rights reserved by a Conveyance dated 4 April 1986)	
6	6/1	Temporary possession and use of approximately 204 square metres of public road (Roxton Road), verge and access splay (Immingham)	BT Limited 1 Braham Street London E1 8EE (in respect of apparatus)	
6	6/2	Temporary possession and use of approximately 3321 square metres of agricultural land and private road (east of Roxton Road, Immingham)	BT Limited 1 Braham Street London E1 8EE (in respect of apparatus)  Diamond Transmission Partners Hornsea One Limited Mid City Place 71 High Holborn London WC1V 6BA (as Beneficiary of an Option Agreement dated 31 October 2012)  National Gas Transmission plc National Grid House Warwick Technology Park Gallows Hill Warwick CV34 6DA	

Harbour Energy

## Part 3: Names and addresses of those persons whose entitlement to enjoy private easements or rights may be extinguished. suspended, or interfered with Land **Plot Ref Description of Land** Names of all those entitled to enjoy easements or other private rights over land (including private rights of navigation over water) **Plans** which it is proposed shall be extinguished, suspended, or interfered sheet No. with (in respect of rights granted by a Deed dated 9 April 1996) Unknown (in respect of rights reserved by a Conveyance dated 5 April 1961) 6/3 Permanent acquisition of subsurface in Crude Oil Terminals (Humber) Limited 6 approximately 104 square metres of 7th Floor agricultural land and underground 200-202 Aldersgate Street pipeline (east of Roxton Road, London Immingham) EC1A 4HD (trading as Phillips 66 Limited) (in respect of rights granted by Deeds dated 3 April 1969 and 24 July 1985) Mizuho Bank, Ltd Otemachi Tower 1-5-5 Otemachi Chiyoda-Ku Tokyo 100-8176 (as Mortgagee for Diamond Transmission Partners Hornsea One Limited) (in respect of subsoil beneath Grange Farm, Roxton Road, Immingham (DN40 1NS)) National Highways Limited Bridge House 1 Walnut Tree Close Guildford



	ook of Reference				
	Part 3: Names and addresses of those persons whose entitlement to enjoy private easements or rights may be extinguished, suspended, or interfered with				
Land Plans sheet No.	Plot Ref	Description of Land	Names of all those entitled to enjoy easements or other private rights over land (including private rights of navigation over water) which it is proposed shall be extinguished, suspended, or interfered with		
			GU1 4LZ (in respect of rights granted by a Conveyance dated 10 December 1985)		
			Optimus Wind Limited 5 Howick Place London SW1P 1WG (as Beneficiary of Unilateral Notices dated 31 October 2012, 9 August 2013 and 3 February 2015)		
			Unknown (in respect of rights reserved by a Conveyance dated 5 April 1961)		
			Ørsted (UK) Limited 5 Howick Place London SW1P 1WG (in respect of apparatus)		
6	6/4	Permanent acquisition of subsurface in approximately 2393 square metres of agricultural land, public footpath (No.4) and verge (east of Roxton Road, Immingham)	Cadent Gas Limited Pilot Way Ansty Park Ansty Coventry CV7 9JU (in respect of apparatus)		
			Ørsted (UK) Limited 5 Howick Place		



Part 3: Nam suspended			nt to enjoy private easements or rights may be extinguished,
Land	Plot Ref	Description of Land	Names of all those entitled to enjoy easements or other priva

suspended	suspended, or interfered with				
Land Plans sheet No.	Plot Ref	Description of Land	Names of all those entitled to enjoy easements or other private rights over land (including private rights of navigation over water) which it is proposed shall be extinguished, suspended, or interfered with		
			London SW1P 1WG (in respect of apparatus)		
6	6/5	Permanent acquisition of subsurface in approximately 1727 square metres of railway track (Habrough to Grimsby), public footpath (No.4) and verge (east of Roxton Road, Immingham)	Optimus Wind Limited 5 Howick Place London SW1P 1WG (trading as Breesea Limited, Soundmark Wind Limited & Sonningmay Wind Limited (joint tenants)) (as Beneficiary of an option agreement for a Deed of Easement dated 15 December 2014)  Ørsted (UK) Limited 5 Howick Place London SW1P 1WG (in respect of apparatus)		
6	6/6	Permanent acquisition of subsurface in approximately 2141 square metres of agricultural land (east of Roxton Road, Immingham)	Ørsted (UK) Limited 5 Howick Place London SW1P 1WG (in respect of apparatus)		
6	6/7	Permanent acquisition of subsurface in approximately 2937 square metres of agricultural land, public footpath (No.4),	Cadent Gas Limited Pilot Way Ansty Park Ansty		

Land Plans sheet No.	Plot Ref	Description of Land	Names of all those entitled to enjoy easements or other private rights over land (including private rights of navigation over water) which it is proposed shall be extinguished, suspended, or interfered with
		underground pipeline and verge (east of Roxton Road, Immingham)	Coventry CV7 9JU (in respect of apparatus)  Crude Oil Terminals (Humber) Limited 7th Floor 200-202 Aldersgate Street London EC1A 4HD (trading as Phillips 66 Limited) (in respect of rights granted by Deeds dated 3 April 1969 and 24 July 1985)  Mizuho Bank, Ltd Otemachi Tower 1-5-5 Otemachi Chiyoda-Ku Tokyo 100-8176 (as Mortgagee for Diamond Transmission Partners Hornsea One Limited) (in respect of subsoil beneath Grange Farm, Roxton Road, Immingham (DN40 1NS))  National Highways Limited Bridge House 1 Walnut Tree Close Guildford GU1 4LZ (in respect of rights granted by a Conveyance dated 10 December 1985)

	Part 3: Names and addresses of those persons whose entitlement to enjoy private easements or rights may be extinguished, suspended, or interfered with				
Land Plans sheet No.	Plot Ref	Description of Land	Names of all those entitled to enjoy easements or other private rights over land (including private rights of navigation over water) which it is proposed shall be extinguished, suspended, or interfered with		
			Optimus Wind Limited 5 Howick Place London SW1P 1WG (as Beneficiary of Unilateral Notices dated 31 October 2012, 9 August 2013 and 3 February 2015)  Unknown (in respect of rights reserved by a Conveyance dated 5 April 1961)  Ørsted (UK) Limited 5 Howick Place London SW1P 1WG (in respect of apparatus)		
6	6/8	Permanent acquisition of subsurface in approximately 1972 square metres of agricultural land and underground pipeline (east of Roxton Road, Immingham)	Crude Oil Terminals (Humber) Limited 7th Floor 200-202 Aldersgate Street London EC1A 4HD (trading as Phillips 66 Limited) (in respect of rights granted by Deeds dated 3 April 1969 and 24 July 1985)  National Highways Limited Bridge House 1 Walnut Tree Close		



Land Plans sheet No.	Plot Ref	Description of Land	Names of all those entitled to enjoy easements or other private rights over land (including private rights of navigation over water) which it is proposed shall be extinguished, suspended, or interfered with
			Guildford GU1 4LZ (in respect of rights granted by a Conveyance dated 10 December 1985) Unknown (in respect of rights reserved by a Conveyance dated 5 April 1961)
6	6/9	Permanent acquisition of subsurface in approximately 418 square metres of agricultural land and underground pipeline (east of Roxton Road, Immingham)	Mizuho Bank, Ltd Otemachi Tower 1-5-5 Otemachi Chiyoda-Ku Tokyo 100-8176 (as Mortgagee for Diamond Transmission Hornsea One Limited) (in respect of subsoil beneath Roxton Farm, Roxton Road, Immingham (DN40 1NS))  Unknown (in respect of rights reserved by a Conveyance dated 4 April 1961)  Ørsted (UK) Limited 5 Howick Place London SW1P 1WG (in respect of apparatus)
6	6/10	Permanent acquisition of subsurface in approximately 587 square metres of	Ørsted (UK) Limited 5 Howick Place



Part 3: Nan	Part 3: Names and addresses of those persons whose entitlement to enjoy private easements or rights may be extinguished,				
	l, or interfer		shi to enjoy private easements of rights may be extinguished,		
Land Plans sheet No.	Plot Ref	Description of Land	Names of all those entitled to enjoy easements or other private rights over land (including private rights of navigation over water) which it is proposed shall be extinguished, suspended, or interfered with		
		agricultural land (east of Roxton Road, Immingham)	London SW1P 1WG (in respect of apparatus)		
6	6/11	Permanent acquisition of subsurface in approximately 2113 square metres of agricultural land (east of Roxton Road, Immingham)	Ørsted (UK) Limited 5 Howick Place London SW1P 1WG (in respect of apparatus)		
6	6/12	Permanent acquisition of subsurface in approximately 68093 square metres of agricultural land, private road and drain (east of Roxton Road, Immingham)	Diamond Transmission Partners Hornsea One Limited Mid City Place 71 High Holborn London WC1V 6BA (as Beneficiary of an Option Agreement dated 31 October 2012)  National Gas Transmission plc National Grid House Warwick Technology Park Gallows Hill Warwick CV34 6DA (in respect of apparatus) (in respect of rights granted by a Deed dated 9 April 1996)  Unknown (in respect of rights reserved by a Conveyance dated 5 April 1961)  Ørsted (UK) Limited		

Land Plans sheet No.	Plot Ref	Description of Land	Names of all those entitled to enjoy easements or other private rights over land (including private rights of navigation over water) which it is proposed shall be extinguished, suspended, or interfered with
			5 Howick Place London
			SW1P 1WG
			(in respect of apparatus)
6	6/13	Permanent acquisition of subsurface in	CityFibre Limited 15 Bedford Street
		approximately 31949 square metres of agricultural land (north west of Keelby	London
		Road, Little London)	WC2E 9HE
		rtodd, Ettio Edildon,	(in respect of apparatus)
			National Grid Electricity Transmission plc
			1-3 The Strand
			London WC2N 5EH
			(in respect of apparatus)
6	6/14	Permanent acquisition of subsurface in	National Grid Electricity Transmission plc
		approximately 46685 square metres of agricultural land and drains (west of	1-3 The Strand London
		Keelby Road, Little London)	WC2N 5EH
		record reduction Edition	(in respect of rights granted by a Deed dated 12 January 2022)
6	6/15	Permanent acquisition of subsurface in	National Grid Electricity Transmission plc
		approximately 5735 square metres of agricultural land (west of Keelby Road,	1-3 The Strand London
		Little London)	WC2N 5EH
		Little Latitudity	(in respect of rights granted by a Deed dated 12 January 2022)

	Part 3: Names and addresses of those persons whose entitlement to enjoy private easements or rights may be extinguished, suspended, or interfered with			
Land Plans sheet No.	Plot Ref	Description of Land	Names of all those entitled to enjoy easements or other private rights over land (including private rights of navigation over water) which it is proposed shall be extinguished, suspended, or interfered with	
			Optimus Wind Limited 5 Howick Place London SW1P 1WG (as Beneficiary of Unilateral Notices dated 30 October 2012 and 15 January 2015)  Ørsted (UK) Limited 5 Howick Place London SW1P 1WG (in respect of apparatus)	
7	7/1	Permanent acquisition of subsurface in approximately 788 square metres of agricultural land and hedgerow (north of Keelby Road, Little London)	Cadent Gas Limited Pilot Way Ansty Park Ansty Coventry CV7 9JU (in respect of apparatus)  National Gas Transmission plc National Grid House Warwick Technology Park Gallows Hill Warwick CV34 6DA (in respect of rights granted by a Deed dated 2 May 1969)	

	Part 3: Names and addresses of those persons whose entitlement to enjoy private easements or rights may be extinguished, suspended, or interfered with			
Land Plans sheet No.	Plot Ref	Description of Land	Names of all those entitled to enjoy easements or other private rights over land (including private rights of navigation over water) which it is proposed shall be extinguished, suspended, or interfered with	
			National Grid Electricity Transmission plc 1-3 The Strand London WC2N 5EH (in respect of rights granted by a Deed dated 12 January 2022)  Northern Powergrid Limited Lloyds Court 78 Grey Street Newcastle upon Tyne NE1 6AF (in respect of apparatus)	
			Optimus Wind Limited 5 Howick Place London SW1P 1WG (as Beneficiary of Unilateral Notices dated 30 October 2012 and 15 January 2015)	
7	7/2	Permanent acquisition of subsurface in approximately 4807 square metres of agricultural land and hedgerow (north of Keelby Road, Little London)	Cadent Gas Limited Pilot Way Ansty Park Ansty Coventry CV7 9JU (in respect of apparatus)	

Land Plot Re Plans sheet No.	f Description of Land	Names of all those entitled to enjoy easements or other private rights over land (including private rights of navigation over water) which it is proposed shall be extinguished, suspended, or interfered with
		National Gas Transmission plc National Grid House Warwick Technology Park Gallows Hill Warwick CV34 6DA (in respect of rights granted by a Deed dated 2 May 1969)  National Grid Electricity Transmission plc 1-3 The Strand London WC2N 5EH (in respect of rights granted by a Deed dated 12 January 2022)  Northern Powergrid Limited Lloyds Court 78 Grey Street Newcastle upon Tyne NE1 6AF (in respect of apparatus)  Optimus Wind Limited 5 Howick Place London SW1P 1WG (as Beneficiary of Unilateral Notices dated 30 October 2012 and 15 January 2015)

	Part 3: Names and addresses of those persons whose entitlement to enjoy private easements or rights may be extinguished, suspended, or interfered with			
Land Plans sheet No.	Plot Ref	Description of Land	Names of all those entitled to enjoy easements or other private rights over land (including private rights of navigation over water) which it is proposed shall be extinguished, suspended, or interfered with	
			Ørsted (UK) Limited 5 Howick Place London SW1P 1WG (in respect of apparatus)	
7	7/3	Permanent acquisition of subsurface in approximately 630 square metres of public road (Keelby Road) and verge (Little London)	BT Limited 1 Braham Street London E1 8EE (in respect of apparatus)  Northern Powergrid Limited Lloyds Court 78 Grey Street Newcastle upon Tyne NE1 6AF (in respect of apparatus)	
7	7/4	Permanent acquisition of subsurface in approximately 528 square metres of public road (Keelby Road) and verges (Little London)	BT Limited 1 Braham Street London E1 8EE (in respect of apparatus)  Northern Powergrid Limited Lloyds Court 78 Grey Street	



	Part 3: Names and addresses of those persons whose entitlement to enjoy private easements or rights may be extinguished, suspended, or interfered with				
Land Plans sheet No.	Plot Ref	Description of Land	Names of all those entitled to enjoy easements or other private rights over land (including private rights of navigation over water) which it is proposed shall be extinguished, suspended, or interfered with		
			Newcastle upon Tyne NE1 6AF (in respect of apparatus)  Ørsted (UK) Limited 5 Howick Place London SW1P 1WG (in respect of apparatus)		
7	7/5	Permanent acquisition of subsurface in approximately 466 square metres of agricultural land (south of Keelby Road, Little London)	National Grid Electricity Transmission plc 1-3 The Strand London WC2N 5EH (in respect of rights granted by a Deed dated 12 January 2022)  Ørsted (UK) Limited 5 Howick Place London SW1P 1WG (in respect of apparatus)		
7	7/6	Permanent acquisition of subsurface in approximately 8881 square metres of agricultural land (south of Keelby Road, Little London)	National Grid Electricity Transmission plc 1-3 The Strand London WC2N 5EH (in respect of rights granted by a Deed dated 12 January 2022)		

Land Plans sheet No.	Plot Ref	Description of Land	Names of all those entitled to enjoy easements or other private rights over land (including private rights of navigation over water) which it is proposed shall be extinguished, suspended, or interfered with
			Ørsted (UK) Limited 5 Howick Place London SW1P 1WG (in respect of apparatus)
7	7/7	Permanent acquisition of subsurface in approximately 41387 square metres of agricultural land, drain and hedgerow (south of Keelby Road, Little London)	National Grid Electricity Transmission plc 1-3 The Strand London WC2N 5EH (in respect of rights granted by a Deed dated 12 January 2022)  Northern Powergrid Limited Lloyds Court 78 Grey Street Newcastle upon Tyne NE1 6AF (in respect of apparatus)
7	7/8	Permanent acquisition of subsurface in approximately 10672 square metres of agricultural land, telecommunication apparatus and public footpath (No.26) (south of Keelby Road, Little London)	National Grid Electricity Transmission plc 1-3 The Strand London WC2N 5EH (in respect of apparatus)

Harbour Energy

I	Book of Referen	ce				
		Part 3: Names and addresses of those persons whose entitlement to enjoy private easements or rights may be extinguished, suspended, or interfered with				
	Land Plans sheet No.	Plot Ref	Description of Land	Names of all those entitled to enjoy easements or other private rights over land (including private rights of navigation over way which it is proposed shall be extinguished, suspended, or interwith		

Land Plans sheet No.	Plot Ref	Description of Land	Names of all those entitled to enjoy easements or other private rights over land (including private rights of navigation over water) which it is proposed shall be extinguished, suspended, or interfered with
7	7/9	Permanent acquisition of subsurface in approximately 394 square metres of drain (North Beck Drain), public footpath (No.26), footbridge and hedgerow (south east of Keelby Road, Little London)	National Grid Electricity Transmission plc 1-3 The Strand London WC2N 5EH (in respect of apparatus)
7	7/10	Permanent acquisition of subsurface in approximately 81717 square metres of agricultural land, drain (North Beck Drain), footbridge, public footpath (No.26) and hedgerow (west of Riby Road, A1173, Little London)	Crude Oil Terminals (Humber) Limited 7th Floor 200-202 Aldersgate Street London EC1A 4HD (trading as Phillips 66 Limited) (in respect of rights granted by a Deed dated 31 March 1969)  Lloyds Bank plc 25 Gresham Street London EC2V 7HN (as Mortgagee for Elaine Mary Burt, Mark Needham Burt and Jennifer Barbara Burt) (in respect of Grange Farm, Riby Road, Stallingborough, Grimsby, DN41 8BU)  National Grid Electricity Transmission plc 1-3 The Strand London WC2N 5EH (in respect of apparatus)

	Part 3: Names and addresses of those persons whose entitlement to enjoy private easements or rights may be extinguished, suspended, or interfered with				
Land Plans sheet No.	Plot Ref	Description of Land	Names of all those entitled to enjoy easements or other private rights over land (including private rights of navigation over water) which it is proposed shall be extinguished, suspended, or interfered with		
			Unknown (in respect of rights granted by a Conveyance dated 2 July 1964)		
8	8/1	Permanent acquisition of subsurface in approximately 5215 square metres of agricultural land and access track (north west of Riby Road, Stallingborough)	Crude Oil Terminals (Humber) Limited 7th Floor 200-202 Aldersgate Street London EC1A 4HD (trading as Phillips 66 Limited) (in respect of rights granted by a Deed dated 31 March 1969)  Lloyds Bank plc 25 Gresham Street London EC2V 7HN (as Mortgagee for Elaine Mary Burt, Mark Needham Burt and Jennifer Barbara Burt) (in respect of Grange Farm, Riby Road, Stallingborough, Grimsby, DN41 8BU)  National Grid Electricity Transmission plc 1-3 The Strand London WC2N 5EH (in respect of apparatus)		



Land Plans sheet No.	Plot Ref	Description of Land	Names of all those entitled to enjoy easements or other private rights over land (including private rights of navigation over water) which it is proposed shall be extinguished, suspended, or interfered with
			Unknown (in respect of rights granted by a Conveyance dated 2 July 1964)
8	8/2	Permanent acquisition of subsurface in approximately 43516 square metres of agricultural land, access track and hedgerow (northwest of Riby Road, A1173, Stallingborough)	Crude Oil Terminals (Humber) Limited 7th Floor 200-202 Aldersgate Street London EC1A 4HD (trading as Phillips 66 Limited) (in respect of rights granted by a Deed dated 31 March 1969)  Lloyds Bank plc 25 Gresham Street London EC2V 7HN (as Mortgagee for Elaine Mary Burt, Mark Needham Burt and Jennifer Barbara Burt) (in respect of Grange Farm, Riby Road, Stallingborough, Grimsby, DN41 8BU)  National Grid Electricity Transmission plc 1-3 The Strand London WC2N 5EH (in respect of apparatus)



	l, or interfer		nt to enjoy private easements or rights may be extinguished,
Land Plans sheet No.	Plot Ref	Description of Land	Names of all those entitled to enjoy easements or other private rights over land (including private rights of navigation over water) which it is proposed shall be extinguished, suspended, or interfered with
			Unknown (in respect of rights granted by a Conveyance dated 2 July 1964)
8	8/4	Permanent acquisition of subsurface in approximately 1004 square metres of agricultural land and drain (east of Riby Road, Riby, Grimsby)	Handelsbanken plc 3 Thomas Moore Square London E1W 1WY (as Mortgagee for J G Fisher Limited) (in respect of land on the east side of Riby Road, Riby, Grimsby) Unknown (in respect of rights reserved in a Transfer dated 18 December 2015)
8	8/5	Permanent acquisition of subsurface in approximately 8651 square metres of agricultural land and hedgerow (south of Riby Road, A1173, Stallingborough)	Crude Oil Terminals (Humber) Limited 7th Floor 200-202 Aldersgate Street London EC1A 4HD (in respect of rights granted by a Deed dated 6 December 1968)  Lloyds Bank plc 25 Gresham Street London EC2V 7HN (as Mortgagee for Elaine Mary Burt, Mark Needham Burt and Jennifer Barbara Burt)



	Part 3: Names and addresses of those persons whose entitlement to enjoy private easements or rights may be extinguished, suspended, or interfered with				
Land Plans sheet No.	Plot Ref	Description of Land	Names of all those entitled to enjoy easements or other private rights over land (including private rights of navigation over water) which it is proposed shall be extinguished, suspended, or interfered with		
			(in respect of Grange Farm, Riby Road, Stallingborough, Grimsby (DN41 8BU))  Optimus Wind Limited 5 Howick Place London SW1P 1WG (as Beneficiary of a Unilateral Notice dated 5 November 2012)		
8	8/6	Permanent acquisition of subsurface in approximately 194 square metres of agricultural land and hedgerow (south of Riby Road, A1173, Stallingborough)	Crude Oil Terminals (Humber) Limited 7th Floor 200-202 Aldersgate Street London EC1A 4HD (in respect of rights granted by a Deed dated 6 December 1968)  Lloyds Bank plc 25 Gresham Street London EC2V 7HN (as Mortgagee for Elaine Mary Burt, Mark Needham Burt and Jennifer Barbara Burt) (in respect of Grange Farm, Riby Road, Stallingborough, Grimsby (DN41 8BU))  Optimus Wind Limited 5 Howick Place London SW1P 1WG		



	nes and add		nt to enjoy private easements or rights may be extinguished,
Land Plans sheet No.	Plot Ref	Description of Land	Names of all those entitled to enjoy easements or other private rights over land (including private rights of navigation over water) which it is proposed shall be extinguished, suspended, or interfered with
			(as Beneficiary of a Unilateral Notice dated 5 November 2012)
8	8/7	Permanent acquisition of subsurface in approximately 292 square metres of agricultural land, drain and hedgerow (south of Riby Road, A1173, Stallingborough)	Handelsbanken plc 3 Thomas Moore Square London E1W 1WY (as Mortgagee for J G Fisher Limited) (in respect of land on the east side of Riby Road, Riby, Grimsby)  Unknown (in respect of rights reserved in a Transfer dated 18 December 2015)
8	8/8	Permanent acquisition of subsurface in approximately 34555 square metres of agricultural land, hedgerow and drain (south of Riby Road, A1173, Stallingborough)	Handelsbanken plc 3 Thomas Moore Square London E1W 1WY (as Mortgagee for J G Fisher Limited) (in respect of land on the east side of Riby Road, Riby, Grimsby)  Unknown (in respect of rights reserved in a Transfer dated 18 December 2015)
8	8/11	Permanent acquisition of subsurface in approximately 32218 square metres of agricultural land and hedgerow (south of Wells Road, Stallingborough)	Aura Power Solar UK 5 Ltd 30 Queen Square Penthouse Office Bristol

	Part 3: Names and addresses of those persons whose entitlement to enjoy private easements or rights may be extinguished, suspended, or interfered with			
Land Plans sheet No.	Plot Ref	Description of Land	Names of all those entitled to enjoy easements or other private rights over land (including private rights of navigation over water) which it is proposed shall be extinguished, suspended, or interfered with	
			BS1 4ND (as Beneficiary of an Option Agreement dated 30 September 2020)	
			Lloyds Bank plc 25 Gresham Street London EC2V 7HN (as Mortgagee for Aylesby Manor Farms Limited) (in respect of land on the south east side of Wells Road, Riby, Grimsby)  Peter Vergette Limited Regent's Court Princess Street Hull HU2 8BA (in respect of rights reserved by a Transfer dated 18 December 2015)	
9	9/1	Temporary possession and use of approximately 350 square metres of access splay, lay-by and verge (north of Barton Street, A18, Aylesby)	BT Limited 1 Braham Street London E1 8EE (in respect of apparatus)  Northern Powergrid Limited Lloyds Court 78 Grey Street Newcastle upon Tyne NE1 6AF	

	Part 3: Names and addresses of those persons whose entitlement to enjoy private easements or rights may be extinguished, suspended, or interfered with				
Land Plans sheet No.	Plot Ref	Description of Land	Names of all those entitled to enjoy easements or other private rights over land (including private rights of navigation over water) which it is proposed shall be extinguished, suspended, or interfered with		
			(in respect of apparatus)		
9	9/2	Permanent acquisition of subsurface in approximately 5601 square metres of agricultural land (north of Barton Street, A18, Stallingborough)	Aura Power Solar UK 5 Ltd 30 Queen Square Penthouse Office Bristol BS1 4ND (as Beneficiary of an Option Agreement dated 30 September 2020)  Lloyds Bank plc 25 Gresham Street London EC2V 7HN (as Mortgagee for Aylesby Manor Farms Limited) (in respect of land on the south east side of Wells Road, Riby, Grimsby)  Peter Vergette Limited Regent's Court Princess Street Hull HU2 8BA (in respect of rights reserved by a Transfer dated 18 December 2015)		
9	9/4	Permanent acquisition of subsurface in approximately 22390 square metres of agricultural land and hedgerow (south of Barton Street, A18, Aylesby)	Aura Power Solar UK 5 Ltd 30 Queen Square Penthouse Office Bristol		

Harbour Energy

## Part 3: Names and addresses of those persons whose entitlement to enjoy private easements or rights may be extinguished. suspended, or interfered with Land **Plot Ref Description of Land** Names of all those entitled to enjoy easements or other private rights over land (including private rights of navigation over water) **Plans** which it is proposed shall be extinguished, suspended, or interfered sheet No. with BS1 4ND (as Beneficiary of an Option Agreement dated 30 September 2020) Unknown (in respect of rights granted by a Deed dated 1 September 1990) Unknown (in respect of rights granted by a Deed dated 1 June 1987) Unknown (in respect of rights reserved in a Deed dated 1 September 1990) BT Limited 9 9/5 Permanent acquisition of subsurface in approximately 142 square metres of 1 Braham Street public road (Barton Street, A18) London E1 8EE hedegrow and verge (Aylesby) (in respect of apparatus) BT Limited 9/7 Permanent acquisition of subsurface in 9 approximately 29 square metres of lay-by 1 Braham Street and verge (north of Barton Street, A18, London **E1 8EE** Aylesby) (in respect of apparatus) Northern Powergrid Limited Lloyds Court 78 Grey Street

	Part 3: Names and addresses of those persons whose entitlement to enjoy private easements or rights may be extinguished, suspended, or interfered with			
Land Plans sheet No.	Plot Ref	Description of Land	Names of all those entitled to enjoy easements or other private rights over land (including private rights of navigation over water) which it is proposed shall be extinguished, suspended, or interfered with	
			Newcastle upon Tyne NE1 6AF (in respect of apparatus)	
9	9/8	Permanent acquisition of subsurface in approximately 86 square metres of lay-by and verge (north of Barton Street, A18, Aylesby)	BT Limited 1 Braham Street London E1 8EE (in respect of apparatus)  Northern Powergrid Limited Lloyds Court 78 Grey Street Newcastle upon Tyne NE1 6AF (in respect of apparatus)	
9	9/9	Permanent acquisition of subsurface in approximately 3670 square metres of public road (Barton Street, A18) and verge (Aylesby)	BT Limited 1 Braham Street London E1 8EE (in respect of apparatus)	
9	9/10	Permanent acquisition of subsurface in approximately 1532 square metres of lay-	Northern Powergrid Limited Lloyds Court 78 Grey Street	



	Part 3: Names and addresses of those persons whose entitlement to enjoy private easements or rights may be extinguished, suspended, or interfered with			
Land Plans sheet No.	Plot Ref	Description of Land	Names of all those entitled to enjoy easements or other private rights over land (including private rights of navigation over water) which it is proposed shall be extinguished, suspended, or interfered with	
		by and verge (north of Barton Street, A18, Aylesby)	Newcastle upon Tyne NE1 6AF (in respect of apparatus)	
9	9/11	Permanent acquisition of subsurface in approximately 97524 square metres of agricultural land, copse, hedgerows and drain (north of Barton Street, A18, Aylesby)	Aura Power Solar UK 5 Ltd 30 Queen Square Penthouse Office Bristol BS1 4ND (as Beneficiary of an Option Agreement dated 30 September 2020)  Lloyds Bank plc 25 Gresham Street London EC2V 7HN (as Mortgagee for Aylesby Manor Farms Limited) (in respect of land on the south east side of Wells Road, Riby, Grimsby)  Peter Vergette Limited Regent's Court Princess Street Hull HU2 8BA (in respect of rights reserved by a Transfer dated 18 December 2015)	
9	9/12	Permanent acquisition of subsurface in approximately 16060 square metres of	Aura Power Solar UK 5 Ltd 30 Queen Square	



	Part 3: Names and addresses of those persons whose entitlement to enjoy private easements or rights may be extinguished, suspended, or interfered with			
Land Plans sheet No.	Plot Ref	Description of Land	Names of all those entitled to enjoy easements or other private rights over land (including private rights of navigation over water) which it is proposed shall be extinguished, suspended, or interfered with	
		agricultural land, public footpath (No.116) and hedgerow (north of Barton Street, A18, Aylesby)	Penthouse Office Bristol BS1 4ND (as Beneficiary of an Option Agreement dated 30 September 2020)  Diamond Transmission Partners Hornsea One Limited Mid City Place 71 High Holborn London WC1V 6BA (as Beneficiary of an Option Agreement dated 30 October 2012)  Optimus Wind Limited 5 Howick Place London SW1P 1WG (as Beneficiary of a Unilateral Notice dated 30 October 2012)  Unknown (in respect of rights granted by a Deed dated 1 June 1987)  Unknown (in respect of rights reserved in a Deed dated 1 September 1990)	
9	9/13	Temporary possession and use of approximately 977 square metres of layby and grass verge (north of Barton Street, A18, Aylesby)	BT Limited 1 Braham Street London E1 8EE	



Land Plans sheet No.	Plot Ref	Description of Land	Names of all those entitled to enjoy easements or other private rights over land (including private rights of navigation over water) which it is proposed shall be extinguished, suspended, or interfered with
			(in respect of apparatus)  Northern Powergrid Limited Lloyds Court 78 Grey Street Newcastle upon Tyne NE1 6AF (in respect of apparatus)
10	10/1	Permanent acquisition of subsurface in approximately 3166 square metres of agricultural land (west of Barton Street, A18, Aylesby)	Aura Power Solar UK 5 Ltd 30 Queen Square Penthouse Office Bristol BS1 4ND (as Beneficiary of an Option Agreement dated 30 September 2020)  Unknown (in respect of rights granted by a Deed dated 1 September 1990)  Unknown (in respect of rights granted by a Deed dated 1 June 1987)  Unknown (in respect of rights reserved in a Deed dated 1 September 1990)
10	10/2	Permanent acquisition of subsurface in approximately 26486 square metres of	Aura Power Solar UK 5 Ltd 30 Queen Square



	Part 3: Names and addresses of those persons whose entitlement to enjoy private easements or rights may be extinguished, suspended, or interfered with				
Land Plans sheet No.	Plot Ref	Description of Land	Names of all those entitled to enjoy easements or other private rights over land (including private rights of navigation over water) which it is proposed shall be extinguished, suspended, or interfered with		
		agricultural land (west of Barton Street, A18, Aylesby)	Penthouse Office Bristol BS1 4ND (as Beneficiary of an Option Agreement dated 30 September 2020)  Unknown (in respect of rights granted by a Deed dated 1 September 1990)  Unknown (in respect of rights granted by a Deed dated 1 June 1987)  Unknown (in respect of rights granted by a Deed dated 1 September 1990)		
10	10/3	Permanent acquisition of subsurface in approximately 9735 square metres of agricultural land and hedgerow (west of Barton Street, A18, Aylesby)	Aura Power Solar UK 5 Ltd 30 Queen Square Penthouse Office Bristol BS1 4ND (as Beneficiary of an Option Agreement dated 30 September 2020) Unknown (in respect of rights granted by a Deed dated 1 September 1990) Unknown (in respect of rights granted by a Deed dated 1 June 1987)		



	nes and add I, or interfer		ent to enjoy private easements or rights may be extinguished,
Land Plans sheet No.	Plot Ref	Description of Land	Names of all those entitled to enjoy easements or other private rights over land (including private rights of navigation over water) which it is proposed shall be extinguished, suspended, or interfered with
			Unknown (in respect of rights reserved in a Deed dated 1 September 1990)
10	10/4	Permanent acquisition of subsurface in approximately 852 square metres of public road (Washingdales Lane) and verge (Aylesby)	Aura Power Solar UK 5 Ltd 30 Queen Square Penthouse Office Bristol BS1 4ND (as Beneficiary of an Option Agreement dated 30 September 2020)  Unknown (in respect of rights granted by a Deed dated 1 June 1987)  Unknown (in respect of rights granted by a Deed dated 1 September 1990)  Unknown (in respect of rights reserved in a Deed dated 1 September 1990)
10	10/5	Permanent acquisition of approximately 393 square metres of public road (Washingdales Lane), verge and hedgerow (Aylesby)	Aura Power Solar UK 5 Ltd 30 Queen Square Penthouse Office Bristol BS1 4ND (as Beneficiary of an Option Agreement dated 30 September 2020)



	mes and add d, or interfere		nt to enjoy private easements or rights may be extinguished,		
Land Plans sheet No.	Plot Ref	Description of Land	Names of all those entitled to enjoy easements or other private rights over land (including private rights of navigation over water) which it is proposed shall be extinguished, suspended, or interfered with		
			BT Limited 1 Braham Street London E1 8EE (in respect of apparatus)  Northern Powergrid Limited Lloyds Court 78 Grey Street Newcastle upon Tyne NE1 6AF (in respect of apparatus)  Unknown (in respect of rights granted by a Deed dated 1 June 1987)  Unknown (in respect of rights granted by a Deed dated 1 September 1990)  Unknown (in respect of rights reserved in a Deed dated 1 September 1990)		
10	10/8	Permanent rights and temporary use of approximately 3869 square metres of public road (Washingdales Lane) and verges (Aylesby)	Aura Power Solar UK 5 Ltd 30 Queen Square Penthouse Office Bristol BS1 4ND (as Beneficiary of an Option Agreement dated 30 September 2020)		

	Part 3: Names and addresses of those persons whose entitlement to enjoy private easements or rights may be extinguished, suspended, or interfered with			
Land Plans sheet No.	Plot Ref	Description of Land	Names of all those entitled to enjoy easements or other private rights over land (including private rights of navigation over water) which it is proposed shall be extinguished, suspended, or interfered with	
			BT Limited 1 Braham Street London E1 8EE (in respect of apparatus)  Northern Powergrid Limited Lloyds Court 78 Grey Street Newcastle upon Tyne NE1 6AF (in respect of apparatus)  Unknown (in respect of rights granted by a Deed dated 1 June 1987)  Unknown (in respect of rights granted by a Deed dated 1 September 1990)  Unknown (in respect of rights reserved in a Deed dated 1 September 1990)	
10	10/9	Permanent rights and temporary use of approximately 128 square metres of public road (Washingdales Lane) and verges (Aylesby)	BT Limited 1 Braham Street London E1 8EE (in respect of apparatus)	

Land Plans sheet No.	Plot Ref	Description of Land	Names of all those entitled to enjoy easements or other private rights over land (including private rights of navigation over water) which it is proposed shall be extinguished, suspended, or interfered with
			Northern Powergrid Limited Lloyds Court 78 Grey Street Newcastle upon Tyne NE1 6AF (in respect of apparatus)
10	10/10	Permanent acquisition of subsurface in approximately 19729 square metres of agricultural land, public bridleway (No.130) and drain (west of Barton Street, A18, Aylesby)	Aylesby Manor Farms Limited Manor Farm Grimsby DN37 7AW (in respect of rights granted in a Deed dated 26 October 2018)  CityFibre Limited 15 Bedford Street London WC2E 9HE (in respect of apparatus)  Heyhill Land Limited 1-3 High Street Dunmow Essex CM6 1UU (as Beneficiary of an Option Agreement dated 13 January 2017)

Land Plans sheet No.	Plot Ref	Description of Land	Names of all those entitled to enjoy easements or other private rights over land (including private rights of navigation over water) which it is proposed shall be extinguished, suspended, or interfered with
			Lloyds Bank plc 25 Gresham Street London EC2V 7HN (as Mortgagee for John Ellerker Spilman) (in respect of land at Aylesby, Grimsby)  Unknown (in respect of rights reserved in a Deed dated 25 April 1963)  Unknown (in respect of rights reserved in a Deed dated 12 June 1963)
10	10/11	Permanent acquisition of subsurface in approximately 937 square metres of agricultural land and hedgerow (west of Barton Street, A18, Aylesby)	The Agricultural Mortgage Corporation plc Keens House Anton Mill Road Andover Hampshire SP10 2NQ (as Mortgagee for Roger Clayton, Jane Elizabeth Clayton and Robert Edward Clayton) (in regards of land on the East and West side of Barton Street, Laceby, Grimsby)

	Part 3: Names and addresses of those persons whose entitlement to enjoy private easements or rights may be extinguished, suspended, or interfered with			
Land Plans sheet No.	Plot Ref	Description of Land	Names of all those entitled to enjoy easements or other private rights over land (including private rights of navigation over water) which it is proposed shall be extinguished, suspended, or interfered with	
10	10/16	Permanent rights and temporary use of approximately 77 square metres of public road (Barton Street, A18) and verge (Aylesby)	BT Limited 1 Braham Street London E1 8EE (in respect of apparatus)	
11	11/2	Permanent acquisition of subsurface in approximately 34871 square metres of agricultural land, public footpath (No.119), hedgerow and drain (north of A46, Irby Upon Humber)	CityFibre Limited 15 Bedford Street London WC2E 9HE (in respect of apparatus)	
11	11/3	Permanent acquisition of subsurface in approximately 15585 square metres of agricultural land, drain and hedgerow (north of A46, Irby Upon Humber)	National Gas Transmission plc National Grid House Warwick Technology Park Gallows Hill Warwick CV34 6DA (in respect of rights granted by a Deed dated 23 February 1956)  The Agricultural Mortgage Corporation plc Keens House Anton Mill Road Andover Hampshire SP10 2NQ (as Mortgagee for Hugh Christopher Bourn) (in respect of Dales Farm and Walk Farm, Irby)	

Land Plans sheet No.	Plot Ref	Description of Land	Names of all those entitled to enjoy easements or other private rights over land (including private rights of navigation over water) which it is proposed shall be extinguished, suspended, or interfered with
			Unknown (in respect of rights reserved by a Conveyance dated 17 March 1995)  Unknown (in respect of rights granted by a Deed dated 13 March 2006)
11	11/4	Permanent acquisition of subsurface in approximately 9985 square metres of agricultural land (north of A46, Irby Upon Humber)	The Agricultural Mortgage Corporation plc Keens House Anton Mill Road Andover Hampshire SP10 2NQ (as Mortgagee for Hugh Christopher Bourn) (in respect of Dales Farm and Walk Farm, Irby)  Unknown (in respect of rights granted by a Deed dated 13 March 2006)  Unknown (in respect of rights reserved by a Conveyance dated 17 March 1995)
11	11/6	Permanent acquisition of subsurface in approximately 2557 square metres of public road (A46), verge and hedgerow (Irby Upon Humber)	BT Limited 1 Braham Street London E1 8EE (in respect of apparatus)

	Part 3: Names and addresses of those persons whose entitlement to enjoy private easements or rights may be extinguished, suspended, or interfered with			
Land Plans sheet No.	Plot Ref	Description of Land	Names of all those entitled to enjoy easements or other private rights over land (including private rights of navigation over water) which it is proposed shall be extinguished, suspended, or interfered with	
11	11/8	Permanent acquisition of subsurface in approximately 156 square metres of verge and hedgerow (south of Old Main Road, Irby Upon Humber)	BT Limited 1 Braham Street London E1 8EE (in respect of apparatus)	
11	11/9	Permanent acquisition of subsurface in approximately 1443 square metres of public road (Old Main Road) and verge (Irby Upon Humber)	BT Limited 1 Braham Street London E1 8EE (in respect of apparatus)	
11	11/10	Temporary possession and use of approximately 205 square metres of agricultural land (north of A46, Irby Upon Humber)	National Gas Transmission plc National Grid House Warwick Technology Park Gallows Hill Warwick CV34 6DA (in respect of rights granted by a Deed dated 23 February 1956)  The Agricultural Mortgage Corporation plc Keens House Anton Mill Road Andover Hampshire SP10 2NQ (as Mortgagee for Hugh Christopher Bourn) (in respect of Dales Farm and Walk Farm, Irby)	



	Part 3: Names and addresses of those persons whose entitlement to enjoy private easements or rights may be extinguished, suspended, or interfered with				
Land Plans sheet No.	Plot Ref	Description of Land	Names of all those entitled to enjoy easements or other private rights over land (including private rights of navigation over water) which it is proposed shall be extinguished, suspended, or interfered with		
			Unknown (in respect of rights reserved by a Conveyance dated 17 March 1995)  Unknown (in respect of rights granted by a Deed dated 13 March 2006)		
11	11/11	Permanent acquisition of subsurface in approximately 9820 square metres of agricultural land, verge and hedgerow (south of Old Main Road, Irby Upon Humber)	Natural England 2nd Floor Ceres House 2 Searby Road Lincoln Lincolnshire LN2 4DW (in respect of AONB)  Unknown (in respect of rights contained in a Conveyance dated 30 November 1957)  Unknown (in respect of rights reserved by a Transfer dated 27 October 2011)		
11	11/13	Permanent acquisition of subsurface in approximately 110518 square metres of agricultural land, public bridleway (No.161a), private road and hedgerow	Cadent Gas Limited Pilot Way Ansty Park Ansty Coventry		

	Part 3: Names and addresses of those persons whose entitlement to enjoy private easements or rights may be extinguished, suspended, or interfered with			
Land Plans sheet No.	Plot Ref	Description of Land	Names of all those entitled to enjoy easements or other private rights over land (including private rights of navigation over water) which it is proposed shall be extinguished, suspended, or interfered with	
		(south of Old Main Road, Irby Upon Humber)	CV7 9JU (in respect of apparatus)  Natural England 2nd Floor Ceres House 2 Searby Road Lincoln Lincolnshire LN2 4DW (in respect of AONB)  Uniper UK Gas Limited Compton House 2300 The Crescent Birmingham Business Park Birmingham B37 7YE (in respect of rights contained in a Deed dated 23 February 1956)  Unknown (in respect of rights contained in a Conveyance dated 30 November 1957)  Unknown (in respect of rights reserved by a Transfer dated 27 October 2011)	



	Part 3: Names and addresses of those persons whose entitlement to enjoy private easements or rights may be extinguished, suspended, or interfered with				
Land Plans sheet No.	Plot Ref	Description of Land	Names of all those entitled to enjoy easements or other private rights over land (including private rights of navigation over water) which it is proposed shall be extinguished, suspended, or interfered with		
12	12/1	Permanent acquisition of subsurface in approximately 9095 square metres of agricultural land (west of Barton Street, A18, Irby Upon Humber)	Natural England 2nd Floor Ceres House 2 Searby Road Lincoln Lincolnshire LN2 4DW (in respect of AONB)  Northern Powergrid Limited Lloyds Court 78 Grey Street Newcastle upon Tyne NE1 6AF (in respect of apparatus)  Unknown (in respect of rights contained in a Conveyance dated 30 November 1957)		
12	12/2	Permanent acquisition of subsurface in approximately 72389 square metres of agricultural land, hedgerow, public footpath (No.124) and drain (west of Barton Street, A18, Irby Upon Humber)	Natural England 2nd Floor Ceres House 2 Searby Road Lincoln Lincolnshire LN2 4DW (in respect of AONB)		



Land Plans sheet No.	Plot Ref	Description of Land	Names of all those entitled to enjoy easements or other private rights over land (including private rights of navigation over water) which it is proposed shall be extinguished, suspended, or interfered with
			Unknown (in respect of rights contained in a Conveyance dated 30 November 1957  Unknown (in respect of rights reserved by a Transfer dated 27 October 2011)
12	12/3	Permanent acquisition of subsurface in approximately 32050 square metres of agricultural land, hedgerow and drain (west of Barton Street, A18, Irby Upon Humber)	Clydesdale Bank plc 30 St Vincent Place Glasgow G1 2HL (as Mortgagee for Hugh Christopher Bourn) (in respect of land at Dales Farm and Walk Farm, Irby)  Gareth James Wilson Dales Farm Irby Upon Humber DN37 7LA (in respect of rights granted by a Deed dated 29 March 2010)  Natural England 2nd Floor Ceres House 2 Searby Road Lincoln Lincolnshire LN2 4DW (in respect of AONB)



Part 3: Names and addresses of those persons whose entitlement to enjoy private easements or rights may be extinguished, suspended, or interfered with				
Plot Ref	Description of Land	Names of all those entitled to enjoy easements or other private rights over land (including private rights of navigation over water) which it is proposed shall be extinguished, suspended, or interfered with		
		Unknown (in respect of rights reserved by a Conveyance dated 30 November 1957)  Unknown (in respect of rights reserved by a Conveyance dated 17 March 1995)		
		Unknown (in respect of rights granted by a Deed dated 13 March 2006)		
12/5	Permanent acquisition of subsurface in approximately 12164 square metres of agricultural land and verge (east of Barton Street, A18, Barnoldby Le Beck)	Unknown (in respect of rights contained in a Conveyance dated 30 November 1957)		
12/7	Permanent acquisition of subsurface in approximately 18921 square metres of agricultural land, drain (Laceby Beck) and verge (east of Barton Street, A18, Barnoldby Le Beck)	CityFibre Limited 15 Bedford Street London WC2E 9HE (in respect of apparatus)  Clydesdale Bank plc 30 St Vincent Place Glasgow G1 2HL (as Mortgagee for Hugh Christopher Bourn)		
	Plot Ref	Plot Ref  Description of Land  12/5  Permanent acquisition of subsurface in approximately 12164 square metres of agricultural land and verge (east of Barton Street, A18, Barnoldby Le Beck)  12/7  Permanent acquisition of subsurface in approximately 18921 square metres of agricultural land, drain (Laceby Beck) and verge (east of Barton Street, A18,		



	nes and add		nt to enjoy private easements or rights may be extinguished,
Land Plans sheet No.	Plot Ref	Description of Land	Names of all those entitled to enjoy easements or other private rights over land (including private rights of navigation over water) which it is proposed shall be extinguished, suspended, or interfered with
			M J Wilson Group Limited Charlton Street Grimsby DN31 1SQ (in respect of rights reserved by a Transfer dated 14 March 2006)  Unknown (in respect of rights reserved by a Conveyance dated 24 August 1981)  Unknown (in respect of rights reserved by a Conveyance dated 16 May 1985)  Unknown (in respect of rights reserved by a Transfer 29 June 1995)  Unknown (in respect of rights reserved by a Conveyance dated 29 August 1996)
12	12/8	Temporary possession and use of approximately 27775 square metres of agricultural land and hedgerow (east of Barton Street, A18, Barnoldby Le Beck)	Unknown (in respect of rights granted by a Deed dated 20 September 1641)
12	12/9	Permanent acquisition of subsurface in approximately 48393 square metres of agricultural land, drain and access track (east of Barton Street, A18, Barnoldby Le Beck)	Northern Powergrid Limited Lloyds Court 78 Grey Street Newcastle upon Tyne NE1 6AF

Land Plans sheet No.	Plot Ref	Description of Land	Names of all those entitled to enjoy easements or other private rights over land (including private rights of navigation over water) which it is proposed shall be extinguished, suspended, or interfered with
			(in respect of apparatus)  Unknown (in respect of rights granted by a Deed dated 20 September 1641)
13	13/2	Temporary possession and use of approximately 1162 square metres of access track, hedgerow, drain and verge (east of Barton Street, A18, Barnoldby Le Beck)	Unknown (in respect of rights granted by a Deed dated 20 September 1641)
13	13/3	Temporary possession and use of approximately 76 square metres of agricultural land, access track, hedgerow and verge (east of Barton Street, A18, Barnoldby Le Beck)	Unknown (in respect of rights granted by a Deed dated 20 September 1641)
13	13/4	Permanent acquisition of subsurface in approximately 6856 square metres of agricultural land and access track (east of Barton Street, A18, Barnoldby Le Beck)	Northern Powergrid Limited Lloyds Court 78 Grey Street Newcastle upon Tyne NE1 6AF (in respect of apparatus) Unknown (in respect of rights granted by a Deed dated 20 September 1641)

Land Plans sheet No.	Plot Ref	Description of Land	Names of all those entitled to enjoy easements or other private rights over land (including private rights of navigation over water) which it is proposed shall be extinguished, suspended, or interfered with
13	13/5	Permanent acquisition of subsurface in approximately 93970 square metres of agricultural land and hedgerow (east of Barton Street, A18, Barnoldby Le Beck)	Northern Powergrid Limited Lloyds Court 78 Grey Street Newcastle upon Tyne NE1 6AF (in respect of apparatus)  Unknown (in respect of rights granted by a Deed dated 20 September 1641)
13	13/7	Permanent acquisition of subsurface in approximately 9948 square metres of agricultural land, hedgerow and telecommunications apparatus (north east of Barton Street, A18, Barnoldby Le Beck)	Northern Powergrid Limited Lloyds Court 78 Grey Street Newcastle upon Tyne NE1 6AF (in respect of apparatus)  Unknown (in respect of rights granted by a Deed dated 20 September 1641)
13	13/8	Permanent acquisition of subsurface in approximately 2098 square metres of public road (Beelsby Road) and verges (Barnoldby Le Beck)	BT Limited 1 Braham Street London E1 8EE (in respect of apparatus)



suspended, or interfered with				
Land Plans sheet No.	Plot Ref	Description of Land	Names of all those entitled to enjoy easements or other private rights over land (including private rights of navigation over water) which it is proposed shall be extinguished, suspended, or interfered with	
			Northern Powergrid Limited Lloyds Court 78 Grey Street Newcastle upon Tyne NE1 6AF (in respect of apparatus)	
13	13/9	Permanent acquisition of subsurface in approximately 30596 square metres of agricultural land, public footpath (No.94) and hedgerow (north east of Barton Street, A18, Barnoldby Le Beck)	BT Limited 1 Braham Street London E1 8EE (in respect of apparatus)  Cherry Tree Land Investments LLP Badger Hills Main Road Beelby Grimsby DN37 0TN (in respect of rights reserved by a Transfer dated 20 January 2009)  Northern Powergrid (Yorkshire) Plc Lloyds Court 78 Grey Street Newcastle upon Tyne NE1 6AF (in respect of an Agreement dated 25 May 1948)	

Land Plans sheet No.	Plot Ref	Description of Land	Names of all those entitled to enjoy easements or other private rights over land (including private rights of navigation over water) which it is proposed shall be extinguished, suspended, or interfered with
			Northern Powergrid Limited Lloyds Court 78 Grey Street Newcastle upon Tyne NE1 6AF (in respect of apparatus)
13	13/10	Permanent acquisition of subsurface in approximately 14397 square metres of agricultural land, access track, public footpath (No.94) and hedgerows (north east of Barton Street, A18, Barnoldby Le Beck)	Northern Powergrid Limited Lloyds Court 78 Grey Street Newcastle upon Tyne NE1 6AF (in respect of apparatus) Unknown (in respect of rights granted by a Transfer dated 3 April 1997)
13	13/11	Permanent acquisition of subsurface in approximately 12020 square metres of agricultural land and drain (east of Barton Street, A18, Barnoldby Le Beck)	CityFibre Limited 15 Bedford Street London WC2E 9HE (in respect of apparatus)
14	14/3	Temporary possession and use of approximately 70 square metres of watercourse (Waithe Beck, Brigsley)	CityFibre Limited 15 Bedford Street London WC2E 9HE



	nes and add I, or interfer		nt to enjoy private easements or rights may be extinguished,		
Land Plans sheet No.	Plot Ref	Description of Land	Names of all those entitled to enjoy easements or other private rights over land (including private rights of navigation over water) which it is proposed shall be extinguished, suspended, or interfered with		
			(in respect of apparatus)		
14	14/5	Temporary possession and use of approximately 2350 square metres of agricultural land, hedgerow and drain (east of Barton Street, A18, Brigsley)	Barclays Security Trustee Limited 1 Churchill Place London E14 5HP (as Mortgagee for Arthur Walter Robinson, Ian Robinson and Susan Margaret Preston) (in respect of Moorhouse Farm, Brigsley Road, Ashby-cum-Fenby, DN37 0QN)  Unknown (in respect of rights reserved by a Conveyance dated 29 September 1978)		
14	14/6	Permanent acquisition of subsurface in approximately 443 square metres of watercourse (Waithe Beck, Brigsley)	CityFibre Limited 15 Bedford Street London WC2E 9HE (in respect of apparatus)		
14	14/7	Permanent acquisition of subsurface in approximately 47078 square metres of agricultural land and hedgerow (east of Barton Street, A18, Brigsley)	Barclays Security Trustee Limited 1 Churchill Place London E14 5HP (as Mortgagee for Arthur Walter Robinson, Ian Robinson and Susan Margaret Preston)		

	Part 3: Names and addresses of those persons whose entitlement to enjoy private easements or rights may be extinguished, suspended, or interfered with				
Land Plans sheet No.	Plot Ref	Description of Land	Names of all those entitled to enjoy easements or other private rights over land (including private rights of navigation over water) which it is proposed shall be extinguished, suspended, or interfered with		
			(in respect of Moorhouse Farm, Brigsley Road, Ashby-cum-Fenby, DN37 0QN)  CityFibre Limited 15 Bedford Street London WC2E 9HE (in respect of apparatus)  Unknown (in respect of rights reserved by a Conveyance dated 29 September 1978)		
14	14/8	Permanent acquisition of subsurface in approximately 10624 square metres of agricultural land and hedgerow (east of Barton Street, A18, Brigsley)	Barclays Bank plc Residential Mortgages Barclays UK Mortgage Services POBOX 8575 Leicester LE18 9AW (as Mortgagee for Arthur Walter Robinson, Ian Robinson and Susan Margaret Preston) (in respect of land at the back of Chestnut Farm, Brigsley Road, Ashby cum Fenby)		

Land Plans sheet No.	Plot Ref	Description of Land	Names of all those entitled to enjoy easements or other private rights over land (including private rights of navigation over water) which it is proposed shall be extinguished, suspended, or interfered with
15	15/1	Permanent acquisition of subsurface in approximately 7874 square metres of agricultural land (north of Ashby Hill, B1203, Brigsley)	Barclays Bank plc Residential Mortgages Barclays UK Mortgage Services POBOX 8575 Leicester LE18 9AW (as Mortgagee for Arthur Walter Robinson, Ian Robinson and Susan Margaret Preston) (in respect of land at the back of Chestnut Farm, Brigsley Road, Ashby cum Fenby)
15	15/2	Permanent acquisition of subsurface in approximately 20723 square metres of agricultural land and hedgerow (north of Ashby Hill, B1203, Brigsley)	Barclays Bank plc Residential Mortgages Barclays UK Mortgage Services POBOX 8575 Leicester LE18 9AW (as Mortgagee for Arthur Walter Robinson, Ian Robinson and Susan Margaret Preston) (in respect of land at the back of Chestnut Farm, Brigsley Road, Ashby cum Fenby)
15	15/3	Permanent acquisition of subsurface in approximately 15340 square metres of	Unknown (in respect of rights reserved by a Transfer dated 19 December 2001)



	nes and add I, or interfer		nt to enjoy private easements or rights may be extinguished,
Land Plans sheet No.	Plot Ref	Description of Land	Names of all those entitled to enjoy easements or other private rights over land (including private rights of navigation over water) which it is proposed shall be extinguished, suspended, or interfered with
		agricultural land and hedgerows (north east of Ashby Hill, B1203, Brigsley)	Unknown (in respect of rights reserved by a Conveyance of dated 29 September 1978)
15	15/4	Permanent acquisition of subsurface in approximately 1364 square metres of public road (Waltham Road, B1203) and verges (Brigsley)	BT Limited 1 Braham Street London E1 8EE (in respect of apparatus)  Northern Powergrid Limited Lloyds Court 78 Grey Street Newcastle upon Tyne NE1 6AF (in respect of apparatus)
15	15/6	Permanent acquisition of subsurface in approximately 28897 square metres of agricultural land, public footpaths (No.81 and No.82) and drain (north of Ashby Lane, Brigsley)	Unknown (in respect of rights granted by a Deed dated 5 January 1987)
15	15/8	Permanent acquisition of subsurface in approximately 43184 square metres of agricultural land, public footpath (No.85), drain and hedgerows (north of Ashby Lane, Ashby Cum Fenby)	HSBC UK Bank plc 1 Centenary Square Birmingham B1 1HQ (as Mortgagee for R.M.Cottingham Limited)



Part 3: Names and addresses of those persons whose entitlement to enjoy private easements or rights may be extinguished, suspended, or interfered with				
Land Plans sheet No.	Plot Ref	Description of Land	Names of all those entitled to enjoy easements or other private rights over land (including private rights of navigation over water) which it is proposed shall be extinguished, suspended, or interfered with	
			(in respect of land at Hall Farm, Ashby cum Fenby)	
15	15/9	Permanent acquisition of subsurface in approximately 467 square metres of agricultural land, public footpath (No.85) and woodland (north east of Main Road, Ashby Cum Fenby)	Unknown (in respect of rights reserved by a Conveyance dated 25 August 1995)	
15	15/10	Permanent acquisition of subsurface in approximately 57244 square metres of agricultural land, access track, public footpath (No.85) and pond (north east of Main Road, Ashby Cum Fenby)	The Agricultural Mortgage Corporation plc Keens House Anton Mill Road Andover Hampshire SP10 2NQ (as Mortgagee for Grainsby Farms Limited) (in respect of land on the east side of Main Road, Ashby Cum Fenby, Grimsby)  Unknown (in respect of rights granted by a Conveyance dated 4 May 1949)  Unknown (in respect of rights granted by a Conveyance dated 12 April 1991)  Unknown (in respect of rights granted by a Conveyance dated 3 July 1992)  Unknown	

Land	Plot Ref	Description of Land	Names of all those entitled to enjoy easements or other private
Plans sheet No.			rights over land (including private rights of navigation over water) which it is proposed shall be extinguished, suspended, or interfered with
			Unknown (in respect of rights reserved by a Conveyance dated 25 August 1995)
16	16/1	Permanent acquisition of subsurface in approximately 8027 square metres of agricultural land, access track and verges (north of Thoroughfare, Ashby Cum Fenby)	The Agricultural Mortgage Corporation plc Keens House Anton Mill Road Andover Hampshire SP10 2NQ (as Mortgagee for Grainsby Farms Limited) (in respect of land on the east side of Main Road, Ashby Cum Fenby, Grimsby)
			Unknown (in respect of rights granted by a Conveyance dated 4 May 1949)
			Unknown (in respect of rights granted by a Conveyance dated 12 April 1991)
			Unknown (in respect of rights granted by a Conveyance dated 3 July 1992)
			Unknown (in respect of rights reserved by a Conveyance dated 30 March 1994)
			Unknown (in respect of rights reserved by a Conveyance dated 25 August 1995)

	Part 3: Names and addresses of those persons whose entitlement to enjoy private easements or rights may be extinguished, suspended, or interfered with				
Land Plans sheet No.	Plot Ref	Description of Land	Names of all those entitled to enjoy easements or other private rights over land (including private rights of navigation over water) which it is proposed shall be extinguished, suspended, or interfered with		
16	16/2	Permanent acquisition of subsurface in approximately 61267 square metres of agricultural land, public footpaths (No.85 and No.86), hedgerows and track (north of Thoroughfare, Ashby Cum Fenby)	Northern Powergrid Limited Lloyds Court 78 Grey Street Newcastle upon Tyne NE1 6AF (in respect of apparatus)  The Agricultural Mortgage Corporation plc Keens House Anton Mill Road Andover Hampshire SP10 2NQ (as Mortgagee for Grainsby Farms Limited) (in respect of land on the east side of Main Road, Ashby Cum Fenby, Grimsby)  Unknown (in respect of rights granted by a Conveyance dated 4 May 1949)  Unknown (in respect of rights granted by a Conveyance dated 12 April 1991)  Unknown (in respect of rights granted by a Conveyance dated 3 July 1992)  Unknown (in respect of rights reserved by a Conveyance dated 30 March 1994)		



Land Plans sheet No.	Plot Ref	Description of Land	Names of all those entitled to enjoy easements or other private rights over land (including private rights of navigation over water) which it is proposed shall be extinguished, suspended, or interfere with
			Unknown (in respect of rights reserved by a Conveyance dated 25 August 1995)
16	16/5	Permanent acquisition of approximately 11363 square metres of agricultural land and hedgerow (south of Thoroughfare, Ashby Cum Fenby)	Unknown (in respect of rights reserved in a Deed dated 16 August 1968)
16	16/7	Permanent rights and temporary use of approximately 179 square metres of drain, public footpath (No.85), verge and hedgerow (north of Thoroughfare, Ashby Cum Fenby)	Northern Powergrid Limited Lloyds Court 78 Grey Street Newcastle upon Tyne NE1 6AF (in respect of apparatus)
16	16/8	Permanent rights and temporary use of approximately 890 square metres of public road (Thoroughfare), public footpath (No.85) and verge (Ashby Cum Fenby)	Northern Powergrid Limited Lloyds Court 78 Grey Street Newcastle upon Tyne NE1 6AF (in respect of apparatus)
16	16/9	Temporary possession and use of approximately 336 square metres of private road, public footpath (No.85),	Unknown (in respect of rights reserved in a Deed dated 16 August 1968)

Land Plans sheet No.	Plot Ref	Description of Land	Names of all those entitled to enjoy easements or other private rights over land (including private rights of navigation over water) which it is proposed shall be extinguished, suspended, or interfered with
		verge and hedgerow (south of Thoroughfare, Ashby Cum Fenby)	
16	16/10	Permanent acquisition of subsurface in approximately 59350 square metres of agricultural land and private road (south of Thoroughfare, Ashby Cum Fenby)	Unknown (in respect of rights reserved in a Deed dated 16 August 1968)
17	17/1	Permanent acquisition of subsurface in approximately 151798 square metres of agricultural land, copse, hedgerow, public bridleway (No.87) and drain (east of Barton Street, A18, Grainsby)	Northern Powergrid Limited Lloyds Court 78 Grey Street Newcastle upon Tyne NE1 6AF (in respect of apparatus)  Unknown (in respect of rights reserved in a Deed dated 16 August 1968)
4.7	47/0	Daniel de la constant de la contraction de la co	
17	17/2	Permanent acquisition of subsurface in approximately 11362 square metres of agricultural land and drain (north east of Barton Street, A18, Grainsby)	Unknown (in respect of rights reserved in a Deed dated 16 August 1968)
18	18/1	Permanent acquisition of subsurface in approximately 10929 square metres of agricultural land and hedgerow (north of Grainsby Lane, Grainsby)	Unknown (in respect of rights reserved in a Deed dated 16 August 1968)
18	18/2	Permanent acquisition of subsurface in approximately 832 square metres of	Unknown (in respect of rights reserved in a Deed dated 16 August 1968)

	Part 3: Names and addresses of those persons whose entitlement to enjoy private easements or rights may be extinguished, suspended, or interfered with			
Land Plans sheet No.	Plot Ref	Description of Land	Names of all those entitled to enjoy easements or other private rights over land (including private rights of navigation over water) which it is proposed shall be extinguished, suspended, or interfered with	
		agricultural land and hedgerow (north of Grainsby Lane, Grainsby)		
18	18/3	Permanent acquisition of subsurface in approximately 559 square metres of public road (Grainsby Lane) and verge (Grainsby)	BT Limited 1 Braham Street London E1 8EE (in respect of apparatus)	
18	18/4	Permanent acquisition of subsurface in approximately 446 square metres of public road (Grainsby Lane) and verge (Grainsby)	BT Limited 1 Braham Street London E1 8EE (in respect of apparatus)	
18	18/5	Permanent acquisition of subsurface in approximately 496 square metres of agricultural land and hedgerow (south of Grainsby Lane, Grainsby)	Unknown (in respect of rights reserved in a Deed dated 16 August 1968)	
18	18/6	Permanent acquisition of subsurface in approximately 19779 square metres of agricultural land and hedgerow (south of Grainsby Lane, Grainsby)	Unknown (in respect of rights reserved in a Deed dated 16 August 1968)	
18	18/7	Permanent acquisition of subsurface in approximately 30020 square metres of agricultural land, drain and hedgerow (east of Barton Street, A18, Grainsby)	HSBC Bank plc 8 Canada Square London E14 5HQ	



	JUN OF REFERENCE				
	Part 3: Names and addresses of those persons whose entitlement to enjoy private easements or rights may be extinguished, suspended, or interfered with				
Land Plans sheet No.	Plot Ref	Description of Land	Names of all those entitled to enjoy easements or other private rights over land (including private rights of navigation over water) which it is proposed shall be extinguished, suspended, or interfered with		
			(as Mortgagee for Mark Robert Casswell) (in respect of land at Hawerby Hall Farm, Hawerby, Grimsby)  Unknown (in respect of rights contained in a Conveyance dated 11 March 1977)		
18	18/8	Permanent acquisition of subsurface in approximately 99231 square metres of agricultural land, private road, access track, verge, drains and hedgerows (east of Barton Street, A18, Grainsby)	BT Limited 1 Braham Street London E1 8EE (in respect of apparatus)  Northern Powergrid Limited Lloyds Court 78 Grey Street Newcastle upon Tyne NE1 6AF (in respect of apparatus)		
18	18/9	Permanent acquisition of subsurface in approximately 2250 square metres of agricultural land, private road, verge, drain and underground pipeline (east of Barton Street, A18, North Thoresby)	BT Limited 1 Braham Street London E1 8EE (in respect of apparatus)  Northern Powergrid Limited Lloyds Court		

Part 3: Names and addresses of those persons whose entitlement to enjoy private easements or rights may be extinguished, suspended, or interfered with

suspended	suspended, or interfered with				
Land Plans sheet No.	Plot Ref	Description of Land	Names of all those entitled to enjoy easements or other private rights over land (including private rights of navigation over water) which it is proposed shall be extinguished, suspended, or interfered with		
			78 Grey Street Newcastle upon Tyne NE1 6AF (in respect of apparatus)		
18	18/10	Permanent acquisition of subsurface in approximately 8051 square metres of agricultural land, private road, verge and drain (east of Barton Street, A18, North Thoresby)	BT Limited 1 Braham Street London E1 8EE (in respect of apparatus)  Northern Powergrid Limited Lloyds Court 78 Grey Street Newcastle upon Tyne NE1 6AF (in respect of apparatus)		
18	18/11	Permanent acquisition of subsurface in approximately 1619 square metres of agricultural land (east of Barton Street, A18, North Thoresby)	Unknown (in respect of rights reserved in a Deed dated 16 August 1968)		
19	19/1	Permanent acquisition of subsurface in approximately 23 square metres of agricultural land (north of Whites Road, North Thoresby)	Northern Powergrid Limited Lloyds Court 78 Grey Street Newcastle upon Tyne NE1 6AF (in respect of apparatus)		

Land Plans sheet No.	Plot Ref	Description of Land	Names of all those entitled to enjoy easements or other private rights over land (including private rights of navigation over water) which it is proposed shall be extinguished, suspended, or interfered with
19	19/2	Permanent acquisition of subsurface in approximately 24 square metres of agricultural land and underground pipeline (north of Whites Road, North Thoresby)	Northern Powergrid Limited Lloyds Court 78 Grey Street Newcastle upon Tyne NE1 6AF (in respect of apparatus)
19	19/3	Permanent acquisition of subsurface in approximately 284 square metres of agricultural land (north of Whites Road, North Thoresby)	Northern Powergrid Limited Lloyds Court 78 Grey Street Newcastle upon Tyne NE1 6AF (in respect of apparatus)
19	19/4	Permanent acquisition of subsurface in approximately 4630 square metres of agricultural land (north of Whites Road, North Thoresby)	Unknown (in respect of rights reserved in a Deed dated 16 August 1968)
19	19/10	Permanent acquisition of subsurface in approximately 5218 square metres of agricultural land (north of Whites Road, North Thoresby)	Unknown (in respect of rights reserved in a Deed dated 16 August 1968)

Land Plans sheet No.	Plot Ref	Description of Land	Names of all those entitled to enjoy easements or other private rights over land (including private rights of navigation over water) which it is proposed shall be extinguished, suspended, or interfered with
19	19/13	Permanent acquisition of subsurface in approximately 800 square metres of public road (Whites Road) and verges (North Thoresby)	BT Limited 1 Braham Street London E1 8EE (in respect of apparatus)
19	19/14	Permanent acquisition of subsurface in approximately 1897 square metres of agricultural land and hedgerow (north of Whites Road, North Thoresby)	BT Limited 1 Braham Street London E1 8EE (in respect of apparatus)  Unknown (in respect of rights reserved in a Deed dated 16 August 1968)
19	19/15	Permanent acquisition of subsurface in approximately 3058 square metres of agricultural land, hedgerow and drain (south of Whites Road, North Thoresby)	Lunette Services Three Limited Brook Farm Hambleton Road Egleton Oakham LE15 8AE (in respect of rights granted by a Transfer dated 15 November 1979 and in respect of rights granted in a Deed dated 23 April 2002)  Northern Powergrid (Yorkshire) Plc Lloyds Court 78 Grey Street



	Part 3: Names and addresses of those persons whose entitlement to enjoy private easements or rights may be extinguished, suspended, or interfered with				
Land Plans sheet No.	Plot Ref	Description of Land	Names of all those entitled to enjoy easements or other private rights over land (including private rights of navigation over water) which it is proposed shall be extinguished, suspended, or interfere with		
			Newcastle upon Tyne NE1 6AF (in respect of rights granted in a Lease dated 1 May 1973)		
19	19/16	Permanent acquisition of subsurface in approximately 40 square metres of public road (Whites Road) underground pipeline and verge (North Thoresby)	BT Limited 1 Braham Street London E1 8EE (in respect of apparatus)		
19	19/18	Permanent acquisition of subsurface in approximately 7 square metres of public road (Whites road), underground pipeline and verge (North Thoresby)	BT Limited 1 Braham Street London E1 8EE (in respect of apparatus) Unknown (in respect of rights reserved by a Transfer dated 7 October 1992)		
19	19/20	Permanent acquisition of subsurface in approximately 407 square metres of public road (Whites Road) verge and access splay (North Thoresby)	BT Limited 1 Braham Street London E1 8EE (in respect of apparatus)		



	Part 3: Names and addresses of those persons whose entitlement to enjoy private easements or rights may be extinguished, suspended, or interfered with				
Land Plans sheet No.	Plot Ref	Description of Land	Names of all those entitled to enjoy easements or other private rights over land (including private rights of navigation over water) which it is proposed shall be extinguished, suspended, or interfered with		
19	19/21	Permanent acquisition of subsurface in approximately 181 square metres of private road, drain, verge and hedgerow (north of Whites Road, North Thoresby)	Unknown (in respect of rights reserved in a Deed dated 16 August 1968)		
19	19/23	Permanent acquisition of subsurface in approximately 133 square metres of agricultural land, hedgerow and underground pipeline (south of Whites Road, North Thoresby)	Unknown (in respect of rights granted by a Transfer dated 15 November 1979)		
19	19/24	Permanent acquisition of subsurface in approximately 2948 square metres of agricultural land and hedgerow (south of Whites Road, North Thoresby)	Unknown (in respect of rights granted by a Transfer dated 15 November 1979)		
19	19/25	Permanent acquisition of subsurface in approximately 3785 square metres of agricultural land and hedgerow (south of Whites Road, North Thoresby)	Unknown (in respect of rights granted by a Transfer dated 15 November 1979)		
19	19/26	Permanent acquisition of subsurface in approximately 7888 square metres of agricultural land (south of Whites Road, North Thoresby)	Unknown (in respect of rights granted by a Transfer dated 15 November 1979)		
19	19/27	Permanent acquisition of subsurface in approximately 473 square metres of agricultural land and underground pipeline (south of Whites Road, North Thoresby)	Unknown (in respect of rights granted by a Transfer dated 15 November 1979)		
19	19/28	Permanent acquisition of subsurface in approximately 21992 square metres of	Northern Powergrid Limited Lloyds Court		

Land Plans sheet No.	Plot Ref	Description of Land	Names of all those entitled to enjoy easements or other private rights over land (including private rights of navigation over water) which it is proposed shall be extinguished, suspended, or interfered with
		agricultural land and verge (south of Whites Road, North Thoresby)	78 Grey Street Newcastle upon Tyne NE1 6AF (in respect of apparatus)  Unknown (in respect of rights granted by a Transfer dated 15 November 1979)
19	19/29	Permanent acquisition of subsurface in approximately 720 square metres of private road (Autby Drive), hedgerow and verge (North Thoresby)	BT Limited 1 Braham Street London E1 8EE (in respect of apparatus)  J. and A Young (Leicester) Limited 15 Saxon Way East Corby NN18 9EY (in respect of rights of access)
19	19/30	Permanent acquisition of subsurface in approximately 46897 square metres of agricultural land, drain (Black Leg Drain) and hedgerow (south of Whites Road, North Thoresby)	Cadent Gas Limited Pilot Way Ansty Park Ansty Coventry CV7 9JU (in respect of apparatus)

Land Plans sheet No.	Plot Ref	Description of Land	Names of all those entitled to enjoy easements or other private rights over land (including private rights of navigation over water) which it is proposed shall be extinguished, suspended, or interfered with
			Unknown (in respect of rights granted by a Transfer dated 15 November 1979)
19	19/31	Permanent acquisition of subsurface in approximately 621 square metres of drain (Black Leg Drain) hedgerow and underground pipeline (south of Whites Road, North Thoresby)	Cadent Gas Limited Pilot Way Ansty Park Ansty Coventry CV7 9JU (in respect of apparatus)  Unknown (in respect of rights granted by a Transfer dated 15 November 1979)
19	19/32	Permanent acquisition of subsurface in approximately 12483 square metres of agricultural land, drain (Black Leg Drain) verge and hedgerow (south of Whites Road, North Thoresby)	Cadent Gas Limited Pilot Way Ansty Park Ansty Coventry CV7 9JU (in respect of apparatus)  Unknown (in respect of rights granted by a Transfer dated 15 November 1979)

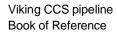
	Part 3: Names and addresses of those persons whose entitlement to enjoy private easements or rights may be extinguished, suspended, or interfered with			
Land Plans sheet No.	Plot Ref	Description of Land	Names of all those entitled to enjoy easements or other private rights over land (including private rights of navigation over water) which it is proposed shall be extinguished, suspended, or interfered with	
19	19/33	Permanent acquisition of subsurface in approximately 243 square metres of private road (Autby Drive), public bridleway (No.113/1), verge and hedgerow (North Thoresby)	BT Limited 1 Braham Street London E1 8EE (in respect of apparatus)  Jill Lindsay Parker Highfield Farm The Heath Metheringham Lincoln LN4 3DF (in respect of rights reserved by a Deed dated 23 April 2002)  Unknown (in respect of rights contained in a Conveyance dated 15 November 1979)	
19	19/34	Permanent acquisition of subsurface in approximately 11 square metres of private road (Autby Drive), public bridleway (No.113/1), underground pipeline, verge and hedgerow (North Thoresby)	BT Limited 1 Braham Street London E1 8EE (in respect of apparatus)  J. and A Young (Leicester) Limited 15 Saxon Way East Corby NN18 9EY (in respect of rights of access)	



Part 3: Names and addresses of those persons whose entitlement to enjoy private easements or rights may be extinguished, suspended, or interfered with					
Land Plans sheet No.	Plot Ref	•	Names of all those entitled to enjoy easements or other private rights over land (including private rights of navigation over was which it is proposed shall be extinguished, suspended, or inter-		

Land Plans sheet No.	Plot Ref	Description of Land	Names of all those entitled to enjoy easements or other private rights over land (including private rights of navigation over water) which it is proposed shall be extinguished, suspended, or interfered with
			Jill Lindsay Parker Highfield Farm The Heath Metheringham Lincoln LN4 3DF (in respect of rights reserved by a Deed dated 23 April 2002)  Unknown (in respect of rights contained in a Conveyance dated 15 November 1979)
19	19/35	Permanent acquisition of subsurface in approximately 1419 square metres of agricultural land, drain (Black Leg Drain) and hedgerow (north west of Black Leg Drain, North Thoresby)	Bluestone Ludborough 2 Ltd 44-50 High Street Rayleigh SS6 7EA (in respect of an Option Agreement dated 18 April 2023)
19	19/36	Permanent acquisition of subsurface in approximately 481 square metres of private road (Autby Drive), public bridleway (No.113/1), verge and hedgerow (North Thoresby)	BT Limited 1 Braham Street London E1 8EE (in respect of apparatus)  J. and A Young (Leicester) Limited 15 Saxon Way East Corby

Harbour Energy



Land Plans sheet No.	Plot Ref	Description of Land	Names of all those entitled to enjoy easements or other private rights over land (including private rights of navigation over water) which it is proposed shall be extinguished, suspended, or interfered with
			NN18 9EY (in respect of rights of access)
			Unknown (in respect of rights granted by a Transfer dated 15 November 1979)
19	19/37	Permanent acquisition of subsurface in approximately 7359 square metres of agricultural land, access track, hedgerow and drain (south of Black Leg Drain, North Thoresby)	Northern Powergrid Limited Lloyds Court 78 Grey Street Newcastle upon Tyne NE1 6AF (in respect of apparatus) Unknown (in respect of rights granted by a Transfer dated 15 November 1979)
19	19/38	Permanent acquisition of subsurface in approximately 319 square metres of agricultural land, hedgerow, drain and underground pipeline (south of Black Leg Drain, North Thoresby)	Northern Powergrid Limited Lloyds Court 78 Grey Street Newcastle upon Tyne NE1 6AF (in respect of apparatus) Unknown (in respect of rights granted by a Transfer dated 15 November 1979)

	Part 3: Names and addresses of those persons whose entitlement to enjoy private easements or rights may be extinguished, suspended, or interfered with				
Land Plans sheet No.	Plot Ref	Description of Land	Names of all those entitled to enjoy easements or other private rights over land (including private rights of navigation over water) which it is proposed shall be extinguished, suspended, or interfered with		
19	19/39	Permanent acquisition of subsurface in approximately 15472 square metres of agricultural land, hedgerow and drain (south of Black Leg Drain, North Thoresby)	Northern Powergrid Limited Lloyds Court 78 Grey Street Newcastle upon Tyne NE1 6AF (in respect of apparatus)  Unknown (in respect of rights granted by a Transfer dated 15 November 1979)		
19	19/40	Permanent acquisition of subsurface in approximately 411 square metres of agricultural land and verge (south of Black Leg Drain, North Thoresby)	Northern Powergrid (Yorkshire) Plc Lloyds Court 78 Grey Street Newcastle upon Tyne NE1 6AF (in respect of rights granted by a Deed dated 15 October 1999)  Unknown (in respect of rights granted by a Transfer dated 15 November 1979)  Unknown (in respect of rights granted by a Conveyance dated 17 September 1969)		
19	19/41	Permanent acquisition of subsurface in approximately 56 square metres of agricultural land, verge and underground	The Agricultural Mortgage Corporation plc Keens House Anton Mill Road Andover		

Land Plans sheet No.	Plot Ref	Description of Land	Names of all those entitled to enjoy easements or other private rights over land (including private rights of navigation over water) which it is proposed shall be extinguished, suspended, or interfered with
		pipeline (south of Black Leg Drain, North Thoresby)	Hampshire SP10 2NQ (as Mortgagee for R.Caudwell (Produce) Limited) (in respect of land on the west side of the A16, Autby)  Unknown (in respect of rights granted by a Transfer dated 15 November 1979)
19	19/42	Permanent acquisition of subsurface in approximately 7399 square metres of agricultural land and verge (south of Black Leg Drain, North Thoresby)	Northern Powergrid (Yorkshire) Plc Lloyds Court 78 Grey Street Newcastle upon Tyne NE1 6AF (in respect of rights granted by a Deed dated 15 October 1999)  Unknown (in respect of rights granted by a Conveyance dated 17 September 1969)  Unknown (in respect of rights granted by a Transfer dated 15 November 1979)
19	19/43	Permanent acquisition of subsurface in approximately 2545 square metres of agricultural land and verge (south of Black Leg Drain, North Thoresby)	Northern Powergrid (Yorkshire) Plc Lloyds Court 78 Grey Street Newcastle upon Tyne NE1 6AF (in respect of rights granted by a Deed dated 15 October 1999)

	Part 3: Names and addresses of those persons whose entitlement to enjoy private easements or rights may be extinguished, suspended, or interfered with				
Land Plans sheet No.	Plot Ref	Description of Land	Names of all those entitled to enjoy easements or other private rights over land (including private rights of navigation over water) which it is proposed shall be extinguished, suspended, or interfered with		
			The Agricultural Mortgage Corporation plc Keens House Anton Mill Road Andover Hampshire SP10 2NQ (as Mortgagee for R.Caudwell (Produce) Limited) (in respect of Ludborough House Farm, Ludborough) Unknown (in respect of rights granted by a Transfer dated 15 November 1979)		
19	19/44	Permanent acquisition of subsurface in approximately 177 square metres of agricultural land and underground pipeline (south of Black Leg Drain, North Thoresby)	Northern Powergrid (Yorkshire) Plc Lloyds Court 78 Grey Street Newcastle upon Tyne NE1 6AF (in respect of rights granted by a Deed dated 15 October 1999)  The Agricultural Mortgage Corporation plc Keens House Anton Mill Road Andover Hampshire SP10 2NQ (as Mortgagee for R.Caudwell (Produce) Limited) (in respect of Ludborough House Farm, Ludborough)		

	Part 3: Names and addresses of those persons whose entitlement to enjoy private easements or rights may be extinguished, suspended, or interfered with				
Land Plans sheet No.	Plot Ref	Description of Land	Names of all those entitled to enjoy easements or other private rights over land (including private rights of navigation over water) which it is proposed shall be extinguished, suspended, or interfered with		
			Unknown (in respect of rights granted by a Transfer dated 15 November 1979)		
19	19/45	Permanent acquisition of subsurface in approximately 6163 square metres of agricultural land (south of Black Leg Drain, North Thoresby)	Northern Powergrid (Yorkshire) Plc Lloyds Court 78 Grey Street Newcastle upon Tyne NE1 6AF (in respect of rights granted by a Deed dated 15 October 1999)  The Agricultural Mortgage Corporation plc Keens House Anton Mill Road Andover Hampshire SP10 2NQ (as Mortgagee for R.Caudwell (Produce) Limited) (in respect of Ludborough House Farm, Ludborough)  Unknown (in respect of rights granted by a Transfer dated 15 November 1979)		
20	20/1	Permanent acquisition of subsurface in approximately 488 square metres of agricultural land (west of A16, Ludborough)	Northern Powergrid (Yorkshire) Plc Lloyds Court 78 Grey Street Newcastle upon Tyne		

	Part 3: Names and addresses of those persons whose entitlement to enjoy private easements or rights may be extinguished, suspended, or interfered with				
Land Plans sheet No.	Plot Ref	Description of Land	Names of all those entitled to enjoy easements or other private rights over land (including private rights of navigation over water) which it is proposed shall be extinguished, suspended, or interfered with		
			NE1 6AF (in respect of rights granted by a Deed dated 15 October 1999)		
			The Agricultural Mortgage Corporation plc Keens House Anton Mill Road Andover Hampshire SP10 2NQ (as Mortgagee for R.Caudwell (Produce) Limited) (in respect of Ludborough House Farm, Ludborough) Unknown (in respect of rights granted by a Transfer dated 15 November 1979)		
20	20/2	Permanent acquisition of subsurface in approximately 4997 square metres of agricultural land (west of A16, Ludborough)	Northern Powergrid (Yorkshire) Plc Lloyds Court 78 Grey Street Newcastle upon Tyne NE1 6AF (in respect of rights granted by a Deed dated 15 October 1999)  The Agricultural Mortgage Corporation plc Keens House Anton Mill Road Andover Hampshire SP10 2NQ		

	Part 3: Names and addresses of those persons whose entitlement to enjoy private easements or rights may be extinguished, suspended, or interfered with				
Land Plans sheet No.	Plot Ref	Description of Land	Names of all those entitled to enjoy easements or other private rights over land (including private rights of navigation over water) which it is proposed shall be extinguished, suspended, or interfered with		
			(as Mortgagee for R.Caudwell (Produce) Limited) (in respect of Ludborough House Farm, Ludborough)  Unknown (in respect of rights granted by a Transfer dated 15 November 1979)		
20	20/3	Permanent acquisition of subsurface in approximately 84 square metres of agricultural land and underground pipeline (west of A16, Ludborough)	Northern Powergrid (Yorkshire) Plc Lloyds Court 78 Grey Street Newcastle upon Tyne NE1 6AF (in respect of rights granted by a Deed dated 15 October 1999)  The Agricultural Mortgage Corporation plc Keens House Anton Mill Road Andover Hampshire SP10 2NQ (as Mortgagee for R.Caudwell (Produce) Limited) (in respect of Ludborough House Farm, Ludborough)  Unknown (in respect of rights granted by a Transfer dated 15 November 1979)		

Land Plans sheet No.	Plot Ref	Description of Land	Names of all those entitled to enjoy easements or other private rights over land (including private rights of navigation over water) which it is proposed shall be extinguished, suspended, or interfered with
20	20/4	Permanent acquisition of subsurface in approximately 27354 square metres of agricultural land, access track, drain and hedgerow (west of A16, Ludborough)	BT Limited 1 Braham Street London E1 8EE (in respect of apparatus)  Northern Powergrid (Yorkshire) Plc Lloyds Court 78 Grey Street Newcastle upon Tyne NE1 6AF (in respect of rights granted by a Deed dated 15 October 1999)  The Agricultural Mortgage Corporation plc Keens House Anton Mill Road Andover Hampshire SP10 2NQ (as Mortgagee for R.Caudwell (Produce) Limited) (in respect of Ludborough House Farm, Ludborough)  Unknown (in respect of rights granted by a Transfer dated 15 November 1979)

	Part 3: Names and addresses of those persons whose entitlement to enjoy private easements or rights may be extinguished, suspended, or interfered with				
Land Plans sheet No.	Plot Ref	Description of Land	Names of all those entitled to enjoy easements or other private rights over land (including private rights of navigation over water) which it is proposed shall be extinguished, suspended, or interfered with		
20	20/5	Permanent acquisition of subsurface in approximately 577 square metres of agricultural land, access track, drain, underground pipeline and hedgerow (west of A16, Ludborough)	Northern Powergrid (Yorkshire) Plc Lloyds Court 78 Grey Street Newcastle upon Tyne NE1 6AF (in respect of rights granted by a Deed dated 15 October 1999)  The Agricultural Mortgage Corporation plc Keens House Anton Mill Road Andover Hampshire SP10 2NQ (as Mortgagee for R.Caudwell (Produce) Limited) (in respect of Ludborough House Farm, Ludborough)  Unknown (in respect of rights granted by a Transfer dated 15 November 1979)		
20	20/6	Temporary possession and use of approximately 1546 square metres of access track, drain and verge (west of A16, Ludborough)	Northern Powergrid (Yorkshire) Plc Lloyds Court 78 Grey Street Newcastle upon Tyne NE1 6AF (in respect of rights granted by a Deed dated 15 October 1999) The Agricultural Mortgage Corporation plc Keens House		



	art 3: Names and addresses of those persons whose entitlement to enjoy private easements or rights may be extinguished, uspended, or interfered with					
Land Plans sheet No.	Plot Ref	Description of Land	Names of all those entitled to enjoy easements or other private rights over land (including private rights of navigation over water) which it is proposed shall be extinguished, suspended, or interfered with			
			Anton Mill Road Andover Hampshire SP10 2NQ (as Mortgagee for R.Caudwell (Produce) Limited) (in respect of Ludborough House Farm, Ludborough)  Unknown (in respect of rights granted by a Transfer dated 15 November 1979)			
20	20/8	Permanent acquisition of subsurface in approximately 20411 square metres of agricultural land, access track, drains and hedgerow (west of A16, Ludborough)	BT Limited 1 Braham Street London E1 8EE (in respect of apparatus)  Northern Powergrid (Yorkshire) Plc Lloyds Court 78 Grey Street Newcastle upon Tyne NE1 6AF (in respect of rights granted by a Deed dated 15 October 1999)  The Agricultural Mortgage Corporation plc Keens House Anton Mill Road Andover Hampshire			



	Part 3: Names and addresses of those persons whose entitlement to enjoy private easements or rights may be extinguished, suspended, or interfered with			
Land Plans sheet No.	Plot Ref	Description of Land	Names of all those entitled to enjoy easements or other private rights over land (including private rights of navigation over water) which it is proposed shall be extinguished, suspended, or interfered with	
			SP10 2NQ (as Mortgagee for R.Caudwell (Produce) Limited) (in respect of Ludborough House Farm, Ludborough)  Unknown (in respect of rights granted by a Transfer dated 15 November 1979)	
20	20/9	Temporary possession and use of approximately 505 square metres of public road (A16), verge and access splay (Ludborough)	BT Limited 1 Braham Street London E1 8EE (in respect of apparatus)	
20	20/10	Temporary possession and use of approximately 575 square metres of public road (A16), verge and access splay (Ludborough)	BT Limited 1 Braham Street London E1 8EE (in respect of apparatus)	
20	20/12	Permanent acquisition of subsurface in approximately 1896 square metres of public road (A16) and verge (Ludborough)	BT Limited 1 Braham Street London E1 8EE (in respect of apparatus)	

	nes and addr , or interfere		nt to enjoy private easements or rights may be extinguished,
Land Plans sheet No.	Plot Ref	Description of Land	Names of all those entitled to enjoy easements or other private rights over land (including private rights of navigation over water) which it is proposed shall be extinguished, suspended, or interfered with
20	20/13	Temporary possession and use of approximately 42 square metres of agricultural land and underground pipeline (east of A16, Ludborough)	Church Commissioners for England Church House Great Smith Street London SW1P 3AZ (in respect of rights reserved by a Conveyance dated 1 July 1986)
20	20/14	Temporary possession and use of approximately 633 square metres of agricultural land (east of A16, Ludborough)	Unknown (in respect of rights reserved by a Conveyance dated 1 July 1986)
20	20/15	Permanent acquisition of subsurface in approximately 3752 square metres of agricultural land and hedgerow (east of A16, Ludborough)	Unknown (in respect of rights reserved by a Conveyance dated 1 July 1986)
20	20/16	Permanent acquisition of subsurface in approximately 44820 square metres of agricultural land, access track, verge and drain (east of A16, Ludborough)	BT Limited 1 Braham Street London E1 8EE (in respect of apparatus) Unknown (in respect of rights reserved by a Conveyance dated 1 July 1986)

Land Plans sheet No.	Plot Ref	Description of Land	Names of all those entitled to enjoy easements or other private rights over land (including private rights of navigation over water) which it is proposed shall be extinguished, suspended, or interfered with
20	20/17	Permanent acquisition of subsurface in approximately 1492 square metres of agricultural land, drain, access track, verge and underground pipeline (east of A16, Ludborough)	BT Limited 1 Braham Street London E1 8EE (in respect of apparatus)  Church Commissioners for England Church House Great Smith Street London SW1P 3AZ (in respect of rights reserved by a Conveyance dated 1 July 1986)
20	20/18	Permanent acquisition of subsurface in approximately 17648 square metres of agricultural land, access track, verge and drain (east of A16, Ludborough)	BT Limited 1 Braham Street London E1 8EE (in respect of apparatus)
20	20/19	Permanent acquisition of subsurface in approximately 8571 square metres of agricultural land and drains (east of A16, Ludborough)	Unknown (in respect of rights granted by a Conveyance dated 10 December 1964)  Unknown (in respect of rights granted by a Conveyance dated 16 August 1968)



	nes and add I, or interfer		nt to enjoy private easements or rights may be extinguished,
Land Plans sheet No.	Plot Ref	Description of Land	Names of all those entitled to enjoy easements or other private rights over land (including private rights of navigation over water) which it is proposed shall be extinguished, suspended, or interfered with
20	20/20	Permanent acquisition of subsurface in approximately 382 square metres of agricultural land, drains and underground pipeline (east of A16, Ludborough)	Unknown (in respect of rights granted by a Conveyance dated 10 December 1964)
20	20/21	Permanent acquisition of subsurface in approximately 4464 square metres of agricultural land and drains (east of A16, Ludborough)	Unknown (in respect of rights granted by a Conveyance dated 10 December 1964)  Unknown (in respect of rights granted by a Conveyance dated 16 August 1968)
20	20/22	Permanent acquisition of subsurface in approximately 346 square metres of access track and verge (east of A16, Ludborough)	Mark James Buckley Chequers Farm Pear Tree Lane Fulstow Louth LN11 0XY (in respect of rights of access)  Stephen Edward Buckley Chequers Farm Pear Tree Lane Fulstow Louth LN11 0XY (in respect of rights of access)
20	20/23	Permanent acquisition of subsurface in approximately 18 square metres of	Mark James Buckley Chequers Farm



	nes and add I, or interfer		ent to enjoy private easements or rights may be extinguished,
Land Plans sheet No.	Plot Ref	Description of Land	Names of all those entitled to enjoy easements or other private rights over land (including private rights of navigation over water) which it is proposed shall be extinguished, suspended, or interfered with
		access track, verge and underground pipeline (east of A16, Ludborough)	Pear Tree Lane Fulstow Louth LN11 0XY (in respect of rights of access)  Stephen Edward Buckley Chequers Farm Pear Tree Lane Fulstow Louth LN11 0XY (in respect of rights of access)
20	20/24	Permanent acquisition of subsurface in approximately 179 square metres of access track and verges (east of A16, Ludborough)	Mark James Buckley Chequers Farm Pear Tree Lane Fulstow Louth LN11 0XY (in respect of rights of access)  Stephen Edward Buckley Chequers Farm Pear Tree Lane Fulstow Louth LN11 0XY (in respect of rights of access)

	Part 3: Names and addresses of those persons whose entitlement to enjoy private easements or rights may be extinguished, suspended, or interfered with			
Land Plans sheet No.	Plot Ref	Description of Land	Names of all those entitled to enjoy easements or other private rights over land (including private rights of navigation over water) which it is proposed shall be extinguished, suspended, or interfered with	
21	21/1	Permanent acquisition of subsurface in approximately 4030 square metres of agricultural land and hedgerow (north of Station Road, Ludborough)	Northern Powergrid Limited Lloyds Court 78 Grey Street Newcastle upon Tyne NE1 6AF (in respect of apparatus)	
21	21/4	Permanent acquisition of subsurface in approximately 8498 square metres of agricultural land (north of Station Road, Ludborough)	Northern Powergrid Limited Lloyds Court 78 Grey Street Newcastle upon Tyne NE1 6AF (in respect of apparatus)	
21	21/5	Permanent acquisition of subsurface in approximately 470 square metres of agricultural land and underground pipeline (north of Station Road, Ludborough)	Northern Powergrid Limited Lloyds Court 78 Grey Street Newcastle upon Tyne NE1 6AF (in respect of apparatus)	
21	21/6	Permanent acquisition of subsurface in approximately 22385 square metres of	Northern Powergrid Limited Lloyds Court 78 Grey Street	

Land Plans sheet No.	Plot Ref	Description of Land	Names of all those entitled to enjoy easements or other private rights over land (including private rights of navigation over water) which it is proposed shall be extinguished, suspended, or interfered with
		agricultural land, drain and hedgerow (north of Station Road, Ludborough)	Newcastle upon Tyne NE1 6AF (in respect of apparatus)
21	21/7	Permanent acquisition of subsurface in approximately 2023 square metres of public road (Station Road), drains and verge (Ludborough)	BT Limited 1 Braham Street London E1 8EE (in respect of apparatus)  Northern Powergrid Limited Lloyds Court 78 Grey Street Newcastle upon Tyne NE1 6AF (in respect of apparatus)
21	21/8	Permanent acquisition of subsurface in approximately 51126 square metres of agricultural land and hedgerows (south of Station Road, Ludorough)	BT Limited 1 Braham Street London E1 8EE (in respect of apparatus)

	nes and addi		nt to enjoy private easements or rights may be extinguished,
Land Plans sheet No.	Plot Ref	Description of Land	Names of all those entitled to enjoy easements or other private rights over land (including private rights of navigation over water) which it is proposed shall be extinguished, suspended, or interfered with
21	21/9	Permanent acquisition of subsurface in approximately 23386 square metres of agricultural land and hedgerows (north of Pear Tree Lane, Ludborough)	Unknown (in respect of rights reserved by a Conveyance dated 21 June 1967)  Unknown (in respect of rights reserved by a Conveyance dated 9 October 1970)
21	21/11	Permanent acquisition of subsurface in approximately 2286 square metres of dismantled railway track and embankment (north of Pear Tree Lane, Ludborough)	Northern Powergrid Limited Lloyds Court 78 Grey Street Newcastle upon Tyne NE1 6AF (in respect of apparatus)  Unknown (in respect of rights reserved by a Conveyance dated 1 March 1847)
21	21/13	Permanent acquisition of subsurface in approximately 51367 square metres of agricultural land, hedgerows and drain (north of Pear Tree lane, Ludborough)	HSBC Bank plc 8 Canada Square London E14 5HQ (as Mortgagee for Stephen Edward Buckley and Mark James Buckley) (in respect of land on the north side of Pear Tree Lane, Fulstow, Louth)  Northern Powergrid Limited Lloyds Court 78 Grey Street Newcastle upon Tyne



Land Plans sheet No.	Plot Ref	Description of Land	Names of all those entitled to enjoy easements or other private rights over land (including private rights of navigation over water) which it is proposed shall be extinguished, suspended, or interfere with
			NE1 6AF (in respect of apparatus)
21	21/14	Permanent acquisition of subsurface in approximately 1258 square metres of public road (Pear Tree Lane), drain and verge (Ludborough)	BT Limited 1 Braham Street London E1 8EE (in respect of apparatus)
22	22/5	Permanent acquisition of subsurface in approximately 19586 square metres of agricultural land, hedgerows and drain (north of Grove Farm, Utterby)	The Agricultural Mortgage Corporation plc Keens House Anton Mill Road Andover Hampshire SP10 2NQ (as Mortgagee for Andrew John Waller and Christopher Charles Waller) (in respect of land on the south side of Church Lane, the north side of Ings Lane and lying to the north of Grove Farm, Utterby)
22	22/6	Permanent acquisition of subsurface in approximately 24095 square metres of agricultural land, hedgerow and drain (southwest of Chequers Farm, Utterby)	Northern Powergrid Limited Lloyds Court 78 Grey Street Newcastle upon Tyne NE1 6AF (in respect of apparatus)

	Part 3: Names and addresses of those persons whose entitlement to enjoy private easements or rights may be extinguished, suspended, or interfered with				
Land Plans sheet No.	Plot Ref	Description of Land	Names of all those entitled to enjoy easements or other private rights over land (including private rights of navigation over water) which it is proposed shall be extinguished, suspended, or interfered with		
23	23/5	Permanent acquisition of subsurface in approximately 30698 square metres of agricultural land and hedgerow (south of Ings Lane, Covenham St Mary)	Marcus James Waumsley Grange View Bungalow Little Grimsby Louth Lincolnshire LN11 0TZ (in respect of rights granted by a Transfer dated 1 April 2010)  Unknown (in respect of rights reserved by a Transfer dated 21 November 1997)		
23	23/8	Permanent acquisition of subsurface in approximately 39080 square metres of agricultural land, hedgerow and drain (north of Little Grimsby Lane, Covenham St Mary)	The Agricultural Mortgage Corporation plc Keens House Anton Mill Road Andover Hampshire SP10 2NQ (as Mortgagee for Roy Scaman) (in respect of land at Little Grimsby)		
23	23/10	Permanent acquisition of subsurface in approximately 3441 square metres of agricultural land and hedgerow (south of Little Grimsby Lane, Covenham St Mary)	Robert Michael Brader Manor Farm Little Grimsby Louth LN11 0UN (in respect of rights granted by a Transfer dated 1 July 2013)		



	nes and add		nt to enjoy private easements or rights may be extinguished,
Land Plans sheet No.	Plot Ref	Description of Land	Names of all those entitled to enjoy easements or other private rights over land (including private rights of navigation over water) which it is proposed shall be extinguished, suspended, or interfered with
			Unknown (in respect of rights reserved by a Conveyance dated 6 April 1978)  Unknown (in respect of rights granted by a Deed dated 21 December 2005)
23	23/12	Permanent acquisition of subsurface in approximately 16506 square metres of agricultural land (south of Little Grimsby Lane, Covenham St Mary)	Robert Michael Brader Manor Farm Little Grimsby Louth LN11 0UN (in respect of rights granted by a Transfer dated 1 July 2013)  Unknown (in respect of rights granted by a Conveyance dated 6 December 1989)  Unknown (in respect of rights reserved by a Conveyance dated 6 April 1978)  Unknown (in respect of rights granted by a Deed dated 21 December 2005)
24	24/1	Permanent acquisition of subsurface in approximately 5184 square metres of agricultural land and hedgerow (west of Brackenborough Road, Little Grimsby)	Robert Michael Brader Manor Farm Little Grimsby Louth LN11 0UN

Land Plans sheet No.	Plot Ref	Description of Land	Names of all those entitled to enjoy easements or other private rights over land (including private rights of navigation over water) which it is proposed shall be extinguished, suspended, or interfered with
			(in respect of rights granted by a Transfer dated 1 July 2013)  Unknown (in respect of rights granted by a Conveyance dated 6 December 1989)  Unknown (in respect of rights reserved by a Conveyance dated 6 April 1978)  Unknown (in respect of rights granted by a Deed dated 21 December 2005)
24	24/2	Permanent acquisition of subsurface in approximately 46612 square metres of agricultural land, public bridleway (No.77/1) and hedgerow (west of Brackenborough Road, Little Grimsby)	Robert Michael Brader Manor Farm Little Grimsby Louth LN11 0UN (in respect of rights granted by a Transfer dated 1 July 2013)  Unknown (in respect of rights granted by a Conveyance dated 6 December 1989)  Unknown (in respect of rights reserved by a Conveyance dated 6 April 1978)  Unknown (in respect of rights granted by a Deed dated 21 December 2005)

Part 3: Names and addresses of those persons whose entitlement to enjoy private easements or rights may be extinguished, suspended, or interfered with			
Land Plans sheet No.	Plot Ref	Description of Land	Names of all those entitled to enjoy easements or other private rights over land (including private rights of navigation over water) which it is proposed shall be extinguished, suspended, or interfered with
24	24/4	Temporary possession and use of approximately 427 square metres of agricultural land, drain and hedgerow (west of Brackenborough Road, Little Grimsby)	Robert Michael Brader Manor Farm Little Grimsby Louth LN11 0UN (in respect of rights granted by a Transfer dated 1 July 2013)  Unknown (in respect of rights granted by a Conveyance dated 6 December 1989)  Unknown (in respect of rights reserved by a Conveyance dated 6 April 1978)  Unknown (in respect of rights granted by a Deed dated 21 December 2005)
24	24/9	Permanent acquisition of subsurface in approximately 1303 square metres of public road (Brackenborough Road) and verge (Little Grimsby)	Northern Powergrid Limited Lloyds Court 78 Grey Street Newcastle upon Tyne NE1 6AF (in respect of apparatus)
24	24/10	Permanent acquisition of subsurface in approximately 34840 square metres of agricultural land, hedgerow and drains	Lloyds Bank plc 25 Gresham Street London EC2V 7HN

	Part 3: Names and addresses of those persons whose entitlement to enjoy private easements or rights may be extinguished, suspended, or interfered with			
Land Plans sheet No.	Plot Ref	Description of Land	Names of all those entitled to enjoy easements or other private rights over land (including private rights of navigation over water) which it is proposed shall be extinguished, suspended, or interfered with	
		(south of Brackenborough Road, Little Grimsby)	(as Mortgagee for Mark Stewart Pridgeon) (in respect of land at Westfield Road, Yarburgh, Louth)	
24	24/11	Permanent acquisition of subsurface in approximately 24049 square metres of agricultural land, access track, drain and hedgerow (south of Brackenborough Road, Little Grimsby)	Lloyds Bank plc 25 Gresham Street London EC2V 7HN (as Mortgagee for Mark Stewart Pridgeon) (in respect of land at Westfield road, Yarburgh, Louth)  Unknown (in respect of rights granted by a Transfer dated 19 July 2019)	
25	25/1	Permanent acquisition of subsurface in approximately 5137 square metres of agricultural land and hedgerow (north west of Alvingham Road, Alvingham)	Lloyds Bank plc 25 Gresham Street London EC2V 7HN (as Mortgagee for Mark Stewart Pridgeon) (in respect of land at Westfield road, Yarburgh, Louth)  Unknown (in respect of rights granted by a Transfer dated 19 July 2019)	

	Part 3: Names and addresses of those persons whose entitlement to enjoy private easements or rights may be extinguished, suspended, or interfered with			
Land Plans sheet No.	Plot Ref	Description of Land	Names of all those entitled to enjoy easements or other private rights over land (including private rights of navigation over water) which it is proposed shall be extinguished, suspended, or interfered with	
25	25/2	Permanent acquisition of subsurface in approximately 2413 square metres of agricultural land and hedgerow (north west of Alvingham Road, Alvingham)	Lloyds Bank plc 25 Gresham Street London EC2V 7HN (as Mortgagee for Mark Stewart Pridgeon) (in respect of land at Westfield road, Yarburgh, Louth) Unknown (in respect of rights granted by a Transfer dated 19 July 2019)	
25	25/4	Permanent acquisition of subsurface in approximately 52002 square metres of agricultural land, access track, hedgerow and drain (north west of Alvingham Road, Alvingham)	Northern Powergrid Limited Lloyds Court 78 Grey Street Newcastle upon Tyne NE1 6AF (in respect of apparatus)	
25	25/6	Permanent acquisition of subsurface in approximately 1689 square metres of agricultural land, access track and hedgerow (north west of Alvingham Road, Alvingham)	Barclays Security Trustee Limited 1 Churchill Place London E14 5HP (as Mortgagee for John Harold Pridgeon) (in respect of land at Keddington)  Unknown (in respect of rights contained in a Transfer dated 23 September 1994)	

	Part 3: Names and addresses of those persons whose entitlement to enjoy private easements or rights may be extinguished, suspended, or interfered with			
Land Plans sheet No.	Plot Ref	Description of Land	Names of all those entitled to enjoy easements or other private rights over land (including private rights of navigation over water) which it is proposed shall be extinguished, suspended, or interfered with	
25	25/7	Permanent acquisition of subsurface in approximately 85797 square metres of agricultural land, hedgerows and drain (north of Alvingham Road, Alvingham)	National Gas Transmission plc National Grid House Warwick Technology Park Gallows Hill Warwick CV34 6DA (in respect of rights granted by Deeds dated 16 February 1973 and 26 June 1973)	
25	25/8	Permanent rights and temporary use of approximately 16578 square metres of public road (Alvingham Road) verges and drain (Alvingham)	Northern Powergrid Limited Lloyds Court 78 Grey Street Newcastle upon Tyne NE1 6AF (in respect of apparatus)	
26	26/5	Permanent acquisition of subsurface in approximately 9801 square metres of agricultural land and hedgerow (south of Alvingham Road, North Cockerington)	National Gas Transmission plc National Grid House Warwick Technology Park Gallows Hill Warwick CV34 6DA (in respect of rights granted by Deeds dated 16 February 1973 and 26 June 1973)	
26	26/11	Permanent acquisition of subsurface in approximately 149393 square metres of agricultural land, access track, drain	Anglian Water Services Limited Lancaster House Lancaster Way Ermine Business Park	

	Part 3: Names and addresses of those persons whose entitlement to enjoy private easements or rights may be extinguished, suspended, or interfered with			
Land Plans sheet No.	Plot Ref	Description of Land	Names of all those entitled to enjoy easements or other private rights over land (including private rights of navigation over water) which it is proposed shall be extinguished, suspended, or interfered with	
		(Green Dike), public bridleway (No.67/1), public footpath (No.68/1) and hedgerow (north of Louth Road, North Cockerington)	Huntingdon Cambridgeshire PE29 6XU (in respect of rights granted by a Deed dated 12 November 1976)  Northern Powergrid Limited Lloyds Court 78 Grey Street Newcastle upon Tyne NE1 6AF (in respect of apparatus)  Unknown (in respect of rights reserved by a Conveyance dated 11 October 1993)  Unknown (in respect of right reserved by a Conveyance dated 31 May 1985)  Unknown (in respect of rights granted by a Conveyance dated 7 March 1962)  Unknown (in respect of rights reserved by a Conveyance dated 6 April 1964)	
26	26/14	Permanent acquisition of subsurface in approximately 5245 square metres of agricultural land and hedgerow (north of Louth Road, North Cockerington)	National Gas Transmission plc National Grid House Warwick Technology Park Gallows Hill Warwick	



	ok of Kelefelice			
	Part 3: Names and addresses of those persons whose entitlement to enjoy private easements or rights may be extinguished, suspended, or interfered with			
Land Plans sheet No.	Plot Ref	Description of Land	Names of all those entitled to enjoy easements or other private rights over land (including private rights of navigation over water) which it is proposed shall be extinguished, suspended, or interfered with	
			CV34 6DA (in respect of rights granted by a Deed dated 22 May 1973)	
27	27/1	Permanent acquisition of subsurface in approximately 5055 square metres of agricultural land (north of Louth Road, North Cockerington)	National Gas Transmission plc National Grid House Warwick Technology Park Gallows Hill Warwick CV34 6DA (in respect of rights granted by a Deed dated 22 May 1973)	
27	27/2	Permanent acquisition of subsurface in approximately 4001 square metres of agricultural land and hedgerow (north of Louth Road, North Cockerington)	National Gas Transmission plc National Grid House Warwick Technology Park Gallows Hill Warwick CV34 6DA (in respect of rights granted by a Deed dated 22 May 1973)	
27	27/3	Permanent acquisition of subsurface in approximately 20358 square metres of agricultural land and hedgerow (north of Louth Road, North Cockerington)	National Gas Transmission plc National Grid House Warwick Technology Park Gallows Hill Warwick CV34 6DA (in respect of rights granted by a Deed dated 8 February 1973)  Northern Powergrid Limited Lloyds Court	

	Part 3: Names and addresses of those persons whose entitlement to enjoy private easements or rights may be extinguished, suspended, or interfered with				
Land Plans sheet No.	Plot Ref	Description of Land	Names of all those entitled to enjoy easements or other private rights over land (including private rights of navigation over water) which it is proposed shall be extinguished, suspended, or interfered with		
			78 Grey Street Newcastle upon Tyne NE1 6AF (in respect of apparatus)		
27	27/4	Permanent acquisition of subsurface in approximately 9897 square metres of agricultural land (north of Louth Road, North Cockerington)	National Gas Transmission plc National Grid House Warwick Technology Park Gallows Hill Warwick CV34 6DA (in respect of rights granted by a Deed dated 8 February 1973)		
27	27/5	Permanent acquisition of subsurface in approximately 295 square metres of hedgerow and access track (north of Louth Road, North Cockerington)	National Gas Transmission plc National Grid House Warwick Technology Park Gallows Hill Warwick CV34 6DA (in respect of rights granted by a Deed dated 8 February 1973)		
27	27/6	Permanent acquisition of subsurface in approximately 1497 square metres of public road (Louth Road), verge and hedgerow (North Cockerington)	BT Limited 1 Braham Street London E1 8EE (in respect of apparatus)  Northern Powergrid Limited		

	Part 3: Names and addresses of those persons whose entitlement to enjoy private easements or rights may be extinguished, suspended, or interfered with				
Land Plans sheet No.	Plot Ref	Description of Land	Names of all those entitled to enjoy easements or other private rights over land (including private rights of navigation over water) which it is proposed shall be extinguished, suspended, or interfered with		
			Lloyds Court 78 Grey Street Newcastle upon Tyne NE1 6AF (in respect of apparatus)		
27	27/8	Permanent acquisition of subsurface in approximately 1953 square metres of public road (Mill Hill Way), verge, drain and access splay (North Cockerington)	BT Limited 1 Braham Street London E1 8EE (in respect of apparatus)  Northern Powergrid Limited Lloyds Court 78 Grey Street Newcastle upon Tyne NE1 6AF (in respect of apparatus)		
27	27/9	Permanent acquisition of subsurface in approximately 37383 square metres of agricultural land and hedgerow (south of Red Leas Lane, North Cockerington)	National Gas Transmission plc National Grid House Warwick Technology Park Gallows Hill Warwick CV34 6DA (in respect of rights granted by a Deed dated 8 February 1973) Northern Powergrid Limited		

Land Plans sheet No.	Plot Ref	Description of Land	Names of all those entitled to enjoy easements or other private rights over land (including private rights of navigation over water) which it is proposed shall be extinguished, suspended, or interfered with
			Lloyds Court 78 Grey Street Newcastle upon Tyne NE1 6AF (in respect of apparatus)
27	27/12	Permanent acquisition of subsurface in approximately 27090 square metres of agricultural land and hedgerow (south of Red Leas Lane, North Cockerington)	National Gas Transmission plc National Grid House Warwick Technology Park Gallows Hill Warwick CV34 6DA (in respect of rights granted by a Deed dated 8 February 1973)
28	28/1	Permanent acquisition of subsurface in approximately 1254 square metres of agricultural land, drain and hedgerow (south of Red Leas Lane, South Cockerington)	National Gas Transmission plc National Grid House Warwick Technology Park Gallows Hill Warwick CV34 6DA (in respect of rights granted by a Deed dated 8 February 1973)
28	28/4	Permanent acquisition of subsurface in approximately 16036 square metres of agricultural land and hedgerow (south of Red Leas Lane, South Cockerington)	Northern Powergrid Limited Lloyds Court 78 Grey Street Newcastle upon Tyne NE1 6AF (in respect of apparatus)

	Part 3: Names and addresses of those persons whose entitlement to enjoy private easements or rights may be extinguished, suspended, or interfered with			
Land Plans sheet No.	Plot Ref	Description of Land	Names of all those entitled to enjoy easements or other private rights over land (including private rights of navigation over water) which it is proposed shall be extinguished, suspended, or interfered with	
28	28/5	Permanent acquisition of subsurface in approximately 16835 square metres of agricultural land and hedgerow (south of Red Leas Lane, South Cockerington)	Northern Powergrid Limited Lloyds Court 78 Grey Street Newcastle upon Tyne NE1 6AF (in respect of apparatus)	
28	28/6	Permanent acquisition of subsurface in approximately 1424 square metres of public road (Red Leas Lane), drain and verge (South Cockerington)	BT Limited 1 Braham Street London E1 8EE (in respect of apparatus)	
28	28/9	Temporary possession and use of approximately 323 square metres of public road (Red Leas Lane), drain (Harrowsea Drain) and verge (South Cockerington)	BT Limited 1 Braham Street London E1 8EE (in respect of apparatus)	
28	28/15	Permanent acquisition of subsurface in approximately 2270 square metres of public road (Marsh Lane), verge and hedgerow (South Cockerington)	BT Limited 1 Braham Street London E1 8EE (in respect of apparatus)	

	Part 3: Names and addresses of those persons whose entitlement to enjoy private easements or rights may be extinguished, suspended, or interfered with			
Land Plans sheet No.	Plot Ref	Description of Land	Names of all those entitled to enjoy easements or other private rights over land (including private rights of navigation over water) which it is proposed shall be extinguished, suspended, or interfered with	
			Northern Powergrid Limited Lloyds Court 78 Grey Street Newcastle upon Tyne NE1 6AF (in respect of apparatus)	
28	28/16	Permanent acquisition of subsurface in approximately 28451 square metres of agricultural land and drain (south of Marsh Lane, South Cockerington)	Northern Powergrid Limited Lloyds Court 78 Grey Street Newcastle upon Tyne NE1 6AF (in respect of apparatus)	
29	29/9	Permanent acquisition of subsurface in approximately 2195 square metres of public road (Pick Hill Lane), drain, verges and hedgerow (Grimoldby)	BT Limited 1 Braham Street London E1 8EE (in respect of apparatus)  Northern Powergrid Limited Lloyds Court 78 Grey Street Newcastle upon Tyne NE1 6AF (in respect of apparatus)	

Part 3: Names and addresses of those persons whose entitlement to enjoy private easements or rights may be extinguished, suspended, or interfered with			
Land Plans sheet No.	Plot Ref	Description of Land	Names of all those entitled to enjoy easements or other private rights over land (including private rights of navigation over water) which it is proposed shall be extinguished, suspended, or interfered with
29	29/10	Permanent acquisition of subsurface in approximately 52550 square metres of agricultural land and hedgerow (south of Pick Hill Lane, Grimoldby)	Lloyds Bank plc 25 Gresham Street London EC2V 7HN (as Mortgagee for Matthew Raymond Graves) (in respect of Pickhill Farm, Pickhill Lane, Grimoldby, Louth, LN11 8TH)
29	29/15	Permanent acquisition of subsurface in approximately 34440 square metres of agricultural land, access track, drain and hedgerow (south east of Pick Hill Lane, Grimoldby)	Anglian Water Services Limited Lancaster House Lancaster Way Ermine Business Park Huntingdon Cambridgeshire PE29 6XU (in respect of rights granted by a Deed dated 20 November 1980)  Network Rail Limited Waterloo General Office London SE1 8SW (in respect of rights reserved by a Conveyance dated 28 January 1965)  Northern Powergrid Limited Lloyds Court 78 Grey Street Newcastle upon Tyne NE1 6AF (in respect of apparatus)

	Part 3: Names and addresses of those persons whose entitlement to enjoy private easements or rights may be extinguished, suspended, or interfered with			
Land Plans sheet No.	Plot Ref	Description of Land	Names of all those entitled to enjoy easements or other private rights over land (including private rights of navigation over water) which it is proposed shall be extinguished, suspended, or interfered with	
30	30/1	Permanent acquisition of subsurface in approximately 6747 square metres of agricultural land and hedgerow (north of Manby Middlegate, B1200, Saltfleetby St Peter)	Anglian Water Services Limited Lancaster House Lancaster Way Ermine Business Park Huntingdon Cambridgeshire PE29 6XU (in respect of rights granted by a Deed dated 20 November 1980)  Network Rail Limited Waterloo General Office London SE1 8SW (in respect of rights reserved by a Conveyance dated 28 January 1965)	
30	30/2	Permanent acquisition of subsurface in approximately 29708 square metres of agricultural land and hedgerow (north of Manby Middlegate, B1200, Saltfleetby St Peter)	Anglian Water Services Limited Lancaster House Lancaster Way Ermine Business Park Huntingdon Cambridgeshire PE29 6XU (in respect of rights granted by a Deed dated 20 November 1980)  Network Rail Limited Waterloo General Office London SE1 8SW (in respect of rights reserved by a Conveyance dated 28 January 1965)	

	Part 3: Names and addresses of those persons whose entitlement to enjoy private easements or rights may be extinguished, suspended, or interfered with			
Land Plans sheet No.	Plot Ref	Description of Land	Names of all those entitled to enjoy easements or other private rights over land (including private rights of navigation over water) which it is proposed shall be extinguished, suspended, or interfered with	
30	30/3	Temporary possession and use of approximately 177 square metres of verge and drain (north of Manby Middlegate, B1200, Saltfleetby St Peter)	BT Limited 1 Braham Street London E1 8EE (in respect of apparatus)	
30	30/4	Temporary possession and use of approximately 95 square metres of drain and verge (north of Manby Middlegate, B1200, Saltfleetby St Peter)	BT Limited 1 Braham Street London E1 8EE (in respect of apparatus)	
30	30/5	Temporary possession and use of approximately 519 square metres of agricultural land and verge (north of Manby Middlegate, B1200, Saltfleetby St Peter)	Anglian Water Services Limited Lancaster House Lancaster Way Ermine Business Park Huntingdon Cambridgeshire PE29 6XU (in respect of rights granted by a Deed dated 20 November 1980)  Network Rail Limited Waterloo General Office London SE1 8SW (in respect of rights reserved by a Conveyance dated 28 January 1965)	

	Part 3: Names and addresses of those persons whose entitlement to enjoy private easements or rights may be extinguished, suspended, or interfered with			
Land Plans sheet No.	Plot Ref	Description of Land	Names of all those entitled to enjoy easements or other private rights over land (including private rights of navigation over water) which it is proposed shall be extinguished, suspended, or interfered with	
30	30/6	Permanent acquisition of subsurface in approximately 9998 square metres of agricultural land and verge (north of Manby Middlegate, B1200, Saltfleetby St Peter)	Anglian Water Services Limited Lancaster House Lancaster Way Ermine Business Park Huntingdon Cambridgeshire PE29 6XU (in respect of rights granted by a Deed dated 20 November 1980)  Network Rail Limited Waterloo General Office London SE1 8SW (in respect of rights reserved by a Conveyance dated 28 January 1965)	
30	30/7	Permanent acquisition of subsurface in approximately 524 square metres of agricultural land, hedgerow and drain (south of Manby Middlegate, B1200, Saltfleetby St Peter)	Unknown (in respect of rights reserved by a Transfer dated 29 September 1995)	
30	30/9	Permanent acquisition of subsurface in approximately 1831 square metres of public road (Manby Middlegate, B1200) access splay, drain and verge (Saltfleetby St Peter)	BT Limited 1 Braham Street London E1 8EE (in respect of apparatus)  Northern Powergrid Limited Lloyds Court 78 Grey Street	

	Part 3: Names and addresses of those persons whose entitlement to enjoy private easements or rights may be extinguished, suspended, or interfered with				
Land Plans sheet No.	Plot Ref	Description of Land	Names of all those entitled to enjoy easements or other private rights over land (including private rights of navigation over water) which it is proposed shall be extinguished, suspended, or interfered with		
			Newcastle upon Tyne NE1 6AF (in respect of apparatus)		
30	30/19	Permanent acquisition of subsurface in approximately 245 square metres of agricultural land and drain (south of Green Lane, Saltfleetby St Peter)	Lincoln Diocesan Trust and Board of Finance Limited Edward King House Minster Yard Lincoln LN2 1PU (in respect of rights reserved by a Conveyance dated 10 October 2000)		
31	31/15	Permanent acquisition of subsurface in approximately 1201 square metres of public road (Thacker Bank), access splay and verge (Great Carlton)	Northern Powergrid Limited Lloyds Court 78 Grey Street Newcastle upon Tyne NE1 6AF (in respect of apparatus)		
31	31/16	Permanent acquisition of subsurface in approximately 10091 square metres of agricultural land, hedgerow and drain (south east of Thacker Bank, Great Carlton)	The Agricultural Mortgage Corporation plc Keens House Anton Mill Road Andover Hampshire SP10 2NQ (as Mortgagee for David Alwin Spetch) (in respect of Carlton Grange, Saltfleetby, Louth, LN11 7TX		

# Part 3: Names and addresses of those persons whose entitlement to enjoy private easements or rights may be extinguished, suspended, or interfered with

suspended	l, or interfer	ed with	
Land Plans sheet No.	Plot Ref	Description of Land	Names of all those entitled to enjoy easements or other private rights over land (including private rights of navigation over water) which it is proposed shall be extinguished, suspended, or interfered with
31	31/17	Permanent acquisition of subsurface in approximately 35035 square metres of agricultural land (south east of Thacker Bank, Great Carlton)	The Agricultural Mortgage Corporation plc Keens House Anton Mill Road Andover Hampshire SP10 2NQ (as Mortgagee for David Alwin Spetch) (in respect of Carlton Grange, Saltfleetby, Louth, LN11 7TX)
31	31/20	Permanent acquisition of subsurface in approximately 2563 square metres of agricultural land and drain (south east of Thacker Bank, Great Carlton)	The Agricultural Mortgage Corporation plc Keens House Anton Mill Road Andover Hampshire SP10 2NQ (as Mortgagee for David Alwin Spetch) (in respect of Carlton Grange, Saltfleetby, Louth, LN11 7TX)
31	31/21	Permanent acquisition of subsurface in approximately 276 square metres of embankment (south east of Thacker Bank, Great Carlton)	The Agricultural Mortgage Corporation plc Keens House Anton Mill Road Andover Hampshire SP10 2NQ (as Mortgagee for David Alwin Spetch) (in respect of Carlton Grange, Saltfleetby, Louth, LN11 7TX)

	Part 3: Names and addresses of those persons whose entitlement to enjoy private easements or rights may be extinguished, suspended, or interfered with			
Land Plans sheet No.	Plot Ref	Description of Land	Names of all those entitled to enjoy easements or other private rights over land (including private rights of navigation over water) which it is proposed shall be extinguished, suspended, or interfered with	
31	31/23	Permanent acquisition of subsurface in approximately 454 square metres of access track and public footpath (No.193/1) (south east of Thacker Bank, Great Carlton)	The Agricultural Mortgage Corporation plc Keens House Anton Mill Road Andover Hampshire SP10 2NQ (as Mortgagee for David Alwin Spetch) (in respect of Carlton Grange, Saltfleetby, Louth, LN11 7TX)	
31	31/24	Permanent acquisition of subsurface in approximately 11851 square metres of agricultural land, access track, embankment and hedgerow (south east of Thacker Bank, Great Carlton)	HSBC UK Bank plc 1 Centenary Square Birmingham B1 1HQ (as Mortgagee for Charles Edward Stubbs and Robert John Stubbs) (in respect of land at Gayton Le Marsh, Alford)  National Gas Transmission plc National Grid House Warwick Technology Park Gallows Hill Warwick CV34 6DA (in respect of rights granted by a Deed dated 25 September 1987)	
31	31/25	Permanent acquisition of subsurface in approximately 6333 square metres of agricultural land (south east of Thacker Bank, Great Carlton)	HSBC UK Bank plc 1 Centenary Square Birmingham B1 1HQ	

Land Plans sheet No.	Plot Ref	Description of Land	Names of all those entitled to enjoy easements or other private rights over land (including private rights of navigation over water) which it is proposed shall be extinguished, suspended, or interfered with
			(as Mortgagee for Charles Edward Stubbs and Robert John Stubbs) (in respect of land at Gayton Le Marsh, Alford)  National Gas Transmission plc National Grid House Warwick Technology Park Gallows Hill Warwick CV34 6DA (in respect of rights granted by a Deed dated 25 September 1987)
32	32/1	Permanent acquisition of subsurface in approximately 91525 square metres of agricultural land, drains and hedgerow (north west of Slates Farm, Gayton Le Marsh)	HSBC UK Bank plc 1 Centenary Square Birmingham B1 1HQ (as Mortgagee for Charles Edward Stubbs and Robert John Stubbs) (in respect of land at Gayton Le Marsh, Alford)  National Gas Transmission plc National Grid House Warwick Technology Park Gallows Hill Warwick CV34 6DA (in respect of rights granted by a Deed dated 25 September 1987)

	Part 3: Names and addresses of those persons whose entitlement to enjoy private easements or rights may be extinguished, suspended, or interfered with			
Land Plans sheet No.	Plot Ref	Description of Land	Names of all those entitled to enjoy easements or other private rights over land (including private rights of navigation over water) which it is proposed shall be extinguished, suspended, or interfered with	
32	32/2	Permanent acquisition of subsurface in approximately 92336 square metres of agricultural land, drains and hedgerow (north of Slates Farm, Gayton Le Marsh)	British Rail Pension Trustee Company Limited 100 Liverpool Street London EC2M 2AT (in respect of rights granted by a Conveyance dated 11 October 1982)	
33	33/1	Permanent acquisition of subsurface in approximately 6396 square metres of agricultural land and drain (west of Great Eau, Will Row)	British Rail Pension Trustee Company Limited 100 Liverpool Street London EC2M 2AT (in respect of rights granted by a Conveyance dated 11 October 1982)	
33	33/2	Permanent acquisition of subsurface in approximately 29688 square metres of agricultural land and drain (west of Great Eau, Will Row)	British Rail Pension Trustee Company Limited 100 Liverpool Street London EC2M 2AT (in respect of rights granted by a Conveyance dated 11 October 1982)  National Gas Transmission plc National Grid House Warwick Technology Park Gallows Hill Warwick CV34 6DA (in respect of rights granted by a Deed dated 18 April 1973)	

	Part 3: Names and addresses of those persons whose entitlement to enjoy private easements or rights may be extinguished, suspended, or interfered with			
Land Plans sheet No.	Plot Ref	Description of Land	Names of all those entitled to enjoy easements or other private rights over land (including private rights of navigation over water) which it is proposed shall be extinguished, suspended, or interfered with	
33	33/3	Permanent acquisition of subsurface in approximately 57086 square metres of agricultural land and drain (Old Engine Drain) and hedgerow (west of Great Eau, Will Row)	Barclays Security Trustee Limited 1 Churchill Place London E14 5HP (as Mortgagee for Alistair Donald Harvey) (in respect of land at Gayton Le Marsh, Alford)  National Gas Transmission plc National Grid House Warwick Technology Park Gallows Hill Warwick CV34 6DA (in respect of rights granted by Deeds dated 30 January 1973 and dated 28 February 1973)	
33	33/4	Permanent acquisition of subsurface in approximately 2935 square metres of embankment and agricultural land (west of Great Eau, Will Row)	British Rail Pension Trustee Company Limited 100 Liverpool Street London EC2M 2AT (in respect of rights granted by a Conveyance dated 11 October 1982)  National Gas Transmission plc National Grid House Warwick Technology Park Gallows Hill Warwick CV34 6DA (in respect of rights granted by a Deed dated 18 April 1973)	

	Part 3: Names and addresses of those persons whose entitlement to enjoy private easements or rights may be extinguished, suspended, or interfered with				
Land Plans sheet No.	Plot Ref	Description of Land	Names of all those entitled to enjoy easements or other private rights over land (including private rights of navigation over water) which it is proposed shall be extinguished, suspended, or interfered with		
33	33/7	Permanent acquisition of subsurface in approximately 3437 square metres of agricultural land and access track (east of Great Eau, Will Row)	Lloyds Bank plc 25 Gresham Street London EC2V 7HN (as Mortgagee for Robert Anthony David Unsworth) (in respect of land at Neves Farm, Grove Road, Theddlethorpe, Mablethorpe)  The Agricultural Mortgage Corporation plc Keens House Anton Mill Road Andover Hampshire SP10 2NQ (as Mortgagee for Robert Anthony David Unsworth) (in respect of land at Neves Farm, Grove Road, Theddlethorpe, Mablethorpe)		
33	33/9	Permanent acquisition of subsurface in approximately 39185 square metres of agricultural land, hedgerow, drain and private road (east of Great Eau, Will Row)	BT Limited 1 Braham Street London E1 8EE (in respect of apparatus)  Northern Powergrid Limited Lloyds Court 78 Grey Street		

	Part 3: Names and addresses of those persons whose entitlement to enjoy private easements or rights may be extinguished, suspended, or interfered with			
Land Plans sheet No.	Plot Ref	Description of Land	Names of all those entitled to enjoy easements or other private rights over land (including private rights of navigation over water) which it is proposed shall be extinguished, suspended, or interfered with	
			Newcastle upon Tyne NE1 6AF (in respect of apparatus)  The Agricultural Mortgage Corporation plc Keens House Anton Mill Road Andover Hampshire SP10 2NQ (as Mortgagee for Robert Anthony David Unsworth) (in respect of land on the South East side of Grove Road, Theddlethorpe)	
33	33/10	Permanent acquisition of subsurface in approximately 3811 square metres of agricultural land, hedgerow and drain (south of Grove Road, Will Row)	Lloyds Bank plc 25 Gresham Street London EC2V 7HN (as Mortgagee for Robert Anthony David Unsworth) (in respect of land at Neves Farm, Grove Road, Theddlethorpe, Mablethorpe)  The Agricultural Mortgage Corporation plc Keens House Anton Mill Road Andover Hampshire SP10 2NQ (as Mortgagee for Robert Anthony David Unsworth)	

Land Plans sheet No.	Plot Ref	Description of Land	Names of all those entitled to enjoy easements or other private rights over land (including private rights of navigation over water) which it is proposed shall be extinguished, suspended, or interfered with
			(in respect of land at Neves Farm, Grove Road, Theddlethorpe, Mablethorpe)
33	33/11	Permanent acquisition of subsurface in approximately 4425 square metres of agricultural land, drain and hedgerow (south of Grove Road, Will Row)	The Agricultural Mortgage Corporation plc Keens House Anton Mill Road Andover Hampshire SP10 2NQ (as Mortgagee for Simon Greville Howell, Adrian Joseph Howell and Julian Clive Howell) (in respect of land at Theddlethorpe, Mablethorpe)
33	33/12	Permanent acquisition of subsurface in approximately 66 square metres of agricultural land and underground pipeline (south of Grove Road, Will Row)	The Agricultural Mortgage Corporation plc Keens House Anton Mill Road Andover Hampshire SP10 2NQ (as Mortgagee for Simon Greville Howell, Adrian Joseph Howell and Julian Clive Howell) (in respect of land at Theddlethorpe, Mablethorpe)

	Part 3: Names and addresses of those persons whose entitlement to enjoy private easements or rights may be extinguished, suspended, or interfered with			
Land Plans sheet No.	Plot Ref	Description of Land	Names of all those entitled to enjoy easements or other private rights over land (including private rights of navigation over water) which it is proposed shall be extinguished, suspended, or interfered with	
33	33/13	Permanent acquisition of subsurface in approximately 2674 square metres of agricultural land (south of Grove Road, Will Row)	The Agricultural Mortgage Corporation plc Keens House Anton Mill Road Andover Hampshire SP10 2NQ (as Mortgagee for Simon Greville Howell, Adrian Joseph Howell and Julian Clive Howell) (in respect of land at Theddlethorpe, Mablethorpe)	
34	34/1	Permanent acquisition of subsurface in approximately 1357 square metres of agricultural land (south of Grove Road, Theddlethorpe All Saints)	The Agricultural Mortgage Corporation plc Keens House Anton Mill Road Andover Hampshire SP10 2NQ (as Mortgagee for Simon Greville Howell, Adrian Joseph Howell and Julian Clive Howell) (in respect of land at Theddlethorpe, Mablethorpe)	
34	34/2	Permanent acquisition of subsurface in approximately 36 square metres of agricultural land and underground pipeline (south of Grove Road, Theddlethorpe All Saints)	The Agricultural Mortgage Corporation plc Keens House Anton Mill Road Andover Hampshire SP10 2NQ	

	Part 3: Names and addresses of those persons whose entitlement to enjoy private easements or rights may be extinguished, suspended, or interfered with				
Land Plans sheet No.	Plot Ref	Description of Land	Names of all those entitled to enjoy easements or other private rights over land (including private rights of navigation over water) which it is proposed shall be extinguished, suspended, or interfered with		
			(as Mortgagee for Simon Greville Howell, Adrian Joseph Howell and Julian Clive Howell) (in respect of land at Theddlethorpe, Mablethorpe)		
34	34/3	Permanent acquisition of subsurface in approximately 4458 square metres of agricultural land, drain and hedgerow (south of Grove Road, Theddlethorpe All Saints)	The Agricultural Mortgage Corporation plc Keens House Anton Mill Road Andover Hampshire SP10 2NQ (as Mortgagee for Simon Greville Howell, Adrian Joseph Howell and Julian Clive Howell) (in respect of land at Theddlethorpe, Mablethorpe)		
34	34/4	Permanent acquisition of subsurface in approximately 272 square metres of agricultural land, drain and hedgerow (south of Grove Road, Theddlethorpe All Saints)	Lincoln Diocesan Trust and Board of Finance Limited Edward King House Minster Yard Lincoln LN2 1PU (in respect of rights reserved by a Transfer dated 12 October 2015)  The Agricultural Mortgage Corporation plc Keens House Anton Mill Road Andover Hampshire SP10 2NQ		

Land Plans sheet No.	Plot Ref	Description of Land	Names of all those entitled to enjoy easements or other private rights over land (including private rights of navigation over water) which it is proposed shall be extinguished, suspended, or interfered with
			(as Mortgagee for Simon Greville Howell, Julian Clive Howell and Adrian Joseph Howell) (in respect of land on the south east side of Grove Road, Theddlethorpe)
34	34/5	Permanent acquisition of subsurface in approximately 422 square metres of agricultural land, drain and hedgerow (south of Grove Road, Theddlethorpe All Saints)	The Agricultural Mortgage Corporation plc Keens House Anton Mill Road Andover Hampshire SP10 2NQ (as Mortgagee for Simon Greville Howell, Adrian Joseph Howell and Julian Clive Howell) (in respect of land at Theddlethorpe, Mablethorpe)
34	34/6	Permanent acquisition of subsurface in approximately 144 square metres of agricultural land, drain and hedgerow (south of Grove Road, Theddlethorpe All Saints)	The Agricultural Mortgage Corporation plc Keens House Anton Mill Road Andover Hampshire SP10 2NQ (as Mortgagee for Simon Greville Howell, Adrian Joseph Howell and Julian Clive Howell) (in respect of land at Theddlethorpe, Mablethorpe)



Land Plans sheet No.	Plot Ref	Description of Land	Names of all those entitled to enjoy easements or other private rights over land (including private rights of navigation over water) which it is proposed shall be extinguished, suspended, or interfered with
34	34/7	Permanent acquisition of subsurface in approximately 11 square metres of agricultural land, underground pipeline, drain and hedgerow (south of Grove Road, Theddlethorpe All Saints)	The Agricultural Mortgage Corporation plc Keens House Anton Mill Road Andover Hampshire SP10 2NQ (as Mortgagee for Simon Greville Howell, Adrian Joseph Howell and Julian Clive Howell) (in respect of land at Theddlethorpe, Mablethorpe)
34	34/8	Permanent acquisition of subsurface in approximately 25 square metres of agricultural land, drain and hedgerow (south of Grove Road, Theddlethorpe All Saints)	Lincoln Diocesan Trust and Board of Finance Limited Edward King House Minster Yard Lincoln LN2 1PU (in respect of rights reserved by a Transfer dated 12 October 2015)  The Agricultural Mortgage Corporation plc Keens House Anton Mill Road Andover Hampshire SP10 2NQ (as Mortgagee for Simon Greville Howell, Julian Clive Howell and Adriar Joseph Howell) (in respect of land on the south east side of Grove Road, Theddlethorpe

	Part 3: Names and addresses of those persons whose entitlement to enjoy private easements or rights may be extinguished, suspended, or interfered with			
Land Plans sheet No.	Plot Ref	Description of Land	Names of all those entitled to enjoy easements or other private rights over land (including private rights of navigation over water) which it is proposed shall be extinguished, suspended, or interfered with	
34	34/10	Permanent acquisition of subsurface in approximately 13140 square metres of agricultural land, drain and hedgerow (south of Grove Road, Theddlethorpe All Saints)	Lincoln Diocesan Trust and Board of Finance Limited Edward King House Minster Yard Lincoln LN2 1PU (in respect of rights reserved by a Transfer dated 12 October 2015)  The Agricultural Mortgage Corporation plc Keens House Anton Mill Road Andover Hampshire SP10 2NQ (as Mortgagee for Simon Greville Howell, Julian Clive Howell and Adrian Joseph Howell) (in respect of land on the south east side of Grove Road, Theddlethorpe)	
34	34/11	Permanent acquisition of subsurface in approximately 7956 square metres of agricultural land, drain and hedgerow (south of Groves Road, Theddlethorpe All Saints)	The Agricultural Mortgage Corporation plc Keens House Anton Mill Road Andover Hampshire SP10 2NQ (as Mortgagee for Robert Anthony David Unsworth) (in respect of land on the South East side of Grove Road, Theddlethorpe)	



	Part 3: Names and addresses of those persons whose entitlement to enjoy private easements or rights may be extinguished, suspended, or interfered with				
Land Plans sheet No.	Plot Ref	Description of Land	Names of all those entitled to enjoy easements or other private rights over land (including private rights of navigation over water) which it is proposed shall be extinguished, suspended, or interfered with		
34	34/17	Permanent acquisition of subsurface in approximately 931 square metres of public road (Mill Road), verges and hedgerow (Theddlethorpe All Saints)	BT Limited 1 Braham Street London E1 8EE (in respect of apparatus)		
34	34/18	Permanent acquisition of subsurface in approximately 258 square metres of public road (Mill Road), verge, hedgerow and drain (Theddlethorpe All Saints)	BT Limited 1 Braham Street London E1 8EE (in respect of apparatus)  Northern Powergrid Limited Lloyds Court 78 Grey Street Newcastle upon Tyne NE1 6AF (in respect of apparatus)		
34	34/19	Permanent acquisition of subsurface in approximately 17256 square metres of agricultural land, drain and verge (east of Mill Road, Theddlethorpe All Saints)	Unknown (in respect of rights reserved by a Transfer dated 13 October 2000)		
34	34/21	Permanent acquisition of subsurface in approximately 256 square metres of agricultural land and underground	Law Debenture Trust Corporation P.L.C. (The) 8th Floor 100 Bishopsgate London		

	Part 3: Names and addresses of those persons whose entitlement to enjoy private easements or rights may be extinguished, suspended, or interfered with				
Land Plans sheet No.	Plot Ref	Description of Land	Names of all those entitled to enjoy easements or other private rights over land (including private rights of navigation over water) which it is proposed shall be extinguished, suspended, or interfered with		
		pipeline (east of Mill Road, Theddlethorpe All Saints)	EC2N 4AG (in respect of a registered charge contained in a Debenture dated 17 May 2021)		
34	34/22	Permanent acquisition of subsurface in approximately 20033 square metres of agricultural land, drain and verge (east of Mill Road, Theddlethorpe All Saints)	Northern Powergrid Limited Lloyds Court 78 Grey Street Newcastle upon Tyne NE1 6AF (in respect of apparatus)		
34	34/23	Permanent acquisition of subsurface in approximately 5800 square metres of agricultural land, public footpath (No.249/1) and drain (east of Mill Road, Theddlethorpe All Saints)	Unknown (in respect of rights granted by a Conveyance dated 21 June 1989)		
35	35/4	Temporary possession and use of approximately 34 square metres of residential garden, drain and hedgerow (west of Mablethorpe Road, A1031, Theddlethorpe St Helen)	Northern Powergrid Limited Lloyds Court 78 Grey Street Newcastle upon Tyne NE1 6AF (in respect of apparatus)		

Land Plans sheet No.	Plot Ref	Description of Land	Names of all those entitled to enjoy easements or other private rights over land (including private rights of navigation over water) which it is proposed shall be extinguished, suspended, or interfered with
35	35/6	Temporary possession and use of approximately 381 square metres of access splay and verges (west of Mablethorpe Road, A1031, Theddlethorpe St Helen)	BT Limited 1 Braham Street London E1 8EE (in respect of apparatus)  Northern Powergrid Limited Lloyds Court 78 Grey Street Newcastle upon Tyne NE1 6AF (in respect of apparatus)
35	35/7	Permanent acquisition of subsurface in approximately 2029 square metres of public road (Mablethorpe Road, A1031) and verges (Theddlethorpe St Helen)	BT Limited 1 Braham Street London E1 8EE (in respect of apparatus)
35	35/9	Temporary possession and use of approximately 48 square metres of public road (Mablethorpe Road, A1031), verge and access splay (Theddlethorpe St Helen)	BT Limited 1 Braham Street London E1 8EE (in respect of apparatus)

	Part 3: Names and addresses of those persons whose entitlement to enjoy private easements or rights may be extinguished, suspended, or interfered with			
Land Plans sheet No.	Plot Ref	Description of Land	Names of all those entitled to enjoy easements or other private rights over land (including private rights of navigation over water) which it is proposed shall be extinguished, suspended, or interfered with	
35	35/11	Temporary possession and use of approximately 47 square metres of private road (Harpsbridge Lane) and verge (east of Mablethorpe Road, A1031, Theddlethorpe St Helen)	BT Limited 1 Braham Street London E1 8EE (in respect of apparatus)	
35	35/12	Permanent acquisition of subsurface in approximately 28066 square metres of agricultural land and hedgerow (east of Mablethorpe Road, A1031, Theddlethorpe St Helen)	Phillips 66 Limited 7th Floor 200-202 Aldersgate Street Barbican London EC1A 4HD (in respect of rights granted by a Deed dated 2 August 1971)	
35	35/13	Permanent acquisition of approximately 11238 square metres of agricultural land and hedgerow (east of Mablethorpe Road, A1031, Theddlethorpe St Helen)	Phillips 66 Limited 7th Floor 200-202 Aldersgate Street Barbican London EC1A 4HD (in respect of rights granted by a Deed dated 2 August 1971)	
35	35/14	Permanent acquisition of approximately 20186 square metres of agricultural land and hedgerow (east of Mablethorpe Road, A1031, Theddlethorpe St Helen)	Phillips 66 Limited 7th Floor 200-202 Aldersgate Street Barbican	

	Part 3: Names and addresses of those persons whose entitlement to enjoy private easements or rights may be extinguished, suspended, or interfered with				
Land Plans sheet No.	Plot Ref	Description of Land	Names of all those entitled to enjoy easements or other private rights over land (including private rights of navigation over water) which it is proposed shall be extinguished, suspended, or interfered with		
			London EC1A 4HD (in respect of rights granted by a Deed dated 2 August 1971)		
35	35/15	Permanent acquisition of subsurface in approximately 190 square metres of hedgerow (east of Mablethorpe Road, A1031, Theddlethorpe St Helen)	Phillips 66 Limited 7th Floor 200-202 Aldersgate Street Barbican London EC1A 4HD (in respect of rights granted by a Deed dated 2 August 1971)		
35	35/16	Permanent acquisition of subsurface in approximately 29 square metres of hedgerow (east of Mablethorpe Road, A1031, Theddlethorpe St Helen)	Phillips 66 Limited 7th Floor 200-202 Aldersgate Street Barbican London EC1A 4HD (in respect of rights granted by a Deed dated 2 August 1971)		
35	35/19	Permanent acquisition of subsurface in approximately 4776 square metres of agricultural land, copse and drain (east of Mablethorpe Road, A1031, Theddlethorpe St Helen)	Northern Powergrid (Yorkshire) Plc Lloyds Court 78 Grey Street Newcastle upon Tyne NE1 6AF		

	Part 3: Names and addresses of those persons whose entitlement to enjoy private easements or rights may be extinguished, suspended, or interfered with				
Land Plans sheet No.	Plot Ref	Description of Land	Names of all those entitled to enjoy easements or other private rights over land (including private rights of navigation over water) which it is proposed shall be extinguished, suspended, or interfered with		
			(in respect of rights granted by Deeds dated 13 September 1971, 3 March 1972, 20 September 1984, 27 May 1986, 15 January 1987 and 22 November 1991)		
			Unknown (in respect of rights granted by a Deed dated 10 July 1992)		
35	35/20	Permanent rights and temporary use of approximately 3150 square metres of private road, public footpath (No.253/1) drain (The Cut) and verge (east of Mablethorpe Road, A1031, Theddlethorpe St Helen)	Angus Energy plc Building 3 Chiswick Park 566 Chiswick High Street London W4 5YA (in respect of apparatus)  Northern Powergrid (Yorkshire) Plc Lloyds Court 78 Grey Street Newcastle upon Tyne NE1 6AF (in respect of rights granted by Deeds dated 13 September 1971, 3 March 1972, 20 September 1984, 27 May 1986, 15 January 1987 and 22 November 1991)  Northern Powergrid Limited Lloyds Court 78 Grey Street Newcastle upon Tyne NE1 6AF		



Land Plans sheet No.	Plot Ref	Description of Land	Names of all those entitled to enjoy easements or other private rights over land (including private rights of navigation over water) which it is proposed shall be extinguished, suspended, or interfered with
			(in respect of apparatus)  Unknown (in respect of rights granted by a Deed dated 10 July 1992)
35	35/21	Permanent acquisition of subsurface in approximately 863 square metres of agricultural land, copse, hedgerow and drain (east of Mablethorpe Road, A1031, Theddlethorpe St Helen)	Northern Powergrid (Yorkshire) Plc Lloyds Court 78 Grey Street Newcastle upon Tyne NE1 6AF (in respect of rights granted by Deeds dated 13 September 1971, 3 Marc 1972, 20 September 1984, 27 May 1986, 15 January 1987 and 22 November 1991)  Unknown (in respect of rights granted by a Deed dated 10 July 1992)
35	35/24	Permanent rights and temporary use of approximately 90 square metres of private road and verge (east of Mablethorpe Road, A1031, Theddlethorpe St Helen)	Northern Powergrid (Yorkshire) Plc Lloyds Court 78 Grey Street Newcastle upon Tyne NE1 6AF (in respect of rights granted by Deeds dated 13 September 1971, 3 Marc 1972, 20 September 1984, 27 May 1986, 15 January 1987 and 22 November 1991)

	Part 3: Names and addresses of those persons whose entitlement to enjoy private easements or rights may be extinguished, suspended, or interfered with				
Land Plans sheet No.	Plot Ref	Description of Land	Names of all those entitled to enjoy easements or other private rights over land (including private rights of navigation over water) which it is proposed shall be extinguished, suspended, or interfered with		
			Unknown (in respect of rights granted by a Deed dated 10 July 1992)		
35	35/25	Permanent rights and temporary use of approximately 4146 square metres of agricultural land and underground pipeline (east of Mablethorpe Road, A1031, Theddlethorpe St Helen)	Angus Energy plc Building 3 Chiswick Park 566 Chiswick High Street London W4 5YA (in respect of apparatus)  BT Limited 1 Braham Street London E1 8EE (in respect of apparatus)  Northern Powergrid (Yorkshire) Plc Lloyds Court 78 Grey Street Newcastle upon Tyne NE1 6AF (in respect of rights granted by Deeds dated 13 September 1971, 3 March 1972, 20 September 1984, 27 May 1986, 15 January 1987 and 22 November 1991)  Northern Powergrid Limited Lloyds Court 78 Grey Street		



	Part 3: Names and addresses of those persons whose entitlement to enjoy private easements or rights may be extinguished, suspended, or interfered with			
Land Plans sheet No.	Plot Ref	Description of Land	Names of all those entitled to enjoy easements or other private rights over land (including private rights of navigation over water) which it is proposed shall be extinguished, suspended, or interfered with	
			Newcastle upon Tyne NE1 6AF (in respect of apparatus)  Unknown (in respect of rights granted by a Deed dated 10 July 1992)	
35	35/26	Permanent rights and temporary use of approximately 37 square metres of agricultural land and underground pipeline (east of Mablethorpe Road, A1031, Theddlethorpe St Helen)	Northern Powergrid (Yorkshire) Plc Lloyds Court 78 Grey Street Newcastle upon Tyne NE1 6AF (in respect of rights granted by Deeds dated 13 September 1971, 3 March 1972, 20 September 1984, 27 May 1986, 15 January 1987 and 22 November 1991)  Unknown (in respect of rights granted by a Deed dated 10 July 1992)	
35	35/27	Permanent rights and temporary use of approximately 1800 square metres of hedgerow, verge, public footpath (No.253/1) and drain (The Cut) (east of Mablethorpe Road, A1031, Theddlethorpe St Helen)	Northern Powergrid (Yorkshire) Plc Lloyds Court 78 Grey Street Newcastle upon Tyne NE1 6AF (in respect of rights granted by Deeds dated 13 September 1971, 3 March 1972, 20 September 1984, 27 May 1986, 15 January 1987 and 22 November 1991)	

Plot Ref		A DECEMBER OF THE PROPERTY OF
T TOURS	Description of Land	Names of all those entitled to enjoy easements or other private rights over land (including private rights of navigation over water) which it is proposed shall be extinguished, suspended, or interfered with
		Unknown (in respect of rights granted by a Deed dated 10 July 1992)
35/29	Permanent rights and temporary use of approximately 3386 square metres of hardstanding, agricultural land, underground pipeline and hedgerow (east of Mablethorpe Road, A1031, Theddlethorpe St Helen)	Angus Energy plc Building 3 Chiswick Park 566 Chiswick High Street London W4 5YA (in respect of apparatus)
		BT Limited 1 Braham Street London E1 8EE (in respect of apparatus)
		Northern Powergrid (Yorkshire) Plc Lloyds Court 78 Grey Street Newcastle upon Tyne NE1 6AF (in respect of rights granted by Deeds dated 13 September 1971, 3 March 1972, 20 September 1984, 27 May 1986, 15 January 1987 and 22
	35/29	approximately 3386 square metres of hardstanding, agricultural land, underground pipeline and hedgerow (east of Mablethorpe Road, A1031,

	Part 3: Names and addresses of those persons whose entitlement to enjoy private easements or rights may be extinguished, suspended, or interfered with			
Land Plans sheet No.	Plot Ref	Description of Land	Names of all those entitled to enjoy easements or other private rights over land (including private rights of navigation over water) which it is proposed shall be extinguished, suspended, or interfered with	
			78 Grey Street Newcastle upon Tyne NE1 6AF (in respect of apparatus) Unknown (in respect of rights granted by a Deed dated 10 July 1992)	
35	35/30	Permanent rights and temporary use of approximately 1175 square metres of private road, underground pipeline and verge (east of Mablethorpe Road, A1031, Theddlethorpe St Helen)	Angus Energy plc Building 3 Chiswick Park 566 Chiswick High Street London W4 5YA (in respect of apparatus)  BT Limited 1 Braham Street London E1 8EE (in respect of apparatus)  Northern Powergrid (Yorkshire) Plc Lloyds Court 78 Grey Street Newcastle upon Tyne NE1 6AF	

	Part 3: Names and addresses of those persons whose entitlement to enjoy private easements or rights may be extinguished, suspended, or interfered with			
Land Plans sheet No.	Plot Ref	Description of Land	Names of all those entitled to enjoy easements or other private rights over land (including private rights of navigation over water) which it is proposed shall be extinguished, suspended, or interfered with	
			(in respect of rights granted by Deeds dated 13 September 1971, 3 March 1972, 20 September 1984, 27 May 1986, 15 January 1987 and 22 November 1991)  Northern Powergrid Limited Lloyds Court 78 Grey Street Newcastle upon Tyne NE1 6AF (in respect of apparatus)  Unknown (in respect of rights granted by a Deed dated 10 July 1992)	
35	35/31	Permanent acquisition of subsurface in approximately 4576 square metres of agricultural land, hedgerow and hardstanding (east of Mablethorpe Road, A1031, Theddlethorpe St Helen)	Northern Powergrid (Yorkshire) Plc Lloyds Court 78 Grey Street Newcastle upon Tyne NE1 6AF (in respect of rights granted by Deeds dated 13 September 1971, 3 March 1972, 20 September 1984, 27 May 1986, 15 January 1987 and 22 November 1991) Unknown (in respect of rights granted by a Deed dated 10 July 1992)	

	Part 3: Names and addresses of those persons whose entitlement to enjoy private easements or rights may be extinguished, suspended, or interfered with			
Land Plans sheet No.	Plot Ref	Description of Land	Names of all those entitled to enjoy easements or other private rights over land (including private rights of navigation over water) which it is proposed shall be extinguished, suspended, or interfered with	
35	35/32	Permanent rights and temporary use of approximately 1336 square metres of hardstanding and hedgerow (east of Mablethorpe Road, A1031, Theddlethorpe St Helen)	Angus Energy plc Building 3 Chiswick Park 566 Chiswick High Street London W4 5YA (in respect of apparatus)	
35	35/33	Permanent acquisition of subsurface in approximately 222 square metres of hardstanding (east of Mablethorpe Road, A1031, Theddlethorpe St Helen)	Northern Powergrid (Yorkshire) Plc Lloyds Court 78 Grey Street Newcastle upon Tyne NE1 6AF (in respect of rights granted by Deeds dated 13 September 1971, 3 March 1972, 20 September 1984, 27 May 1986, 15 January 1987 and 22 November 1991)  Unknown (in respect of rights granted by a Deed dated 10 July 1992)	
35	35/34	Permanent rights and temporary use of approximately 2172 square metres of private road, industrial apparatus and overground pipelines (east of Mablethorpe Road, A1031, Theddlethorpe St Helen)	Angus Energy plc Building 3 Chiswick Park 566 Chiswick High Street London W4 5YA (in respect of apparatus)	

	Part 3: Names and addresses of those persons whose entitlement to enjoy private easements or rights may be extinguished, suspended, or interfered with			
Land Plans sheet No.	Plot Ref	Description of Land	Names of all those entitled to enjoy easements or other private rights over land (including private rights of navigation over water) which it is proposed shall be extinguished, suspended, or interfered with	
35	35/36	Permanent rights and temporary use of approximately 8686 square metres of private road, public footpath (No.253/1), footbridge, drain and verge (east of Mablethorpe Road, A1031, Theddlethorpe St Helen)	BT Limited 1 Braham Street London E1 8EE (in respect of apparatus)  National Grid Electricity Distribution plc Avonbank Feeder Road Bristol Avon BS2 0TB (in respect of apparatus)  Northern Powergrid (Yorkshire) Plc Lloyds Court 78 Grey Street Newcastle upon Tyne NE1 6AF (in respect of rights granted by Deeds dated 13 September 1971, 3 March 1972, 20 September 1984, 27 May 1986, 15 January 1987 and 22 November 1991)  Northern Powergrid Limited Lloyds Court 78 Grey Street Newcastle upon Tyne NE1 6AF (in respect of apparatus)	



	Part 3: Names and addresses of those persons whose entitlement to enjoy private easements or rights may be extinguished, suspended, or interfered with				
Land Plans sheet No.	Plot Ref	Description of Land	Names of all those entitled to enjoy easements or other private rights over land (including private rights of navigation over water) which it is proposed shall be extinguished, suspended, or interfered with		
			Phillips 66 Limited 7th Floor 200-202 Aldersgate Street Barbican London EC1A 4HD (in respect of rights granted by a Deed dated 2 August 1971) Unknown (in respect of rights granted by a Deed dated 10 July 1992)		
35	35/37	Permanent acquisition of approximately 62374 square metres of industrial apparatus and hardstanding (east of Mablethorpe Road, A1031, Theddlethorpe St Helen)	Northern Powergrid (Yorkshire) Plc Lloyds Court 78 Grey Street Newcastle upon Tyne NE1 6AF (in respect of rights granted by Deeds dated 13 September 1971, 3 March 1972, 20 September 1984, 27 May 1986, 15 January 1987 and 22 November 1991)  Unknown (in respect of rights granted by a Deed dated 10 July 1992)		
35	35/39	Permanent rights and temporary use of approximately 245 square metres of hedgerow and drain (north of	Northern Powergrid (Yorkshire) Plc Lloyds Court 78 Grey Street		



	nes and addr l, or interfere		nt to enjoy private easements or rights may be extinguished,
Land Plans sheet No.	Plot Ref	Description of Land	Names of all those entitled to enjoy easements or other private rights over land (including private rights of navigation over water) which it is proposed shall be extinguished, suspended, or interfered with
		Mablethorpe Road, A1031, Theddlethorpe St Helen)	Newcastle upon Tyne NE1 6AF (in respect of rights granted by Deeds dated 13 September 1971, 3 March 1972, 20 September 1984, 27 May 1986, 15 January 1987 and 22 November 1991)  Unknown (in respect of rights granted by a Deed dated 10 July 1992)
35	35/41	Permanent rights and temporary use of approximately 2522 square metres of shrubland, drain and hedgerow (north of Mablethorpe Road, A1031, Theddlethorpe St Helen)	Northern Powergrid (Yorkshire) Plc Lloyds Court 78 Grey Street Newcastle upon Tyne NE1 6AF (in respect of rights granted by Deeds dated 13 September 1971, 3 March 1972, 20 September 1984, 27 May 1986, 15 January 1987 and 22 November 1991) Unknown (in respect of rights granted by a Deed dated 10 July 1992)
35	35/42	Temporary possession and use of approximately 12444 square metres of hardstanding, private road and hedgerow (east of Mablethorpe Road, A1031, Theddlethorpe St Helen)	BT Limited 1 Braham Street London E1 8EE (in respect of apparatus)



	Part 3: Names and addresses of those persons whose entitlement to enjoy private easements or rights may be extinguished, suspended, or interfered with			
Land Plans sheet No.	Plot Ref	Description of Land	Names of all those entitled to enjoy easements or other private rights over land (including private rights of navigation over water) which it is proposed shall be extinguished, suspended, or interfered with	
			Northern Powergrid (Yorkshire) Plc Lloyds Court 78 Grey Street Newcastle upon Tyne NE1 6AF (in respect of rights granted by Deeds dated 13 September 1971, 3 March 1972, 20 September 1984, 27 May 1986, 15 January 1987 and 22 November 1991)  Unknown (in respect of rights granted by a Deed dated 10 July 1992)	
36	36/1	Temporary possession and use of approximately 2404 square metres of hardstanding and private road (north west of Meers Bank, Theddlethorpe St Helen)	Northern Powergrid (Yorkshire) Plc Lloyds Court 78 Grey Street Newcastle upon Tyne NE1 6AF (in respect of rights granted by Deeds dated 13 September 1971, 3 March 1972, 20 September 1984, 27 May 1986, 15 January 1987 and 22 November 1991)  Unknown (in respect of rights granted by a Deed dated 10 July 1992)	
36	36/2	Permanent rights and temporary use of approximately 7890 square metres of	Northern Powergrid (Yorkshire) Plc Lloyds Court 78 Grey Street	

	Part 3: Names and addresses of those persons whose entitlement to enjoy private easements or rights may be extinguished, suspended, or interfered with			
Land Plans sheet No.	Plot Ref	Description of Land	Names of all those entitled to enjoy easements or other private rights over land (including private rights of navigation over water) which it is proposed shall be extinguished, suspended, or interfered with	
		shrubland, drain and pond (north of Meers Bank, Theddlethorpe St Helen)	Newcastle upon Tyne NE1 6AF (in respect of rights granted by Deeds dated 13 September 1971, 3 March 1972, 20 September 1984, 27 May 1986, 15 January 1987 and 22 November 1991)  Phillips 66 Limited 7th Floor 200-202 Aldersgate Street Barbican London EC1A 4HD (in respect of rights granted by a Deed dated 2 August 1971)  Unknown (in respect of rights granted by a Deed dated 10 July 1992)	
36	36/4	Permanent rights and temporary use of approximately 368 square metres of access splay and hedgerow (north of Meers Bank, Theddlethorpe St Helen)	BT Limited 1 Braham Street London E1 8EE (in respect of apparatus)  National Grid Electricity Distribution plc Avonbank Feeder Road Bristol Avon	



	Part 3: Names and addresses of those persons whose entitlement to enjoy private easements or rights may be extinguished, suspended, or interfered with			
Land Plans sheet No.	Plot Ref	Description of Land	Names of all those entitled to enjoy easements or other private rights over land (including private rights of navigation over water) which it is proposed shall be extinguished, suspended, or interfered with	
			BS2 0TB (in respect of apparatus)	
36	36/6	Permanent rights and temporary use of approximately 1828 square metres of private road (North End), hedgerow, verge and drain (north of Meers Bank, Theddlethorpe St Helen)	National Grid Electricity Distribution plc Avonbank Feeder Road Bristol Avon BS2 0TB (in respect of apparatus)	
36	36/8	Permanent acquisition of approximately 537 square metres of shrubland, hardstanding and industrial apparatus (north of Meers Bank, Theddlethorpe St Helen)	Northern Powergrid (Yorkshire) Plc Lloyds Court 78 Grey Street Newcastle upon Tyne NE1 6AF (in respect of rights granted by Deeds dated 13 September 1971, 3 March 1972, 20 September 1984, 27 May 1986, 15 January 1987 and 22 November 1991)  Phillips 66 Limited 7th Floor 200-202 Aldersgate Street Barbican London EC1A 4HD (in respect of rights granted by a Deed dated 2 August 1971)	

	Part 3: Names and addresses of those persons whose entitlement to enjoy private easements or rights may be extinguished, suspended, or interfered with			
Land Plans sheet No.	Plot Ref	Description of Land	Names of all those entitled to enjoy easements or other private rights over land (including private rights of navigation over water) which it is proposed shall be extinguished, suspended, or interfered with	
			Unknown (in respect of rights granted by a Deed dated 10 July 1992)	
36	36/9	Temporary possession and use of approximately 155 square metres of shrubland, private access track and hedgerow (north of Meers Bank, Theddlethorpe St Helen)	Northern Powergrid (Yorkshire) Plc Lloyds Court 78 Grey Street Newcastle upon Tyne NE1 6AF (in respect of rights granted by Deeds dated 13 September 1971, 3 March 1972, 20 September 1984, 27 May 1986, 15 January 1987 and 22 November 1991)  Phillips 66 Limited 7th Floor 200-202 Aldersgate Street Barbican London EC1A 4HD (in respect of rights granted by a Deed dated 2 August 1971)  Unknown (in respect of rights granted by a Deed dated 10 July 1992)	
36	36/10	Temporary possession and use of approximately 822 square metres of	Northern Powergrid (Yorkshire) Plc Lloyds Court 78 Grey Street	

	Part 3: Names and addresses of those persons whose entitlement to enjoy private easements or rights may be extinguished, suspended, or interfered with		
Land Plans sheet No.	Plot Ref	Description of Land	Names of all those entitled to enjoy easements or other private rights over land (including private rights of navigation over water) which it is proposed shall be extinguished, suspended, or interfered with
		agricultural land (north of Meers Bank, Theddlethorpe St Helen)	Newcastle upon Tyne NE1 6AF (in respect of rights granted by Deeds dated 13 September 1971, 3 March 1972, 20 September 1984, 27 May 1986, 15 January 1987 and 22 November 1991)  Phillips 66 Limited 7th Floor 200-202 Aldersgate Street Barbican London EC1A 4HD (in respect of rights granted by a Deed dated 2 August 1971)  Unknown (in respect of rights granted by a Deed dated 10 July 1992)
36	36/11	Permanent rights and temporary use of approximately 4806 square metres of private road (North End), private access track, drain and verge (north of Meers Bank, Theddlethorpe St Helen)	Northern Powergrid (Yorkshire) Plc Lloyds Court 78 Grey Street Newcastle upon Tyne NE1 6AF (in respect of rights granted by Deeds dated 13 September 1971, 3 March 1972, 20 September 1984, 27 May 1986, 15 January 1987 and 22 November 1991)  Phillips 66 Limited 7th Floor



	Part 3: Names and addresses of those persons whose entitlement to enjoy private easements or rights may be extinguished, suspended, or interfered with		
Land Plans sheet No.	Plot Ref	Description of Land	Names of all those entitled to enjoy easements or other private rights over land (including private rights of navigation over water) which it is proposed shall be extinguished, suspended, or interfered with
			200-202 Aldersgate Street Barbican London EC1A 4HD (in respect of rights granted by a Deed dated 2 August 1971) Unknown (in respect of rights granted by a Deed dated 10 July 1992)
36	36/13	Permanent rights and temporary use of approximately 7740 square metres of shrubland and foreshore (north east of Meers Bank, Theddlethorpe St Helen)	Chrysaor Production (U.K.) Limited 23 Lower Belgrave Street London SW1W 0NR (in respect of rights granted by a Deed dated 15 July 1987) Unknown (in respect of rights reserved by a Conveyance dated 18 July 1935)
36	36/14	Permanent rights and temporary use of approximately 13096 square metres of foreshore (north east of Meers Bank, Theddlethorpe St Helen)	Chrysaor Production (U.K.) Limited 23 Lower Belgrave Street London SW1W 0NR (in respect of rights granted by a Deed dated 31 December 1992)
36	36/16	Permanent rights and temporary use of approximately 956 square metres of	Chrysaor Production (U.K.) Limited 23 Lower Belgrave Street



Part 3: Names and addresses of those persons whose entitlement to enjoy private easements or rights may be extinguished, suspended, or interfered with			
Land Plans sheet No.	Plot Ref	Description of Land	Names of all those entitled to enjoy easements or other private rights over land (including private rights of navigation over water) which it is proposed shall be extinguished, suspended, or interfered with
		foreshore (north east of Meers Bank, Theddlethorpe St Helen)	London SW1W 0NR (in respect of rights granted by a Deed dated 31 December 1992)



**PART 4: Crown Land interests** 

Part 4: Cro	Part 4: Crown Land interests		
Land Plans Sheet No.	Plot Ref	Description of Land	Owner of any Crown interest in The Land which is proposed to be used for the purposes of The Order for which The Application is being Made
1	1/50	Permanent acquisition of subsurface in approximately 2261 square metres of public roads (Ropser Road and Humber Road), private road, scrubland and hedgerow (South Killingholme)	Driver and Vehicle Standards Agency 1 Unity Square Nottingham NG2 1AY (in respect of subsoil to half width)
1	1/60	Permanent acquisition of subsurface in approximately 5 square metres of shrubland (south of Humber Road, South Killingholme)	Driver and Vehicle Standards Agency 1 Unity Square Nottingham NG2 1AY (in respect of subsoil to half width)
1	1/67	Permanent acquisition of subsurface in approximately 14379 square metres of private road, shrubland, hardstanding and hedgerow (north of Manby Road, A1173, South Killingholme)	Driver and Vehicle Standards Agency 1 Unity Square Nottingham NG2 1AY
1	1/71	Permanent acquisition of subsurface in approximately 3500 square metres of hardstanding and hedgerow (north of Manby Road, A1173, South Killingholme)	Driver and Vehicle Standards Agency 1 Unity Square Nottingham NG2 1AY
36	36/12	Permanent rights and temporary use of approximately 6483 square metres of	The King's Most Excellent Majesty in Right of His Crown 1 St James's Market



Part 4: Cro	Part 4: Crown Land interests		
Land Plans Sheet No.	Plot Ref	Description of Land	Owner of any Crown interest in The Land which is proposed to be used for the purposes of The Order for which The Application is being Made
		shrubland and hedgerow (north of Meers Bank, Theddlethorpe St Helen)	London SW1Y 4AH
36	36/14	Permanent rights and temporary use of approximately 13096 square metres of foreshore (north east of Meers Bank, Theddlethorpe St Helen)	The King's Most Excellent Majesty in Right of His Crown 1 St James's Market London SW1Y 4AH
36	36/15	Permanent rights and temporary use of approximately 827 square metres of foreshore (north east of Meers Bank, Theddlethorpe St Helen)	The King's Most Excellent Majesty in Right of His Crown 1 St James's Market London SW1Y 4AH
36	36/16	Permanent rights and temporary use of approximately 956 square metres of foreshore (north east of Meers Bank, Theddlethorpe St Helen)	The King's Most Excellent Majesty in Right of His Crown 1 St James's Market London SW1Y 4AH



# PART 5: Special Parliamentary Procedure, Special Category or Replacement Land

PART 5: Sp	PART 5: Special Parliamentary Procedure, Special Category or Replacement Land		
Land Plans Sheet No.	Plot Ref	Description of Land	Land the Acquisition of which is subject to Special Parliamentary Procedure, is Special Category Land or is Replacement Land
2	2/6	Permanent acquisition of subsurface in approximately 13927 square metres of woodland, access track, public footpath (No.13) and drain (north of Mill Lane, Immingham)	Open Space
2	2/7	Permanent acquisition of subsurface in approximately 2913 square metres of woodland and public footpath (No.13) (north of Mill Lane, Immingham)	Open Space
2	2/8	Permanent acquisition of subsurface in approximately 152 square metres of woodland and drain (north of Mill Lane, Immingham)	Open Space
2	2/9	Permanent acquisition of subsurface in approximately 364 square metres of woodland, public footpath (No.13) and underground pipeline (north of Mill Lane, Immingham)	Open Space
2	2/12	Permanent acquisition of subsurface in approximately 34645 square metres of woodland and public footpath (No.13) (west of Manby Road, A1173, Immingham)	Open Space
29	29/11	Permanent acquisition of subsurface in approximately 445 square metres of embankment and hedgerow (south east of Pick Hill Lane, Grimoldby)	Common Land



	DI ( D (		
Land Plans Sheet No.	Plot Ref	Description of Land	Land the Acquisition of which is subject to Special Parliamentary Procedure, is Special Category Land or is Replacement Land
29	29/13	Permanent acquisition of subsurface in approximately 232 square metres of drain and hedgerow (south east of Pick Hill Lane, Grimoldby)	Common Land
30	30/20	Permanent acquisition of subsurface in approximately 1108 square metres of access track (Green Lane) and drains (Saltfleetby St Peter)	Common Land
36	36/12	Permanent rights and temporary use of approximately 6483 square metres of shrubland and hedgerow (north of Meers Bank, Theddlethorpe St Helen)	Open Space
36	36/13	Permanent rights and temporary use of approximately 7740 square metres of shrubland and foreshore (north east of Meers Bank, Theddlethorpe St Helen)	Open Space
36	36/14	Permanent rights and temporary use of approximately 13096 square metres of foreshore (north east of Meers Bank, Theddlethorpe St Helen)	Open Space
36	36/15	Permanent rights and temporary use of approximately 827 square metres of foreshore (north east of Meers Bank, Theddlethorpe St Helen)	Open Space
36	36/16	Permanent rights and temporary use of approximately 956 square metres of foreshore (north east of Meers Bank, Theddlethorpe St Helen)	Open Space