## Southampton to London Pipeline Project

## Volume 2

Land Plans (2 of 4)

Application Document: 2.1

Planning Inspectorate Reference Number: EN070005 APFP Regulation No. 5(2)(i) Revision No. 3.0

September 2019



Southampton to London Pipeline Project



(This page is intentionally left blank)

## Contents

LAND PLAN - KEY PLAN SHEET 1 OF 2

LAND PLAN - KEY PLAN SHEET 2 OF 2

LAND PLAN SHEET 1

LAND PLAN SHEET 2

LAND PLAN SHEET 3

LAND PLAN SHEET 4

LAND PLAN SHEET 5

LAND PLAN SHEET 6

LAND PLAN SHEET 7

LAND PLAN SHEET 8

LAND PLAN SHEET 9

LAND PLAN SHEET 10

LAND PLAN SHEET 11

LAND PLAN SHEET 12

LAND PLAN SHEET 13

LAND PLAN SHEET 14

LAND PLAN SHEET 15

LAND PLAN SHEET 16

LAND PLAN SHEET 17

LAND PLAN SHEET 18

LAND PLAN SHEET 19

LAND PLAN SHEET 20

LAND PLAN SHEET 21



LAND PLAN SHEET 23

LAND PLAN SHEET 24

LAND PLAN SHEET 25

LAND PLAN SHEET 26

LAND PLAN SHEET 27

LAND PLAN SHEET 28

LAND PLAN SHEET 29

LAND PLAN SHEET 30

LAND PLAN SHEET 31

LAND PLAN SHEET 32

LAND PLAN SHEET 33

LAND PLAN SHEET 34

LAND PLAN SHEET 35

LAND PLAN SHEET 36

LAND PLAN SHEET 37

LAND PLAN SHEET 38

LAND PLAN SHEET 39

LAND PLAN SHEET 40

LAND PLAN SHEET 41

LAND PLAN SHEET 42

LAND PLAN SHEET 43

## LAND PLAN SHEET 44

LAND PLAN SHEET 45

LAND PLAN SHEET 46



LAND PLAN SHEET 48

LAND PLAN SHEET 49

LAND PLAN SHEET 50

LAND PLAN SHEET 51

LAND PLAN SHEET 52

LAND PLAN SHEET 53

LAND PLAN SHEET 54

LAND PLAN SHEET 55

LAND PLAN SHEET 56

LAND PLAN SHEET 57

LAND PLAN SHEET 58

LAND PLAN SHEET 59

LAND PLAN SHEET 101

LAND PLAN SHEET 102

LAND PLAN SHEET 103

LAND PLAN SHEET 104

LAND PLAN SHEET 105

LAND PLAN SHEET 106

LAND PLAN SHEET 107

LAND PLAN SHEET 108

LAND PLAN SHEET 109

LAND PLAN SHEET 110

LAND PLAN SHEET 111

LAND PLAN SHEET 112



LAND PLAN SHEET 114

LAND PLAN SHEET 115

LAND PLAN SHEET 116

LAND PLAN SHEET 117

LAND PLAN SHEET 118

LAND PLAN SHEET 119

LAND PLAN SHEET 120

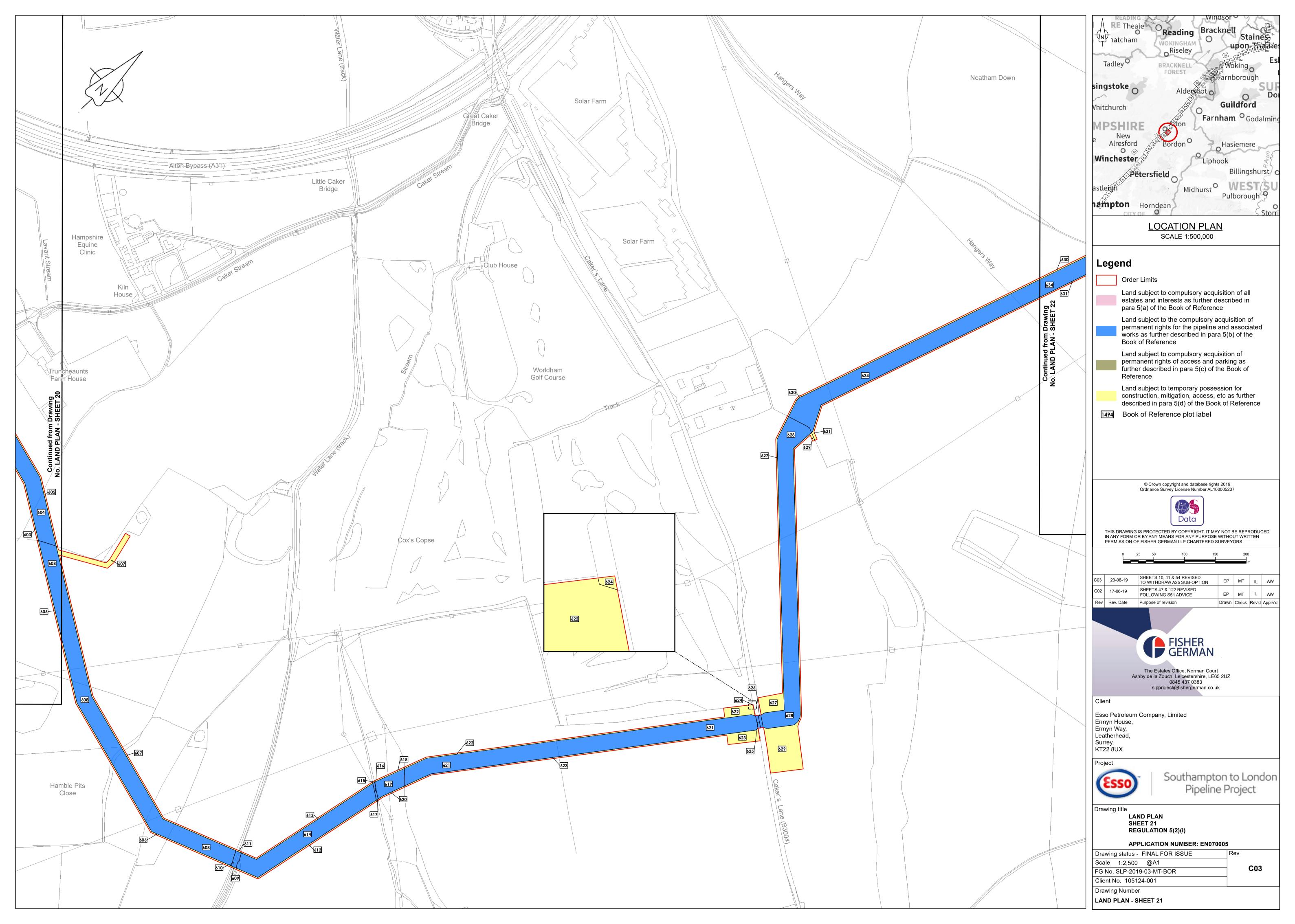
LAND PLAN SHEET 121

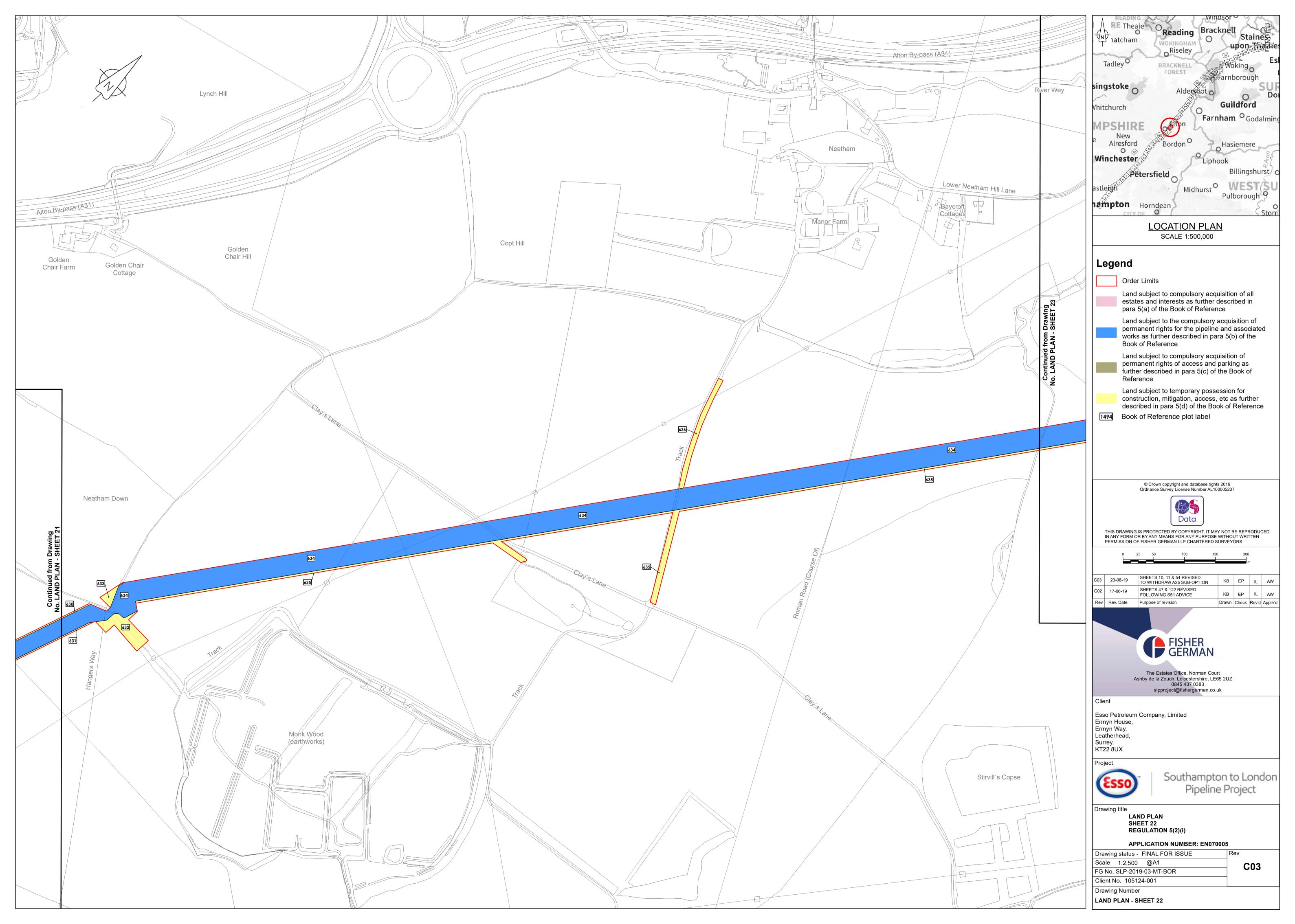
LAND PLAN SHEET 122

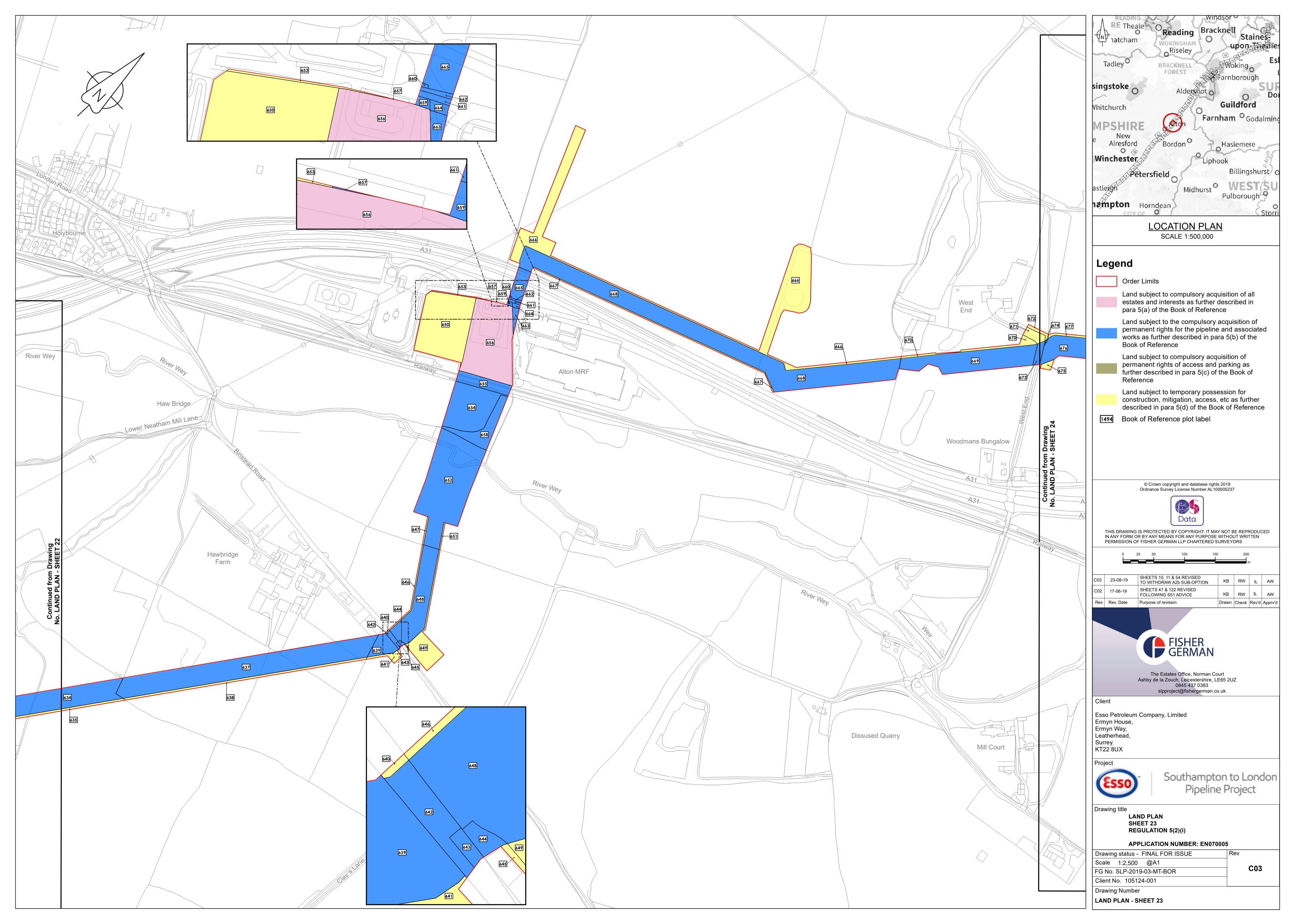
LAND PLAN SHEET 123

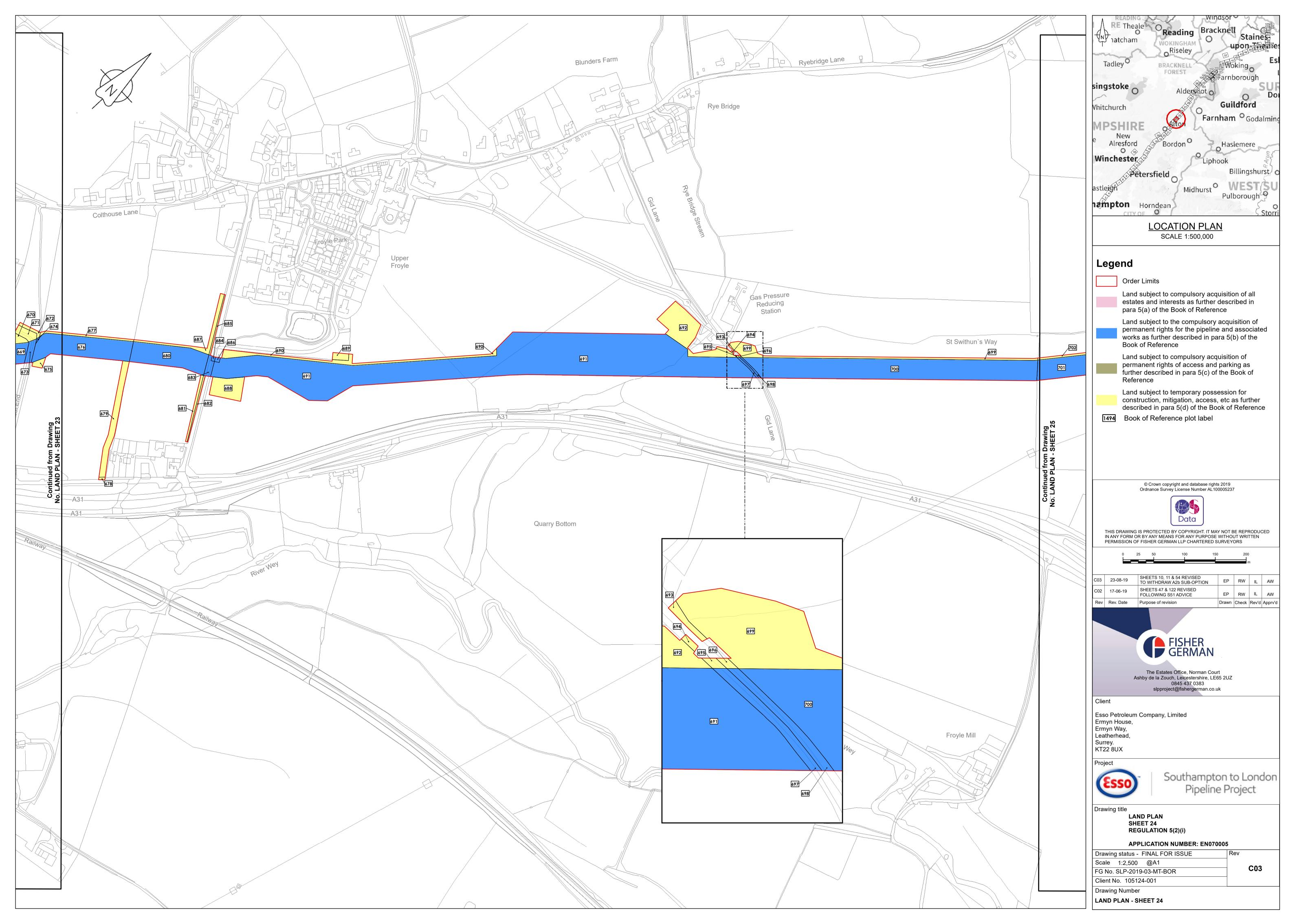


(This page is intentionally left blank)





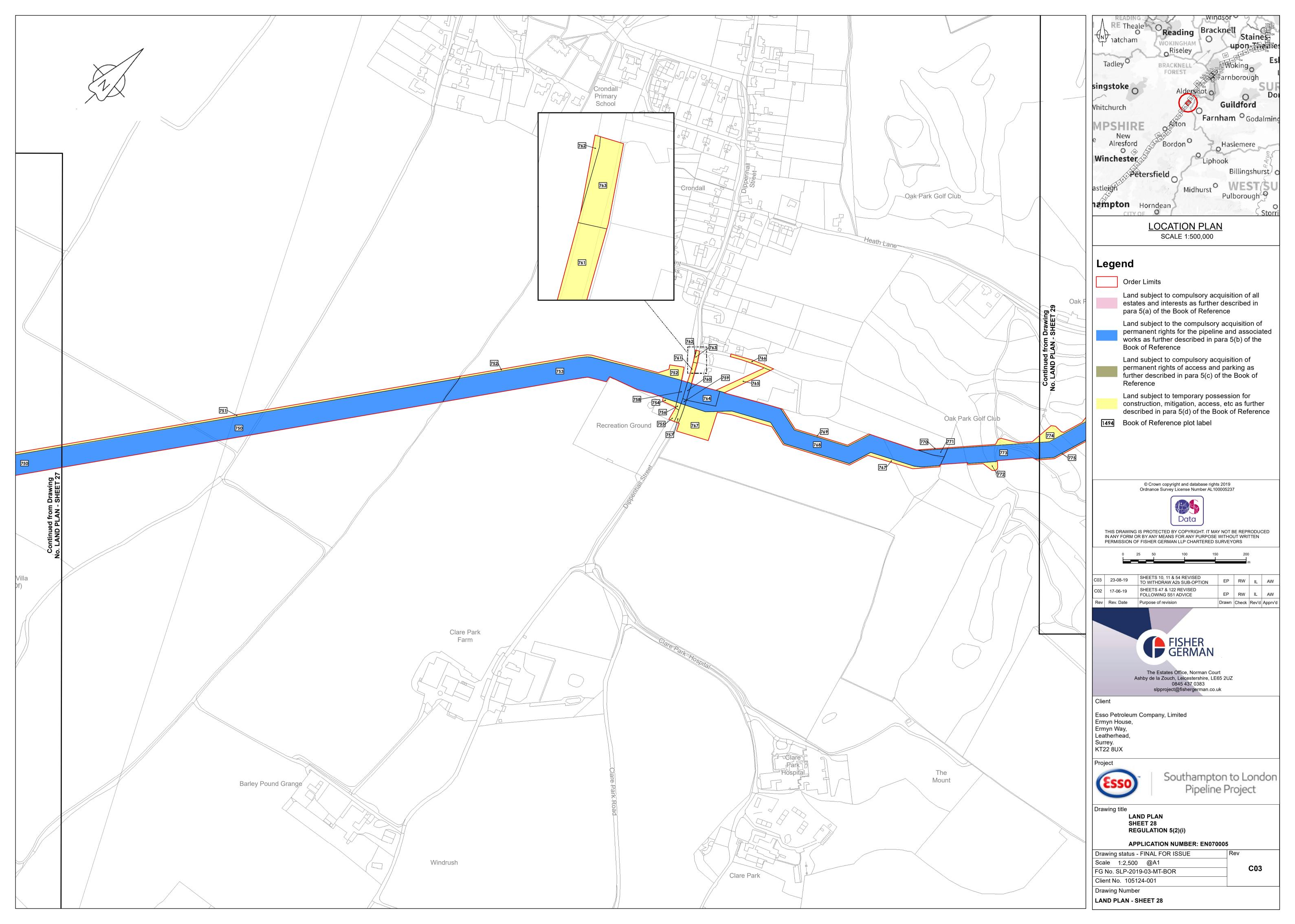


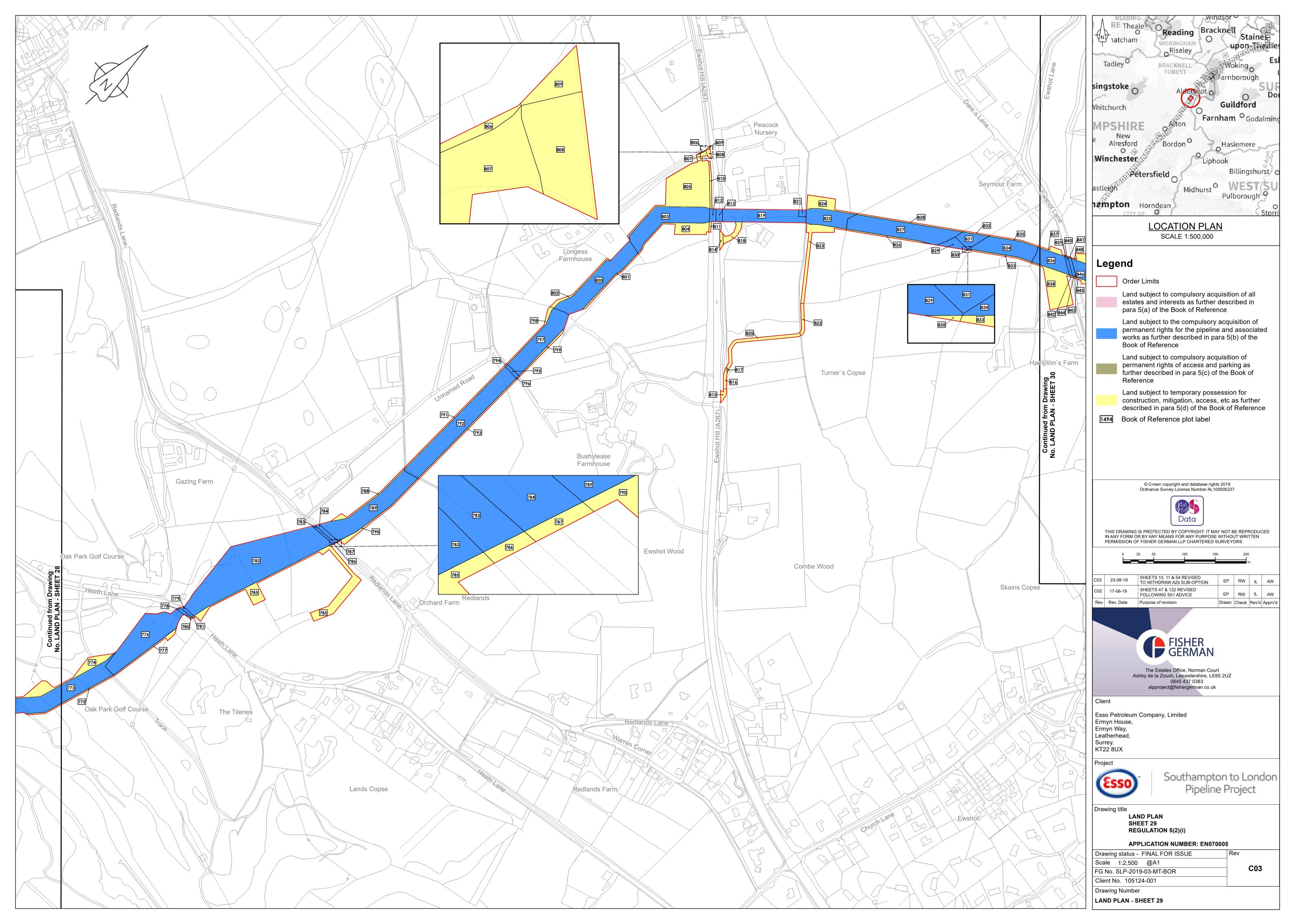


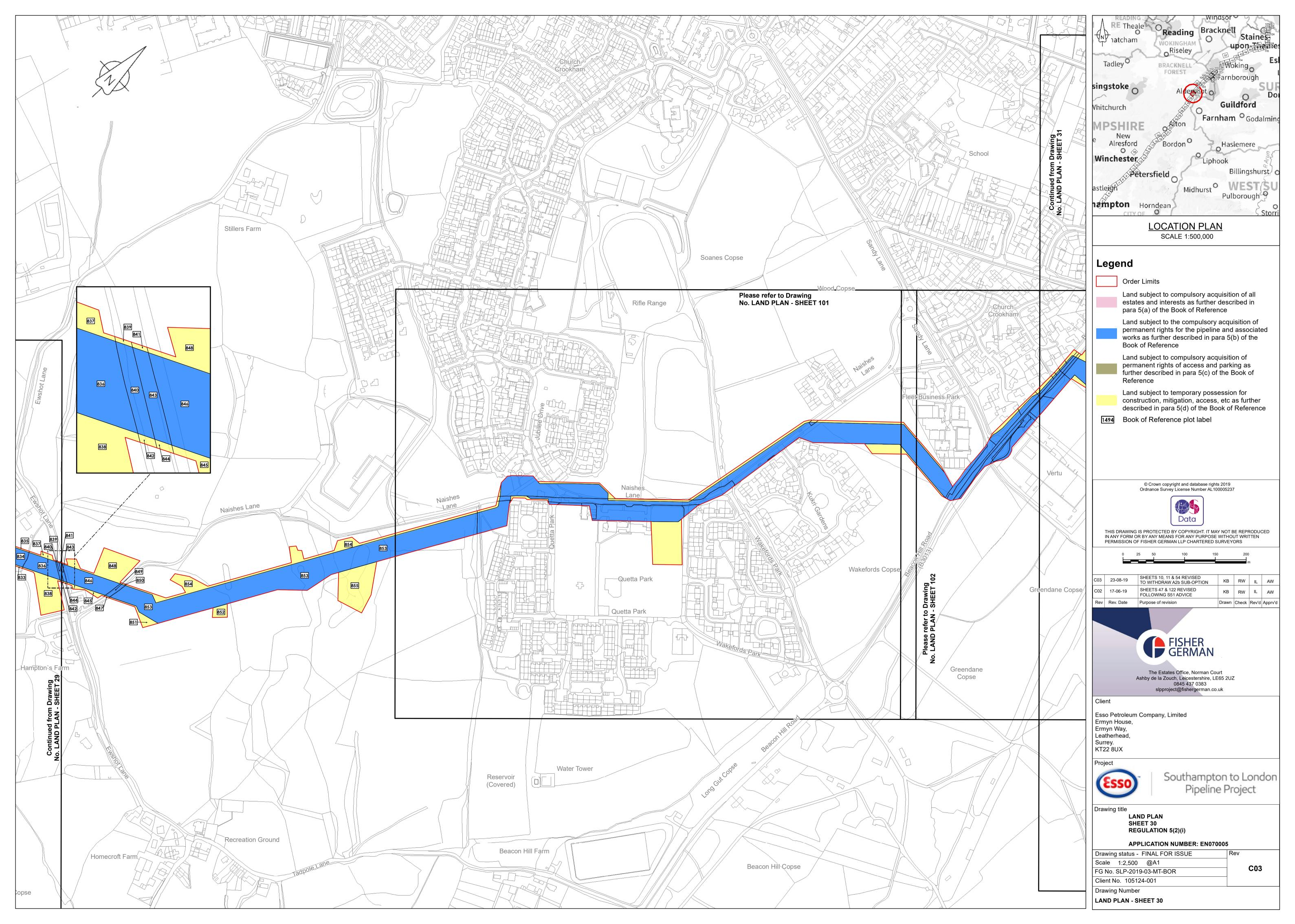


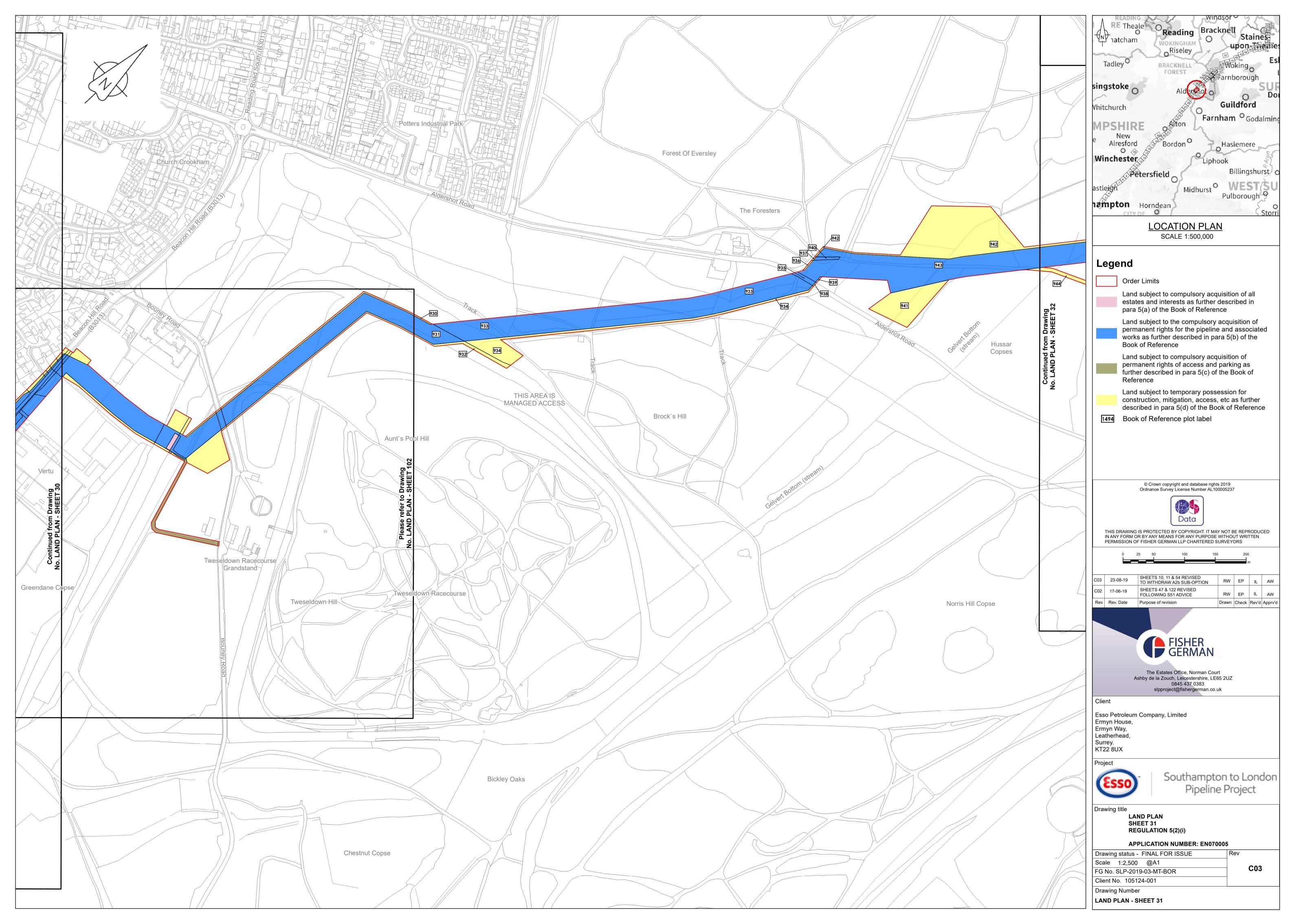


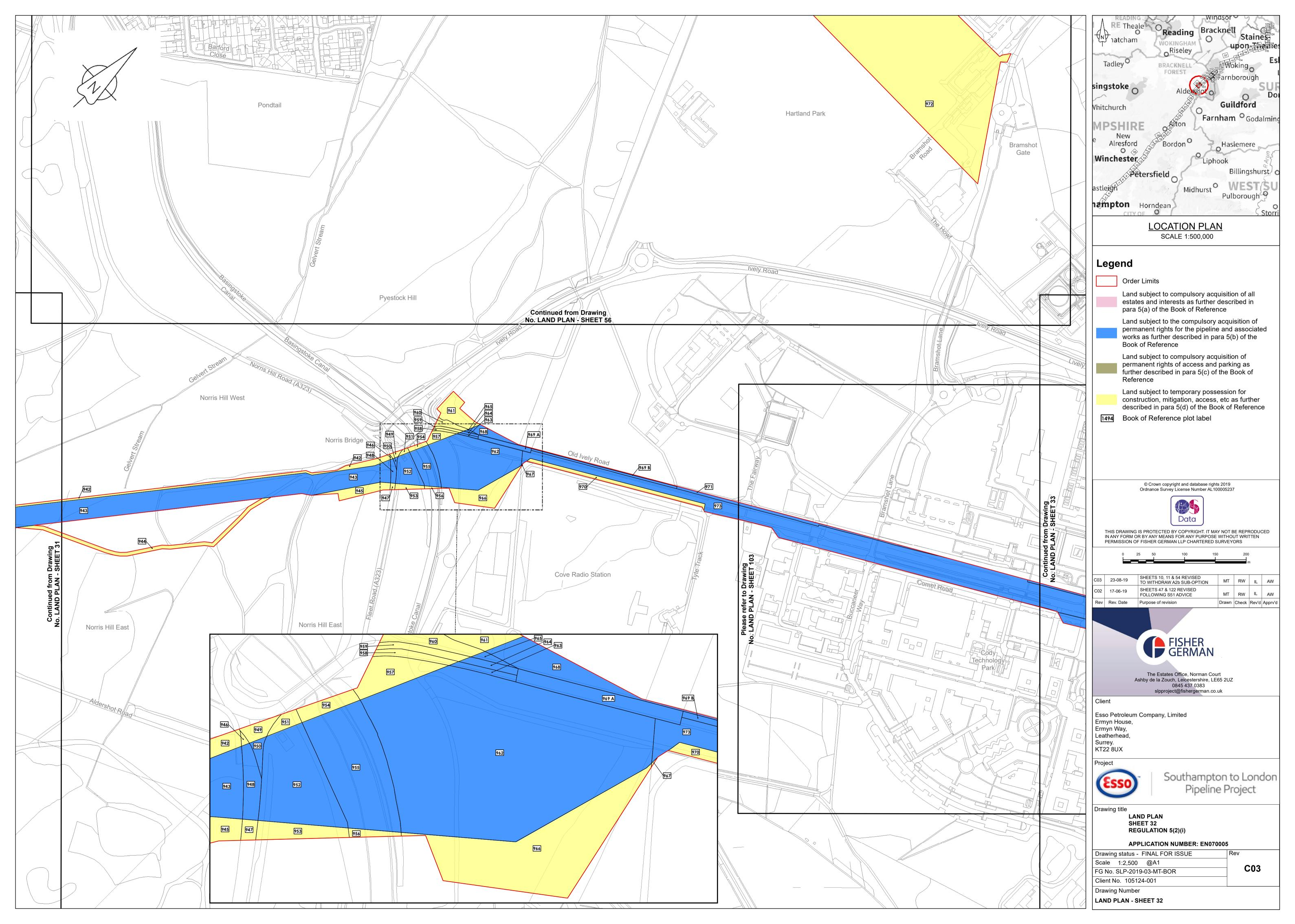


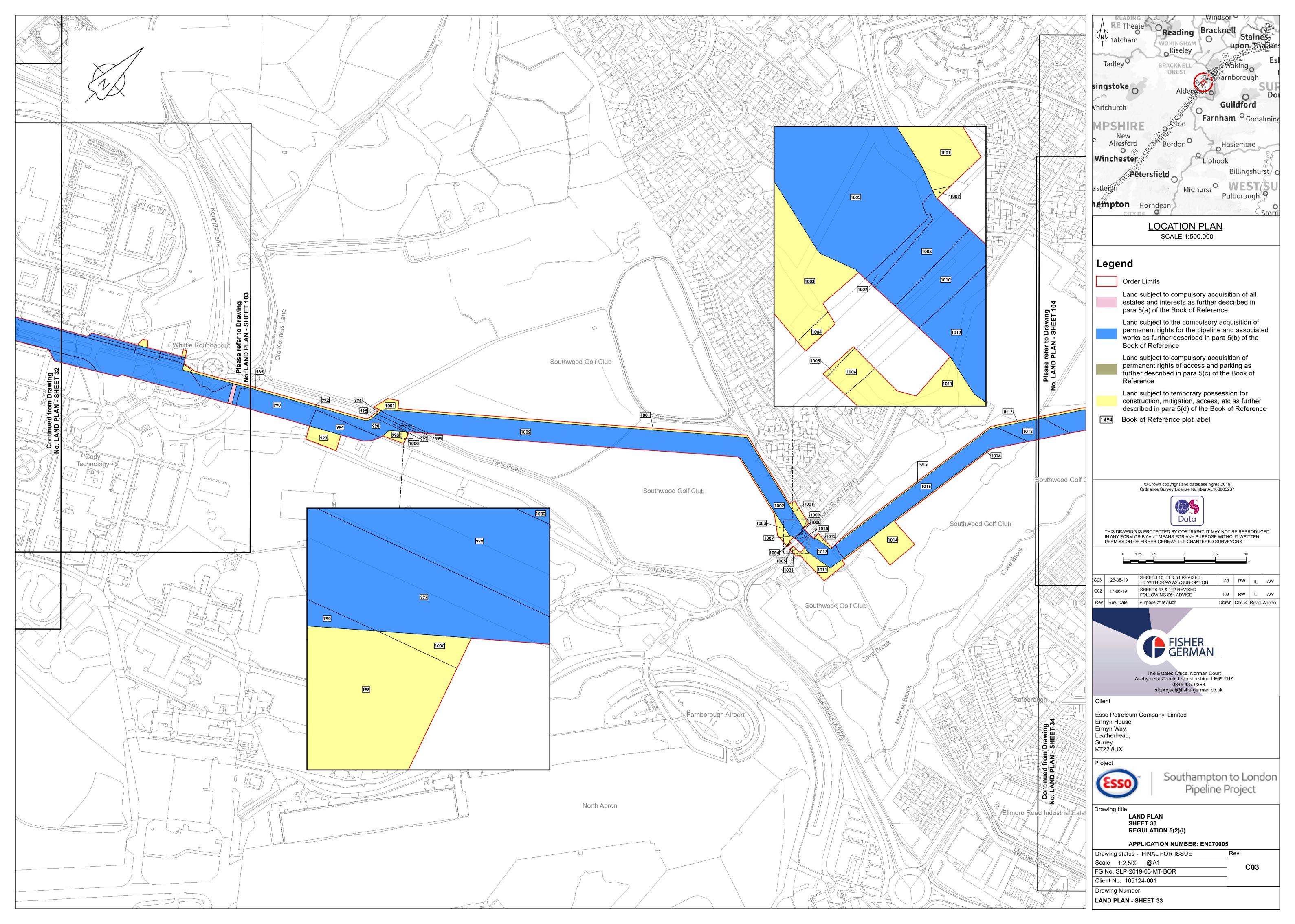


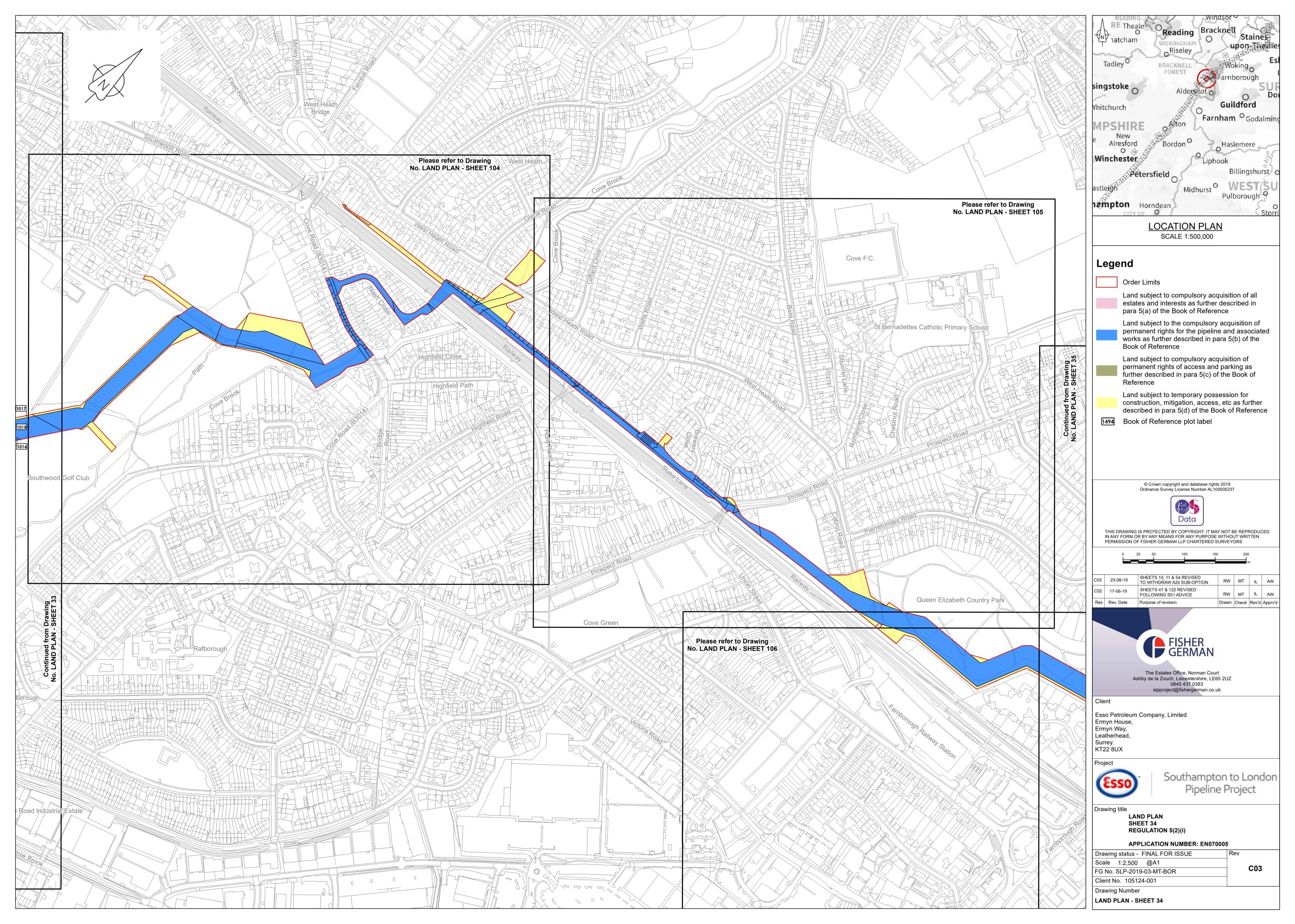


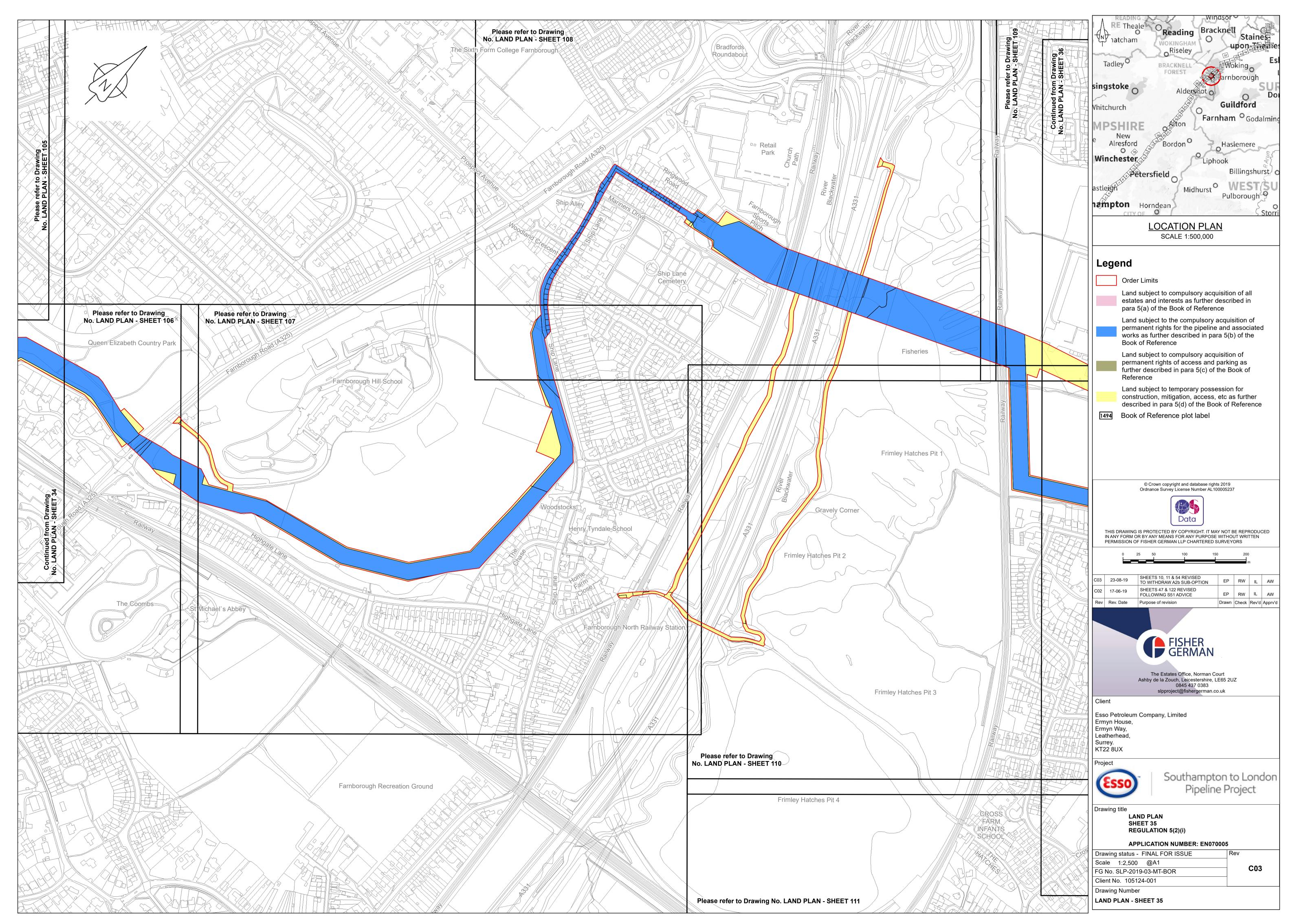


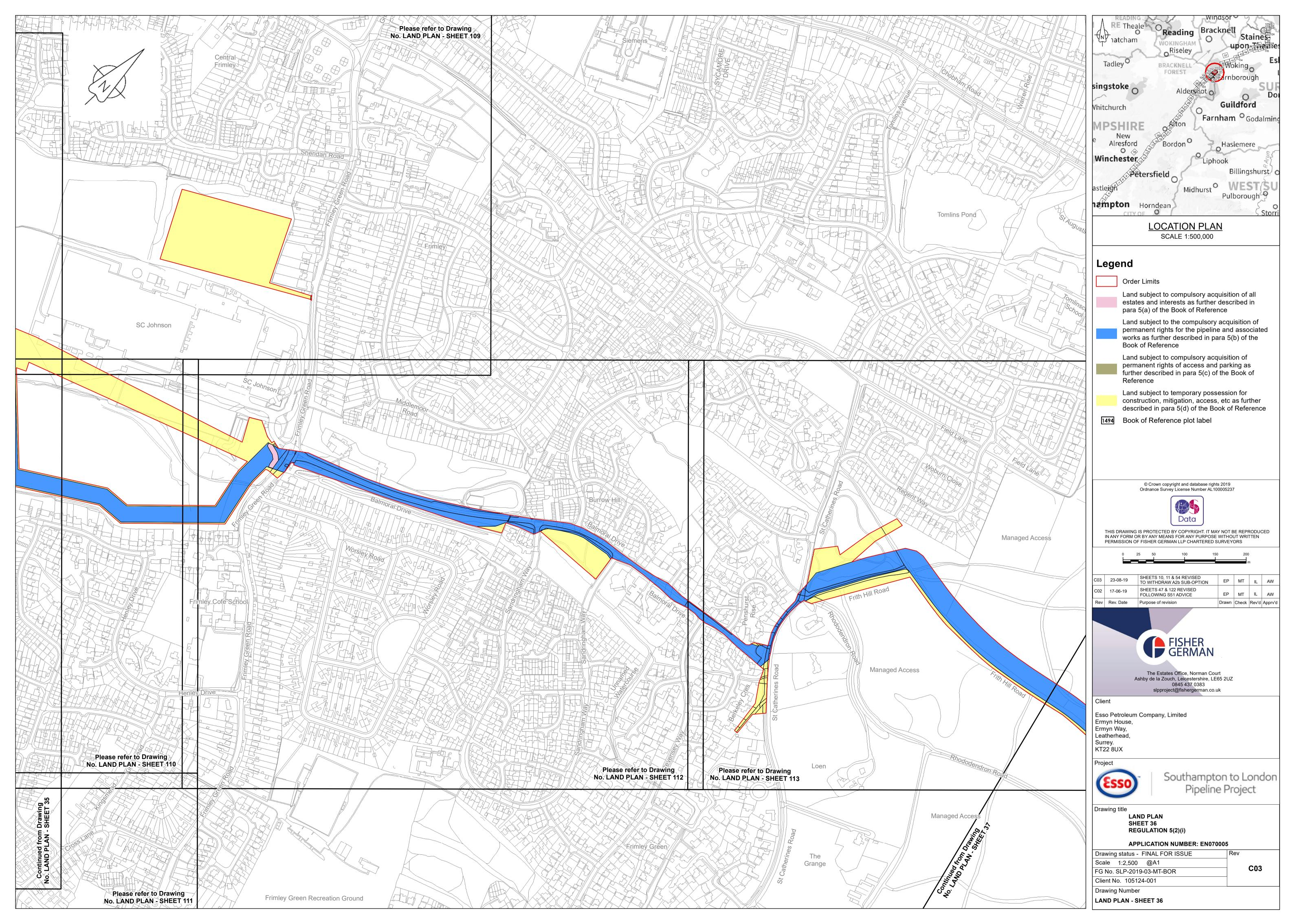


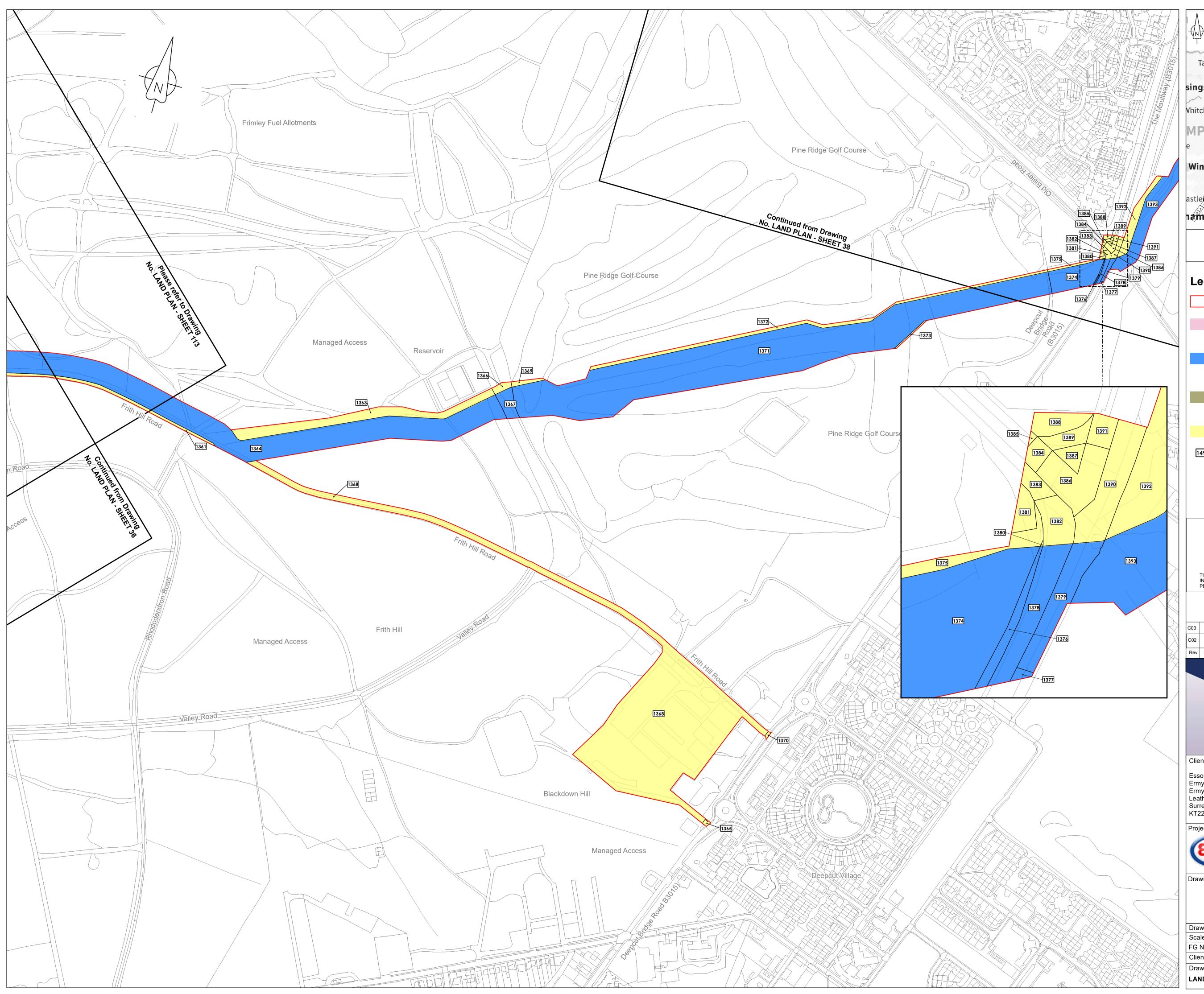












DEADING 13		Mundear	
RE Theale	Reading	Bracknel	
And hatcham	Riseley	jo Su	Staine <sup>51124</sup> pon-1569 200118 pon-1569 200118 100 100 100 100
Tadley	BRACKNELL FOREST	110 36 37	king orough
ingstoke O	Alders	1020t 0	O Doi
hitchurch	28 26 26 26 26	0	dford <sup>O</sup> Godalming
MPSHIRE New	59 20 <sup>21</sup>	2	Coddining
Alresford O S Winchester	And Bordon	open	emere
112/10	sfield	Liphook B	illingshurst o
astleigh <sup>2</sup> ampton Hol	Midl	hurst <b>O</b> V Pull	VEST SU
LOCATION PLAN			
	SCALE 1:50		
Legend			
Order Lir	nits		
Land subject to compulsory acquisition of all estates and interests as further described in			
para 5(a) of the Book of Reference Land subject to the compulsory acquisition of			
permanent rights for the pipeline and associated works as further described in para 5(b) of the Book of Reference			
Land subject to compulsory acquisition of permanent rights of access and parking as further described in para 5(c) of the Book of Reference			
Land subject to temporary possession for construction, mitigation, access, etc as further			
described in para 5(d) of the Book of Reference <b>1494</b> Book of Reference plot label			
	Crown copyright and data ance Survey License Nu		
	Data		
IN ANY FORM OR BY	OTECTED BY COPYRIC ANY MEANS FOR ANY I IER GERMAN LLP CHA	PURPOSE WITHOU	JT WRITTEN
0 25	50 100	150	200 m
C02 17-06-19 TO V	ETS 10, 11 & 54 REVISE VITHDRAW A2b SUB-OF ETS 47 & 122 REVISED	PTION RW	EP IL AW
	LOWING S51 ADVICE	Drawn	EP IL AW Check Rev'd Apprv'd
FISHER GERMAN			
The Estates Office, Norman Court Ashby de la Zouch, Leicestershire, LE65 2UZ			
Client	0845 437 0 slpproject@fisherge		
Esso Petroleum Company, Limited Ermyn House, Ermyn Way, Leatherhead, Surrey. KT22 8UX			
Project		19 years and a second	
Esso		mpton to peline Pr	o London oject
Drawing title LAND PLAN SHEET 37 REGULATION 5(2)(i)			
APPLIC	CATION NUMBER		
, ,	@A1	Re	ev C03
FG No. SLP-2019-03 Client No. 105124-0			
Drawing Number LAND PLAN - SHEE	ET 37		

