

Note:

This appendix provides copies of Figures 14.38 to 14.41 produced by SKM Enviros in support of the Kentish Flats Offshore Wind Farm Extension project.

This information has been used to inform Section 14 Landscape, Seascape and Visual Character of the Environmental Statement.

Appendix 14.6

Figures and Photo Montages – Figures 14.38 to 14.41 IPC Document Ref: 4.3.6l



Proposed Kentish Flats Extension WTG Locations

Built and Consented Sites

Kentish Flats

REV. DESCRIPTION

DATE



KENTISH FLATS OFFSHORE WIND FARM EXTENSION

Figure 14.38

ALTERNATIVE LAYOUT 1 12 NUMBER GE 4.1

 SCALE
 PROJECT NO.

 1:300,000 @ A3
 JE30160

 CONTENT
 DRAWN

 PD
 CW

 CHECKED
 DATE

 NO
 JUNE 2011





Proposed Kentish Flats Extension WTG Locations

Built and Consented Sites

Kentish Flats

REV. DESCRIPTION

DATE



KENTISH FLATS OFFSHORE WIND FARM EXTENSION

Figure 14.39

ALTERNATIVE LAYOUT 4 10 NUMBER SIEMENS 3.6

 SCALE
 PROJECT NO.

 1:300,000 @ A3
 JE30160

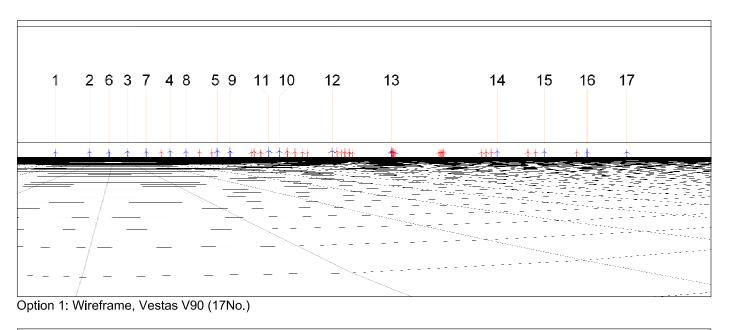
 CONTENT
 DRAWN

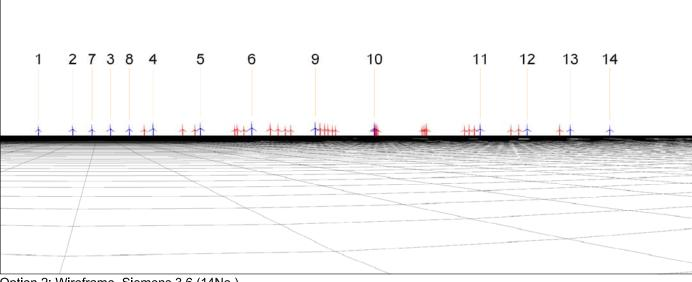
 PD
 CW

 CHECKED
 DATE

 NO
 JUNE 2011







Option 2: Wireframe, Siemens 3.6 (14No.)



Option 1: Vestas V90 (17No.)



Option 2: Siemens 3.6 (14No.)


Existing turbines

Proposed turbines

NOTES:

1. All views shown at 45° and approximately a 500 mm viewing distance.

2. Viewpoints are approximate to the locations shown in Appendix 31 Viewpoint Layout Map

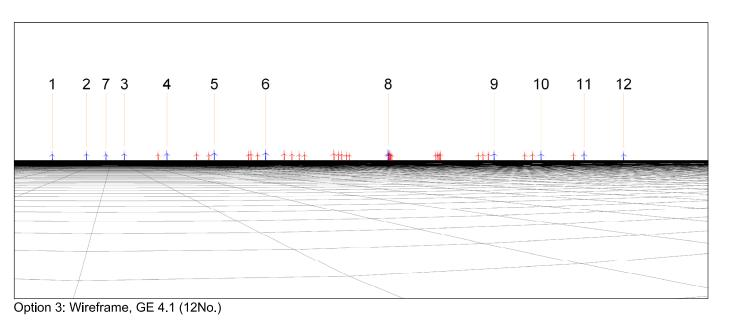


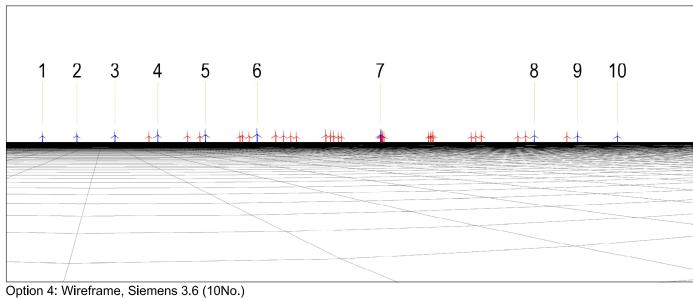


Kentish Flats Offshore Wind Farm Extension

FIGURE 14.40
Wireframe/Photomontage Comparison
Viewpoints 1 Whitstable Tankerton
Sheet 1

SCALE	N/A	CAN	JE30313
CONTENT	NOL	DRAWN	NOL
CHECKED	PD	DATE	JUNE 2011



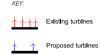




Option 3: GE 4.1 (12No.)




Option 4: Siemens 3.6 (10No.)



NOTES:

1. All views shown at 45° and approximately a 500 mm viewing distance.
2. Viewpoints are approximate to the locations shown in Appendix 31 Viewpoint Layout Map





Kentish Flats Offshore Wind Farm Extension

FIGURE 14.41
Wireframe/Photomontage Comparison
Viewpoints 1 Whitstable Tankerton
Sheet 2

JE30313	CAN	N/A	SCALE
NOL	DRAWN	NOL	CONTENT
JUNE 2011	DATE	PD	CHECKED