

# **The Sizewell C Project**

# 6.9 Volume 8 Freight Management Facility Chapter 11 Geology and Land Quality

Appendices 11A - 11C

Revision:1.0Applicable Regulation:Regulation 5(2)(a)PINS Reference Number:EN010012

# May 2020

Planning Act 2008 Infrastructure Planning (Applications: Prescribed Forms and Procedure) Regulations 2009





# APPENDIX 11A: PHASE 1 DESK STUDY REPORT

Please Note: The red line boundary used in the figures within the appendices was amended after these documents were finalised, and therefore does not reflect the boundaries in respect of which development consent has been sought in this application. However, these changes do not integrally change the conclusions and recommendations of this report.

Building better energy together

edfenergy.com






# Sizewell C: Freight Management Facility

Phase 1 Desk Study Report

EDF Energy

January 2020





# Table of contents

Chapter			
		reviations and Technical Terms	V
<b>1.</b> 1.1.	Introduc General	<b>1</b> 1	
		and Structure of Report	1
1.3.	Limitatio	1	
2.		ation and Description	2
2.1.	Propose	2	
2.2. 2.3.	Site Loca Site Visit		2
<b>3.</b>		mental Setting	4
3.1.	General		4
3.2.	Site Hist	ory	4
3.3.		al and Bedrock Geology	6
3.4. 3.5.	Mineral E Radon	Extraction and Ground Stability	7
3.6.	Hydroge	ology	8
	Hydrolog		8
3.8.	Flood Ri	sk	8
3.9.		Incidents to Controlled Waters	9
3.10. 3.11.	Substant	9	
3.11.	Landfills Hazardo	9	
3.13.	Integrate	9	
3.14.	4. Registered Radioactive Substances		
3.15.			
3.16. 3.17.	-	porary Trade Directories	10 10
3.17.			
4.	Prelimin	ary Conceptual Site Model (PCSM)	11
4.1.		h to PCSM	11
4.2.	Risk Esti		11
4.3.		ary Conceptual Site Model (PCSM)	12
<mark>5.</mark> 5.1.	Summar Data Ga	ry and Conclusions	<b>18</b> 18
5.2.	Conclusi	-	18
6.	References		20
Appen	dix A.	Drawings and Figures	22
Appen	dix B.	Envirocheck Reports	23
Appen	dix C.	BGS Borehole Logs	24
Appen	dix D.	Zetica UXO Map	25
Appen	dix E.	Definitions of Probability and Consequence	26
Appen	dix F.	Site Visit Photographs	28



## Tables

Table 3.1	Summary of Seven Hills (Option 1) site history	4
Table 3.2	Summary of Innocence Farm (Option 2) site history	5
Table 3.3	Ground stability conditions	7
Table 4.1	Definitions of estimate risk	12
Table 4.2	Estimation of the level of risk by comparison of consequence and probability	12
Table 4.3	Summary of potential on-site and off-site sources of contamination	13
Table 4.4	Summary of potential receptors	13
Table 4.5	Preliminary Conceptual Site Model	16
Table 5.1	Recommendations	18

Abbreviation / Term	Description
BGS	British Geological Survey
COMAH	Control of Major Accident Hazards
CSM	Conceptual Site Model
DCO	Development Consent Order
EDF	EDF Energy
EIA	Environmental Impact Assessment
GAC	Generic Assessment Criteria
IPPC	Integrated Pollution Prevention and Control
m bgl	Metres below ground level
MAGIC	Multi Agency Geographic Information for the Countryside
NGR	National Grid Reference
NIHHS	Notification of Installations Handling Hazardous Substances
NPPF	National Planning Policy Framework
PCSM	Preliminary Conceptual Site Model
PINS	The Planning Inspectorate
RIGS	Regionally Important Geological Sites
SPZ	Source Protection Zone
SSAC	Site Specific Assessment Criteria
SSSI	Site of Special Scientific Interest
SZC	Sizewell C Development
UXO	Unexploded Ordnance

# **Glossary of Abbreviations and Technical Terms**



# 1. Introduction

# 1.1. General

Atkins has been commissioned by EDF Energy (EDF) to carry out a desk-based review of publicly available information for the proposed new nuclear power station at Sizewell, Suffolk (referred to as Sizewell C). It is intended to submit a Development Consent Order (DCO) application to the Secretary of State, which will be supported by various documents including an Environmental Impact Assessment (EIA). The development proposals are for two main elements:

- The Main Development Site: including reactor buildings, turbine halls, cooling water infrastructure, interim waste / fuel storage, operational service centre and offices, electricity transmission equipment and various associated highways infrastructure.
- Associated Development sites: including two Park and Ride sites, a freight management facility and improvements to rail / highways infrastructure.

This report is concerned with the freight management facility which will be used to support the construction of Sizewell C. The facility will be located to the north-east of Levington at one of two locations, either Seven Hills (Option 1) or Innocence Farm (Option 2) (referred to herein as the sites). The locations of the two options are shown in Figure 1 included in Appendix A.

# 1.2. Purpose and Structure of Report

The purpose of this report is to collate and assess, where possible, the findings of the environmental desk study relevant to the proposed development and to identify key gaps in data should there be any. The key focus of the report is to identify potential contamination risks associated with the proposed development through preparation of a factual summary of the available information and where necessary, to assess the completeness and relevance of this information to identify requirements for further investigation. The information within this report will also form the baseline conditions for use in preparation of the Environmental Statement. An outline of the report content is provided below.

- Section 2 provides a description of the site location, including details of the proposed development and boundary as well as relevant off-site features.
- Section 3 sets out the desk study information obtained to establish the environmental setting of the site.
- Section 4 provides a Preliminary Conceptual Site Model (PCSM) developed through the identification and assessment of risk presented by potential pollutant linkages.
- Section 5 summarises the extent of information available for the freight management facility, as well as identifying data gaps.

# 1.3. Limitations

The conclusions and recommendations of this report are based on the project description, red line boundaries and Figure 1 (Appendix A) provided to Atkins at the time of writing the draft report (July 2019).

The findings and opinions conveyed via this report are based on information obtained from a variety of sources as detailed within this report. Nevertheless, Atkins cannot and does not guarantee the authenticity or reliability of the third-party information. No attempt has been made to verify independently any data collected by others.



# 2. Site Location and Description

# 2.1. Proposed Development and Boundary

The proposed development comprises a freight management facility which will be located in Levington at either Seven Hills or Innocence Farm.

The proposed freight management facility will comprise a waiting area for Heavy Goods Vehicles (HGV) and will be used to control the volume of HGV traffic to and from the Main Development Site during the construction works. Following the construction of Sizewell C, the freight management facility will be reinstated to its current land use. The red line boundaries for the two freight management facility options are provided in Figure 1 included in Appendix A.

## 2.2. Site Location

The freight management facility will be located approximately 32km south-west of the Main Development Site, to the north of Levington at one of two locations.

The Seven Hills site is located approximately 1.5km north of Levington and the National Grid Reference (NGR) for the approximate centre of the site is TM 23944 40696. The Innocence Farm site is located approximately 2.0km north of Levington and the NGR for the approximate centre of the site is TM 26025 39032.

Both sites comprise agricultural land located adjacent to the A14 and are roughly rectangular in shape.

# 2.3. Site Visit

A site visit from public roads was undertaken by two Atkins Environmental Consultants during March 2019 to gain further information on the site setting, to consider the context of the proposed development, and to confirm the current desk study mapping and aerial photographs. Additionally, it was an opportunity to identify potential visual or olfactory evidence of contamination present at the sites, at the time of the visit. The observations from the site visits are summarised below and photographs are provided in Appendix F.

#### 2.3.1. Land Use

Both sites were noted to comprise large open fields and farmed agricultural land. Felixstowe Road is present within the south of the Seven Hills site.

#### 2.3.2. Site Boundaries

The Seven Hills site is bounded by the A14 to the north and the Felixstowe Branch Railway Line is present along the southern boundary of the site. Levington Heath is present adjacent to the east of the site and Levington Lane is present adjacent to the north-east of the site. The site's western boundary is formed by open agricultural fields.

The Innocence Farm site is bounded by the A14 to the south and south west. Croft Lane forms the northern and north-western boundaries of the site. The site's north eastern and south eastern boundaries are formed by open agricultural fields.

#### 2.3.3. Surrounding Area

Agricultural land is present within the area surrounding the north, south and west of the Seven Hills site. Levington Park (commercial area) is present 480m to the south of the site. Levington Heath is present to the east of the site comprising health land and public footpaths. Mill Plantation and several residential properties are present within the Levington Heath.

The area surrounding the Innocence Farm site mainly comprises agricultural land. Croft House is located adjacent to the northern corner of the site. The Felixstowe Branch Railway Line is present 200m to the south of the site.



#### 2.3.4. Ground Cover and Topography

The ground cover at both sites is agricultural land which at the time of the site visit, comprised crops and ploughed soil at Seven Hills and grass at Innocence Farm. Felixstowe Road is present within the south of the Seven Hills site. Both sites are generally flat.

#### 2.3.5. Potential Hazards and Constraints

Access to the site may be restricted due to landowner agreements and the current use of the agricultural fields, additional biosecurity measures may be required.

## 2.3.6. Visual / Olfactory Evidence of Contamination

No visual or olfactory evidence of contamination was noted during the site visit completed in March 2019.



# 3. Environmental Setting

# 3.1. General

Envirocheck reports [1] have been used to provide information relating to the sites and surrounding areas and are presented in Appendix B. Publicly-available sources of information have also been consulted to provide additional information, including British Geological Survey (BGS) geological mapping and historical borehole records [2], the Environment Agency website [3], Defra's MAGIC online mapping [4], Zetica online unexploded ordnance (UXO) risk maps [5], and Suffolk Biological Records Centre [6] website.

# 3.2. Site History

A review of the historical and current land use of the Seven Hills and Innocence Farm sites and surrounding area has been undertaken to identify the nature and location of potentially contaminative activities that may have taken place on or adjacent to the sites.

Historical maps between 1881 and 1994 at the 1:2,500 scale and between 1884 and 2018 at the 1:10,000 scale are presented within the Envirocheck reports [1], included in Appendix B. The historical review looks at previous land uses within 500m of the boundary of each site. Key aspects of the site history have been summarised for each site in Table 3.1 and Table 3.2 below.

Date (Scale)	On-site	Surrounding area
1884 (1:2,500) 1884-1887 (1:10,560)	The site is shown as undeveloped agricultural land divided into two fields. Some mature trees are located around the boundaries. A road is present within the south of the site.	Agricultural land is present surrounding the north and west of the site. Levington Heath lies to the east and south-east of the site, comprising health land cross-cut by footpaths with several burial mounds (Tumuli). A plantation is present in the centre of the heath and residential properties are present in the east of the heath. The Felixstowe Branch Line is present along the southern boundary of the site with fields beyond. Levington Lane is present adjacent to the north-east of the site. Skouldings Pit is located approximately 200m north of the Option 1 site. Potter's Hole gravel pit and Scotland Barn Gravel pit are located approximately 150m west and 400m north-east of the site. Manor Ponds are located approximately 450m west.
1904 (1:2,500) 1904 (1:10,560)	No significant changes.	No significant changes.
1926 (1:2,500) 1927-1928 (1:10,560)	No significant changes.	No significant changes.
1938 (1:10,560) Partial	No significant changes.	No significant changes.
1957/1958 (1:10,000)	No significant changes.	No significant changes.
1966-1970 (1:2,500)	No significant changes.	The Skouldings Pit approximately 200m to the north of the site is shown as a refuse tip. The road to the south of the site is shown as the A45.
1970-1975 (1:10,000)	No significant changes.	An Agricultural Research Station is now present 480m to the south of the site.
1984-1986 (1:2,500) 1984 (1:10,000)	No significant changes. The road within the south of the site has been renamed as Felixstowe Road.	Two ponds are shown immediately north of the site. A new road (A45) has been constructed along the northern boundary of the site.
1990 (1:2,500) 1988-1989 (1:10,000)	No significant changes.	Skouldings Pit approximately 200m to the north of the site is no longer indicated on the map.

 Table 3.1
 Summary of Seven Hills (Option 1) site history



Date (Scale)	On-site	Surrounding area
2003 (1:10,000)	No significant changes.	The Agricultural Research Station has now been renamed as Levington Park. The A45 along the north of the site has been renamed as the A14.
2009 (1:10,000)	No significant changes.	No significant changes.
2013 (1:10,000)	No significant changes.	No significant changes.
2018 (1:10,000)	No significant changes.	No significant changes.

#### Table 3.2 Summary of Innocence Farm (Option 2) site history

Date (Scale)	On-site	Surrounding area (approximate distance and direction)	
1881 (1:2,500) 1886 (1:10,560)	The site is shown as undeveloped agricultural land.	Croft Lane is present along the north-western boundary of the site, an unnamed road along the south-western boundary and a footpath along the north-eastern boundary of the site. Croft House including a well is located adjacent to the northern corner of the site. The rest of the area surrounding the site mainly comprises agricultural land. The Felixstowe Branch Railway Line is located approximately 200m south. Moston Hall is located approximately 350m south and a Smithy is located 500m south.	
1903 -1904 (1:2,500) & 1904 (1:10,560)	No significant changes.	No significant changes.	
1926 (1:2,500) 1927-1928 (1:10,560)	No significant changes.	The Smithy is no longer shown.	
1938 (1:10,560) Partial	No significant changes.	No significant changes.	
1957/1958 (1:10,000)	No significant changes.	Several buildings have been constructed 180m to the south-east of the site and several communication masts are located in the area with located 10m to the south-east of the site boundary.	
1966-1973 (1:2,500)	'Posts' assumed to be associated with a fence are present along the north-western and south- eastern boundaries of the site.	shown as the A45.	
1970-1975 (1:10,000)	No significant changes.	No significant changes.	
1988-1989 (1:10,000)	No significant changes.	No significant changes.	
1993 (1:2,500)	No significant changes.	No significant changes.	
2003 (1:10,000)	No significant changes.	The A45 has now been renamed as the A14.	
2009 (1:10,000)	No significant changes.	No significant changes.	
2013 (1:10,000)	No significant changes.	No significant changes.	
2018 (1:10,000)	No significant changes.	No significant changes.	

Both sites have remained largely undeveloped for the period covered by the available historical maps (from 1881 to present).

The land use in the surrounding areas has also remained predominantly agricultural since 1881 (the earliest available map). However, there are some activities which could pose a potential contamination risk, including the construction and operation of the Felixstowe Branch Railway Line which is located adjacent to the Seven Hills site and 200m south of Innocence Farm, and the A45 (later renamed the A14) which is located adjacent to both sites. In addition, a Smithy has been





identified on historic maps between 1881 and 1926 located 500m to the south of the Innocence Farm site.

Available mapping does not suggest any other activities in the surrounding area that are likely to pose a contamination risk to the site.

# 3.3. Superficial and Bedrock Geology

The geological sequence of the proposed option sites has been determined from the BGS website [2].

## 3.3.1. Made Ground / Artificial Deposits

Made Ground is not indicated to be present underlying the Seven Hills or Innocence Farm site [2]. The Skouldings Pit refuse tip located approximately 200m north of Severn Hills is shown as artificial ground and an area of infilled ground is indicated 400m north-east of Innocence Farm associated with the former gravel pit. The areas adjacent to the Felixstowe Branch line and the A14 also have the potential to include Made Ground. In addition, due to the agricultural nature of the sites and surrounding area, there is the potential for fly tipping as well as the potential for farmers tips, the constituents of which will be unknown.

## 3.3.2. Superficial Deposits

Available BGS records indicate that both sites are underlain by superficial deposits of the Kesgrave Catchment Subgroup, which comprises fluvial sands and gravels and lacustrine and organic silts, clays and peats of the pre-diversionary River Thames, and the pre-glacial soils developed on such deposits.

## 3.3.3. Bedrock and Structural Features

According to the BGS website, bedrock geology beneath both sites comprises sand of the Red Crag Formation, described as 'coarse-grained, poorly sorted, cross-bedded, abundantly shelly sands'.

There are no significant structural features recorded on or within 500m of the sites.

#### 3.3.4. BGS Historic Borehole Logs

Historical borehole logs [2] have been identified in two areas within 500m of the Seven Hills and Innocence Farm sites and are presented in Appendix C. A summary of the logs is provided below.

#### 3.3.4.1. Ipswich Southern Bypass

There are three BGS borehole logs located on the Seven Hills site and an additional five boreholes located within 500m of the site. The majority of the boreholes were drilled for the construction of the A14 in 1976.

A review of the logs indicates the following geological sequence:

- Topsoil ground level to 0.8 metres below ground level (m bgl);
- Kesgrave Catchment Group 0.9m to 6.7m bgl comprising interbedded medium dense light brown sand and gravel and stiff clay;
- Red Crag Formation 4.3m to 13.1m bgl comprising medium dense dark brown fine and medium sand with bands of sandstone; and
- London Clay from 13.4m bgl (depth not proven).

#### 3.3.4.2. Kirton, Suffolk

There is one BGS borehole log located 450m north-east of the Innocence Farm site.

A review of the log indicates the following geological sequence:

- Topsoil ground level to 0.3m bgl;
- Kesgrave Catchment Group 0.3m to 4.9m bgl comprising medium to coarse light brown sand with fine subrounded gravel; and



- Red Crag Formation 4.9m to 11.3m bgl comprising fine to medium red brown sand with occasional flint; and
- London Clay from 11.3m bgl (depth not proven).

#### 3.3.5. Local Geological Sites

According to mapping on the Suffolk Biological Records Centre website [6] neither of the sites are located within a Local Geological Site formerly known as Regionally Important Geological or Geomorphological Sites (RIGS).

# 3.4. Mineral Extraction and Ground Stability

#### 3.4.1. Mining and Natural Cavities

The Envirocheck reports [1] indicates that both of the sites are in an area unlikely to be affected by coal mining, and there is no hazard relating to the non-coal mining areas of Great Britain.

#### 3.4.2. Historical Extractive Activities

The Envirocheck reports [1] indicates that historical extractive activities have been undertaken within 500m of the Seven Hills site. Potter's Hole Gravel Pit and Scotland Barn Gravel Pit located 150m west and 400m north-east are recorded as former opencast sand and gravel pits. These gravel pits were also identified on the historical maps together with Skouldings Pit, which is located 200m north of the Seven Hills site.

No other historical extractive activities were identified on or within 500m of the sites. Furthermore, the Suffolk County Council Minerals Local Plan [7] indicates there are no planned areas of mineral extraction within 1km of the sites and the sites are not located within a Mineral Safeguarding Area.

#### **Ground Stability** 3.4.3.

The ground stability conditions for both of the sites, according to the Envirocheck reports [1], are listed in Table 3.3.

#### Table 3.3 Ground stability conditions

Condition	Potential
Collapsible ground stability hazards	Very low
Compressible ground stability hazards	No hazard
Ground dissolution stability hazards	No hazard
Landslide ground stability hazards	Very low
Running sand ground stability hazards	Very low
Shrinking or swelling clay ground stability hazards	No hazard

#### 3.5 Radon

The Envirocheck reports [1] and BRE Radon maps [8] state that both sites are in a lower probability radon area, as less than 1% of homes are above the action level. Therefore, no radon protective measures are necessary in the construction of any new buildings on site, although buildings are currently not proposed for the freight management facility.

It should be noted that it is not a requirement to test new non-domestic buildings for radon gas. However, under the Health and Safety at Work Act, the employer has a duty to ensure that the risk to employees from radon is kept within acceptable levels.



## 3.6. Hydrogeology

According to the Envirocheck reports [1] the superficial deposits underlying the sites are classified as a Secondary A Aquifer<sup>1</sup>. The Red Crag Formation underlying the sites is classed as a Principal Aquifer<sup>2</sup>. The sites do not lie within or adjacent to a groundwater Source Protection Zone (SPZ)<sup>3</sup>.

The sites are recorded as having soils of high leaching potential (H2) which are described as deep, permeable, coarse textured soils which readily transmit a wide range of pollutants because of their rapid drainage and low attenuation potential.

## 3.6.1. Groundwater Abstractions

The Envirocheck reports [1] indicate there are no licensed groundwater abstractions within 500m of the either of the sites. However, it is noted that a well is indicated to be present associated with Croft House, located adjacent to the northern corner of the Innocence Farm site.

#### 3.6.2. Groundwater Discharge Consents

The Envirocheck reports [1] indicate there are no licensed discharge consents to groundwater within 500m of the sites.

# 3.7. Hydrology

Two raised balancing ponds are located immediately north of the Seven Hills site. There is also a drainage channel approximately 70m south-west of the Innocence Farm site running parallel to the A14.

There are several other drainage channels, ponds and unnamed streams located within 500m of the both of the sites including:

- Soakaway ponds located approximately 350m north-west of Innocence Farm;
- Manor Ponds located approximately 400m south-west of Seven Hills;
- Small unnamed watercourse located approximately 400m north-east of Innocence Farm; and
- Small pond and unnamed watercourse located approximately 470m south-west of Innocence Farm.

#### 3.7.1. Surface Water Abstractions

The Envirocheck reports [1] indicate there are no water abstractions relating to surface water within 500m of the either of the sites.

The Innocence Farm site is located within a Drinking Water Protection Area (surface water) [9].

## 3.7.2. Surface Water Discharge Consents

The Envirocheck reports [1] indicate there are no licensed discharge consents to surface water within 500m of the sites.

# 3.8. Flood Risk

The Environment Agency flood risk map contained within the Envirocheck reports [1], and the flood maps available on the Government website [3] indicate that both sites are not located within an area known to be at risk from flooding from rivers or the sea.

<sup>&</sup>lt;sup>1</sup> A Secondary A aquifer is defined as permeable layers capable of supporting water supplies at a local rather than strategic scale, and in some cases forming an important source of base flow to rivers. These are generally aquifers formerly classified as minor aquifers

<sup>&</sup>lt;sup>2</sup> Principal Aquifers are layers of rock or drift deposits that have high intergranular and/or fracture permeability - meaning they usually provide a high level of water storage. They may support water supply and/or river base flow on a strategic scale. In most cases, principal aquifers are aquifers previously designated as major aquifer.

<sup>&</sup>lt;sup>3</sup> Source Protection Zones show the risk of contamination from activities that might cause pollution in the area. The closer the activity, the greater the risk.

SNC · LAVALIN

The Government website shows that the north western part of both the Seven Hills site and the Innocence Farm site may be prone to surface water flooding<sup>4</sup>. The risk is given as being between low and high. The remainder of the site is classified as having a very low risk of surface water flooding.

## 3.9. Pollution Incidents to Controlled Waters

The Envirocheck reports [1] indicate that there have not been any pollution incidents to surface water within 500m of the sites.

# 3.10. Substantiated Pollution Incident Register

The Envirocheck reports [1] indicate that there are no substantiated pollution incident register entries within 500m of the sites.

# 3.11. Landfills and Waste Management Sites

The Envirocheck reports [1] indicate that there are none of the following within 500m of the sites:

- Historic landfill sites;
- Authorised landfill sites; or
- Waste transfer sites.

It is noted that historical maps indicate that the Skouldings Pit located approximately 200m north of the Seven Hills site was used as a refuse tip from the 1960s to 1990s. However, there are no records provided in the Envirocheck reports [1] in relation to the tip.

# 3.12. Hazardous Substances

The Envirocheck Reports [1] indicate that there are none of the following sites located on or within 500m of the sites:

- Control of Major Accident Hazards Sites (COMAH);
- Explosive Sites;
- Notification of Installations Handling Hazardous Substances (NIHHS);
- Planning Hazardous Substance Consents; or
- Planning Hazardous Substance Enforcements.

# 3.13. Integrated Pollution Prevention and Control (IPPC)

According to the Envirocheck reports [1] there are no IPPCs within 500m of the sites.

# 3.14. Registered Radioactive Substances

According to the Envirocheck reports [1] there are no registered radioactive substances within 500m of the sites.

# 3.15. Fuel Stations

There are no fuel stations recorded within 500m of the sites according to the Envirocheck reports [1].

<sup>&</sup>lt;sup>4</sup> Surface water flooding occurs when rainwater does not drain away through the normal drainage systems or soak into the ground, but lies on or flows over the ground instead. 'High' risk means that each year, this area has a chance of flooding of greater than 1 in 30 (3.3%). 'Medium' risk means that each year, this area has a chance of flooding of between 1 in 100 (1%) and 1 in 30 (3.3%). 'Low' risk means that each year, this area has a chance of flooding of between 1 in 1000 (0.1%) and 1 in 100 (1%). 'Very low' risk means that each year, this area has a chance of flooding of less than 1 in 1000 (0.1%). NOT PROTECTIVELY MARKED



# 3.16. Contemporary Trade Directories

The Envirocheck Reports [1] indicate that there is an active car dealership located 25m north of the Innocence Farm site.

# 3.17. Sensitive Land Uses

The Envirocheck reports [1] and MAGIC website [4] were reviewed for sensitive statutory and nonstatutory designations within 500m of the sites.

The Suffolk River Valleys is recorded as an Environmentally Sensitive Area located 225m south west of the Innocence Farm site.

The Suffolk Coast and Heaths is recorded as an Area of Outstanding Natural Beauty located approximately 400m south of the Innocence Farm site.

The Envirocheck reports [1] indicate that both sites lie within a surface and groundwater water Nitrate Vulnerable Zone (NVZ)<sup>5</sup>.

Several burial mounds (Tumuli) are noted within the historical maps present within Levington Heath adjacent to the east and south-east of the Seven Hills site.

# 3.18. Other Relevant Information

#### 3.18.1. Unexploded Ordnance (UXO)

A Zetica UXO map [5] was obtained to assess the risk of encountering UXO at the sites, and is included as Appendix D. The map indicates that both sites are located within an area that has a low risk of UXO being present.

<sup>&</sup>lt;sup>5</sup> Nitrate Vulnerable Zone (NVZ) is designated where land drains and contributes to the nitrate found in 'polluted' waters. Polluted waters include:

<sup>•</sup> Surface or ground waters that contain at least 50mg per litre (mg/l) nitrate

<sup>•</sup> Surface or ground waters that are likely to contain at least 50mg/l nitrate if no action is taken

<sup>•</sup> Waters which are eutrophic, or are likely to become eutrophic if no action is taken

A water is eutrophic if it contains levels of nitrogen compounds that cause excessive plant growth resulting in 'an undesirable disturbance to the balance of organisms present in the water and to the quality of the water'.



# 4. Preliminary Conceptual Site Model (PCSM)

# 4.1. Approach to PCSM

The PCSM has been developed based on the site description provided in Section 2.1.

Land contamination is assessed through the identification of risk presented by potential contaminant linkages (PCLs), i.e. Source – Pathway – Receptor relationships, and the development of a Conceptual Site Model (CSM). Guidance provided by the Environment Agency in CLR11<sup>6</sup> [10] and the Guiding Principles for Land Contamination (GPLC) documents [11] provide the technical framework for the development of such CSMs and the application of risk assessment (qualitative or quantitative) to consider whether potential pollutant linkages are significant and require appropriate management or mitigation.

The National Policy Statement (NPS) for Energy Infrastructure, accompanied by the NPS for Nuclear Power Generation, does not make specific requirement for Land Quality assessment beyond the requirement to consider the risks posed by land contamination and need for an EIA. Section 4.10 of the NPS EN-01 confirms that issues related to land quality may be subject to separate regulation, and therefore the National Planning Policy Framework (NPPF) [12] has been consulted regarding the need for additional environmental assessment.

The NPPF [12] states that "to prevent unacceptable risks from pollution and land instability, planning policies and decisions should ensure that new development is appropriate for its location. The effects (including cumulative effects) of pollution on health, the natural environment or general amenity, and the potential sensitivity of an area or proposed development to adverse effects from pollution, should be taken into account. Where a site is affected by contamination or land stability issues, responsibility for securing a safe development rests with the developer and/or landowner."

The basis of CLR11 and GPLC1 is the development of the Conceptual Site Model (CSM) which is the representation of the source-pathway-receptor (pollutant) linkages on which the assessment of risk can be based.

The basic approach to the human health and controlled water risk assessment reported here follows the principles given in CLR11 and GPLC1, i.e. application of the following assessment hierarchy:

- Tier 1 risk screening by establishment of potential pollutant linkages, i.e. the preliminary conceptual site model (PCSM);
- Tier 2 generic quantitative assessment using Generic Assessment Criteria (GACs) that represent 'minimal' or 'tolerable' risk; and
- Tier 3 quantitative risk assessment using Site Specific Assessment Criteria (SSACs) that represent 'unacceptable risk', or where generic assessment criteria are not available or they are not applicable to the CSM.

At this stage, the following Preliminary Conceptual Site Model (PCSM) has been developed using the proposed scheme details and desk study information summarised in the preceding sections of this report, i.e. a Tier 1 assessment.

# 4.2. Risk Estimation

Through consideration of the potential consequence and likelihood of exposure occurring, a potential risk rating for each PCL has been assigned and is presented in Table 4.5. The purpose of this assessment is to focus upon the potential risks present based on the proposed development, with no mitigation measures. The definitions of estimated risk are taken from CIRIA report C552 [13] and have been summarised in Table 4.1 below.

<sup>&</sup>lt;sup>6</sup> It is noted that CLR11 is due to be withdrawn in December 2019 and replaced by updated online guidance: Environment agency (June 2019) Land contamination: Risk Management (LCRM).

NOT PROTECTIVELY MARKED



Risk Level	Definition
Very High Risk	There is a high probability that severe harm could arise to a designated receptor or there is evidence that severe harm to a designated receptor is currently happening. This risk, if realised, is likely to result in a substantial liability. Urgent investigation (if not already undertaken) and remediation are likely to be required.
High Risk	Harm is likely to arise to a designated receptor. Realisation of the risk is likely to present a substantial liability. Urgent investigation (if not already undertaken) is required and remedial works may be necessary in the short term and are likely over the long term.
Medium Risk	It is possible that harm could arise to a designated receptor. However, it is either relatively unlikely that any such harm would be severe, or if any harm were to occur it is more likely that the harm would be relatively mild. Investigation (if not already undertaken) is normally required to clarify the risk and to determine the potential liability. Some remedial works may be required in the long term.
Low Risk	It is possible that harm could arise to a designated receptor, but it is likely that this harm, if realised, would be mild. Further investigation is not necessarily required, however should be considered to confirm that there is no unanticipated contamination present.
Very Low Risk	The possibility of harm to the designated receptor is either not plausible or, if the possibility of harm is plausible, risk is considered to be very unlikely with attenuation along the exposure pathway. Further investigation is not necessarily required, however may be considered to confirm that there is no unanticipated contamination present.

#### Table 4.1 Definitions of estimate risk

The risk is evaluated through the probability matrix presented in Table 4.2. The definitions of probability and consequence are given in Appendix D.

# Table 4.2 Estimation of the level of risk by comparison of consequence and probability Consequence Consequence

(poo		Severe	Medium	Mild	Minor
ty (Likelihood)	High Likelihood	Very High Risk	High Risk	Moderate Risk	Moderate / Low Risk
	Likely	High Risk	Moderate Risk	Moderate / Low Risk	Low Risk
bability	Low Likelihood	Moderate Risk	Moderate / Low Risk	Low Risk	Very Low Risk
Prob	Unlikely	Moderate / Low Risk	Low Risk	Very Low Risk	Very Low Risk

# 4.3. Preliminary Conceptual Site Model (PCSM)

Based upon the historical and present land uses identified in the Envirocheck reports [1] and publicly available information reviewed, a PCSM has been produced, identifying potential sources of contamination, migration or exposure pathways and receptors for the site. A worst-case scenario has been adopted in the preparation of this PCSM, i.e. all likely potential sources, exposure or migration pathways and sensitive receptors have been assumed to be present.

The following sections are described in terms of the potential source – pathway – receptor PCLs, which are defined by interpretation of the information contained within this desk study and the details of the proposed development, correct at the time of writing (July 2019).

## 4.3.1. Potential Contaminants

The potential sources of contamination and associated groups of potential contaminants of concern have been identified from the desk-based review of information, and are outlined in Table 4.3 below. The list of activities and contaminants of concern listed in the table below should not be considered exhaustive and provides a guide to the likely range of contaminants which may be present at or around the site.



	Activity / Feature	Potential Contaminants
On-site	Farmland within the boundary of both sites. Potential for unmapped farmers tips.	Contamination risk from herbicides, pesticides, silage, effluent, and fuel oils. Risk of inorganic and organic contamination including metals and hydrocarbons, polychlorinated biphenyls (PCBs), asbestos, etc.
	Made Ground associated with the construction of Felixstowe Road as well as activities associated with its operation.	A range of inorganic and organic contaminants including polyaromatic hydrocarbons (PAHs), coal tars, asbestos and ground gases. Fuels and oils attributed to spills from vehicles on the roads included within the site boundary, plus exhaust particulates.
Off-site	Made Ground associated with the construction of the A14, Felixstowe Road and local roads adjacent to both sites, as well as activities associated with their operation.	A range of inorganic and organic contaminants including PAHs, coal tars, asbestos and ground gases. Fuels and oils attributed to spills from vehicles on the roads included within the site boundary, plus exhaust particulates.
	Car dealer located 25m north of the Innocence Farm site.	Metals and organic contaminants from petroleum petrol additives, diesel, oils / lubricants.
	Made Ground associated with the construction of the Felixstowe Branch line adjacent the Seven Hills site and 200m south of the Innocence Farm site, and activities associated with its operation.	A range of inorganic and organic contaminants including hydrocarbons, PCBs, PAHs, solvents and metals; from used in the construction of the railway.
	Farmland surrounding both sites. Potential for unmapped farmers tips.	Contamination risk from herbicides, pesticides silage, effluent, and fuel oils. Risk of inorganic and organic contamination including metals hydrocarbons, PCBs, and asbestos, etc.
	Former gravel pits located 150m west, 200m north and 400m north-east of the Seven Hills site likely to be infilled.	A range of inorganic and organic contaminants including metals and hydrocarbons and the potential for asbestos and ground gas generation
	Unregistered refuse tip (Skouldings Pit) located 200m north of the Seven Hills site.	Accepted waste is unknown but potentia contaminants may include inorganic and organic contaminants such as metals, hydrocarbons PCBs, asbestos and a potential for vapour and or ground gas generation.
	Smithy located 500m south of the Innocence Farm site.	Metals, lubricants, ash and oils.

#### Table 4.3 Summary of potential on-site and off-site sources of contamination

#### 4.3.2. Potential Receptors

This section details potential receptors which are relevant to the current site uses and may be relevant to the construction and operation of the site. Following the removal of the freight management facility and reinstatement of the site, receptors will revert back to the current site use. Potential receptors are outlined in Table 4.4.

<b>Receptor Groups</b>	Current site use	Proposed Freight Management Facility
Human health	Farmers and workers on agricultural land	Construction / maintenance workers
(on-site)	-	Users of the Freight Management Facility
	Users of Felixstowe Road	Users of Felixstowe Road
Human health (off-site)	Residents in neighbouring properties and users of commercial properties in the surrounding area	Residents in neighbouring properties and users of commercial properties in the surrounding area

 Table 4.4
 Summary of potential receptors



<b>Receptor Groups</b>	Current site use	Proposed Freight Management Facility
	Pedestrians accessing surrounding roads and footpaths	Pedestrians accessing surrounding roads and footpaths
	Farmers and workers on surrounding agricultural land	Farmers and workers on surrounding agricultural land
Controlled water	Groundwater in Secondary A superficial and Principal bedrock aquifers	Groundwater in Secondary A superficial and Principal bedrock aquifers
	Off-site surface watercourses, ponds and drainage channels within 500m of the site	Off-site surface watercourses, ponds and drainage channels within 500m of the site
Property	Existing on-site services and structures	Proposed on-site services and structures
	Existing off-site services and structures (including burial mounds)	Existing off-site services and structures (including burial mounds)
	Crops and livestock on-site and off-site	Crops and livestock off-site
Ecological	Suffolk River Valleys and Suffolk Coast and Heaths located 225m south-west and 400m south of the Innocence Farm site.	Suffolk River Valleys and Suffolk Coast and Heaths located 225m south-west and 400m south of the Innocence Farm site.

## 4.3.3. Potential Migration / Exposure Pathways

This section details the potential migration or exposure pathways between the sources of contamination and receptors identified above. For a pollutant linkage to exist between the contaminant sources identified and the potential receptors, a pathway must exist.

#### Potential Human Exposure Pathways:

Potential exposure pathways to the identified on-site human receptors include:

- Dermal contact with and ingestion of contaminants in soils, soil-derived dusts and water; and
- Inhalation of soil derived dust, fibres and gas/vapours.

The potential exposure pathways to the identified off-site human receptors include:

- Dermal contact with and ingestion of contaminants in soil-derived dusts and water that may have migrated off site; and
- Inhalation of soil derived dust, fibres and gas/vapours which may have migrated off site.

#### Potential Controlled Waters Exposure Pathways:

- Leaching of contaminants in soil to groundwater in underlying aquifer;
- Migration of contaminated water through preferential pathways such as underground services, pipes and granular material to groundwater in underlying aquifer;
- Lateral migration of contaminated groundwater with discharge to surface watercourses as base flow; and
- Discharge of contaminants entrained in surface water run-off followed by overland flow and discharge.

#### Potential Property Exposure Pathways:

- Direct contact of contaminants in soil and/or groundwater with buried services; and
- Migration of contaminated groundwater, ground gas and/or vapours along strata and preferential pathways such as service routes or differentially permeable strata; and
- Migration of contaminated waters/dust/fibres and subsequent uptake by crops or ingestion/inhalation/dermal contact by livestock.

#### Potential Ecological Exposure Pathways:



 Migration of contaminated waters/dust/fibres and subsequent uptake by flora or ingestion/ inhalation/dermal contact by fauna.

#### 4.3.4. PCSM and Underpinning Assessment Assumptions

Table 4.5 presents the key information included in the PCSM prepared for the sites in their current undeveloped state (baseline), and also for future scenarios (construction and operation). A post-operation (removal and reinstatement) scenario is considered to be the same as the baseline as the site will be returned to its original land use. The assessment has been undertaken using the following assumptions:

- The site has been as described in Section 2.1; and
- Construction has been carried out in accordance with appropriate Health and Safety and environmental protection requirements.

## Table 4.5 Preliminary Conceptual Site Model

Source	Receptor		Contaminant exposure / migration pathway	Baseline			Construction			Operation		
			patiway	Probability	Consequence	Risk Category	Probability	Consequence	Risk Category	Probability	Consequence	Risk Category
ON-SITE: Farmland within site boundary. Potential for unmapped farmers tips: Contamination risk from herbicides, pesticides, silage, effluent, and fuel oils. Risk of inorganic and organic contamination including metals and hydrocarbons, PCBs, asbestos, etc.	Human health: On-site	Farmers and workers on agricultural land		Unlikely	Mild	Very low risk	Receptor not present			Receptor not present		
		Construction / maintenance workers	Dermal contact with and ingestion of contaminants in soil, soil-derived dust and water. Inhalation of contaminants in soil, soil- derived dust, fibres and gas/vapours.	Receptor not present			Unlikely <sup>7</sup>	Mild	Very low risk	Unlikely <sup>7</sup>	Mild	Very low risk
		Users of Felixstowe Road		Unlikely	Minor	Very low risk.	Receptor not present			Unlikely	Minor	Very low risk.
		Users of the new freight management facility		Receptor not present			Receptor not present			Unlikely	Mild	Very low risk
	Human health: Off-site	Residents in neighbouring properties and users of commercial properties in surrounding area	Dermal contact with and ingestion of contaminants in soil, soil-derived dust and water which may have migrated off- site. Inhalation of contaminants in soil, soil- derived dust, fibres and gas/vapour which may have migrated off-site.	Unlikely	Mild	Very low risk	Unlikely	Mild	Very low risk	Unlikely	Mild	Very low risk
		Pedestrians accessing surrounding roads and footpaths		Unlikely	Mild	Very low risk	Unlikely	Mild	Very low risk	Unlikely	Mild	Very low risk
		Farmers and workers on surrounding agricultural land		Unlikely	Mild	Very low risk	Unlikely	Mild	Very low risk	Unlikely	Mild	Very low risk
	Controlled Waters	Secondary A superficial aquifer and Principal Bedrock aquifer	Leaching/migration of contaminants in soil to groundwater in underlying aquifers.	Unlikely	Medium	Low Risk	Low likelihood	Medium	Moderate / Low Risk	Unlikely	Medium	Low Risk
			Migration of contaminated groundwater, ground gas and/or vapours along strata and preferential pathways such as service routes or differentially permeable strata.	Unlikely	Medium	Low risk	Low likelihood	Medium	Moderate / Low risk	Unlikely	Medium	Low Risk
		Off-site surface watercourses / ponds within 250m of the site	Discharge of contaminants entrained in groundwater and/or surface water run-off followed by overland flow and discharge.	Unlikely	Minor	Very low risk	Unlikely	Minor	Very low risk	Unlikely	Minor	Very low risk
	Property / services	Existing on-site services and structures	Direct contact of contaminants in soil and/or groundwater with existing buried service.	Unlikely	Mild	Very low risk	Low likelihood	Mild	Low risk	Unlikely	Mild	Very low risk
			Migration of contaminated groundwater, ground gas and/or vapours along strata and preferential pathways such as service routes or differentially permeable strata.	Unlikely	Mild	Very low risk	Low likelihood	Mild	Low risk	Unlikely	Mild	Very low risk
		Existing off-site services and structures (including burial mounds)	Migration of contaminated groundwater, ground gas and/or vapours along strata and preferential pathways such as service routes or differentially permeable strata.	Unlikely	Mild	Very low risk	Unlikely	Mild	Very low risk	Unlikely	Mild	Very low risk
		Proposed on-site services and structures	Direct contact of contaminants in soil and/or groundwater with existing buried service.				Unlikely	Minor	Very low risk	Unlikely	Minor	Very low risk
			Migration of contaminated groundwater, ground gas and/or vapours along strata and preferential pathways such as service routes or differentially permeable strata.	Receptor not present			Unlikely	Mild	Very low risk	Unlikely	Mild	Very low risk
		Crops/Livestock (on- site)	Migration of contaminated waters/dust/fibres and subsequent	Unlikely	Minor	Very low risk	Receptor not present			Receptor not present		

<sup>7</sup> It has been assumed that all construction workers will adhere to site working practices, including use of appropriate PPE

Source	Receptor		Contaminant exposure / migration pathway	Baseline			Construction			Operation		
				Probability	Consequence	Risk Category	Probability	Consequence	Risk Category	Probability	Consequence	Risk Category
		Crops/Livestock (off- site)	uptake by crops or ingestion/inhalation/dermal contact by livestock.	Unlikely	Minor	Very low risk	Unlikely	Minor	Very low risk	Unlikely	Minor	Very low risk
	Ecological Receptors	Suffolk River Valleys and Suffolk Coast and Heaths (off-site)	Migration of contaminated waters/dust/fibres and subsequent uptake by flora or ingestion/ inhalation/dermal contact by fauna.	Unlikely	Minor	Very low risk	Unlikely	Minor	Very low risk	Unlikely	Minor	Very low risk
<b>OFF-SITE:</b> Made Ground associated with the construction of the roads	Human health: On-site	Farmers and workers on agricultural land	Dermal contact with and/or ingestion of	Unlikely	Minor	Very low risk	Receptor not present			Receptor not present		
including A14 Road and local roads adjacent to the site, as well as activities associated		Construction / maintenance workers	contaminants in windblown soil-derived dusts and water that may have migrated onto site. Inhalation of contaminants in soil, soil- derived dust, fibres and vapours which may have migrated onto site.	Receptor not present			Unlikely	Mild	Very low risk	Unlikely	Mild	Very low risk
with their operation.		Users of Felixstowe Road		Unlikely	Minor	Very low risk	Receptor not present			Unlikely	Minor	Very low risk.
Car dealer located 25m north of the site		Users of the new freight management facility	may have migrated onto site.	Receptor not present			Receptor not present			Unlikely	Mild	Very low risk
the construction of the railway line and activities associated with its operation. Former gravel pits Located 150m west, 200m north and 400m north-east likely to be	Controlled waters	Secondary A superficial aquifer and Principal	Leaching/migration of contaminants in soil to groundwater in underlying aquifers.	Unlikely	Medium	Low Risk	Low likelihood	Medium	Moderate / low Risk	Unlikely	Medium	Low Risk
		Bedrock aquifer	Migration of contaminated water through preferential pathways such as underground services, pipes and granular material to groundwater in underlying aquifers.	Unlikely	Medium	Low Risk	Low likelihood	Medium	Moderate / Iow Risk	Unlikely	Medium	Low Risk
infilled. Unregistered refuse tip (Skouldings Pit) located 200m north	Property/ Existing on-site services and structures	services and	Migration of contaminated groundwater, ground gas and/or vapours along strata and preferential pathways such as service routes or differentially permeable strata	Unlikely	Mild	Very low risk	Unlikely	Mild	Very low risk	Unlikely	Mild	
Smithy located 500m south of the site. Farmland within 500m of the site		Proposed on-site services and structures		Receptor not present			Unlikely	Minor	Very low risk	Unlikely	Minor	Very low risk
A range of organic contaminants including hydrocarbons, oils, PCBs, PAHs, solvents and creosote; metal, herbicides, pesticides, silage, effluent, asbestos, etc. Potential for vapour and / or ground gas generation.		Crops/Livestock (on- site)	Migration of contaminated waters/dust/fibres and subsequent uptake by crops or ingestion/inhalation/dermal contact by livestock.	Unlikely	Minor	Very low risk	Receptor not present			Receptor not present		

# 5. Summary and Conclusions

# 5.1. Data Gaps

A limitation to the identification and assessment of PCLs in this report is the absence of intrusive ground investigation data. This would give specific, localised information regarding the conditions of the underlying ground and would enable a more accurate identification of risk to human health and controlled waters.

# 5.2. Conclusions

The sites currently comprise open fields which appear to be used for agricultural purposes. There was no visual or olfactory evidence of contamination noted on the site during the site visit completed in March 2019. Potential limited on-site sources of contamination are considered to comprise the existing Felixstowe Road and agricultural uses of the sites including the potential for unidentified farmers tips. Several potential off-site sources of contamination were identified including Made Ground associated with the construction of the A14, local roads and the Felixstowe Branch Line as well as activities associated with their operation; a car dealer, former gravel pits, an unregister refuse tip and neighbouring farmland.

Risks to human health without mitigation measures are considered to be very low, based on the findings of the desk study. Risks to controlled waters were considered to be moderate / low to low. Risks to property and services were generally assessed as being low. Risks to ecological receptors are considered to be very low.

It has been assumed that during construction site workers will wear appropriate PPE and employ standard site management and mitigation procedures in order to protect receptors from exposure to / mobilisation of contaminants. On the basis of the risk classifications for the various receptors, the following recommendations for further investigation are considered appropriate:

	Highest risk classification	Recommended actions / further assessment					
Farmers/workers on agricultural land	Very low risk	Specific intrusive investigation is not likely to be required for contamination purposes. However, the low potential					
Construction / maintenance workers	Very low risk	for contamination should be confirmed through limited sampling and chemical analysis as part of a geotechnical ground investigation.					
Users of Felixstowe Road	Very low risk						
Users of the new Freight Management Facility	Very low risk						
Residents in adjacent properties and users of neighbouring commercial properties	Very low risk						
Pedestrians accessing surrounding roads	Very low risk						
Farmers and workers on agricultural land	Very low risk						
	agricultural land Construction / maintenance workers Users of Felixstowe Road Users of the new Freight Management Facility Residents in adjacent properties and users of neighbouring commercial properties Pedestrians accessing surrounding roads Farmers and workers on	ClassificationFarmers/workers on agricultural landVery low riskConstruction / maintenance workersVery low riskUsers of Felixstowe RoadVery low riskUsers of the new Freight Management FacilityVery low riskResidents in adjacent properties and users of neighbouring commercial propertiesVery low riskPedestrians accessing surrounding roadsVery low risk					

#### Table 5.1 Recommendations

Receptor		Highest risk classification	Recommended actions / further assessment				
Controlled waters	Groundwater in underlying Superficial Secondary A and Principal Bedrock aquifer	Moderate / low risk	Given the sensitivity of the receptors, it would be appropriate to ensure that the proposed works will not adversely affect groundwater through mobilisation of contamination or creation of preferential migration pathways. This could be through limited intrusive ground investigation and chemical analysis to establish whether there is a source of contamination present.				
	Off-site surface watercourses / ponds within 500m of the site	Low risk					
Property	Existing on-site services (if present)	Low risk	Specific intrusive investigation is not likely to be required for contamination purposes. However, the low potential				
	Existing off-site services and structures (including burial mounds)	Very low risk	for contamination should be confirmed through limited sampling and chemical analysis as part of a geotechnical ground investigation.				
	Future on-site services and structures	Very low risk					
	Crops/ Livestock (on-site and off-site)	Very low risk					
Ecology	Suffolk River Valleys and Suffolk Coast and Heaths (off-site)	Very low risk					

# 6. References

- [1] Envirocheck, "Report No.s 176556491\_1\_1 & 176558568\_1\_1," 2018.
- [2] British Geological Society, "Geoindex," 2018. [Online]. Available: http://mapapps2.bgs.ac.uk/geoindex/home.html?layer=BGSHydroMap. [Accessed 14 August 2018].
- [3] Uk Government, "Flood Warning Information Service," 2018. [Online]. Available: https://flood-warninginformation.service.gov.uk/long-term-flood-risk/map. [Accessed 14 August 2018].
- [4] DEFRA, "Magic Map," 2018. [Online]. Available: https://www.gov.uk/government/organisations/environment-agency. [Accessed 14 August 2018].
- [5] Zetica, "UXB Online Risk Map," 2018. [Online]. Available: https://zeticauxo.com/downloads-and-resources/risk-maps/. [Accessed 14 August 2018].
- [6] Suffolk Biological Records Centre, 2011. [Online]. Available: http://www.suffolkbis.org.uk/suffolk-sites. [Accessed 14 August 2018].
- [7] Suffolk County Council, "Minerals and waste policy," 2018. [Online]. Available: https://www.suffolk.gov.uk/planning-waste-and-environment/minerals-and-waste-policy/. [Accessed 14 August 2018].
- [8] Building Research Establishment (BRE), "Radon: Protective Measures for New Buildings. BRE Report B211.," 2007.
- [9] Natural England, "MAGIC," [Online]. Available: http://magic.gov.uk/. [Accessed August 2018].
- [10] Environment Agency and Defra, "Model Procedures for the Management of Contaminated Land," R&D Publication CLR11, 2004.
- [11] Environment Agency, "GPLC1: Guiding Principles for Land Contamination," 2010.
- [12] Communities and Local Government, "National Planning Policy Framework," 2012.
- [13] Construction Industry Research and Information Association (CIRIA), "Contaminated Land Risk Assessment: A guide to good practice (C552)," 2001.
- [14] "rowmaps," [Online]. Available: http://www.rowmaps.com/showmap.php?place=Levington&map=OS&lat=52.0059&lon=1.25235&lonew=E. [Accessed 14 August 2018].
- [15] Yell, "Yell.com," 2018. [Online]. Available: https://www.yell.com/. [Accessed 14 August 2018].

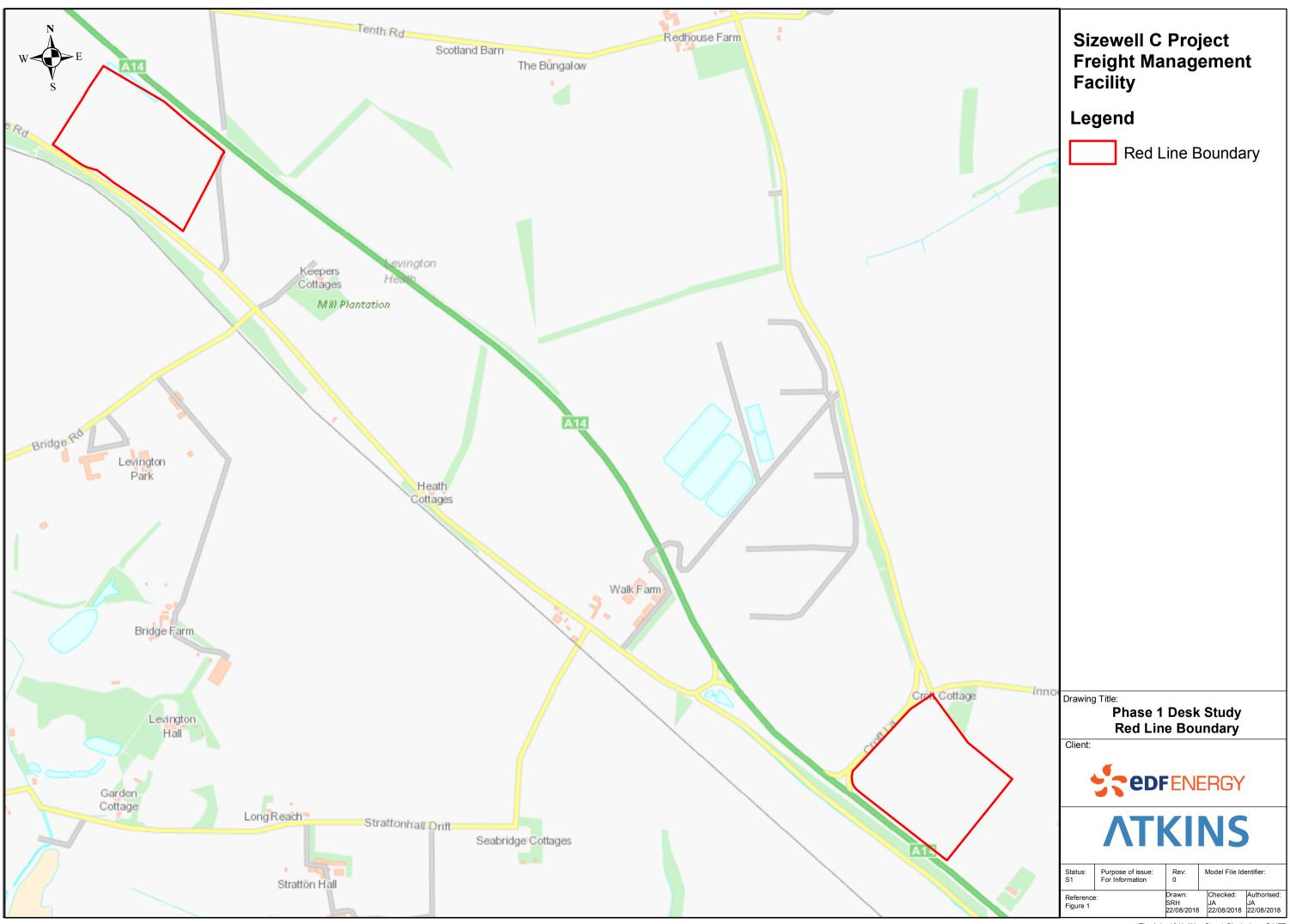
# Appendices



♦))

# Appendix A. Drawings and Figures

Please Note: The Desk Study Report completed in July 2019 is based on the red line boundary available at that date. Final red line boundaries have been issued in January 2020, however, these changes do not integrally change the conclusions and recommendations of this report.



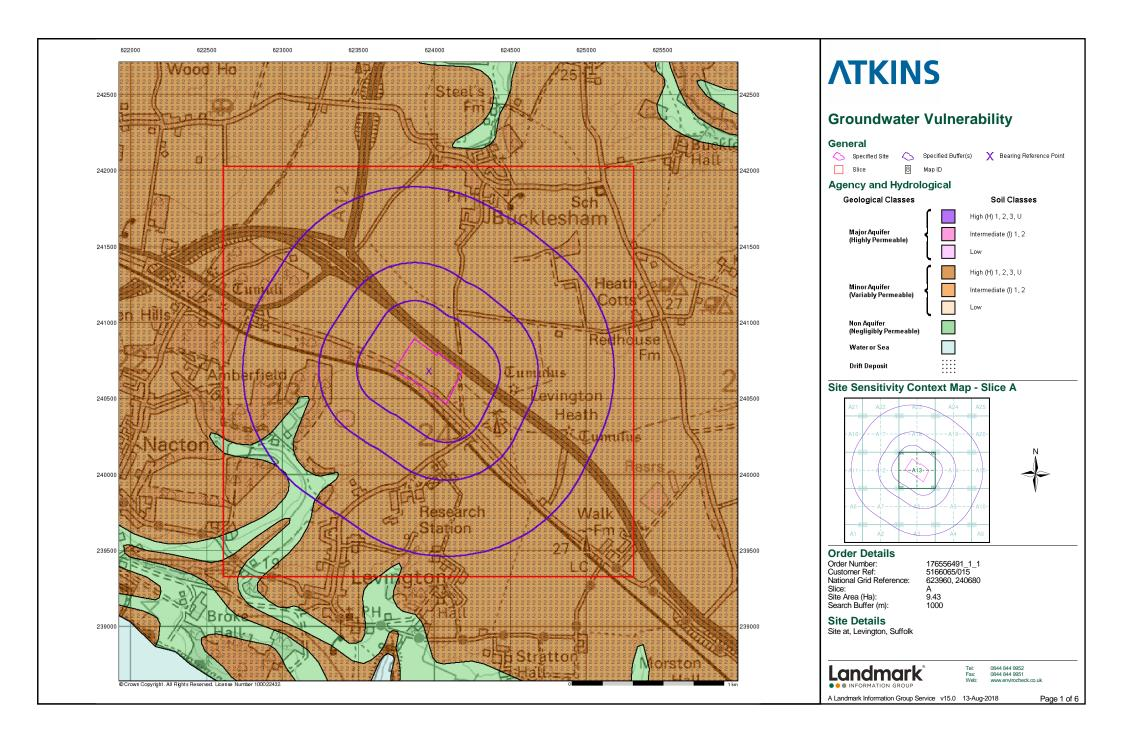
Service Layer Credits: Contains OS data © Crown Copyright and database right 2018

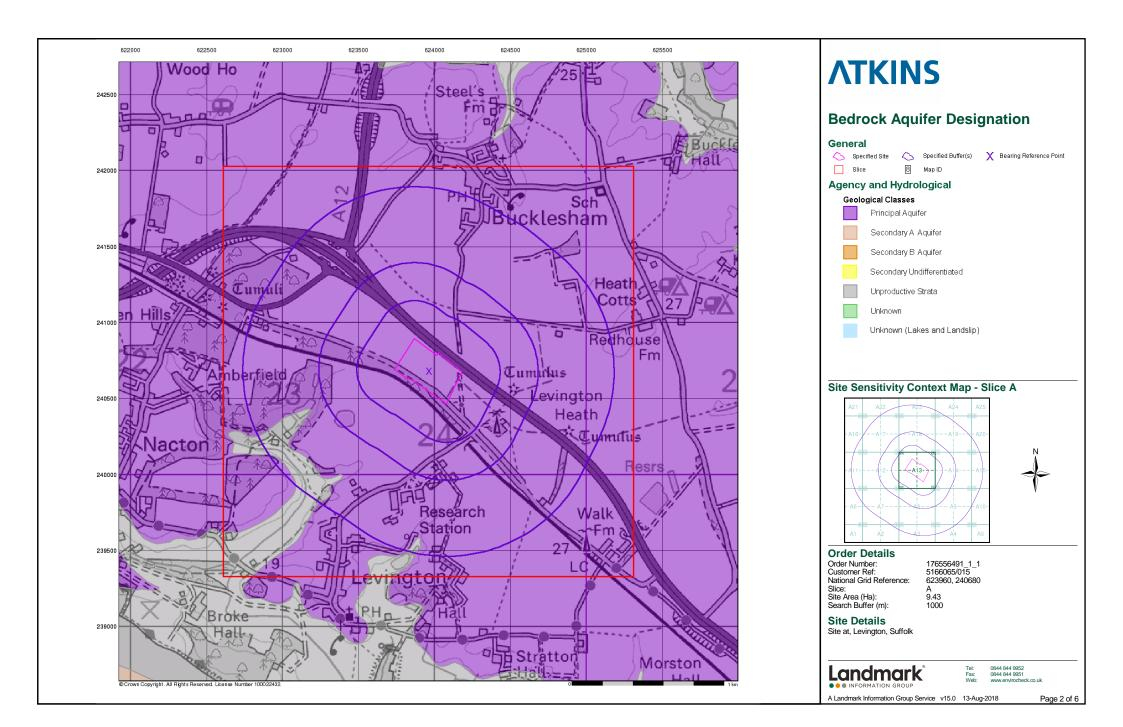
The Axis, 10 Holliday Street, Birmingham, B11TF www.atkinsglobal.com

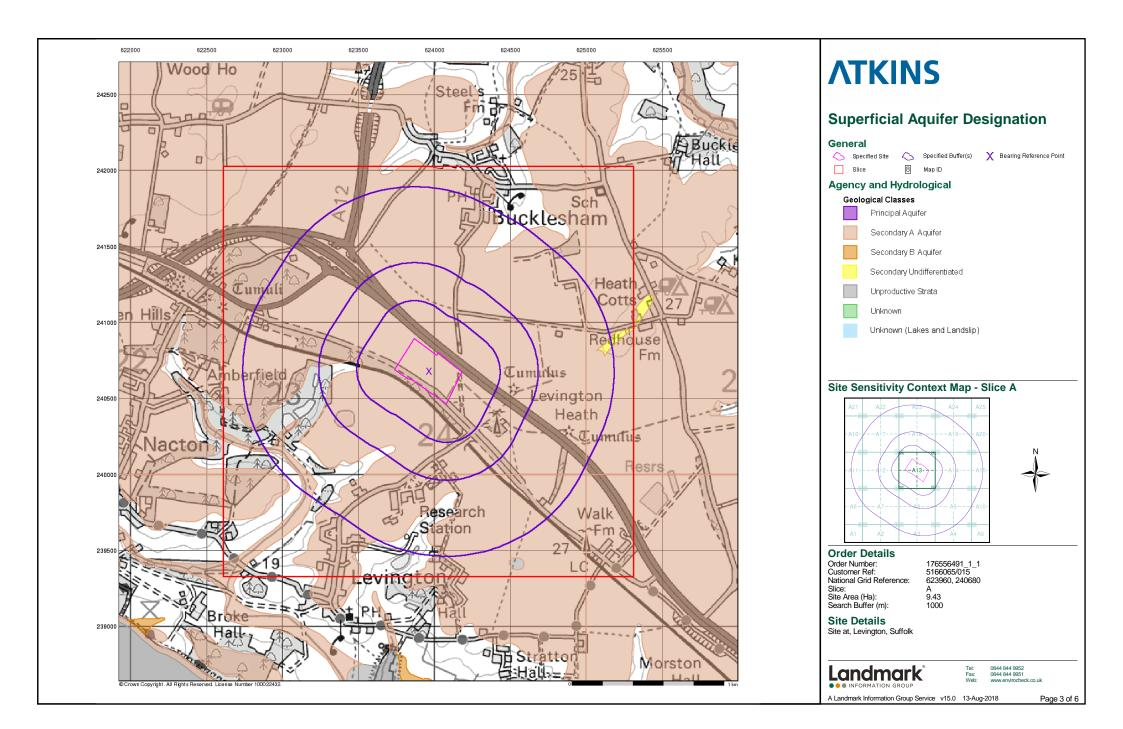


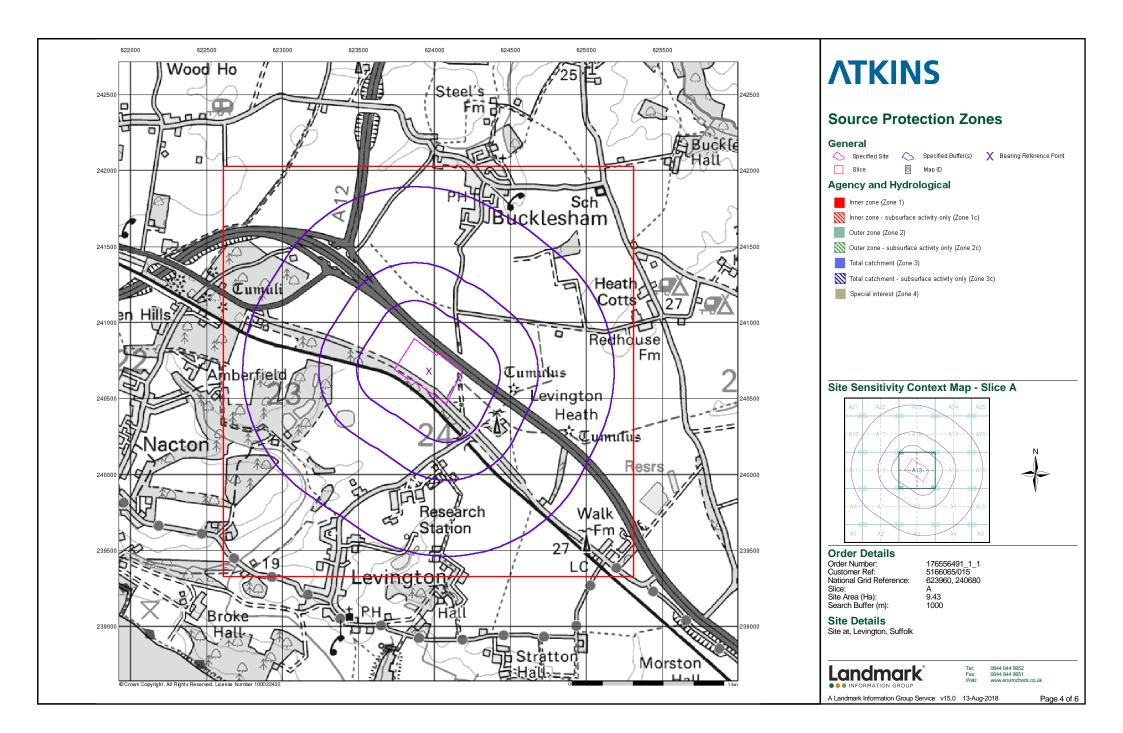


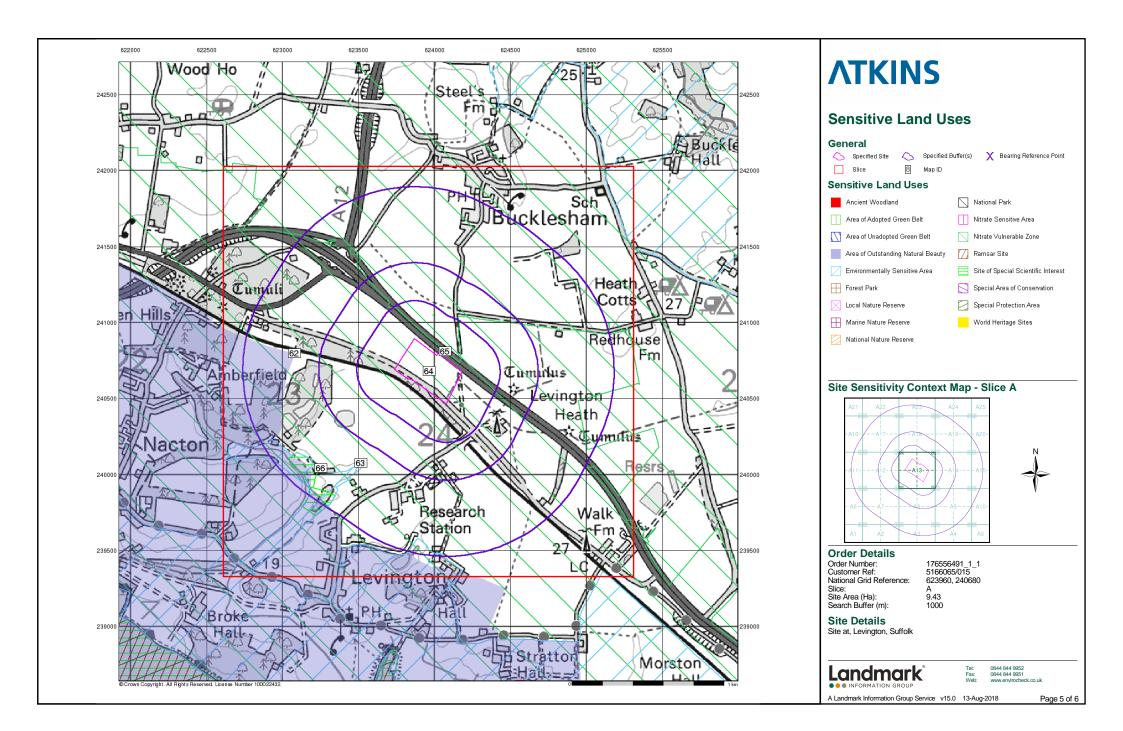
# Appendix B. Envirocheck Reports

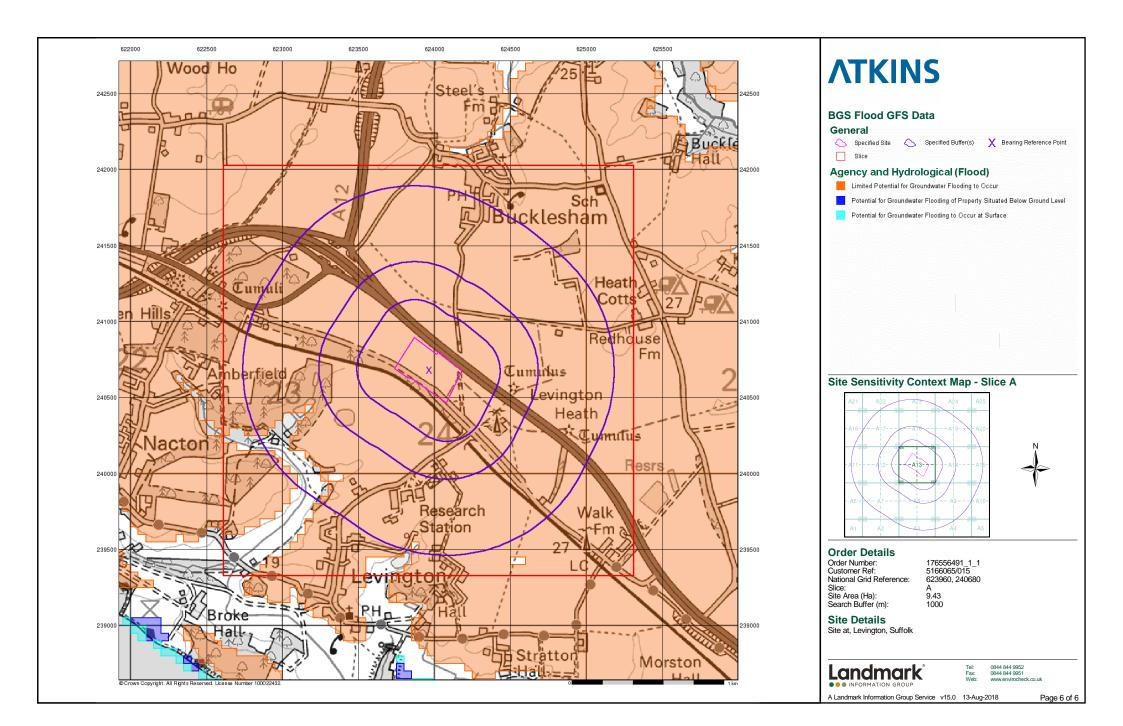












### **Envirocheck® Report:**

#### Datasheet

#### **Order Details:**

Order Number: 176556491\_1\_1

### Customer Reference: 5166065/015

National Grid Reference: 623960, 240680

Slice:

A Site Area (Ha): 9.43 Search Buffer (m):

1000

#### Site Details:

Site at Levington Suffolk

#### **Client Details:**

Mrs C Ellis Atkins Ltd The Axis 10 Holliday Street Birmingham B1 1TF



### ΛΤΚΙΝS

Report Section	Page Number
Summary	-
Agency & Hydrological	1
Waste	21
Hazardous Substances	-
Geological	23
Industrial Land Use	26
Sensitive Land Use	29
Data Currency	30
Data Suppliers	35
Useful Contacts	36

#### Introduction

The Environment Act 1995 has made site sensitivity a key issue, as the legislation pays as much attention to the pathways by which contamination could spread, and to the vulnerable targets of contamination, as it does the potential sources of contamination.

Tor this reason, Landmark's Site Sensitivity maps and Datasheet(s) place great emphasis on statutory data provided by the Environment Agency/Natural Resources Wales and the Scottish Environment Protection Agency; it also incorporates data from Natural England (and the Scottish and Welsh equivalents) and Local Authorities; and highlights hydrogeological features required by environmental and geotechnical consultants. It does not include any information concerning past uses of land. The datasheet is produced by querying the Landmark database to a distance defined by the client from a site boundary provided by the client. In the attached datasheet the National Grid References (NGRs) are rounded to the nearest 10m in accordance with Landmark's agreements with a number of Data Suppliers.

#### **Copyright Notice**

© Landmark Information Group Limited 2018. The Copyright on the information and data and its format as contained in this Envirocheck® Report ("Report") is the property of Landmark Information Group Limited ("Landmark") and several other Data Providers, including (but not limited to) Ordnance Survey, British Geological Survey, the Environme Agency/Natural Resources Wales and Natural England, and must not be reproduced in whole or in part by photocopying or any other method. The Report is supplied under nment

Landmark's Terms and Conditions accepted by the Customer. A copy of Landmark's Terms and Conditions can be found with the Index Map for this report. Additional copies of the Report may be obtained from Landmark, subject to Landmark's charges in force from time to time. The Copyright, design rights and any other intellectual rights shall remain the exclusive property of Landmark and /or other Data providers, whose Copyright material has been included in this Report.

#### Natural England Copyright Notice

Site of Special Scientific Interest, National Nature Reserve, Ramsar, Special Protection Area, Special Conservation Area, Marine Nature Reserve data (derived from Ordnance Survey 1:10000 raster) is provided by, and used with the permission of, Natural England who retain the copyright and Intellectual Property Rights for the data.

#### Scottish Natural Heritage Copyright

Contains SNH information licensed under the Open Government Licence v3.0.

#### **Ove Arup Copyright Notice**

The Mining Instability data was obtained on licence from Ove Arup & Partners Limited (for further information, contact mining.review@arup.com). No reproduction or further use of such Data is to be made without the prior written consent of Ove Arup & Partners Limited. The supplied Mining Instability data is derived from publicly available records and other third party sources and neither Ove Arup & Partners nor Landmark warrant the accuracy or completeness of such information or data.

#### Peter Brett Associates Copyright Notice

The cavity data presented has been extracted from the PBA enhanced version of the original DEFRA national cavity databases. PBA/DEFRA retain the copyright & intellectual property rights in the data. Whilst all reasonable efforts are made to check that the information contained in the cavity databases is accurate we do not warrant that the data is complete or error free. The information is based upon our own researches and those collated from a number of external sources and is continually being augmented and updated by PBA. In no event shall PBA/DEFRA or Landmark be liable for any loss or damage including, without limitation, indirect or consequential loss or damage arising from the use of this data.

#### Radon Potential dataset Copyright Notice

Information supplied from a joint dataset compiled by The British Geological Survey and Public Health England.

#### Natural Resources Wales Copyright Notice

Contains Natural Resources Wales information © Natural Resources Wales and Database Right. All rights Reserved. Contains Ordnance Survey Data. Ordnance Survey Licence

Contains Natural Resources Wales information © Natural Resources Wales and Database Right. All rights Reserved. Contains Ordnance Softwey Data. Ordnance Softwey Data. Ordnance Softwey Data. Ordnance Softwey Data Ordnance Softwey Data. Ordnance Softwey Data Ordnance Softwey Data. Ordnance Softwey Data Ordnance Softwey Data Ordnance Softwey Data. Contains Natural Resources Wales information © Natural Resources Wales and Database Right. All rights Reserved. Some features of this information are based on digital spatial data licensed from the Centre for Ecology & Hydrology © NERC (CEH). Defra, Met Office and DARD Rivers Agency © Crown copyright. © Cranfield University. © James Hutton Institute. Contains OS data © Crown copyright and database right 2018. Land & Property Services © Crown copyright and database right.

#### Report Version v53.0

Data Type	Page Number	On Site	0 to 250m	251 to 500m	501 to 1000m (*up to 2000m)
Agency & Hydrological					
BGS Groundwater Flooding Susceptibility	pg 1	Yes		Yes	n/a
Contaminated Land Register Entries and Notices					
Discharge Consents					
Prosecutions Relating to Controlled Waters			n/a	n/a	n/a
Enforcement and Prohibition Notices					
Integrated Pollution Controls					
Integrated Pollution Prevention And Control					
Local Authority Integrated Pollution Prevention And Control					
Local Authority Pollution Prevention and Controls	pg 1				1
Local Authority Pollution Prevention and Control Enforcements					
Nearest Surface Water Feature	pg 1		Yes		
Pollution Incidents to Controlled Waters	pg 1				1
Prosecutions Relating to Authorised Processes					
Registered Radioactive Substances					
River Quality					
River Quality Biology Sampling Points					
River Quality Chemistry Sampling Points					
Substantiated Pollution Incident Register					
Water Abstractions	pg 1				8 (*52)
Water Industry Act Referrals					
Groundwater Vulnerability	pg 16	Yes	n/a	n/a	n/a
Drift Deposits			n/a	n/a	n/a
Bedrock Aquifer Designations	pg 16	Yes	n/a	n/a	n/a
Superficial Aquifer Designations	pg 16	Yes	n/a	n/a	n/a
Source Protection Zones					
Extreme Flooding from Rivers or Sea without Defences				n/a	n/a
Flooding from Rivers or Sea without Defences				n/a	n/a
Areas Benefiting from Flood Defences				n/a	n/a
Flood Water Storage Areas				n/a	n/a
Flood Defences				n/a	n/a
OS Water Network Lines	pg 16				29

Data Type	Page Number	On Site	0 to 250m	251 to 500m	501 to 1000m (*up to 2000m)
Waste					
BGS Recorded Landfill Sites					
Historical Landfill Sites	pg 21				3
Integrated Pollution Control Registered Waste Sites					
Licensed Waste Management Facilities (Landfill Boundaries)					
Licensed Waste Management Facilities (Locations)					
Local Authority Landfill Coverage	pg 21	2	n/a	n/a	n/a
Local Authority Recorded Landfill Sites					
Potentially Infilled Land (Non-Water)	pg 21			1	2
Potentially Infilled Land (Water)					
Registered Landfill Sites	pg 22				1
Registered Waste Transfer Sites					
Registered Waste Treatment or Disposal Sites					
Hazardous Substances					
Control of Major Accident Hazards Sites (COMAH)					
Explosive Sites					
Notification of Installations Handling Hazardous Substances (NIHHS)					
Planning Hazardous Substance Consents					
Planning Hazardous Substance Enforcements					

Data Type	Page Number	On Site	0 to 250m	251 to 500m	501 to 1000m (*up to 2000m)
Geological					
BGS 1:625,000 Solid Geology	pg 23	Yes	n/a	n/a	n/a
BGS Estimated Soil Chemistry	pg 23	Yes	Yes		Yes
BGS Recorded Mineral Sites	pg 23		1	1	3
BGS Urban Soil Chemistry					
BGS Urban Soil Chemistry Averages					
CBSCB Compensation District			n/a	n/a	n/a
Coal Mining Affected Areas			n/a	n/a	n/a
Mining Instability			n/a	n/a	n/a
Man-Made Mining Cavities					
Natural Cavities					
Non Coal Mining Areas of Great Britain				n/a	n/a
Potential for Collapsible Ground Stability Hazards	pg 24	Yes		n/a	n/a
Potential for Compressible Ground Stability Hazards				n/a	n/a
Potential for Ground Dissolution Stability Hazards				n/a	n/a
Potential for Landslide Ground Stability Hazards	pg 24	Yes		n/a	n/a
Potential for Running Sand Ground Stability Hazards	pg 24		Yes	n/a	n/a
Potential for Shrinking or Swelling Clay Ground Stability Hazards				n/a	n/a
Radon Potential - Radon Affected Areas			n/a	n/a	n/a
Radon Potential - Radon Protection Measures			n/a	n/a	n/a
Industrial Land Use					
Contemporary Trade Directory Entries	pg 26				5
Fuel Station Entries					
Points of Interest - Commercial Services	pg 26				4
Points of Interest - Education and Health					
Points of Interest - Manufacturing and Production	pg 26			8	1
Points of Interest - Public Infrastructure	pg 27				7
Points of Interest - Recreational and Environmental					
Gas Pipelines					
Underground Electrical Cables					

Data Type	Page Number	On Site	0 to 250m	251 to 500m	501 to 1000m (*up to 2000m)
Sensitive Land Use					
Ancient Woodland					
Areas of Adopted Green Belt					
Areas of Unadopted Green Belt					
Areas of Outstanding Natural Beauty	pg 29				1
Environmentally Sensitive Areas	pg 29				1
Forest Parks					
Local Nature Reserves					
Marine Nature Reserves					
National Nature Reserves					
National Parks					
Nitrate Sensitive Areas					
Nitrate Vulnerable Zones	pg 29	1	1		
Ramsar Sites					
Sites of Special Scientific Interest	pg 29				1
Special Areas of Conservation					
Special Protection Areas					
World Heritage Sites					

Map ID		Details	Quadrant Reference (Compass Direction)	Estimated Distance From Site	Contact	NGR
	BGS Groundwater I Flooding Type:	Flooding Susceptibility Limited Potential for Groundwater Flooding to Occur	A13NE (W)	0	1	623964 240679
	BGS Groundwater I Flooding Type:	Flooding Susceptibility Limited Potential for Groundwater Flooding to Occur	A8SE (S)	464	1	623964 240000
	Local Authority Pol	lution Prevention and Controls	(3)			240000
1	Name: Location: Authority: Permit Reference: Dated: Process Type: Description: Status:	East Suffolk Crematorium Ltd Seven Hills Crematorium, Felixstowe Road, Nacton, Ipswich, Ip10 0fg Suffolk Coastal District Council, Environmental Health Department EPR 01 22nd September 2010 Local Authority Pollution Prevention and Control PG5/2 Crematoria <b>Permitted</b> Manually positioned to the address or location	A17SW (NW)	951	2	623008 241314
	Nearest Surface Wa	iter Feature	A13NW	6	-	623916
	Pollution Incidents	to Controlled Waters	(N)			240874
2	Property Type: Location: Authority: Pollutant: Note: Incident Date: Incident Reference: Catchment Area: Receiving Water: Cause of Incident: Incident Severity:	Water Company Sewage: Foul Sewer Ipswich District Environment Agency, Anglian Region Crude Sewage Bucklesham Mill Catchment 4th July 1998 3183 Not Given Potential River Blocked Sewer Category 3 - Minor Incident Located by supplier to within 100m	A15NW (E)	883	3	625001 241001
	Water Abstractions					
3	-	Levington Horticulture Ltd., 7/35/10/*g/085 Not Supplied Bore North Of Levington Hall, LEVINGTON Environment Agency, Anglian Region Unspecified Not Supplied Well And Borehole Not Supplied 1309000 E chalk; Status: Perpetuity Not Supplied Not Supplied Not Supplied Not Supplied Not Supplied Located by supplier to within 100m	A8SE (S)	568	3	624005 239900
3	Water Abstractions		A8SE	569	3	624000
	Operator: Licence Number: Permit Version: Location: Authority: Abstraction Type: Source: Daily Rate (m3): Yearly Rate (m3): Details: Authorised Start: Authorised Start: Authorised End: Permit Start Date: Positional Accuracy:	Scotts Co (Uk) Ltd 7/35/10/*G/0085 103 Bore N Of Levington Hall Environment Agency, Anglian Region General Agriculture: Spray Irrigation - Direct Water may be abstracted from a single point Groundwater Not Supplied Not Supplied Levington 01 January 31 December 30th November 2011 Not Supplied Located by supplier to within 100m	(S)			239900

Map ID		Details	Quadrant Reference (Compass Direction)	Estimated Distance From Site	Contact	NGR
3	Water Abstractions Operator: Licence Number: Permit Version: Location: Authority: Abstraction Type: Source: Daily Rate (m3): Yearly Rate (m3): Details: Authorised Start: Authorised Start: Authorised End: Permit Start Date: Positional Accuracy:	Scotts Co (Uk) Ltd 7/35/10/*G/0085 103 Bore N Of Levington Hall Environment Agency, Anglian Region General Agriculture: Spray Irrigation - Direct Water may be abstracted from a single point Groundwater Not Supplied Not Supplied Levington 01 April 30 September 30th November 2011 Not Supplied Located by supplier to within 100m	A8SE (S)	569	3	624000 239900
3	Water Abstractions Operator: Licence Number: Permit Version: Location: Authority: Abstraction Type: Source: Daily Rate (m3): Yearly Rate (m3): Details: Authorised Start: Authorised Start: Authorised End: Permit Start Date: Permit End Date: Positional Accuracy:	Scotts Co (Uk) Ltd 7/35/10/*G/0085 102 Bore N Of Levington Hall Environment Agency, Anglian Region General Agriculture: Spray Irrigation - Direct Water may be abstracted from a single point Groundwater Not Supplied Not Supplied Levington 01 January 31 December 1st October 1998 Not Supplied Located by supplier to within 10m	A8SE (S)	569	3	624000 239900
3		Scotts Co (Uk) Ltd 7/35/10/*G/0085 102 Bore N Of Levington Hall Environment Agency, Anglian Region General Agriculture: Spray Irrigation - Direct Water may be abstracted from a single point Groundwater Not Supplied Not Supplied Levington 01 April 30 September 1st October 1998 Not Supplied Located by supplier to within 10m	A8SE (S)	569	3	624000 239900
3	Water Abstractions Operator: Licence Number: Permit Version: Location: Authority: Abstraction Type: Source: Daily Rate (m3): Yearly Rate (m3): Details: Authorised Start: Authorised Start: Authorised End: Permit Start Date: Permit End Date: Positional Accuracy:	Levington Horticulture Ltd., 7/35/10/*g/085 Not Supplied Borehole North Of, LEVINGTON Environment Agency, Anglian Region Agriculture (General) Not Supplied Well And Borehole 9 1309000 E chalk; Status: Perpetuity Not Supplied Not Supplied Not Supplied Not Supplied Not Supplied Located by supplier to within 10m	A8SE (S)	573	3	624005 239895

Map ID		Details	Quadrant Reference (Compass Direction)	Estimated Distance From Site	Contact	NGR
4	Water Abstractions Operator: Licence Number: Permit Version: Location: Authority: Abstraction Type: Source: Daily Rate (m3): Yearly Rate (m3): Yearly Rate (m3): Details: Authorised Start: Authorised Start: Authorised End: Permit Start Date: Permit End Date: Positional Accuracy:	Home Farm Nacton 7/35/10/*S/0054 100 Stream At Decoy Wood,Nacton Environment Agency, Anglian Region General Agriculture: Spray Irrigation - Storage Water may be abstracted from a single point Surface Not Supplied Not Supplied Status: Perpetuity 01 April 31 October 1st April 1998 Not Supplied Located by supplier to within 10m	A7NW (SW)	931	3	623010 240110
4	-	Home Farm Nacton 7/35/10/*s/054 Not Supplied Stream, Decoy Wood, NACTON Environment Agency, Anglian Region Spray Irrigation Not Supplied Stream 50 1091000 Status: Perpetuity Not Supplied Not Supplied Not Supplied Not Supplied Not Supplied Not Supplied Located by supplier to within 10m	A7NW (SW)	934	3	623010 240105
	Water Abstractions Operator: Licence Number: Permit Version: Location: Authority: Abstraction Type: Source: Daily Rate (m3): Yearly Rate (m3): Yearly Rate (m3): Details: Authorised Start: Authorised Start: Authorised End: Permit Start Date: Permit End Date: Positional Accuracy:	MrMr J Kerr 7/35/10/'G/0001 100 Bore Nr Street Fm,Bucklesham Environment Agency, Anglian Region General Agriculture: Spray Irrigation - Direct Water may be abstracted from a single point Groundwater Not Supplied Not Supplied E chalk; Status: Perpetuity 01 April 30 September 1st April 1983 Not Supplied Located by supplier to within 10m	A23NE (N)	1157	3	624090 242030
	Water Abstractions Operator: Licence Number: Permit Version: Location: Authority: Abstraction Type: Source: Daily Rate (m3): Yearly Rate (m3): Yearly Rate (m3): Details: Authorised Start: Authorised Start: Authorised End: Permit Start Date: Permit End Date: Positional Accuracy:	J P Ramsey 7/35/10/*G/0021 100 Bore At Red House Farm, Bucklesham Environment Agency, Anglian Region General Agriculture: Spray Irrigation - Direct Water may be abstracted from a single point Groundwater Not Supplied Not Supplied E chalk; Status: Perpetuity 01 April 31 October 1st August 1988 Not Supplied Located by supplier to within 10m	A15NE (E)	1185	3	625330 240965

Map ID		Details	Quadrant Reference (Compass Direction)	Estimated Distance From Site	Contact	NGR
	Water Abstractions Operator: Licence Number: Permit Version: Location: Authority: Abstraction Type: Source: Daily Rate (m3): Yearly Rate (m3): Details: Authorised Start: Authorised Start: Authorised End: Permit Start Date: Positional Accuracy:	Tarmac Aggregates Limited 7/35/10/*G/0126 105 Bore At Red House Farm, Bucklesham Environment Agency, Anglian Region General Agriculture: Spray Irrigation - Direct Water may be abstracted from a single point Groundwater Not Supplied Not Supplied Red House Farm Bucklesham Ipswich 01 April 31 October 26th October 2015 Not Supplied Located by supplier to within 10m	A15NE (E)	1187	3	625330 240970
	Water Abstractions Operator: Licence Number: Permit Version: Location: Authority: Abstraction Type: Source: Daily Rate (m3): Yearly Rate (m3): Details: Authorised Start: Authorised Start: Authorised End: Permit Start Date: Permit End Date: Positional Accuracy:	Tarmac Aggregates Limited 7/35/10/*G/0126 105 Bore, Red House Fm, Bucklesham Environment Agency, Anglian Region Extractive: Mineral Washing Water may be abstracted from a single point Groundwater Not Supplied Not Supplied Red House Farm Bucklesham Ipswich 01 January 31 December 26th October 2015 Not Supplied Located by supplier to within 10m	A15NE (E)	1187	3	625330 240970
	Water Abstractions Operator: Licence Number: Permit Version: Location: Authority: Abstraction Type: Source: Daily Rate (m3): Yearly Rate (m3): Yearly Rate (m3): Details: Authorised Start: Authorised Start: Authorised End: Permit Start Date: Permit End Date: Positional Accuracy:	Lafarge Aggregates Ltd 7/35/10/*G/0126 104 Bore At Red House Farm, Bucklesham Environment Agency, Anglian Region General Agriculture: Spray Irrigation - Direct Water may be abstracted from a single point Groundwater Not Supplied Not Supplied Red House Farm Bucklesham Ipswich 01 April 31 October 26th September 2013 Not Supplied Located by supplier to within 10m	A15NE (E)	1187	3	625330 240970
	Water Abstractions Operator: Licence Number: Permit Version: Location: Authority: Abstraction Type: Source: Daily Rate (m3): Yearly Rate (m3): Yearly Rate (m3): Details: Authorised Start: Authorised Start: Authorised End: Permit Start Date: Permit End Date: Positional Accuracy:	Lafarge Aggregates Ltd 7/35/10/*G/0126 104 Bore, Red House Fm, Bucklesham Environment Agency, Anglian Region Extractive: Mineral Washing Water may be abstracted from a single point Groundwater Not Supplied Not Supplied Red House Farm Bucklesham Ipswich 01 January 31 December 26th September 2013 Not Supplied Located by supplier to within 10m	A15NE (E)	1187	3	625330 240970

Map ID		Details	Quadrant Reference (Compass Direction)	Estimated Distance From Site	Contact	NGR
	Water Abstractions Operator: Licence Number: Permit Version: Location:	Lafarge Aggregates Ltd 7/35/10/*G/0126 103 Bore, Red House Fm, Bucklesham	A15NE (E)	1187	3	625330 240970
	-	Environment Agency, Anglian Region Extractive: Mineral Washing Water may be abstracted from a single point Groundwater Not Supplied Not Supplied Red House Farm Bucklesham Ipswich 01 January 31 December 24th April 2007 Not Supplied Located by supplier to within 10m				
	-	Lafarge Aggregates Ltd 7/35/10/*G/0126 103 Bore At Red House Farm, Bucklesham Environment Agency, Anglian Region General Agriculture: Spray Irrigation - Direct Water may be abstracted from a single point Groundwater Not Supplied Not Supplied Red House Farm Bucklesham Ipswich 01 April 31 October 24th April 2007 Not Supplied Located by supplier to within 10m	A15NE (E)	1187	3	625330 240970
	Water Abstractions Operator: Licence Number: Permit Version: Location: Authority: Abstraction: Abstraction Type: Source: Daily Rate (m3): Yearly Rate (m3): Details: Authorised Start: Authorised Start: Authorised End: Permit Start Date: Permit End Date: Positional Accuracy:	Lafarge Aggregates Ltd 7/35/10/*G/0126 102 Bore, Red House Fm, Bucklesham Environment Agency, Anglian Region General Agriculture: Spray Irrigation - Direct Water may be abstracted from a single point Groundwater Not Supplied Not Supplied Red House Farm Bucklesham Ipswich 01 April 31 October 13th December 2004 Not Supplied Located by supplier to within 10m	A15NE (E)	1187	3	625330 240970
	Water Abstractions Operator: Licence Number: Permit Version: Location: Authority: Abstraction Type: Source: Daily Rate (m3): Yearly Rate (m3): Details: Authorised Start: Authorised Start: Authorised End: Permit Start Date: Permit End Date: Positional Accuracy:	Lafarge Aggregates Ltd 7/35/10/*G/0126 102 Bore, Red House Fm, Bucklesham Environment Agency, Anglian Region Extractive: Mineral Washing Water may be abstracted from a single point Groundwater Not Supplied Not Supplied Red House Farm Bucklesham Ipswich 01 January 31 December 13th December 2004 Not Supplied Located by supplier to within 10m	A15NE (E)	1187	3	625330 240970

Map ID		Details	Quadrant Reference (Compass Direction)	Estimated Distance From Site	Contact	NGR
	Water Abstractions Operator: Licence Number:	Lafarge Aggregates Ltd 7/35/10/*G/0126	A15NE (E)	1187	3	625330 240970
	Permit Version: Location: Authority: Abstraction: Abstraction Type: Source: Daily Rate (m3): Yearly Rate (m3): Details:	101 Bore, Red House Fm, Bucklesham Environment Agency, Anglian Region General Agriculture: Spray Irrigation - Direct Water may be abstracted from a single point Groundwater Not Supplied Not Supplied Red House Farm Bucklesham Ipswich Suffolk	(/			210010
	Authorised Start: Authorised End: Permit Start Date: Permit End Date: Positional Accuracy:	01 April 31 October 23rd August 2004 Not Supplied Located by supplier to within 10m				
	Water Abstractions Operator: Licence Number: Permit Version: Location: Authority: Abstraction: Abstraction Type:	R F Ramsey 7/35/10/*G/0126 100 Bore, Red House Fm, Bucklesham Environment Agency, Anglian Region General Agriculture: Spray Irrigation - Direct Water may be abstracted from a single point	A15NE (E)	1187	3	625330 240970
	Source: Daily Rate (m3): Yearly Rate (m3): Details: Authorised Start: Authorised End: Permit Start Date: Permit End Date: Positional Accuracy:	Groundwater Not Supplied Not Supplied E chalk; Status: Perpetuity 01 April 31 October 1st January 1988 Not Supplied Located by supplier to within 10m				
	Water Abstractions					
	-	Home Farm Nacton 7/35/10/*S/0118 101 Imp.Res At Redhouse Fm,Lev'Ton Environment Agency, Anglian Region General Agriculture: Spray Irrigation - Direct Water may be abstracted from a single point Surface Not Supplied Not Supplied Not Supplied 01 April 30 September 10th May 2000 Not Supplied Located by supplier to within 10m	A3SW (S)	1224	3	623700 239300
	Water Abstractions Operator: Licence Number: Permit Version: Location: Authority: Abstraction Type: Source: Daily Rate (m3): Yearly Rate (m3): Details: Authorised Start: Authorised Start: Authorised Start: Authorised Start: Permit Start Date: Permit End Date: Positional Accuracy:	Mr & Mrs C E Ayers 7/35/10/*S/0118 100 Imp.Res At Redhouse Fm,Lev'Ton Environment Agency, Anglian Region General Agriculture: Spray Irrigation - Direct Water may be abstracted from a single point Surface Not Supplied Not Supplied Status: Perpetuity 01 April 30 September 1st December 1987 Not Supplied Located by supplier to within 10m	A3SW (S)	1224	3	623700 239300

Map ID		Details	Quadrant Reference (Compass Direction)	Estimated Distance From Site	Contact	NGR
	Water Abstractions Operator:	Home Farm (Nacton) Ltd	A16NE	1326	3	622787
	Licence Number:	7/35/10/*G/0161a/RÓ1	(NW)			241660
	Permit Version: Location:	2 Borehole B At Nacton Ipswich				
	Authority: Abstraction:	Environment Agency, Anglian Region General Agriculture: Spray Irrigation - Storage				
	Abstraction Type:	Water may be abstracted from a single point				
	Source: Daily Rate (m3):	Groundwater Not Supplied				
	Yearly Rate (m3):	Not Supplied				
	Details: Authorised Start:	Nacton Ipswich 01 April				
	Authorised End:	31 March				
	Permit Start Date: Permit End Date:	28th March 2017 Not Supplied				
	Positional Accuracy:	Located by supplier to within 10m				
	Water Abstractions					
	Operator: Licence Number:	Home Farm (Nacton) Ltd 7/35/10/*G/0161a/R01	A16NE (NW)	1326	3	622787 241660
	Permit Version:	1	(1407)			241000
	Location: Authority:	Borehole B At Nacton Ipswich Environment Agency, Anglian Region				
	Abstraction:	General Agriculture: Spray Irrigation - Storage				
	Abstraction Type: Source:	Water may be abstracted from a single point Groundwater				
	Daily Rate (m3): Yearly Rate (m3):	Not Supplied Not Supplied				
	Details:	Nacton Ipswich				
	Authorised Start: Authorised End:	01 April 31 March				
	Permit Start Date:	1st April 2014				
	Permit End Date: Positional Accuracy:	Not Supplied Located by supplier to within 10m				
	Water Abstractions	2.11				
	Operator:	Home Farm (Nacton) Ltd	A16NE	1326	3	622787
	Licence Number: Permit Version:	7/35/10/*G/0161a 1	(NW)			241660
	Location:	Borehole B At Nacton Ipswich				
	Authority: Abstraction:	Environment Agency, Anglian Region General Agriculture: Spray Irrigation - Storage				
	Abstraction Type:	Water may be abstracted from a single point				
	Source: Daily Rate (m3):	Groundwater Not Supplied				
	Yearly Rate (m3):	Not Supplied				
	Details: Authorised Start:	Nacton Ipswich 01 January				
	Authorised End: Permit Start Date:	31 December 1st January 2009				
	Permit End Date:	Not Supplied				
		Located by supplier to within 10m				
	Water Abstractions		4.000144	40.17	<u> </u>	000400
	Operator: Licence Number:	Home Farm (Nacton) Ltd 7/35/10/*G/0161a	A22SW (NW)	1347	3	623100 242000
	Permit Version:	1				-
	Location: Authority:	Borehole 1 At Nacton Ipswich Environment Agency, Anglian Region				
	Abstraction: Abstraction Type:	General Agriculture: Spray Irrigation - Storage Water may be abstracted from a single point				
	Source:	Groundwater				
	Daily Rate (m3): Yearly Rate (m3):	Not Supplied Not Supplied				
	Details:	Nacton Ipswich				
	Authorised Start: Authorised End:	01 January 31 December				
	Permit Start Date:	1st January 2009				
	Permit End Date: Positional Accuracy:	Not Supplied Located by supplier to within 100m				

Map ID		Details	Quadrant Reference (Compass Direction)	Estimated Distance From Site	Contact	NGR
	Water Abstractions Operator:	Home Farm (Nacton) Ltd	A22SW	1347	3	623100
	Licence Number:	7/35/10/*G/0161	(NW)	1011	Ũ	242000
	Permit Version: Location:	2 Borehole 1 At Nacton Ipswich				
	Authority:	Environment Agency, Anglian Region				
	Abstraction: Abstraction Type:	General Agriculture: Spray Irrigation - Storage Water may be abstracted from a single point				
	Source: Daily Rate (m3):	Groundwater Not Supplied				
	Yearly Rate (m3):	Not Supplied				
	Details: Authorised Start:	Nacton Ipswich 01 January				
	Authorised End:	31 December				
	Permit Start Date: Permit End Date:	2nd February 2007 Not Supplied				
		Located by supplier to within 100m				
	Water Abstractions					
	Operator:	Home Farm (Nacton) Ltd	A16NE	1365	3	622700
	Licence Number: Permit Version:	7/35/10/*G/0161a 1	(NW)			241600
	Location:	Borehole 2 At Nacton Ipswich				
	Authority: Abstraction:	Environment Agency, Anglian Region General Agriculture: Spray Irrigation - Storage				
	Abstraction Type:	Water may be abstracted from a single point				
	Source: Daily Rate (m3):	Groundwater Not Supplied				
	Yearly Rate (m3):	Not Supplied				
	Details: Authorised Start:	Nacton Ipswich 01 January				
	Authorised End:	31 December				
	Permit Start Date: Permit End Date:	1st January 2009 Not Supplied				
	Positional Accuracy:	Located by supplier to within 100m				
	Water Abstractions					
	Operator: Licence Number:	Home Farm (Nacton) Ltd 7/35/10/*G/0161	A16NE (NW)	1365	3	622700 241600
	Permit Version:	2	(1400)			241000
	Location: Authority:	Borehole 2 At Nacton Ipswich Environment Agency, Anglian Region				
	Abstraction:	General Agriculture: Spray Irrigation - Storage				
	Abstraction Type: Source:	Water may be abstracted from a single point Groundwater				
	Daily Rate (m3):	Not Supplied				
	Yearly Rate (m3): Details:	Not Supplied Nacton Ipswich				
	Authorised Start:	01 January				
	Authorised End: Permit Start Date:	31 December 2nd February 2007				
	Permit End Date:	Not Supplied				
		Located by supplier to within 100m				
	Water Abstractions		A005111		~	00000-
	Operator: Licence Number:	Home Farm (Nacton) Ltd 7/35/10/*G/0161a/R01	A22NW (NW)	1424	3	623087 242085
	Permit Version:	2				
	Location: Authority:	Borehole A At Nacton Ipswich Environment Agency, Anglian Region				
	Abstraction:	General Agriculture: Spray Irrigation - Storage				
	Abstraction Type: Source:	Water may be abstracted from a single point Groundwater				
	Daily Rate (m3):	Not Supplied				
	Yearly Rate (m3): Details:	Not Supplied Nacton Ipswich				
	Authorised Start:	01 April				
	Authorised End: Permit Start Date:	31 March 28th March 2017				
	Permit End Date:	Not Supplied				
	Positional Accuracy:	Located by supplier to within 10m				

Map ID		Details	Quadrant Reference (Compass Direction)	Estimated Distance From Site	Contact	NGR
	Water Abstractions					
	Operator: Licence Number: Permit Version: Location: Authority: Abstraction: Abstraction Type: Source: Daily Rate (m3): Yearly Rate (m3): Details: Authorised Start: Authorised End:	Home Farm (Nacton) Ltd 7/35/10/*G/0161a/R01 1 Borehole A At Nacton Ipswich Environment Agency, Anglian Region General Agriculture: Spray Irrigation - Storage Water may be abstracted from a single point Groundwater Not Supplied Not Supplied Nacton Ipswich 01 April 31 March	A22NW (NW)	1424	3	623087 242085
		1st April 2014 Not Supplied Located by supplier to within 10m				
	Water Abstractions					
	Operator: Licence Number: Permit Version: Location: Authority: Abstraction: Abstraction Type: Source: Daily Rate (m3): Yearly Rate (m3): Details: Authorised Start: Authorised End: Permit Start Date: Permit End Date: Positional Accuracy:	Home Farm (Nacton) Ltd 7/35/10/*G/0161a 1 Borehole A At Nacton Ipswich Environment Agency, Anglian Region General Agriculture: Spray Irrigation - Storage Water may be abstracted from a single point Groundwater Not Supplied Not Supplied Nacton Ipswich 01 January 31 December 1st January 2009 Not Supplied Located by supplier to within 10m	A22NW (NW)	1424	3	623087 242085
	Water Abstractions					
	-	Home Farm (Nacton) Ltd 7/35/10/*G/0162/R01 2 Borehole At Nacton Ipswich Environment Agency, Anglian Region General Agriculture: Spray Irrigation - Storage Water may be abstracted from a single point Groundwater Not Supplied Not Supplied Nacton Ipswich 01 April 31 March 28th March 2017 Not Supplied Located by supplier to within 10m	A22NW (NW)	1448	3	623113 242129
	Water Abstractions	Home Form (Neston) Ltd	A 22NIIA/	1 / 40	3	623113
	Licence Number: Permit Version: Location: Authority: Abstraction: Abstraction Type: Source: Daily Rate (m3): Yearly Rate (m3): Details: Authorised Start: Authorised End: Permit Start Date: Permit End Date:	Home Farm (Nacton) Ltd 7/35/10/*G/0162/R01 1 Borehole At Nacton Ipswich Environment Agency, Anglian Region General Agriculture: Spray Irrigation - Storage Water may be abstracted from a single point Groundwater Not Supplied Not Supplied Nacton Ipswich 01 January 31 December 1st April 2014 Not Supplied Located by supplier to within 10m	A22NW (NW)	1448	3	623113 242129

Map ID		Details	Quadrant Reference (Compass Direction)	Estimated Distance From Site	Contact	NGR
	Water Abstractions Operator: Licence Number: Permit Version: Location: Authority: Abstraction: Abstraction Type: Source: Daily Rate (m3): Yearly Rate (m3): Details: Authorised Start:	Home Farm (Nacton) Ltd 7/35/10/*G/0162 2 Borehole At Nacton Ipswich Environment Agency, Anglian Region General Agriculture: Spray Irrigation - Storage Water may be abstracted from a single point Groundwater Not Supplied Not Supplied Nacton Ipswich 01 January	A22NW (NW)	1448	3	623113 242129
	Authorised End: Permit Start Date: Permit End Date: Positional Accuracy: Water Abstractions	31 December 2nd February 2007 Not Supplied Located by supplier to within 10m				
	Operator: Licence Number: Permit Version: Location: Authority: Abstraction Type: Source: Daily Rate (m3): Yearly Rate (m3): Details: Authorised Start: Authorised Start: Authorised End: Permit Start Date: Permit End Date: Positional Accuracy:	A W Mayhew (Farms) Ltd An/035/0010/001 1 15 Wellpoints At Levington Suffolk Environment Agency, Anglian Region General Agriculture: Spray Irrigation - Storage Water may be abstracted from a single point Groundwater Not Supplied Not Supplied Walk Farm Levington, Suffolk 01 April 30 September 1st April 2010 Not Supplied Located by supplier to within 100m	A5NE (SE)	1579	3	625400 239600
	Water Abstractions Operator: Licence Number: Permit Version: Location: Authority: Abstraction: Abstraction Type: Source: Daily Rate (m3): Yearly Rate (m3): Details: Authorised Start: Authorised Start: Authorised End: Permit Start Date: Permit End Date: Positional Accuracy:	A W Mayhew (Farms) Ltd 7/35/10/*G/0157b 1 15 Wellpoints At Levington Environment Agency, Anglian Region General Agriculture: Spray Irrigation - Storage Water may be abstracted from a single point Groundwater Not Supplied Not Supplied Walk Farm Levington, Suffolk 01 April 30 September 1st October 2008 Not Supplied Located by supplier to within 100m	A5NE (SE)	1579	3	625400 239600
	Water Abstractions Operator: Licence Number: Permit Version: Location: Authority: Abstraction Type: Source: Daily Rate (m3): Yearly Rate (m3): Yearly Rate (m3): Details: Authorised Start: Authorised Start: Authorised End: Permit Start Date: Permit End Date: Positional Accuracy:	A W Mayhew (Farms) Ltd 7/35/10/*G/0157a 1 15 Wellpoints At Levington Environment Agency, Anglian Region General Agriculture: Spray Irrigation - Storage Water may be abstracted from a single point Groundwater Not Supplied Not Supplied Walk Farm Levington, Suffolk 01 April 30 September 16th June 2006 Not Supplied Located by supplier to within 100m	A5NE (SE)	1579	3	625400 239600

Map ID		Details	Quadrant Reference (Compass Direction)	Estimated Distance From Site	Contact	NGR
	Water Abstractions Operator: Licence Number: Permit Version: Location: Authority: Abstraction Type: Source: Daily Rate (m3): Yearly Rate (m3): Details: Authorised Start: Authorised End: Permit Start Date: Permit End Date:	A W Mayhew (Farms) Ltd 7/35/10/*G/0157 1 Wellpoints At Levington Environment Agency, Anglian Region General Agriculture: Spray Irrigation - Storage Water may be abstracted from a single point Groundwater Not Supplied Not Supplied Levington, Suffolk 01 April 30 September 1st April 2003 Not Supplied	A5NE (SE)	1579	3	625400 239600
	Water Abstractions Operator: Licence Number: Permit Version: Location: Authority: Abstraction Type: Source: Daily Rate (m3): Yearly Rate (m3): Details: Authorised Start: Authorised End: Permit Start Date: Permit End Date:	Located by supplier to within 100m A W Mayhew (Farms) Ltd 7/35/10/*G/0152 1 Wellpoints At Levington Environment Agency, Anglian Region General Agriculture: Spray Irrigation - Storage Water may be abstracted from a single point Groundwater Not Supplied Levington, Suffolk 01 April 30 September 17th January 2002 Not Supplied Located by supplier to within 100m	A5NE (SE)	1579	3	625400 239600
	Water Abstractions Operator: Licence Number: Permit Version: Location: Authority: Abstraction Type: Source: Daily Rate (m3): Yearly Rate (m3): Details: Authorised Start: Authorised Start: Authorised End: Permit Start Date: Permit End Date: Positional Accuracy:	A W Mayhew (Farms) Ltd 7/35/10/*G/0136 101 Wellpoints At Levington Environment Agency, Anglian Region General Agriculture: Spray Irrigation - Direct Water may be abstracted from a single point Groundwater Not Supplied Not Supplied Not Supplied 01 April 30 September 27th September 2000 Not Supplied Located by supplier to within 10m	A5NE (SE)	1579	3	625400 239600
	Water Abstractions Operator: Licence Number: Permit Version: Location: Authority: Abstraction Type: Source: Daily Rate (m3): Yearly Rate (m3): Details: Authorised Start: Authorised Start: Authorised End: Permit Start Date: Permit End Date: Positional Accuracy:	A W Mayhew (Farms) Ltd 7/35/10/*G/0136 100 Wellpoints At Levington Environment Agency, Anglian Region General Agriculture: Spray Irrigation - Direct Water may be abstracted from a single point Groundwater Not Supplied Not Supplied Glacial Sand and Gravel; Status: Temporary 01 April 30 September 1st December 1996 Not Supplied Located by supplier to within 10m	A5NE (SE)	1579	3	625400 239600

Map ID		Details	Quadrant Reference (Compass Direction)	Estimated Distance From Site	Contact	NGR
	Water Abstractions Operator: Licence Number: Permit Version: Location: Authority: Abstraction Type: Source: Daily Rate (m3): Yearly Rate (m3): Details: Authorised Start: Authorised Start: Authorised End: Permit Start Date: Positional Accuracy:	A W Mayhew (Farms) Ltd 7/35/10/*g/122 Not Supplied Well Points At Walk Farm, TRIMLEY Environment Agency, Anglian Region Spray Irrigation Not Supplied Well 28 750000 Glacial Sand and Gravel; Status: Revoked Not Supplied Not Supplied Not Supplied Not Supplied Located by supplier to within 100m	A5NE (SE)	1579	3	625400 239600
	Water Abstractions Operator: Licence Number: Permit Version: Location: Authority: Abstraction Type: Source: Daily Rate (m3): Yearly Rate (m3): Details: Authorised Start: Authorised End: Permit Start Date: Permit End Date:	A E Rout & Sons 7/35/10/*g/125 Not Supplied Bore At Piggeries, Nacton, FOXHALL Environment Agency, Anglian Region Spray Irrigation Not Supplied Well And Borehole 26 264000 Crag: Status: Revoked Not Supplied Not Supplied Not Supplied Not Supplied Not Supplied Located by supplier to within 100m	A16NW (NW)	1624	3	622285 241415
	Water Abstractions Operator: Licence Number: Permit Version: Location: Authority: Abstraction Type: Source: Daily Rate (m3): Yearly Rate (m3): Details: Authorised Start: Authorised Start: Authorised End: Permit Start Date: Permit End Date: Positional Accuracy:	Kffe Trading Limited 7/35/10/*g/141 Not Supplied Borehole At, NACTON Environment Agency, Anglian Region Unspecified Not Supplied Well And Borehole 3 7000 Crag; Status: Perpetuity Not Supplied Not Supplied Not Supplied Not Supplied Not Supplied Located by supplier to within 10m	A16NW (NW)	1626	3	622355 241545
	Water Abstractions Operator: Licence Number: Permit Version: Location: Authority: Abstraction Type: Source: Daily Rate (m3): Yearly Rate (m3): Details: Authorised Start: Authorised Start: Authorised End: Permit Start Date: Permit End Date: Positional Accuracy:	A E Rout & Sons 7/35/10/*G/0140 100 Borehole No.2, Felixstowe Rd Environment Agency, Anglian Region General Farming And Domestic Water may be abstracted from a single point Groundwater Not Supplied Not Supplied Crag; Status: Temporary 01 January 31 December 1st December 1997 Not Supplied Located by supplier to within 10m	A16NW (NW)	1628	3	622280 241415

Map ID		Details	Quadrant Reference (Compass Direction)	Estimated Distance From Site	Contact	NGR
	Water Abstractions					
	Operator: Licence Number: Permit Version: Location: Authority: Abstraction Type: Source: Daily Rate (m3): Yearly Rate (m3): Details: Authorised Start: Authorised Start: Authorised End: Permit Start Date: Positional Accuracy:	K F F E Trading Ltd 7/35/10/*G/0141 100 Borehole At Nacton Environment Agency, Anglian Region Private Water Undertaking: General Use (Medium Loss) Water may be abstracted from a single point Groundwater Not Supplied Not Supplied Crag; Status: Perpetuity 01 January 31 December 1st December 1st December 1997 Not Supplied Located by supplier to within 10m	A16NW (NW)	1630	3	622350 241545
	Water Abstractions Operator: Licence Number: Permit Version: Location: Authority: Abstraction Type: Source: Daily Rate (m3): Yearly Rate (m3): Yearly Rate (m3): Details: Authorised Start: Authorised End: Permit Start Date: Permit End Date: Positional Accuracy:	A E Rout & Sons 7/35/10/*g/125 Not Supplied Bore , Piggeries, NORTH ACTONORTH Environment Agency, Anglian Region Agriculture (General) Not Supplied Well And Borehole 14 38000 Not Supplied Not Supplied Not Supplied Not Supplied Not Supplied Not Supplied Not Supplied Located by supplier to within 100m	A16NW (NW)	1630	3	622280 241420
	Water Abstractions					
	-	K F F E Trading Ltd 7/35/10/*G/0141 100 Borehole At Nacton Environment Agency, Anglian Region General Farming And Domestic Water may be abstracted from a single point Groundwater Not Supplied Not Supplied Crag: Status: Perpetuity 01 January 31 December 1st December 1997 Not Supplied Located by supplier to within 10m	A16NW (NW)	1633	3	622350 241550
	Water Abstractions		(6.0.4.0	4040	<u> </u>	000055
	Operator: Licence Number: Permit Version: Location: Authority: Abstraction Type: Source: Daily Rate (m3): Yearly Rate (m3): Yearly Rate (m3): Details: Authorised Start: Authorised Start: Authorised End: Permit Start Date: Permit End Date: Positional Accuracy:	A E Rout & Sons 7/35/10/*g/125 Not Supplied Bore At Piggeries, Nacton, FOXHALL Environment Agency, Anglian Region Spray Irrigation Not Supplied Well And Borehole 53 528000 Crag; Status: Revoked Not Supplied Not Supplied Not Supplied Not Supplied Located by supplier to within 100m	(NW)	1646	3	622255 241405

Map ID		Details	Quadrant Reference (Compass Direction)	Estimated Distance From Site	Contact	NGR
	Water Abstractions					
	Operator: Licence Number: Permit Version: Location: Authority: Abstraction Type: Source: Daily Rate (m3): Yearly Rate (m3): Details: Authorised Start: Authorised End:	A E Rout & Sons 7/35/10/*G/0139 100 Borehole No.1, Felixstowe Rd Environment Agency, Anglian Region General Farming And Domestic Water may be abstracted from a single point Groundwater Not Supplied Not Supplied Crag; Status: Temporary 01 January 31 December	(NW)	1651	3	622250 241405
	-	1st December 1997 Not Supplied Located by supplier to within 10m				
	Water Abstractions Operator: Licence Number: Permit Version: Location: Authority: Abstraction: Abstraction Type:	A E Rout & Sons 7/35/10/*g/125 Not Supplied Bore, Piggeries, NORTH ACTONORTH Environment Agency, Anglian Region Agriculture (General) Not Supplied	(NW)	1653	3	622250 241410
	Source: Daily Rate (m3): Yearly Rate (m3): Details: Authorised Start: Authorised End: Permit Start Date: Permit End Date:	Well And Borehole 14 38000 Not Supplied Not Supplied Not Supplied Not Supplied Not Supplied Located by supplier to within 100m				
	Water Abstractions Operator:	W Q & P Q Jolly Holdings I td	(NI)	1706	3	624500
	Licence Number: Permit Version: Location: Authority: Abstraction: Abstraction Type: Source: Daily Rate (m3): Yearly Rate (m3): Details: Authorised Start: Authorised End: Permit Start Date: Permit End Date:	W O & P O Jolly Holdings Ltd 7/35/10/*S/0075 104 Res At Steel'S Fm,Bucklesham Environment Agency, Anglian Region General Agriculture: Spray Irrigation - Direct Water may be abstracted from a single point Surface Not Supplied Not Supplied Brightwell, Suffolk 01 May 30 September 17th May 2016 Not Supplied Located by supplier to within 10m	(N)	1706	3	242480
	Operator: Licence Number: Permit Version: Location: Authority: Abstraction: Abstraction Type: Source: Daily Rate (m3): Yearly Rate (m3): Details: Authorised Start:	W O & P O Jolly Holdings Ltd 7/35/10/*S/0075 104 Res At Steel'S Fm,Bucklesham Environment Agency, Anglian Region General Agriculture: Spray Irrigation - Storage Water may be abstracted from a single point Surface Not Supplied Not Supplied Not Supplied	(N)	1706	3	624500 242480
	Authorised End: Permit Start Date: Permit End Date: Positional Accuracy:	30 September 17th May 2016 Not Supplied Located by supplier to within 10m				

Map ID		Details	Quadrant Reference (Compass Direction)	Estimated Distance From Site	Contact	NGR
	Water Abstractions					
	Operator: Licence Number: Permit Version: Location: Authority: Abstraction: Abstraction Type: Source: Daily Rate (m3): Yearly Rate (m3): Details: Authorised Start: Authorised End: Permit Start Date: Permit End Date:	W O & P O Jolly Holdings Ltd 7/35/10/*S/0075 103 Res At Steel'S Fm,Bucklesham Environment Agency, Anglian Region General Agriculture: Spray Irrigation - Direct Water may be abstracted from a single point Surface Not Supplied Not Supplied Brightwell, Suffolk 01 May 30 September 18th October 2013 Not Supplied	(N)	1706	3	624500 242480
	Positional Accuracy:	Located by supplier to within 10m				
	Water Abstractions Operator: Licence Number: Permit Version: Location: Authority: Abstraction Type: Source: Daily Rate (m3): Yearly Rate (m3): Details: Authorised Start: Authorised Start: Authorised Start: Authorised End: Permit Start Date: Permit End Date: Positional Accuracy:	W O & P O Jolly Holdings Ltd 7/35/10/*S/0075 102 Res At Steel'S Fm,Bucklesham Environment Agency, Anglian Region General Agriculture: Spray Irrigation - Direct Water may be abstracted from a single point Surface Not Supplied Not Supplied Brightwell, Suffolk 01 May 30 September 20th May 2004 Not Supplied Located by supplier to within 10m	(N)	1706	3	624500 242480
	Water Abstractions					
	Operator: Licence Number: Permit Version: Location: Authority: Abstraction: Abstraction Type: Source: Daily Rate (m3): Yearly Rate (m3): Details: Authorised Start: Authorised Start: Authorised End: Permit Start Date: Permit End Date: Positional Accuracy:	W O & P O Jolly Holdings Ltd 7/35/10/*S/0075 101 Res At Steel'S Fm,Bucklesham Environment Agency, Anglian Region General Agriculture: Spray Irrigation - Direct Water may be abstracted from a single point Surface Not Supplied Not Supplied Brightwell, Suffolk 01 May 30 September 10th October 2003 Not Supplied Located by supplier to within 10m	(N)	1706	3	624500 242480
	Water Abstractions					
	Operator: Licence Number: Permit Version: Location: Authority: Abstraction Type: Source: Daily Rate (m3): Yearly Rate (m3): Details: Authorised Start: Authorised Start: Authorised End: Permit Start Date: Permit End Date: Positional Accuracy:	Mrs N Causton 7/35/10/*S/0075 100 Res At Steel'S Fm,Bucklesham Environment Agency, Anglian Region General Agriculture: Spray Irrigation - Direct Water may be abstracted from a single point Surface Not Supplied Not Supplied Status: Perpetuity 01 May 30 September 1st January 1988 Not Supplied Located by supplier to within 10m	(N)	1706	3	624500 242480

Map ID		Details	Quadrant Reference (Compass Direction)	Estimated Distance From Site	Contact	NGR
	Water Abstractions Operator: Licence Number: Permit Version: Location: Authority: Abstraction Type: Source: Daily Rate (m3): Yearly Rate (m3): Details: Authorised Start: Authorised Start: Authorised End: Permit Start Date: Permit End Date: Positional Accuracy:	D S Carr 7/35/10/*i/129 Not Supplied The Cut , LEVINGTON Environment Agency, Anglian Region Impounding Not Supplied Stream Not Supplied Status: Perpetuity Not Supplied Not Supplied Not Supplied Not Supplied Not Supplied Not Supplied Not Supplied Not Supplied Located by supplier to within 10m	(S)	1801	3	623240 238870
	Water Abstractions Operator: Licence Number: Permit Version: Location: Authority: Abstraction Type: Source: Daily Rate (m3): Yearly Rate (m3): Details: Authorised Start: Authorised Start: Authorised Start: Authorised End: Permit Start Date: Permit End Date: Positional Accuracy:	Mr H E Smith 7/35/10/*g/080 Not Supplied Well At Grove Farm, BUCKLESHAM Environment Agency, Anglian Region Agriculture (General) Not Supplied Well And Borehole 0 1000 Glacial Sand and Gravel; Status: Revoked Not Supplied Not Supplied Not Supplied Not Supplied Not Supplied Located by supplier to within 100m	(E)	1887	3	625950 241330
	Groundwater Vulne Soil Classification: Map Sheet: Scale:	rability Soils of High Leaching Potential (H2) - Deep, permeable, coarse textured soils which readily transmit a wide range of pollutants because of their rapid drainage and low attenuation potential Sheet 33 East Suffolk 1:100,000	A13NE (W)	0	3	623964 240679
	Drift Deposits					
	None					
	Bedrock Aquifer De Aquifer Designation:	-	A13NE (W)	0	1	623964 240679
	Superficial Aquifer Aquifer Designation:	Designations Secondary Aquifer - A	A13NE (W)	0	1	623964 240679
	None	rom Rivers or Sea without Defences rs or Sea without Defences				
	Areas Benefiting fro					
	Flood Water Storag	e Areas				
	Flood Defences None					
5	OS Water Network I Watercourse Form: Watercourse Length: Watercourse Level: Permanent: Watercourse Name: Catchment Name: Primacy:	Inland river 42.9 On ground surface True	A12SW (W)	535	4	623221 240555

Map ID	Details	Quadrant Reference (Compass Direction)	Estimated Distance From Site	Contact	NGR
6	OS Water Network Lines Watercourse Form: Inland river Watercourse Length: 27.0 Watercourse Level: On ground surface Permanent: True Watercourse Name: Not Supplied Catchment Name: Deben Primacy: 1	A12SW (W)	552	4	623216 240511
7	OS Water Network Lines Watercourse Form: Lake Watercourse Length: 78.3 Watercourse Level: On ground surface Permanent: True Watercourse Name: Manor Ponds Catchment Name: Deben Primacy: 1	A12SW (W)	554	4	623214 240513
8	OS Water Network Lines Watercourse Form: Lake Watercourse Length: 27.9 Watercourse Level: On ground surface Permanent: True Watercourse Name: Not Supplied Catchment Name: Deben Primacy: 1	A12SW (W)	560	4	623218 240483
9	OS Water Network Lines Watercourse Form: Lake Watercourse Length: 46.1 Watercourse Level: On ground surface Permanent: True Watercourse Name: Manor Ponds Catchment Name: Deben Primacy: 1	A12SW (W)	574	4	623217 240447
10	OS Water Network Lines Watercourse Form: Inland river Watercourse Length: 3.1 Watercourse Level: Underground Permanent: True Watercourse Name: Not Supplied Catchment Name: Deben Primacy: 1	A12SW (W)	574	4	623211 240463
11	OS Water Network Lines Watercourse Form: Lake Watercourse Length: 129.9 Watercourse Level: On ground surface Permanent: True Watercourse Name: Manor Ponds Catchment Name: Deben Primacy: 1	A12SW (W)	603	4	623188 240443
12	OS Water Network Lines Watercourse Form: Inland river Watercourse Length: 7.3 Watercourse Level: Underground Permanent: True Watercourse Name: Manor Ponds Catchment Name: Deben Primacy: 1	A12SW (W)	707	4	623111 240364
13	OS Water Network Lines Watercourse Form: Lake Watercourse Length: 133.0 Watercourse Level: On ground surface Permanent: True Watercourse Name: Manor Ponds Catchment Name: Deben Primacy: 1	A12SW (W)	714	4	623106 240359
14	OS Water Network Lines Watercourse Form: Inland river Watercourse Length: 212.2 Watercourse Level: On ground surface Permanent: True Watercourse Name: Not Supplied Catchment Name: Deben Primacy: 1	A7SE (SW)	754	4	623413 239998

Map ID	Details	Quadrant Reference (Compass Direction)	Estimated Distance From Site	Contact	NGR
15	OS Water Network Lines Watercourse Form: Inland river Watercourse Length: 13.3 Watercourse Level: Underground Permanent: True Watercourse Name: Not Supplied Catchment Name: Deben Primacy: 1	A7NW (SW)	814	4	623035 240281
16	OS Water Network Lines Watercourse Form: Lake Watercourse Length: 49.7 Watercourse Level: On ground surface Permanent: True Watercourse Name: Not Supplied Catchment Name: Deben Primacy: 1	A7NW (SW)	827	4	623024 240273
17	OS Water Network Lines         Watercourse Form:       Inland river         Watercourse Length:       48.2         Watercourse Level:       On ground surface         Permanent:       True         Watercourse Name:       Not Supplied         Catchment Name:       Deben         Primacy:       1	A7NW (SW)	863	4	623165 240045
18	OS Water Network Lines         Watercourse Form:       Inland river         Watercourse Length:       52.6         Watercourse Level:       On ground surface         Permanent:       True         Watercourse Name:       Not Supplied         Catchment Name:       Deben         Primacy:       1	A7NW (SW)	866	4	623188 240022
19	OS Water Network Lines         Watercourse Form:       Inland river         Watercourse Length:       44.4         Watercourse Level:       On ground surface         Permanent:       True         Watercourse Name:       Not Supplied         Catchment Name:       Deben         Primacy:       1	A7SW (SW)	870	4	623223 239990
20	OS Water Network Lines         Watercourse Form:       Lake         Watercourse Length:       5.4         Watercourse Level:       On ground surface         Permanent:       True         Watercourse Name:       Not Supplied         Catchment Name:       Deben         Primacy:       1	A7NW (SW)	875	4	622986 240243
21	OS Water Network Lines         Watercourse Form:       Lake         Watercourse Length:       4.6         Watercourse Level:       On ground surface         Permanent:       True         Watercourse Name:       Not Supplied         Catchment Name:       Deben         Primacy:       1	A7NW (SW)	875	4	622986 240243
22	OS Water Network Lines Watercourse Form: Inland river Watercourse Length: 19.6 Watercourse Level: On ground surface Permanent: True Watercourse Name: Not Supplied Catchment Name: Deben Primacy: 1	A7NW (SW)	877	4	622982 240246
23	OS Water Network Lines Watercourse Form: Inland river Watercourse Length: 84.2 Watercourse Level: Not Supplied Permanent: True Watercourse Name: Not Supplied Catchment Name: Deben Primacy: 1	A7NW (SW)	878	4	622986 240238

Map ID	Details	Quadrant Reference (Compass Direction)	Estimated Distance From Site	Contact	NGR
24	OS Water Network Lines         Watercourse Form:       Inland river         Watercourse Length:       97.6         Watercourse Level:       On ground surface         Permanent:       True         Watercourse Name:       Not Supplied         Catchment Name:       Deben         Primacy:       1	A7SE (SW)	886	4	623341 239888
25	OS Water Network Lines         Watercourse Form:       Inland river         Watercourse Length:       33.1         Watercourse Level:       On ground surface         Permanent:       True         Watercourse Name:       Not Supplied         Catchment Name:       Deben         Primacy:       1	A7NW (SW)	887	4	622966 240255
26	OS Water Network Lines         Watercourse Form:       Inland river         Watercourse Length:       239.9         Watercourse Level:       On ground surface         Permanent:       True         Watercourse Name:       Not Supplied         Catchment Name:       Deben         Primacy:       1	A7NW (SW)	909	4	623131 240014
27	OS Water Network Lines         Watercourse Form:       Inland river         Watercourse Length:       25.4         Watercourse Level:       On ground surface         Permanent:       True         Watercourse Name:       Not Supplied         Catchment Name:       Deben         Primacy:       1	A7SW (SW)	911	4	623139 240003
28	OS Water Network Lines         Watercourse Form:       Inland river         Watercourse Length:       59.6         Watercourse Level:       On ground surface         Permanent:       True         Watercourse Name:       Not Supplied         Catchment Name:       Deben         Primacy:       1	A7SW (SW)	911	4	623212 239947
29	OS Water Network Lines Watercourse Form: Inland river Watercourse Length: 78.1 Watercourse Level: On ground surface Permanent: True Watercourse Name: Not Supplied Catchment Name: Deben Primacy: 1	A7SW (SW)	919	4	623151 239984
30	OS Water Network Lines Watercourse Form: Inland river Watercourse Length: 54.8 Watercourse Level: On ground surface Permanent: True Watercourse Name: Not Supplied Catchment Name: Deben Primacy: 1	A7SE (SW)	929	4	623318 239852
31	OS Water Network Lines Watercourse Form: Inland river Watercourse Length: 280.7 Watercourse Level: On ground surface Permanent: True Watercourse Name: Not Supplied Catchment Name: Deben Primacy: 1	A7NW (SW)	941	4	622963 240157
32	OS Water Network Lines Watercourse Form: Inland river Watercourse Length: 93.2 Watercourse Level: On ground surface Permanent: True Watercourse Name: Not Supplied Catchment Name: Deben Primacy: 1	A7SW (SW)	949	4	623268 239861

Map ID	Details	Quadrant Reference (Compass Direction)	Estimated Distance From Site	Contact	NGR
33	OS Water Network Lines Watercourse Form: Inland river Watercourse Length: 50.6 Watercourse Level: On ground surface Permanent: True Watercourse Name: Not Supplied Catchment Name: Deben Primacy: 1	A7SW (SW)	958	4	623180 239912

#### Waste

Map ID		Details	Quadrant Reference (Compass Direction)	Estimated Distance From Site	Contact	NGR
34	Historical Landfill S Licence Holder: Location: Name: Operator Location: Boundary Accuracy: Provider Reference: First Input Date: Last Input Date: Specified Waste Type: EA Waste Ref: Regis Ref: WRC Ref: BGS Ref: Other Ref:	Not Supplied Levington Lane, Bucklesham Levington Lane Not Supplied As Supplied	A18NE (N)	692	3	624138 241532
35	Historical Landfill S Licence Holder: Location: Name: Operator Location: Boundary Accuracy: Provider Reference: First Input Date: Last Input Date: Last Input Date: Specified Waste Type: EA Waste Ref: Regis Ref: BGS Ref: Other Ref:	Warman Haulage Limited Tenth Road, Bucklesham The Bungalow Rose Cottage, Barham Green, Ipswich As Supplied	A15NW (E)	866	3	625039 240791
36	Historical Landfill S Licence Holder: Location: Name: Operator Location: Boundary Accuracy: Provider Reference: First Input Date: Last Input Date: Last Input Date: Specified Waste Type: EA Waste Ref: Regis Ref: WRC Ref: BGS Ref: Other Ref:	Not Supplied Bridge Farm, Levington Bridge Farm Not Supplied As Supplied	A3NW (S)	908	3	623881 239577
	Local Authority Lan Name:	Suffolk County Council - Has supplied landfill data		0	5	623964 240679
	Local Authority Lan Name:	dfill Coverage Suffolk Coastal District Council - Had landfill data but passed it to the relevant environment agency		0	2	623964 240679
37	Potentially Infilled L Bearing Ref: Use: Date of Mapping:	<b>Land (Non-Water)</b> E Unknown Filled Ground (Pit, quarry etc) 1988	A14NW (E)	400	-	624550 240830
38	Potentially Infilled L Bearing Ref: Use: Date of Mapping:	<b>.and (Non-Water)</b> E Unknown Filled Ground (Pit, quarry etc) 1975	A15NW (E)	898	-	625068 240814
39	Potentially Infilled L Bearing Ref: Use: Date of Mapping:	<b>Land (Non-Water)</b> S Unknown Filled Ground (Pit, quarry etc) 1990	A3NW (S)	953	-	623950 239520

#### Waste

Map ID		Details	Quadrant Reference (Compass Direction)	Estimated Distance From Site	Contact	NGR
	Registered Landfill	Sites				
40	Licence Holder: Licence Reference: Site Location: Licence Easting: Licence Northing: Operator Location: Authority: Site Category: Max Input Rate: Waste Source Restrictions: Status: Dated: Preceded By Licence: Superseded By Licence:	Warman Haulage 907/01/16/46 The Bungalow, Tenth Road, Bucklesham, Ipswich, Suffolk 625070 240800 Rose Cottage, Barham Green, Ipswich, Suffolk Environment Agency - Anglian Region, Eastern Area Landfill Undefined No known restriction on source of waste Licence lapsed/cancelled/defunct/not applicable/surrenderedCancelled 1st December 1990 Not Given Not Given Manually positioned to the address or location	A15NW (E)	898	3	625070 240800

### Geological

Map ID		Details	Quadrant Reference (Compass Direction)	Estimated Distance From Site	Contact	NGR
	BGS 1:625,000 Soli	d Geology				
	Description:	Neogene To Quaternary Rocks (Undifferentiated)	A13NE (W)	0	1	623964 240679
	BGS Estimated Soil Source: Soil Sample Type: Arsenic Concentration: Cadmium Concentration: Chromium Concentration: Lead Concentration: Nickel	British Geological Survey, National Geoscience Information Service Rural Soil <15 mg/kg <1.8 mg/kg 40 - 60 mg/kg	A13NE (W)	0	1	623964 240679
	Concentration:					
	BGS Estimated Soil Source: Soil Sample Type: Arsenic Concentration: Cadmium Concentration: Chromium Concentration: Lead Concentration: Nickel Concentration:	British Geological Survey, National Geoscience Information Service Rural Soil <15 mg/kg <1.8 mg/kg 20 - 40 mg/kg	A13NE (N)	105	1	623964 241000
	BGS Estimated Soil Source: Soil Sample Type: Arsenic Concentration: Cadmium Concentration: Chromium Concentration: Lead Concentration: Nickel Concentration:	British Geological Survey, National Geoscience Information Service Rural Soil 15 - 25 mg/kg <1.8 mg/kg 40 - 60 mg/kg	A15NW (E)	845	1	625020 240768
	BGS Estimated Soil Source: Soil Sample Type: Arsenic Concentration: Cadmium Concentration: Chromium Concentration: Lead Concentration: Nickel Concentration:	British Geological Survey, National Geoscience Information Service Rural Soil <15 mg/kg <1.8 mg/kg 40 - 60 mg/kg	A7SW (SW)	981	1	623067 239969
41	BGS Recorded Mine Site Name: Location: Source: Reference: Type: Status: Operator: Operator: Operator Location: Periodic Type: Geology: Commodity: Positional Accuracy:	Potter'S Hole Gravel Pit Not Supplied British Geological Survey, National Geoscience Information Service 213545 Opencast <b>Ceased</b> Not Supplied Not Supplied Quaternary Kesgrave Catchment Subgroup Sand and Gravel Located by supplier to within 10m	A12NE (W)	126	1	623615 240716
	BGS Recorded Mine					
42	Site Name: Location: Source: Reference: Type: <b>Status:</b> Operator: Operator: Operator Location: Periodic Type: Geology: Commodity: Positional Accuracy:	Scotland Barn Gravel Pit Not Supplied British Geological Survey, National Geoscience Information Service 213582 Opencast <b>Ceased</b> Not Supplied Not Supplied Neogene Red Crag Formation Sand and Gravel Located by supplier to within 10m	A14NW (E)	407	1	624555 240835

### Geological

Map ID		Details	Quadrant Reference (Compass Direction)	Estimated Distance From Site	Contact	NGR
	BGS Recorded Mine	eral Sites				
43	Site Name: Location: Source: Reference: Type: <b>Status:</b> Operator: Operator Location: Periodic Type: Geology: Commodity:	Bucklesham Quarry Not Supplied British Geological Survey, National Geoscience Information Service 6802 Opencast <b>Dormant</b> Not Supplied Not Supplied Quaternary Kesgrave Formation Sand and Gravel Located by supplier to within 100m	A15SW (E)	823	1	625000 240600
	BGS Recorded Mine	eral Sites				
44	Site Name: Location: Source: Reference: Type: <b>Status:</b> Operator: Operator Location: Periodic Type: Geology: Commodity:	Redhouse Farm Pit Not Supplied British Geological Survey, National Geoscience Information Service 213581 Opencast <b>Ceased</b> Not Supplied Not Supplied Neogene Red Crag Formation Sand and Gravel Located by supplier to within 10m	A15NW (E)	888	1	625059 240803
	BGS Recorded Mine	eral Sites				
45	Site Name: Location: Source: Reference: Type: <b>Status:</b> Operator: Operator Location: Periodic Type: Geology: Commodity: Positional Accuracy:	Redhouse Farm Crag Pit Not Supplied British Geological Survey, National Geoscience Information Service 213552 Opencast <b>Ceased</b> Not Supplied Not Supplied Not Supplied Neogene Red Crag Formation Sand Located by supplier to within 10m	A3NW (S)	944	1	623938 239530
	BGS Measured Urb	an Soil Chemistry				
	No data available					
	BGS Urban Soil Ch	emistry Averages				
	No data available					
	Coal Mining Affecte	d Areas				
	In an area that might	not be affected by coal mining				
	Non Coal Mining Ar No Hazard	eas of Great Britain				
	-	sible Ground Stability Hazards				
	Hazard Potential: Source:	Very Low British Geological Survey, National Geoscience Information Service	A13NE (W)	0	1	623964 240679
	Potential for Compr Hazard Potential: Source:	essible Ground Stability Hazards No Hazard British Geological Survey, National Geoscience Information Service	A13NE (W)	0	1	623964 240679
	Potential for Groun	d Dissolution Stability Hazards				
	Hazard Potential: Source:	No Hazard British Geological Survey, National Geoscience Information Service	A13NE (W)	0	1	623964 240679
	Potential for Lands	ide Ground Stability Hazards				
	Hazard Potential: Source:	Very Low British Geological Survey, National Geoscience Information Service	A13NE (W)	0	1	623964 240679
	Potential for Runnin Hazard Potential: Source:	ng Sand Ground Stability Hazards No Hazard British Geological Survey, National Geoscience Information Service	A13NE (W)	0	1	623964 240679
	Potential for Runnin Hazard Potential: Source:	ng Sand Ground Stability Hazards Low British Geological Survey, National Geoscience Information Service	A12NE (W)	221	1	623520 240730
	Potential for Runnin Hazard Potential: Source:	ng Sand Ground Stability Hazards Very Low British Geological Survey, National Geoscience Information Service	A14SW (SE)	232	1	624315 240408

### Geological

Map ID		Details	Quadrant Reference (Compass Direction)	Estimated Distance From Site	Contact	NGR
	Potential for Shrink	ing or Swelling Clay Ground Stability Hazards				
	Hazard Potential: Source:	No Hazard British Geological Survey, National Geoscience Information Service	A13NE (W)	0	1	623964 240679
	Radon Potential - R	adon Affected Areas				
	Affected Area: Source:	The property is in a Lower probability radon area (less than 1% of homes are estimated to be at or above the Action Level). British Geological Survey, National Geoscience Information Service	A13NE (W)	0	1	623964 240679
	Radon Potential - R	adon Protection Measures				
	Protection Measure: Source:	No radon protective measures are necessary in the construction of new dwellings or extensions British Geological Survey, National Geoscience Information Service	A13NE (W)	0	1	623964 240679

#### **Industrial Land Use**

Map ID		Details	Quadrant Reference (Compass Direction)	Estimated Distance From Site	Contact	NGR
46	Contemporary Trad Name: Location: Classification: Status: Positional Accuracy:	e Directory Entries B D K Levington Park, Bridge Road, Levington, Ipswich, Suffolk, IP10 0JE Adhesives, Glues & Sealants Active Automatically positioned to the address	A8SW (S)	616	-	623950 239861
46	Contemporary Trad Name: Location: Classification: Status: Positional Accuracy:	e Directory Entries Russell Davies Container Transport Ltd OOCL Ho,Levington Park,Ridge Rd, Levington, Ipswich, Suffolk, IP10 0NA Road Haulage Services Inactive Manually positioned to the address or location	A8SW (S)	618	-	623947 239860
47	Contemporary Trad Name: Location: Classification: Status: Positional Accuracy:	e Directory Entries Brinor International Shipping & Forwarding Ltd Levington Park, Bridge Road, Levington, Ipswich, IP10 0NE Freight Forwarders Active Automatically positioned to the address	A8SW (S)	686	-	623836 239822
48	Contemporary Trad Name: Location: Classification: Status: Positional Accuracy:	e Directory Entries Seven Hills Crematorium Nacton Felixstowe Road, Nacton, Ipswich, IP10 0FG Cemeteries & Crematoria Active Automatically positioned to the address	A17SW (NW)	929	-	623019 241290
49	Contemporary Trad Name: Location: Classification: Status: Positional Accuracy:	e Directory Entries Molecatcher 29, Levington Lane, Bucklesham, Ipswich, IP10 0DZ Pest & Vermin Control Active Automatically positioned to the address	A24SW (N)	938	-	624357 241696
50	Name: Location: Category: Class Code:	Commercial Services O C L (U K) Ltd Levington Park, Bridge Road, Levington, Ipswich, Suffolk, IP10 0JE Transport, Storage and Delivery Distribution and Haulage Positioned to address or location	A8SW (S)	650	6	623823 239866
50	Name: Location: Category: Class Code:	Commercial Services Brinor International Shipping & Forwarding Ltd Levington Park, Bridge Road, Levington, Ipswich, IP10 0NE Transport, Storage and Delivery Distribution and Haulage Positioned to address or location	A8SW (S)	651	6	623823 239865
51	Name: Location: Category: Class Code:	Commercial Services Molecatcher 29 Levington Lane, Bucklesham, Ipswich, IP10 0DZ Contract Services Pest and Vermin Control Positioned to address or location	A24SW (N)	938	6	624357 241696
51	Name: Location: Category: Class Code:	Commercial Services Molecatcher 29 Levington Lane, Bucklesham, Ipswich, IP10 0DZ Contract Services Pest and Vermin Control Positioned to address or location	A24SW (N)	938	6	624357 241696
52	Name: Location: Category: Class Code:	Manufacturing and Production Tanks IP10 Industrial Features Tanks (Generic) Positioned to an adjacent address or location	A12NE (W)	384	6	623356 240726
53	Name: Location: Category: Class Code:	Manufacturing and Production Tank IP10 Industrial Features Tanks (Generic) Positioned to address or location	A8NE (S)	464	6	624153 240006
53	Name: Location: Category: Class Code:	Manufacturing and Production Tank IP10 Industrial Features Tanks (Generic) Positioned to address or location	A8SE (S)	468	6	624155 240002

### **Industrial Land Use**

Map ID		Details	Quadrant Reference (Compass Direction)	Estimated Distance From Site	Contact	NGR
	Points of Interest -	Manufacturing and Production				
53	Name: Location: Category: Class Code:	Tanks IP10 Industrial Features Tanks (Generic) Positioned to an adjacent address or location	A8SE (S)	468	6	624164 240004
	Points of Interest -	Manufacturing and Production				
53	Name: Location: Category: Class Code:	Tank IP10 Industrial Features Tanks (Generic) Positioned to address or location	A8SE (S)	469	6	624143 239999
	Points of Interest -	Manufacturing and Production				
53	Name: Location: Category: Class Code:	Tank IP10 Industrial Features Tanks (Generic) Positioned to address or location	A8SE (S)	476	6	624152 239994
	Points of Interest -	Manufacturing and Production				
53	Name: Location: Category: Class Code: Positional Accuracy:	Tank IP10 Industrial Features Tanks (Generic) Positioned to address or location	A8SE (S)	479	6	624148 239990
	Points of Interest -	Manufacturing and Production				
53	Name: Location: Category: Class Code: Positional Accuracy:	Tank IP10 Industrial Features Tanks (Generic) Positioned to an adjacent address or location	A8SE (S)	484	6	624145 239984
		Manufacturing and Production				
54	Name: Location: Category: Class Code:	Tanks (Generic) Positioned to an adjacent address or location	A19NW (NE)	896	6	624423 241605
	Points of Interest -	Public Infrastructure				
55	Name: Location: Category: Class Code:	Sluice IP10 Water Weirs, Sluices and Dams Positioned to an adjacent address or location	A12SW (W)	519	6	623235 240562
	Points of Interest -	Public Infrastructure				
56	Name: Location: Category: Class Code:	Sluice IP10 Water Weirs, Sluices and Dams Positioned to an adjacent address or location	A12SW (W)	697	6	623124 240360
	Points of Interest -	Public Infrastructure				
57	Name: Location: Category: Class Code: Positional Accuracy:	Sluice IP10 Water Weirs, Sluices and Dams Positioned to an adjacent address or location	A7NW (SW)	804	6	623045 240283
	Points of Interest -	Public Infrastructure				
58	Name: Location: Category: Class Code: Positional Accuracy:	Dam IP10 Water Weirs, Sluices and Dams Positioned to an adjacent address or location	A7NW (SW)	902	6	623046 240112
	Points of Interest -	Public Infrastructure				
59	Name: Location: Category: Class Code: Positional Accuracy:	Sewage Works IP10 Infrastructure and Facilities Waste Storage, Processing and Disposal Positioned to address or location	A3NW (S)	907	6	623870 239581
	Points of Interest -	Public Infrastructure				
60	Name: Location: Category: Class Code: Positional Accuracy:	Seven Hills Crematorium Nacton Felixstowe Road, Nacton, Ipswich, IP10 0FG Infrastructure and Facilities Cemeteries and Crematoria Positioned to address or location	A17SW (NW)	929	6	623018 241289

#### **Industrial Land Use**

Map ID		Details	Quadrant Reference (Compass Direction)	Estimated Distance From Site	Contact	NGR
	Points of Interest -	Public Infrastructure				
61	Name: Location: Category: Class Code: Positional Accuracy:	Weir IP10 Water Weirs, Sluices and Dams Positioned to an adjacent address or location	A6NE (SW)	984	6	622919 240145

### Sensitive Land Use

Map ID		Details	Quadrant Reference (Compass Direction)	Estimated Distance From Site	Contact	NGR
62	Areas of Outstandin Name: Multiple Areas: Total Area (m2): Designation Date: Source:	ng Natural Beauty Suffolk Coast & Heaths Y 405373333.83 30th March 1970 Natural England	A12NW (W)	669	7	623078 240800
63	Environmentally Se Name: Multiple Areas: Total Area (m2): Source:	nsitive Areas Suffolk River Valleys (decommissioned) Y 10017140.91 Natural England	A7NE (SW)	635	7	623516 240076
64	Nitrate Vulnerable Z Name: Description: Source:	Zones Sandlings And Chelmsford Groundwater Environment Agency, Head Office	A13NE (W)	0	8	623964 240679
65	Nitrate Vulnerable Z Name: Description: Source:	<b>Zones</b> Bucklesham Mill River Nvz Surface Water Environment Agency, Head Office	A13NE (NE)	35	8	624069 240812
66	Sites of Special Sci Name: Multiple Areas: Total Area (m2): Source: Reference: Designation Details: Designation Date: Date Type: Designation Date: Designation Date: Date Type:	Nacton Meadows N 44711.09 Natural England 1006266	A7NW (SW)	805	7	623250 240043

#### **Data Currency**

Agency & Hydrological	Version	Update Cycle
Contaminated Land Register Entries and Notices		
Ipswich Borough Council - Environmental Health Department	February 2013	Annual Rolling Update
Babergh District Council - Environmental Services	June 2014	Annual Rolling Update
Suffolk Coastal District Council - Environmental Health Department	March 2015	Annual Rolling Update
Discharge Consents Environment Agency - Anglian Region	April 2018	Quarterly
Enforcement and Prohibition Notices		
Environment Agency - Anglian Region	March 2013	As notified
Integrated Pollution Controls		
Environment Agency - Anglian Region	October 2008	Variable
Integrated Pollution Prevention And Control		
Environment Agency - Anglian Region	April 2018	Quarterly
Local Authority Integrated Pollution Prevention And Control		
Suffolk Coastal District Council - Environmental Health Department	April 2014	Variable
Babergh District Council - Environmental Services	June 2014	Variable
Ipswich Borough Council - Environmental Health Department	October 2014	Variable
Local Authority Pollution Prevention and Controls		
Suffolk Coastal District Council - Environmental Health Department	April 2014	Annual Rolling Update
Babergh District Council - Environmental Services	June 2014	Annual Rolling Update
Ipswich Borough Council - Environmental Health Department	October 2014	Annual Rolling Update
Local Authority Pollution Prevention and Control Enforcements		
Suffolk Coastal District Council - Environmental Health Department	April 2014	Variable
Babergh District Council - Environmental Services	June 2014	Variable
Ipswich Borough Council - Environmental Health Department	October 2014	Variable
Nearest Surface Water Feature		
Ordnance Survey	September 2017	
Pollution Incidents to Controlled Waters		
Environment Agency - Anglian Region	September 1999	Not Applicable
Prosecutions Relating to Authorised Processes		
Environment Agency - Anglian Region	March 2013	As notified
Prosecutions Relating to Controlled Waters		
Environment Agency - Anglian Region	March 2013	As notified
Registered Radioactive Substances		
Environment Agency - Anglian Region	January 2015	
River Quality		
Environment Agency - Head Office	November 2001	Not Applicable
River Quality Biology Sampling Points Environment Agency - Head Office	July 2012	Annually
	501y 2012	Annually
River Quality Chemistry Sampling Points	July 2012	Appuolly
Environment Agency - Head Office	July 2012	Annually
Substantiated Pollution Incident Register	A-210040	Our entre state
Environment Agency - Anglian Region - Eastern Area	April 2018	Quarterly
Water Abstractions		0
Environment Agency - Anglian Region	April 2018	Quarterly
Water Industry Act Referrals		
Environment Agency - Anglian Region	October 2017	Quarterly
Groundwater Vulnerability		
Environment Agency - Head Office	April 2015	Not Applicable
Drift Deposits		
Environment Agency - Head Office	January 1999	Not Applicable

Agency & Hydrological	Version	Update Cycle
Bedrock Aquifer Designations		
British Geological Survey - National Geoscience Information Service	August 2015	As notified
Superficial Aquifer Designations		
British Geological Survey - National Geoscience Information Service	August 2015	As notified
Source Protection Zones		
Environment Agency - Head Office	January 2018	Quarterly
Extreme Flooding from Rivers or Sea without Defences		
Environment Agency - Head Office	May 2018	Quarterly
Flooding from Rivers or Sea without Defences		
Environment Agency - Head Office	May 2018	Quarterly
Areas Benefiting from Flood Defences		
Environment Agency - Head Office	May 2018	Quarterly
Flood Water Storage Areas		
Environment Agency - Head Office	May 2018	Quarterly
Flood Defences		
Environment Agency - Head Office	May 2018	Quarterly
OS Water Network Lines		
Ordnance Survey	May 2018	Quarterly
Surface Water 1 in 30 year Flood Extent		
Environment Agency - Head Office	October 2013	As notified
Surface Water 1 in 100 year Flood Extent		
Environment Agency - Head Office	October 2013	As notified
Surface Water 1 in 1000 year Flood Extent		
Environment Agency - Head Office	October 2013	As notified
Surface Water Suitability		
Environment Agency - Head Office	October 2013	As notified
BGS Groundwater Flooding Susceptibility		
British Geological Survey - National Geoscience Information Service	May 2013	As notified

Waste	Version	Update Cycle
BGS Recorded Landfill Sites		
British Geological Survey - National Geoscience Information Service	June 1996	Not Applicable
Historical Landfill Sites		
Environment Agency - Head Office	April 2018	Quarterly
Integrated Pollution Control Registered Waste Sites		
Environment Agency - Anglian Region	October 2008	Not Applicable
Licensed Waste Management Facilities (Landfill Boundaries)		
Environment Agency - Anglian Region - Eastern Area	April 2018	Quarterly
Licensed Waste Management Facilities (Locations)		
Environment Agency - Anglian Region - Eastern Area	April 2018	Quarterly
Local Authority Landfill Coverage		
Babergh District Council - Environmental Services	May 2000	Not Applicable
Ipswich Borough Council - Environmental Health Department	May 2000	Not Applicable
Suffolk Coastal District Council - Environmental Health Department	May 2000	Not Applicable
Suffolk County Council	May 2000	Not Applicable
Local Authority Recorded Landfill Sites		
Ipswich Borough Council - Environmental Health Department	June 2003	Not Applicable
Babergh District Council - Environmental Services Suffolk Coastal District Council - Environmental Health Department	May 2000 May 2000	Not Applicable Not Applicable
Suffolk County Council	May 2000	Not Applicable
	May 2000	
Potentially Infilled Land (Non-Water) Landmark Information Group Limited	December 1999	Not Applicable
	December 1999	
Potentially Infilled Land (Water) Landmark Information Group Limited	December 1999	Not Applicable
Registered Landfill Sites		
Environment Agency - Anglian Region - Eastern Area	March 2003	Not Applicable
Registered Waste Transfer Sites		
Environment Agency - Anglian Region - Eastern Area	March 2003	Not Applicable
Registered Waste Treatment or Disposal Sites Environment Agency - Anglian Region - Eastern Area	March 2003	Not Applicable
Hazardous Substances	Version	Update Cycle
Control of Major Accident Hazards Sites (COMAH)	A	
Health and Safety Executive	April 2018	Bi-Annually
Explosive Sites	March 0047	
Health and Safety Executive	March 2017	Variable
Notification of Installations Handling Hazardous Substances (NIHHS) Health and Safety Executive	November 2000	Not Applicable
Planning Hazardous Substance Enforcements		
Suffolk County Council - Environment and Transport	February 2006	Annual Rolling Update
Babergh District Council - Planning Department	February 2016	Variable
	February 2016	Variable
Suffolk Coastal District Council	February 2016	Variable
Planning Hazardous Substance Consents		
Suffolk County Council - Environment and Transport	February 2006	Annual Rolling Update
Babergh District Council - Planning Department	February 2016	Variable
Ipswich Borough Council Suffolk Coastal District Council	February 2016	Variable
Suffolk Coastal District Council	February 2016	Variable

Geological	Version	Update Cycle
BGS 1:625,000 Solid Geology		
British Geological Survey - National Geoscience Information Service	January 2009	Not Applicable
BGS Estimated Soil Chemistry		
British Geological Survey - National Geoscience Information Service	October 2015	As notified
BGS Recorded Mineral Sites		
British Geological Survey - National Geoscience Information Service	May 2018	Bi-Annually
CBSCB Compensation District		
Cheshire Brine Subsidence Compensation Board (CBSCB)	August 2011	Not Applicable
Coal Mining Affected Areas		
The Coal Authority - Property Searches	March 2014	As notified
Mining Instability		
Ove Arup & Partners	October 2000	Not Applicable
Non Coal Mining Areas of Great Britain		
British Geological Survey - National Geoscience Information Service	May 2015	Not Applicable
Potential for Collapsible Ground Stability Hazards		
British Geological Survey - National Geoscience Information Service	June 2015	As notified
Potential for Compressible Ground Stability Hazards		
British Geological Survey - National Geoscience Information Service	June 2015	As notified
Potential for Ground Dissolution Stability Hazards		
British Geological Survey - National Geoscience Information Service	June 2015	As notified
Potential for Landslide Ground Stability Hazards		
British Geological Survey - National Geoscience Information Service	June 2015	As notified
Potential for Running Sand Ground Stability Hazards		
British Geological Survey - National Geoscience Information Service	June 2015	As notified
Potential for Shrinking or Swelling Clay Ground Stability Hazards		
British Geological Survey - National Geoscience Information Service	June 2015	As notified
Radon Potential - Radon Affected Areas		
British Geological Survey - National Geoscience Information Service	July 2011	As notified
Radon Potential - Radon Protection Measures		
British Geological Survey - National Geoscience Information Service	July 2011	As notified
Industrial Land Use	Version	Update Cycle
Contemporary Trade Directory Entries		
Thomson Directories	May 2018	Quarterly
Fuel Station Entries		
Catalist Ltd - Experian	August 2018	Quarterly
Gas Pipelines		
National Grid	July 2014	
Points of Interest - Commercial Services		
PointX	June 2018	Quarterly
Points of Interest - Education and Health		
PointX	June 2018	Quarterly
Points of Interest - Manufacturing and Production		
PointX	June 2018	Quarterly
Points of Interest - Public Infrastructure		
PointX	June 2018	Quarterly
Points of Interest - Recreational and Environmental		
PointX	June 2018	Quarterly
Underground Electrical Cables		
National Grid	December 2015	

Sensitive Land Use	Version	Update Cycle
Ancient Woodland		
Natural England	August 2018	Bi-Annually
Areas of Outstanding Natural Beauty		
Natural England	August 2018	Bi-Annually
Environmentally Sensitive Areas		
Natural England	January 2017	
Forest Parks		
Forestry Commission	April 1997	Not Applicable
Local Nature Reserves		
Natural England	February 2018	Bi-Annually
Marine Nature Reserves		
Natural England	January 2018	Bi-Annually
National Nature Reserves		
Natural England	August 2018	Bi-Annually
National Parks		
Natural England	April 2017	Bi-Annually
Nitrate Vulnerable Zones		
Environment Agency - Head Office	December 2017	Bi-Annually
Department for Environment, Food and Rural Affairs (DEFRA - formerly FRCA)	October 2015	
Ramsar Sites		
Natural England	February 2018	Bi-Annually
Sites of Special Scientific Interest		
Natural England	February 2018	Bi-Annually
Special Areas of Conservation		
Natural England	August 2018	Bi-Annually
Special Protection Areas		
Natural England	February 2018	Bi-Annually

A selection of organisations who provide data within this report

Data Supplier	Data Supplier Logo
Ordnance Survey	Map data
Environment Agency	Environment Agency
Scottish Environment Protection Agency	SECREP Scottish Environment Protection Agency
The Coal Authority	The Coal Authority
British Geological Survey	British Geological Survey
Centre for Ecology and Hydrology	Centre for Ecology & Hydrology NATURAL ENVIRONMENT RESEARCH COUNCIL
Natural Resources Wales	Cyfoeth Naturiol Cymru Natural Resources Wales
Scottish Natural Heritage	SCOTTISH NATURAL HERITAGE
Natural England	NATURAL ENGLAND
Public Health England	Public Health England
Ove Arup	ARUP
Peter Brett Associates	peterbrett

## **Useful Contacts**

Contact	Name and Address	Contact Details
1	British Geological Survey - Enquiry Service British Geological Survey, Environmental Science Centre, Keyworth, Nottingham, Nottinghamshire, NG12 5GG	Telephone: 0115 936 3143 Fax: 0115 936 3276 Email: enquiries@bgs.ac.uk Website: www.bgs.ac.uk
2	Suffolk Coastal District Council - Environmental Health Department Council Offices, Melton Hill, Woodbridge, Suffolk, IP12 1AU	Telephone: 01394 383789 extn 2238 Fax: 01394 385100 Website: www.suffolkcoastal.gov.uk
3	Environment Agency - National Customer Contact Centre (NCCC) PO Box 544, Templeborough, Rotherham, S60 1BY	Telephone: 03708 506 506 Email: enquiries@environment-agency.gov.uk
4	Ordnance Survey Adanac Drive, Southampton, Hampshire, SO16 0AS	Telephone: 03456 05 05 05 Email: customerservices@ordnancesurvey.co.uk Website: www.ordnancesurvey.gov.uk
5	Suffolk County Council St Edmund House, County Hall, Ipswich, Suffolk, IP4 1LZ	Telephone: 01473 583000 Fax: 01473 230240 Website: www.suffolkcc.gov.uk
6	<b>PointX</b> 7 Abbey Court, Eagle Way, Sowton, Exeter, Devon, EX2 7HY	Website: www.pointx.co.uk
7	Natural England County Hall, Spetchley Road, Worcester, WR5 2NP	Telephone: 0300 060 3900 Email: enquiries@naturalengland.org.uk Website: www.naturalengland.org.uk
8	Environment Agency - Head Office Rio House, Waterside Drive, Aztec West, Almondsbury, Bristol, Avon, BS32 4UD	Telephone: 01454 624400 Fax: 01454 624409
-	Public Health England - Radon Survey, Centre for Radiation, Chemical and Environmental Hazards Chilton, Didcot, Oxfordshire, OX11 0RQ	Telephone: 01235 822622 Fax: 01235 833891 Email: radon@phe.gov.uk Website: www.ukradon.org
-	Landmark Information Group Limited Imperium, Imperial Way, Reading, Berkshire, RG2 0TD	Telephone: 0844 844 9952 Fax: 0844 844 9951 Email: customerservices@landmarkinfo.co.uk Website: www.landmarkinfo.co.uk

Please note that the Environment Agency / Natural Resources Wales / SEPA have a charging policy in place for enquiries.

## **Historical Mapping Legends**

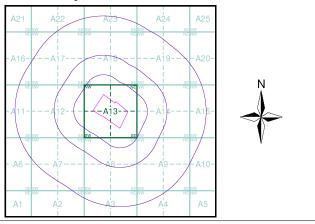
Ordnance	Survey County S	Series 1:10,560	0	rdnance Surve	ey Plan 1	:10,000		1:10,000 Ras	ster Mapp	bing
Grav Pit	vel Sand Pit	Other	Contraction of the second	Chalk Pit, Clay Pit	0 0 0 0 0 0 0 0 0 0 0 0 0 0 0 0 0 0 0	°₀ Gravel Pit		Gra∨el Pit		Refuse tip or slag heap
C Quar	rry Shingle	•••••• •••••••• Orchard		Sand Pit	,	<ul> <li>Disused Pit</li> <li>or Quarry</li> </ul>		Rock		Rock (scattered)
<sup>**</sup> ***** ******** ********************	ers	Marsh	0.000	Refuse or Slag Heap		Lake, Loch or Pond		Boulders	00 000	Boulders (scattered)
		207 209 x27 227 207 299 x27		. Dunes	° 2 0 0 1 0 0 1	p Boulders		Shingle	Mud	Mud
Mixed Woo	d Deciduous	Brushwood	* * *	Coniferous Trees	4 4 4 4 4 4 4 4 4 4 4 4 4 4 4 4 4 4 4	Non-Coniferous Trees	Sand	Sand		Sand Pit
			<b>φ</b>	Orchard ∩ ₀_	Scrub	עזיע Coppice	1111111	Slopes	٢٢٢٢٢٢٢	Top of cliff Underground
Fir	Furze	Rough Pasture	ា ា ក	Bracken SMUU	Heath '	、,,,,Rough Grassland		General detail - O∨erhead detail		detail Narrow gauge railway
	rrow denotes 🔉 🔺	Trigonometrical Station	<u>، د</u>	Marsh	Reeds	<u>→_</u> Saltings		Multi-track railway		Single track railway
	ite of Antiquities 🔹 🛧	Bench Mark		Direc	tion of Flow of	Water	_•_•	County boundary (England only)	••••	Ci∨il, parish or community boundary
• Si	ump, Guide Post, ignal Post urface Level	Well, Spring, Boundary Post		Glasshouse	**	Sand		District, Unitary, Metropolitan, London Borough boundary		Constituency boundary
Sketched	Instrum Contou	200		Sloping Masonry	Pylon — — 🗆 — Pole	Electricity Transmission Line	۵ <sup>۵</sup> **	Area of wooded vegetation	۵۵ ۵۵	Non-coniferous trees
Main Roads	Fenced Minor F	Roads Un-Fenced	Cutting	Embankm		— Standard Gauge	Ω	Non-coniferous trees (scattered) Coniferous	** **	Coniferous trees Positioned
	Sunken Road	Raised Road	 Road'''	J //	·····	Multiple Track ⊢ Standard Gauge Single Track	* 4 4	trees (scattered) Orchard		tree Coppice
and the state of t	Road over Railway	Railway over River	Under	Over Cross			் க வர் காட	Rough Grassland		or Osiers Heath
	Railway o∨er Road //	Level Crossing			unty		00_ 00_	Scrub	אַעַיג אַעַיג	Marsh, Salt Marsh or Reed
	Road over River or Canal	Road over		Administrative Co or County of City Municipal Boroug		_	S	Water feature	← ←	Flow arrows
	Road o∨er Stream			Burgh or District	Council or County Con	stituency	MHW(S)	Mean high water (springs)	MLW(S)	Mean low water (springs
	County Boundary (Geogra County & Ci∨il Parish Bou	• •		Civil Parish Shown alternately w	/hen coincidence	of boundaries occurs	+-	Telephone line (where shown)	- <b>• •</b> -	Electricity transmission li (with poles)
<b>+·</b> +· <b>+</b> · <del>+</del>	Administrati∨e County & 0	_	Ch	Boundary Post or Stone Church	PO	Police Station Post Office	← BM 123.45 m	Bench mark (where shown)	Δ	Triangulation station
Co. Boro. Bdy.	County Borough Boundary		F E Sta	Club House Fire Engine Station Foot Bridge	РН	Public Convenience Public House Signal Box		Point feature (e.g. Guide Post or Mile Stone)	$\boxtimes$	Pylon, flare st or lighting tow
Co. Burgh Bdy.	County Burgh Boundary (	Scollanu)		Fountain Guide Post		Spring Telephone Call Box	•[•	Site of (antiquity)		Glasshouse
⊻	Rural District Boundary		MP	Mile Post	TCP	Telephone Call Post				

# **ATKINS**

### Historical Mapping & Photography included:

Mapping Type	Scale	Date	Pg
Suffolk	1:10,560	1884 - 1886	3
Suffolk	1:10,560	1904	4
Suffolk	1:10,560	1927 - 1928	5
Suffolk	1:10,560	1938	6
Ordnance Survey Plan	1:10,000	1957 - 1958	7
Harwich	1:10,000	1957	8
Ordnance Survey Plan	1:10,000	1970 - 1975	9
Ordnance Survey Plan	1:10,000	1975	10
lpswich	1:10,000	1984	11
Ordnance Survey Plan	1:10,000	1988 - 1989	12
Ordnance Survey Plan	1:10,000	1990	13
10K Raster Mapping	1:10,000	2000	14
10K Raster Mapping	1:10,000	2006	15
VectorMap Local	1:10,000	2018	16

### Historical Map - Slice A



#### **Order Details**

 Order Number:
 176556491\_1\_1

 Customer Ref:
 5166065/015

 National Grid Reference:
 623960, 240680

 Slice:
 A

 Site Area (Ha):
 9.43

 Search Buffer (m):
 1000

#### Site Details

Site at, Levington, Suffolk

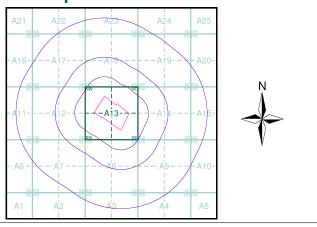




### Historical Mapping & Photography included:

Mapping Type	Scale	Date	Pg
Suffolk	1:10,560	1884 - 1886	3
Suffolk	1:10,560	1904	4
Suffolk	1:10,560	1927 - 1928	5
Suffolk	1:10,560	1938	6
Ordnance Survey Plan	1:10,000	1957 - 1958	7
Harwich	1:10,000	1957	8
Ordnance Survey Plan	1:10,000	1970 - 1975	9
Ordnance Survey Plan	1:10,000	1975	10
lpswich	1:10,000	1984	11
Ordnance Survey Plan	1:10,000	1988 - 1989	12
Ordnance Survey Plan	1:10,000	1990	13
10K Raster Mapping	1:10,000	2000	14
10K Raster Mapping	1:10,000	2006	15
VectorMap Local	1:10,000	2018	16

#### **Russian Map - Slice A**



#### **Order Details**

 Order Number:
 176556491\_1\_1

 Customer Ref:
 5166065/015

 National Grid Reference:
 623960, 240680

 Slice:
 A

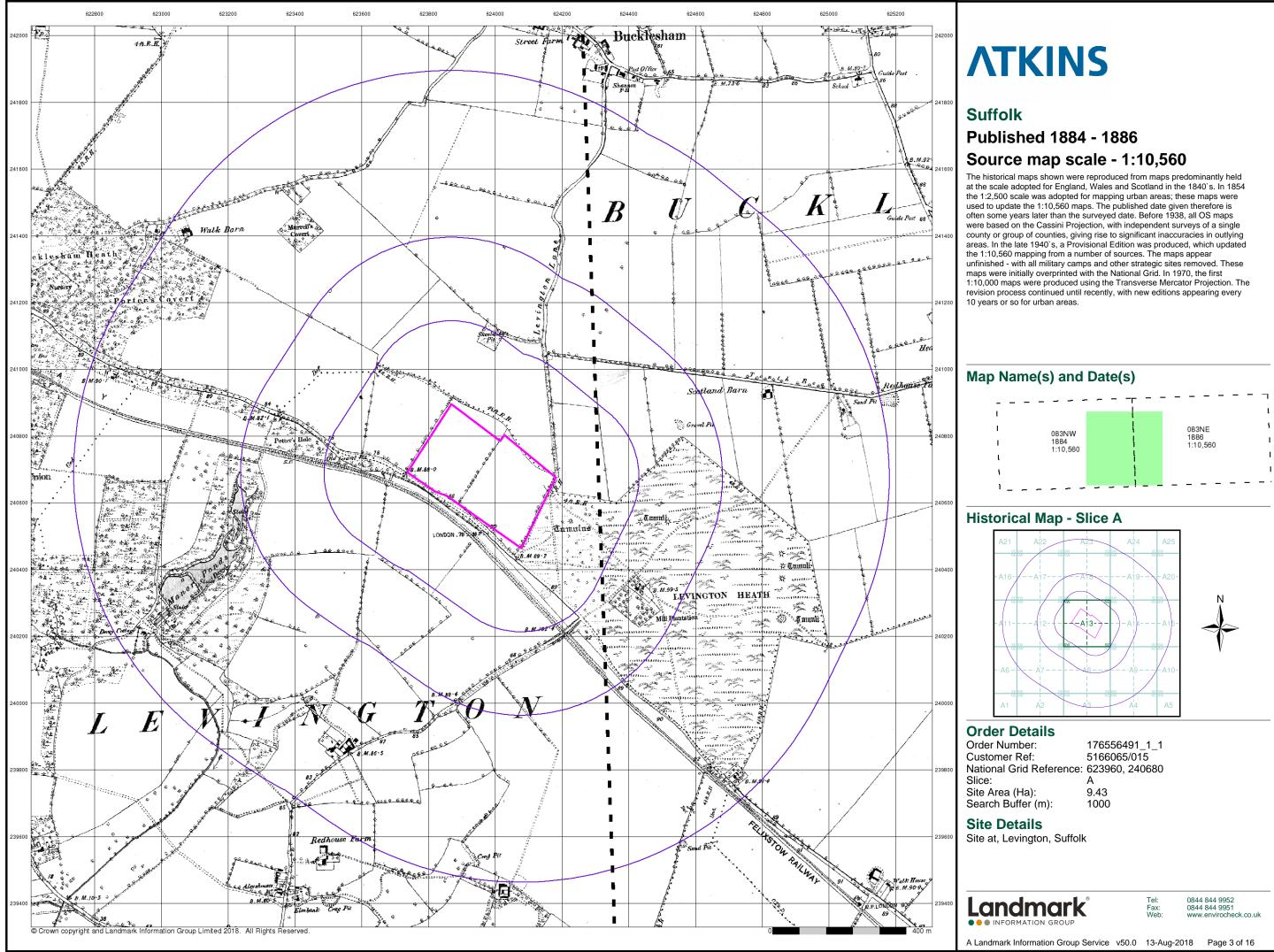
 Site Area (Ha):
 9.43

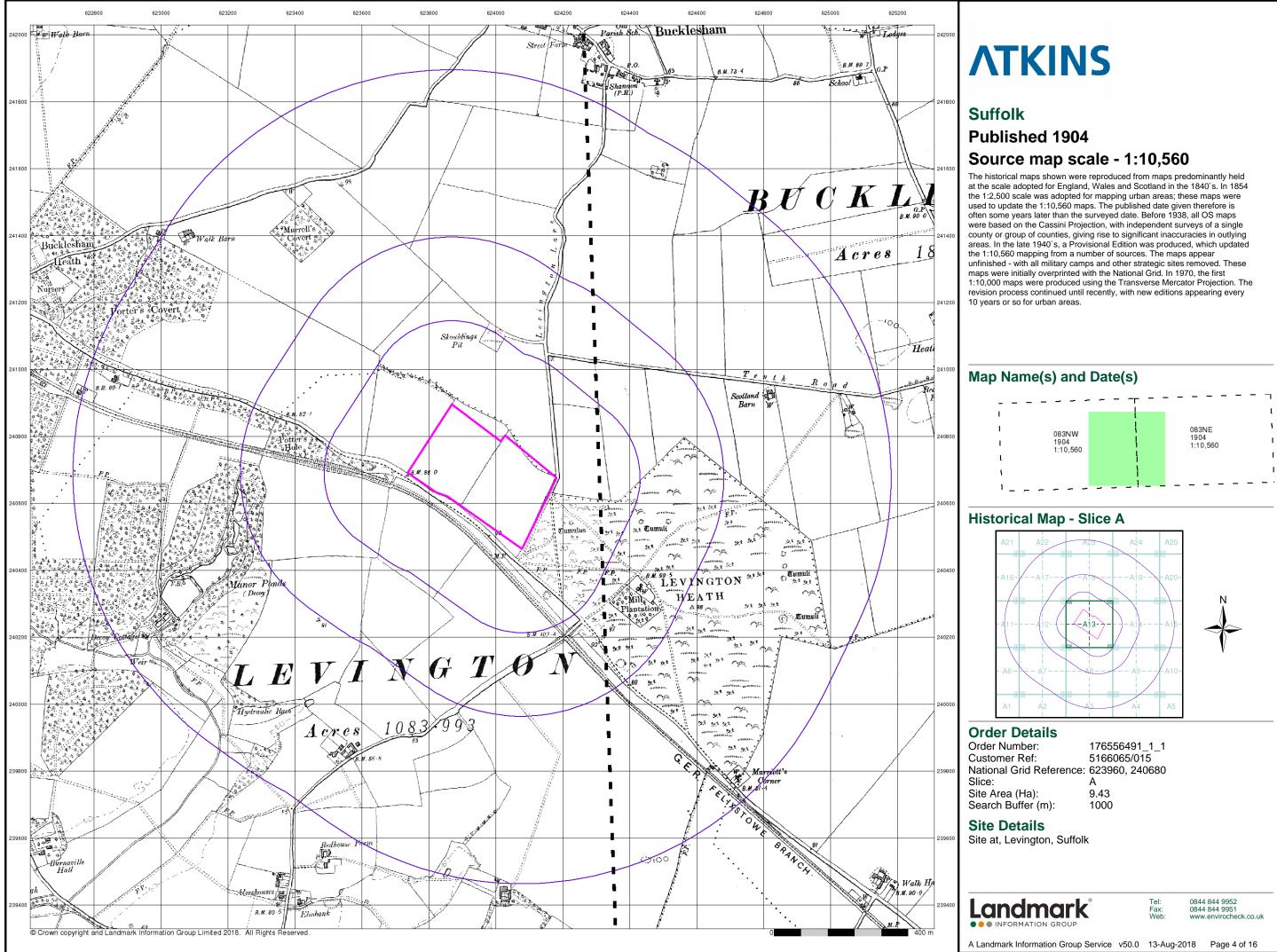
 Search Buffer (m):
 1000

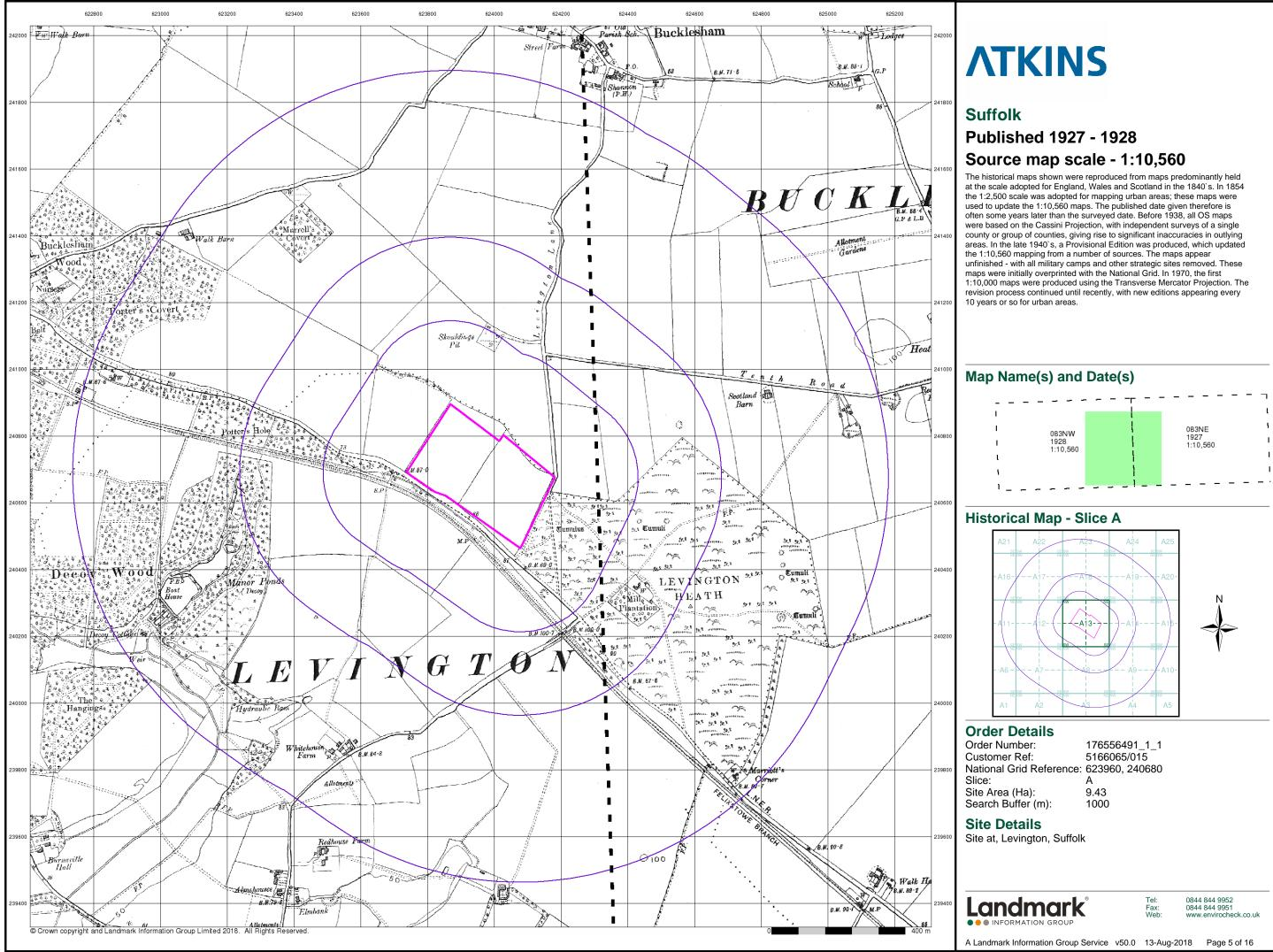
#### Site Details


Site at, Levington, Suffolk

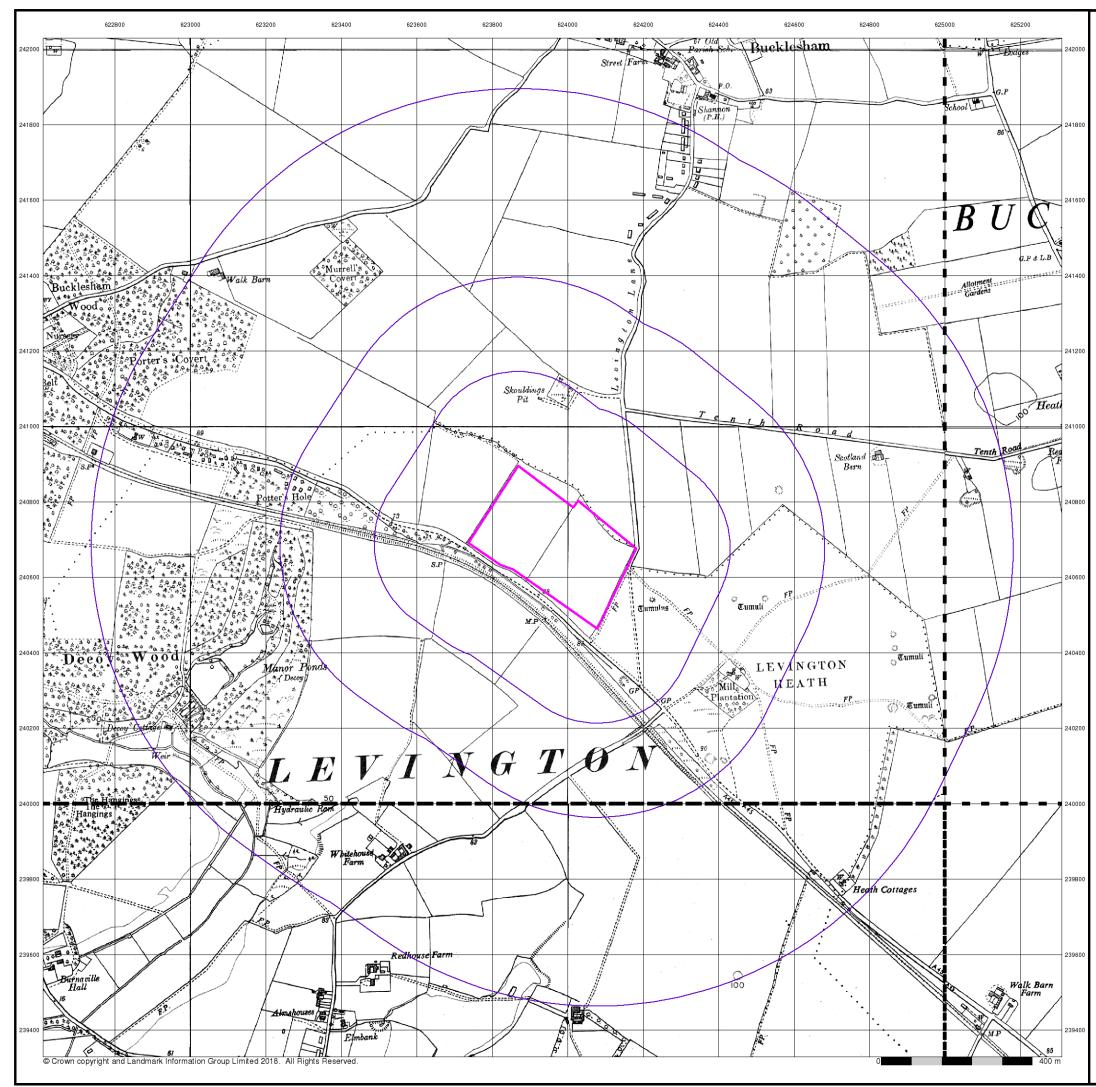












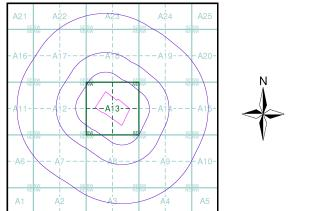
## Ordnance Survey Plan Published 1957 - 1958 Source map scale - 1:10,000

The historical maps shown were reproduced from maps predominantly held at the scale adopted for England, Wales and Scotland in the 1840's. In 1854 the 1:2,500 scale was adopted for mapping urban areas; these maps were used to update the 1:10,560 maps. The published date given therefore is often some years later than the surveyed date. Before 1938, all OS maps were based on the Cassini Projection, with independent surveys of a single county or group of counties, giving rise to significant inaccuracies in outlying areas. In the late 1940's, a Provisional Edition was produced, which updated the 1:10,560 mapping from a number of sources. The maps appear unfinished - with all military camps and other strategic sites removed. These maps were initially overprinted with the National Grid. In 1970, the first 1:10,000 maps were produced until recently, with new editions appearing every 10 years or so for urban areas.

## Map Name(s) and Date(s)

·			-
TM24SW	T	TM24SE	I
1958 1:10,560	T	1957 1:10,560	I
1	Т	1.10,000	I
	_		-
– – – –	1	<u> </u>	- 1
– – – – – – – – – – – – – – – – – – –	1	— — – TM23NE 1958 1:10,560	- 1 1

### Historical Map - Slice A



#### **Order Details**


Order Number:	176556491_1_1
Customer Ref:	5166065/015
National Grid Reference:	623960, 240680
Slice:	A
Site Area (Ha):	9.43
Search Buffer (m):	1000

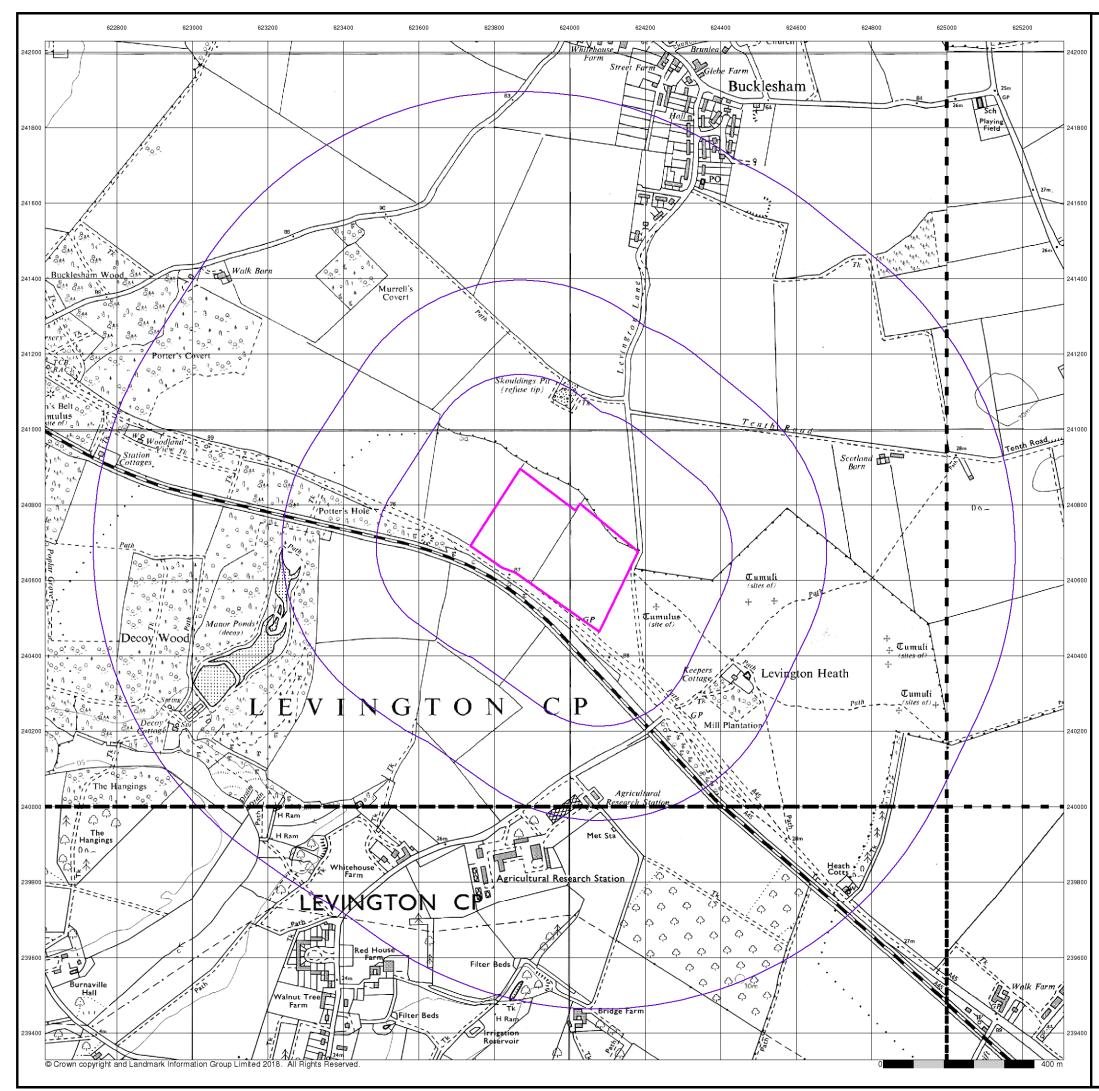
#### Site Details

Site at, Levington, Suffolk



Tel: Fax: Web:






## Ordnance Survey Plan Published 1970 - 1975 Source map scale - 1:10,000

The historical maps shown were reproduced from maps predominantly held at the scale adopted for England, Wales and Scotland in the 1840's. In 1854 the 1:2,500 scale was adopted for mapping urban areas; these maps were used to update the 1:10,560 maps. The published date given therefore is often some years later than the surveyed date. Before 1938, all OS maps were based on the Cassini Projection, with independent surveys of a single county or group of counties, giving rise to significant inaccuracies in outlying areas. In the late 1940's, a Provisional Edition was produced, which updated the 1:10,560 mapping from a number of sources. The maps appear unfinished - with all military camps and other strategic sites removed. These maps were initially overprinted with the National Grid. In 1970, the first 1:10,000 maps were produced until recently, with new editions appearing every 10 years or so for urban areas.

## Map Name(s) and Date(s)

·			_
TM24SW	Т	TM24SE	I
1971 1:10,560	T	1975 1:10,000	I
1.10,000	Т	1.10,000	I
	_		-
– – – – –	1	 TM23NE	-
– – – – – – – – – – – – – – – – – – –	1	TM23NE 1970 1:10,560	- 1 1

### Historical Map - Slice A



#### **Order Details**


Order Number:	176556491_1_1
Customer Ref:	5166065/015
National Grid Reference:	623960, 240680
Slice:	A
Site Area (Ha):	9.43
Search Buffer (m):	1000


#### Site Details

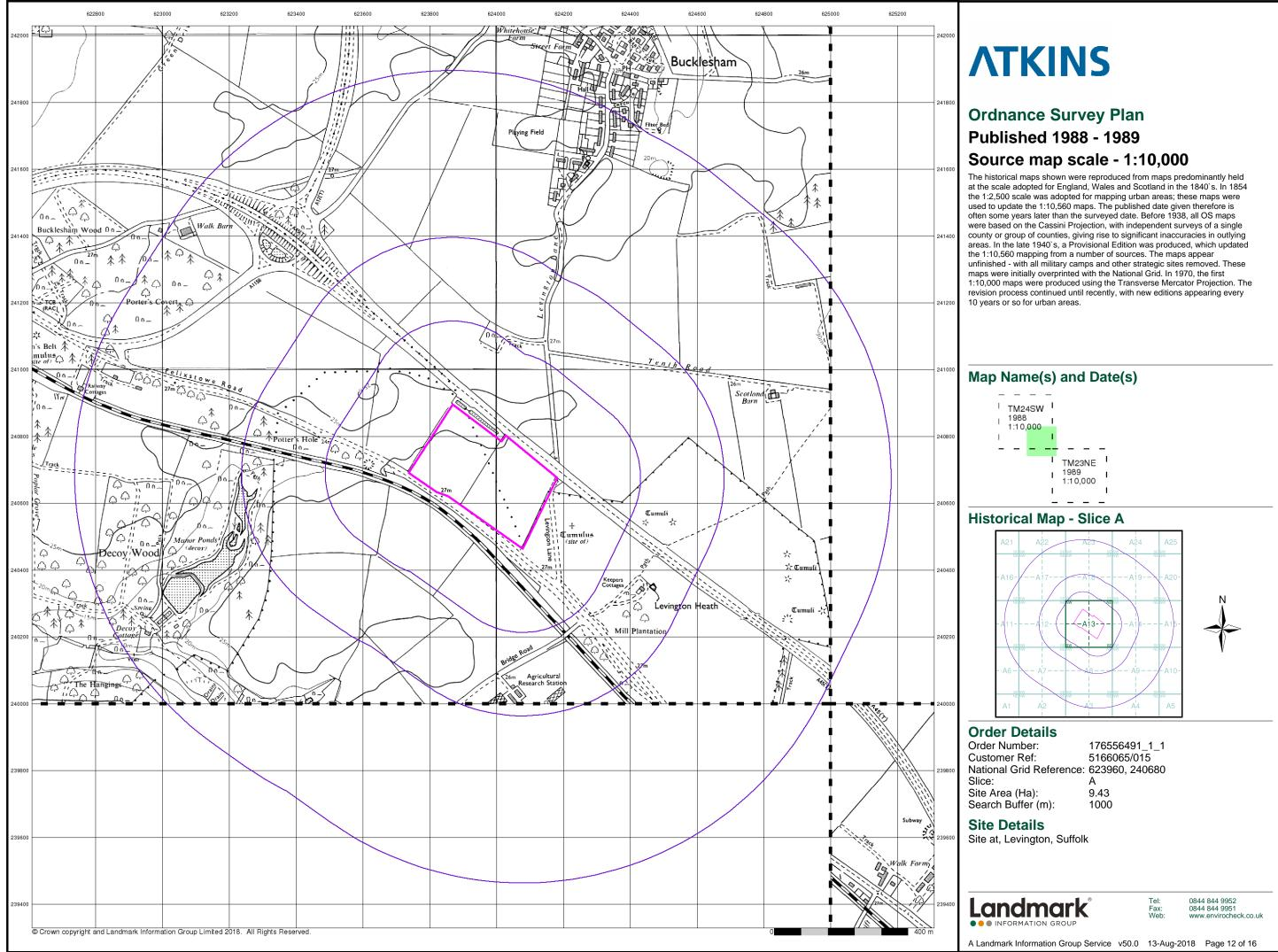
Site at, Levington, Suffolk

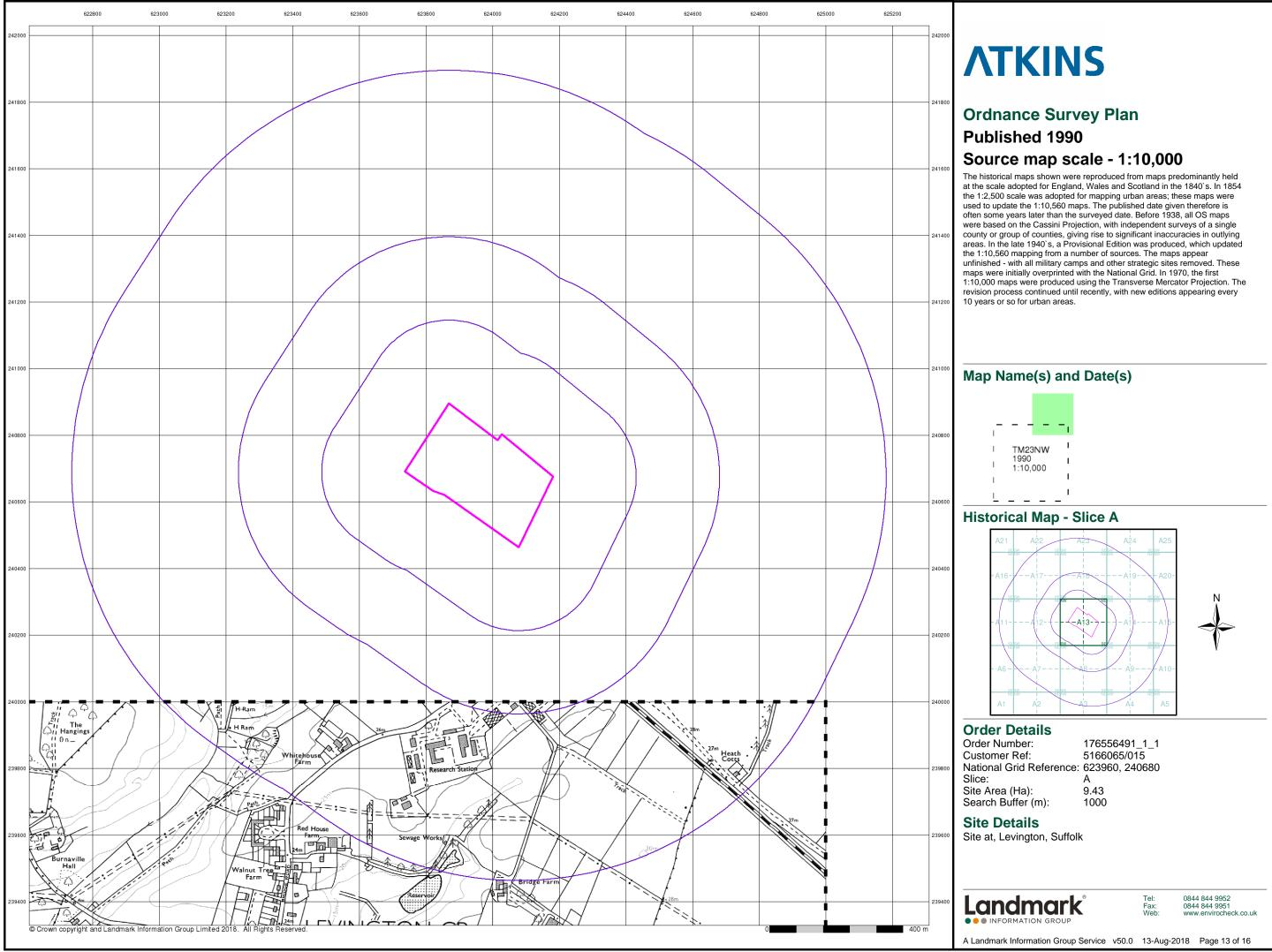


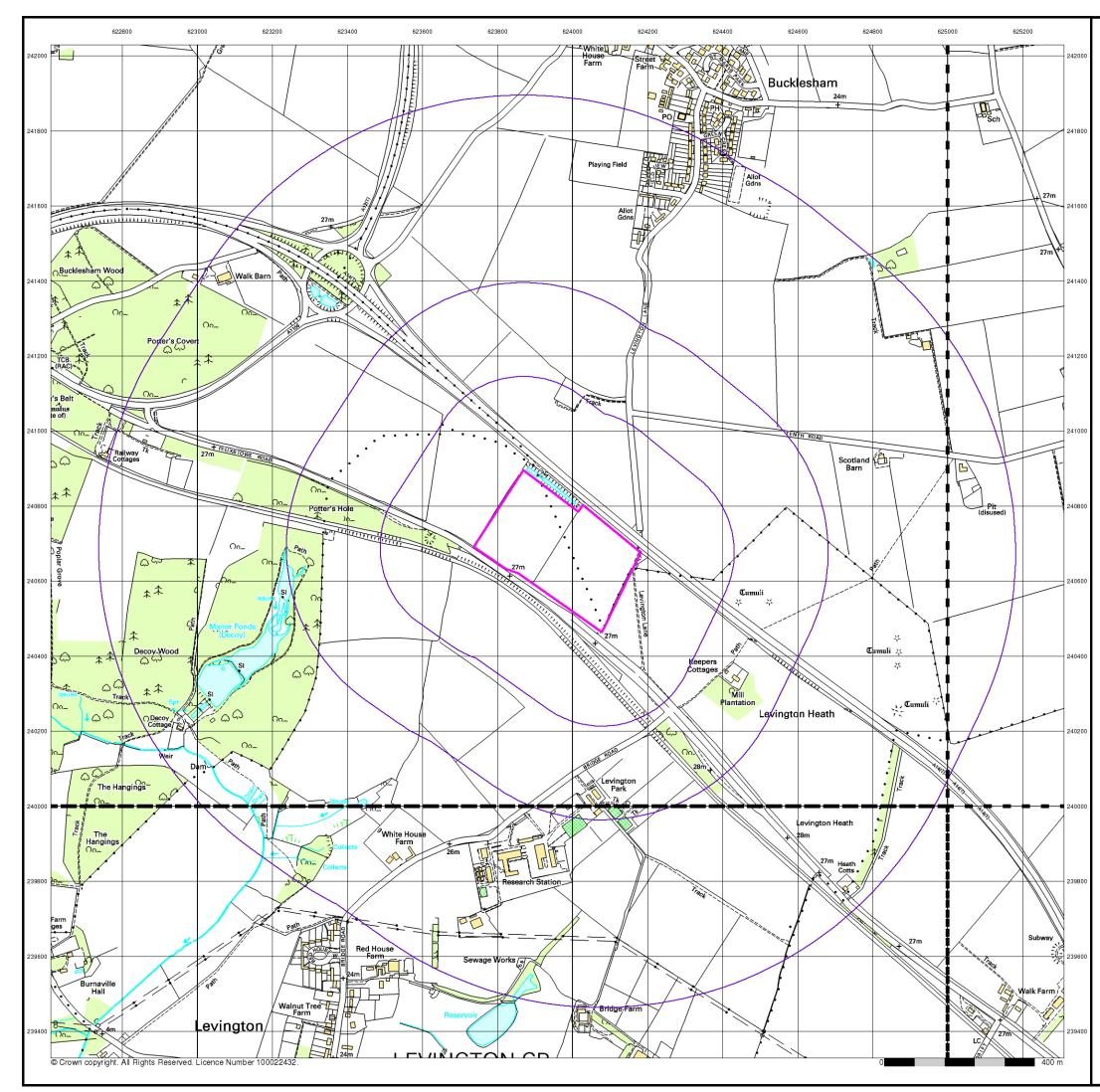
Tel: Fax: Web:











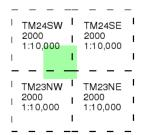
## **10k Raster Mapping**

## Published 2000

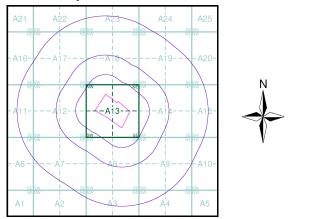
### Source map scale - 1:10,000

The historical maps shown were produced from the Ordnance Survey's 1:10,000 colour raster mapping. These maps are derived from Landplan which replaced the old 1:10,000 maps originally published in 1970. The data is highly detailed showing buildings, fences and field boundaries as well as all roads, tracks and paths. Road names are also included together with the relevant road number and classification. Boundary information depiction includes county, unitary authority, district, civil parish and constituency.

### Map Name(s) and Date(s)



#### **Historical Map - Slice A**



#### **Order Details**

Order Number:	176556491_1_1
Customer Ref:	5166065/015
National Grid Reference:	623960, 240680
Slice:	A
Site Area (Ha):	9.43
Search Buffer (m):	1000

#### Site Details

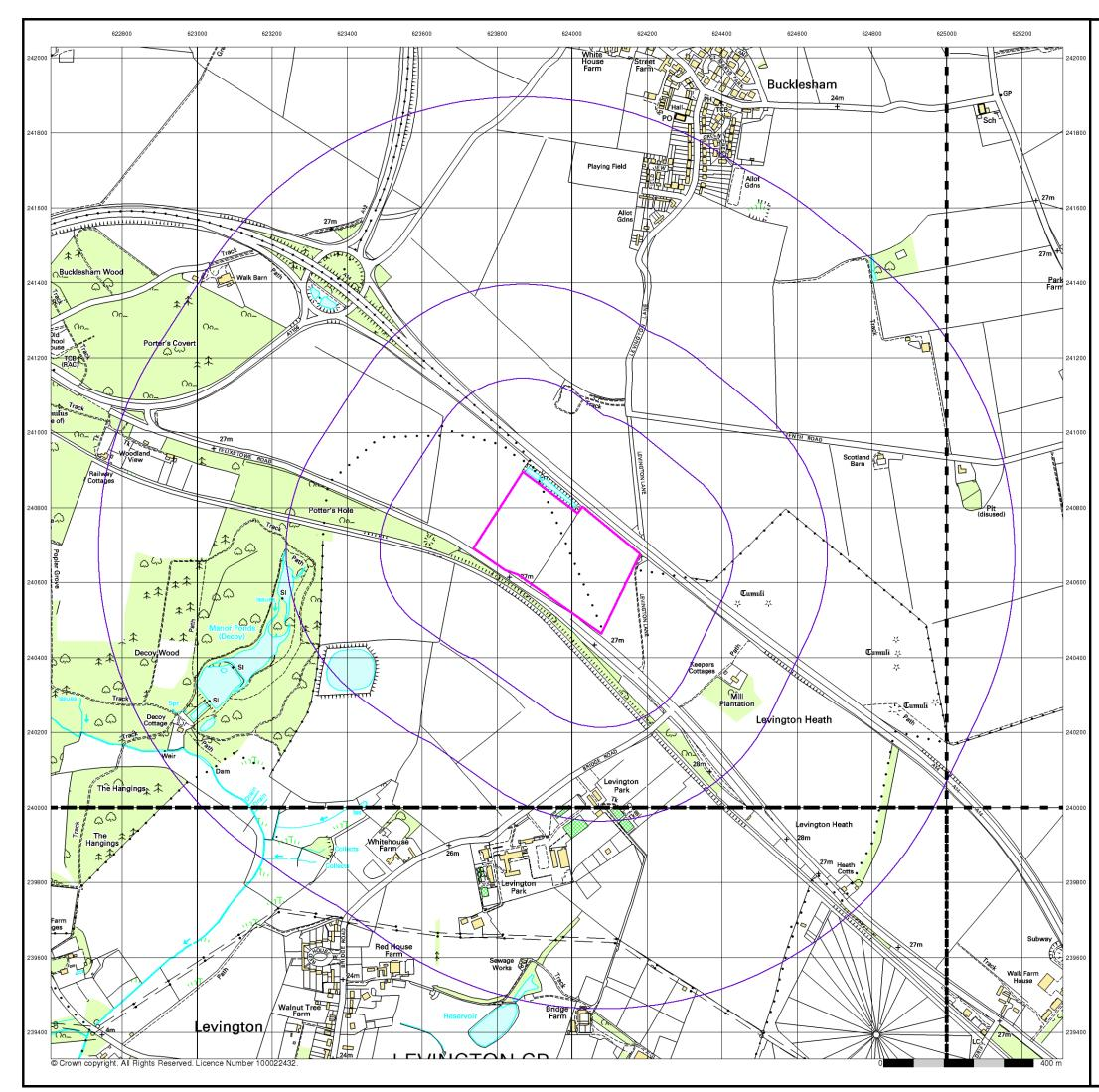
Site at, Levington, Suffolk



0844 844 9952

0844 844 9951 www.envirocheck.co.uk

Tel: Fax: Web:



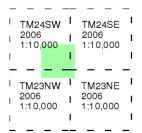
## **10k Raster Mapping**

## Published 2006

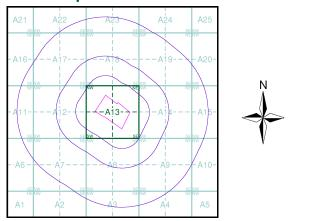
## Source map scale - 1:10,000

The historical maps shown were produced from the Ordnance Survey's 1:10,000 colour raster mapping. These maps are derived from Landplan which replaced the old 1:10,000 maps originally published in 1970. The data is highly detailed showing buildings, fences and field boundaries as well as all roads, tracks and paths. Road names are also included together with the relevant road number and classification. Boundary information depiction includes county, unitary authority, district, civil parish and constituency.

## Map Name(s) and Date(s)



### **Historical Map - Slice A**



### **Order Details**

Order Number:	176556491_1_1
Customer Ref:	5166065/015
National Grid Reference:	623960, 240680
Slice:	A
Site Area (Ha):	9.43
Search Buffer (m):	1000

#### Site Details

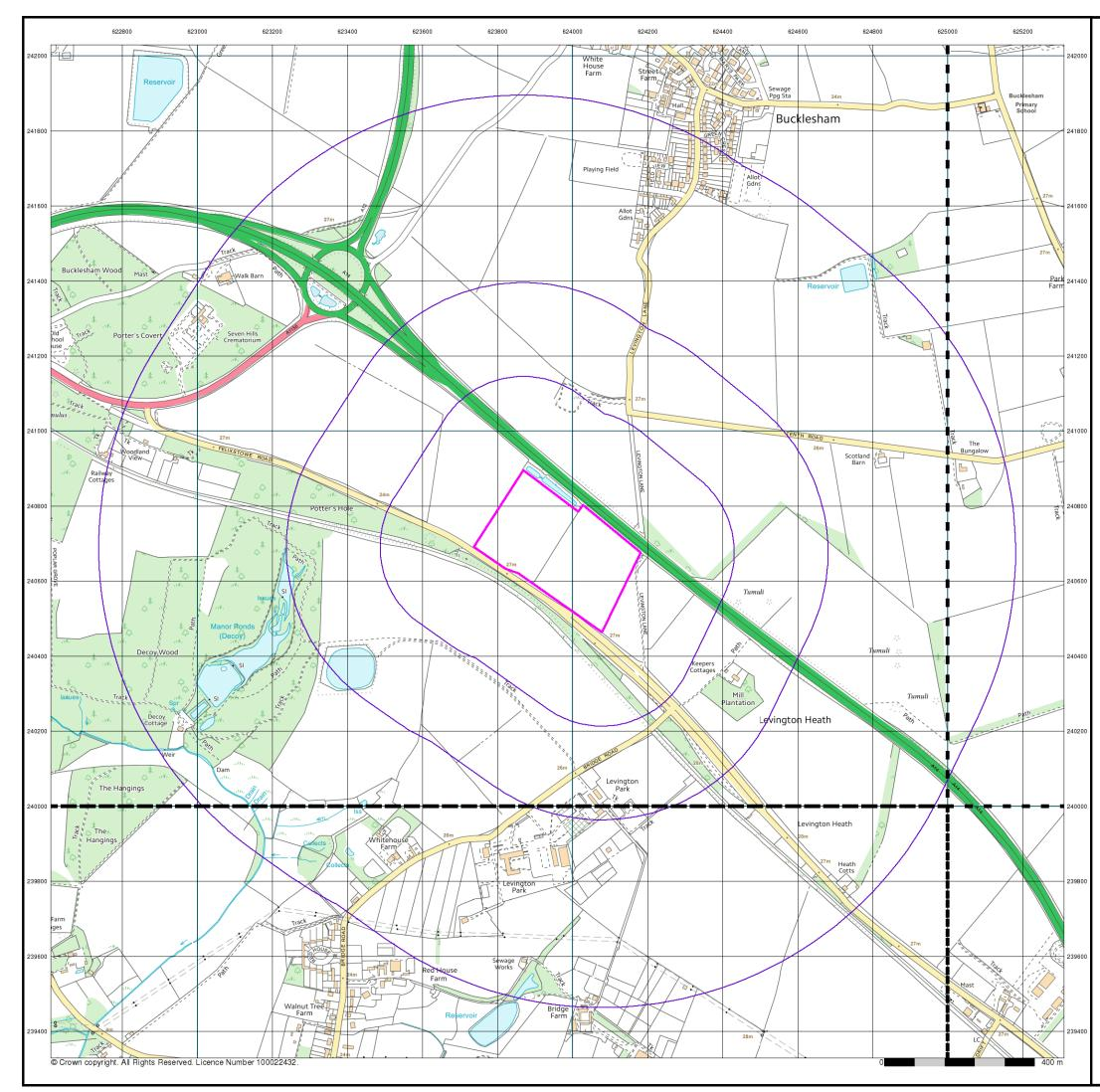
Site at, Levington, Suffolk



0844 844 9952

Tel: Fax: Web:

0844 844 9951 www.envirocheck.co.uk



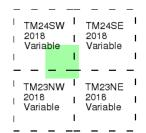
## VectorMap Local

### Published 2018

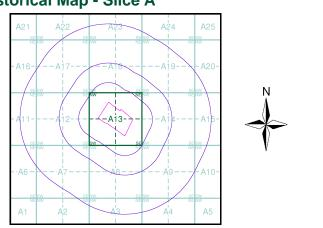
## Source map scale - 1:10,000

VectorMap Local (Raster) is Ordnance Survey's highest detailed 'backdrop' mapping product. These maps are produced from OS's VectorMap Local, a simple vector dataset at a nominal scale of 1:10,000, covering the whole of Great Britain, that has been designed for creating graphical mapping. OS VectorMap Local is derived from large-scale information surveyed at 1:1250 scale (covering major towns and cities),1:2500 scale (smaller towns, villages and developed rural areas), and 1:10 000 scale (mountain, moorland and river estuary areas).

## Map Name(s) and Date(s)



#### Historical Map - Slice A



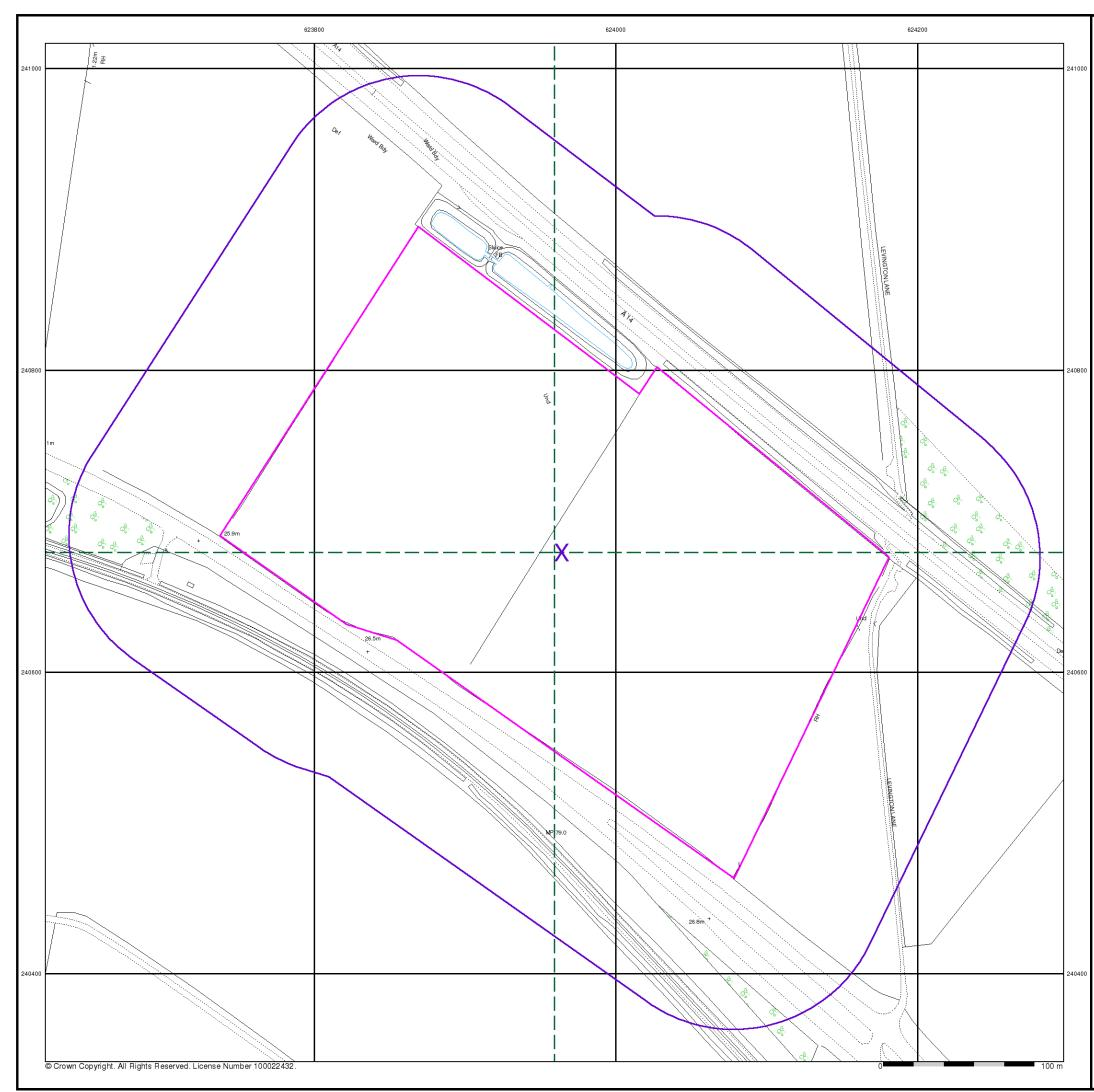
#### **Order Details**

Order Number:	176556491_1_1
Customer Ref:	5166065/015
National Grid Reference:	623960, 240680
Slice:	A
Site Area (Ha):	9.43
Search Buffer (m):	1000

#### Site Details

Site at, Levington, Suffolk

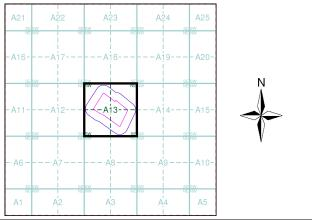




#### General



## Site Sensitivity Map - Segment A13



#### **Order Details**

Order Number:	176556491_1_1
Customer Ref:	5166065/015
National Grid Reference:	623960, 240680
Slice:	A
Site Area (Ha):	9.43
Plot Buffer (m):	100

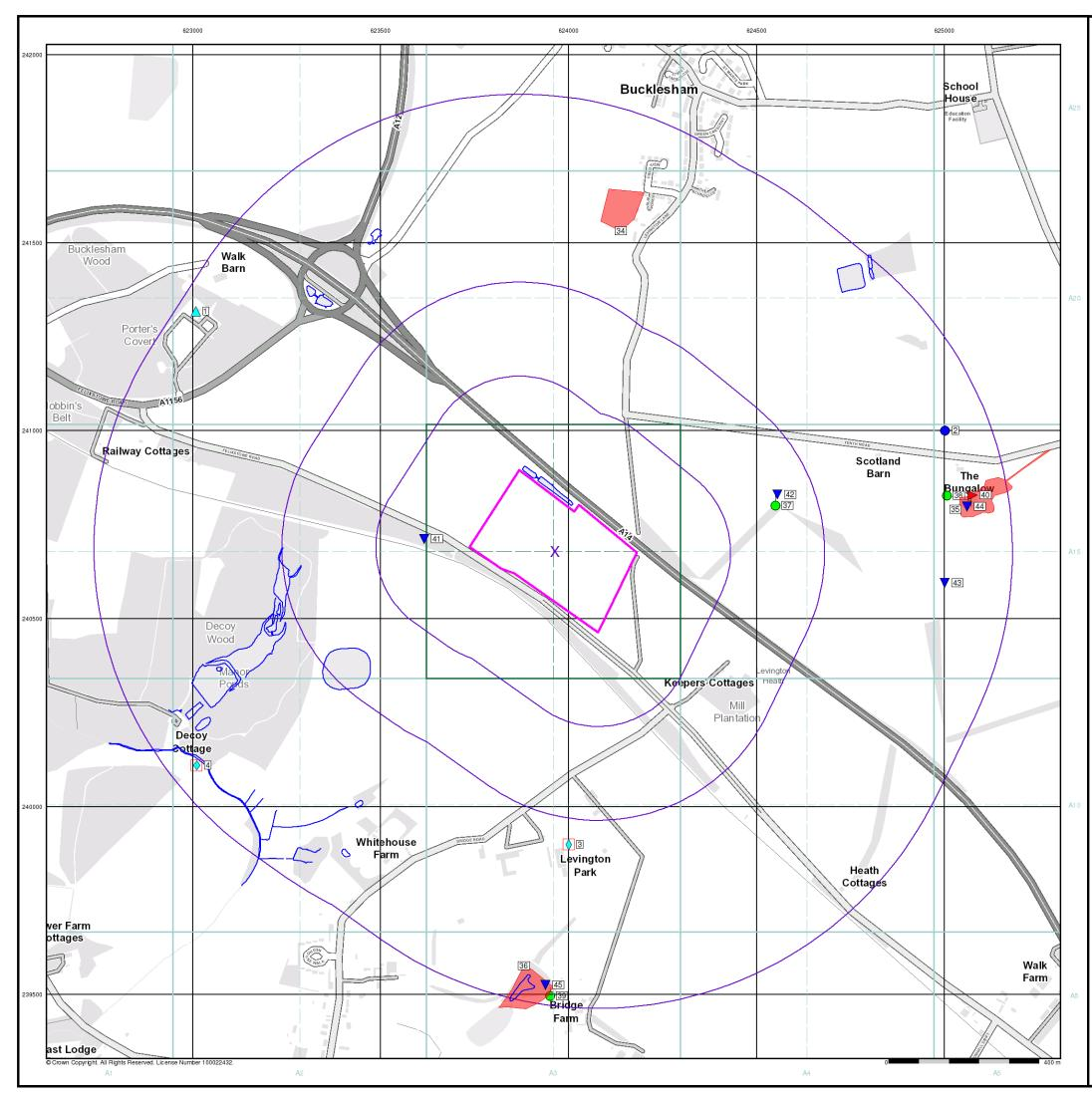
#### Site Details

Site at, Levington, Suffolk



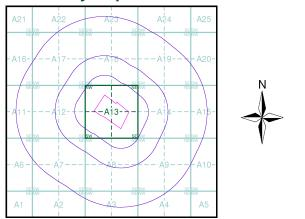
Tel: Fax: Web: 0844 844 9952 0844 844 9951 www.envirocheck.co.uk

A Landmark Information Group Service v50.0 13-Aug-2018 Page 1 of 1





### Site Sensitivity Map - Slice A



#### **Order Details**

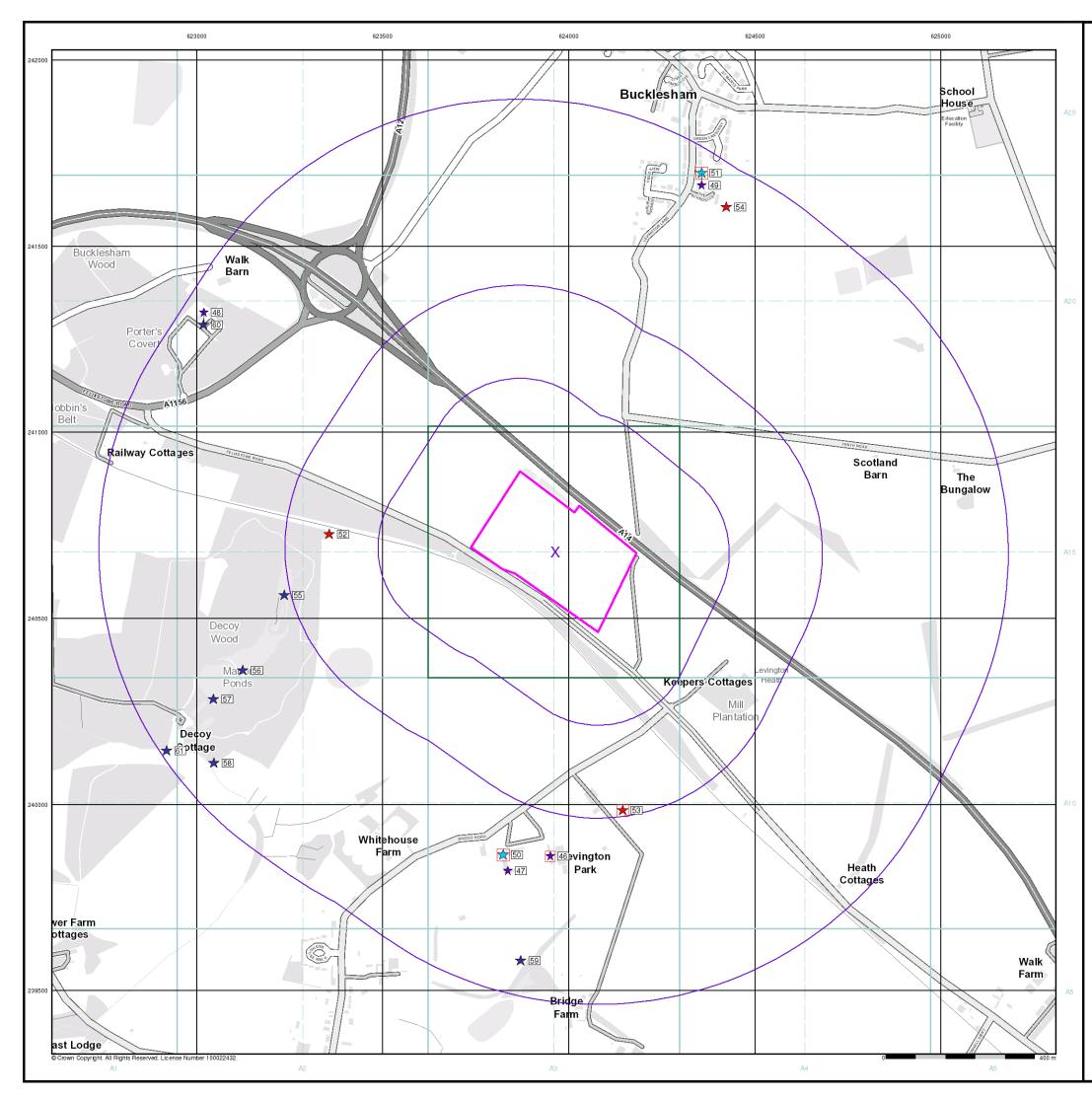
<b>U</b> · · <b>U</b>	
Order Number:	176556491_1_1
Customer Ref:	5166065/015
National Grid Reference:	623960, 240680
Slice:	A
Site Area (Ha):	9.43
Search Buffer (m):	1000

#### Site Details

Site at, Levington, Suffolk

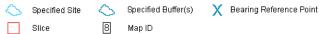


Tel: Fax: Web:



### **Industrial Land Use Map**

#### General



8 Map ID

#### Industrial Land Use

- ★ Contemporary Trade Directory Entry
- 🛧 Fuel Station Entry
- 📉 Gas Pipeline
- 🔆 Points of Interest Commercial Services
- 🖕 Points of Interest Education and Health
- ★ Points of Interest Manufacturing and Production
- 🚖 Points of Interest Public Infrastructure
- 🜟 Points of Interest Recreational and Environmental
- 🛰 Underground Electrical Cables



-A13--



#### **Order Details**

Order Number: 176556491\_1\_1 Customer Ref: 5166065/015 National Grid Reference: 623960, 240680 Slice: А Site Area (Ha): Search Buffer (m): 9.43 1000

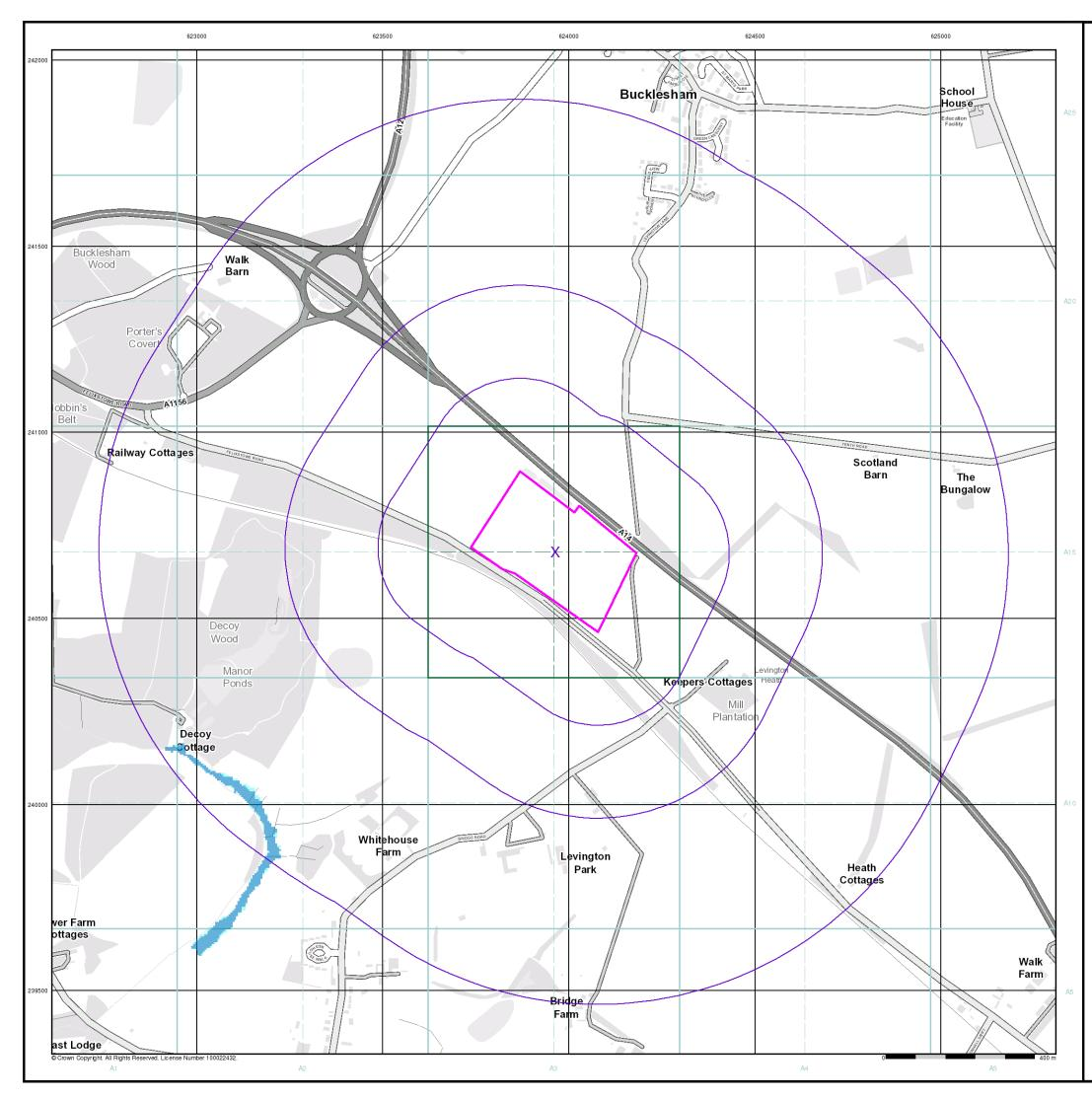
#### Site Details

Site at, Levington, Suffolk



0844 844 9952 0844 844 9951 www.envirocheck.co.uk

A Landmark Information Group Service v50.0 13-Aug-2018 Page 2 of 6





#### General

🔼 Specified Site C Specified Buffer(s)

X Bearing Reference Point

#### Agency and Hydrological (Flood)

Extreme Flooding from Rivers or Sea without Defences (Zone 2)

Flooding from Rivers or Sea without Defences (Zone 3)

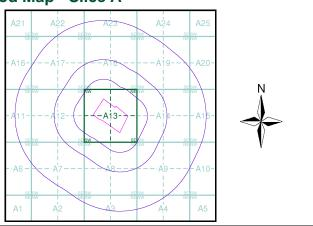
Area Benefiting from Flood Defence



Flood Water Storage Areas

--- Flood Defence

### Flood Map - Slice A



#### **Order Details**

 
 Order Number:
 176556491\_1\_1

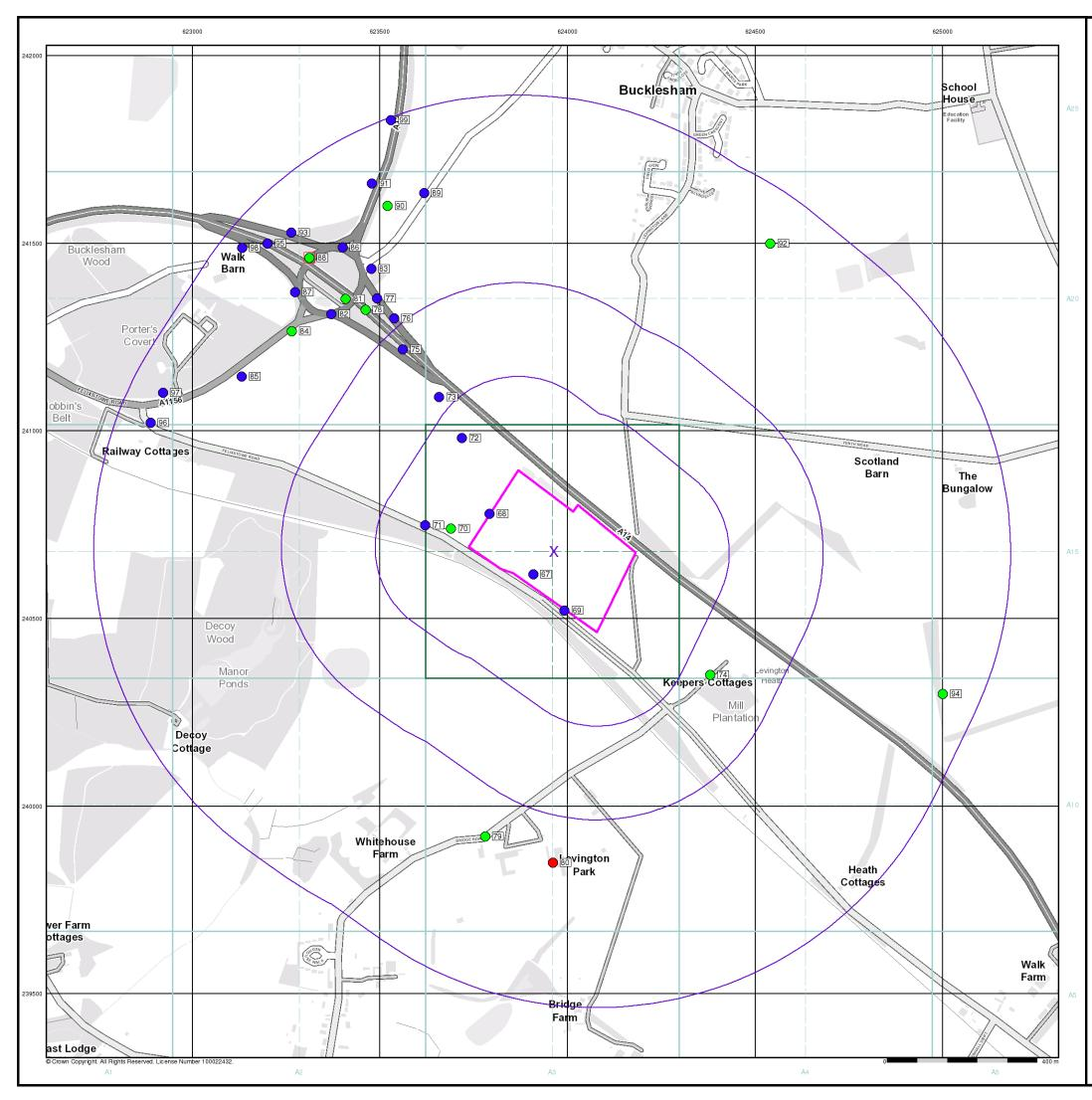
 Customer Ref:
 5166065/015

 National Grid Reference:
 623960, 240680
 Slice: А Site Area (Ha): Search Buffer (m): 9.43 1000

#### Site Details

Site at, Levington, Suffolk







#### General

Specified Site
 Specified Buffer(s)
 Bearing Reference Point
 Map ID
 Several of Type at Location

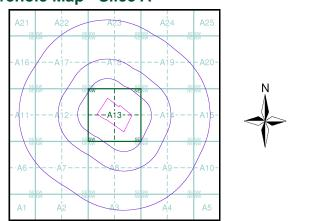
#### Agency and Hydrological (Boreholes)

- 😑 BGS Borehole Depth 0 10m
- BGS Borehole Depth 10 30m
- 🔴 BGS Borehole Depth 30m +
- Confidential
- ⊖ Other

For Borehole information please refer to the Borehole .csv file which accompanied this slice.

A copy of the BGS Borehole Ordering Form is available to download from the Support section of www.envirocheck.co.uk.

#### **Borehole Map - Slice A**



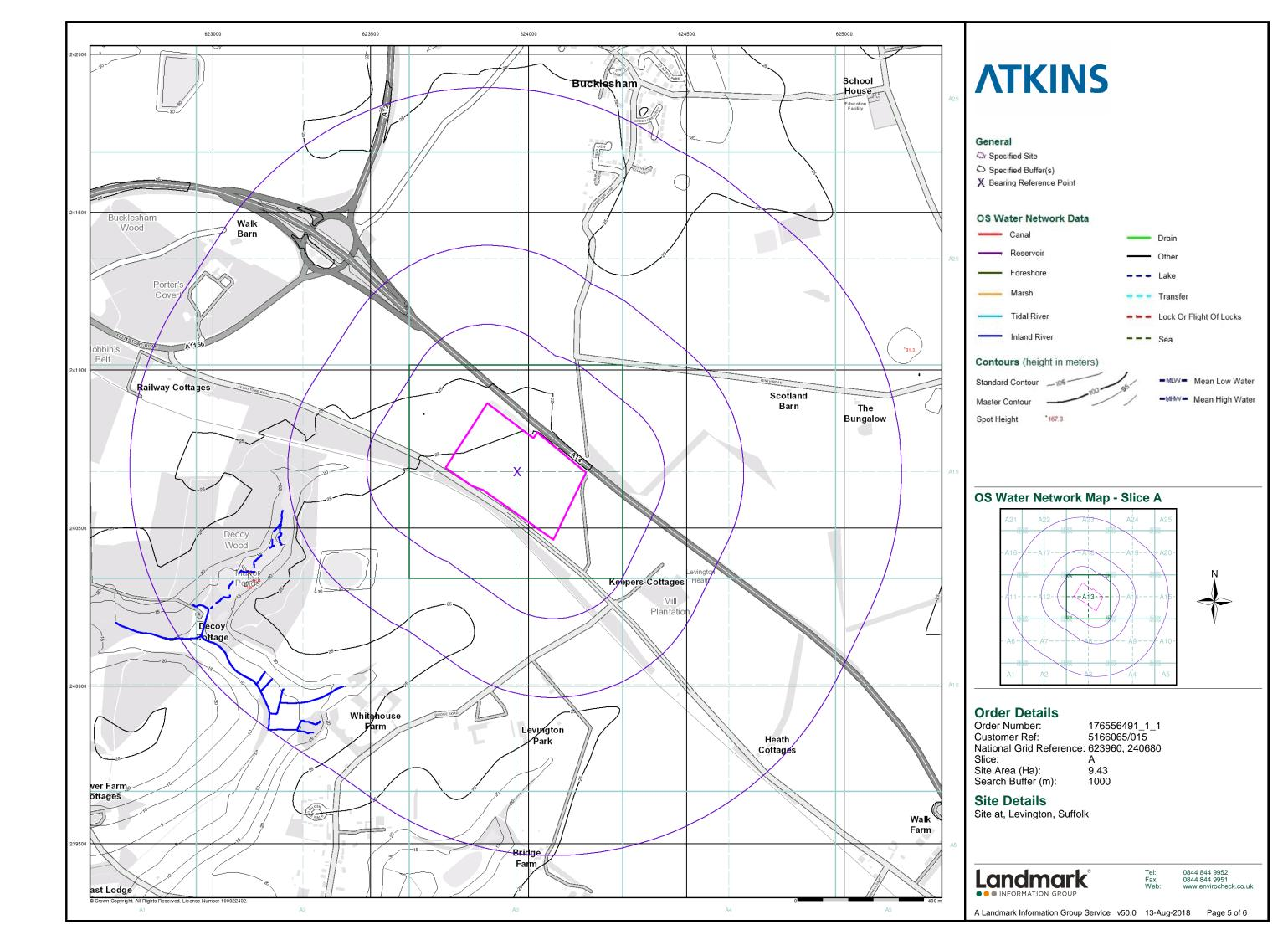
#### **Order Details**

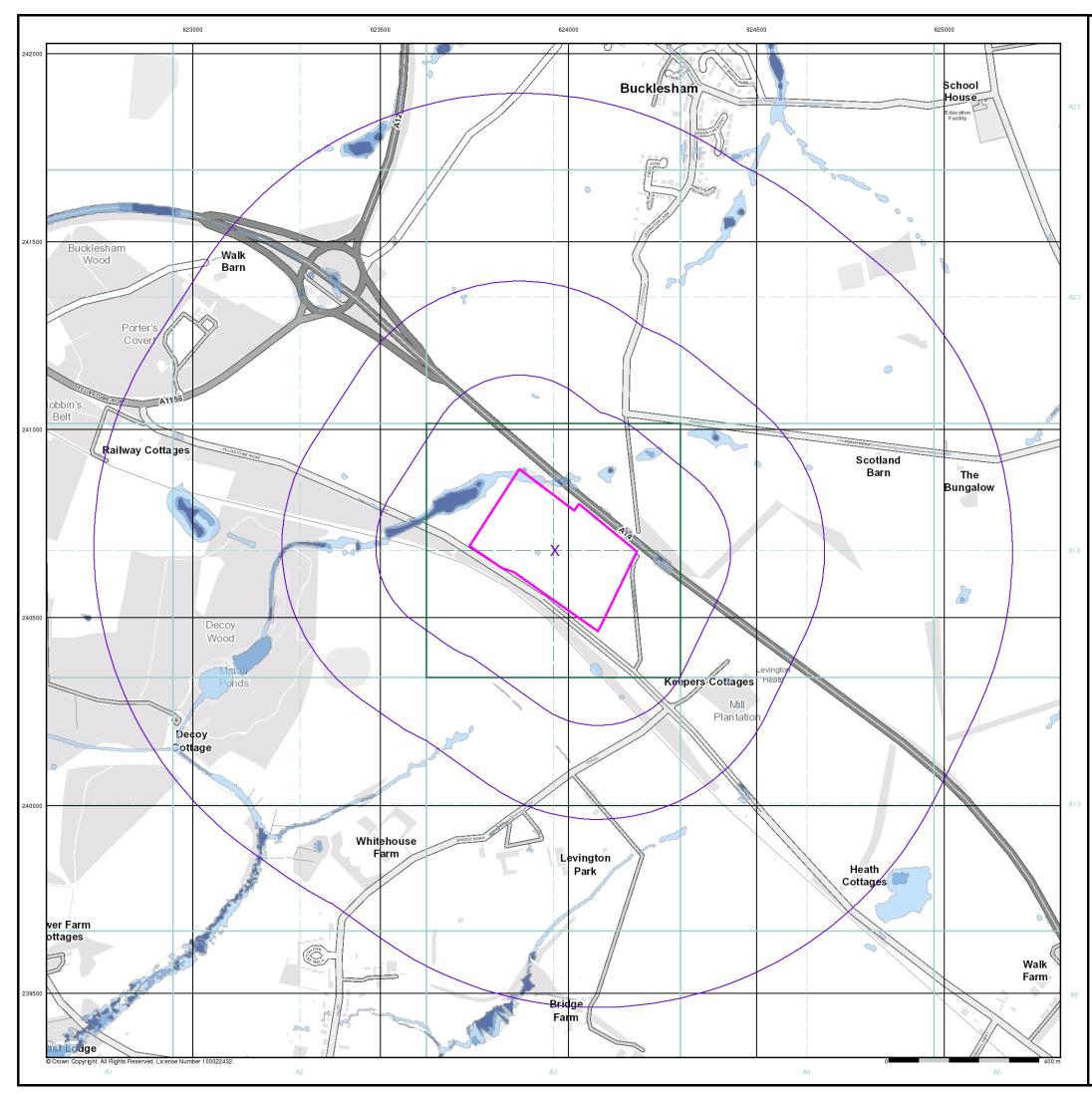
176556491_1_1
5166065/015
623960, 240680
Α
9.43
1000

#### Site Details

Site at, Levington, Suffolk







#### General

- 🔼 Specified Site Specified Buffer(s)
- X Bearing Reference Point

#### **Risk of Flooding from Surface Water**



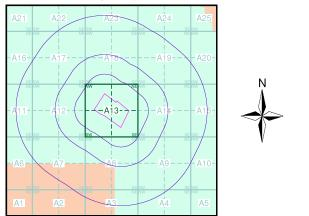
Low - 1000 Year Return

## Suitability See the suitability map below

National to county
County to town
Town to street
Street to parcels of land

Property

### EA/NRW Suitability Map - Slice A



#### **Order Details**

Order Number:	176556491_1_1
Customer Ref:	5166065/015
National Grid Reference:	623960, 240680
Slice:	A
Site Area (Ha):	9.43
Search Buffer (m):	1000

#### Site Details

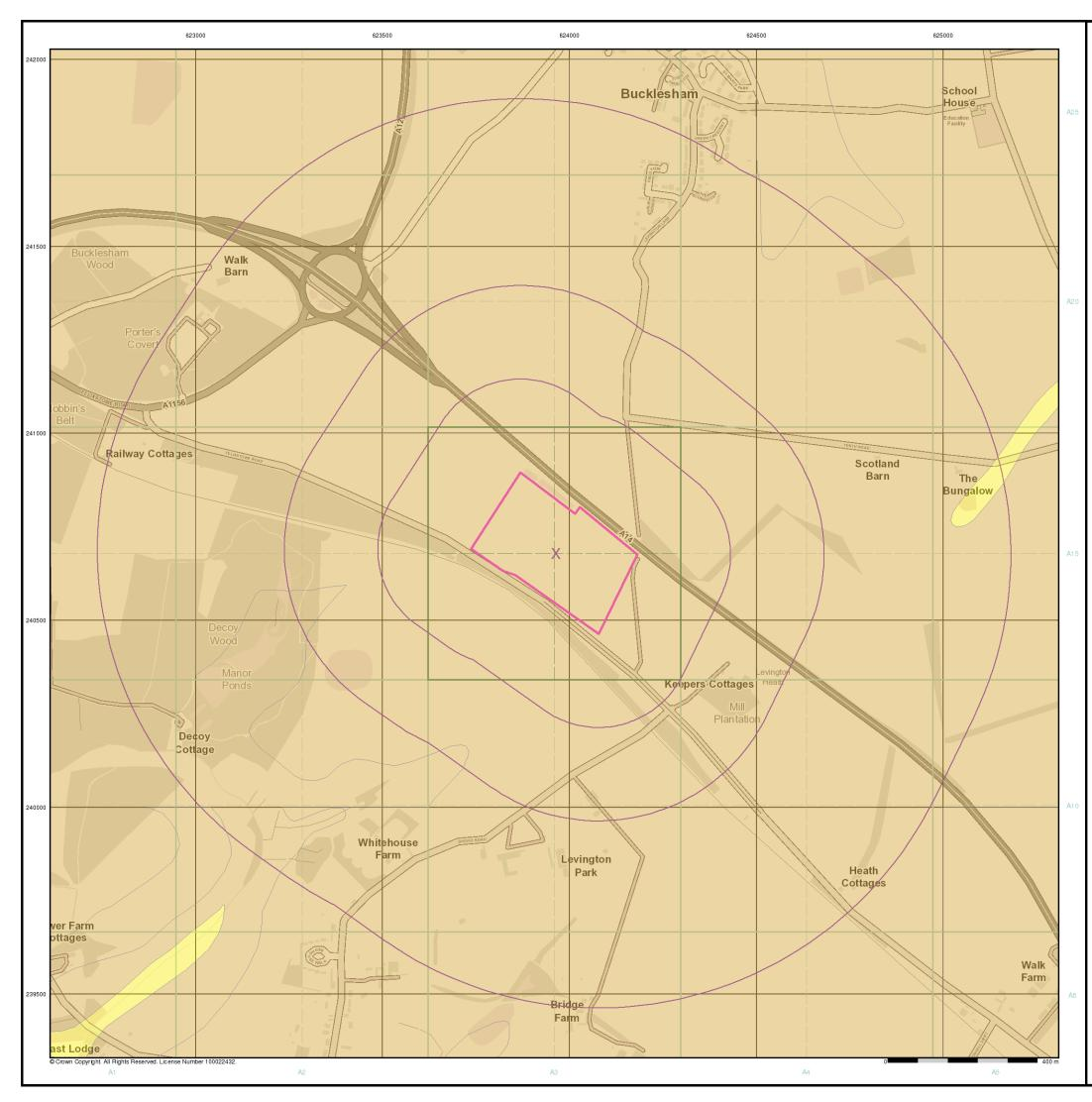
Site at, Levington, Suffolk



Tel: Fax: Web:

0844 844 9952 0844 844 9951 www.envirocheck.co.uk

A Landmark Information Group Service v50.0 13-Aug-2018 Page 6 of 6



#### General


🔼 Specified Site

Specified Buffer(s)


X Bearing Reference Point

#### **Estimated Soil Chemistry Arsenic**

#### Arsenic Concentrations mg/kg







#### Site Details

Site at, Levington, Suffolk



Tel: Fax: Web:



#### General

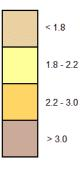
🔼 Specified Site


Specified Buffer(s)

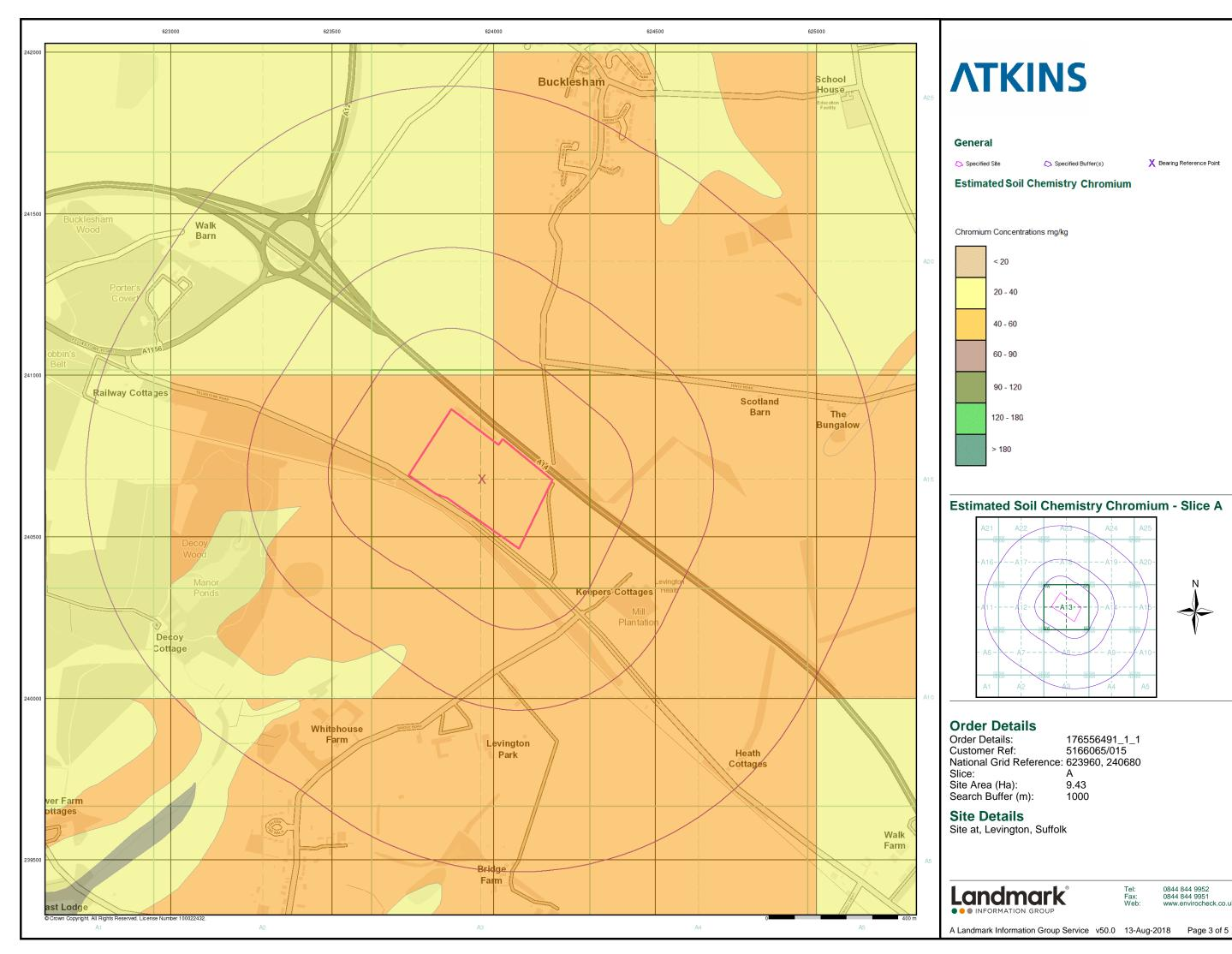
X Bearing Reference Point

#### Estimated Soil Chemistry Cadmium

Cadmium Concentrations mg/kg







#### General

🔼 Specified Site

C Specified Buffer(s)

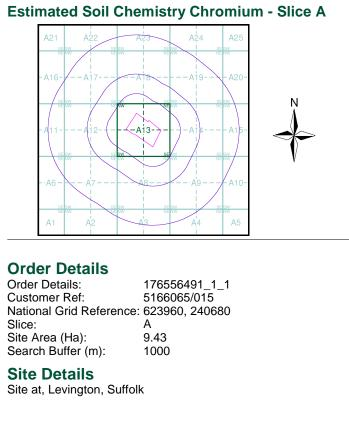
X Bearing Reference Point

#### **Estimated Soil Chemistry Chromium**

Chromium Concentrations mg/kg

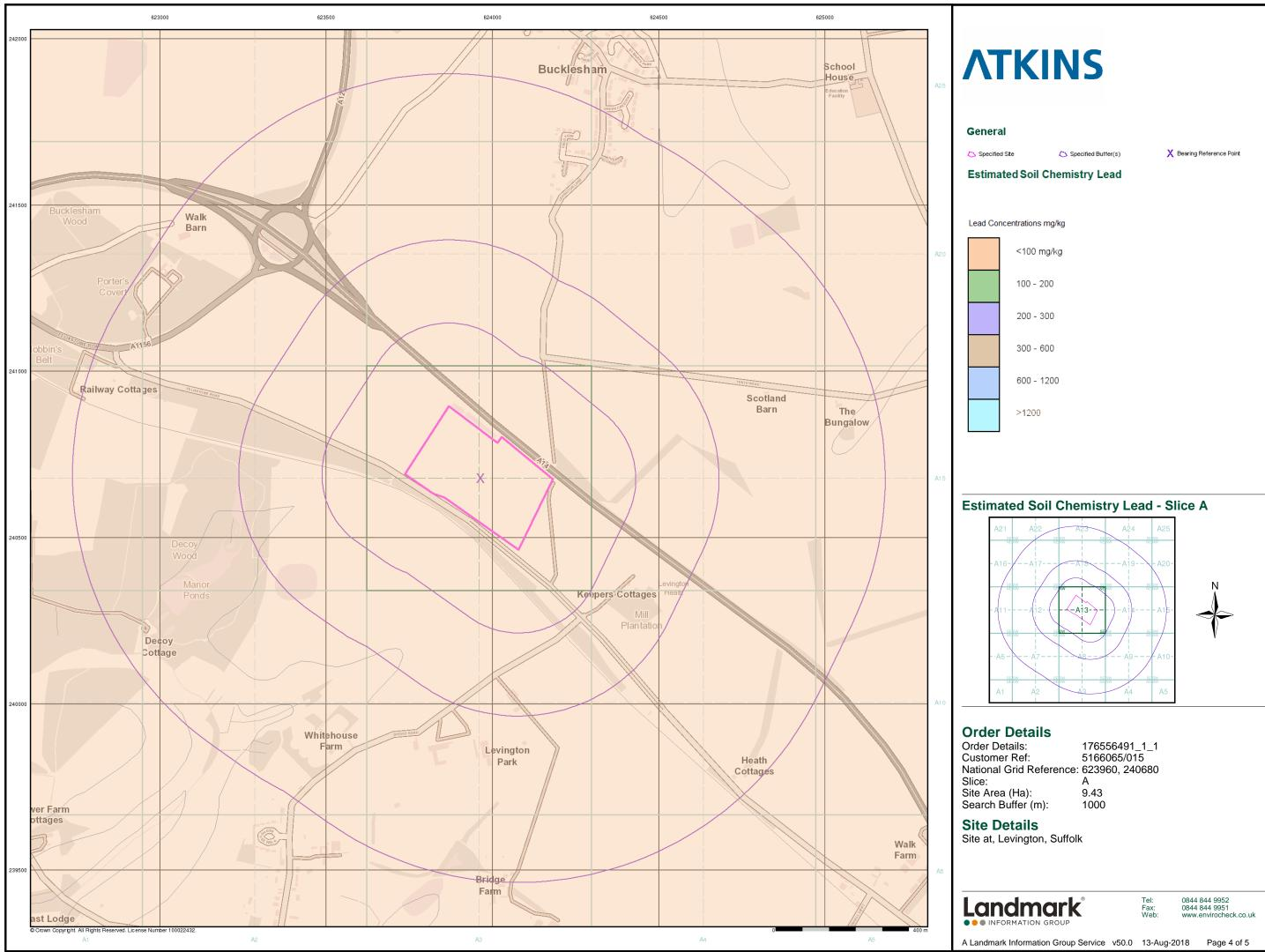






Tel: Fax: Web:













#### General


🔼 Specified Site

Specified Buffer(s)

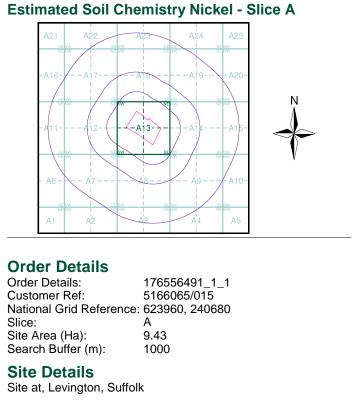
X Bearing Reference Point

#### Estimated Soil Chemistry Nickel

#### Nickel Concentrations mg/kg



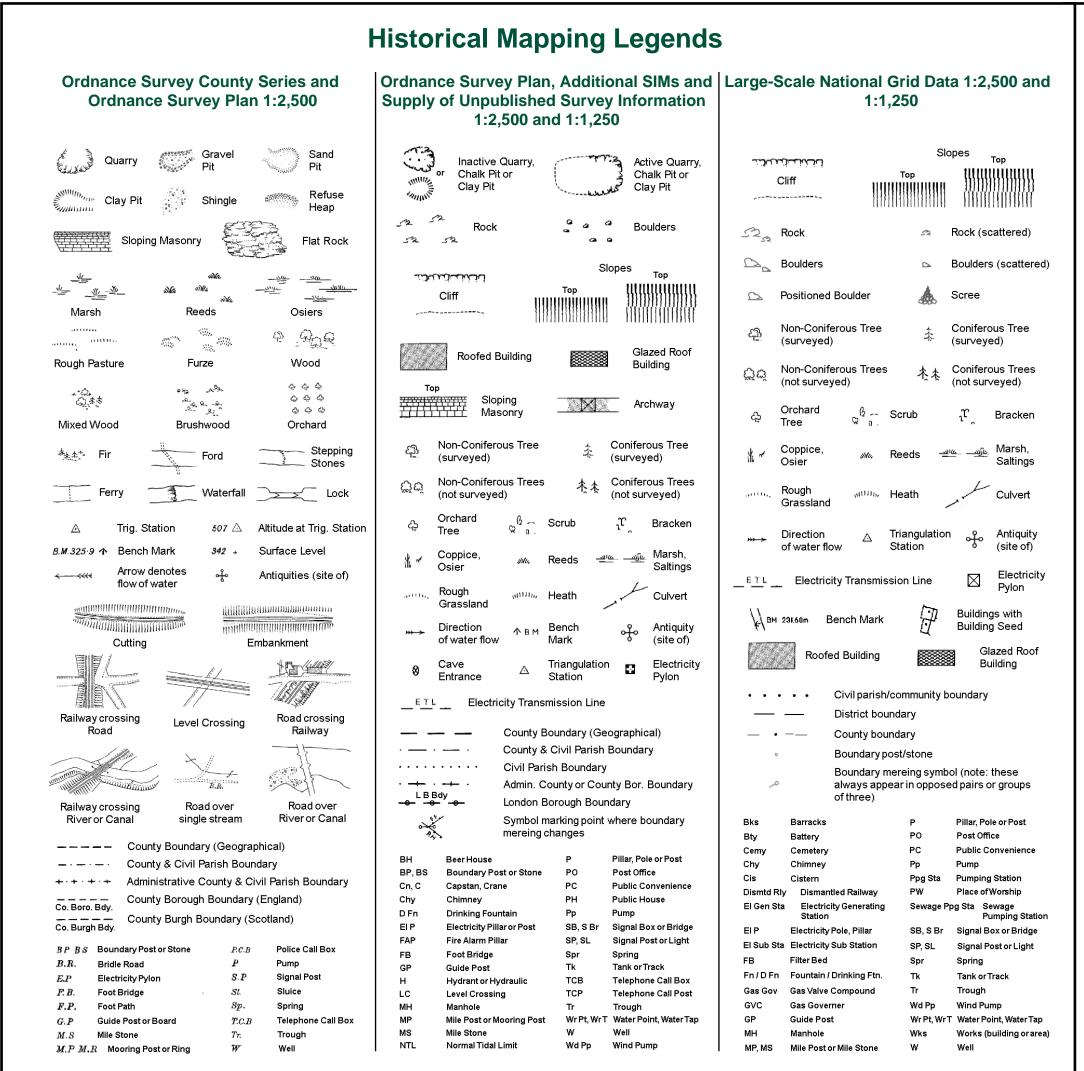






Tel: Fax: Web: 0844 844 9952 0844 844 9951 www.envirocheck.co.uk

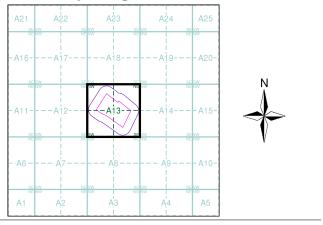
A Landmark Information Group Service v50.0 13-Aug-2018 Page 5 of 5



## Historical Mapping & Photography included:

Mapping Type	Scale	Date	Pg
Suffolk	1:2,500	1881	2
Suffolk	1:2,500	1904	3
Suffolk	1:2,500	1926	4
Ordnance Survey Plan	1:2,500	1966 - 1968	5
Ordnance Survey Plan	1:2,500	1984 - 1986	6
Additional SIMs	1:2,500	1984 - 1985	7
Additional SIMs	1:2,500	1990	8
Large-Scale National Grid Data	1:2,500	1994	9
Historical Aerial Photography	1:2,500	1999	10

### Historical Map - Segment A13



#### **Order Details**

Order Number:	176556491_1_1
Customer Ref:	5166065/015
National Grid Reference:	623960, 240680
Slice:	A
Site Area (Ha):	9.43
Search Buffer (m):	100

#### **Site Details**

Site at, Levington, Suffolk

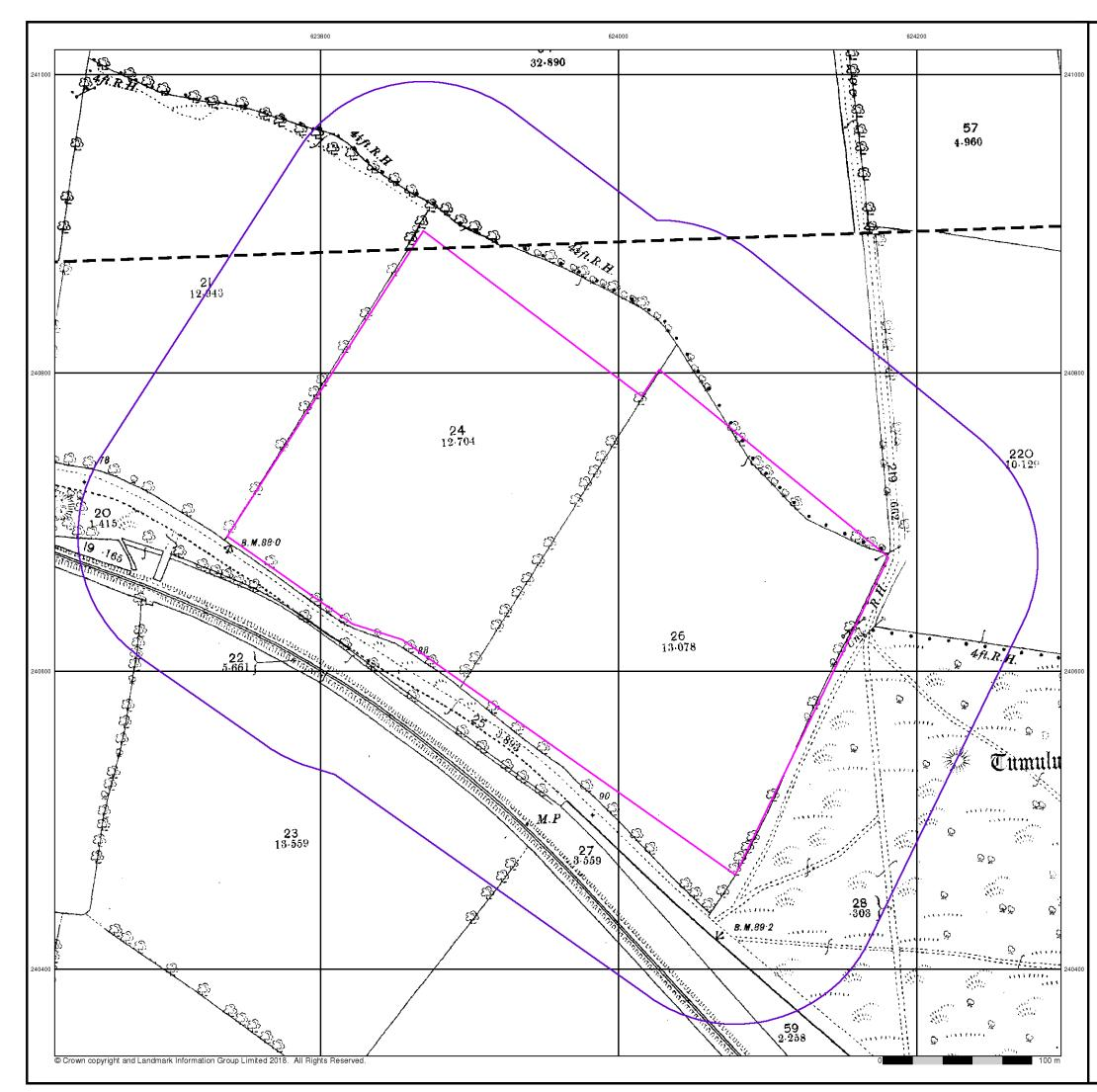


0844 844 9952 0844 844 9951 www.envirocheck.co.uk

Tel

Fax: Web

A Landmark Information Group Service v50.0 13-Aug-2018 Page 1 of 10




## Suffolk Published 1881

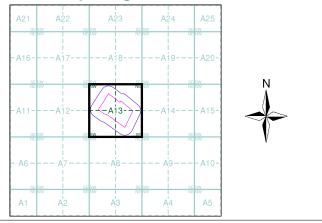
#### Source map scale - 1:2,500 The historical maps shown were reproduced from maps predo

The historical maps shown were reproduced from maps predominantly held at the scale adopted for England, Wales and Scotland in the 1840's. In 1854 the 1:2,500 scale was adopted for mapping urban areas and by 1896 it covered the whole of what were considered to be the cultivated parts of Great Britain. The published date given below is often some years later than the surveyed date. Before 1938, all OS maps were based on the Cassini Projection, with independent surveys of a single county or group of counties, giving rise to significant inaccuracies in outlying areas.

### Map Name(s) and Date(s)



#### **Historical Map - Segment A13**



#### **Order Details**

Order Number:	176556491_1_1
Customer Ref:	5166065/015
National Grid Reference:	623960, 240680
Slice:	A
Site Area (Ha):	9.43
Search Buffer (m):	100

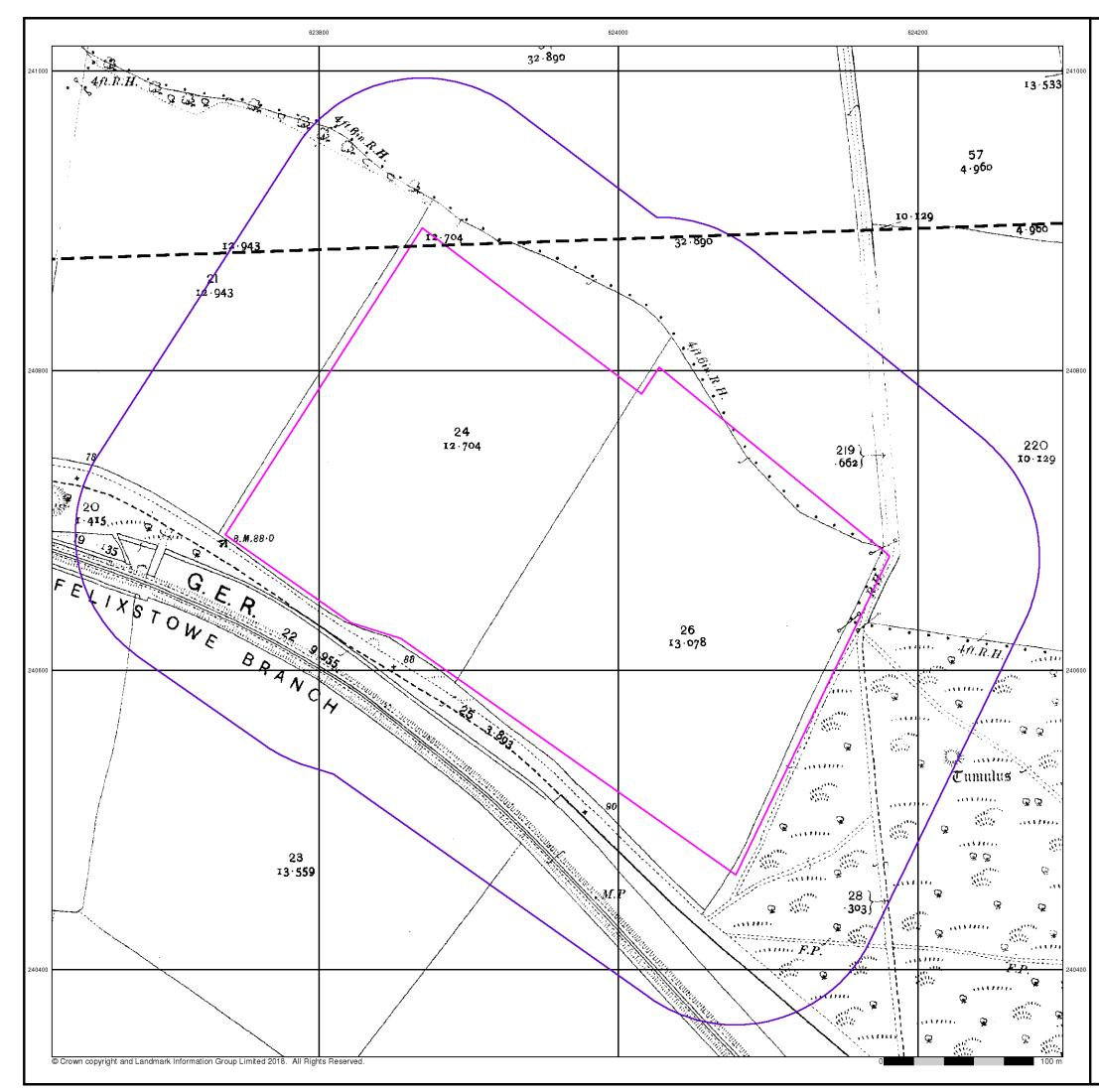
#### **Site Details**

Site at, Levington, Suffolk



0844 844 9952 0844 844 9951 www.envirocheck.co.uk

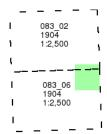
Tel: Fax: Web:



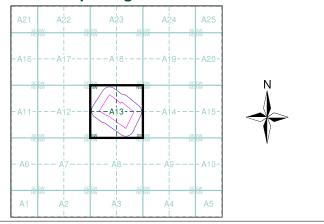
### Suffolk Published 1904 Source map scale - 1:2,500

The historical maps shown were reproduced from maps predominantly held at the scale adopted for England, Wales and Scotland in the 1840's. In 1854 the 1:2,500 scale was adopted for mapping urban areas and by 1896 it covered the whole of what were considered to be the cultivated parts of Great Britain. The published date given below is often some years later than the surveyed date. Before 1938, all OS maps were based on the Cassini Projection, with independent surveys of a single county or group of counties, giving rise to significant inaccuracies in outlying areas.

#### Map Name(s) and Date(s)



#### **Historical Map - Segment A13**



#### **Order Details**

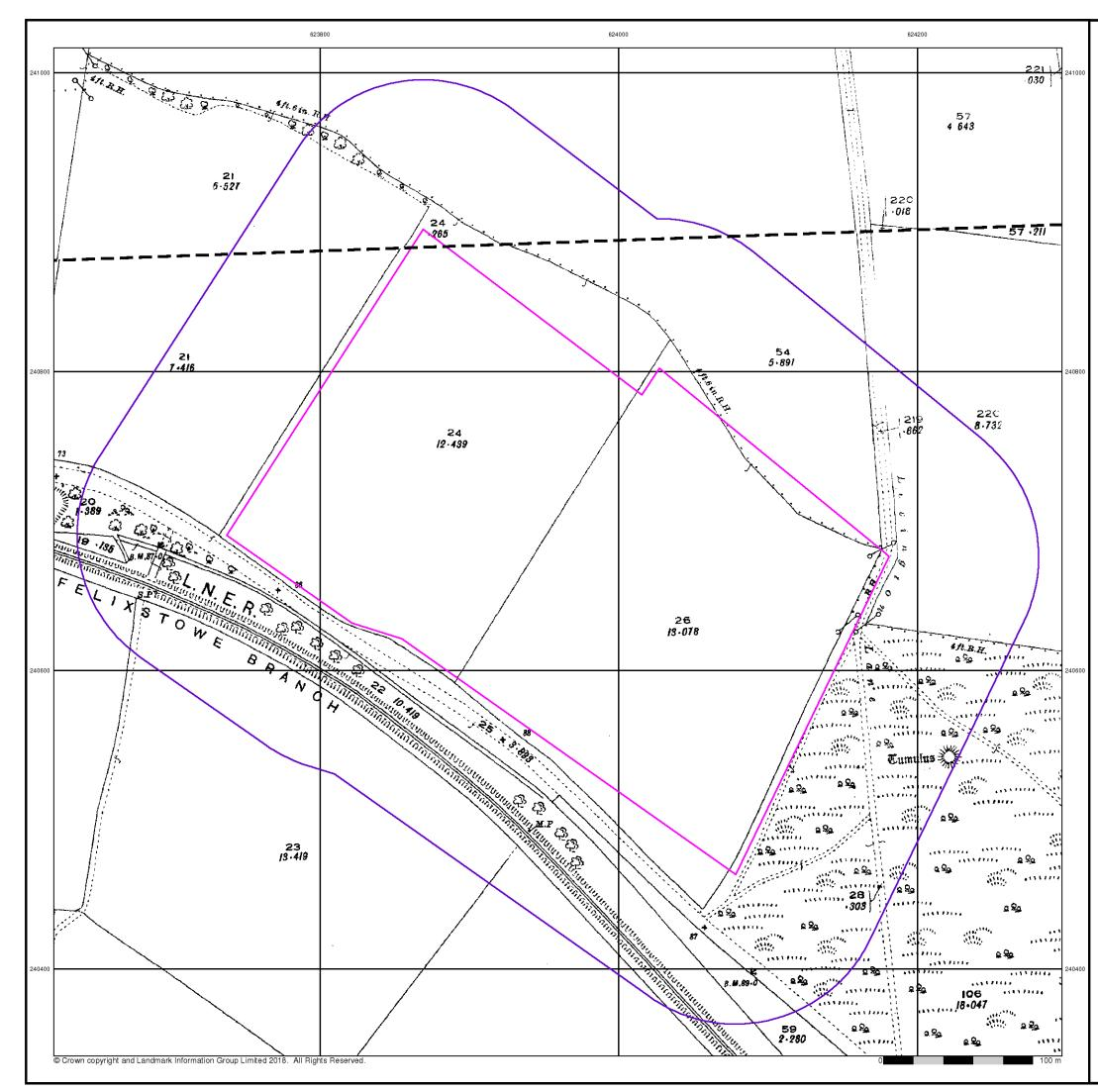
Order Number:	176556491_1_1			
Customer Ref:	5166065/015			
National Grid Reference:	623960, 240680			
Slice:	A			
Site Area (Ha):	9.43			
Search Buffer (m):	100			

#### **Site Details**

Site at, Levington, Suffolk




0844 844 9952 0844 844 9951 www.envirocheck.co.uk




### Suffolk Published 1926 Source map scale - 1:2,500

The historical maps shown were reproduced from maps predominantly held at the scale adopted for England, Wales and Scotland in the 1840's. In 1854 the 1:2,500 scale was adopted for mapping urban areas and by 1896 it covered the whole of what were considered to be the cultivated parts of Great Britain. The published date given below is often some years later than the surveyed date. Before 1938, all OS maps were based on the Cassini Projection, with independent surveys of a single county or group of counties, giving rise to significant inaccuracies in outlying areas.

#### Map Name(s) and Date(s)



#### **Historical Map - Segment A13**



#### **Order Details**

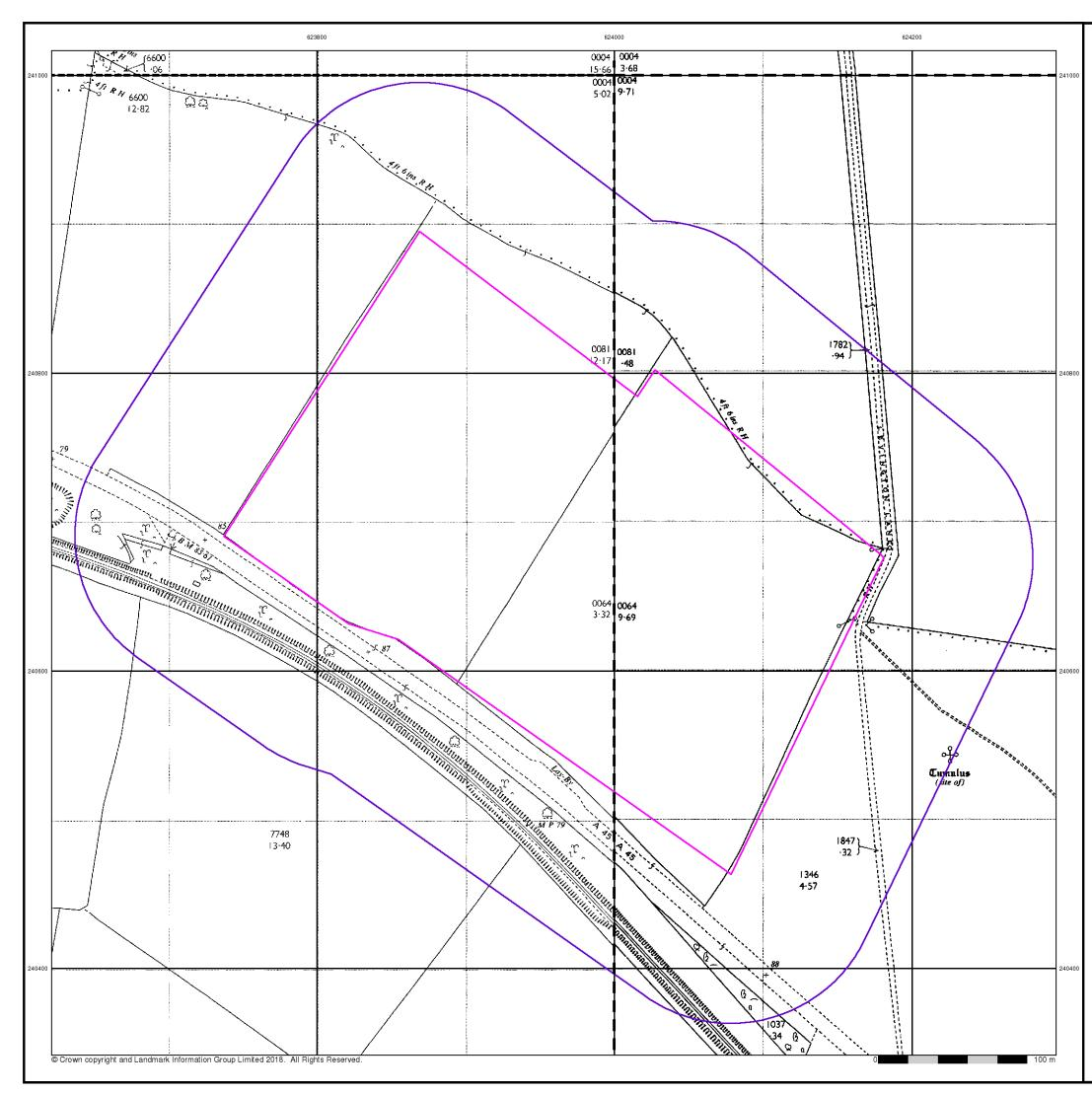
Order Number:	176556491_1_1
Customer Ref:	5166065/015
National Grid Reference:	623960, 240680
Slice:	A
Site Area (Ha):	9.43
Search Buffer (m):	100

#### Site Details

Site at, Levington, Suffolk




0844 844 9952 0844 844 9951 www.envirocheck.co.uk



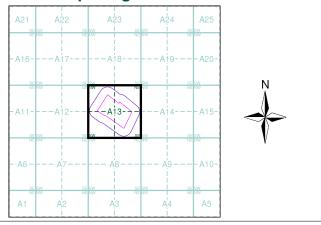
## Ordnance Survey Plan Published 1966 - 1968 Source map scale - 1:2,500

The historical maps shown were reproduced from maps predominantly held at the scale adopted for England, Wales and Scotland in the 1840's. In 1854 the 1:2,500 scale was adopted for mapping urban areas and by 1896 it covered the whole of what were considered to be the cultivated parts of Great Britain. The published date given below is often some years later than the surveyed date. Before 1938, all OS maps were based on the Cassini Projection, with independent surveys of a single county or group of counties, giving rise to significant inaccuracies in outlying areas.

#### Map Name(s) and Date(s)



#### Historical Map - Segment A13



#### **Order Details**

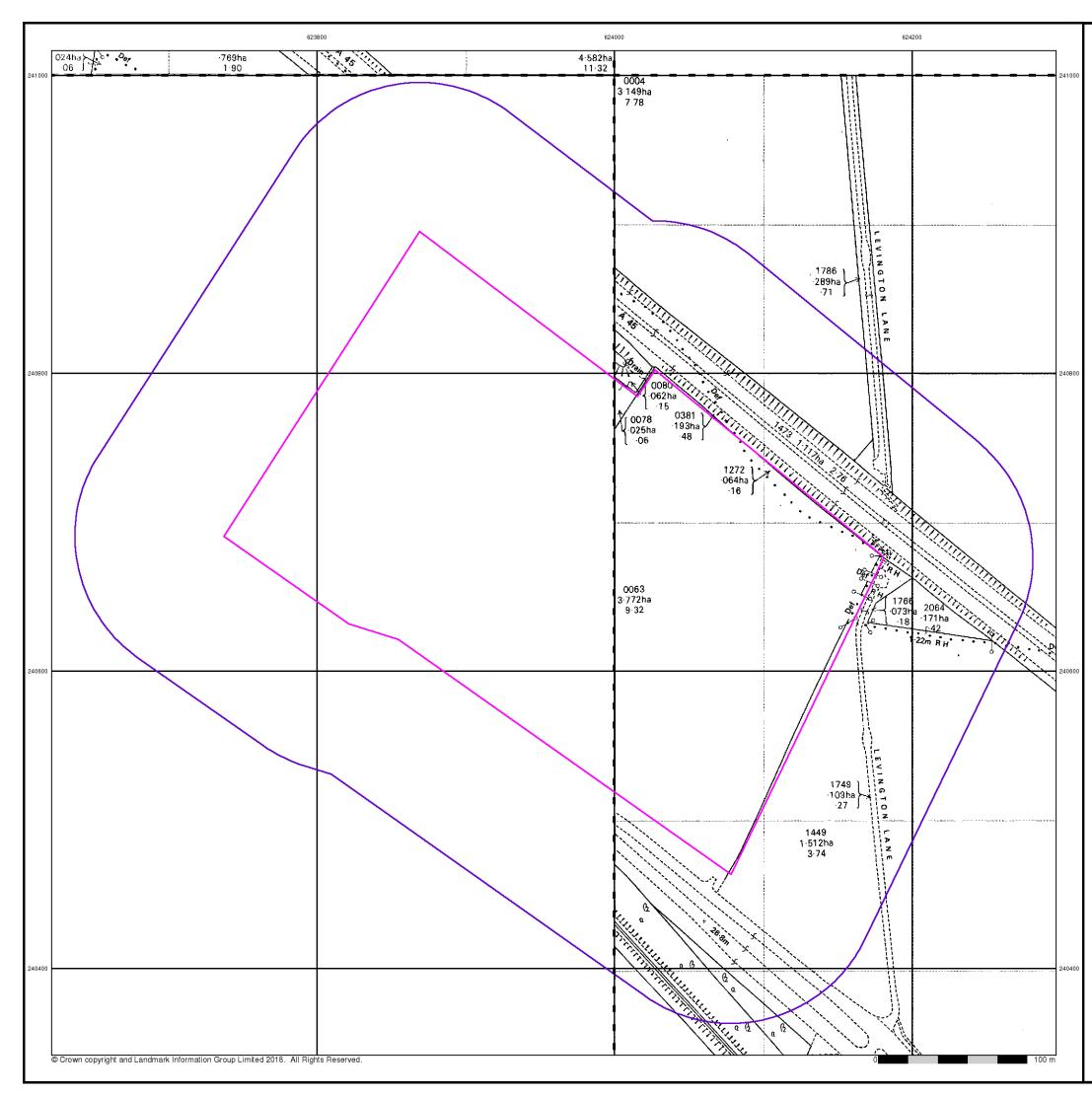
Order Number: Customer Ref:	176556491_1_1 5166065/015
National Grid Reference:	
Slice:	A
Site Area (Ha):	9.43
Search Buffer (m):	100

#### **Site Details**

Site at, Levington, Suffolk



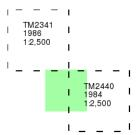
0844 844 9952 0844 844 9951 www.envirocheck.co.uk



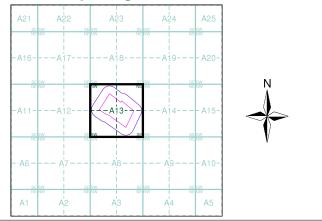
## Ordnance Survey Plan Published 1984 - 1986 Source map scale - 1:2,500

The historical maps shown were reproduced from maps predominantly held at the scale adopted for England, Wales and Scotland in the 1840's. In 1854 the 1:2,500 scale was adopted for mapping urban areas and by 1896 it covered the whole of what were considered to be the cultivated parts of Great Britain. The published date given below is often some years later than the surveyed date. Before 1938, all OS maps were based on the Cassini Projection, with independent surveys of a single county or group of counties, giving rise to significant inaccuracies in outlying areas.

#### Map Name(s) and Date(s)



#### Historical Map - Segment A13



#### **Order Details**

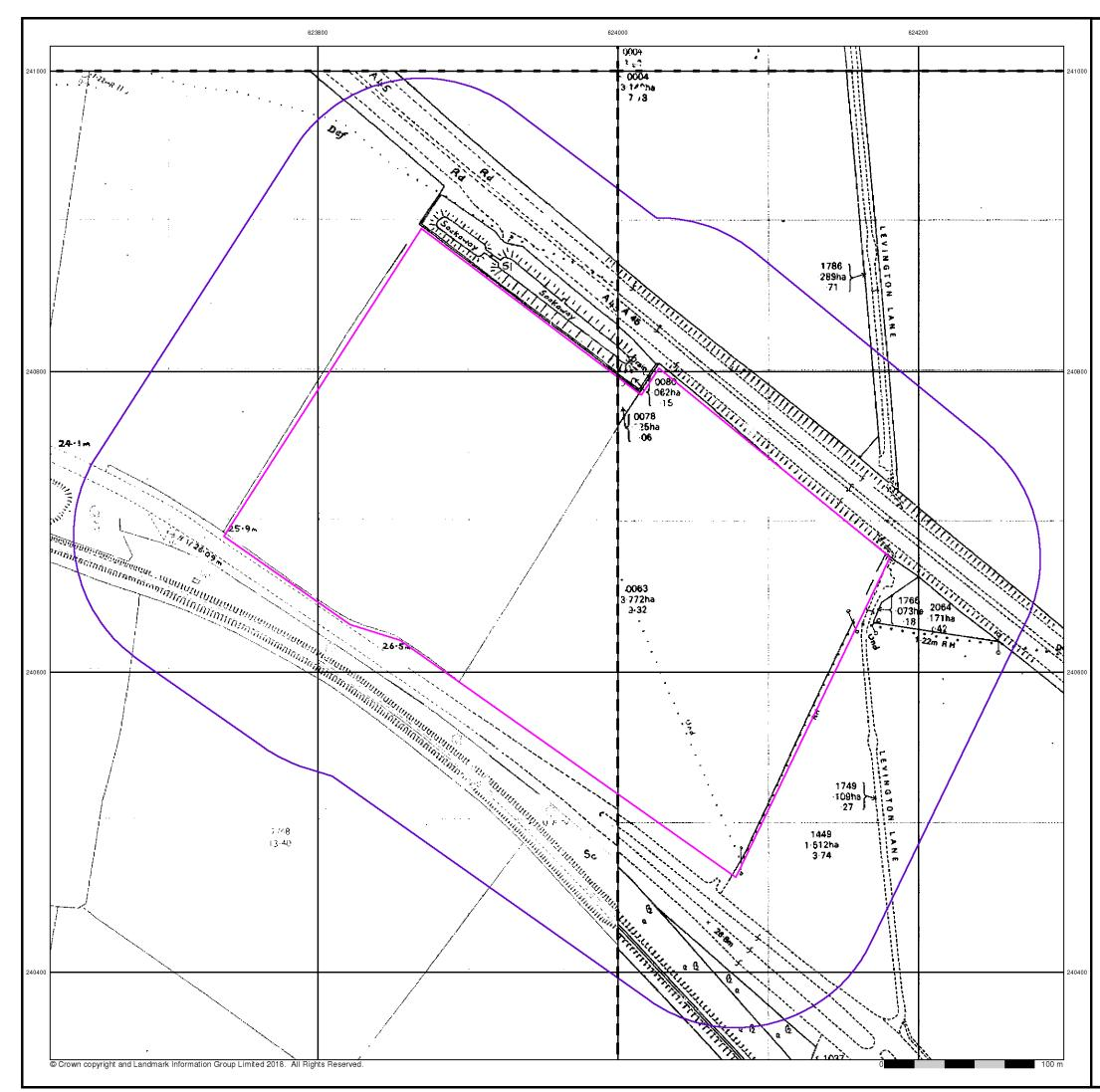
Order Number:	176556491_1_1
Customer Ref:	5166065/015
National Grid Reference:	623960, 240680
Slice:	A
Site Area (Ha):	9.43
Search Buffer (m):	100

#### **Site Details**

Site at, Levington, Suffolk



0844 844 9952 0844 844 9951 www.envirocheck.co.uk



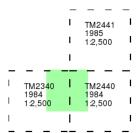
## **Additional SIMs**

#### Published 1984 - 1985

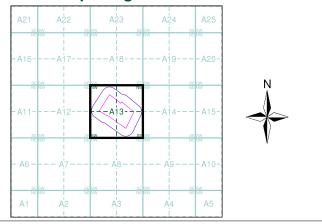
### Source map scale - 1:2,500

The SIM cards (Ordnance Survey's `Survey of Information on Microfilm') are further, minor editions of mapping which were produced and published in between the main editions as an area was updated. They date from 1947 to 1994, and contain detailed information on buildings, roads and land-use. These maps were produced at both 1:2,500 and 1:1,250 scales.

#### Map Name(s) and Date(s)



#### Historical Map - Segment A13



#### **Order Details**

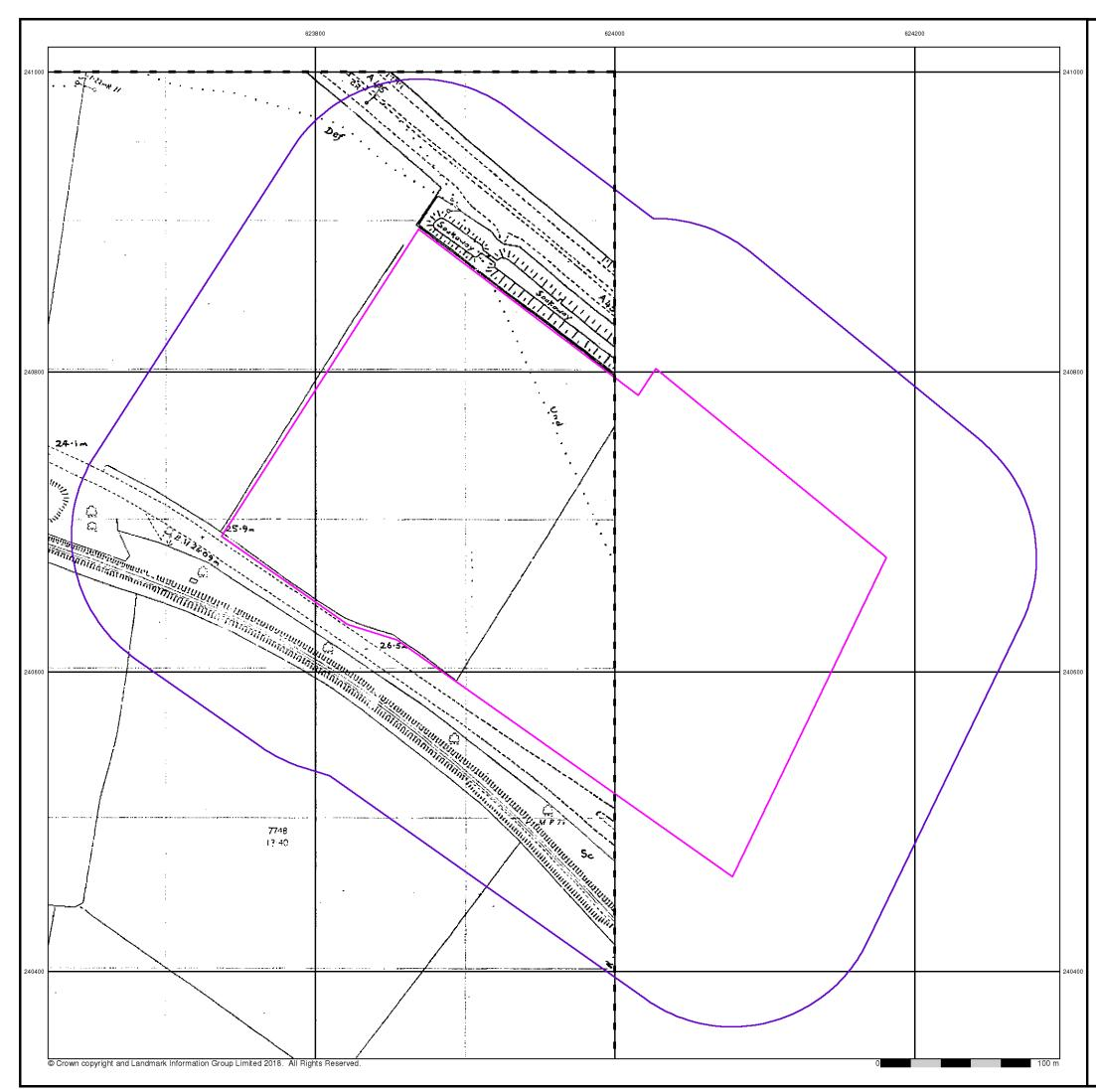
Order Number:	176556491_1_1
Customer Ref:	5166065/015
National Grid Reference:	623960, 240680
Slice:	A
Site Area (Ha):	9.43
Search Buffer (m):	100

#### Site Details

Site at, Levington, Suffolk



0844 844 9952 0844 844 9951 www.envirocheck.co.uk



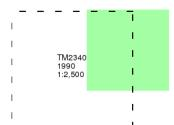
## Additional SIMs

#### Published 1990

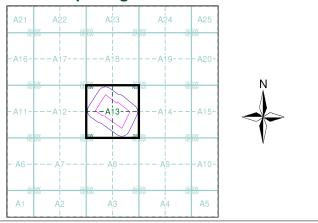
### Source map scale - 1:2,500

The SIM cards (Ordnance Survey's 'Survey of Information on Microfilm') are further, minor editions of mapping which were produced and published in between the main editions as an area was updated. They date from 1947 to 1994, and contain detailed information on buildings, roads and land-use. These maps were produced at both 1:2,500 and 1:1,250 scales.

### Map Name(s) and Date(s)



#### Historical Map - Segment A13



#### **Order Details**

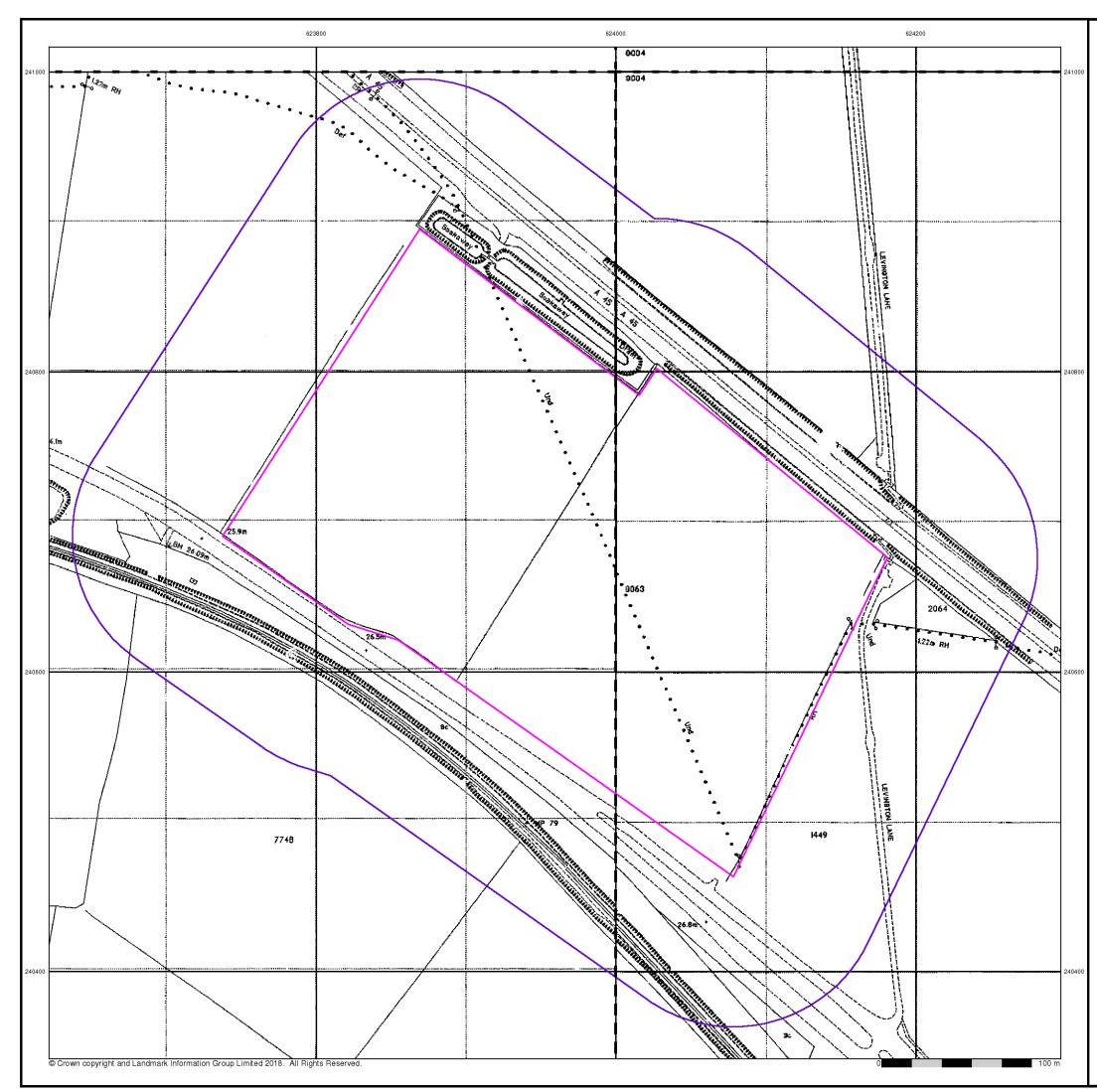
Order Number: Customer Ref:	176556491_1_1 5166065/015
National Grid Reference:	
Slice:	A
Site Area (Ha):	9.43
Search Buffer (m):	100

#### Site Details

Site at, Levington, Suffolk



0844 844 9952 0844 844 9951 www.envirocheck.co.uk




## Large-Scale National Grid Data

### Published 1994

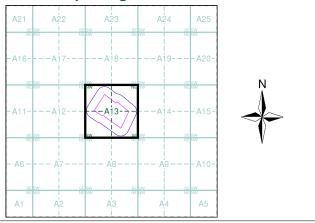
### Source map scale - 1:2,500

'Large Scale National Grid Data' superseded SIM cards (Ordnance Survey's 'Survey of Information on Microfilm') in 1992, and continued to be produced until 1999. These maps were the fore-runners of digital mapping and so provide detailed information on houses and roads, but tend to show less topographic features such as vegetation. These maps were produced at both 1:2,500 and 1:1,250 scales.

### Map Name(s) and Date(s)



#### Historical Map - Segment A13



#### **Order Details**

0.00.00	
Order Number:	176556491_1_1
Customer Ref:	5166065/015
National Grid Reference:	623960, 240680
Slice:	A
Site Area (Ha):	9.43
Search Buffer (m):	100


#### Site Details

Site at, Levington, Suffolk



0844 844 9952 0844 844 9951 www.envirocheck.co.uk

A Landmark Information Group Service v50.0 13-Aug-2018 Page 9 of 10



## **Historical Aerial Photography**

### Published 1999

This aerial photography was produced by Getmapping, these vertical aerial photographs provide a seamless, full colour survey of the whole of Great Britain

#### Historical Aerial Photography - Segment A13

A21	A22	SE SW NE NW	A23	SE SW NE NW	- i -	A25	
-A16			-A18-		-A19-	A20-	
SE SW NE NW		SE SW		NENW		SESW NENW	N A
-A11			-A13-		-A14-	A15-	
SE SW NE NW		SE SW NEINW	<u></u>	SE SW NENW		SE SW NE NW	V
- · A6	A7		- • <mark>4</mark> 8 –		- · Å9 - ·	A10-	
se sw Ne NW	A.2	SE SW NE NW	A3	SE SW NE NW	A4	se sw NE NW A5	

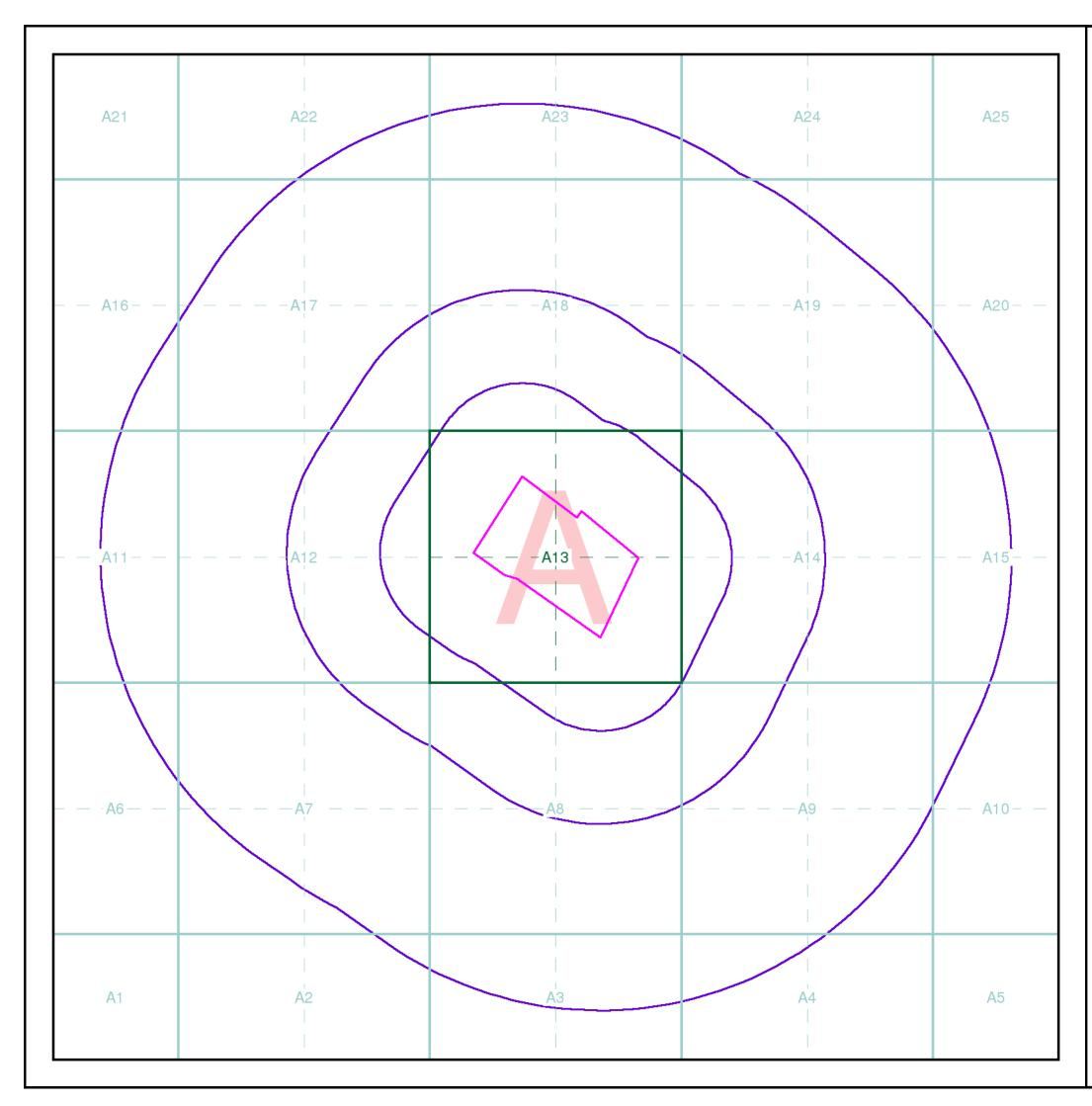
#### **Order Details**

Order Number:	176556491_1_1
Customer Ref:	5166065/015
National Grid Reference:	623960, 240680
Slice:	A
Site Area (Ha):	9.43
Search Buffer (m):	100

Site Details Site at, Levington, Suffolk



0844 844 9952 0844 844 9951 www.envirocheck.co.uk



### Index Map

For ease of identification, your site and buffer have been split into Slices, Segments and Quadrants. These are illustrated on the Index Map opposite and explained further below.

#### Slice

Each slice represents a 1:10,000 plot area (2.7km x 2.7km) for your site and buffer. A large site and buffer may be made up of several slices (represented by a red outline), that are referenced by letters of the alphabet, starting from the bottom left corner of the slice "grid". This grid does not relate to National Grid lines but is designed to give best fit over the site and buffer.

#### Segment

A segment represents a 1:2,500 plot area. Segments that have plot files associated with them are shown in dark green, others in light blue. These are numbered from the bottom left hand corner within each slice.

#### Quadrant

A quadrant is a quarter of a segment. These are labelled as NW, NE, SW, SE and are referenced in the datasheet to allow features to be quickly located on plots. Therefore a feature that has a quadrant reference of A7NW will be in Slice A, Segment 7 and the NW Quadrant.

A selection of organisations who provide data within this report:





British Geological Survey NATURAL ENVIRONMENT RESEARCH COUNCIL





Envirocheck reports are compiled from 136 different sources of data.

#### **Client Details**

Mrs C Ellis, Atkins Ltd, The Axis, 10 Holliday Street, Birmingham, B1 1TF

#### **Order Details**

 Order Number:
 176556491\_1\_1

 Customer Ref:
 5166065/015

 National Grid Reference:
 623970, 240680

 Site Area (Ha):
 9.43

 Search Buffer (m):
 1000

#### Site Details

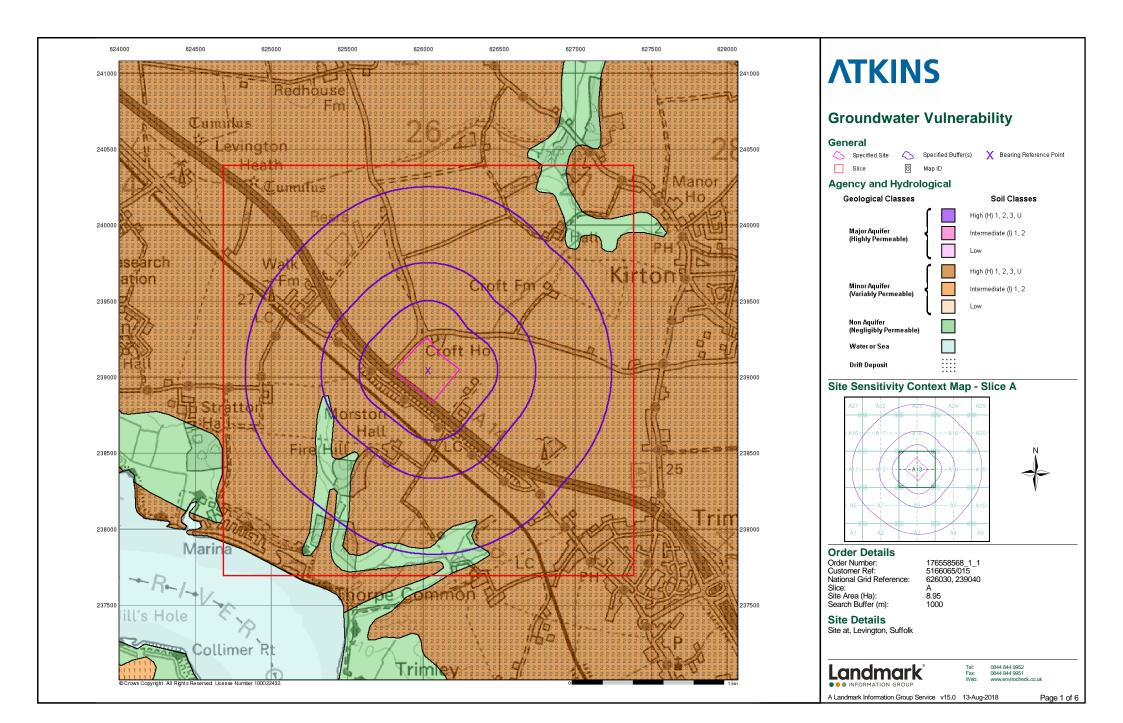
Site at, Levington, Suffolk

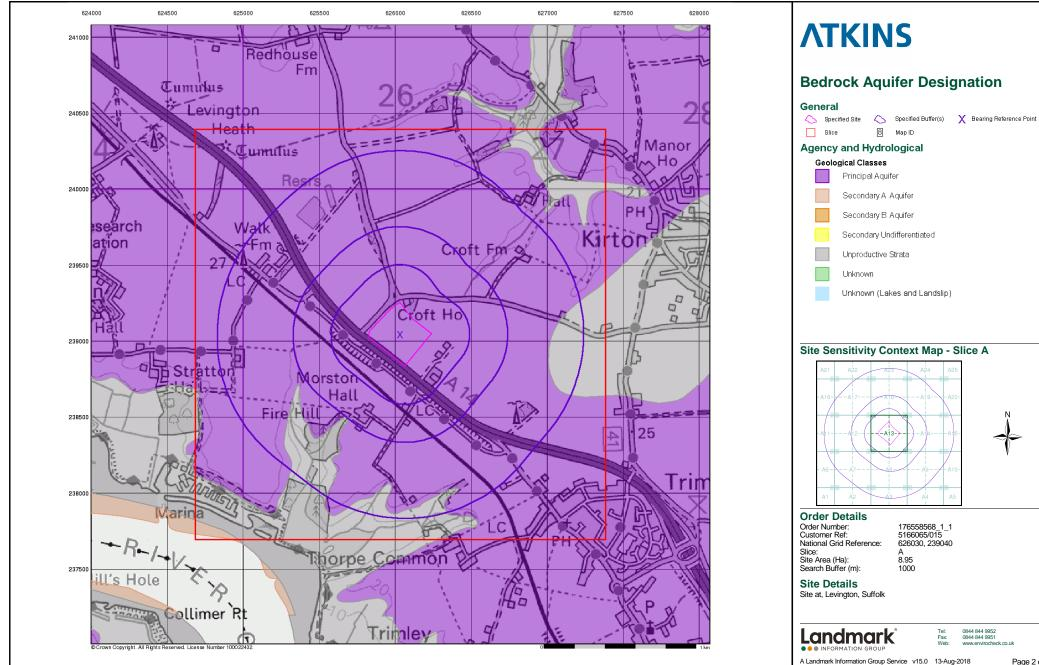
Full Terms and Conditions can be found on the following link: http://www.landmarkinfo.co.uk/Terms/Show/515

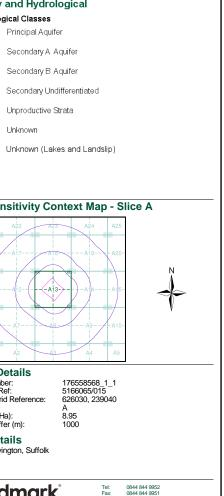


Tel: Fax: Web: 0844 844 9952 0844 844 9951 www.envirocheck.co.uk

A Landmark Information Group Service v50.0 13-Aug-2018 Page 1 of 1

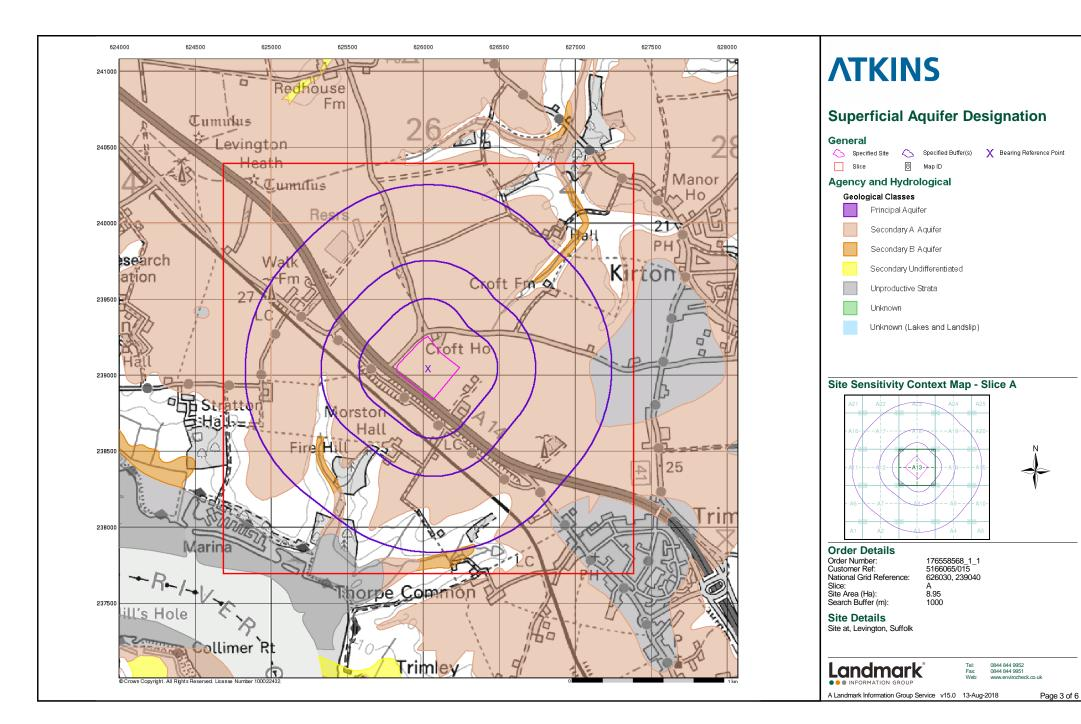


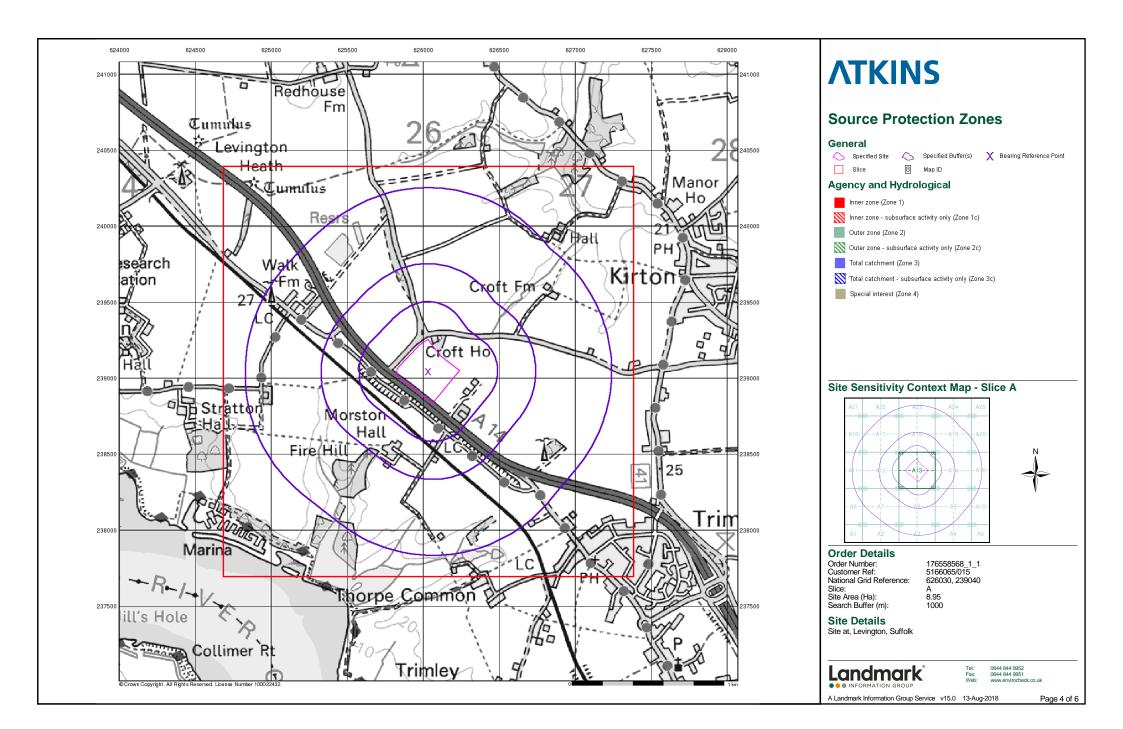


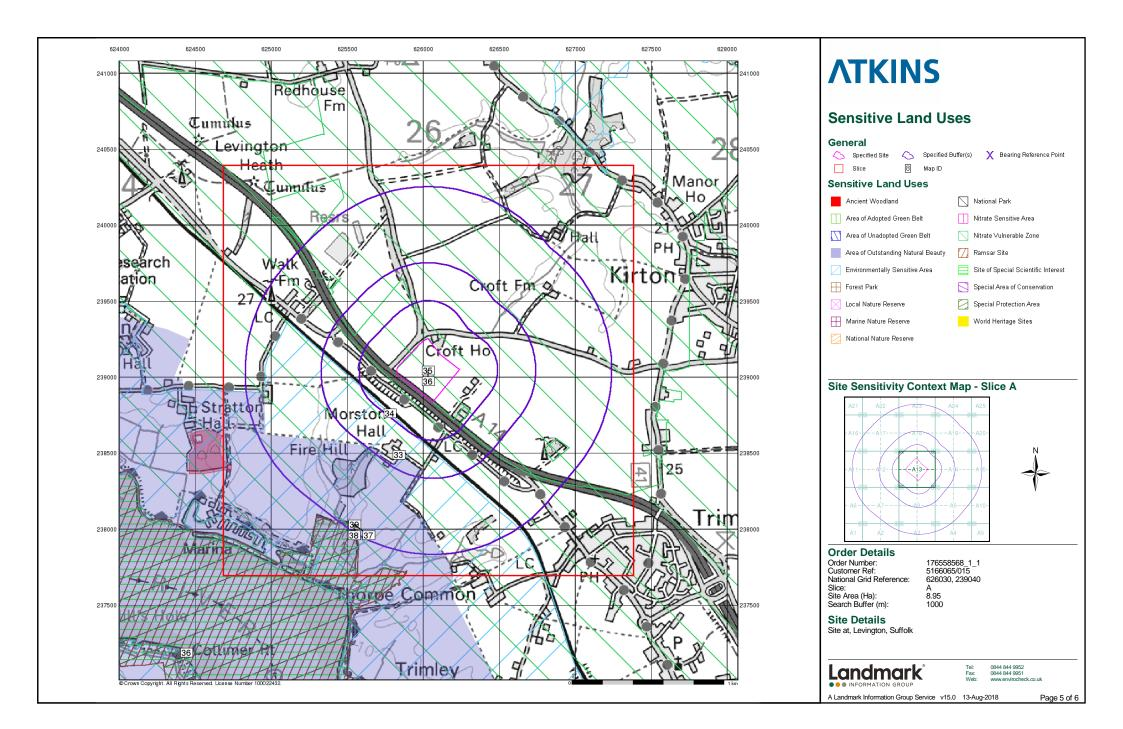


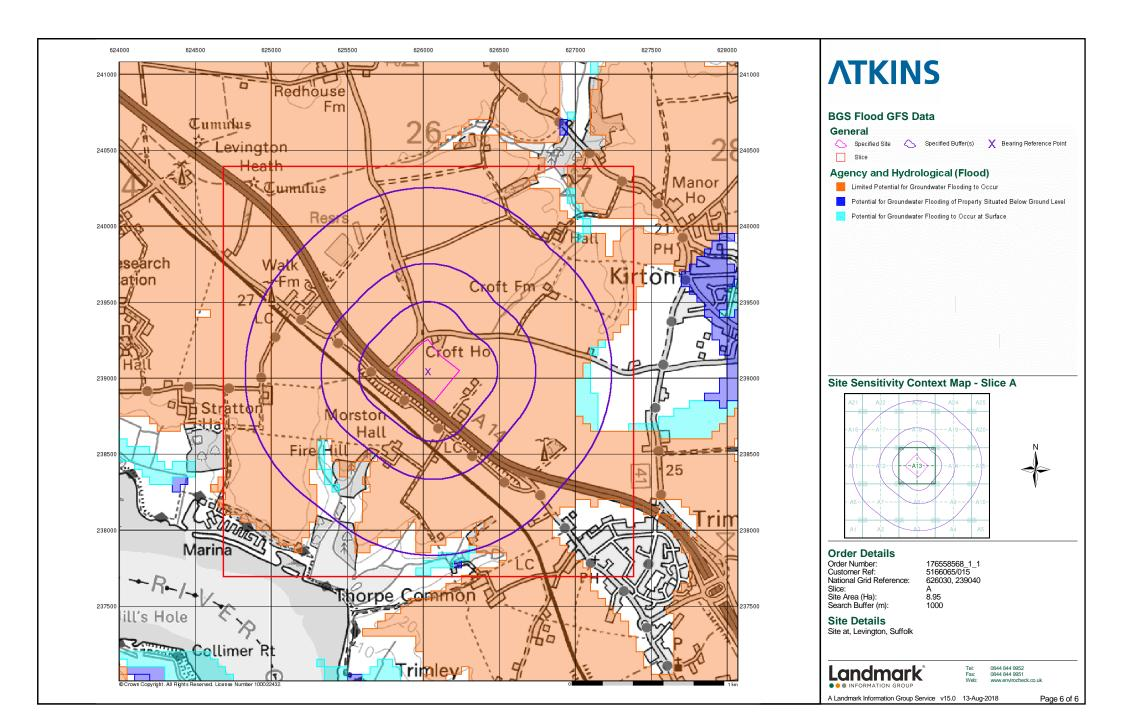
www.envirocheck.co.uk

Page 2 of 6









## **Envirocheck® Report:**

## Datasheet

#### **Order Details:**

Order Number: 176558568\_1\_1

## Customer Reference: 5166065/015

National Grid Reference: 626030, 239040

Slice: A

**Site Area (Ha):** 8.95

Search Buffer (m): 1000

#### Site Details:

Site at Levington Suffolk

### **Client Details:**

Mrs C Ellis Atkins Ltd The Axis 10 Holliday Street Birmingham B1 1TF



## ΛΤΚΙΝS

Report Section	Page Number
Summary	-
Agency & Hydrological	1
Waste	18
Hazardous Substances	-
Geological	19
Industrial Land Use	22
Sensitive Land Use	23
Data Currency	24
Data Suppliers	29
Useful Contacts	30

#### Introduction

The Environment Act 1995 has made site sensitivity a key issue, as the legislation pays as much attention to the pathways by which contamination could spread, and to the vulnerable targets of contamination, as it does the potential sources of contamination.

Tor this reason, Landmark's Site Sensitivity maps and Datasheet(s) place great emphasis on statutory data provided by the Environment Agency/Natural Resources Wales and the Scottish Environment Protection Agency; it also incorporates data from Natural England (and the Scottish and Welsh equivalents) and Local Authorities; and highlights hydrogeological features required by environmental and geotechnical consultants. It does not include any information concerning past uses of land. The datasheet is produced by querying the Landmark database to a distance defined by the client from a site boundary provided by the client. In the attached datasheet the National Grid References (NGRs) are rounded to the nearest 10m in accordance with Landmark's agreements with a number of Data Suppliers.

#### **Copyright Notice**

© Landmark Information Group Limited 2018. The Copyright on the information and data and its format as contained in this Envirocheck® Report ("Report") is the property of Landmark Information Group Limited ("Landmark") and several other Data Providers, including (but not limited to) Ordnance Survey, British Geological Survey, the Environme Agency/Natural Resources Wales and Natural England, and must not be reproduced in whole or in part by photocopying or any other method. The Report is supplied under nment

Landmark's Terms and Conditions accepted by the Customer. A copy of Landmark's Terms and Conditions can be found with the Index Map for this report. Additional copies of the Report may be obtained from Landmark, subject to Landmark's charges in force from time to time. The Copyright, design rights and any other intellectual rights shall remain the exclusive property of Landmark and /or other Data providers, whose Copyright material has been included in this Report.

#### Natural England Copyright Notice

Site of Special Scientific Interest, National Nature Reserve, Ramsar, Special Protection Area, Special Conservation Area, Marine Nature Reserve data (derived from Ordnance Survey 1:10000 raster) is provided by, and used with the permission of, Natural England who retain the copyright and Intellectual Property Rights for the data.

#### Scottish Natural Heritage Copyright

Contains SNH information licensed under the Open Government Licence v3.0.

#### **Ove Arup Copyright Notice**

The Mining Instability data was obtained on licence from Ove Arup & Partners Limited (for further information, contact mining.review@arup.com). No reproduction or further use of such Data is to be made without the prior written consent of Ove Arup & Partners Limited. The supplied Mining Instability data is derived from publicly available records and other third party sources and neither Ove Arup & Partners nor Landmark warrant the accuracy or completeness of such information or data.

#### Peter Brett Associates Copyright Notice

The cavity data presented has been extracted from the PBA enhanced version of the original DEFRA national cavity databases. PBA/DEFRA retain the copyright & intellectual property rights in the data. Whilst all reasonable efforts are made to check that the information contained in the cavity databases is accurate we do not warrant that the data is complete or error free. The information is based upon our own researches and those collated from a number of external sources and is continually being augmented and updated by PBA. In no event shall PBA/DEFRA or Landmark be liable for any loss or damage including, without limitation, indirect or consequential loss or damage arising from the use of this data.

#### Radon Potential dataset Copyright Notice

Information supplied from a joint dataset compiled by The British Geological Survey and Public Health England.

#### Natural Resources Wales Copyright Notice

Contains Natural Resources Wales information © Natural Resources Wales and Database Right. All rights Reserved. Contains Ordnance Survey Data. Ordnance Survey Licence

Contains Natural Resources Wales information © Natural Resources Wales and Database Right. All rights Reserved. Contains Ordnance Softwey Data. Ordnance Softwey Data. Ordnance Softwey Data. Ordnance Softwey Data Ordnance Softwey Data. Ordnance Softwey Data Ordnance Softwey Data. Ordnance Softwey Data Ordnance Softwey Data Ordnance Softwey Data. Contains Natural Resources Wales information © Natural Resources Wales and Database Right. All rights Reserved. Some features of this information are based on digital spatial data licensed from the Centre for Ecology & Hydrology © NERC (CEH). Defra, Met Office and DARD Rivers Agency © Crown copyright. © Cranfield University. © James Hutton Institute. Contains OS data © Crown copyright and database right 2018. Land & Property Services © Crown copyright and database right.

#### Report Version v53.0

Data Type	Page Number	On Site	0 to 250m	251 to 500m	501 to 1000m (*up to 2000m)
Agency & Hydrological					
BGS Groundwater Flooding Susceptibility	pg 1	Yes			n/a
Contaminated Land Register Entries and Notices					
Discharge Consents	pg 1				1
Prosecutions Relating to Controlled Waters			n/a	n/a	n/a
Enforcement and Prohibition Notices					
Integrated Pollution Controls					
Integrated Pollution Prevention And Control					
Local Authority Integrated Pollution Prevention And Control					
Local Authority Pollution Prevention and Controls					
Local Authority Pollution Prevention and Control Enforcements					
Nearest Surface Water Feature	pg 1		Yes		
Pollution Incidents to Controlled Waters	pg 1				1
Prosecutions Relating to Authorised Processes					
Registered Radioactive Substances					
River Quality					
River Quality Biology Sampling Points					
River Quality Chemistry Sampling Points					
Substantiated Pollution Incident Register					
Water Abstractions	pg 1				9 (*46)
Water Industry Act Referrals					
Groundwater Vulnerability	pg 15	Yes	n/a	n/a	n/a
Drift Deposits			n/a	n/a	n/a
Bedrock Aquifer Designations	pg 15	Yes	n/a	n/a	n/a
Superficial Aquifer Designations	pg 15	Yes	n/a	n/a	n/a
Source Protection Zones					
Extreme Flooding from Rivers or Sea without Defences				n/a	n/a
Flooding from Rivers or Sea without Defences				n/a	n/a
Areas Benefiting from Flood Defences				n/a	n/a
Flood Water Storage Areas				n/a	n/a
Flood Defences				n/a	n/a
OS Water Network Lines	pg 15		4	5	12

Data Type	Page Number	On Site	0 to 250m	251 to 500m	501 to 1000m (*up to 2000m)
Waste					
BGS Recorded Landfill Sites					
Historical Landfill Sites	pg 18				1
Integrated Pollution Control Registered Waste Sites					
Licensed Waste Management Facilities (Landfill Boundaries)					
Licensed Waste Management Facilities (Locations)	pg 18				1
Local Authority Landfill Coverage	pg 18	2	n/a	n/a	n/a
Local Authority Recorded Landfill Sites					
Potentially Infilled Land (Non-Water)					
Potentially Infilled Land (Water)					
Registered Landfill Sites					
Registered Waste Transfer Sites					
Registered Waste Treatment or Disposal Sites					
Hazardous Substances					
Control of Major Accident Hazards Sites (COMAH)					
Explosive Sites					
Notification of Installations Handling Hazardous Substances (NIHHS)					
Planning Hazardous Substance Consents					
Planning Hazardous Substance Enforcements					

Data Type	Page Number	On Site	0 to 250m	251 to 500m	501 to 1000m (*up to 2000m)
Geological					
BGS 1:625,000 Solid Geology	pg 19	Yes	n/a	n/a	n/a
BGS Estimated Soil Chemistry	pg 19	Yes		Yes	Yes
BGS Recorded Mineral Sites	pg 20				2
BGS Urban Soil Chemistry					
BGS Urban Soil Chemistry Averages					
CBSCB Compensation District			n/a	n/a	n/a
Coal Mining Affected Areas			n/a	n/a	n/a
Mining Instability			n/a	n/a	n/a
Man-Made Mining Cavities					
Natural Cavities					
Non Coal Mining Areas of Great Britain				n/a	n/a
Potential for Collapsible Ground Stability Hazards	pg 20	Yes		n/a	n/a
Potential for Compressible Ground Stability Hazards				n/a	n/a
Potential for Ground Dissolution Stability Hazards				n/a	n/a
Potential for Landslide Ground Stability Hazards	pg 20	Yes		n/a	n/a
Potential for Running Sand Ground Stability Hazards				n/a	n/a
Potential for Shrinking or Swelling Clay Ground Stability Hazards				n/a	n/a
Radon Potential - Radon Affected Areas			n/a	n/a	n/a
Radon Potential - Radon Protection Measures			n/a	n/a	n/a
Industrial Land Use					
Contemporary Trade Directory Entries	pg 22		1		2
Fuel Station Entries					
Points of Interest - Commercial Services					
Points of Interest - Education and Health					
Points of Interest - Manufacturing and Production	pg 22				1
Points of Interest - Public Infrastructure					
Points of Interest - Recreational and Environmental					
Gas Pipelines					
Underground Electrical Cables					

Data Type	Page Number	On Site	0 to 250m	251 to 500m	501 to 1000m (*up to 2000m)
Sensitive Land Use					
Ancient Woodland					
Areas of Adopted Green Belt					
Areas of Unadopted Green Belt					
Areas of Outstanding Natural Beauty	pg 23			1	
Environmentally Sensitive Areas	pg 23		1		
Forest Parks					
Local Nature Reserves					
Marine Nature Reserves					
National Nature Reserves					
National Parks					
Nitrate Sensitive Areas					
Nitrate Vulnerable Zones	pg 23	2			
Ramsar Sites	pg 23				1
Sites of Special Scientific Interest	pg 23				1
Special Areas of Conservation					
Special Protection Areas	pg 23				1
World Heritage Sites					

Map ID		Details	Quadrant Reference (Compass Direction)	Estimated Distance From Site	Contact	NGR
		Flooding Susceptibility	110014/	0		000000
	Flooding Type:	Limited Potential for Groundwater Flooding to Occur	A13SW (N)	0	1	626032 239044
1	Discharge Consents Operator: Property Type: Location: Authority: Catchment Area: Reference: Permit Version: Effective Date: Issued Date: Revocation Date: Discharge Type: Discharge Environment: Receiving Water: Status: Positional Accuracy:	s Trinity College Cambridge Domestic Property (Single) Trinity College Cambridge 2 Hill Cottages, Morston Hall Lane, Trimley St Martin, Suffolk, Ip11 0sh Environment Agency, Anglian Region Deben Estuary / Orwell Estuary Prenf13314 1 24th November 2000 18th December 2000 Not Supplied Sewage Discharges - Final/Treated Effluent - Not Water Company Freshwater Estuary Orwell Estuary New Consent, by Application (Water Resources Act 1991, Section 88) Located by supplier to within 10m	A3NE (S)	937	2	626110 237900
	Nearest Surface Wa	ter Feature	A13SW (S)	73	-	625978 238810
2	Property Type: Location: Authority: Pollutant: Note: Incident Date:	to Controlled Waters Not Given Ipswich District Environment Agency, Anglian Region Unknown Loompit Lake Catchment Orwell 12th August 1993	A11SE (W)	827	2	625001 239001
	Catchment Area: Receiving Water: Cause of Incident: Incident Severity: Positional Accuracy:	1751 Not Given Potential Groundwater Unknown Category 2 - Significant Incident Located by supplier to within 100m				
3	Water Abstractions Operator: Licence Number: Permit Version: Location: Authority: Abstraction Type: Source: Daily Rate (m3): Yearly Rate (m3): Details: Authorised Start: Authorised Start: Authorised End: Permit Start Date: Positional Accuracy:	A W Mayhew (Farms) Ltd An/035/0010/001 1 15 Wellpoints At Levington Suffolk Environment Agency, Anglian Region General Agriculture: Spray Irrigation - Storage Water may be abstracted from a single point Groundwater Not Supplied Not Supplied Walk Farm Levington, Suffolk 01 April 30 September 1st April 2010 Not Supplied Located by supplier to within 100m	A17SE (NW)	681	2	625400 239600
	Water Abstractions					
3	Operator: Licence Number: Permit Version: Location: Authority: Abstraction Type: Source: Daily Rate (m3): Yearly Rate (m3): Details: Authorised Start: Authorised Start: Authorised End: Permit Start Date: Permit End Date: Positional Accuracy:	A W Mayhew (Farms) Ltd 7/35/10/*G/0157b 1 15 Wellpoints At Levington Environment Agency, Anglian Region General Agriculture: Spray Irrigation - Storage Water may be abstracted from a single point Groundwater Not Supplied Not Supplied Walk Farm Levington, Suffolk 01 April 30 September 1st October 2008 Not Supplied Located by supplier to within 100m	A17SE (NW)	681	2	625400 239600

Map ID		Details	Quadrant Reference (Compass Direction)	Estimated Distance From Site	Contact	NGR
3	Water Abstractions Operator: Licence Number: Permit Version: Location: Authority: Abstraction Type: Source: Daily Rate (m3): Yearly Rate (m3): Details: Authorised Start: Authorised Start: Authorised End: Permit Start Date: Permit End Date: Positional Accuracy:	A W Mayhew (Farms) Ltd 7/35/10/*G/0157a 1 15 Wellpoints At Levington Environment Agency, Anglian Region General Agriculture: Spray Irrigation - Storage Water may be abstracted from a single point Groundwater Not Supplied Not Supplied Walk Farm Levington, Suffolk 01 April 30 September 16th June 2006 Not Supplied Located by supplier to within 100m	A17SE (NW)	681	2	625400 239600
3	Water Abstractions Operator: Licence Number: Permit Version: Location: Authority: Abstraction Type: Source: Daily Rate (m3): Yearly Rate (m3): Details: Authorised Start: Authorised Start: Authorised End: Permit Start Date: Positional Accuracy:	A W Mayhew (Farms) Ltd 7/35/10/*G/0157 1 Wellpoints At Levington Environment Agency, Anglian Region General Agriculture: Spray Irrigation - Storage Water may be abstracted from a single point Groundwater Not Supplied Not Supplied Levington, Suffolk 01 April 30 September 1st April 2003 Not Supplied Located by supplier to within 100m	A17SE (NW)	681	2	625400 239600
3	Water Abstractions Operator: Licence Number: Permit Version: Location: Authority: Abstraction Type: Source: Daily Rate (m3): Yearly Rate (m3): Details: Authorised Start: Authorised Start: Authorised End: Permit Start Date: Permit End Date: Positional Accuracy:	A W Mayhew (Farms) Ltd 7/35/10/*G/0152 1 Wellpoints At Levington Environment Agency, Anglian Region General Agriculture: Spray Irrigation - Storage Water may be abstracted from a single point Groundwater Not Supplied Levington, Suffolk 01 April 30 September 17th January 2002 Not Supplied Located by supplier to within 100m	A17SE (NW)	681	2	625400 239600
3	Water Abstractions Operator: Licence Number: Permit Version: Location: Authority: Abstraction Type: Source: Daily Rate (m3): Yearly Rate (m3): Details: Authorised Start: Authorised Start: Authorised End: Permit Start Date: Positional Accuracy:	A W Mayhew (Farms) Ltd 7/35/10/*G/0136 101 Wellpoints At Levington Environment Agency, Anglian Region General Agriculture: Spray Irrigation - Direct Water may be abstracted from a single point Groundwater Not Supplied Not Supplied Not Supplied 01 April 30 September 27th September 2000 Not Supplied Located by supplier to within 10m	A17SE (NW)	681	2	625400 239600

Map ID		Details	Quadrant Reference (Compass Direction)	Estimated Distance From Site	Contact	NGR
3	Water Abstractions Operator: Licence Number: Permit Version: Location: Authority: Abstraction Type: Source: Daily Rate (m3): Yearly Rate (m3): Yearly Rate (m3): Details: Authorised Start: Authorised Start: Authorised End: Permit Start Date: Permit End Date: Positional Accuracy:	A W Mayhew (Farms) Ltd 7/35/10/*G/0136 100 Wellpoints At Levington Environment Agency, Anglian Region General Agriculture: Spray Irrigation - Direct Water may be abstracted from a single point Groundwater Not Supplied Not Supplied Glacial Sand and Gravel; Status: Temporary 01 April 30 September 1st December 1996 Not Supplied Located by supplier to within 10m	A17SE (NW)	681	2	625400 239600
3	Water Abstractions Operator: Licence Number: Permit Version: Location: Authority: Abstraction Type: Source: Daily Rate (m3): Yearly Rate (m3): Details: Authorised Start: Authorised Start: Authorised Start: Authorised End: Permit Start Date: Positional Accuracy:	A W Mayhew (Farms) Ltd 7/35/10/*g/122 Not Supplied Well Points At Walk Farm, TRIMLEY Environment Agency, Anglian Region Spray Irrigation Not Supplied Well 28 750000 Glacial Sand and Gravel; Status: Revoked Not Supplied Not Supplied Not Supplied Not Supplied Not Supplied Located by supplier to within 100m	A17SE (NW)	681	2	625400 239600
4	Water Abstractions Operator: Licence Number: Permit Version: Location: Authority: Abstraction Type: Source: Daily Rate (m3): Yearly Rate (m3): Yearly Rate (m3): Details: Authorised Start: Authorised End: Permit Start Date: Permit End Date: Positional Accuracy:	Stratton Hall Farms Limited An/035/0010/013 1 Unnamed Tributary At Levington Environment Agency, Anglian Region General Agriculture: Spray Irrigation - Storage Water may be abstracted from a single point Surface Not Supplied Not Supplied Not Supplied O1 November 31 March 30th January 2013 Not Supplied Located by supplier to within 10m	A7SE (SW)	906	2	625465 238153
	Water Abstractions Operator: Licence Number: Permit Version: Location: Authority: Abstraction Type: Source: Daily Rate (m3): Yearly Rate (m3): Details: Authorised Start: Authorised Start: Authorised End: Permit Start Date: Permit End Date: Positional Accuracy:	Walton Farms Ltd 7/35/10/*S/0063 102 Res By Little Grove, Trimley Environment Agency, Anglian Region General Agriculture: Spray Irrigation - Direct Water may be abstracted from a single point Surface Not Supplied Not Supplied Not Supplied 01 April 30 September 19th May 2014 Not Supplied Located by supplier to within 100m	A3NE (S)	1062	2	626300 237800

Map ID		Details	Quadrant Reference (Compass Direction)	Estimated Distance From Site	Contact	NGR
	Water Abstractions					
	Operator: Licence Number: Permit Version: Location: Authority: Abstraction: Abstraction Type: Source: Daily Rate (m3): Jetails: Authorised Start: Authorised Start: Authorised End: Permit Start Date: Permit End Date:	Goslings Farms 7/35/10/*S/0063 101 Res By Little Grove, Trimley Environment Agency, Anglian Region General Agriculture: Spray Irrigation - Direct Water may be abstracted from a single point Surface Not Supplied Not Supplied Not Supplied O1 April 30 September 8th April 2013 Not Supplied	A3NE (S)	1062	2	626300 237800
	Positional Accuracy:	Located by supplier to within 100m				
	Water Abstractions Operator: Licence Number: Permit Version: Location: Authority: Abstraction Type: Source: Daily Rate (m3): Yearly Rate (m3): Details: Authorised Start: Authorised Start: Authorised Start: Authorised End: Permit Start Date: Permit End Date: Positional Accuracy:	Goslings Farms 7/35/10/*S/0063 100 Res By Little Grove, Trimley Environment Agency, Anglian Region General Agriculture: Spray Irrigation - Direct Water may be abstracted from a single point Surface Not Supplied Not Supplied Status: Perpetuity 01 April 30 September 1st October 1994 Not Supplied Located by supplier to within 10m	A3NE (S)	1062	2	626300 237800
	Water Abstractions					
	Operator: Licence Number: Permit Version: Location: Authority: Abstraction: Abstraction Type: Source: Daily Rate (m3): Yearly Rate (m3): Details: Authorised Start: Authorised Start: Authorised End: Permit Start Date: Permit End Date: Positional Accuracy:	G & J Paul 7/35/10/*G/0076 100 Bore At Kirton Hall Fm,Kirton Environment Agency, Anglian Region General Farming And Domestic Water may be abstracted from a single point Groundwater Not Supplied Not Supplied E chalk; Status: Perpetuity 01 January 31 December 1st April 2008 Not Supplied Located by supplier to within 10m	A19NE (NE)	1075	2	626840 239960
	Water Abstractions Operator: Licence Number: Permit Version: Location: Authority: Abstraction Type: Source: Daily Rate (m3): Yearly Rate (m3): Details: Authorised Start: Authorised Start: Authorised Start: Authorised End: Permit Start Date: Permit End Date: Positional Accuracy:	Walton Farms Ltd 7/35/10/*S/0063 102 Reservoirs At Little Covert Environment Agency, Anglian Region General Agriculture: Spray Irrigation - Direct Water may be abstracted from a single point Surface Not Supplied Not Supplied Not Supplied 01 April 30 September 19th May 2014 Not Supplied Located by supplier to within 10m	A4NW (S)	1109	2	626530 237830

Map ID		Details	Quadrant Reference (Compass Direction)	Estimated Distance From Site	Contact	NGR
	Water Abstractions Operator:	Goslings Farms	A4NW	1109	2	626530
	Licence Number: Permit Version: Location: Authority:	7/35/10/*S/0063 101 Reservoirs At Little Covert Environment Agency, Anglian Region	(S)			237830
	Abstraction: Abstraction Type: Source: Daily Rate (m3): Yearly Rate (m3):	General Agriculture: Spray Irrigation - Direct Water may be abstracted from a single point Surface Not Supplied Not Supplied				
	Details: Authorised Start: Authorised End: Permit Start Date:	Not Supplied 01 April 30 September 8th April 2013				
	Permit End Date: Positional Accuracy:	Not Supplied Located by supplier to within 10m				
	Water Abstractions Operator: Licence Number:	Goslings Farms 7/35/10/*S/0063	A4NW (S)	1109	2	626530 237830
	Permit Version: Location: Authority: Abstraction:	100 Reservoirs At Little Covert Environment Agency, Anglian Region General Agriculture: Spray Irrigation - Direct				
	Abstraction Type: Source: Daily Rate (m3): Yearly Rate (m3):	Water may be abstracted from a single point Surface Not Supplied Not Supplied				
	Details: Authorised Start: Authorised End: Permit Start Date:	Status: Perpetuity 01 April 30 September 1st October 1994				
	Permit End Date: Positional Accuracy:	Not Supplied Located by supplier to within 100m				
	Water Abstractions					
	Operator: Licence Number: Permit Version:	Anglian Water Services Ltd 7/35/10/**/053 Not Supplied	A3NE (S)	1138	2	626190 237705
	Location: Authority: Abstraction:	2 Wells Near, Llttle Grove , TRIM ST MARY Environment Agency, Anglian Region Public Water Supply				
	Abstraction Type: Source: Daily Rate (m3):	Not Supplied Well And Borehole 98				
	Yearly Rate (m3): Details:	1091000 E chalk; Status: Revoked				
	Authorised Start: Authorised End: Permit Start Date:	Not Supplied Not Supplied Not Supplied				
		Not Supplied Located by supplier to within 10m				
	Water Abstractions	Walton Forms I td	A2614/	1000	2	625060
	Operator: Licence Number:	Walton Farms Ltd 7/35/10/*S/0063	A3SW (S)	1203	2	625860 237650
	Permit Version: Location:	102 Loompit Lake E Of R Orwell				
	Authority:	Environment Agency, Anglian Region				
	Abstraction: Abstraction Type:	General Agriculture: Spray Irrigation - Direct Water may be abstracted from a single point				
	Source:	Surface				
	Daily Rate (m3): Yearly Rate (m3):	Not Supplied Not Supplied				
	Details:	Not Supplied				
	Authorised Start: Authorised End:	01 April 30 September				
	Permit Start Date: Permit End Date:	19th May 2014 Not Supplied				
		Located by supplier to within 10m				

Map ID		Details	Quadrant Reference (Compass Direction)	Estimated Distance From Site	Contact	NGR
	Water Abstractions Operator: Licence Number: Permit Version: Location: Authority: Abstraction Type: Source: Daily Rate (m3): Yearly Rate (m3): Details: Authorised Start: Authorised Start: Authorised End: Permit Start Date: Positional Accuracy:	Goslings Farms 7/35/10/*S/0063 101 Loompit Lake E Of R Orwell Environment Agency, Anglian Region General Agriculture: Spray Irrigation - Direct Water may be abstracted from a single point Surface Not Supplied Not Supplied Not Supplied O1 April 30 September 8th April 2013 Not Supplied Located by supplier to within 10m	A3SW (S)	1203	2	625860 237650
	Water Abstractions Operator: Licence Number: Permit Version: Location: Authority: Abstraction Type: Source: Daily Rate (m3): Yearly Rate (m3): Details: Authorised Start: Authorised End: Permit Start Date: Positional Accuracy:	Goslings Farms 7/35/10/*S/0063 100 Loompit Lake E Of R Orwell Environment Agency, Anglian Region General Agriculture: Spray Irrigation - Direct Water may be abstracted from a single point Surface Not Supplied Not Supplied Status: Perpetuity 01 April 30 September 1st October 1994 Not Supplied Located by supplier to within 100m	A3SW (S)	1203	2	625860 237650
	Water Abstractions Operator: Licence Number: Permit Version: Location: Authority: Abstraction Type: Source: Daily Rate (m3): Yearly Rate (m3): Details: Authorised Start: Authorised Start: Authorised End: Permit Start Date: Permit End Date: Positional Accuracy:	G & J Paul 7/35/10/*G/0076 100 Well At Beechtree Fm,Kirton Environment Agency, Anglian Region General Farming And Domestic Water may be abstracted from a single point Groundwater Not Supplied Not Supplied Crag; Status: Perpetuity 01 January 31 December 1st April 2008 Not Supplied Located by supplier to within 10m	A24NW (N)	1334	2	626450 240520
	Water Abstractions Operator: Licence Number: Permit Version: Location: Authority: Abstraction Type: Source: Daily Rate (m3): Yearly Rate (m3): Details: Authorised Start: Authorised Start: Authorised End: Permit Start Date: Positional Accuracy:	Goslings Farms, 7/35/10/*s/063 Not Supplied Loompit Lake, East Of R Orwell Environment Agency, Anglian Region Spray Irrigation Not Supplied Stream 13 545000 Status: Perpetuity Not Supplied Not Supplied Not Supplied Not Supplied Not Supplied Located by supplier to within 10m	A2SE (S)	1417	2	625590 237500

Map ID		Details	Quadrant Reference (Compass Direction)	Estimated Distance From Site	Contact	NGR
	Water Abstractions Operator: Licence Number: Permit Version: Location: Authority: Abstraction Type: Source: Daily Rate (m3): Yearly Rate (m3): Details: Authorised Start: Authorised Start: Authorised End: Permit Start Date: Positional Accuracy:	Stratton Hall Farms Limited 7/35/10/*S/0117 105 Spring-Fed Reservoir At Stratton Hall, Suffolk Environment Agency, Anglian Region General Agriculture: Spray Irrigation - Storage Water may be abstracted from a single point Surface Not Supplied Not Supplied Stratton Hall Suffolk 01 April 30 September 5th July 2013 Not Supplied Located by supplier to within 100m	A6NW (W)	1426	2	624500 238500
	Water Abstractions Operator: Licence Number: Permit Version: Location: Authority: Abstraction Type: Source: Daily Rate (m3): Yearly Rate (m3): Details: Authorised Start: Authorised Start: Authorised End: Permit Start Date: Permit End Date: Positional Accuracy:	Stratton Hall Farms Limited 7/35/10/*S/0117 105 Spring-Fed Reservoir At Stratton Hall, Suffolk Environment Agency, Anglian Region General Agriculture: Spray Irrigation - Storage Water may be abstracted from a single point Surface Not Supplied Not Supplied Stratton Hall, Levington, Suffolk 01 November 31 March 5th July 2013 Not Supplied Located by supplier to within 100m	A6NW (W)	1426	2	624500 238500
	Water Abstractions Operator: Licence Number: Permit Version: Location: Authority: Abstraction Type: Source: Daily Rate (m3): Yearly Rate (m3): Details: Authorised Start: Authorised Start: Authorised End: Permit Start Date: Permit End Date: Positional Accuracy:	A W Mayhew (Farms) Ltd 7/35/10/*S/0117 104 Spring-Fed Reservoir At Stratton Hall, Suffolk Environment Agency, Anglian Region General Agriculture: Spray Irrigation - Storage Water may be abstracted from a single point Surface Not Supplied Not Supplied Stratton Hall Suffolk 01 April 30 September 1st April 2010 Not Supplied Located by supplier to within 100m	A6NW (W)	1426	2	624500 238500
	Water Abstractions Operator: Licence Number: Permit Version: Location: Authority: Abstraction Type: Source: Daily Rate (m3): Yearly Rate (m3): Details: Authorised Start: Authorised Start: Authorised End: Permit Start Date: Permit End Date: Positional Accuracy:	A W Mayhew (Farms) Ltd 7/35/10/*S/0117 104 Spring-Fed Reservoir At Stratton Hall, Suffolk Environment Agency, Anglian Region General Agriculture: Spray Irrigation - Storage Water may be abstracted from a single point Surface Not Supplied Not Supplied Stratton Hall, Levington, Suffolk 01 November 31 March 1st April 2010 Not Supplied Located by supplier to within 100m	A6NW (W)	1426	2	624500 238500

Map ID		Details	Quadrant Reference (Compass Direction)	Estimated Distance From Site	Contact	NGR
	Water Abstractions Operator: Licence Number: Permit Version: Location: Authority: Abstraction: Abstraction Type: Source: Daily Rate (m3): Yearly Rate (m3): Details: Authorised Start: Authorised End: Permit Start Date:	A W Mayhew (Farms) Ltd 7/35/10/*S/0117 103 Spring-Fed Reservoir At Stratton Hall, Suffolk Environment Agency, Anglian Region General Agriculture: Spray Irrigation - Storage Water may be abstracted from a single point Surface Not Supplied Not Supplied Stratton Hall Suffolk 01 April 30 September 1st April 2008	A6NW (W)	1426	2	624500 238500
	Permit End Date: Positional Accuracy: Water Abstractions	Not Supplied Located by supplier to within 100m	A6NW	1426	2	624500
	-	A W Mayhew (Farms) Ltd 7/35/10/*S/0117 103 Spring-Fed Reservoir At Stratton Hall, Suffolk Environment Agency, Anglian Region General Agriculture: Spray Irrigation - Storage Water may be abstracted from a single point Surface Not Supplied Not Supplied Stratton Hall Suffolk 01 November 31 March 1st April 2008 Not Supplied Located by supplier to within 100m	Абили (W)	1426	2	624500 238500
	Water Abstractions Operator: Licence Number: Permit Version: Location: Authority: Abstraction: Abstraction Type: Source: Daily Rate (m3): Yearly Rate (m3): Details: Authorised Start: Authorised Start: Authorised End: Permit Start Date: Permit End Date: Positional Accuracy:	A W Mayhew (Farms) Ltd 7/35/10/*S/0117 102 Res. At Stratton Hall, Suffolk Environment Agency, Anglian Region General Agriculture: Spray Irrigation - Direct Water may be abstracted from a single point Surface Not Supplied Not Supplied Stratton Hall, Suffolk 01 April 30 September 21st April 2004 Not Supplied Located by supplier to within 100m	A6NW (W)	1426	2	624500 238500
	Water Abstractions Operator: Licence Number: Permit Version: Location: Authority: Abstraction Type: Source: Daily Rate (m3): Yearly Rate (m3): Yearly Rate (m3): Details: Authorised Start: Authorised Start: Authorised End: Permit Start Date: Permit End Date: Positional Accuracy:	A W Mayhew (Farms) Ltd 7/35/10/*S/0117 102 Res. At Stratton Hall, Suffolk Environment Agency, Anglian Region General Agriculture: Spray Irrigation - Storage Water may be abstracted from a single point Surface Not Supplied Not Supplied Stratton Hall Suffolk 01 November 31 March 21st April 2004 Not Supplied Located by supplier to within 100m	A6NW (W)	1426	2	624500 238500

Map ID		Details	Quadrant Reference (Compass Direction)	Estimated Distance From Site	Contact	NGR
	Water Abstractions					
	Operator: Licence Number: Permit Version: Location: Authority: Abstraction: Abstraction Type: Source: Daily Rate (m3): Yearly Rate (m3): Details: Authorised Start: Authorised Start: Authorised End: Permit Start Date: Permit End Date:	A W Mayhew (Farms) Ltd 7/35/10/*S/0117 102 Res. At Stratton Hall, Suffolk Environment Agency, Anglian Region General Agriculture: Spray Irigation - Storage Water may be abstracted from a single point Surface Not Supplied Not Supplied Straton Hall Suffolk 01 April 30 September 21st April 2004 Not Supplied	A6NW (W)	1426	2	624500 238500
		Located by supplier to within 100m				
	Water Abstractions Operator: Licence Number: Permit Version: Location: Authority: Abstraction: Abstraction: Abstraction: Daily Rate (m3): Yearly Rate (m3): Details: Authorised Start: Authorised Start: Authorised End: Permit Start Date:	A W Mayhew (Farms) Ltd 7/35/10/*S/0117 101 Res At Stratton Hall Environment Agency, Anglian Region General Agriculture: Spray Irrigation - Storage Water may be abstracted from a single point Surface Not Supplied Not Supplied Not Supplied 01 November 31 March 27th September 2000 Not Supplied Located by supplier to within 10m	A6NW (W)	1426	2	624500 238500
	Water Abstractions					
	-	A W Mayhew (Farms) Ltd 7/35/10/*S/0117 101 Res. At Stratton Hall, Suffolk Environment Agency, Anglian Region General Agriculture: Spray Irrigation - Direct Water may be abstracted from a single point Surface Not Supplied Not Supplied Stratton Hall, Suffolk 01 April 30 September 27th September 2000 Not Supplied Located by supplier to within 10m	A6NW (W)	1426	2	624500 238500
	Water Abstractions Operator: Licence Number: Permit Version: Location: Authority: Abstraction: Abstraction Type: Source: Daily Rate (m3): Yearly Rate (m3): Details: Authorised Start: Authorised Start: Authorised Start: Authorised Start: Permit Start Date: Permit End Date: Positional Accuracy:	A W Mayhew (Farms) Ltd 7/35/10/*S/0117 101 Res At Stratton Hall Environment Agency, Anglian Region General Agriculture: Spray Irrigation - Direct Water may be abstracted from a single point Surface Not Supplied Not Supplied Not Supplied Not Supplied O1 April 30 September 27th September 27th September 2000 Not Supplied Located by supplier to within 10m	A6NW (W)	1426	2	624500 238500

Map ID		Details	Quadrant Reference (Compass Direction)	Estimated Distance From Site	Contact	NGR
	Water Abstractions					
	Operator: Licence Number: Permit Version: Location: Authority: Abstraction: Abstraction Type: Source: Daily Rate (m3): Yearly Rate (m3): Details: Authorised Start: Authorised End: Permit Start Date: Permit End Date:	A W Mayhew (Farms) Ltd 7/35/10/*S/0117 100 Res. At Stratton Hall, Suffolk Environment Agency, Anglian Region General Agriculture: Spray Irrigation - Direct Water may be abstracted from a single point Surface Not Supplied Not Supplied Not Supplied O1 April 30 September 2nd October 1995 Not Supplied	A6NW (W)	1426	2	624500 238500
	-	Located by supplier to within 100m				
	Water Abstractions Operator: Licence Number: Permit Version: Location: Authority: Abstraction Type: Source: Daily Rate (m3): Yearly Rate (m3): Details: Authorised Start: Authorised Start: Authorised Start: Authorised Start: Permit Start Date: Permit End Date: Positional Accuracy:	A W Mayhew (Farms) Ltd 7/35/10/*S/0117 100 Res At Stratton Hall Environment Agency, Anglian Region General Agriculture: Spray Irrigation - Storage Water may be abstracted from a single point Surface Not Supplied Not Supplied Status: Time Limit 01 November 31 March 2nd October 1995 Not Supplied Located by supplier to within 10m	A6NW (W)	1426	2	624500 238500
	Water Abstractions					
	Operator: Licence Number: Permit Version: Location: Authority: Abstraction Type: Source: Daily Rate (m3): Yearly Rate (m3): Details: Authorised Start: Authorised Start: Authorised End: Permit Start Date: Permit End Date: Positional Accuracy:	A W Mayhew (Farms) Ltd 7/35/10/*S/0117 100 Res At Stratton Hall Environment Agency, Anglian Region General Agriculture: Spray Irrigation - Direct Water may be abstracted from a single point Surface Not Supplied Not Supplied Status: Time Limit 01 April 30 September 2nd October 1995 Not Supplied Located by supplier to within 10m	A6NW (W)	1426	2	624500 238500
	Water Abstractions				c.	0045
	Operator: Licence Number: Permit Version: Location: Authority: Abstraction: Abstraction Type: Source: Daily Rate (m3): Yearly Rate (m3): Details: Authorised Start: Authorised Start: Authorised End: Permit Start Date: Positional Accuracy:	Mr W R Stennett 7/35/10/*s/101 Not Supplied Resevoir At, STRATTON HALL Environment Agency, Anglian Region Spray Irrigation Not Supplied Stream 91 1200000 Status: Revoked Not Supplied Not Supplied Not Supplied Not Supplied Not Supplied Located by supplier to within 100m	A6NW (W)	1428	2	624500 238495

Map ID		Details	Quadrant Reference (Compass Direction)	Estimated Distance From Site	Contact	NGR
	Water Abstractions Operator: Licence Number: Permit Version: Location: Authority: Abstraction Type: Source: Daily Rate (m3): Yearly Rate (m3): Details: Authorised Start: Authorised Start: Authorised End: Permit Start Date: Permit End Date: Positional Accuracy:	G & J Paul 7/35/10/*G/0112 100 15 Wellpts Adj To Kirton Brook Environment Agency, Anglian Region General Agriculture: Transfer Between Sources Water may be abstracted from a single point Groundwater Not Supplied Not Supplied Glacial Sand and Gravel; Status: Perpetuity 01 April 31 October 1st April 2006 Not Supplied Located by supplier to within 10m	A24NE (NE)	1439	2	626900 240400
	Water Abstractions Operator: Licence Number: Permit Version: Location: Authority: Abstraction Type: Source: Daily Rate (m3): Yearly Rate (m3): Details: Authorised Start: Authorised Start: Authorised End: Permit Start Date: Permit End Date: Positional Accuracy:	G & J Paul 7/35/10/*S/0005 2 From Kirton Brook To Res Environment Agency, Anglian Region General Agriculture: Spray Irrigation - Storage Water may be abstracted from a single point Surface Not Supplied Not Supplied Not Supplied O1 October 30 April 1st April 2007 Not Supplied Located by supplier to within 10m	A24NE (NE)	1479	2	626900 240450
	Water Abstractions Operator: Licence Number: Permit Version: Location: Authority: Abstraction Type: Source: Daily Rate (m3): Yearly Rate (m3): Details: Authorised Start: Authorised Start: Authorised End: Permit Start Date: Permit End Date: Positional Accuracy:	G & J Paul 7/35/10/*S/0005 2 From Kirton Brook To Res Environment Agency, Anglian Region General Agriculture: Spray Irrigation - Storage Water may be abstracted from a single point Surface Not Supplied Not Supplied Not Supplied O1 May 30 September 1st April 2007 Not Supplied Located by supplier to within 10m	A24NE (NE)	1479	2	626900 240450
	Water Abstractions Operator: Licence Number: Permit Version: Location: Authority: Abstraction Type: Source: Daily Rate (m3): Yearly Rate (m3): Details: Authorised Start: Authorised Start: Authorised End: Permit Start Date: Permit End Date: Positional Accuracy:	G & J Paul 7/35/10/*S/0005 1 From Kirton Brook To Res Environment Agency, Anglian Region General Agriculture: Spray Irrigation - Storage Water may be abstracted from a single point Surface Not Supplied Not Supplied Status: Perpetuity 01 October 30 April 27th October 1975 Not Supplied Located by supplier to within 10m	A24NE (NE)	1479	2	626900 240450

Map ID		Details	Quadrant Reference (Compass Direction)	Estimated Distance From Site	Contact	NGR
	Water Abstractions Operator:	G & J Paul	A24NE	1479	2	626900
	Licence Number: Permit Version:	7/35/10/*S/0005 1	(NE)			240450
	Location:	From Kirton Brook To Res				
	Authority: Abstraction:	Environment Agency, Anglian Region General Agriculture: Spray Irrigation - Storage				
	Abstraction Type: Source:	Water may be abstracted from a single point Surface				
	Daily Rate (m3):	Not Supplied				
	Yearly Rate (m3): Details:	Not Supplied Not Supplied				
	Authorised Start: Authorised End:	01 May 30 September				
	Permit Start Date:	27th October 1975				
	Permit End Date: Positional Accuracy:	Not Supplied Located by supplier to within 10m				
	Water Abstractions					
	Operator:	J P Ramsey	(N)	1849	2	625330
	Licence Number: Permit Version:	7/35/10/*G/0021 100				240965
	Location:	Bore At Red House Farm, Bucklesham				
	Authority: Abstraction:	Environment Agency, Anglian Region General Agriculture: Spray Irrigation - Direct				
	Abstraction Type: Source:	Water may be abstracted from a single point Groundwater				
	Daily Rate (m3):	Not Supplied				
	Yearly Rate (m3): Details:	Not Supplied E chalk; Status: Perpetuity				
	Authorised Start: Authorised End:	01 April 31 October				
	Permit Start Date:	1st August 1988				
	Permit End Date: Positional Accuracy:	Not Supplied Located by supplier to within 10m				
	Water Abstractions					
	Operator:	Tarmac Aggregates Limited	(N)	1854	2	625330
	Licence Number: Permit Version:	7/35/10/*G/0126 105				240970
	Location:	Bore At Red House Farm, Bucklesham				
	Authority: Abstraction:	Environment Agency, Anglian Region General Agriculture: Spray Irrigation - Direct				
	Abstraction Type: Source:	Water may be abstracted from a single point Groundwater				
	Daily Rate (m3):	Not Supplied				
	Yearly Rate (m3): Details:	Not Supplied Red House Farm Bucklesham Ipswich				
	Authorised Start: Authorised End:	01 April 31 October				
	Permit Start Date:	26th October 2015				
	Permit End Date: Positional Accuracy:	Not Supplied Located by supplier to within 10m				
	Water Abstractions					
	Operator:	Tarmac Aggregates Limited	(N)	1854	2	625330
	Licence Number: Permit Version:	7/35/10/*G/0126 105				240970
	Location: Authority:	Bore, Red House Fm, Bucklesham Environment Agency, Anglian Region				
	Abstraction:	Extractive: Mineral Washing				
	Abstraction Type: Source:	Water may be abstracted from a single point Groundwater				
	Daily Rate (m3): Yearly Rate (m3):	Not Supplied Not Supplied				
	Details:	Red House Farm Bucklesham Ipswich				
	Authorised Start: Authorised End:	01 January 31 December				
	Permit Start Date: Permit End Date:	26th October 2015				
		Not Supplied Located by supplier to within 10m				

Map ID		Details	Quadrant Reference (Compass Direction)	Estimated Distance From Site	Contact	NGR
	Water Abstractions					
	Operator: Licence Number: Permit Version: Location:	Lafarge Aggregates Ltd 7/35/10/*G/0126 104 Bore At Red House Farm, Bucklesham	(N)	1854	2	625330 240970
	Authority: Abstraction: Abstraction Type: Source: Daily Rate (m3): Yearly Rate (m3): Details: Authorised Start:	Environment Agency, Anglian Region General Agriculture: Spray Irrigation - Direct Water may be abstracted from a single point Groundwater Not Supplied Not Supplied Red House Farm Bucklesham Ipswich O1 April				
	Authorised End: Permit Start Date: Permit End Date: Positional Accuracy:	31 October 26th September 2013 Not Supplied Located by supplier to within 10m				
	Water Abstractions					
	Operator: Licence Number: Permit Version: Location: Authority: Abstraction Type: Source: Daily Rate (m3): Yearly Rate (m3): Details: Authorised Start: Authorised Start: Authorised End: Permit Start Date: Permit End Date: Positional Accuracy:	Lafarge Aggregates Ltd 7/35/10/*G/0126 104 Bore, Red House Fm, Bucklesham Environment Agency, Anglian Region Extractive: Mineral Washing Water may be abstracted from a single point Groundwater Not Supplied Not Supplied Red House Farm Bucklesham Ipswich 01 January 31 December 26th September 2013 Not Supplied Located by supplier to within 10m	(N)	1854	2	625330 240970
	Water Abstractions					
	Operator: Licence Number: Permit Version: Location: Authority: Abstraction: Abstraction Type: Source: Daily Rate (m3): Details: Authorised Start: Authorised Start: Authorised End: Permit Start Date: Permit End Date:	Lafarge Aggregates Ltd 7/35/10/*G/0126 103 Bore, Red House Fm, Bucklesham Environment Agency, Anglian Region Extractive: Mineral Washing Water may be abstracted from a single point Groundwater Not Supplied Not Supplied Red House Farm Bucklesham Ipswich 01 January 31 December 24th April 2007 Not Supplied Located by supplier to within 10m	(N)	1854	2	625330 240970
	Operator:	Lafarge Aggregates Ltd	(N)	1854	2	625330
	Licence Number: Permit Version: Location: Authority: Abstraction Type: Source: Daily Rate (m3): Yearly Rate (m3): Details: Authorised Start: Authorised Start: Authorised End: Permit Start Date: Permit End Date:	Latage Aggregates Ltd         7/35/10/*G/0126         103         Bore At Red House Farm, Bucklesham         Environment Agency, Anglian Region         General Agriculture: Spray Irrigation - Direct         Water may be abstracted from a single point         Groundwater         Not Supplied         Red House Farm Bucklesham Ipswich         01 April         31 October         24th April 2007         Not Supplied         Located by supplier to within 10m	(14)	1004	2	240970

Map ID		Details	Quadrant Reference (Compass Direction)	Estimated Distance From Site	Contact	NGR
	Water Abstractions Operator: Licence Number: Permit Version: Location: Authority: Abstraction: Abstraction Type: Source: Daily Rate (m3): Yearly Rate (m3): Details: Authorised Start: Authorised Start: Authorised End: Permit Start Date: Permit End Date:	Lafarge Aggregates Ltd 7/35/10/*G/0126 102 Bore, Red House Fm, Bucklesham Environment Agency, Anglian Region General Agriculture: Spray Irrigation - Direct Water may be abstracted from a single point Groundwater Not Supplied Not Supplied Red House Farm Bucklesham Ipswich 01 April 31 October 13th December 2004 Not Supplied	(N)	1854	2	625330 240970
	Water Abstractions Operator: Licence Number: Permit Version: Location: Authority: Abstraction Type: Source: Daily Rate (m3): Yearly Rate (m3): Details: Authorised Start: Authorised End: Permit Start Date: Permit End Date:	Located by supplier to within 10m Lafarge Aggregates Ltd 7/35/10/*G/0126 102 Bore, Red House Fm, Bucklesham Environment Agency, Anglian Region Extractive: Mineral Washing Water may be abstracted from a single point Groundwater Not Supplied Not Supplied Red House Farm Bucklesham Ipswich 01 January 31 December 13th December 2004 Not Supplied Located by supplier to within 10m	(N)	1854	2	625330 240970
	Water Abstractions Operator: Licence Number: Permit Version: Location: Authority: Abstraction Type: Source: Daily Rate (m3): Yearly Rate (m3): Details: Authorised Start: Authorised Start: Authorised End: Permit Start Date: Permit End Date: Positional Accuracy:	Lafarge Aggregates Ltd 7/35/10/*G/0126 101 Bore, Red House Fm, Bucklesham Environment Agency, Anglian Region General Agriculture: Spray Irrigation - Direct Water may be abstracted from a single point Groundwater Not Supplied Not Supplied Red House Farm Bucklesham Ipswich Suffolk 01 April 31 October 23rd August 2004 Not Supplied Located by supplier to within 10m	(N)	1854	2	625330 240970
	Water Abstractions Operator: Licence Number: Permit Version: Location: Authority: Abstraction Type: Source: Daily Rate (m3): Yearly Rate (m3): Yearly Rate (m3): Details: Authorised Start: Authorised Start: Authorised End: Permit Start Date: Permit End Date: Positional Accuracy:	R F Ramsey 7/35/10/*G/0126 100 Bore, Red House Fm, Bucklesham Environment Agency, Anglian Region General Agriculture: Spray Irrigation - Direct Water may be abstracted from a single point Groundwater Not Supplied Not Supplied E chalk; Status: Perpetuity 01 April 31 October 1st January 1988 Not Supplied Located by supplier to within 10m	(N)	1854	2	625330 240970

Map ID	Details	Quadrant Reference (Compass Direction)	Estimated Distance From Site	Contact	NGR
	Water AbstractionsOperator:Goslings Farms,Licence Number:7/35/10/*s/063Permit Version:Not SuppliedLocation:Reservoirs, LITTLE COVERTAuthority:Environment Agency, Anglian RegionAbstraction:Spray IrrigationAbstraction Type:Not SuppliedSource:StreamDaily Rate (m3):13Yearly Rate (m3):545000Details:Status: PerpetuityAuthorised Start:Not SuppliedAuthorised End:Not SuppliedPermit End Date:Not SuppliedPermit End Date:Not SuppliedPositional Accuracy:Located by supplier to within 10m	(S)	1993	2	626330 236860
	Groundwater Vulnerability         Soil Classification:       Soils of High Leaching Potential (H2) - Deep, permeable, coarse textured so which readily transmit a wide range of pollutants because of their rapid drainage and low attenuation potential         Map Sheet:       Sheet 33 East Suffolk         Scale:       1:100,000	uils A13SW (N)	0	2	626032 239044
	Drift Deposits None Bedrock Aquifer Designations Aquifer Designations	A400W			000000
	Aquifer Designation:       Principal Aquifer         Superficial Aquifer Designations         Aquifer Designation:       Secondary Aquifer - A	A13SW (N) A13SW (N)	0	1	626032 239044 626032 239044
	Extreme Flooding from Rivers or Sea without Defences None Flooding from Rivers or Sea without Defences				203044
	None Areas Benefiting from Flood Defences None				
	Flood Water Storage Areas None Flood Defences				
5	None         OS Water Network Lines         Watercourse Form:       Inland river         Watercourse Length:       555.5         Watercourse Level:       On ground surface         Permanent:       True         Watercourse Name:       Not Supplied         Catchment Name:       Deben         Primacy:       1	A13SW (SW)	74	3	625901 238867
6	OS Water Network Lines Watercourse Form: Inland river Watercourse Length: 4.7 Watercourse Level: Underground Permanent: True Watercourse Name: Not Supplied Catchment Name: Deben Primacy: 1	A13SW (W)	108	3	625722 239001
7	OS Water Network Lines         Watercourse Form:       Inland river         Watercourse Length:       280.6         Watercourse Level:       On ground surface         Permanent:       True         Watercourse Name:       Not Supplied         Catchment Name:       Deben         Primacy:       1	A13SW (W)	111	3	625718 239004

### Agency & Hydrological

Map ID	Details	Quadrant Reference (Compass Direction)	Estimated Distance From Site	Contact	NGR
8	OS Water Network Lines Watercourse Form: Inland river Watercourse Length: 389.4 Watercourse Level: On ground surface Permanent: True Watercourse Name: Not Supplied Catchment Name: Deben Primacy: 1	A8NE (S)	229	3	626176 238637
9	OS Water Network Lines Watercourse Form: Inland river Watercourse Length: 532.4 Watercourse Level: On ground surface Permanent: True Watercourse Name: Not Supplied Catchment Name: Deben Primacy: 1	A14NW (NE)	399	3	626493 239354
10	OS Water Network Lines         Watercourse Form:       Lake         Watercourse Length:       5.5         Watercourse Level:       On ground surface         Permanent:       True         Watercourse Name:       Not Supplied         Catchment Name:       Deben         Primacy:       1	A8NW (SW)	483	3	625704 238503
11	OS Water Network Lines         Watercourse Form:       Inland river         Watercourse Length:       6.0         Watercourse Level:       On ground surface         Permanent:       True         Watercourse Name:       Not Supplied         Catchment Name:       Deben         Primacy:       1	A8NW (SW)	485	3	625709 238498
12	OS Water Network Lines         Watercourse Form:       Inland river         Watercourse Length:       1.8         Watercourse Level:       On ground surface         Permanent:       True         Watercourse Name:       Not Supplied         Catchment Name:       Deben         Primacy:       1	A8NW (SW)	487	3	625705 238497
13	OS Water Network Lines Watercourse Form: Inland river Watercourse Length: 407.7 Watercourse Level: On ground surface Permanent: True Watercourse Name: Not Supplied Catchment Name: Deben Primacy: 1	A8NW (SW)	489	3	625703 238497
14	OS Water Network Lines Watercourse Form: Inland river Watercourse Length: 29.4 Watercourse Level: On ground surface Permanent: True Watercourse Name: Not Supplied Catchment Name: Deben Primacy: 1	A12SW (W)	520	3	625330 238871
15	OS Water Network Lines Watercourse Form: Lake Watercourse Length: 43.8 Watercourse Level: On ground surface Permanent: True Watercourse Name: Not Supplied Catchment Name: Deben Primacy: 1	A12SW (W)	527	3	625332 238842
16	OS Water Network Lines         Watercourse Form:       Inland river         Watercourse Length:       601.6         Watercourse Level:       On ground surface         Permanent:       True         Watercourse Name:       Not Supplied         Catchment Name:       Deben         Primacy:       1	A12SW (W)	540	3	625335 238800

### Agency & Hydrological

Map ID	Details	Quadrant Reference (Compass Direction)	Estimated Distance From Site	Contact	NGR
17	OS Water Network Lines Watercourse Form: Inland river Watercourse Length: 297.4 Watercourse Level: On ground surface Permanent: True Watercourse Name: Not Supplied Catchment Name: Deben Primacy: 1	A8SW (S)	785	3	625961 238057
18	OS Water Network Lines Watercourse Form: Inland river Watercourse Length: 462.9 Watercourse Level: On ground surface Permanent: True Watercourse Name: Not Supplied Catchment Name: Deben Primacy: 1	A14NE (E)	799	3	627030 239150
19	OS Water Network Lines         Watercourse Form:       Inland river         Watercourse Length:       91.0         Watercourse Level:       On ground surface         Permanent:       True         Watercourse Name:       Not Supplied         Catchment Name:       Deben         Primacy:       1	A7SE (SW)	844	3	625592 238136
20	OS Water Network Lines Watercourse Form: Inland river Watercourse Length: 209.6 Watercourse Level: On ground surface Permanent: True Watercourse Name: Not Supplied Catchment Name: Deben Primacy: 1	A7SE (SW)	846	3	625446 238245
21	OS Water Network Lines         Watercourse Form:       Inland river         Watercourse Length:       54.2         Watercourse Level:       On ground surface         Permanent:       True         Watercourse Name:       Not Supplied         Catchment Name:       Deben         Primacy:       1	A19SE (NE)	888	3	626822 239716
22	OS Water Network Lines         Watercourse Form:       Inland river         Watercourse Length:       340.6         Watercourse Level:       On ground surface         Permanent:       True         Watercourse Name:       Not Supplied         Catchment Name:       Deben         Primacy:       1	A4NW (S)	890	3	626392 238008
23	OS Water Network Lines Watercourse Form: Inland river Watercourse Length: 287.8 Watercourse Level: On ground surface Permanent: True Watercourse Name: Not Supplied Catchment Name: Deben Primacy: 1	A19SE (NE)	897	3	626846 239707
24	OS Water Network Lines Watercourse Form: Lake Watercourse Length: 456.0 Watercourse Level: On ground surface Permanent: True Watercourse Name: Loompit Lake Catchment Name: Deben Primacy: 1	A7SE (SW)	901	3	625501 238131
25	OS Water Network Lines Watercourse Form: Lake Watercourse Length: 396.9 Watercourse Level: On ground surface Permanent: True Watercourse Name: Loompit Lake Catchment Name: Deben Primacy: 1	A7SE (SW)	1000	3	625442 238053

### Waste

Map ID		Details	Quadrant Reference (Compass Direction)	Estimated Distance From Site	Contact	NGR
	Historical Landfill S	ites				
26	Licence Holder: Location: Name: Operator Location: Boundary Accuracy: Provider Reference: First Input Date: Last Input Date: Specified Waste Type: EA Waste Ref: Regis Ref: WRC Ref: BGS Ref: Other Ref:		A23SW (N)	969	2	625824 240201
	Licensed Waste Ma	nagement Facilities (Locations)				
27	Licence Number: Location: Operator Name: Operator Location: Authority: Site Category: Licence Status: Issued: Last Modified: Expires: Suspended: Revoked: Surrendered: IPPC Reference: Positional Accuracy:	401743 Walk Farm, Felixstowe Road, Levington, Ipswich, IP10 0LR F G S Agri Ltd Not Supplied Environment Agency - Anglian Region, Eastern Area Anaerobic digestion facility <75,000 tpy Issued 16th September 2014 Not Supplied Not Supplied Not Supplied Not Supplied Not Supplied Not Supplied Not Supplied Not Supplied Located by supplier to within 10m	A17NE (NW)	821	2	625578 239940
	Local Authority Lan	-		_		
	Name:	Suffolk County Council - Has supplied landfill data		0	4	626032 239044
	Local Authority Lan	dfill Coverage				
	Name:	Suffolk Coastal District Council - Had landfill data but passed it to the relevant environment agency		0	5	626032 239044

### Geological

Map ID		Details	Quadrant Reference (Compass Direction)	Estimated Distance From Site	Contact	NGR
	BGS 1:625,000 Soli	d Geology				
	Description:	Neogene To Quaternary Rocks (Undifferentiated)	A13SW (N)	0	1	626032 239044
	BGS Estimated Soil Source: Soil Sample Type: Arsenic Concentration: Cadmium Concentration: Chromium Concentration: Lead Concentration: Nickel Concentration:	British Geological Survey, National Geoscience Information Service Rural Soil <15 mg/kg <1.8 mg/kg 20 - 40 mg/kg	A13SW (N)	0	1	626032 239044
	BGS Estimated Soil	Chemistry				
	Source: Soil Sample Type: Arsenic Concentration: Cadmium Concentration: Chromium Concentration: Lead Concentration: Nickel Concentration:	British Geological Survey, National Geoscience Information Service Rural Soil <15 mg/kg <1.8 mg/kg 40 - 60 mg/kg	A14NW (NE)	361	1	626445 239345
	BGS Estimated Soil Source: Soil Sample Type: Arsenic Concentration: Cadmium Concentration: Chromium Concentration: Lead Concentration: Nickel Concentration:	British Geological Survey, National Geoscience Information Service Rural Soil <15 mg/kg <1.8 mg/kg 40 - 60 mg/kg	A7NE (SW)	423	1	625660 238579
	BGS Estimated Soil Source: Soil Sample Type: Arsenic Concentration: Cadmium Concentration: Chromium Concentration: Lead Concentration: Nickel Concentration:	British Geological Survey, National Geoscience Information Service Rural Soil 15 - 25 mg/kg <1.8 mg/kg 60 - 90 mg/kg	A7SE (SW)	830	1	625438 238271
	BGS Estimated Soil Source: Soil Sample Type: Arsenic Concentration: Cadmium Concentration: Chromium Concentration: Lead Concentration: Nickel Concentration:	British Geological Survey, National Geoscience Information Service Rural Soil <15 mg/kg <1.8 mg/kg 40 - 60 mg/kg	A15NW (E)	852	1	627090 239051
	BGS Estimated Soil Source: Soil Sample Type: Arsenic Concentration: Cadmium Concentration: Chromium Concentration: Lead Concentration: Nickel Concentration:	British Geological Survey, National Geoscience Information Service Rural Soil 15 - 25 mg/kg <1.8 mg/kg 90 - 120 mg/kg	A15SW (E)	862	1	627099 239023

### Geological

Map ID		Details	Quadrant Reference (Compass Direction)	Estimated Distance From Site	Contact	NGR
	BGS Estimated Soil	Chemistry				
	Source: Soil Sample Type: Arsenic Concentration:	British Geological Survey, National Geoscience Information Service Rural Soil 15 - 25 mg/kg	A15SW (E)	863	1	627099 239000
	Cadmium Concentration:	<1.8 mg/kg				
	Chromium Concentration:	90 - 120 mg/kg				
	Lead Concentration: Nickel Concentration:	<100 mg/kg 15 - 30 mg/kg				
	BGS Estimated Soil	Chemistry				
	Source: Soil Sample Type: Arsenic Concentration: Cadmium Concentration: Chromium	British Geological Survey, National Geoscience Information Service Rural Soil <15 mg/kg <1.8 mg/kg 40 - 60 mg/kg	A15SW (E)	864	1	627099 238983
	Concentration: Lead Concentration: Nickel Concentration:	<100 mg/kg <15 mg/kg				
	BGS Recorded Mine	eral Sites				
28	Site Name: Location: Source: Reference: Type: <b>Status:</b> Operator: Operator Location: Periodic Type: Geology: Commodity:	Hill House Coprolite Workings Not Supplied British Geological Survey, National Geoscience Information Service 233560 Opencast <b>Ceased</b> Not Supplied Not Supplied Eccene Thames Group Coprolite Located by supplier to within 10m	A9SW (SE)	803	1	626579 238220
	BGS Recorded Mine	eral Sites				
29	Site Name: Location: Source: Reference: Type: <b>Status:</b> Operator: Operator Location: Periodic Type: Geology: Commodity: Positional Accuracy:	Kirton Hall Sand Pit Not Supplied British Geological Survey, National Geoscience Information Service 213588 Opencast <b>Ceased</b> Not Supplied Not Supplied Neogene Red Crag Formation Sand Located by supplier to within 10m	A19SE (NE)	843	1	626771 239701
	BGS Measured Urb	an Soil Chemistry				
	No data available					
	BGS Urban Soil Che No data available	emistry Averages				
	Coal Mining Affecte	d Areas				
	-	not be affected by coal mining				
	Non Coal Mining Ar	eas of Great Britain				
	No Hazard					
	Potential for Collap	sible Ground Stability Hazards				
	Hazard Potential: Source:	Very Low British Geological Survey, National Geoscience Information Service	A13SW (N)	0	1	626032 239044
	Potential for Compr Hazard Potential: Source:	ressible Ground Stability Hazards No Hazard British Geological Survey, National Geoscience Information Service	A13SW (N)	0	1	626032 239044
	Potential for Ground Hazard Potential: Source:	d Dissolution Stability Hazards No Hazard British Geological Survey, National Geoscience Information Service	A13SW (N)	0	1	626032 239044
	Potential for Lands Hazard Potential: Source:	<b>lide Ground Stability Hazards</b> Very Low British Geological Survey, National Geoscience Information Service	A13SW (N)	0	1	626032 239044

### Geological

Map ID		Details	Quadrant Reference (Compass Direction)	Estimated Distance From Site	Contact	NGR
	Potential for Runni	ng Sand Ground Stability Hazards				
	Hazard Potential: Source:	No Hazard British Geological Survey, National Geoscience Information Service	A13SW (N)	0	1	626032 239044
	Potential for Shrink	ring or Swelling Clay Ground Stability Hazards				
	Hazard Potential: Source:	No Hazard British Geological Survey, National Geoscience Information Service	A13SW (N)	0	1	626032 239044
	Radon Potential - R	adon Affected Areas				
	Affected Area: Source:	The property is in a Lower probability radon area (less than 1% of homes are estimated to be at or above the Action Level). British Geological Survey, National Geoscience Information Service	A13SW (N)	0	1	626032 239044
	Radon Potential - R	adon Protection Measures				
	Protection Measure: Source:	No radon protective measures are necessary in the construction of new dwellings or extensions British Geological Survey, National Geoscience Information Service	A13SW (N)	0	1	626032 239044

### **Industrial Land Use**

Map ID		Details	Quadrant Reference (Compass Direction)	Estimated Distance From Site	Contact	NGR
	Contemporary Trad	e Directory Entries				
30	Name: Location: Classification: <b>Status:</b> Positional Accuracy:	Raf Cars Croft Cottage, Innocence Lane, Kirton, Ipswich, IP10 0PL Car Dealers - Used Active Automatically positioned to the address	A13NE (N)	25	-	626066 239248
	Contemporary Trad	e Directory Entries				
31	Name: Location: Classification: <b>Status:</b> Positional Accuracy:	Boat Gear Direct The Gun Shed, Levington, Ipswich, IP10 0LP Chain Manufacturers & Distributors Active Automatically positioned to the address	A17SW (NW)	865	-	625061 239455
	Contemporary Trad	e Directory Entries				
31	Name: Location: Classification: <b>Status:</b> Positional Accuracy:	E Y E Marine Ltd The Gun Shed, Levington, Ipswich, Suffolk, IP10 0LP Chain Manufacturers & Distributors <b>Active</b> Automatically positioned to the address	A17SW (NW)	865	-	625061 239455
	Points of Interest -	Manufacturing and Production				
32	Name: Location: Category: Class Code: Positional Accuracy:	Stratton Hall Solar Park - Solar Photovoltaics (DECC) Walk Farm, Croft Lane, Stratton Hall, Ipswich, Suffolk, IP10 0LR Industrial Features Energy Production Positioned to address or location	A17NE (NW)	761	6	625648 239912

### Sensitive Land Use

Map ID		Details	Quadrant Reference (Compass Direction)	Estimated Distance From Site	Contact	NGR
33	Areas of Outstandin Name: Multiple Areas: Total Area (m2): Designation Date: Source:	ng Natural Beauty Suffolk Coast & Heaths Y 405373333.83 30th March 1970 Natural England	A8NW (S)	413	7	625840 238488
34	Environmentally Se Name: Multiple Areas: Total Area (m2): Source:	<b>nsitive Areas</b> Suffolk River Valleys (decommissioned) Y 10017140.91 Natural England	A13SW (SW)	225	7	625780 238761
35	Nitrate Vulnerable 2 Name: Description: Source:	Zones Bucklesham Mill River Nvz Surface Water Environment Agency, Head Office	A13SW (N)	0	8	626032 239044
36	Nitrate Vulnerable Z Name: Description: Source:	Zones Sandlings And Chelmsford Groundwater Environment Agency, Head Office	A13SW (N)	0	8	626032 239044
37	Ramsar Sites Name: Multiple Areas: Total Area (m2): Source: Reference: Designation Date:	Stour And Orwell Estuaries Y 36725655.61 Natural England UK11067 Not Supplied	A2NE (SW)	959	7	625544 238029
38	Designation Date: Date Type: Designation Details: Designation Date: Date Type: Designation Data: Date Type: Designation Date: Date Type: Designation Data: Designation Data: Designation Data: Designation Data: Designation Data: Date Type: Designation Details: Designation Details: Designation Date: Date Type:	Orwell Estuary N 13355269.19 Natural England 1002511 Area Of Outstanding Natural Beauty 9th April 2003 Notified Environmentally Sensitive Area 9th April 2003 Notified Local Nature Reserve 9th April 2003 Notified	A2NE (SW)	959	7	625544 238029
39	Special Protection / Name: Multiple Areas: Total Area (m2): Source: Reference: Designation Date:	Areas Stour And Orwell Estuaries Y 36726577.76 Natural England UK9009121 Not Supplied	A2NE (SW)	957	7	625546 238030

Agency & Hydrological	Version	Update Cycle
Contaminated Land Register Entries and Notices		
Babergh District Council - Environmental Services	June 2014	Annual Rolling Update
Tendring District Council - Environmental Services	March 2014	Annual Rolling Update
Suffolk Coastal District Council - Environmental Health Department	March 2015	Annual Rolling Update
Discharge Consents Environment Agency - Anglian Region	April 2018	Quarterly
Enforcement and Prohibition Notices		
Environment Agency - Anglian Region	March 2013	As notified
Integrated Pollution Controls		
Environment Agency - Anglian Region	October 2008	Variable
Integrated Pollution Prevention And Control		
Environment Agency - Anglian Region	April 2018	Quarterly
Local Authority Integrated Pollution Prevention And Control		
Suffolk Coastal District Council - Environmental Health Department	April 2014	Variable
Tendring District Council - Environmental Services	December 2015	Variable
Babergh District Council - Environmental Services	June 2014	Variable
Local Authority Pollution Prevention and Controls		
Suffolk Coastal District Council - Environmental Health Department	April 2014	Annual Rolling Update
Tendring District Council - Environmental Services	December 2015	Annual Rolling Update
Babergh District Council - Environmental Services	June 2014	Annual Rolling Update
Local Authority Pollution Prevention and Control Enforcements		
Suffolk Coastal District Council - Environmental Health Department	April 2014	Variable
Tendring District Council - Environmental Services	December 2015	Variable
Babergh District Council - Environmental Services	June 2014	Variable
Nearest Surface Water Feature		
Ordnance Survey	September 2017	
Pollution Incidents to Controlled Waters		
Environment Agency - Anglian Region	September 1999	Not Applicable
Prosecutions Relating to Authorised Processes		
Environment Agency - Anglian Region	March 2013	As notified
Prosecutions Relating to Controlled Waters		
Environment Agency - Anglian Region	March 2013	As notified
Registered Radioactive Substances		
Environment Agency - Anglian Region	January 2015	
River Quality		
Environment Agency - Head Office	November 2001	Not Applicable
River Quality Biology Sampling Points		
Environment Agency - Head Office	July 2012	Annually
River Quality Chemistry Sampling Points		
Environment Agency - Head Office	July 2012	Annually
Substantiated Pollution Incident Register		
Environment Agency - Anglian Region - Eastern Area	April 2018	Quarterly
Water Abstractions		
Environment Agency - Anglian Region	April 2018	Quarterly
Water Industry Act Referrals		
Environment Agency - Anglian Region	October 2017	Quarterly
Groundwater Vulnerability		
Environment Agency - Head Office	April 2015	Not Applicable
Drift Deposits		
Environment Agency - Head Office	January 1999	Not Applicable

Agency & Hydrological	Version	Update Cycle
Bedrock Aquifer Designations		
British Geological Survey - National Geoscience Information Service	August 2015	As notified
Superficial Aquifer Designations		
British Geological Survey - National Geoscience Information Service	August 2015	As notified
Source Protection Zones		
Environment Agency - Head Office	January 2018	Quarterly
Extreme Flooding from Rivers or Sea without Defences		
Environment Agency - Head Office	May 2018	Quarterly
Flooding from Rivers or Sea without Defences		
Environment Agency - Head Office	May 2018	Quarterly
Areas Benefiting from Flood Defences		
Environment Agency - Head Office	May 2018	Quarterly
Flood Water Storage Areas		
Environment Agency - Head Office	May 2018	Quarterly
Flood Defences		
Environment Agency - Head Office	May 2018	Quarterly
OS Water Network Lines		
Ordnance Survey	May 2018	Quarterly
Surface Water 1 in 30 year Flood Extent		
Environment Agency - Head Office	October 2013	As notified
Surface Water 1 in 100 year Flood Extent		
Environment Agency - Head Office	October 2013	As notified
Surface Water 1 in 1000 year Flood Extent		
Environment Agency - Head Office	October 2013	As notified
Surface Water Suitability		
Environment Agency - Head Office	October 2013	As notified
BGS Groundwater Flooding Susceptibility		
British Geological Survey - National Geoscience Information Service	May 2013	As notified

Waste	Version	Update Cycle
BGS Recorded Landfill Sites		
British Geological Survey - National Geoscience Information Service	June 1996	Not Applicable
Historical Landfill Sites		
Environment Agency - Head Office	April 2018	Quarterly
Integrated Pollution Control Registered Waste Sites Environment Agency - Anglian Region	October 2008	Not Applicable
Licensed Waste Management Facilities (Landfill Boundaries)		
Environment Agency - Anglian Region - Eastern Area	April 2018	Quarterly
Licensed Waste Management Facilities (Locations)		
Environment Agency - Anglian Region - Eastern Area	April 2018	Quarterly
Local Authority Landfill Coverage		
Babergh District Council - Environmental Services	May 2000	Not Applicable
Essex County Council	May 2000	Not Applicable
Suffolk Coastal District Council - Environmental Health Department	May 2000	Not Applicable
Suffolk County Council	May 2000	Not Applicable
Tendring District Council	May 2000	Not Applicable
Local Authority Recorded Landfill Sites		
Babergh District Council - Environmental Services	May 2000	Not Applicable
Suffolk Coastal District Council - Environmental Health Department	May 2000	Not Applicable
Suffolk County Council	May 2000	Not Applicable
Tendring District Council	May 2000	Not Applicable
Essex County Council	November 2004	Not Applicable
Potentially Infilled Land (Non-Water)		
Landmark Information Group Limited	December 1999	Not Applicable
Potentially Infilled Land (Water)		
Landmark Information Group Limited	December 1999	Not Applicable
Registered Landfill Sites		
Environment Agency - Anglian Region - Eastern Area	March 2003	Not Applicable
Registered Waste Transfer Sites		
Environment Agency - Anglian Region - Eastern Area	March 2003	Not Applicable
Registered Waste Treatment or Disposal Sites		
Environment Agency - Anglian Region - Eastern Area	March 2003	Not Applicable
Hazardous Substances	Version	Update Cycle
Control of Major Accident Hazards Sites (COMAH)	April 2018	Bi-Annually
Health and Safety Executive	April 2018	DI-Annualiy
Explosive Sites Health and Safety Executive	March 2017	Variable
Notification of Installations Handling Hazardous Substances (NIHHS)		
Health and Safety Executive	November 2000	Not Applicable
Planning Hazardous Substance Enforcements		
Suffolk County Council - Environment and Transport	February 2006	Annual Rolling Update
Babergh District Council - Planning Department	February 2016	Variable
Essex County Council	February 2016	Variable
Suffolk Coastal District Council	February 2016	Variable
Tendring District Council	January 2016	Variable
Planning Hazardous Substance Consents		
Suffolk County Council - Environment and Transport	February 2006	Annual Rolling Update
Babergh District Council - Planning Department	February 2016	Variable
Essex County Council	February 2016	Variable
Suffolk Coastal District Council	February 2016	Variable
Tendring District Council	January 2016	Variable

Geological	Version	Update Cycle
BGS 1:625,000 Solid Geology		
British Geological Survey - National Geoscience Information Service	January 2009	Not Applicable
BGS Estimated Soil Chemistry		
British Geological Survey - National Geoscience Information Service	October 2015	As notified
BGS Recorded Mineral Sites		
British Geological Survey - National Geoscience Information Service	May 2018	Bi-Annually
CBSCB Compensation District		
Cheshire Brine Subsidence Compensation Board (CBSCB)	August 2011	Not Applicable
Coal Mining Affected Areas		
The Coal Authority - Property Searches	March 2014	As notified
Mining Instability		
Ove Arup & Partners	October 2000	Not Applicable
Non Coal Mining Areas of Great Britain		
British Geological Survey - National Geoscience Information Service	May 2015	Not Applicable
Potential for Collapsible Ground Stability Hazards		
British Geological Survey - National Geoscience Information Service	June 2015	As notified
Potential for Compressible Ground Stability Hazards		
British Geological Survey - National Geoscience Information Service	June 2015	As notified
Potential for Ground Dissolution Stability Hazards		
British Geological Survey - National Geoscience Information Service	June 2015	As notified
Potential for Landslide Ground Stability Hazards		
British Geological Survey - National Geoscience Information Service	June 2015	As notified
Potential for Running Sand Ground Stability Hazards		
British Geological Survey - National Geoscience Information Service	June 2015	As notified
Potential for Shrinking or Swelling Clay Ground Stability Hazards		
British Geological Survey - National Geoscience Information Service	June 2015	As notified
Radon Potential - Radon Affected Areas		
British Geological Survey - National Geoscience Information Service	July 2011	As notified
Radon Potential - Radon Protection Measures		
British Geological Survey - National Geoscience Information Service	July 2011	As notified
Industrial Land Use	Version	Update Cycle
Contemporary Trade Directory Entries		
Thomson Directories	May 2018	Quarterly
Fuel Station Entries		
Catalist Ltd - Experian	August 2018	Quarterly
Gas Pipelines		
National Grid	July 2014	
Points of Interest - Commercial Services		
PointX	June 2018	Quarterly
Points of Interest - Education and Health		
PointX	June 2018	Quarterly
Points of Interest - Manufacturing and Production		
PointX	June 2018	Quarterly
Points of Interest - Public Infrastructure		
PointX	June 2018	Quarterly
Points of Interest - Recreational and Environmental		
PointX	June 2018	Quarterly
Underground Electrical Cables		
National Grid	December 2015	

Sensitive Land Use	Version	Update Cycle
Ancient Woodland		
Natural England	August 2018	Bi-Annually
Areas of Outstanding Natural Beauty		
Natural England	August 2018	Bi-Annually
Environmentally Sensitive Areas		
Natural England	January 2017	
Forest Parks		
Forestry Commission	April 1997	Not Applicable
Local Nature Reserves		
Natural England	February 2018	Bi-Annually
Marine Nature Reserves		
Natural England	January 2018	Bi-Annually
National Nature Reserves		
Natural England	August 2018	Bi-Annually
National Parks		
Natural England	April 2017	Bi-Annually
Nitrate Vulnerable Zones		
Environment Agency - Head Office	December 2017	Bi-Annually
Department for Environment, Food and Rural Affairs (DEFRA - formerly FRCA)	October 2015	
Ramsar Sites		
Natural England	February 2018	Bi-Annually
Sites of Special Scientific Interest		
Natural England	February 2018	Bi-Annually
Special Areas of Conservation		
Natural England	August 2018	Bi-Annually
Special Protection Areas		
Natural England	February 2018	Bi-Annually

A selection of organisations who provide data within this report

Data Supplier	Data Supplier Logo
Ordnance Survey	Map data
Environment Agency	Environment Agency
Scottish Environment Protection Agency	SEP PAR
The Coal Authority	The Coal Authority
British Geological Survey	British Geological Survey
Centre for Ecology and Hydrology	Centre for Ecology & Hydrology NATURAL ENVIRONMENT RESEARCH COUNCIL
Natural Resources Wales	Cyfoeth Naturiol Cymru Natural Resources Wales
Scottish Natural Heritage	SCOTTISH NATURAL HERITAGE
Natural England	NATURAL ENGLAND
Public Health England	With Public Health England
Ove Arup	ARUP
Peter Brett Associates	peterbrett

### **Useful Contacts**

Contact	Name and Address	Contact Details
1	British Geological Survey - Enquiry Service British Geological Survey, Environmental Science Centre, Keyworth, Nottingham, Nottinghamshire, NG12 5GG	Telephone: 0115 936 3143 Fax: 0115 936 3276 Email: enquiries@bgs.ac.uk Website: www.bgs.ac.uk
2	Environment Agency - National Customer Contact Centre (NCCC) PO Box 544, Templeborough, Rotherham, S60 1BY	Telephone: 03708 506 506 Email: enquiries@environment-agency.gov.uk
3	Ordnance Survey Adanac Drive, Southampton, Hampshire, SO16 0AS	Telephone: 03456 05 05 05 Email: customerservices@ordnancesurvey.co.uk Website: www.ordnancesurvey.gov.uk
4	Suffolk County Council St Edmund House, County Hall, Ipswich, Suffolk, IP4 1LZ	Telephone: 01473 583000 Fax: 01473 230240 Website: www.suffolkcc.gov.uk
5	Suffolk Coastal District Council - Environmental Health Department Council Offices, Melton Hill, Woodbridge, Suffolk, IP12 1AU	Telephone: 01394 383789 extn 2238 Fax: 01394 385100 Website: www.suffolkcoastal.gov.uk
6	PointX 7 Abbey Court, Eagle Way, Sowton, Exeter, Devon, EX2 7HY	Website: www.pointx.co.uk
7	Natural England County Hall, Spetchley Road, Worcester, WR5 2NP	Telephone: 0300 060 3900 Email: enquiries@naturalengland.org.uk Website: www.naturalengland.org.uk
8	Environment Agency - Head Office Rio House, Waterside Drive, Aztec West, Almondsbury, Bristol, Avon, BS32 4UD	Telephone: 01454 624400 Fax: 01454 624409
-	Public Health England - Radon Survey, Centre for Radiation, Chemical and Environmental Hazards Chilton, Didcot, Oxfordshire, OX11 0RQ	Telephone: 01235 822622 Fax: 01235 833891 Email: radon@phe.gov.uk Website: www.ukradon.org
-	Landmark Information Group Limited Imperium, Imperial Way, Reading, Berkshire, RG2 0TD	Telephone: 0844 844 9952 Fax: 0844 844 9951 Email: customerservices@landmarkinfo.co.uk Website: www.landmarkinfo.co.uk

Please note that the Environment Agency / Natural Resources Wales / SEPA have a charging policy in place for enquiries.

## **Historical Mapping Legends**

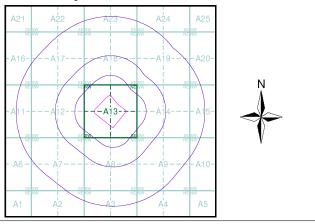
Ordnance	Survey County S	Series 1:10,560	Or	rdnance Surve	y Plan 1	:10,000		1:10,000 Ras	ster Mapp	bing
Grave Pit	el Sand Pit	Other Million Pits	En aller	. Chalk Pit, Clay Pit or Quarry	0 0 0 0 0 0 0 0 0 0 0 0 0 0 0 0 0 0 0	ç∂ Gravel Pit		Gravel Pit		Refuse tip or slag heap
C Quarr	ry Shingle	Orchard		Sand Pit	,   	<ul> <li>Disused Pit</li> <li>or Quarry</li> </ul>		Rock		Rock (scattered)
<u>پ</u> <sup>*</sup> / <sup>*</sup> /	rs	Marsh		Refuse or Slag Heap		Lake, Loch or Pond		Boulders	0 0 0 0	Boulders (scattered)
4 2 5 4 5 4 4 4 4 4 4 4 4 4 4 4 4 4 4 4		107 207 207 127 107 207 207		Dunes	°°°°°	b Boulders	· · · · · · · · · · · · · · · · · · ·	Shingle	Mud	Mud
Mixed Wood	Deciduous	Brushwood	* * *	Coniferous Trees	ဂိုဂို	Non-Coniferous Trees	Sand	Sand		Sand Pit
		and a second sec	<b>ф</b>	Orchard Ω ດ_	Scrub	אן Coppice	*******	Slopes	لللللللللل	Top of cliff Underground
Fir	آتی میگیر Furze	Rough Pasture	ਜ ਜ ਜ	Bracken SMULL	Heath '	, , , , , Rough Grassland		General detail - O∨erhead detail		detail Narrow gauge railway
	row denotes▲ ⊮ of water	Trigonometrical Station	_ <u></u>	Marsh 、、、Y///	Reeds	<u>ے بح</u> ے Saltings	-	Multi-track railway		Single track railway
•	e of Antiquities 🔹 🛧	Bench Mark		Direct	tion of Flow of V	Water	_•_•	County boundary (England only) District, Unitary,	•••••	Ci∨il, parish or community boundary
• Sig	mp, Guide Post, gnal Post rface Level	Well, Spring, Boundary Post		Glasshouse	*	Sand		Metropolitan, London Borough boundary		Constituency boundary
Sketched	Instrum Contou	200		Sloping Masonry	Pylon — — 🗆 — 🖓 Pole	<ul> <li>Electricity</li> <li>Transmission</li> <li>Line</li> </ul>	Q CA * <sup>‡</sup>		۵۵ ۵۵	Non-coniferou trees
Main Roads	Fenced Minor F	Fenced Un-Fenced	Cutting	Embankme		-	ය ↓	Non-coniferous trees (scattered) Coniferous	** **	Coniferous trees Positioned
	Un-Fenced Sunken Road	Raised Road	····			Multiple Track	* *	trees (scattered)	<u>A</u>	tree
an international contraction of the second	Road over Railway	Railway over River	Road ' ' '∏ Under	''' Road // Leve Over Crossi		Single Track Siding, Tramway or Mineral Line	چ چ چ چ	Orchard Rough	K di	or Ösiers
and the second s	Railway over	Level Crossing	-++	+ + + + +		→ Narrow Gauge	ູ ເງິ <i>ໂ</i> , 	Grassland		Heath Marsh, Salt
	Road over	Road over		Geographical Cou	ounty, County E	Borough	00-	Scrub	_ <u>√</u> ∠	Marsh or Reed
	River or Canal Road over	) Stream		or County of City Municipal Boroug Burgh or District	gh, Urban or Ru Council	·	MHW(S)	Water feature Mean high	< MLW(S)	Flow arrows Mean low
//	Stream County Boundary (Geogra	aphical)	· · · · · · · · · · · · · · · · · · ·	Shown only when no	ot coincident with			water (springs) Telephone line	-	water (springs Electricity
	County & Civil Parish Bou	•		_				(where shown) Bench mark	+-	transmission l (with poles)
+·+·+·+	Administrati∨e County & 0	_	Ch (	Boundary Post or Stone Church Club House	PO	Police Station Post Office Public Convenience	← BM 123.45 m	where shown) Point feature	Δ	Triangulation station
	County Borough Boundar		F E Sta F	Fire Engine Station Foot Bridge	PH	Public Convenience Public House Signal Box	•	(e.g. Guide Post or Mile Stone)		Pylon, flare st or lighting tow
Co. Boro. Bdy.				-		-				
Co. Boro. Bdy. Co. Burgh Bdy.	County Burgh Boundary ( Rural District Boundary	Scolland)	GP (	Fountain Guide Post Mile Post	тсв	Spring Telephone Call Box Telephone Call Post	•	Site of (antiquity)		Glasshouse

# **ATKINS**

### Historical Mapping & Photography included:

Mapping Type	Scale	Date	Pg
Suffolk	1:10,560	1886	3
Suffolk	1:10,560	1904	4
Suffolk	1:10,560	1927 - 1928	5
Suffolk	1:10,560	1938	6
Ordnance Survey Plan	1:10,000	1957 - 1958	7
Harwich	1:10,000	1957	8
Ordnance Survey Plan	1:10,000	1970 - 1975	9
Ordnance Survey Plan	1:10,000	1975	10
lpswich	1:10,000	1984	11
Ordnance Survey Plan	1:10,000	1988 - 1989	12
Ordnance Survey Plan	1:10,000	1990	13
10K Raster Mapping	1:10,000	2000	14
10K Raster Mapping	1:10,000	2006	15
VectorMap Local	1:10,000	2018	16

### Historical Map - Slice A



### **Order Details**

 Order Number:
 176558568\_1\_1

 Customer Ref:
 5166065/015

 National Grid Reference:
 626030, 239040

 Slice:
 A

 Site Area (Ha):
 8.95

 Search Buffer (m):
 1000

### Site Details

Site at, Levington, Suffolk

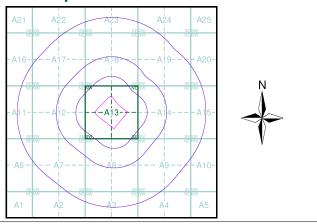




### Historical Mapping & Photography included:

Mapping Type	Scale	Date	Pg
Suffolk	1:10,560	1886	3
Suffolk	1:10,560	1904	4
Suffolk	1:10,560	1927 - 1928	5
Suffolk	1:10,560	1938	6
Ordnance Survey Plan	1:10,000	1957 - 1958	7
Harwich	1:10,000	1957	8
Ordnance Survey Plan	1:10,000	1970 - 1975	9
Ordnance Survey Plan	1:10,000	1975	10
lpswich	1:10,000	1984	11
Ordnance Survey Plan	1:10,000	1988 - 1989	12
Ordnance Survey Plan	1:10,000	1990	13
10K Raster Mapping	1:10,000	2000	14
10K Raster Mapping	1:10,000	2006	15
VectorMap Local	1:10,000	2018	16

### **Russian Map - Slice A**



### **Order Details**

Order Number: 176558568\_1\_1 5166065/015 Customer Ref: National Grid Reference: 626030, 239040 Slice: Α Site Area (Ha): 8.95 Search Buffer (m): 1000

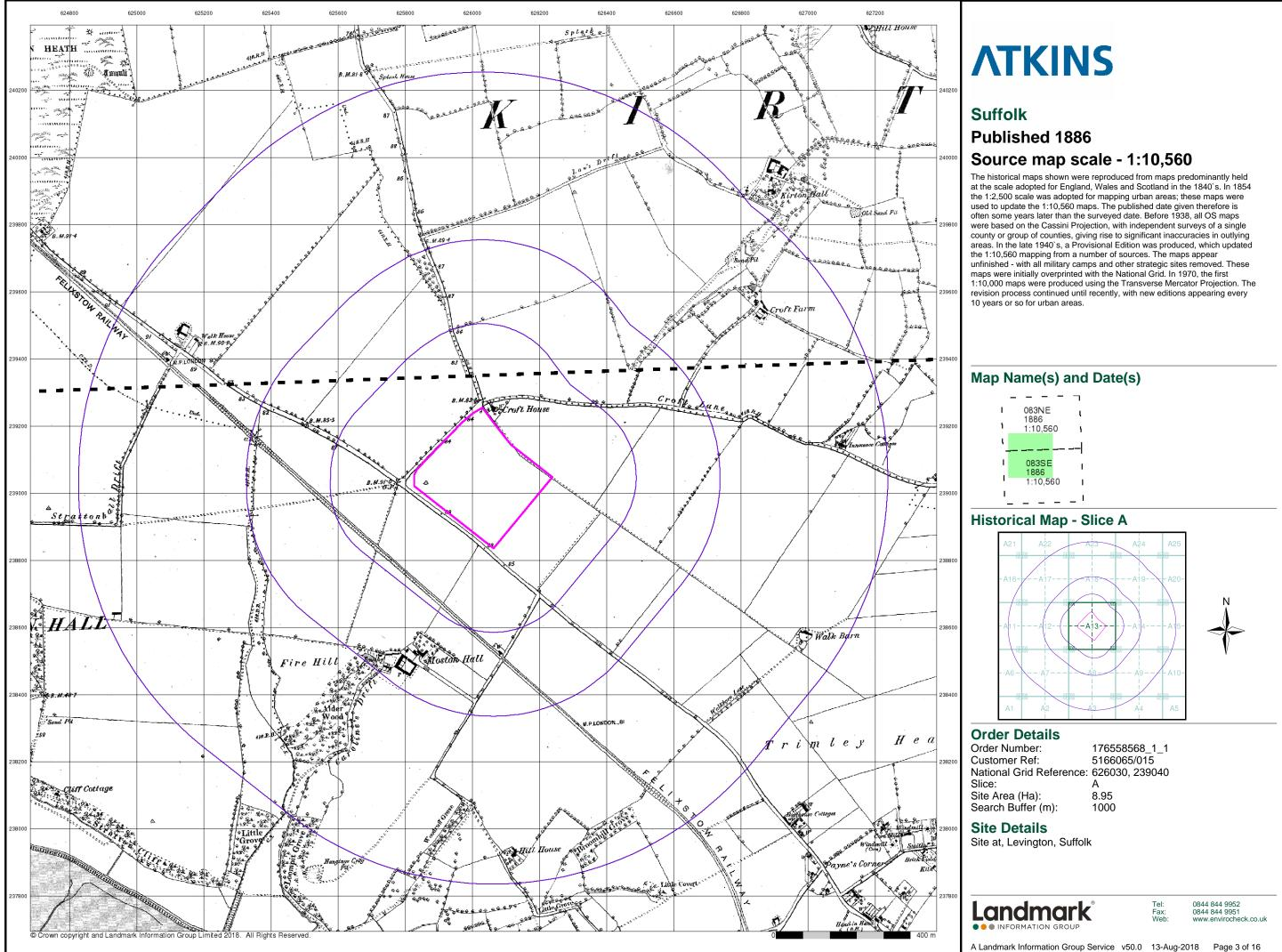
### Site Details

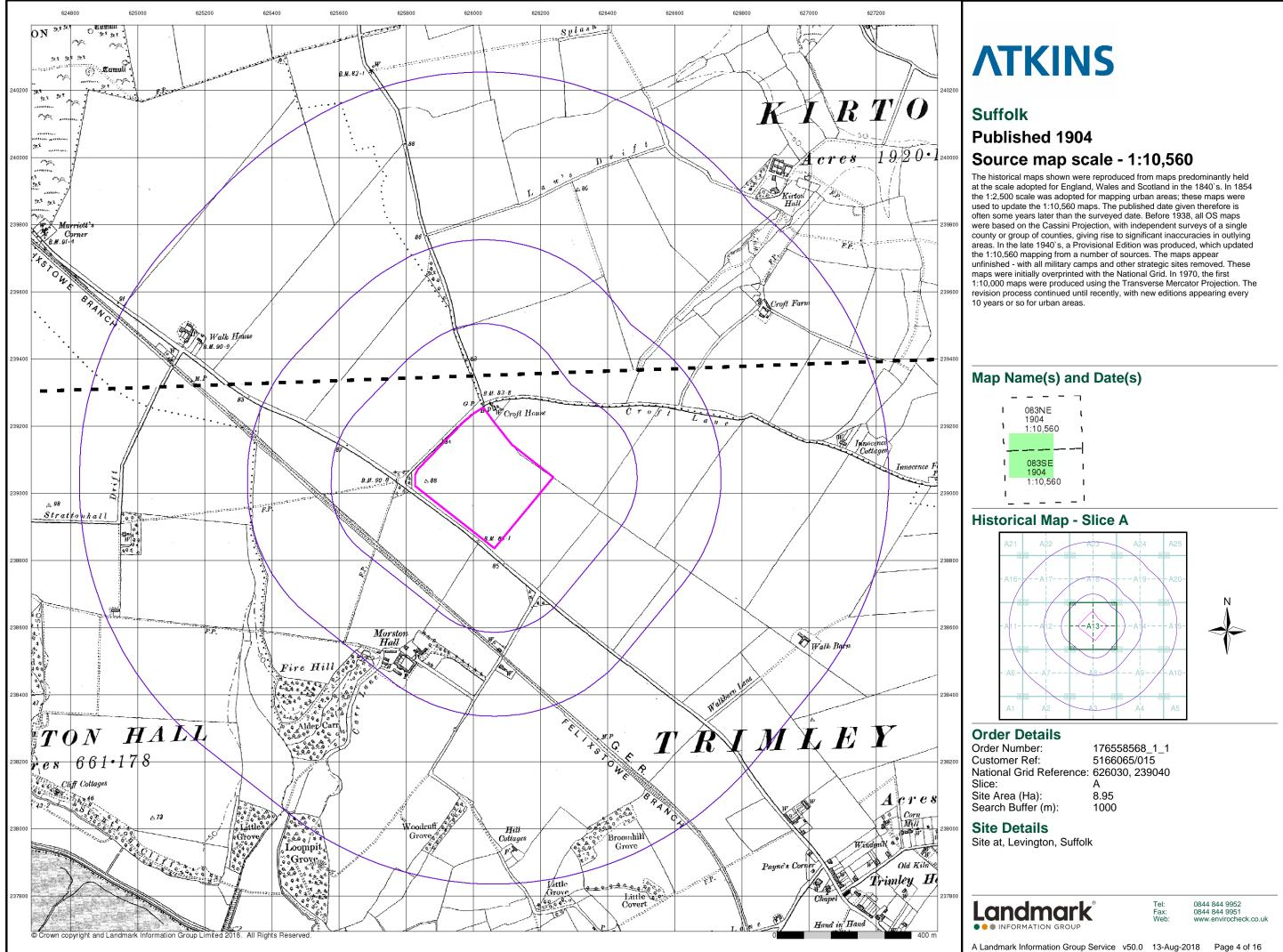
Site at, Levington, Suffolk

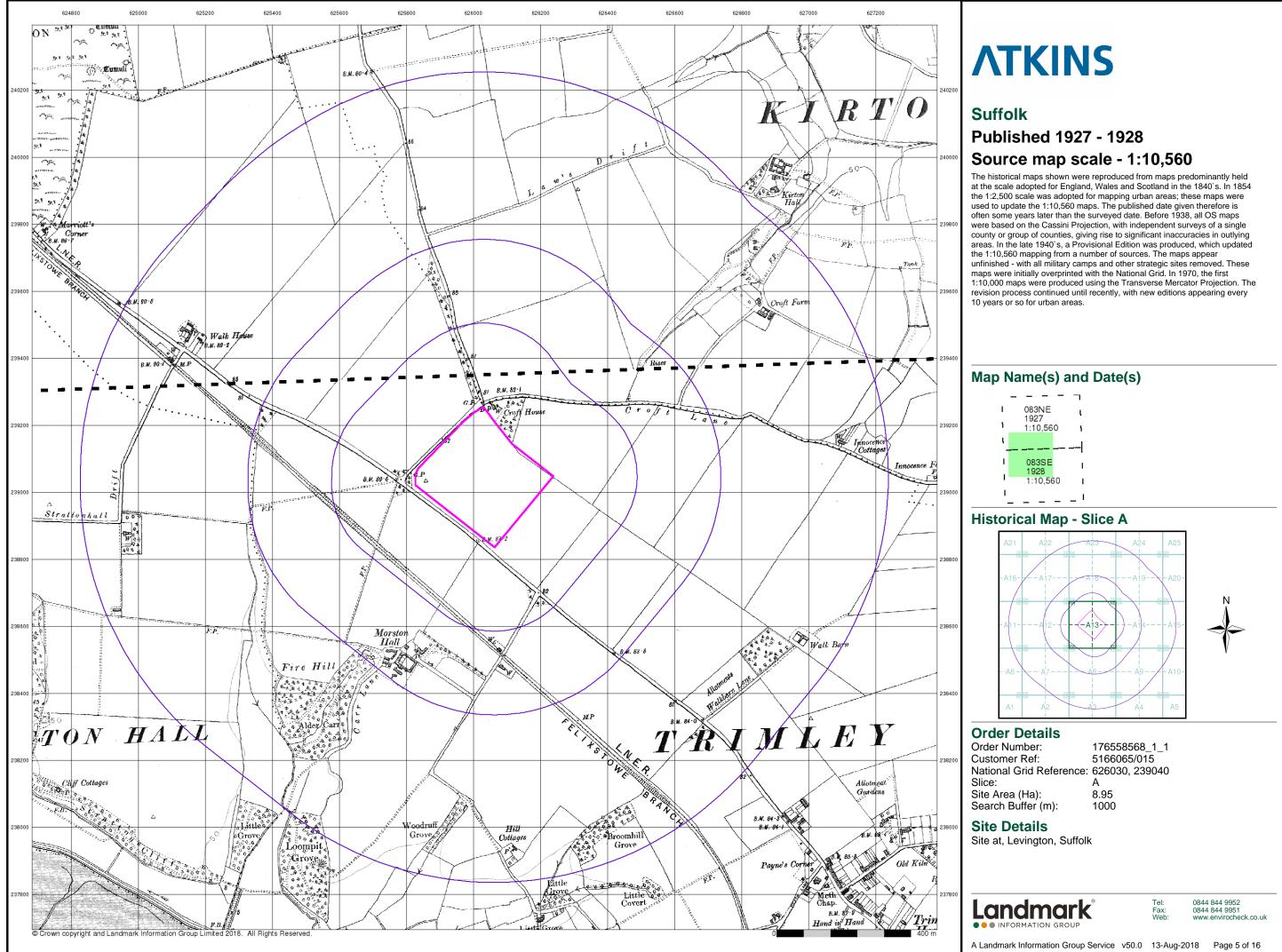


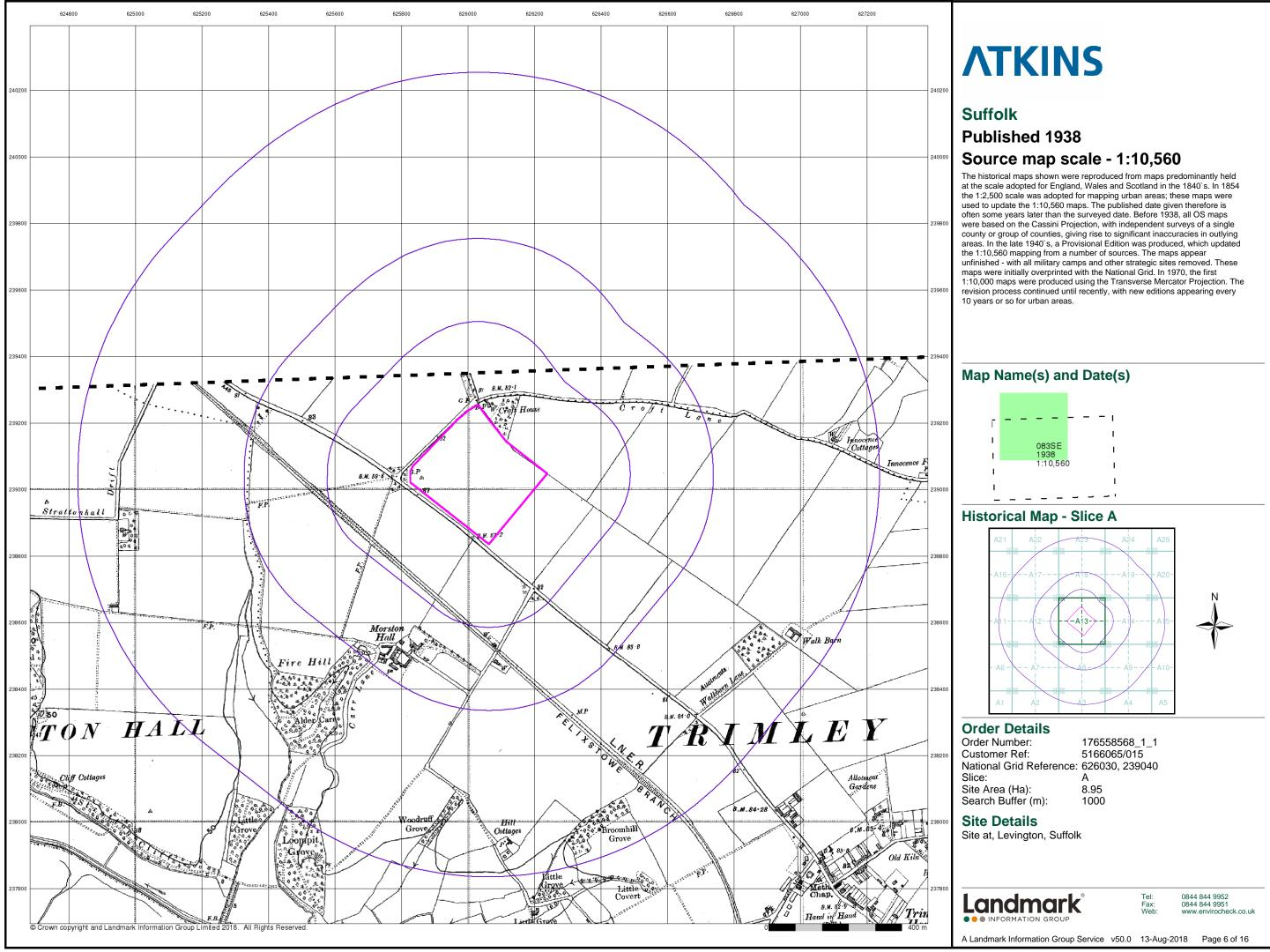
Fax: Web

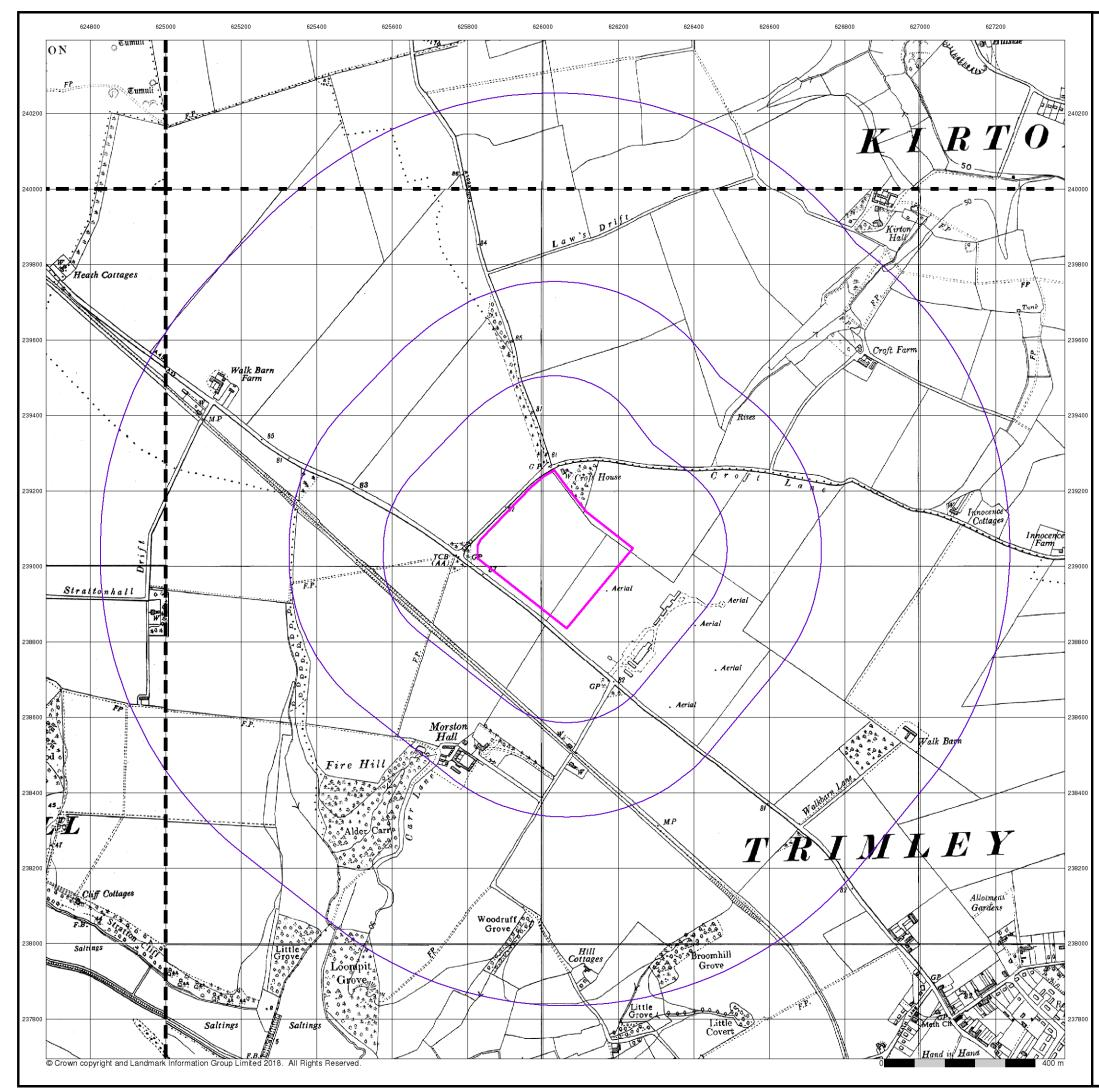
Tel:











### Ordnance Survey Plan Published 1957 - 1958 Source map scale - 1:10,000

The historical maps shown were reproduced from maps predominantly held at the scale adopted for England, Wales and Scotland in the 1840's. In 1854 the 1:2,500 scale was adopted for mapping urban areas; these maps were used to update the 1:10,560 maps. The published date given therefore is often some years later than the surveyed date. Before 1938, all OS maps were based on the Cassini Projection, with independent surveys of a single county or group of counties, giving rise to significant inaccuracies in outlying areas. In the late 1940's, a Provisional Edition was produced, which updated the 1:10,560 mapping from a number of sources. The maps appear unfinished - with all military camps and other strategic sites removed. These maps were initially overprinted with the National Grid. In 1970, the first 1:10,000 maps were produced until recently, with new editions appearing every 10 years or so for urban areas.

### Map Name(s) and Date(s)

 Image: Tm24SW
 Image: Tm24SE

 Image: Tm24SE
 1957

 Image: Tm2560
 1:10,560

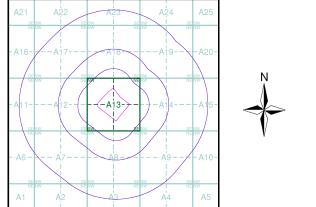
 Image: Tm23NW
 Image: Tm23NE

 Image: Tm23NW
 Image: Tm23NE

 Image: Tm23NW
 Image: Tm23NE

 Image: Tm23NE
 <t

### Historical Map - Slice A



### **Order Details**


Order Number:	176558568_1_1
Customer Ref:	5166065/015
National Grid Reference:	626030, 239040
Slice:	A
Site Area (Ha):	8.95
Search Buffer (m):	1000

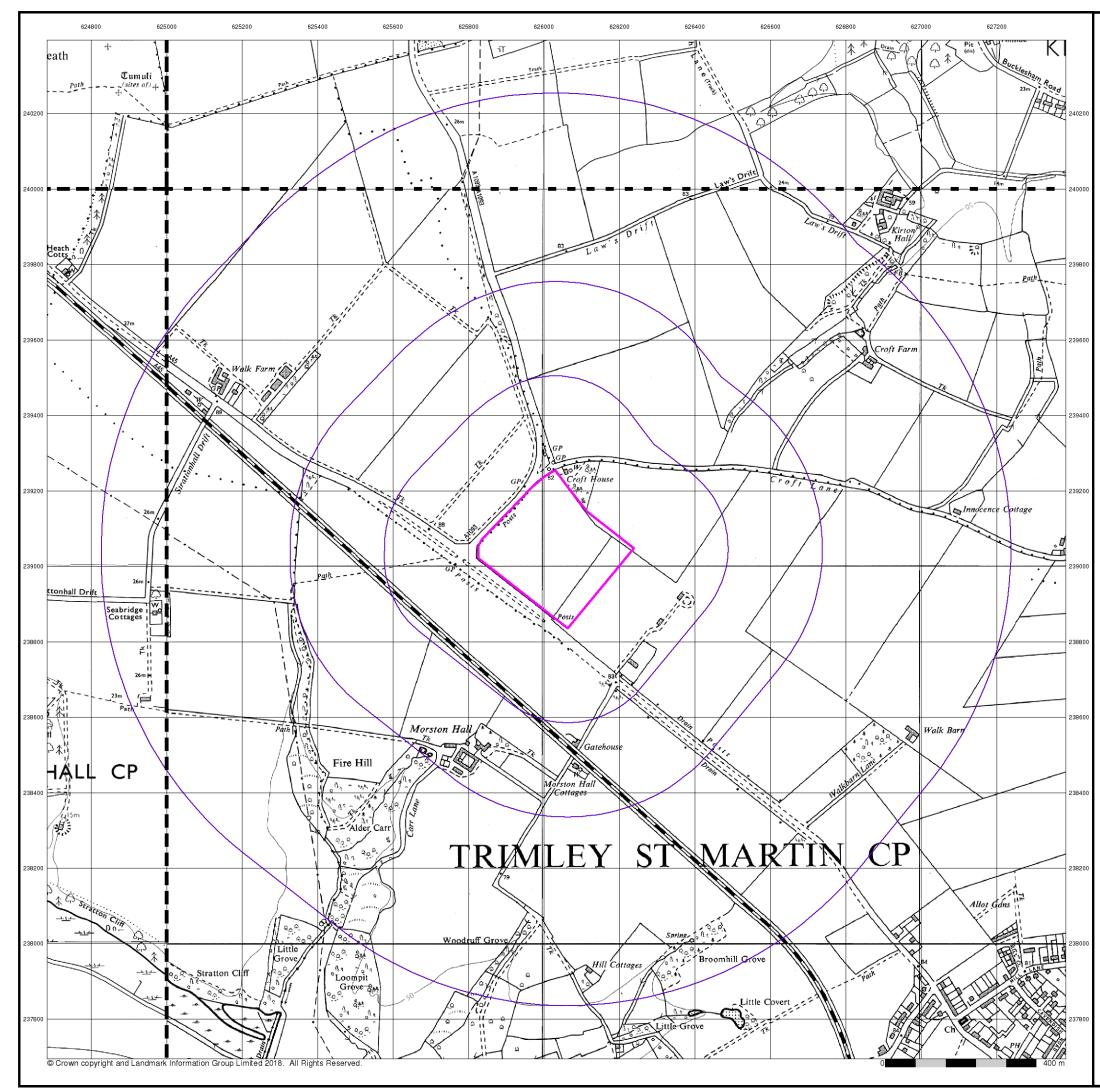
### Site Details

Site at, Levington, Suffolk



Tel: Fax: Web:





### Ordnance Survey Plan Published 1970 - 1975 Source map scale - 1:10,000

The historical maps shown were reproduced from maps predominantly held at the scale adopted for England, Wales and Scotland in the 1840's. In 1854 the 1:2,500 scale was adopted for mapping urban areas; these maps were used to update the 1:10,560 maps. The published date given therefore is often some years later than the surveyed date. Before 1938, all OS maps were based on the Cassini Projection, with independent surveys of a single county or group of counties, giving rise to significant inaccuracies in outlying areas. In the late 1940's, a Provisional Edition was produced, which updated the 1:10,560 mapping from a number of sources. The maps appear unfinished - with all military camps and other strategic sites removed. These maps were initially overprinted with the National Grid. In 1970, the first 1:10,000 maps were produced using the Transverse Mercator Projection. The revision process continued until recently, with new editions appearing every 10 years or so for urban areas.

### Map Name(s) and Date(s)

 I
 TM24SW
 I
 TM24SE

 I
 1971
 1975
 I

 1
 1:10,560
 1:10,000
 I

 I
 I
 I
 I

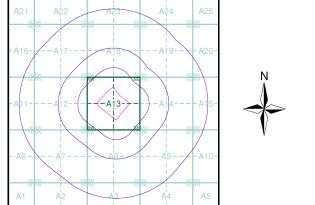
 I
 TM23NW
 I
 TM23NE
 I

 1
 1971
 1970
 I

 1
 1970
 I
 1970

 I
 1:10,000
 I
 1:10,560

### Historical Map - Slice A



### **Order Details**

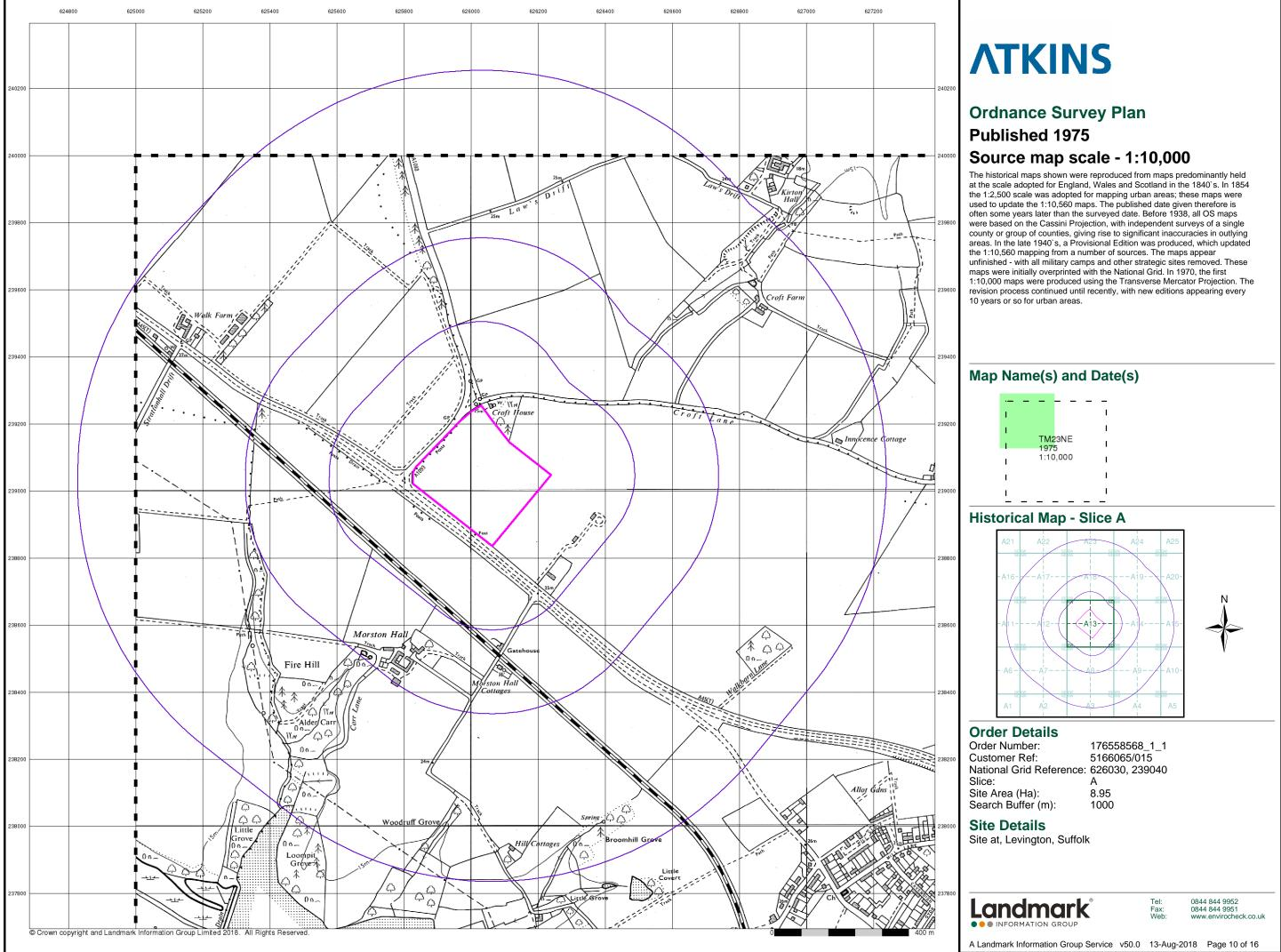
1_1
;
040

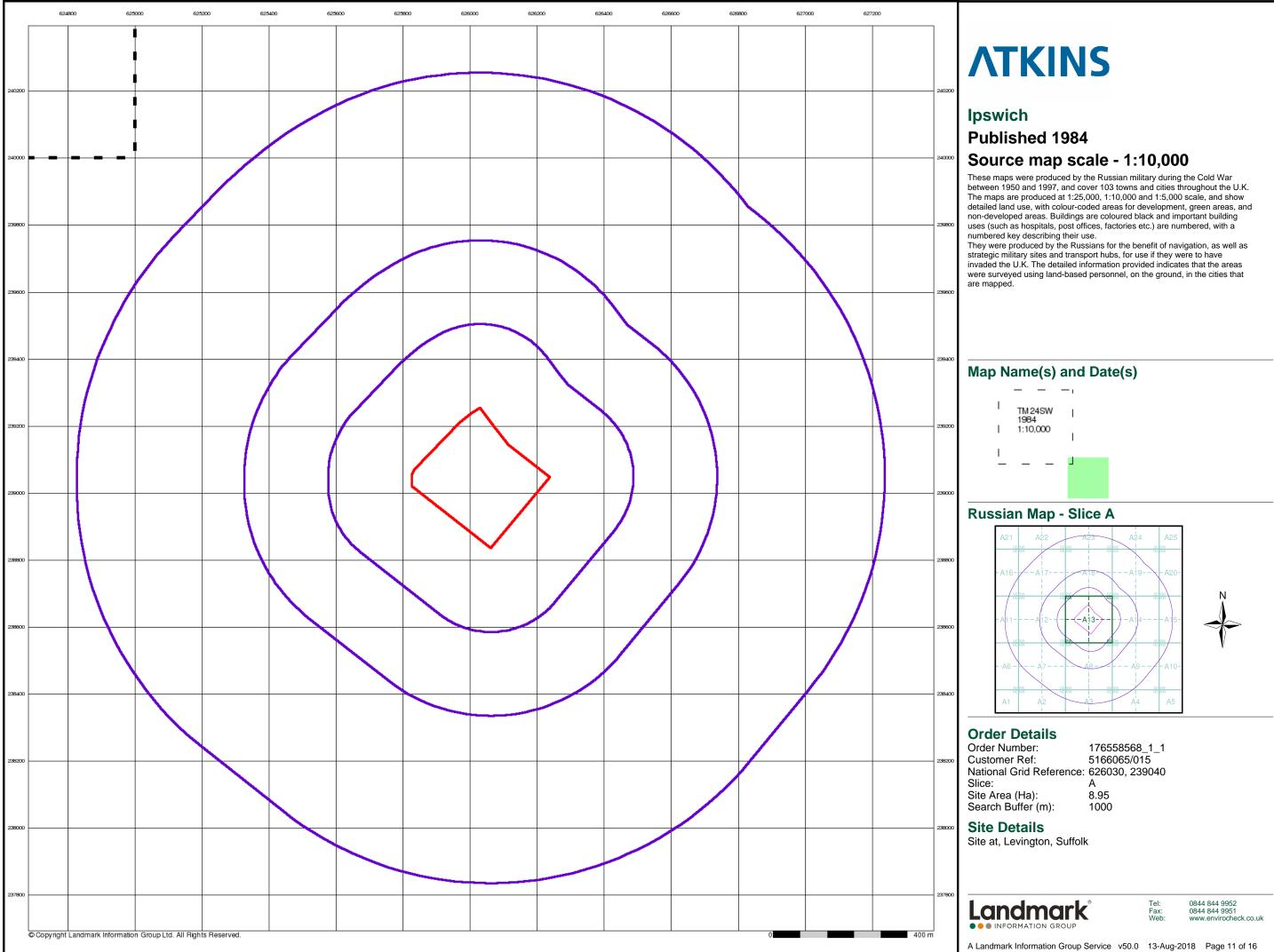
### Site Details

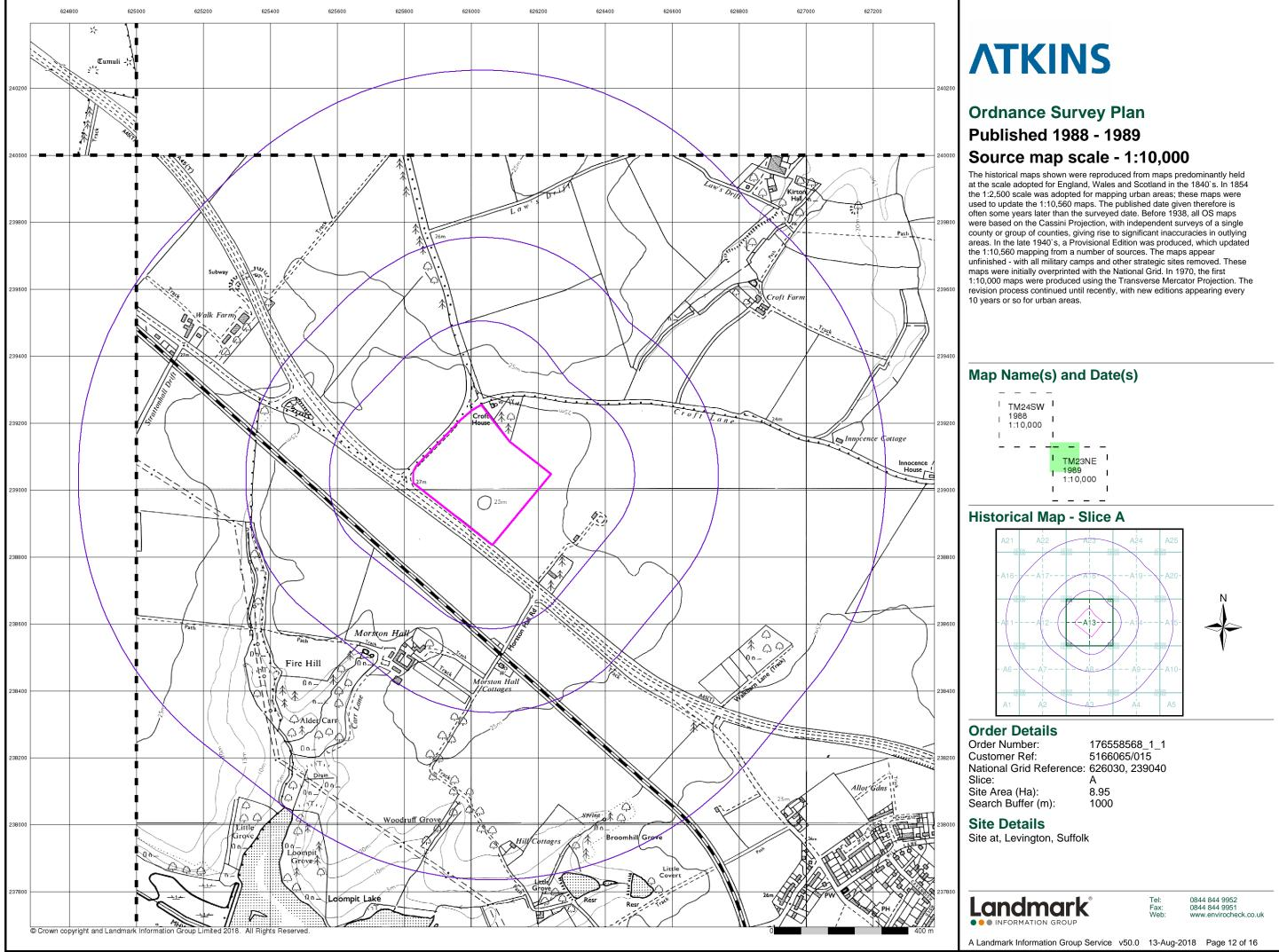
Site at, Levington, Suffolk




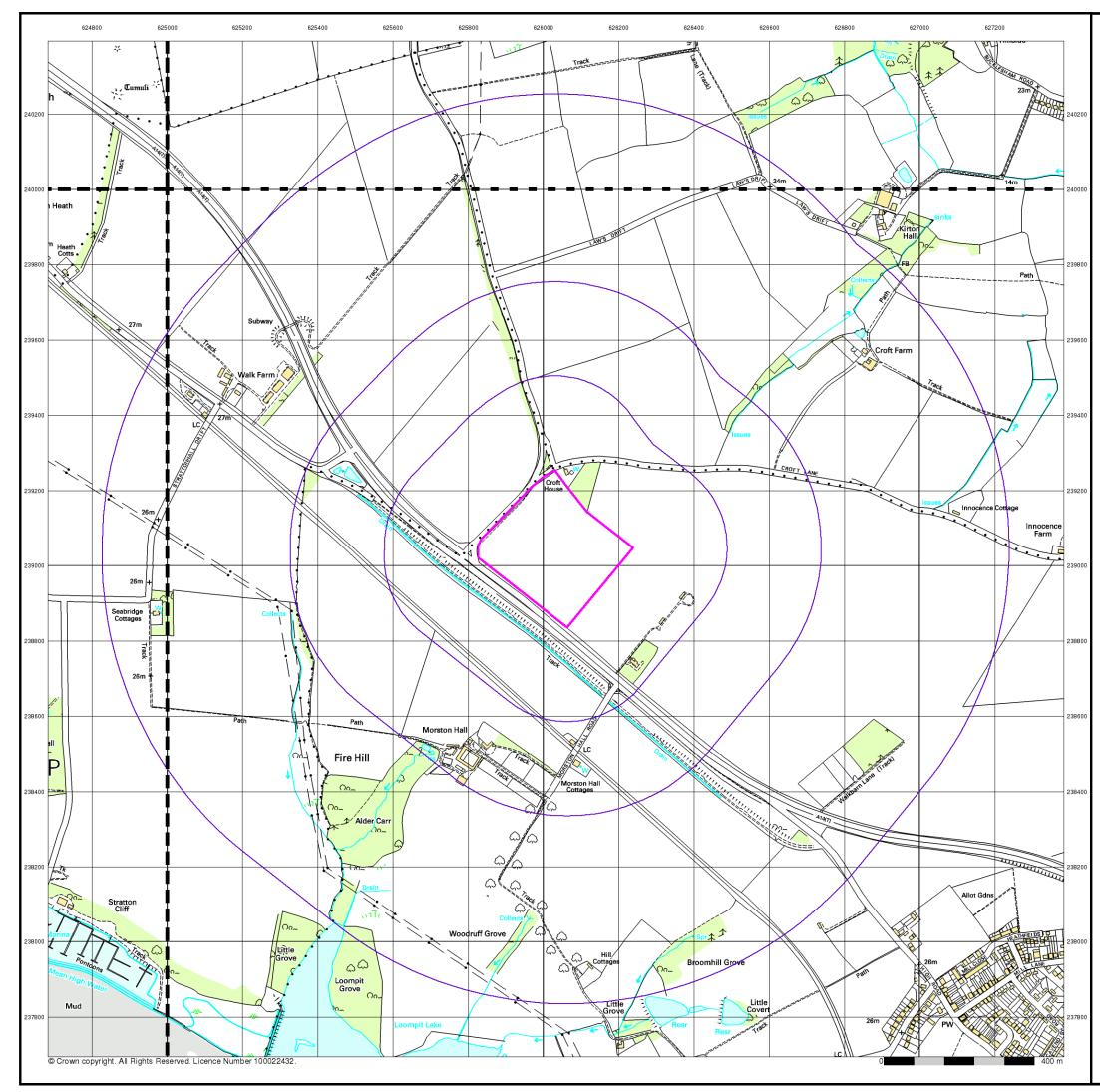
Tel: Fax: Web:











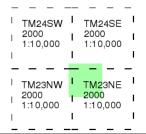
### 10k Raster Mapping

### Published 2000

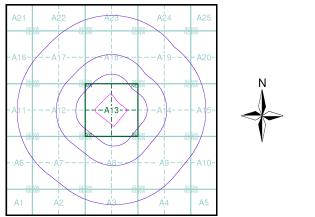
### Source map scale - 1:10,000

The historical maps shown were produced from the Ordnance Survey's 1:10,000 colour raster mapping. These maps are derived from Landplan which replaced the old 1:10,000 maps originally published in 1970. The data is highly detailed showing buildings, fences and field boundaries as well as all roads, tracks and paths. Road names are also included together with the relevant road number and classification. Boundary information depiction includes county, unitary authority, district, civil parish and constituency.

### Map Name(s) and Date(s)



### Historical Map - Slice A



### **Order Details**

Order Number:	176558568_1_1
Customer Ref:	5166065/015
National Grid Reference:	626030, 239040
Slice:	Α
Site Area (Ha):	8.95
Search Buffer (m):	1000

### Site Details

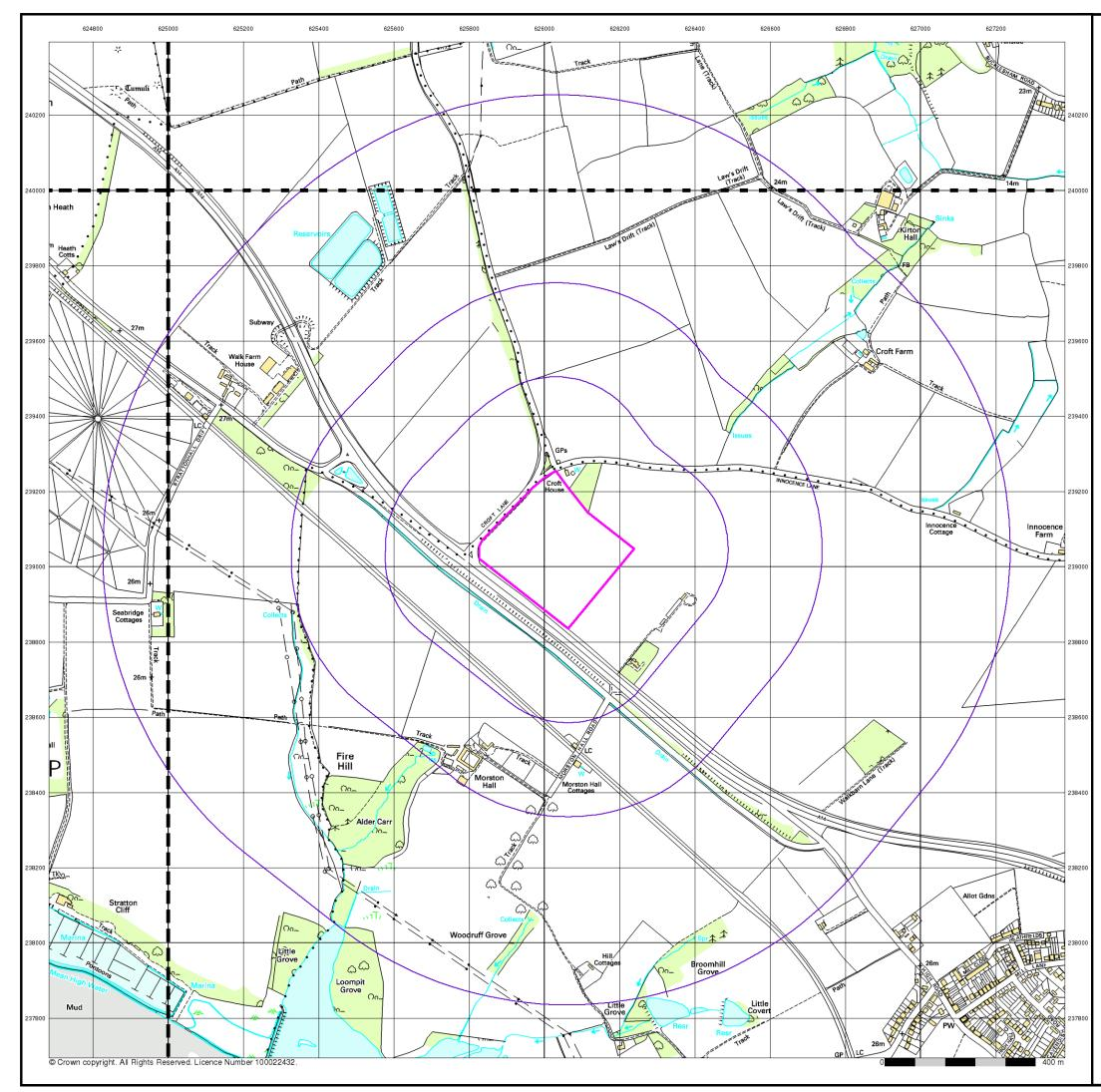
Site at, Levington, Suffolk



0844 844 9952 0844 844 9951 www.envirocheck.co.uk

A Landmark Information Group Service v50.0 13-Aug-2018 Page 14 of 16

Tel: Fax: Web:



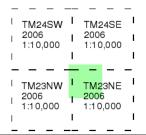
### **10k Raster Mapping**

### Published 2006

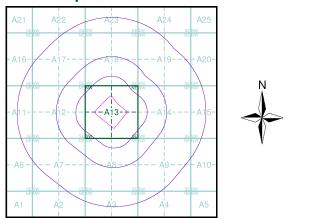
### Source map scale - 1:10,000

The historical maps shown were produced from the Ordnance Survey's 1:10,000 colour raster mapping. These maps are derived from Landplan which replaced the old 1:10,000 maps originally published in 1970. The data is highly detailed showing buildings, fences and field boundaries as well as all roads, tracks and paths. Road names are also included together with the relevant road number and classification. Boundary information depiction includes county, unitary authority, district, civil parish and constituency.

### Map Name(s) and Date(s)



### **Historical Map - Slice A**



### **Order Details**

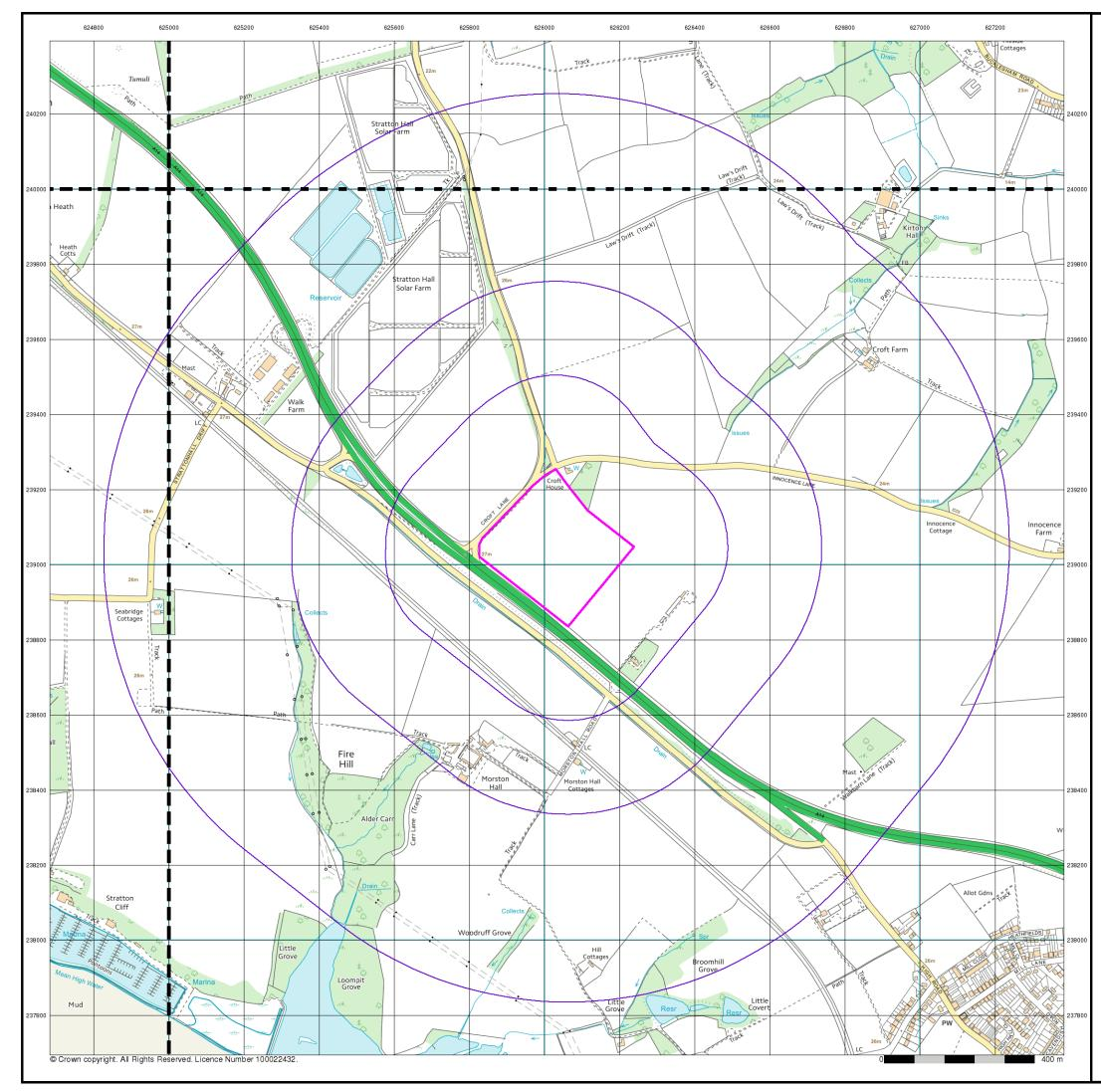
Order Number:	176558568_1_1
Customer Ref:	5166065/015
National Grid Reference:	626030, 239040
Slice:	A
Site Area (Ha):	8.95
Search Buffer (m):	1000

### Site Details

Site at, Levington, Suffolk



Tel: Fax: Web:



### VectorMap Local

### Published 2018

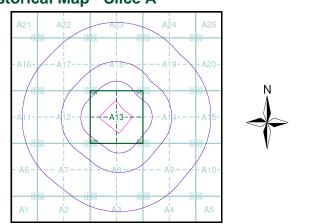
### Source map scale - 1:10,000

VectorMap Local (Raster) is Ordnance Survey's highest detailed 'backdrop' mapping product. These maps are produced from OS's VectorMap Local, a simple vector dataset at a nominal scale of 1:10,000, covering the whole of Great Britain, that has been designed for creating graphical mapping. OS VectorMap Local is derived from large-scale information surveyed at 1:1250 scale (covering major towns and cities),1:2500 scale (smaller towns, villages and developed rural areas), and 1:10 000 scale (mountain, moorland and river estuary areas).

### Map Name(s) and Date(s)

TM24SW	I TM24SE
l 2018 Variable	2018 Variable
TM23NW	I TM23NE
2018	2018
Variable	Variable

## Historical Map - Slice A



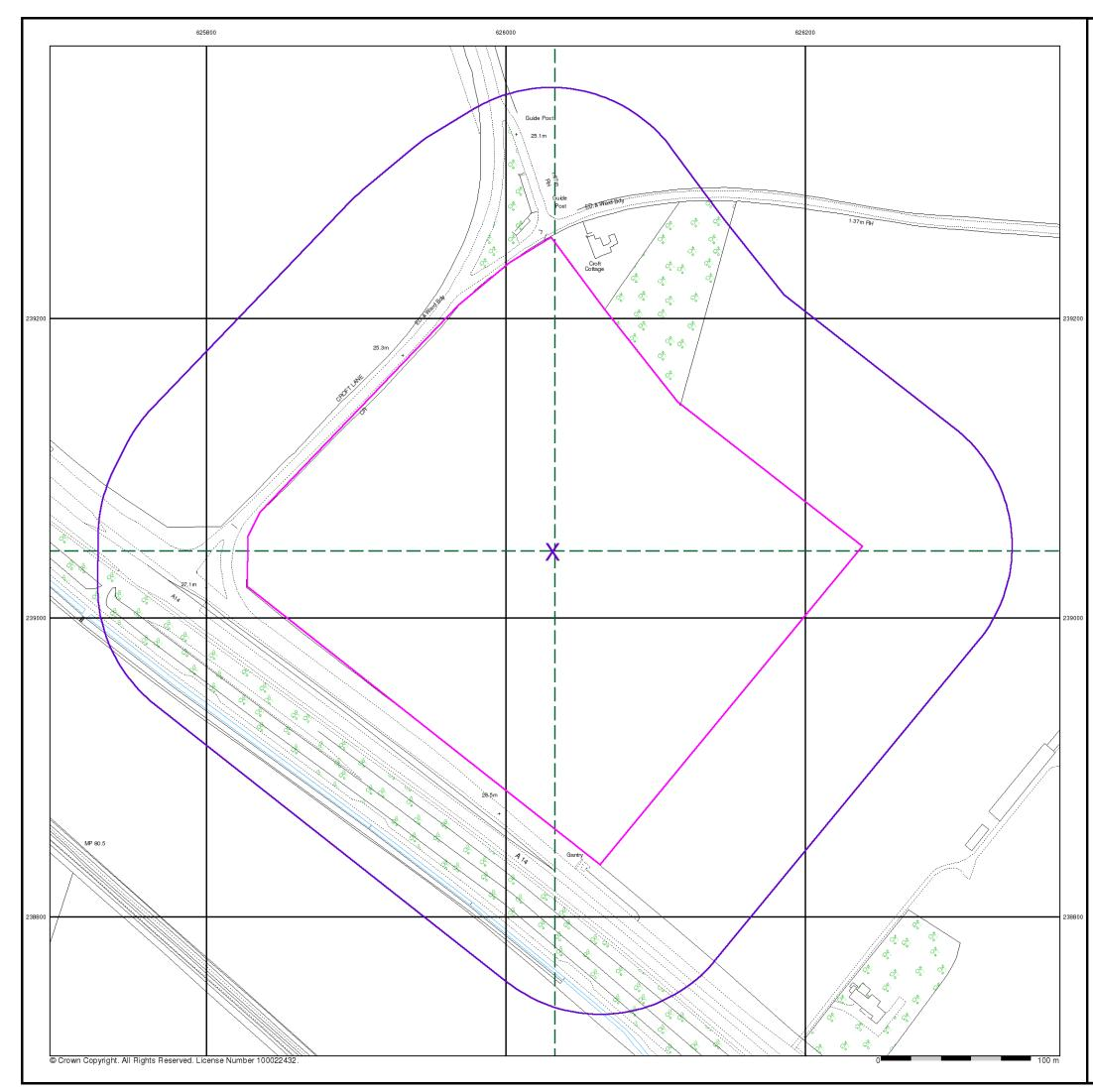
### **Order Details**

Order Number:	176558568_1_1
Customer Ref:	5166065/015
National Grid Reference:	626030, 239040
Slice:	A
Site Area (Ha):	8.95
Search Buffer (m):	1000

### Site Details

Site at, Levington, Suffolk

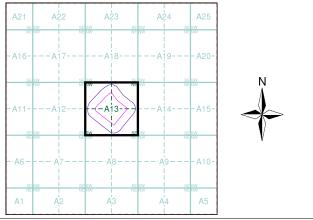




### General



### Site Sensitivity Map - Segment A13



### **Order Details**

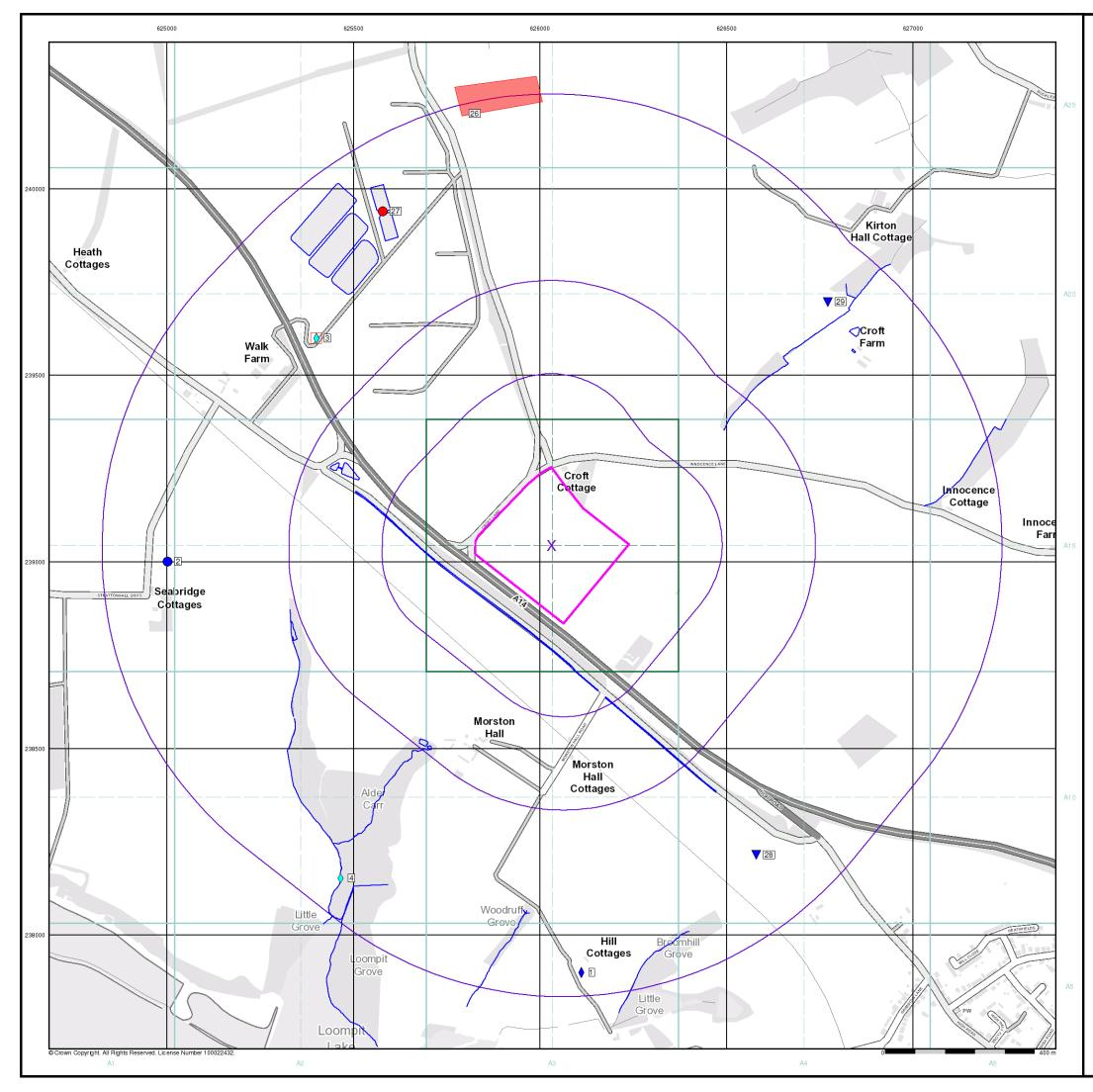
Order Number:	176558568_1_1
Customer Ref:	5166065/015
National Grid Reference:	626030, 239040
Slice:	A
Site Area (Ha):	8.95
Plot Buffer (m):	100

### Site Details

Site at, Levington, Suffolk

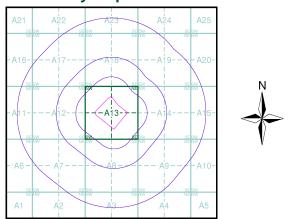


Tel: Fax: Web:





### Site Sensitivity Map - Slice A



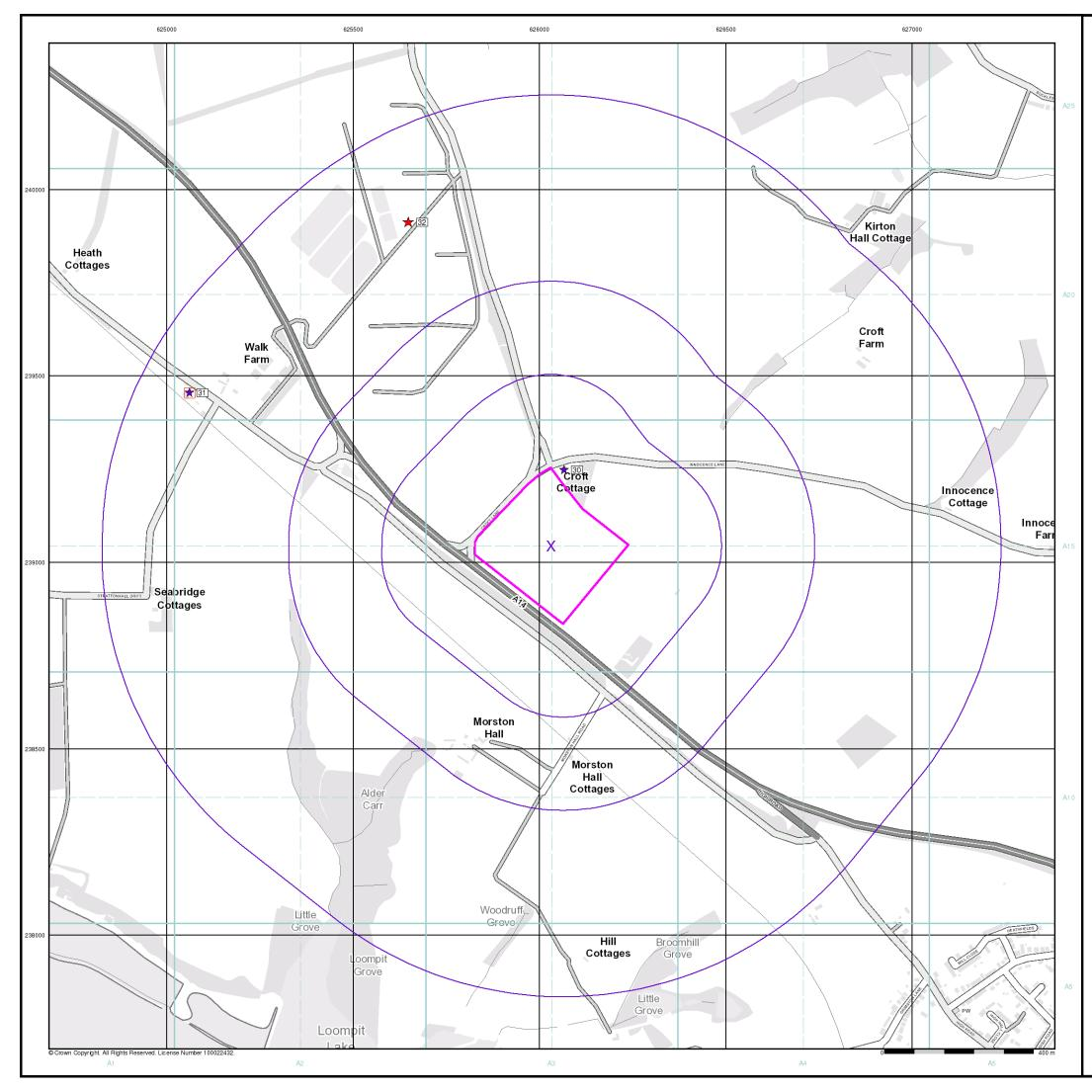
### **Order Details**

<b>U</b> · · <b>U</b>	
Order Number:	176558568_1_1
Customer Ref:	5166065/015
National Grid Reference:	626030, 239040
Slice:	A
Site Area (Ha):	8.95
Search Buffer (m):	1000

### Site Details

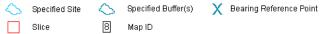
Site at, Levington, Suffolk





### **Industrial Land Use Map**


### General

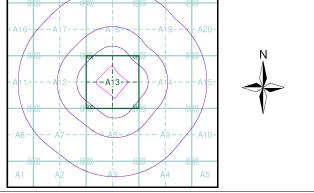


8 Map ID

### Industrial Land Use

- ★ Contemporary Trade Directory Entry
- 🛧 Fuel Station Entry
- 📉 Gas Pipeline
- 🔆 Points of Interest Commercial Services
- 🖕 Points of Interest Education and Health
- ★ Points of Interest Manufacturing and Production
- ★ Points of Interest Public Infrastructure
- 🜟 Points of Interest Recreational and Environmental
- 🛰 Underground Electrical Cables





### **Order Details**

Order Number: 176558568\_1\_1 Customer Ref: 5166065/015 National Grid Reference: 626030, 239040 Slice: А Site Area (Ha): Search Buffer (m): 8.95 1000

### Site Details

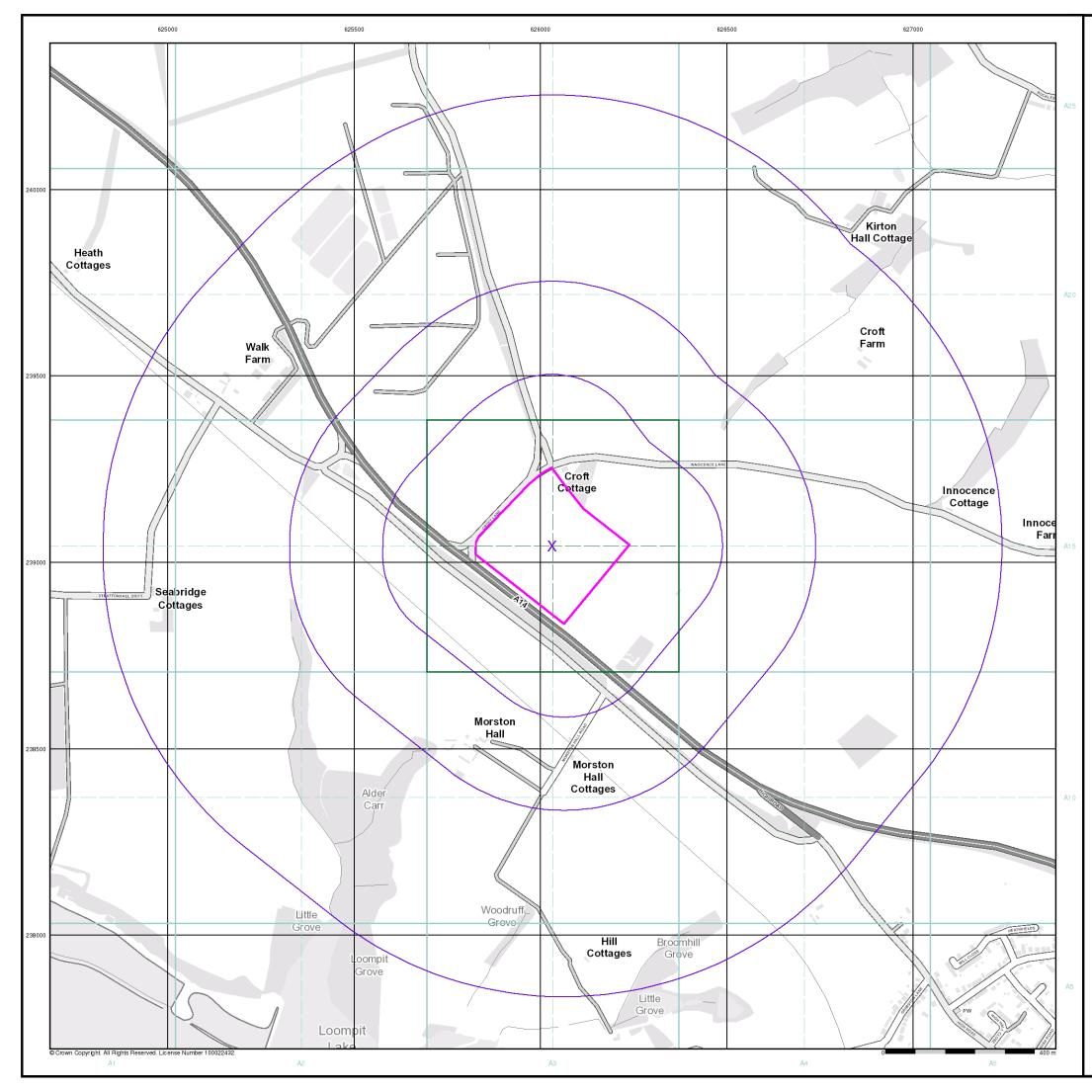
Site at, Levington, Suffolk



0844 844 9952 0844 844 9951 www.envirocheck.co.uk

A Landmark Information Group Service v50.0 13-Aug-2018 Page 2 of 6

Tel: Fax: Web:





### General

Specified Site
Specified Buffer(s)

X Bearing Reference Point

### Agency and Hydrological (Flood)

Extreme Flooding from Rivers or Sea without Defences (Zone 2)

Flooding from Rivers or Sea without Defences (Zone 3)

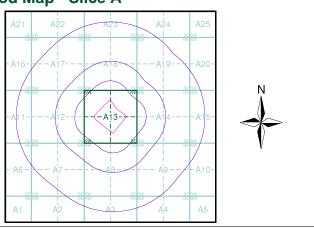
Area Benefiting from Flood Defence



Flood Water Storage Areas

--- Flood Defence

### Flood Map - Slice A



### **Order Details**

 Order Number:
 176558568\_1\_1

 Customer Ref:
 5166065/015

 National Grid Reference:
 626030, 239040

 Slice:
 A

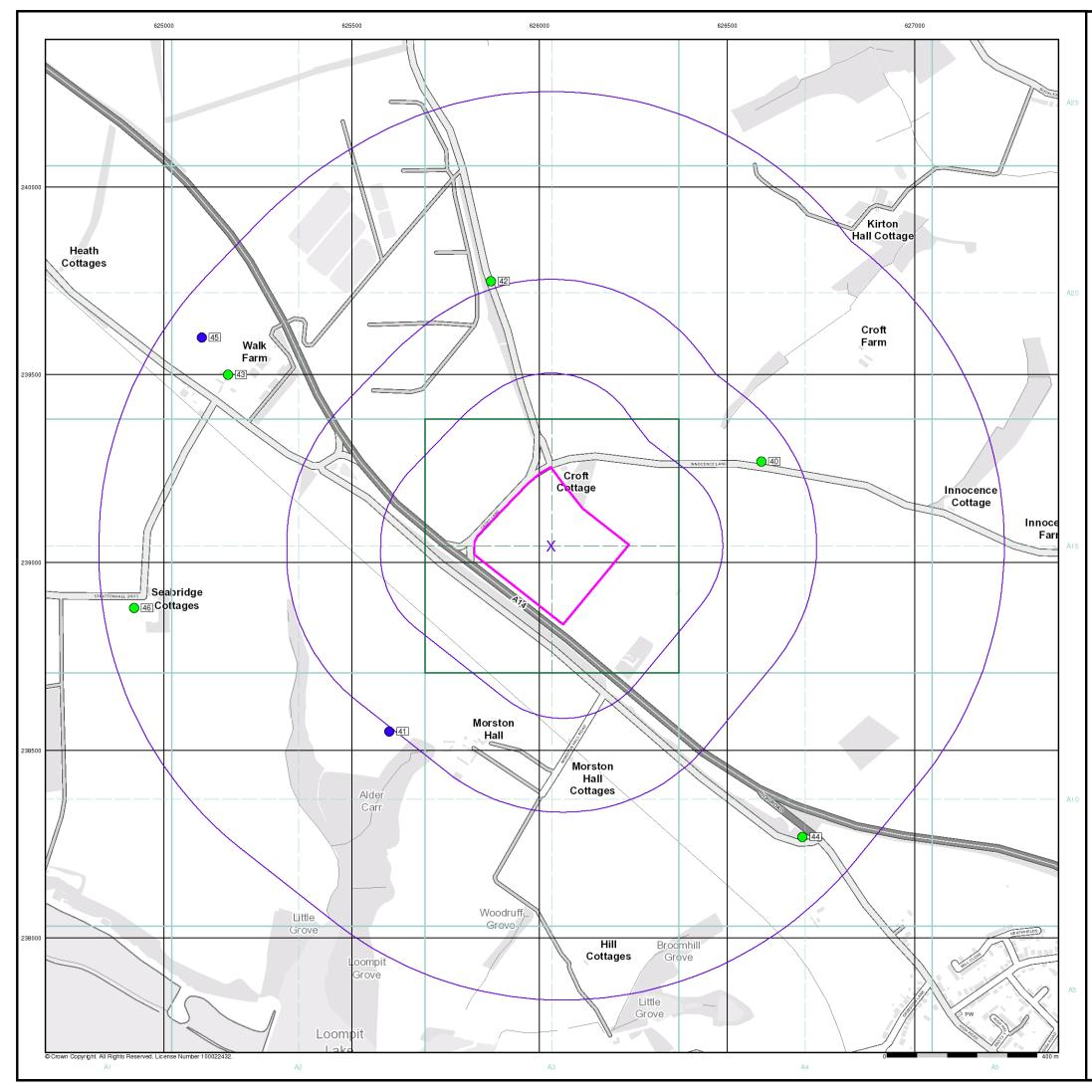
 Site Area (Ha):
 8.95

 Search Buffer (m):
 1000

### Site Details

Site at, Levington, Suffolk







### General

Specified Site
 Specified Buffer(s)
 Bearing Reference Point
 Map ID
 Several of Type at Location

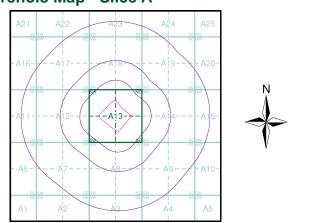
### Agency and Hydrological (Boreholes)

- 😑 BGS Borehole Depth 0 10m
- BGS Borehole Depth 10 30m
- 🔴 BGS Borehole Depth 30m +
- Confidential
- ⊖ Other

For Borehole information please refer to the Borehole .csv file which accompanied this slice.

A copy of the BGS Borehole Ordering Form is available to download from the Support section of www.envirocheck.co.uk.

### **Borehole Map - Slice A**



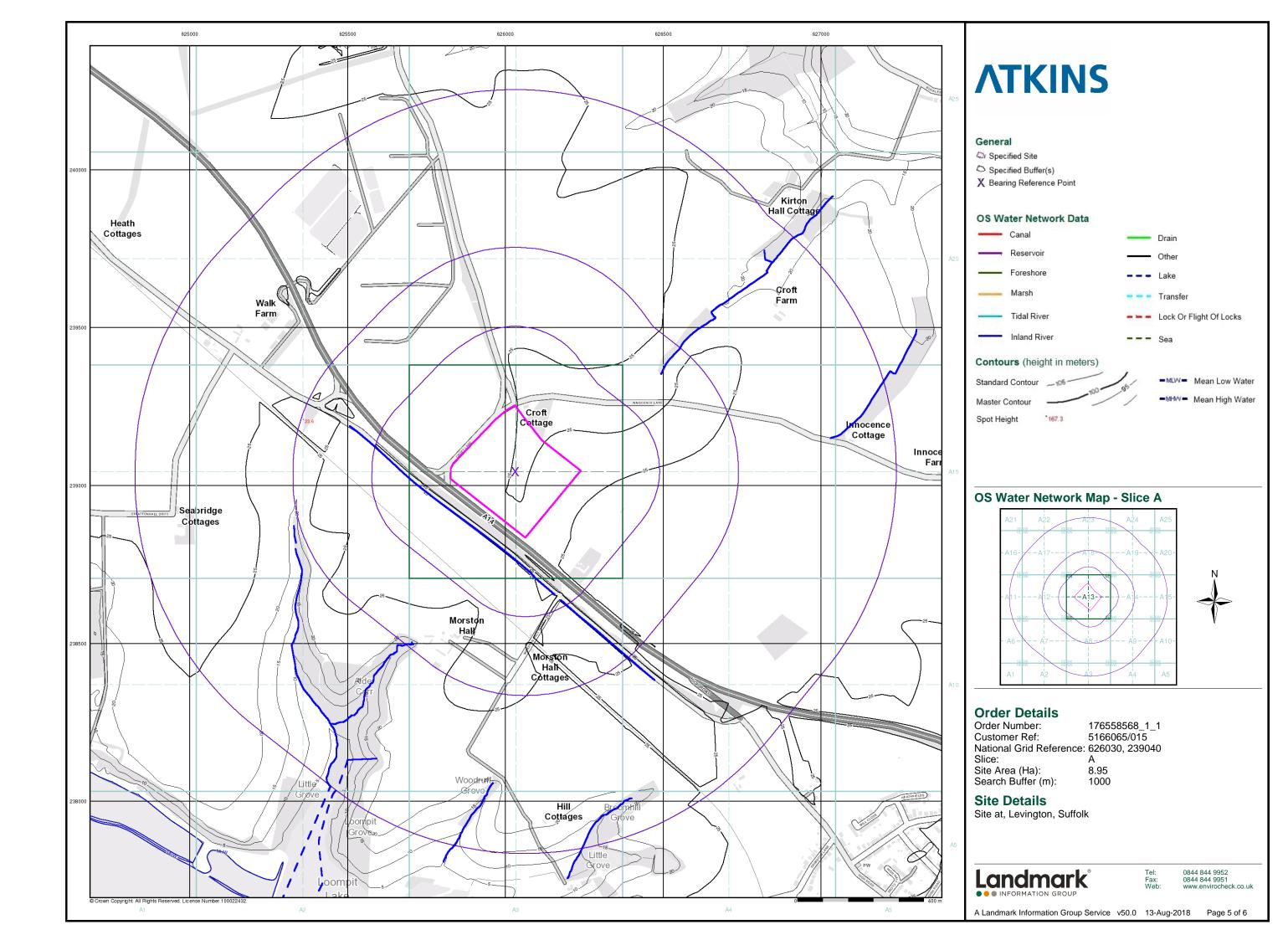
### **Order Details**

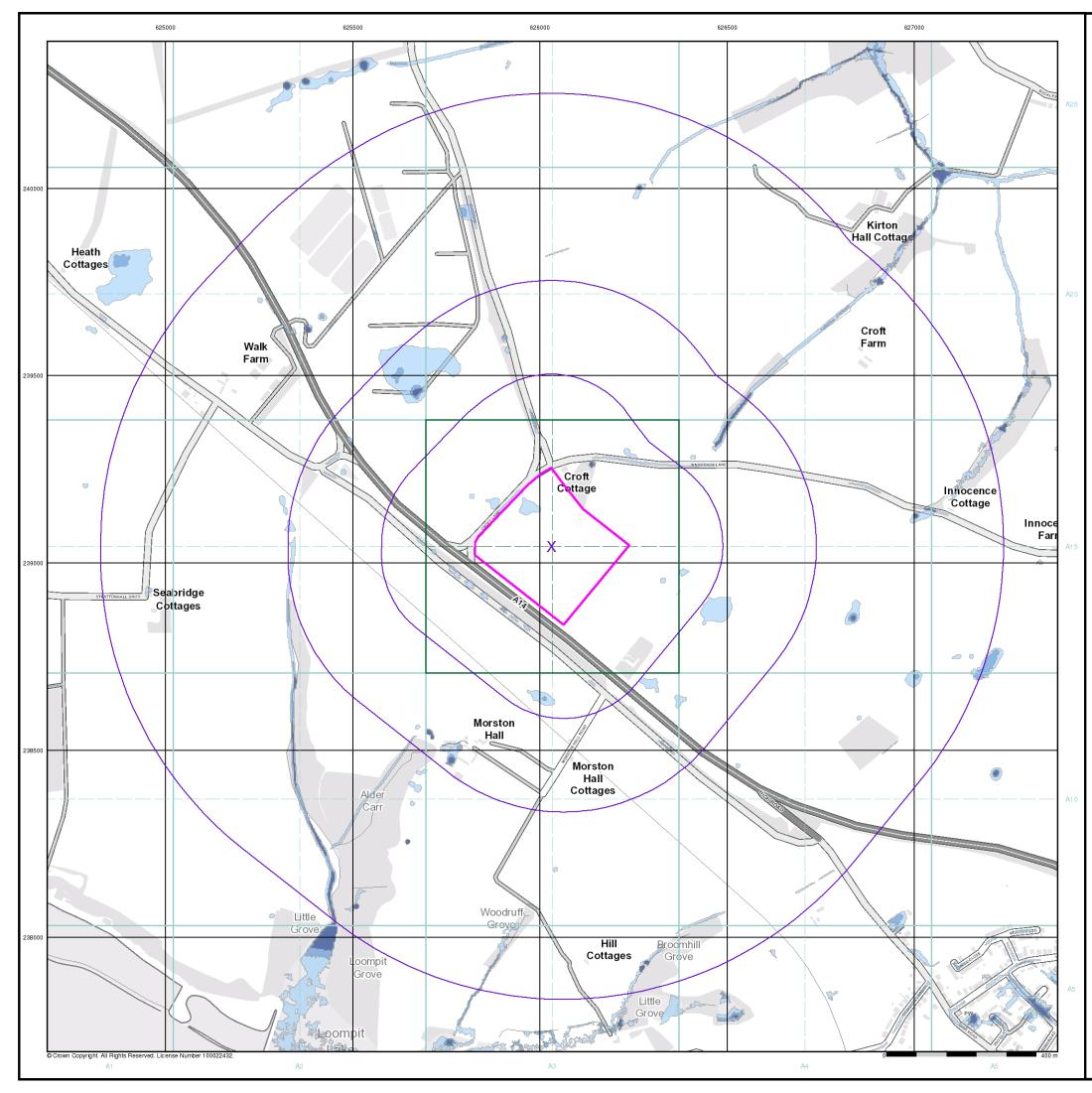
Order Number:	176558568_1_1
Customer Ref:	5166065/015
National Grid Reference:	626030, 239040
Slice:	A
Site Area (Ha):	8.95
Search Buffer (m):	1000

### Site Details

Site at, Levington, Suffolk







#### General

- 🔼 Specified Site Specified Buffer(s)
- X Bearing Reference Point

#### **Risk of Flooding from Surface Water**



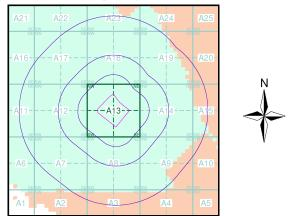
- Low 1000 Year Return

## Suitability See the suitability map below

National to county County to town Town to street Street to parcels of land

Property

#### EA/NRW Suitability Map - Slice A



#### **Order Details**

Order Number:	176558568_1_1
Customer Ref:	5166065/015
National Grid Reference:	626030, 239040
Slice:	Α
Site Area (Ha):	8.95
Search Buffer (m):	1000

#### Site Details

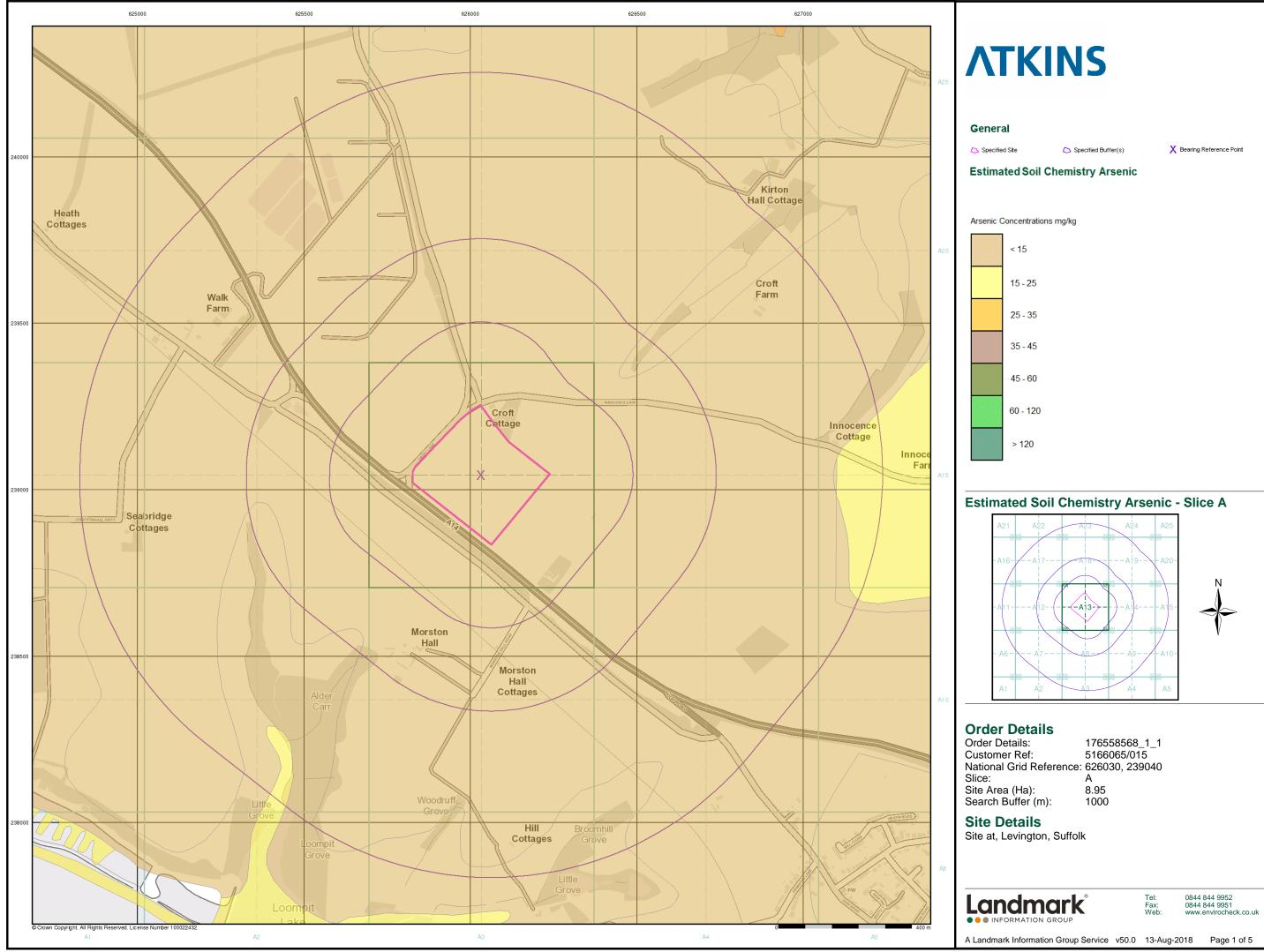
Site at, Levington, Suffolk






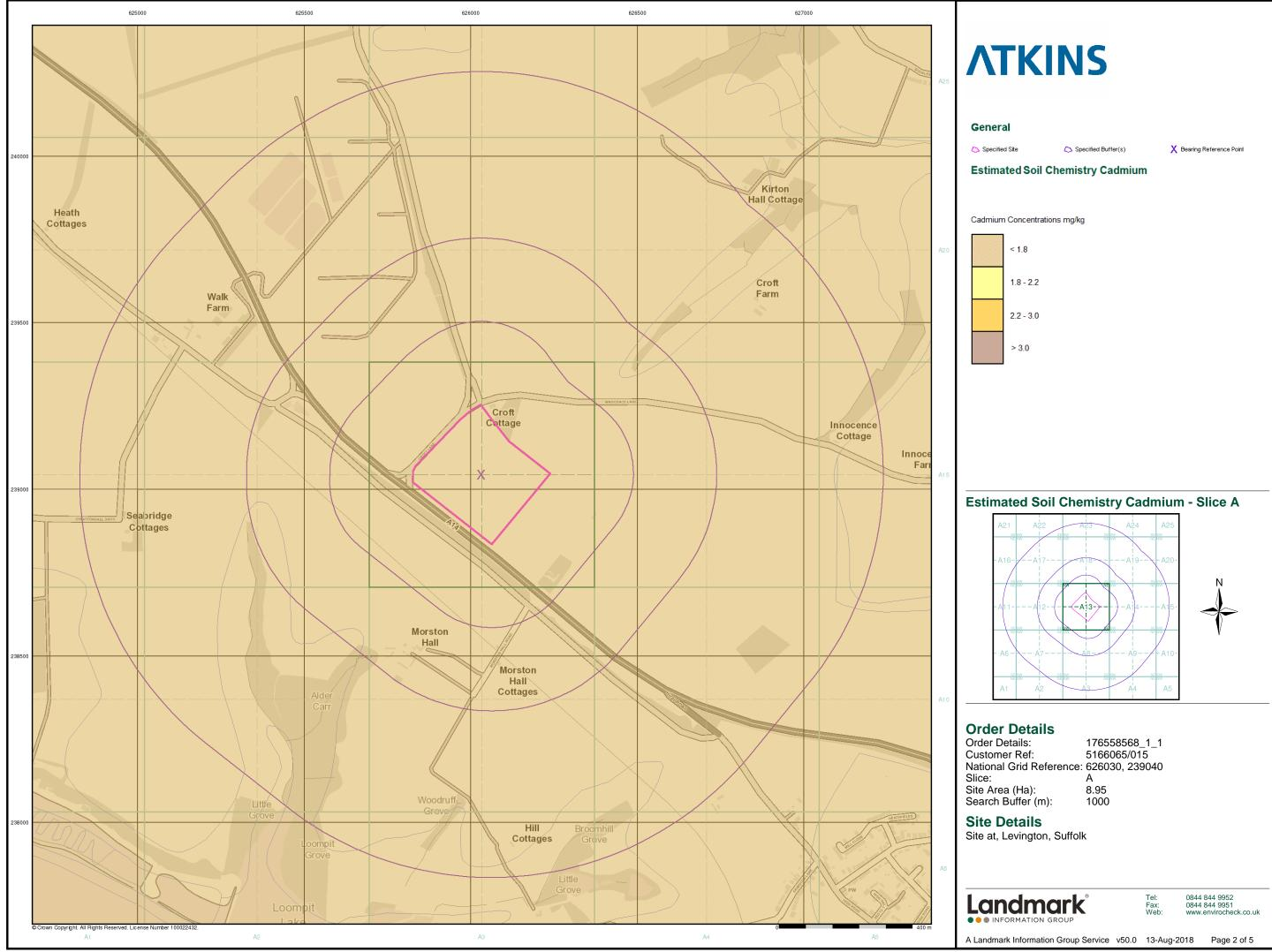
0844 844 9952 0844 844 9951 www.envirocheck.co.uk


A Landmark Information Group Service v50.0 13-Aug-2018 Page 6 of 6

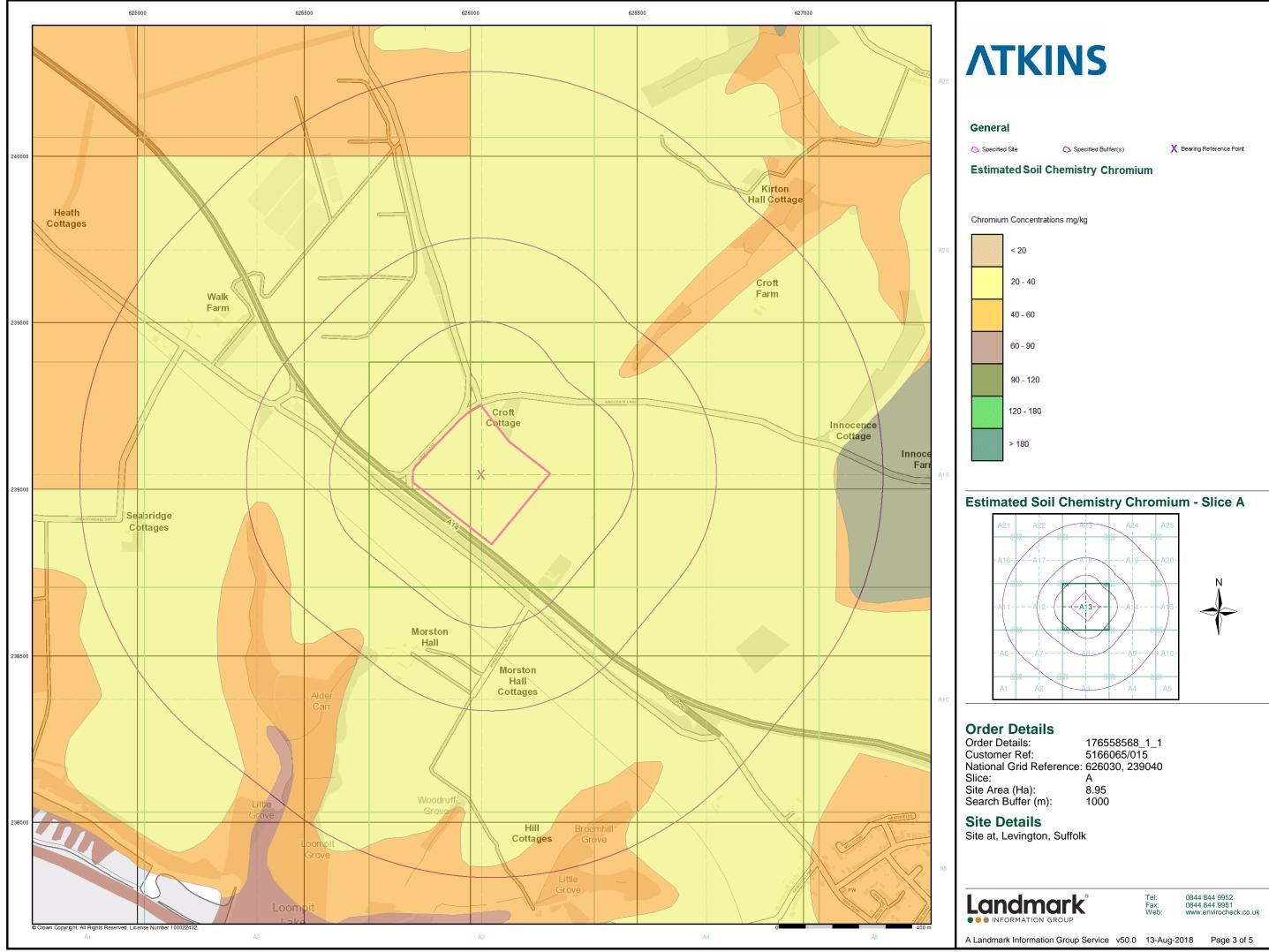







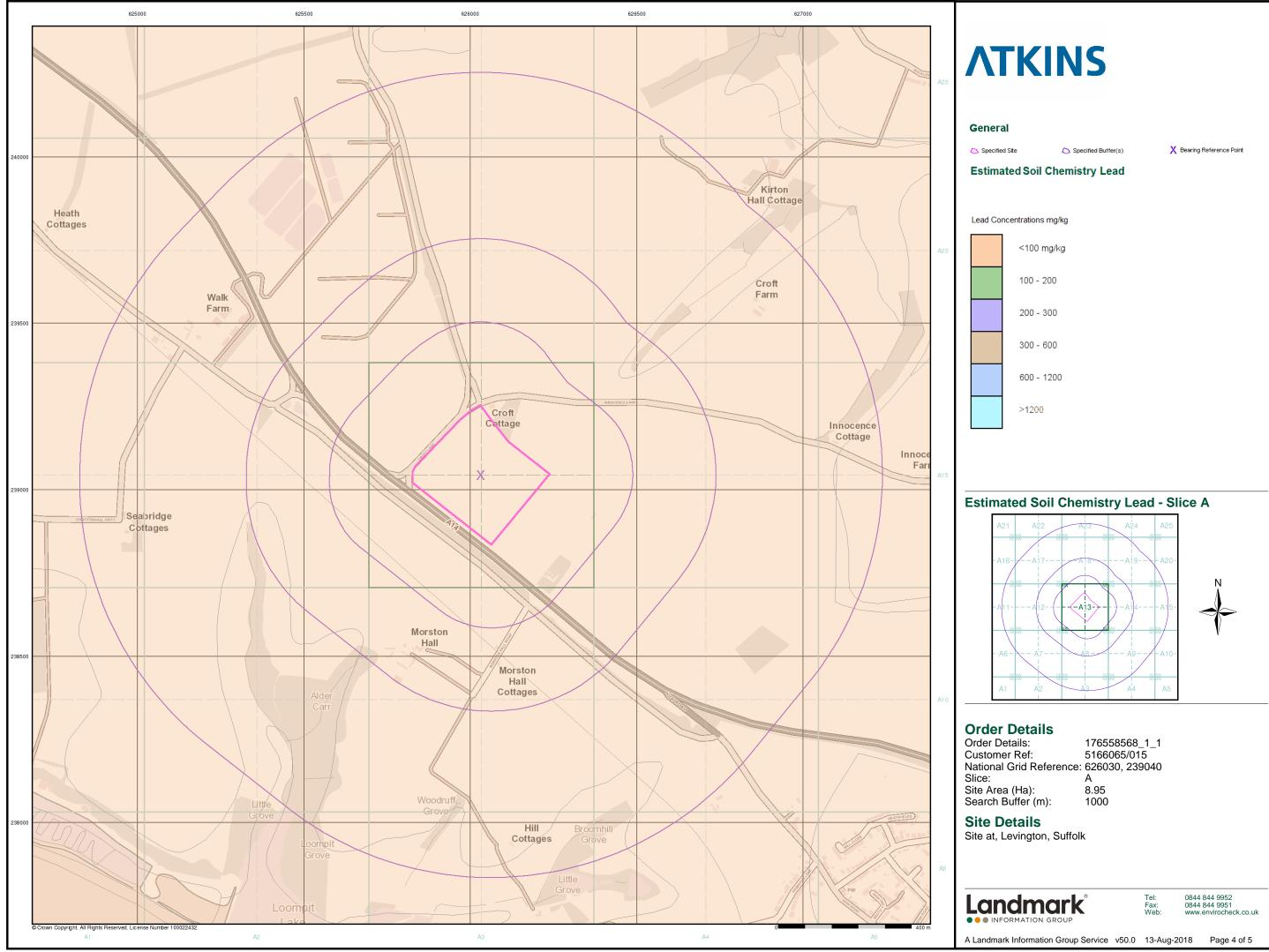






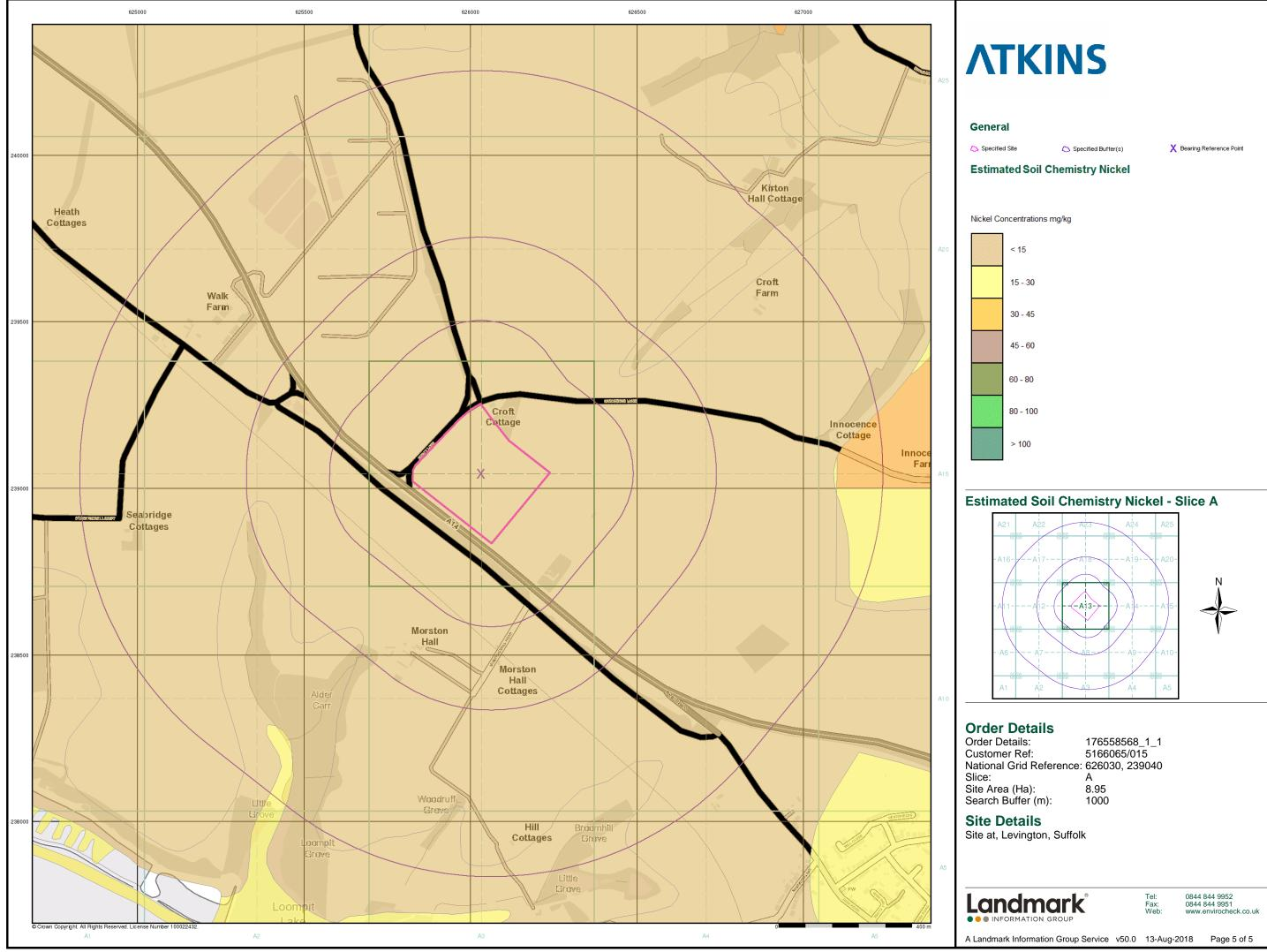









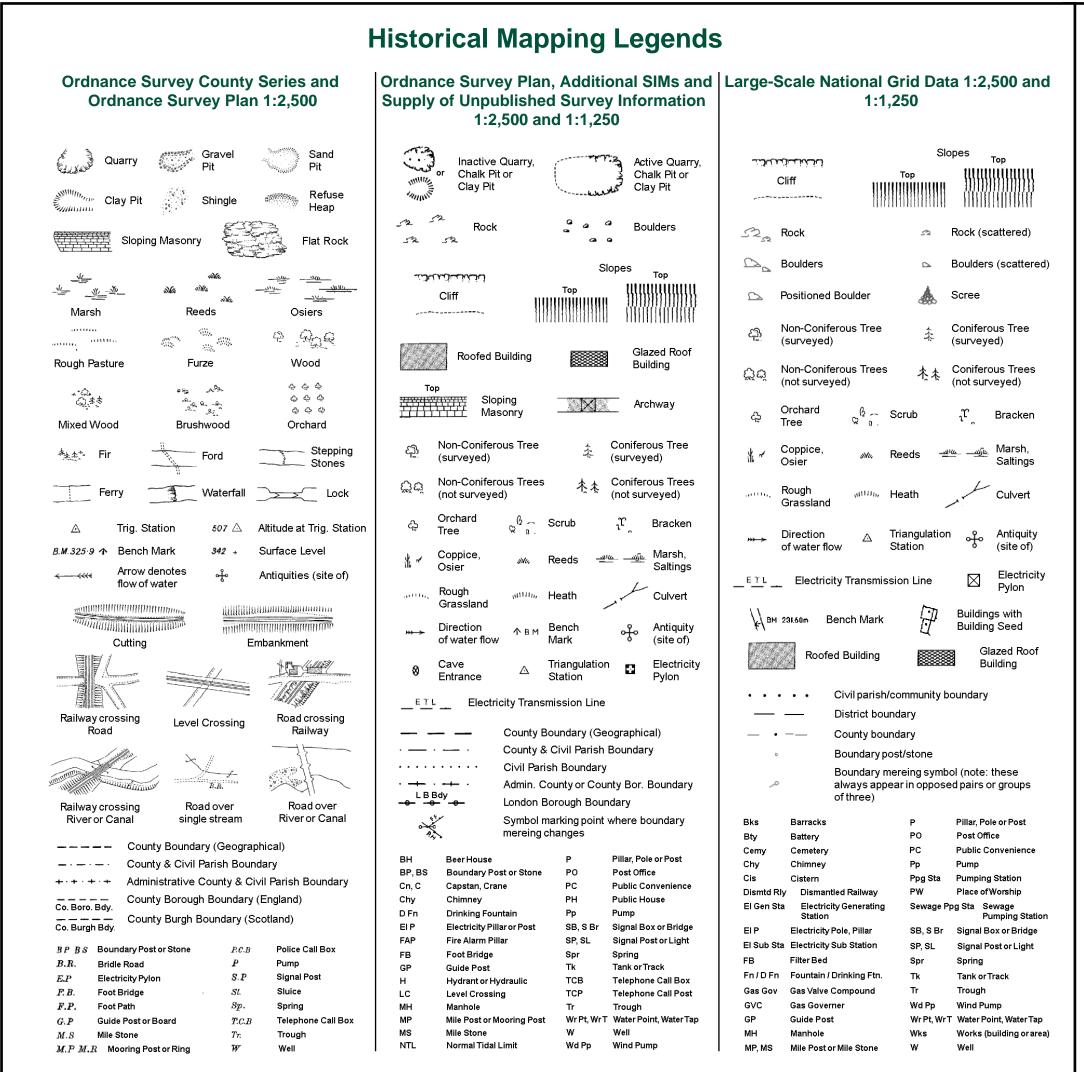








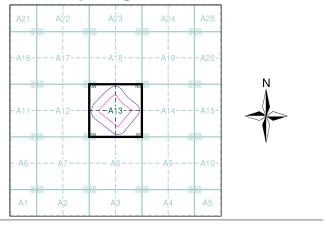




#### Historical Mapping & Photography included:

Mapping Type	Scale	Date	Pg
Suffolk	1:2,500	1881	2
Suffolk	1:2,500	1904	3
Suffolk	1:2,500	1926	4
Ordnance Survey Plan	1:2,500	1968	5
Supply of Unpublished Survey Information	1:2,500	1974	6
Ordnance Survey Plan	1:2,500	1975 - 1984	7
Additional SIMs	1:2,500	1983 - 1988	8
Large-Scale National Grid Data	1:2,500	1993	9
Historical Aerial Photography	1:2,500	1999	10

#### Historical Map - Segment A13



#### **Order Details**

Order Number: Customer Ref:	176558568_1_1 5166065/015
National Grid Reference:	626030, 239040
Slice:	A
Site Area (Ha):	8.95
Search Buffer (m):	100

#### **Site Details**

Site at, Levington, Suffolk



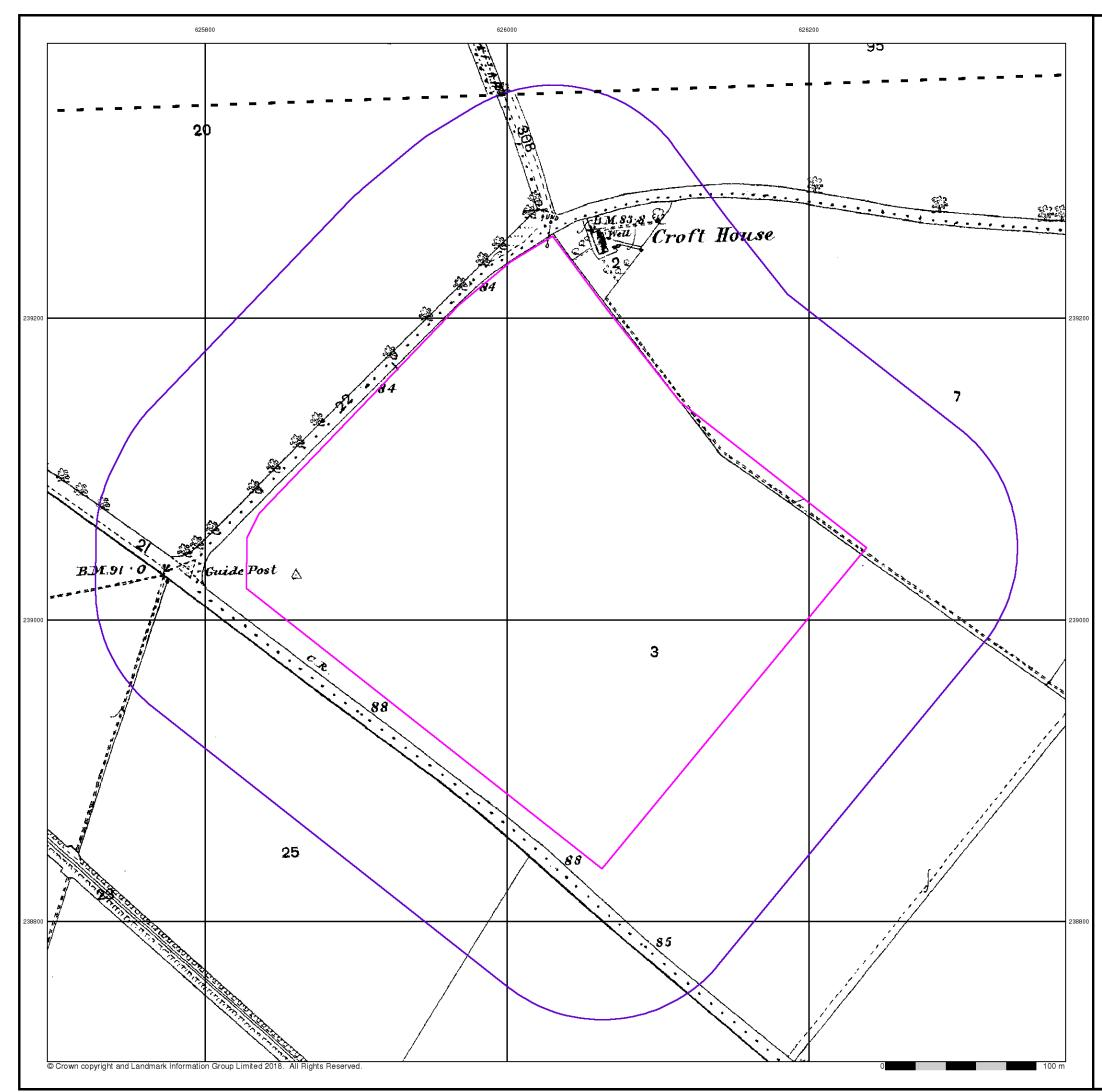
0844 844 9952 0844 844 9951 www.enviroche

844 844 9951 www.envirocheck.co.uk

A Landmark Information Group Service v50.0 13-Aug-2018 Page 1 of 10

Tel

Fax: Web

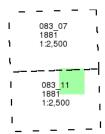


## Suffolk Published 1881

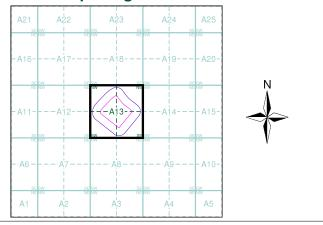
## Source map scale - 1:2,500

The historical maps shown were reproduced from maps predominantly held at the scale adopted for England, Wales and Scotland in the 1840's. In 1854 the 1:2,500 scale was adopted for mapping urban areas and by 1896 it covered the whole of what were considered to be the cultivated parts of Great Britain. The published date given below is often some years later than the surveyed date. Before 1938, all OS maps were based on the Cassini Projection, with independent surveys of a single county or group of counties, giving rise to significant inaccuracies in outlying areas.

#### Map Name(s) and Date(s)



### Historical Map - Segment A13



#### **Order Details**

Order Number:	176558568_1_1
Customer Ref:	5166065/015
National Grid Reference:	626030, 239040
Slice:	A
Site Area (Ha):	8.95
Search Buffer (m):	100

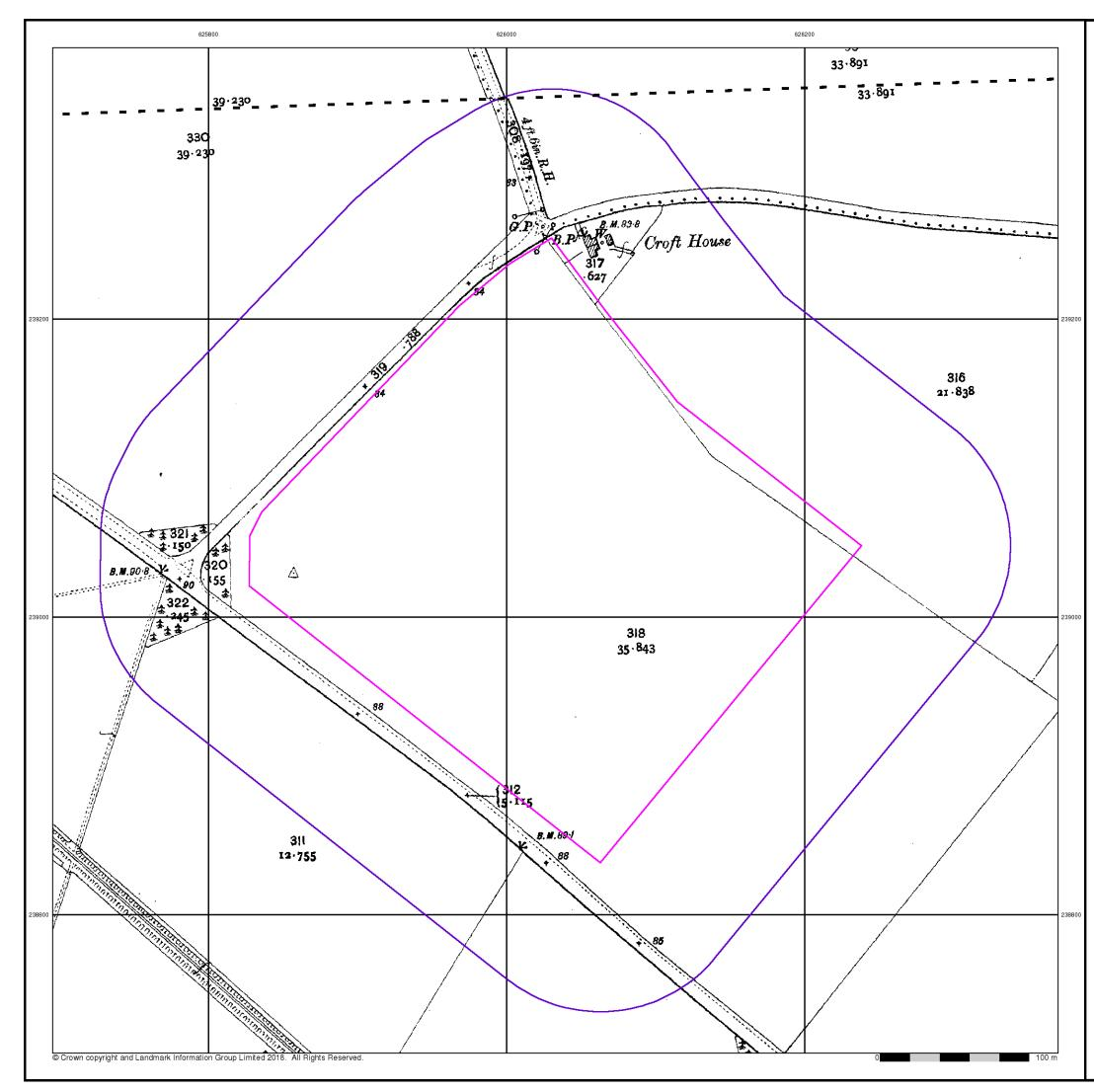
#### Site Details

Site at, Levington, Suffolk



0844 844 9952 0844 844 9951 www.envirocheck.co.uk

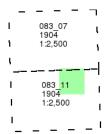
A Landmark Information Group Service v50.0 13-Aug-2018 Page 2 of 10




## Suffolk Published 1904 Source map scale - 1:2,500

The historical maps shown were reproduced from maps predominantly held at the scale adopted for England, Wales and Scotland in the 1840's. In 1854 the 1:2,500 scale was adopted for mapping urban areas and by 1896 it covered the whole of what were considered to be the cultivated parts of Great Britain. The published date given below is often some years later than the surveyed date. Before 1938, all OS maps were based on the Cassini Projection, with independent surveys of a single county or group of counties, giving rise to significant inaccuracies in outlying areas.

#### Map Name(s) and Date(s)



### Historical Map - Segment A13



#### **Order Details**

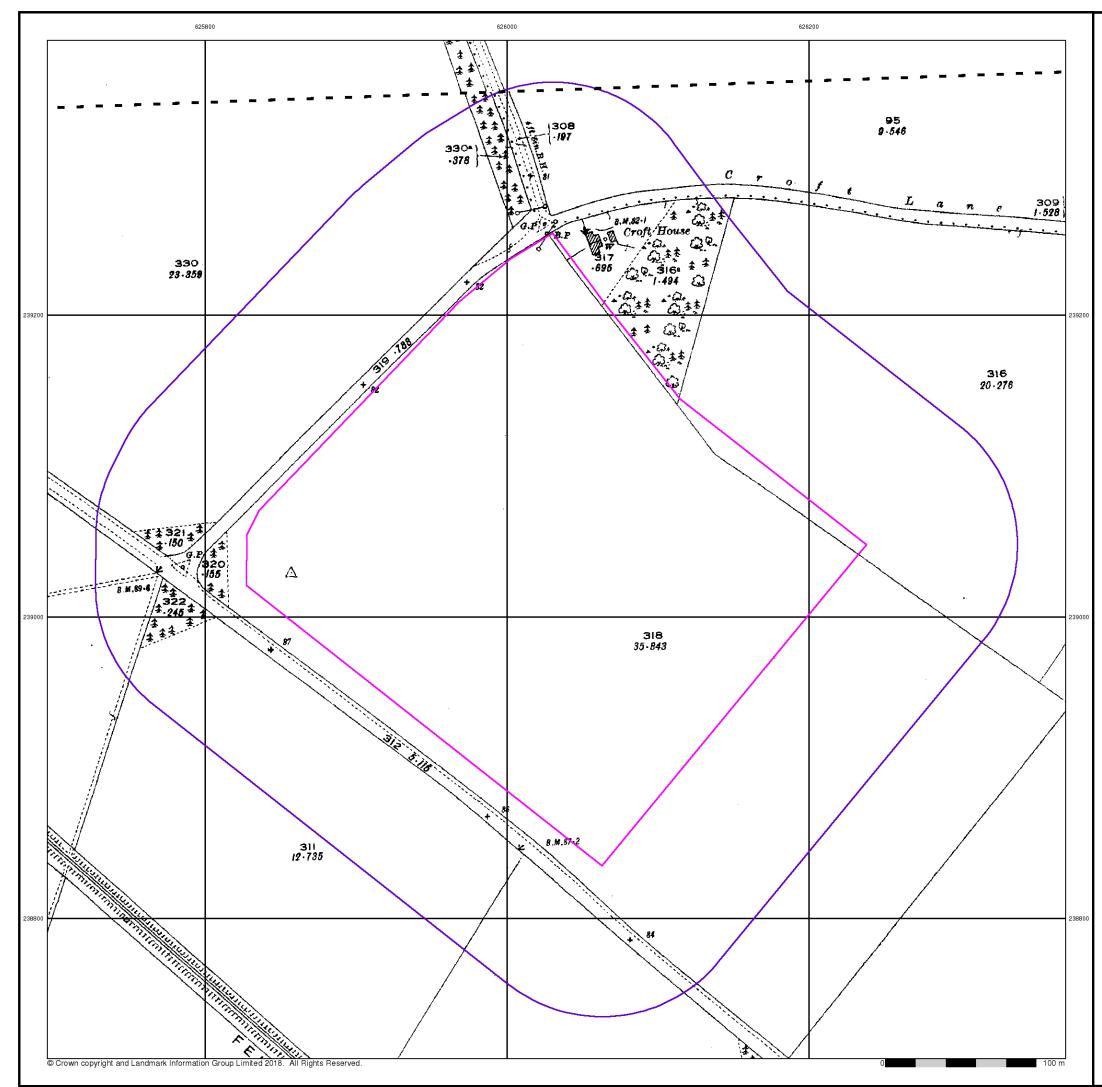
Order Number:	176558568_1_1
Customer Ref:	5166065/015
National Grid Reference:	626030, 239040
Slice:	A
Site Area (Ha):	8.95
Search Buffer (m):	100

#### Site Details

Site at, Levington, Suffolk




0844 844 9952 0844 844 9951 www.envirocheck.co.uk



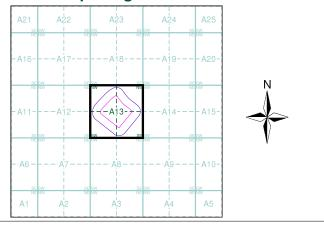
## Suffolk Published 1926 Source map scale - 1:2,500

The historical maps shown were reproduced from maps predominantly held at the scale adopted for England, Wales and Scotland in the 1840's. In 1854 the 1:2,500 scale was adopted for mapping urban areas and by 1896 it covered the whole of what were considered to be the cultivated parts of Great Britain. The published date given below is often some years later than the surveyed date. Before 1938, all OS maps were based on the Cassini Projection, with independent surveys of a single county or group of counties, giving rise to significant inaccuracies in outlying areas.

#### Map Name(s) and Date(s)



### Historical Map - Segment A13



#### **Order Details**

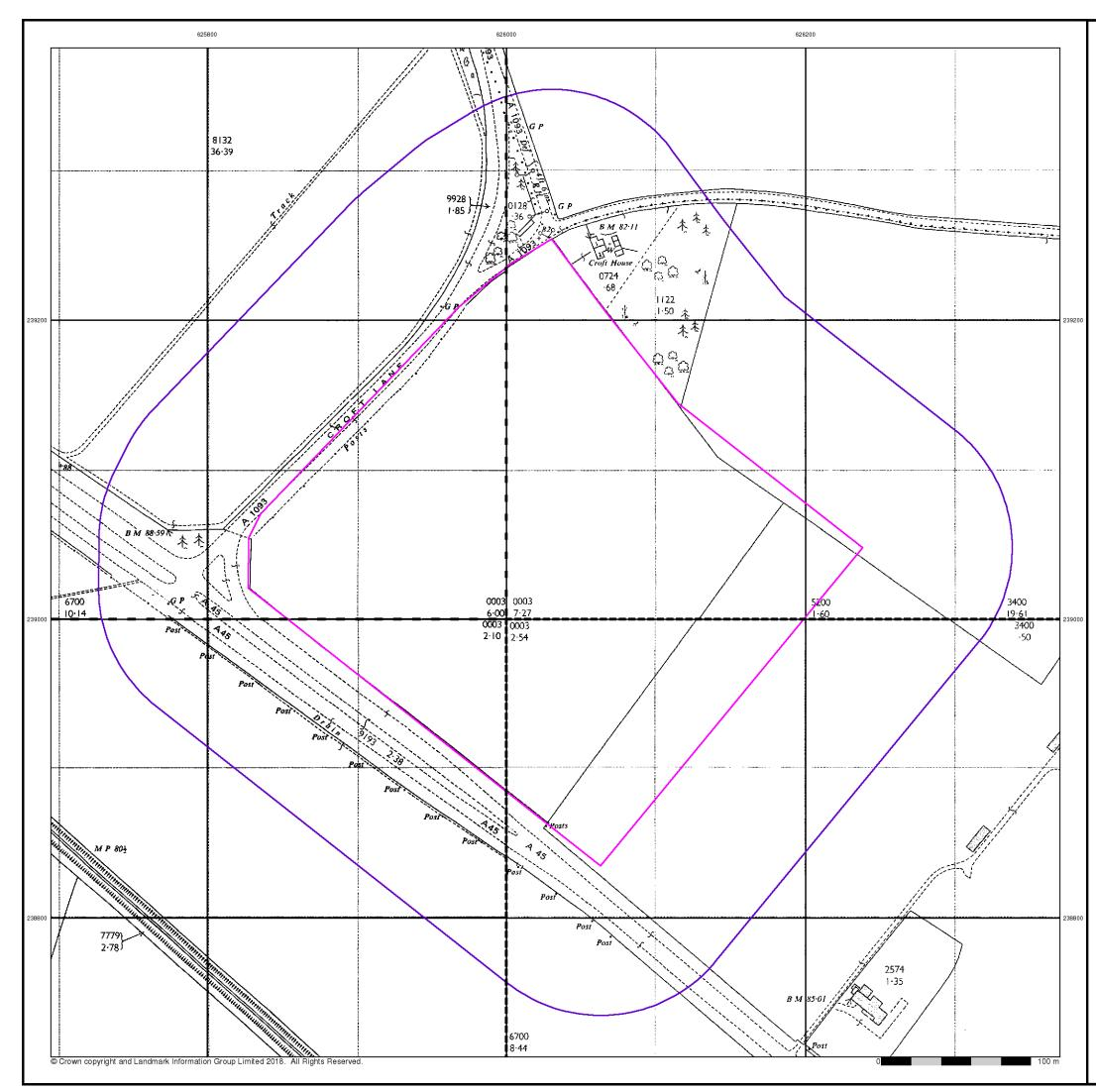
Order Number:	176558568_1_1
Customer Ref:	5166065/015
National Grid Reference:	626030, 239040
Slice:	A
Site Area (Ha):	8.95
Search Buffer (m):	100

#### Site Details

Site at, Levington, Suffolk



0844 844 9952 0844 844 9951 www.envirocheck.co.uk



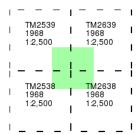
## **Ordnance Survey Plan**

## Published 1968

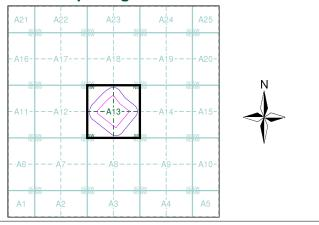
### Source map scale - 1:2,500

The historical maps shown were reproduced from maps predominantly held at the scale adopted for England, Wales and Scotland in the 1840's. In 1854 the 1:2,500 scale was adopted for mapping urban areas and by 1896 it covered the whole of what were considered to be the cultivated parts of Great Britain. The published date given below is often some years later than the surveyed date. Before 1938, all OS maps were based on the Cassini Projection, with independent surveys of a single county or group of counties, giving rise to significant inaccuracies in outlying areas.

#### Map Name(s) and Date(s)



#### Historical Map - Segment A13



#### **Order Details**

Order Number: Customer Ref:	176558568_1_1 5166065/015
National Grid Reference:	
Slice:	A
Site Area (Ha):	8.95
Search Buffer (m):	100

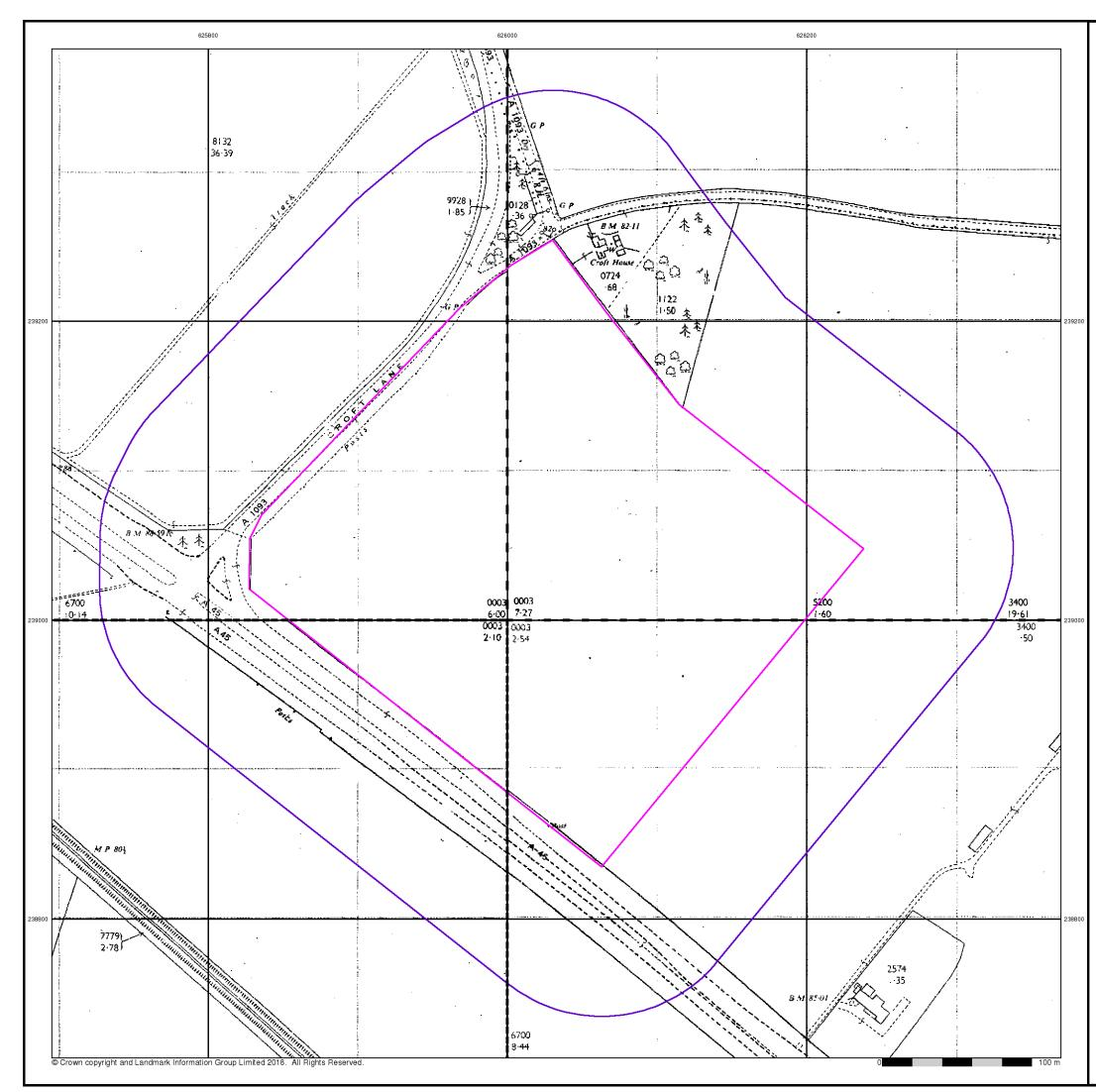
#### Site Details

Site at, Levington, Suffolk



0844 844 9952 0844 844 9951 www.envirocheck.co.uk

A Landmark Information Group Service v50.0 13-Aug-2018 Page 5 of 10



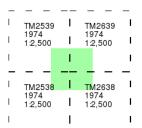
## Supply of Unpublished Survey Information

### Published 1974

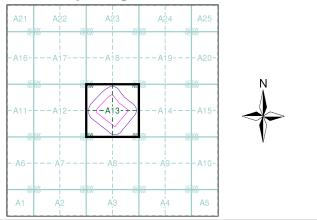
### Source map scale - 1:2,500

SUSI maps (Supply of Unpublished Survey Information) were produced between 1972 and 1977, mainly for internal use at Ordnance Survey. These were more of a `work-in-progress' plan as they showed updates of individual areas on a map. These maps were unpublished, and they do not represent a single moment in time. They were produced at both 1:2,500 and 1:1,250 scales.

#### Map Name(s) and Date(s)



#### Historical Map - Segment A13



#### **Order Details**

Order Number:	176558568_1_1
Customer Ref:	5166065/015
National Grid Reference:	626030, 239040
Slice:	A
Site Area (Ha):	8.95
Search Buffer (m):	100

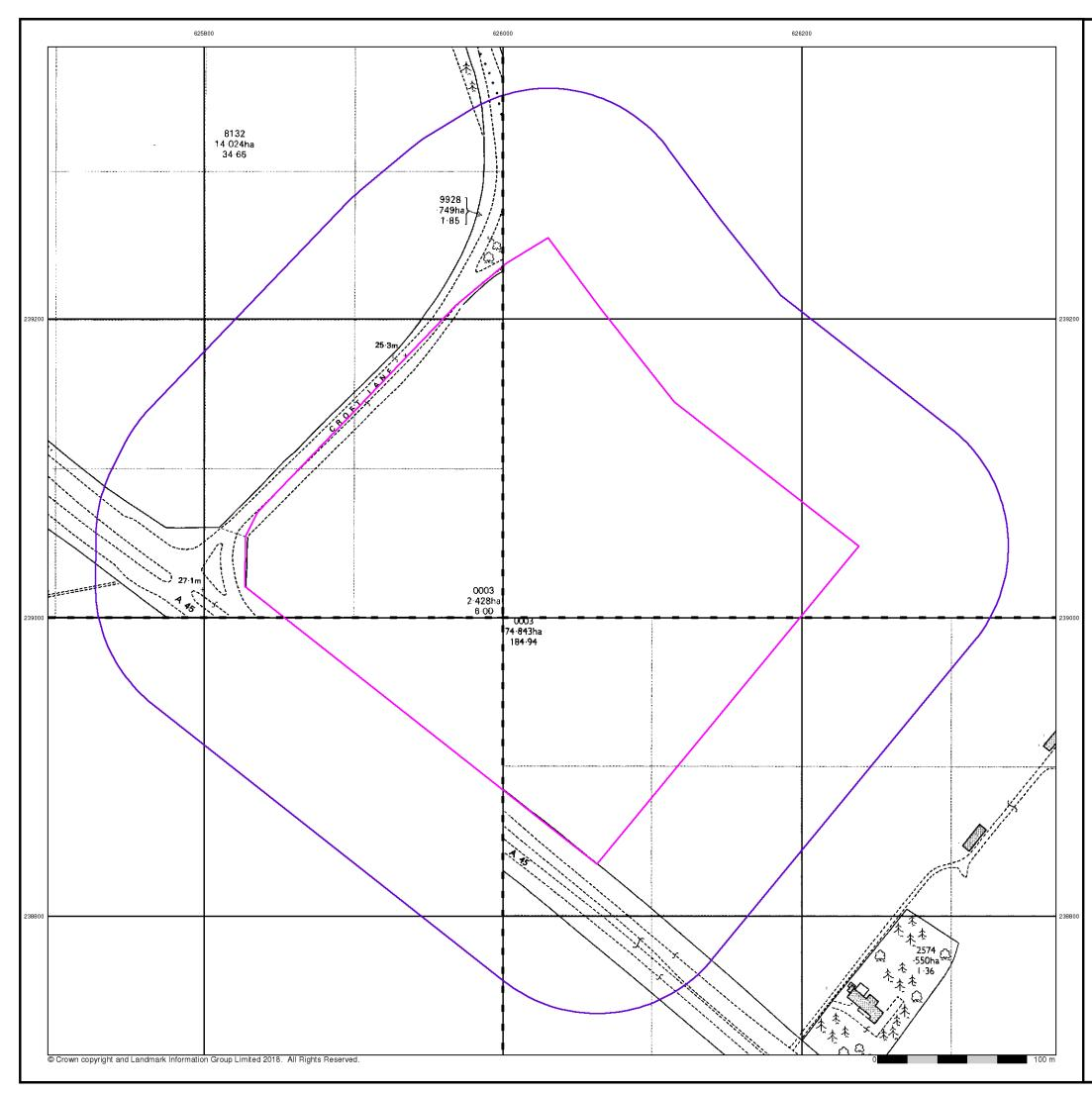
#### Site Details

Site at, Levington, Suffolk



Tel: Fax: Web:

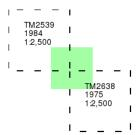
0844 844 9952 0844 844 9951 www.envirocheck.co.uk



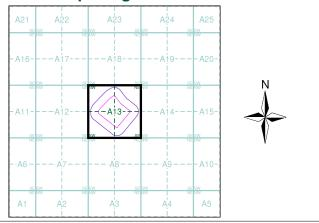
## Ordnance Survey Plan Published 1975 - 1984 Source map scale - 1:2,500

The historical maps shown were reproduced from maps predominantly held at the scale adopted for England, Wales and Scotland in the 1840's. In 1854 the 1:2,500 scale was adopted for mapping urban areas and by 1896 it covered the whole of what were considered to be the cultivated parts of Great Britain. The published date given below is often some years later than the surveyed date. Before 1938, all OS maps were based on the Cassini Projection, with independent surveys of a single county or group of counties, giving rise to significant inaccuracies in outlying areas.

#### Map Name(s) and Date(s)



#### Historical Map - Segment A13



#### **Order Details**

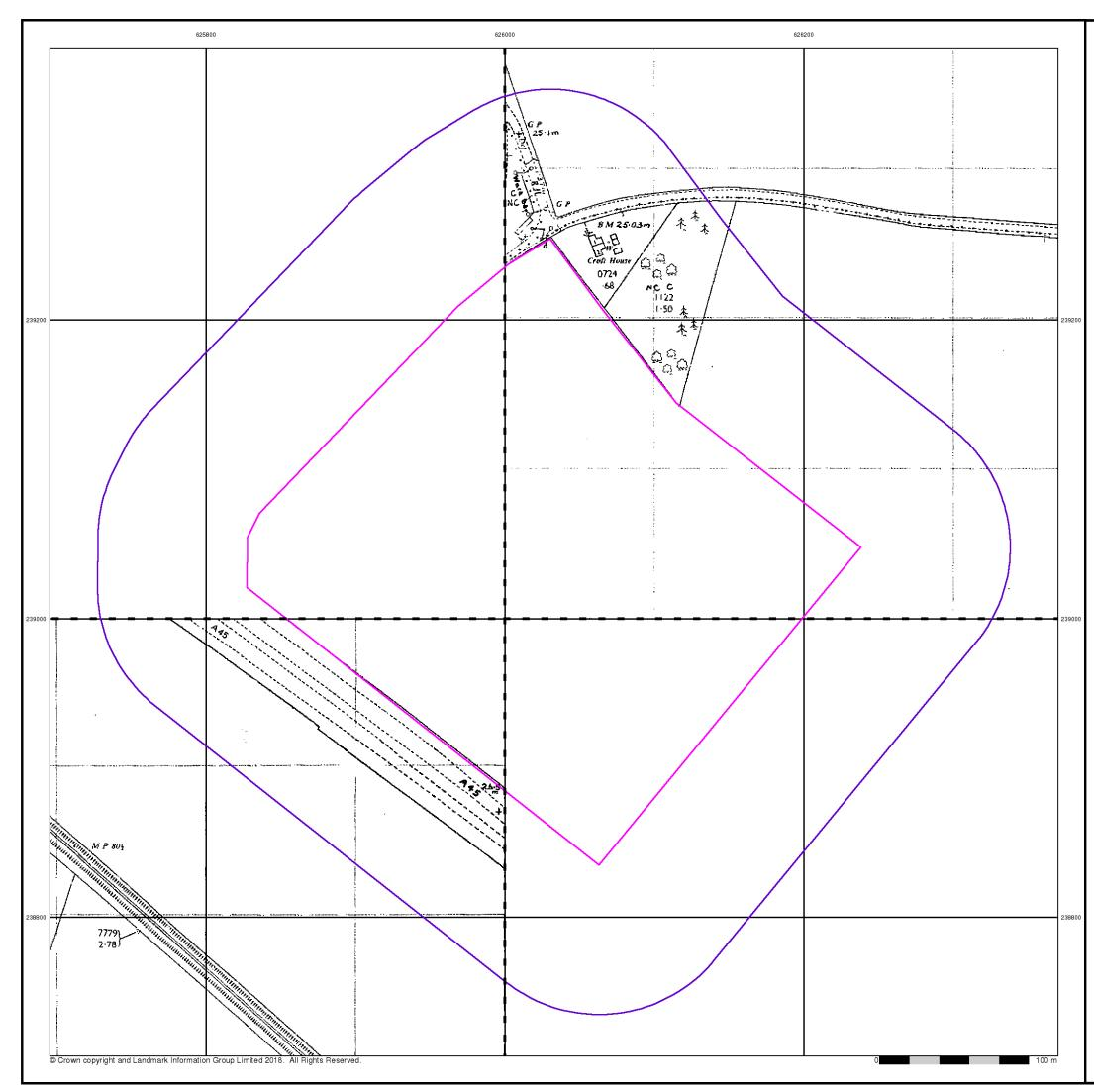
Order Number: Customer Ref:	176558568_1_1 5166065/015
National Grid Reference:	
Slice:	A
Site Area (Ha):	8.95
Search Buffer (m):	100

#### Site Details

Site at, Levington, Suffolk



0844 844 9952 0844 844 9951 www.envirocheck.co.uk



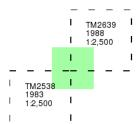
## Additional SIMs

#### Published 1983 - 1988

### Source map scale - 1:2,500

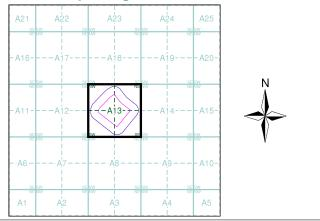
The SIM cards (Ordnance Survey's `Survey of Information on Microfilm') are further, minor editions of mapping which were produced and published in between the main editions as an area was updated. They date from 1947 to 1994, and contain detailed information on buildings, roads and land-use. These maps were produced at both 1:2,500 and 1:1,250 scales.

#### Map Name(s) and Date(s)



- - - -

#### Historical Map - Segment A13



#### **Order Details**

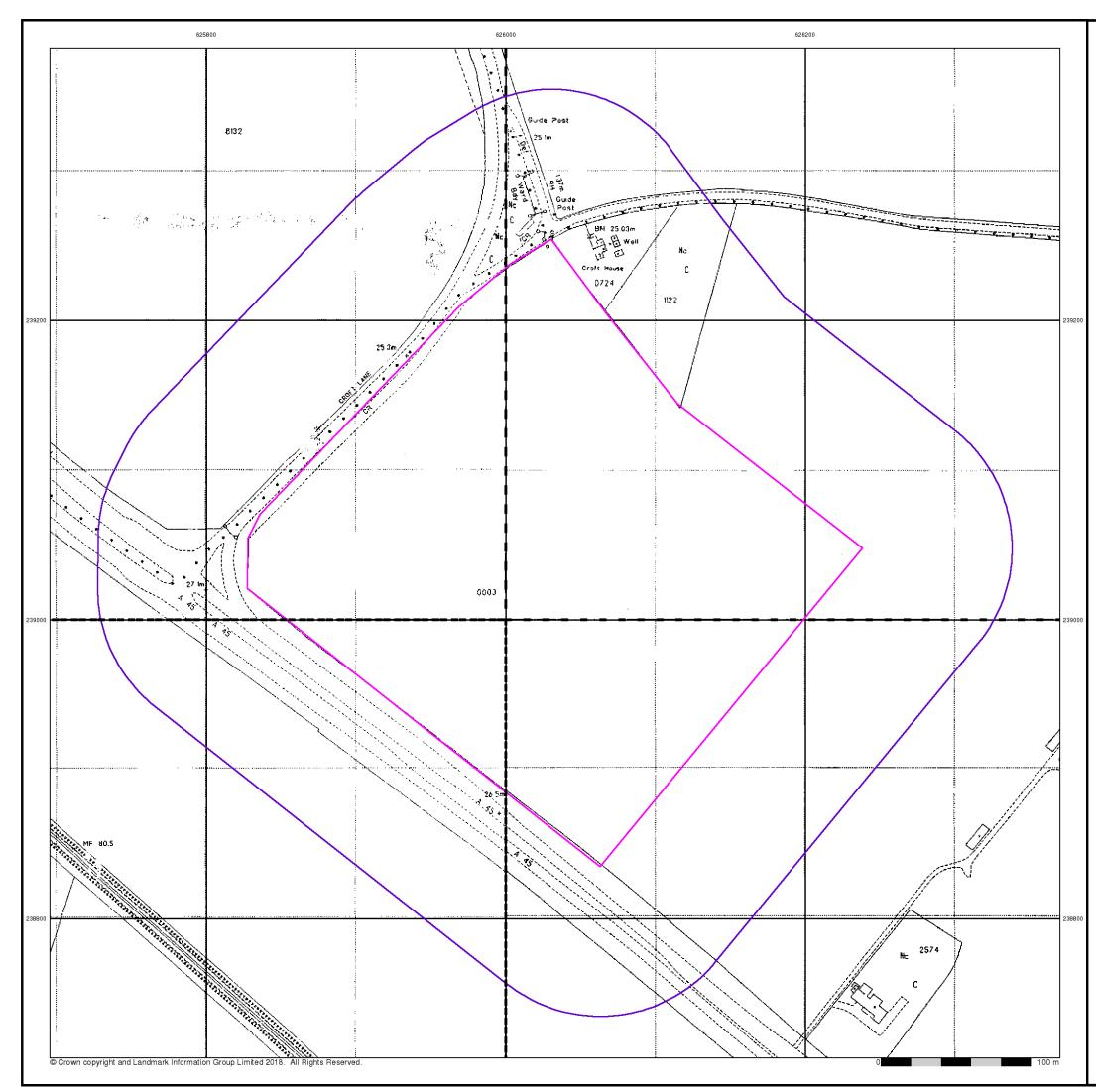
Order Number:	176558568_1_1
Customer Ref:	5166065/015
National Grid Reference:	626030, 239040
Slice:	Α
Site Area (Ha):	8.95
Search Buffer (m):	100

#### Site Details

Site at, Levington, Suffolk



0844 844 9952 0844 844 9951 www.envirocheck.co.uk



## Large-Scale National Grid Data

## Published 1993

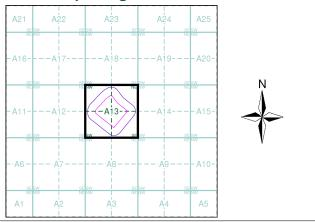
### Source map scale - 1:2,500

'Large Scale National Grid Data' superseded SIM cards (Ordnance Survey's 'Survey of Information on Microfilm') in 1992, and continued to be produced until 1999. These maps were the fore-runners of digital mapping and so provide detailed information on houses and roads, but tend to show less topographic features such as vegetation. These maps were produced at both 1:2,500 and 1:1,250 scales.

### Map Name(s) and Date(s)

_	_	_		_	_	_
L		2539	I.		2639	Т
T	199 1:2,	3 500	- I	199 1:2,	3 500	Т
L			1			Т
-	_	_		-	_	—
I.	TM	2538	1	тма	2638	Т
I	199 1:2,	3 500	Ι	199 1:2,	3 500	I
1			1			Т

#### Historical Map - Segment A13



#### **Order Details**


Order Number:	176558568_1_1
Customer Ref:	5166065/015
National Grid Reference:	626030, 239040
Slice:	A
Site Area (Ha):	8.95
Search Buffer (m):	100

#### Site Details

Site at, Levington, Suffolk



0844 844 9952 0844 844 9951 www.envirocheck.co.uk



## **Historical Aerial Photography**

### Published 1999

This aerial photography was produced by Getmapping, these vertical aerial photographs provide a seamless, full colour survey of the whole of Great Britain

#### Historical Aerial Photography - Segment A13

A21	A22	SE SW NE NW	A23	SE SW NE NW	A24	A25	
-A16	-A17-		-A18-		-A19-	A20-	
SE SW NE NW		SEISW NE NW		SE SW NE SW		SE SW NE NW	N A
-A11	-A12-		-A13-		-A14-	A15-	
SE SW NE NW		SE SW NE NW		SESW		SESW NENW	V
- · A6			- • <mark>Å</mark> 8 –		- · Å9 -	A10-	
se sw Ne NW	A2	SE SW NE NW	Å3	SE SW NE NW	A4	NE NW A5	

#### **Order Details**

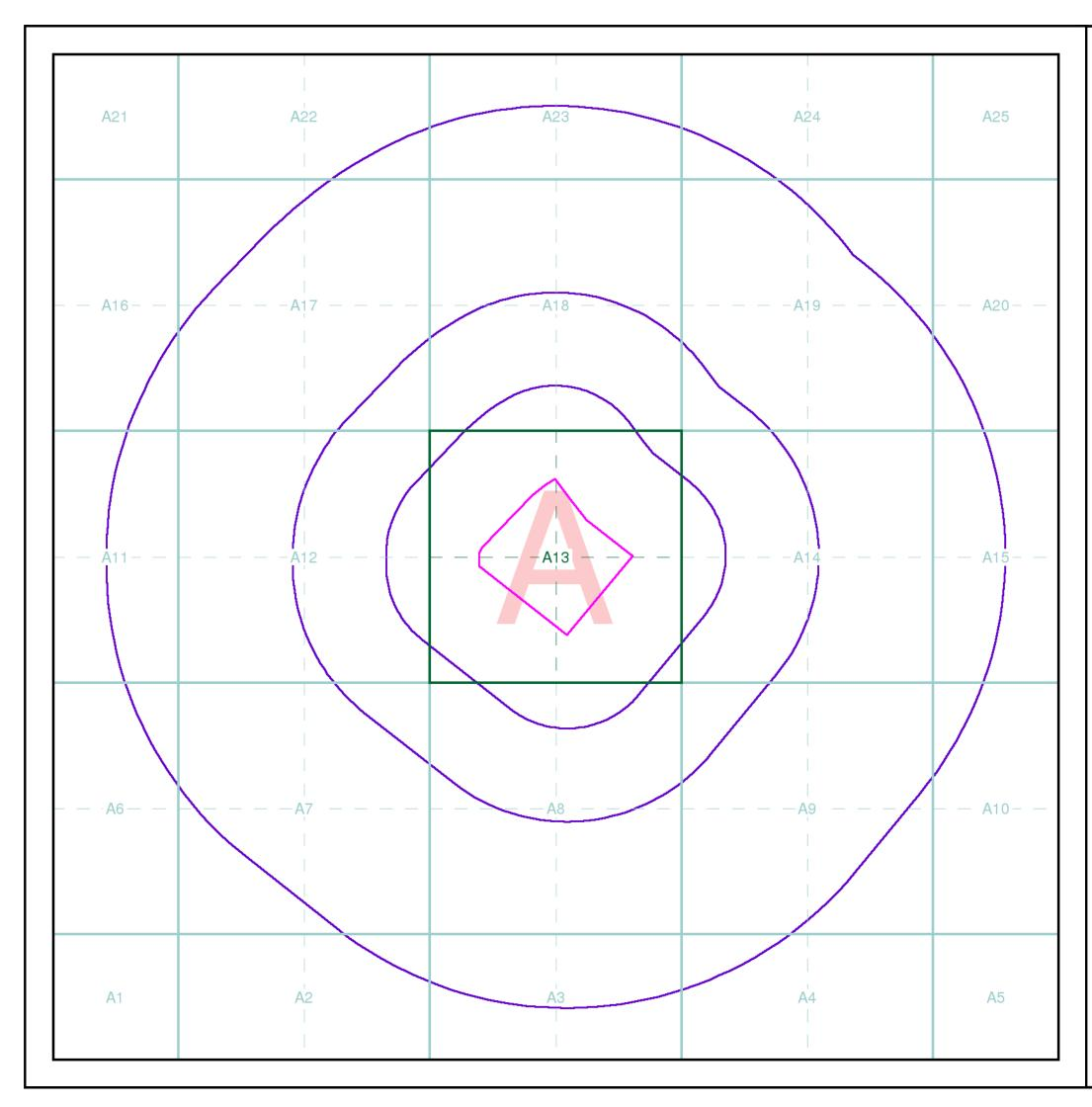
Order Number:	176558568_1_1
Customer Ref:	5166065/015
National Grid Reference:	626030, 239040
Slice:	A
Site Area (Ha):	8.95
Search Buffer (m):	100

Site Details Site at, Levington, Suffolk



0844 844 9952 0844 844 9951 www.envirocheck.co.uk

A Landmark Information Group Service v50.0 13-Aug-2018 Page 10 of 10



#### **Index Map**

For ease of identification, your site and buffer have been split into Slices, Segments and Quadrants. These are illustrated on the Index Map opposite and explained further below.

#### Slice

Each slice represents a 1:10,000 plot area (2.7km x 2.7km) for your site and buffer. A large site and buffer may be made up of several slices (represented by a red outline), that are referenced by letters of the alphabet, starting from the bottom left corner of the slice "grid". This grid does not relate to National Grid lines but is designed to give best fit over the site and buffer.

#### Segment

A segment represents a 1:2,500 plot area. Segments that have plot files associated with them are shown in dark green, others in light blue. These are numbered from the bottom left hand corner within each slice.

#### Quadrant

A quadrant is a quarter of a segment. These are labelled as NW, NE, SW, SE and are referenced in the datasheet to allow features to be quickly located on plots. Therefore a feature that has a quadrant reference of A7NW will be in Slice A, Segment 7 and the NW Quadrant.

A selection of organisations who provide data within this report:





British Geological Survey NATURAL ENVIRONMENT RESEARCH COUNCIL





Envirocheck reports are compiled from 136 different sources of data.

#### **Client Details**

Mrs C Ellis, Atkins Ltd, The Axis, 10 Holliday Street, Birmingham, B1 1TF

#### **Order Details**

Order Number: 176558568\_1\_1 Customer Ref: 5166065/015 National Grid Reference: 626030, 239040 Site Area (Ha): 8.95 Search Buffer (m): 1000

#### Site Details

Site at, Levington, Suffolk

Full Terms and Conditions can be found on the following link: http://www.landmarkinfo.co.uk/Terms/Show/515



Tel: Fax: Web:

0844 844 9952 0844 844 9951 www.envirocheck.co.uk

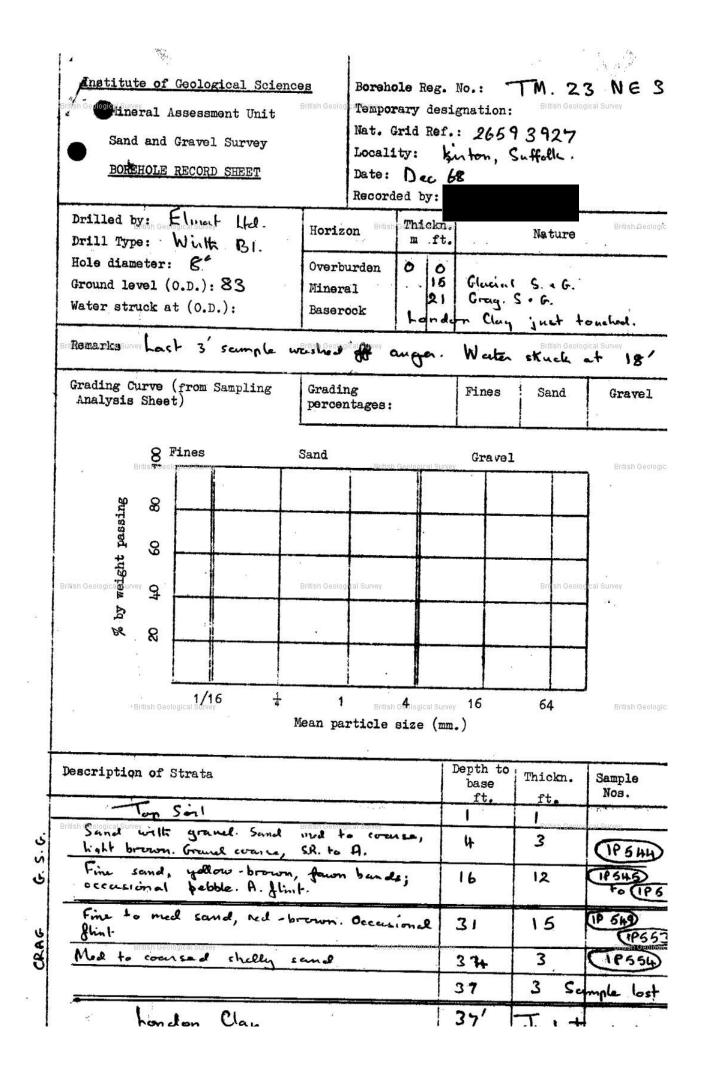
A Landmark Information Group Service v50.0 13-Aug-2018 Page 1 of 1





## Appendix C. BGS Borehole Logs

ę		<u>8</u> 5						α.	24.5						27	
							1	i							$\langle U \rangle$	
· 2		20						a 1.	-						56	
British Geological Si	urvey ,	25					British Geological S	urvéy	ar o			E	iritish G	eologica	al Survey	
		8							2							
terre tradination and	9						10 ×100 V								8	
•	TM 2	3 NE 5	3		2659 5	8927	Kirton, S	Buffoll	<b>k</b> *						5. K	
	Surfac	e level	(+ 25	.3 m	) + 83 ft					en (0.5 m)						
	Water Wirth	struck a B 1, 8 i	nch d	<del>5,5 n</del> iam.	<del>n) + 18 f</del> i	+19.8	2m + 651+			(1.0 m) 36 (0.2 + m) (			2			
1 <sup>2</sup>	Decer	mber 196	8		•		•	Pillin	la Casta						17 Phillip	in Contrate
*	Butish	Geological		1				BUUS	in Geolog	ical Survey Thickn	<b>688</b>	D	epth		BIIII	sh Geologic:
i i n	53									(m)	fi	(m)		ft		
the states				s	ioil					(0.3)	1	(0.3)		1		
· · ·	8							10			18	(4.0)	1	6	5. 6	
		al Sand Gravel	(a)		Pebbly Sand wi		el. Medium to c	oarsc		(4.6)	15	(4.9)		0		
1					light br	own sa	nd passing down	into								
Bullsh Geological St	urvey						fine sand, Grave n upper (0.9 m) 2		8 0			E	iritish G	eologica	t al Survey	
1 st 1					deposit	, fine,	subrounded								8	
e ta di Maria	Red (	Crag	(b)	) 5	Sand				-						()**	
* r r <sub>o</sub>					Fine to occasio		m sand, red-brow	'n,		(4.6)	15	(9.5)	2	11		
4	es -											(11.0)				
	$\mathcal{G}_{g}$				Medium	to coa	rse shelly sand	-		(1.8)	6	(11.3)	3	87		
20 10	Lond	on Clay			Clay				1	(0.2+)	0.5+	(11.5)	1	37.5	80	
e in the second s	British	Geological	Survey	6				Britis	sh Geolog	lical Survey	Descent				Britis	sh Geologic:
a =							Depth below surface (ft)		Fine	6	Percenta	I		avel		
a <u>a a</u> 1 a a			%		mm	%	- 1960, 1 <b>0</b>		-1/16	+1/10-1/4	+¼-1 46	+1-4 +4	-16 14	+16 6		
· · ·	(a)	Gravel	7	+ 10	5 6 + 4	1 6	$1 - 4 \\ 4 - 7$	$\hat{T}$	- 8	8 24	62	8	3	2	¥.	
the second se	8					10	7 - 10	e	No 2	grading in 12	nformation 73	n available 11	2	0		
: ·**>	36.	Sand	91		4 + 1 1 + ¼	13 65	10 - 13 13 - 16	ĩő	1	10	77	12	ō	Ő	<u>8</u> 5	
British Geological St	mau			- ;	4 + 1/16	13	British Geological S					E	ritich G		al Survey	
, i i i i i i i i i i i i i i i i i i i	nivey	Fines	2	- '	10	2	British osological o	urvey		32				SUIVAILLE	arouvey	
£9 · · ·	(b)	Gravel		+ 1		0	16 - 19		5	54	39	2	2	0	4	
· · · · · · · · · · · · · · · · · · ·	( <b>b</b> )	oraver	•		6 + 4	ĩ	19 - 22		1	64	34	1	0	0		
· · · · · · · ·		Sand	96		4 (+ 1	8	22 - 25 25 - 28		2	63 47	35 48	8	0	õ		
4 6 6 <sup>6 6</sup> 6	8			-	1 + 14	38	28 - 31		No	grading i 48	informatio 94	n availabl 9	8	0	5	
1. e., i. e. to e	$a_{ij}(z)$			- ;	4 + 1/16	55	31 - 34 34 - 37		No	grading i	information	n available		Ū	14 1	
1 . n	British (	Fings	Su <b>S</b> /ey	- 1	he	5		Britis	¥	ical Survey	1				Briti	sh Geologic:
	., .				1				53							
tel and a second	ero .				į.				12							
• * * ***	2				Í		1. 1									
14. e g a	132				1			2						•		
	×					~	i.								3 <u>9</u>	
ф							E 									
<ul> <li>British Geological St</li> </ul>	urvey						British Geological S	urvey	1			E	ritish G	eologica	al Survey	
e fa ser a de la								18							22	
·	•										20					
· .							<u>10</u>									
							** 37 t			т. 10						
· · ·	10						3.									
, <sup>2</sup>	Detters	Geological	Suma				25 3	C Dyitti-	th Garden	tical Russe					Dist	ch Gardania
	enusri i	eeneñical						DIHUS	in Geolog	ical Survey					entr	sh Geologic:
	9						4		632 - X							
а. а. 2								50		122				1		



British Geological Survey

C. S. S. S. S.

TM 24 SW 27 2367 4074 Levington, Suffolk

British Geological Survey

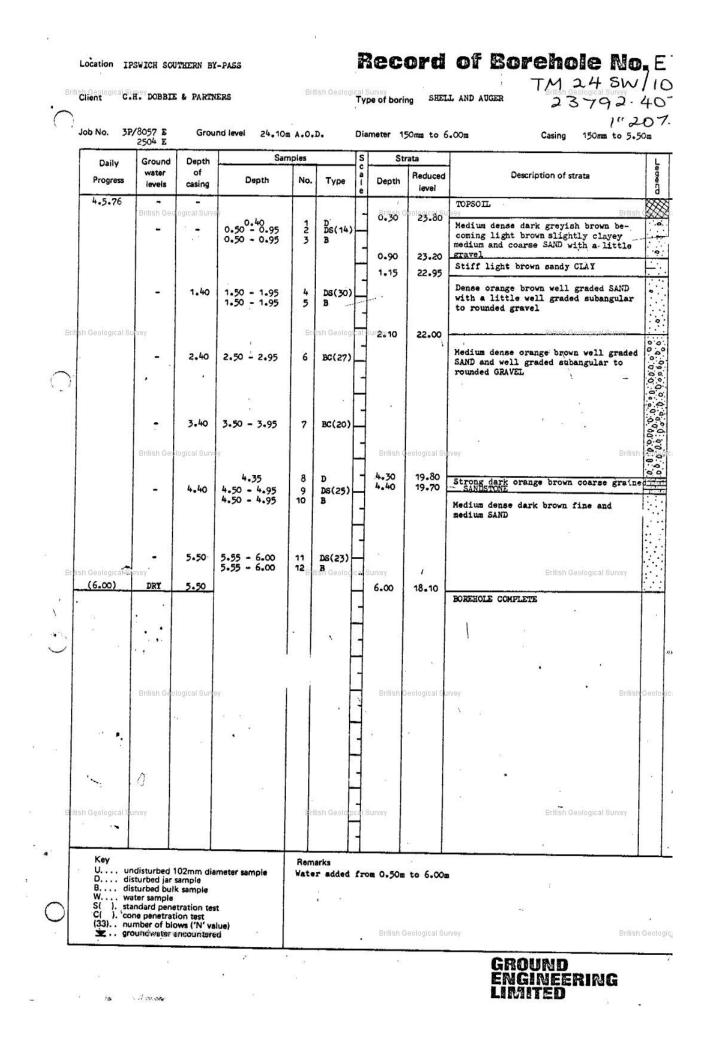
( ...;

3 B	TM	24 SW 27	23	67 4	1074		L	evington	, Suff	folk									1	
×	Wat Wirt	face (+ 24 er struck th B1, 8 i ober 1968	at (-	+ 17.	7 m)	58 f	ft			Minera	urden (0.3 m) ul (12.8 m) 42 ck (0.3 m'+)	2 ft						61	5	
3												Th	ickner			ı	Dept	h		
				s	oil.							(m) (0.3)		ft 1		(m		ft		1
British Geo									E	British Ge	ological Survey	(0.5)		1		(0	.3)	British (	Geologicąl Survey	
		cial Sand Gravel	(a)	S	Fin.		med	ium sand	here	omina c	o) rear	(6.4)		21	12	15	-	00	5 A A	
					with	dep	oth, '	whitish-l	brown	to yel	low-brown.	(0.4)		21		(0.	.7)	22	1.1.1	
					A tr	ace	of fi	ne grave	el.						1				1.10	з,
	Red	Crag	(b)	S	and.								i.							
					Fine	gane	medi se s	ium red-l taining.	A tr	sand v	vith purple fine gravel.	(1.8)		6		(8.	5)	28		0
British Geological Survey					Med com	ium <sub>el</sub> ninu	sand ted	l, brown shells.	wi th	şγ		(4.6)		15	British	Geo <b>(13.</b>	d)Gun	4,8	÷	
. ,	Lone	don Clay			Clay	•						(0.3+)		1+		(13.	4)	44	·	
							а. С			oth belo				Percen	tages				i	
							<i>a</i> .		5	(ft)	Fines		110-14	Sand +1/4-1	+1-4		Grav	rel +16		
	(a)	Gravel	1%		5 mm		0			1 - 4	2		6	80	12		0	0		
					, +4	:	1			4 - 7 7 - 10	1		13 40	71 54	11		4	0		
British Geo	ological S	su <b>Sand</b>	98%	-4 -1	+1		12 63		Ī	0 <sup>tish</sup> 13e	ological Survey		35	61	2	2	4 0	British C	Jeological Survey	
				-4	+1/		23	•		3 - 16 6 - 19	0		33 11	47 67	20		0	0		
		Fines	1%	-1/10			1			9 - 22	õ		24	59	15		2	0		10
1.P"																	,			
	(b)	Gravel	3%	+16	mm +4	:	0			2 - 25 5 - 28	1		14 29	72	13	i	01	0		2
		-			•	•	-		2	8 - 31	1		29	56 58	13		2 2	0		
		Sand		-4	+1	:	18 52			1 - 34 4 - 37	3 3		30 30	47	· 17		3	0	. ,	
British Geological Survey				-1/4	+1/1	Bi	25	Geologica	Surg	7 - 40	1		32	47 43	British 22	Geologic	a Sun 2	ve <b>0 -</b> 0	8,	
		Fines	2%	-1/-			2		40	0 - 49	2		19	38	34		7	0 %		×.
				/18			4													
5												e.,								
																			1	
																	1			7
British Geo	ological S	Survey				13			E	British Ge	ological Survey							British (	Jeological Survey	
																				1
*																				
			1												18 C 19 C					
·						D		0	0						<b>Number</b>	0	-1.0			
British Geological Survey				ł.		BI		Geologica	Surve	εy.					British	Geologic	ai sun	vey	15	
																			S.	
									1	05										
																14				
														÷.						
								1.												22

British Geological Survey

British Geological Survey

• British Geological Survey



http://scans.bgs.ac.uk/sobi\_scans/boreholes/564625/images/12179474.png

	Client	C.H. DOBBI	e & Partne	irs			I YP	e of Dorif	ng Srea	AND AUGER 23908.4061 1"2-07. Casing 150mm to 6.00m
	Job No.	32/8057 E 2504 E	Groun	d level 25.85m A	.o.D.	1			50mm to 6	.00m Casing 150mm to 6.00m
	Daily	Ground water levels	Depth of casing	Sam Depth	No.	Туре	S c a	Sti Depth	Reduced	Description of strata
	4.5.76	ieveis	l) gical Survey		-		e	British G	eological Sur	ey TOPSOIL British G
		•	æ	0.50	1	D		0.30	25.55	Medium dense light brown fine and medium SAND with scattered fine and medium subrounded gravel
			0.90	1.00 - 1.45 1.00 - 1.45	23	DS(18 B	<u>}</u> -		5	
Briti	sh Geological	Survey	9	2.00	840	h <b>D</b> eologia	-	urvey		British Geological Survey
		-	2.40	2.50 - 2.95	56	DS(25 B	-	2.20	23.65	Medium dense orange brown slightly clayey fine and medium SAND
<u> </u>	· .			к ж				3.20	22.65	Compact brown well graded SAND with
				3.50	7	ם	-			scattered well graded rounded gravel
	•	British Geo	logical Survey 3.90	4.00 - 4.45	8	BC(22	,  -  -	<b>3.80</b> ₀	e 10,22.05	Medium dense brown well graded SAND with a little angular to subrounded gravel
3 *				5.00	9	ס				
Briti	sa Geological	Survey -	5.50	5.55 - 6.00	10 Brite	BC(22		Urvey		British Geological Survey
	(6.00		6.00	1			Ľ	6.00	14.85	BOREHOLE COMPLETE
`\ .•					*					
نی) ر		1					-	-		5. S
		British Geo	logical Survey					British G	eological Surv	ey British Geol
à.								-		
Brite	st Geological	Survey			Briti	sh Geologia	as	u vey		British Geological Survey
							F	1		
60	D B	undisturt disturbed disturbed	jar sample bulk sample	diameter sample -		emarks ater add	led	from 0.	50m to 6.0	00a
C	S( C( (33)	water san     standard     cone pen     ord     number o     groundwa	penetration etration test if blows ('N'	value)				* British G	eological Surv	- Pry British Geol

$\bigcirc$		.H. DOBBI P/8057 E		NERS	4-0-1	25 27			omento 6	AND AUGER 239	4 SW/10 91.405 1"20 150mm to 5.50m	5
		2504 E	<del></del>		nples		s	Str				T
	Daily Progress	Ground water levels	Depth of casing	Depth	No.	Туре	c a l e	Depth	Reduced	Description o	strata	
•	• 5.0.76	British Geolo	gical Survey					0.30	26.70	TOPSOIL.	British Ge	XXX
		-	-	0.40 0.50 - 0.95 0.50 - 0.95	1 2 3	D DS(21) B				Medium dense becoming brown mottled grey sli fine and medium SAND w well graded subangular gravel	ghtly clayey ith scattered	
		-	1.40	1.50 - 1.95 1.50 - 1.95	4	DS(29) B					×	
Britist	Geological Surv	νeγ		а 	Britis	h Geologica	-	rvey		r · British (	Seological Survey	
	6 C	-	2.40	2.50 - 2.95 2.50 - 2.95	67	DS(31) B	H			ς Ν		
$\left( \right)$				2.50 - 2.55			Ľ	2.75	24.25	Medium dense orange br	own well graded	+
			3.40	3.50 - 3.95	8	BC(22)	-			SAND with some well gr to rounded gravel		
		British Geolo		5.50 - 5.55	ľ		F	British Gei	logical Surv	<b>`</b>	A	en
,									2		116 A 12	
	2.10	-	4.40	4.50 - 4.95	9	BC(28)	Н		•			1
							Н	5.25	21.75			
Dailyon	Geological Surv		5.50	5.55 - 6.00 5.55 - 6.00	10	DS(29)	I SU	vev	1	Medium dense dark oran and medium SAND	ge brown fine	
Cinis	(6.00)	DRY	5.50	5.55 - 6.00	10103	a Beologice	Ц	6.00	21.00	BOREHOLE COMPLETE	reological oursey	ŀ
X I	٠		8				L			bonalions contrasts		
0	411	•					-					
				¥.		9 Bi					2	
		British Geold	gical Survey					British Ge	ological Surv	γ	British Ge	eol
			. 1	э		09	Н					
							Ц			1		
							-					
British	Geological Surv	ey			Britis	h Geologici	1 Su	vey		British (	Seological Survey	
	nau						-			·	8	
	Кеу U u D d	indisturbed listurbed ja	102mm di r sample	ameter sample		narks ter adde	d f	rom 0.50	m to 6.0	Dm		
0	8d Wv S(),s	listurbed bu vater sampli tandard per	ulk sample e netration te	st		252					8	
9	(33) п	one penetra umber of b roundwate	ation test Nows ('N' v	alue)				British Geo	ological Surve	iy	British Ge	eo



## Appendix D. Zetica UXO Map

#### **UNEXPLODED BOMB RISK MAP**



#### SITE LOCATION

Map Centre: 624701,240139



#### LEGEND

High: Areas indicated as having a bombing density of 50 bombs per 1000acre miltary UXO find industry 1 or higher. Moderate: Areas indicated as having a bombing density of 15 to 49 bombs Luftwaffe targets transport dock per 1000acre. IJ Low: Areas indicated as having 15 bombs per 1000acre or less. utilities other

How to use your Unexploded Bomb (UXB) risk map? The map indicates the potential for Unexploded Bombs (UXB) to be present as a result of World War Two (WWII) bombing.

You can incorporate the map into your preliminary risk assessment\* for potential Unexploded Ordnance (UXO) for a site. Using this map, you can make an informed decision as to whether more in-depth detailed risk assessment\* is necessary.

#### What do I do if my site is in a moderate or high risk area?

Generally, we recommend that a detailed UXO desk study and risk assessment is undertaken for sites in a moderate or high UXB risk area.

More often than not, this further detailed research will conclude that the potential for a significant UXO hazard to be present on your site is actually low

Never plan site work or undertake a risk assessment using these maps alone. More detail is required, particularly where there may be a source of UXO from other military operations which are not reflected on these maps.

If my site is in a low risk area, do I need to do anything? If both the map and other research confirms that there is a low potential for UXO to be present on your site then, subject to your own comfort and risk tolerance, works can proceed with no special precautions.

A low risk really means that there is no greater probability of encountering UXO than anywhere else in the UK.

If you are unsure whether other sources of UXO may be present, you can ask for one of our pre-desk study assessments (PDSA)

If I have any questions, who do I contact?

tel: +44 (0) 1993 886682

email: uxo@zetica.com

web: www.zeticauxo.com

The information in this UXB risk map is derived from a number of sources and should be used in conjunction with the accompanying notes on our website: (https://zeticauxo.com/downloads-and-resources/risk-maps/)

Zetica cannot guarantee the accuracy or completeness of the information or data used and cannot accept any liability for any use of the maps. These maps can be used as part of a technical report or similar publication, subject to acknowledgment. The copyright remains with Zetica Ltd.

It is important to note that this map is not a UXO risk assessment and should not be reported as such when reproduced.

\*Preliminary and detailed UXO risk assessments are advocated as good practice by industry guidance such as CIRIA C681 'Unexploded Ordnance (UXO), a guide for the construction industry'.



# Appendix E. Definitions of Probability and Consequence

#### Table D.1 - Risk estimation - classification of probability

Classification	Definition of the probability of harm / pollution occurring
High Likelihood	The contaminant linkage exists and it is very likely to result in harm/pollution in the short term, and/or will almost inevitably result in harm/pollution in the long term, and/or there is current evidence of harm/pollution. Likelihood is defined as more likely than not and meets the definition of 'significant possibility' within Part 2A Contaminated Land Statutory Guidance.
Likely	The source, pathway and receptor exist for the contaminant linkage and it is probable that harm/pollution will occur. Circumstances are such that harm/pollution is not inevitable, but possible in the short term and likely over the long term. Likelihood is defined as reasonably possible and meets the definition of 'significant possibility' within Part 2A Contaminated Land Statutory Guidance.
Low Likelihood	The source, pathway and receptor exist and it is possible that harm / pollution could occur. Circumstances are such that harm/pollution is by no means certain in the long term and less likely in the short term.
Unlikely	The source, pathway and receptor exist for the contaminant linkage but it is improbable that harm/pollution will occur even in the long term.

#### Table D.2 - Risk estimation - classification of consequence

Classification	Definition of consequence
Human Health	Receptors – Site end user or other sensitive receptor
Severe	Acute damage to human health based on the effects on the critical human receptor. Concentrations of contaminants above appropriate site-specific assessment criteria. Harm meets definition of 'significant harm' within Part 2A Contaminated Land Statutory Guidance.
Medium	Chronic damage to human health based on the effects on the critical human receptor. Concentrations of contaminants above appropriate site-specific assessment criteria. Harm meets definition of 'significant harm' within Part 2A Contaminated Land Statutory Guidance.
Mild	No appreciable impact on human health based on the potential effects on the critical human receptor. Concentrations of contaminants above generic assessment criteria but below appropriate site-specific assessment criteria.
Minor	No appreciable impact on human health based on the effects on the critical human receptor. Concentrations of contaminants below appropriate generic assessment criteria.
Human Health	Receptors – Site construction workers
Severe	Exposure to hazardous substances resulting in a reportable death, major injury, 3- day injury or illness/disease under RIDDOR.
Medium	Exposure to hazardous substances resulting in a dangerous occurrence reportable under RIDDOR. Exposure to hazardous substances resulting in exceedance of a workplace exposure limit.
Mild	Exposure to hazardous substances resulting in limited effects such as headache, dizziness, nausea. Exposures below the workplace exposure limits. Not reportable under RIDDOR.
Minor	Minor exposure to hazardous substance resulting in no appreciable ill health effects.
	NOT PROTECTIVELY MARKED




Controlled V	Vater Receptors
Severe	Pollution of a Principal Aquifer within a source protection zone or potable supply characterised by a breach of drinking water standards. Pollution of a surface water course characterised by a breach of an Environmental Quality Standard (EQS) at a statutory monitoring location or resulting in a change in General Quality Assessment (GQA) grade of river reach. Discharge of a List I or List II substance to groundwater. Pollution meets Part 2A Contaminated Land Statutory Guidance definition.
Medium	Pollution of a Principal Aquifer outside a source protection zone or a Secondary A Aquifer characterised by a breach of drinking water standards. Pollution of an industrial groundwater abstraction or irrigation supply that impairs its function. Substantial pollution but insufficient to result in a change in the GQA grade of river reach Pollution meets Part 2A Contaminated Land Statutory Guidance definition.
Mild	Low levels of pollution of a Principal Aquifer outside a source protection zone or an industrial abstraction, or pollution of a Secondary Aquifer. Low levels of pollution insufficient to result in a change in the GQA grade of river reach, pollution of a surface water course without a quality classification.
Minor	No appreciable pollution, or pollution of a low sensitivity receptor such as a non- aquifer or a surface water course without a quality classification
Property Re	ceptors – Buildings, Foundations and Services
Severe	Catastrophic damage to buildings, such as explosion. Catastrophic failure of foundations and services. Substantial damage to a Scheduled Monument significantly impairing the by reason of which the monument is scheduled. Harm meets definition of 'significant harm' within Part 2A Contaminated Land Statutory Guidance.
Medium	Substantial damage to buildings and foundations rendering the structures unsafe. Substantial damage to services impairing their function. Significant damage to a Scheduled Monument significantly impairing the reason of which the monument is scheduled. Harm meets definition of 'significant harm' within Part 2A Contaminated Land Statutory Guidance.
Mild	Significant damage to buildings and foundations but not resulting in them being unsafe for occupation. Damage to services but not sufficient to impair their function. Damage to a Scheduled Monument but no significant impairment to the reason of which the monument is scheduled.
Minor	Easily repairable damage to buildings, foundations and services.
Property Re	ceptors – Crops and Livestock and Ecological Receptors
Severe	Substantial loss in the value of crops or domestically-grown produce. Death to livestock, domesticated animals or wild animals subject to shooting or fishing rights. Harm meets definition of 'significant harm' within Part 2A Contaminated Land Statutory Guidance.
Medium	Substantial diminution in yield (over 20% reduction) of crops or domestically- grown produce. Serious disease or other serious physical damage to livestock, domesticated animals or wild animals subject to shooting or fishing rights. Harm meets definition of 'significant harm' within Part 2A Contaminated Land Statutory Guidance.
Mild	Harm to crops but not resulting in a substantial loss in value or diminution in yield (less than 20% reduction). Limited harm in terms of disease or other physical damage to livestock, domesticated animals or wild animals subject to shooting or fishing rights.
Minor	No appreciable harm, or harm to a low sensitivity receptor.


#### Controlled Water Receptors



## Appendix F. Site Visit Photographs









Atkins Limited The Axis 10 Holliday Street Birmingham B1 1TF

Tel: +44 (0)121 483 5000 Fax: +44 (0)121 483 5252

© Atkins Limited except where stated otherwise



NOT PROTECTIVELY MARKED

VOLUME 8, CHAPTER 11, APPENDIX 11B: CONCEPTUAL SITE MODELS

edfenergy.com

NOT PROTECTIVELY MARKED

Volume 8 Appendix 11B Conceptual Site Models |



#### NOT PROTECTIVELY MARKED

### Contents

1.	Conceptual site models	. 1
----	------------------------	-----

### **Tables**

Table 1.1: Construction phase conceptual site model	1
Table 1.2: Operation phase conceptual site model	5
Table 1.3: Removal and reinstatement phase conceptual site model	8

#### **Plates**

None provided.

### **Figures**

None provided.

i



#### NOT PROTECTIVELY MARKED

## 1. Conceptual Site Models

#### Table 1.1: Construction phase conceptual site model.

Source	Receptor		Contaminant Exposure / Migration	Baseline				Construction mitigation.	n with Primary a	nd Tertiary	Secondary Mitigation Measures.	n Construction with Primary, 1 Secondary Mitigation.			and
			Pathway.	Probability	Consequence	Risk Categor	ry.	Probability	Consequence	Risk Category.		Probability	Consequence	Risk Categ	ory.
On Site: Human health: Made Ground associated with the construction of Felixstowe Road as well as activities associated with their operation: Human health: On-site.	health:	Farmers and workers on agricultural land.	Dermal contact with and ingestion of contaminants in soil, soil-derived dust and	Unlikely	Minor	Very I risk.		Receptor not present.			investigation undertaken post planning to inform the	Receptor not present.			
	Users of Felixstowe Road.	water. Inhalation of contaminants in soil, soil-derived dust, fibres	Unlikely	Minor	Very I risk.		Receptor not present.			detailed design and confirm the ground conditions and contamination status	Receptor not present.				
A range of inorganic and organic contaminants	Constru mainte		and gas/ vapours.	Receptor not present.				Low likelihood.	Minor	Very low risk.	of the site including soil and groundwater sampling and	Unlikely <sup>1</sup>	Minor	Very risk.	low
including the potential for asbestos. Fuels and oils attributed to spills from vehicles on the roads		Users of the new freight management facility.		Receptor not present.				Receptor not present.			monitoring. Remediation of soil and groundwater contamination prior to construction (e.g.	Receptor not present.			
boundary, plus exhaust particulates. Farmland within site boundary.	tential for unmapped mers tips: intamination risk from rbicides, pesticides, age, effluent, and fuel	Residents in adjacent properties and users of neighbouring commercial properties.	Dermal contact with and ingestion of contaminants in soil, soil-derived dust and water which may have migrated off-site.	Unlikely	Minor	Very I risk.	low	Low likelihood.	Minor	Very low risk.	source removal, treatment or capping) if deemed necessary.	Unlikely	Minor	Very risk.	low
farmers tips: Contamination risk from		Pedestrians accessing surrounding roads and footpaths.	Inhalation of contaminants in soil- derived dust, fibres and gas/ vapours which may have	Unlikely	Minor	Very I risk.		Low likelihood.	Minor	Very low risk.		Unlikely	Minor	Very risk.	low
organic contamination including metals and hydrocarbons, Polychlorinated Biphenyls (PCBs), asbestos, etc. Controlled Waters.	Farmers and workers on agricultural land.	migrated off-site.	Unlikely	Minor	Very I risk.	low	Low likelihood.	Minor	Very low risk.		Unlikely	Minor	Very risk.	low	
		Principal	Leaching/ migration of contaminants in soil to groundwater in underlying aquifers.	Unlikely	Medium	Low risk		Low likelihood.	Medium	Moderate/ low Risk.		Unlikely	Mild	Very risk.	low
	Pri	Bedrock aquifer.	Migration of contaminated water	Unlikely	Medium	Low risk		Low likelihood.	Medium	Moderate/ low Risk.		Unlikely	Mild	Very risk.	low

<sup>1</sup> It has been assumed that all construction workers will adhere to site working practices, including use of appropriate personal protective equipment (PPE).

edfenergy.com



Source	Receptor		Contaminant Exposure / Migration	Baseline			Construction mitigation.	n with Primary a	and Tertiary	Secondary Mitigation Measures.	Construction Secondary Mi	with Primary, itigation.	Fertiary and
			Pathway.	Probability	Consequence	Risk Category.	Probability	Consequence	Risk Category.		Probability	Consequence	Risk Category.
			through preferential pathways such as underground services, pipes and granular material to groundwater in underlying aquifers.										
		Ponds within 500 study area.	Lateral migration of contaminated groundwater with discharge to surface watercourses as base flow.	Unlikely	Minor	Very low risk.	Low likelihood.	Minor	Very low risk.		Unlikely	Minor	Very low risk.
			Discharge of contaminants entrained in surface water run-off followed by overland flow and discharge.	Unlikely	Minor	Very low risk.	Low likelihood.	Minor	Very low risk.		Unlikely	Minor	Very low risk.
	Property / Services.	Existing on-site services and structures.	Direct contact of contaminants in soil and/ or groundwater with buried service.	Unlikely	Mild	Very low risk.	Low likelihood.	Mild	Low risk.		Unlikely	Minor	Very low risk.
			Migration of contaminated groundwater, ground gas and/ or vapours along strata and preferential pathways.	Unlikely	Mild	Very low risk.	Low likelihood.	Mild	Low risk.		Unlikely	Minor	Very low risk.
		Existing off-site services and structures (including burial mounds).	Migration of contaminated groundwater, ground gas and/ or vapours along strata and preferential pathways.	Unlikely	Minor	Very low risk.	Low likelihood.	Minor	Very low risk.		Unlikely	Minor	Very low risk.
		Future on-site services and structures.	Direct contact of contaminants in soil and/ or groundwater with buried services.	not			Receptor not present.				Receptor not present.		
			Migration of contaminated groundwater, ground gas and/ or vapours along strata and preferential pathways.	-			Receptor not present.				Receptor not present.		



Source	Receptor		Contaminant Exposure / Migration	Baseline			Construction mitigation.	n with Primary a	nd Tertiary	Secondary Mitigation Measures.	Construction Secondary Mi	with Primary, <sup>•</sup> tigation.	Tertiary and
			Pathway.	Probability	Consequence	Risk Category.	Probability	Consequence	Risk Category.		Probability	Consequence	Risk Category.
		Crops / livestock (on- site).	Migration of contaminated waters/ dust/ fibres and	Unlikely	Minor	Very low risk.	Receptor not present.				Receptor not present.		
		Crops / livestock (off- site).	subsequent uptake by crops or ingestion/ inhalation/ dermal contact by livestock.	Unlikely	Minor	Very low risk.	Low likelihood.	Minor	Very low risk.		Unlikely	Minor	Very low risk.
Off-site Made Ground associated with the construction of the roads including A14,	Human health: On-site.	Farmers/ workers on agricultural land.	Dermal contact with and ingestion of contaminants in soil- derived dust and water.	Unlikely	Minor	Very low risk.	Receptor not present.				Receptor not present.		
Felixstowe Road and local roads adjacent to the site, as well as activities associated with their		Users of Felixstowe Road.	Inhalation of contaminants in soil- derived dust, fibres and gas/ vapours.	Unlikely	Minor	Very low risk.	Receptor not present.				Receptor not present.		
operation. Made Ground associated		Construction / maintenance workers.		Receptor not present.			Low likelihood.	Minor	Very low risk.		Unlikely	Minor	Very low risk.
with the construction of the Felixstowe Branch line and activities associated with its operation.		Users of the new freight management facility.		Receptor not present.			Receptor not present.				Receptor not present.		
Former gravel pits located 150m west, 200m north and 400m north-east likely to be	Controlled Waters.	Secondary A superficial aquifer and Principal	Leaching/ migration of contaminants in soil to groundwater in underlying aquifers.	Unlikely	Medium	Low risk.	Low likelihood.	Medium	Moderate/ low Risk.		Unlikely	Medium	Low risk.
infilled. Unregistered refuse tip (Skouldings Pit) located 200m north. Farmland within 500m of the site.		Bedrock aquifer.	Migration of contaminated water through preferential pathways such as underground services, pipes and granular material to groundwater in underlying aquifers.	Unlikely	Medium	Low risk.	Low likelihood.	Medium	Moderate/ low Risk.		Unlikely	Medium	Low risk.
A range of organic contaminants including hydrocarbons, oils, PCBs, Polycyclic Aromatic Hydrocarbons (PAHs),	Property / services.	Existing on-site services and structures.	Migration of contaminated groundwater, ground gas and/ or vapours along strata and preferential pathways.	Unlikely	Minor	Very low risk.	Low likelihood.	Minor	Very low risk.		Unlikely	Minor	Very low risk.



Source	Receptor		Contaminant Exposure / Migration	Baseline			Construction mitigation.	n with Primary a	nd Tertiary	Secondary Mitigation Measures.	Construction Secondary Mi	with Primary, T tigation.	<b>Fertiary and</b>
			Pathway.	Probability	Consequence	Risk Category.	Probability	Consequence	Risk Category.		Probability	Consequence	Risk Category.
solvents and creosote; metal, herbicides, pesticides, silage, effluent, asbestos, etc. Potential for vapour and / or ground gas generation.		structures.	Migration of contaminated groundwater, ground gas and/ or vapours along strata and preferential pathways.	not present.			Receptor not present.				Receptor not present.		
		livestock (on- site).	Migration of contaminated waters/ dust/ fibres and subsequent uptake by crops or ingestion/ inhalation / dermal contact by livestock.		Minor	Very low risk.	Receptor not present.				Receptor not present.		



# Table 1.2: Operation phase conceptual site model.

Source	Receptor		Contaminant Exposure/ Migration Pathway.	Baseline				Operation Mitigation proposed undertaken).			Operation v Secondary M	vith Primary, T itigation.	ertiary	and
				Probability	Consequence	Risk Catego	ory.	Probability	Consequence	Risk Category.	Probability	Consequence	Risk Categ	jory.
On-site: Made Ground associated with the	Human health: On-site.	Farmers and workers on agricultural land.	Dermal contact with and ingestion of contaminants in soil, soil-derived dust and water.	Unlikely	Minor	Very risk.	low	Receptor not present.			Receptor not present.			
construction of Felixstowe Road as well as activities associated		Users of Felixstowe Road.	Inhalation of contaminants in soil, soil-derived dust, fibres and gas/ vapours.	Unlikely	Minor	Very risk.	low	Unlikely	Minor	Very low risk.	Unlikely	Minor	Very risk.	low
with their operation: A range of inorganic and organic		Construction / maintenance workers.		Unlikely	Minor	Very risk.	low	Unlikely	Minor	Very low risk.	Unlikely <sup>2</sup>	Minor	Very risk.	low
contaminants including the potential for asbestos. Fuels and oils attributed to spills from vehicles on the roads included within the site boundary, plus		Users of the new freight management facility.		Receptor not present.				Unlikely	Minor	Very low risk.	Unlikely	Minor	Very risk.	low
exhaust particulates. Farmland within site boundary. Potential for unmapped farmers tips:	Human health: Off-site.	Residents in adjacent properties and users of neighbouring commercial properties.	Dermal contact with and ingestion of contaminants in soil, soil-derived dust and water which may have migrated off-site.	Unlikely	Minor	Very risk.	low	Unlikely	Minor	Very low risk.	Unlikely	Minor	Very risk.	low
Contamination risk from herbicides, pesticides, silage, effluent, and fuel oils. Risk of inorganic and organic		Pedestrians accessing surrounding roads and footpaths.	derived dust, fibres and gas/ vapours which may have migrated off-site.	Unlikely	Minor	Very risk.	low	Unlikely	Minor	Very low risk.	Unlikely	Minor	Very risk.	low
contamination including metals and hydrocarbons, PCBs, asbestos, etc.		Farmers and workers on agricultural land.		Unlikely	Minor	Very risk.	low	Unlikely	Minor	Very low risk.	Unlikely	Minor	Very risk.	low
	Controlled Waters.	Superficial aquifer	Leaching/ migration of contaminants in soil to groundwater in underlying aquifers.	Unlikely	Medium	Low ris	sk.	Unlikely	Mild	Very low risk.	Unlikely	Mild	Very risk.	low
			Migration of contaminated water through preferential pathways such as underground services, pipes and granular material to groundwater in underlying aquifers.		Medium	Low ris	sk.	Unlikely	Mild	Very low risk.	Unlikely	Mild	Very risk.	low
		Ponds within 500m	Lateral migration of contaminated groundwater with discharge to		Minor	Very	low	Unlikely	Minor	Very low risk.	Unlikely	Minor	Very	low

<sup>2</sup> It has been assumed that all construction workers will adhere to site working practices, including use of appropriate PPE.



Source	Receptor		Contaminant Exposure/ Migration Pathway.	Baseline				Operation Mitigation proposed undertaken).	(assumed al		Operation v Secondary M	vith Primary, 1 litigation.	ertiary	and
				Probability	Consequence	Risk Categor		Probability	Consequence	Risk Category.	Probability	Consequence	Risk Categ	jory.
		of the site.	surface watercourses as base flow.			risk.							risk.	
			Discharge of contaminants entrained in groundwater and/ or surface water run-off followed by overland flow and discharge.	Unlikely	Minor	Very I risk.	low	Unlikely	Minor	Very low risk.	Unlikely	Minor	Very risk.	low
	Property / services.	Existing on-site services and structures.	Direct contact of contaminants in soil and/ or groundwater with buried service.	Unlikely	Mild	Very I risk.	low	Unlikely	Minor	Very low risk.	Unlikely	Minor	Very risk.	low
			Migration of contaminated groundwater, ground gas and/ or vapours along strata and preferential pathways.	Unlikely	Mild	Very I risk.	low	Unlikely	Minor	Very low risk.	Unlikely	Minor	Very risk.	low
		Existing off-site services and structures (including burial mounds).	Migration of contaminated groundwater, ground gas and/ or vapours along strata and preferential pathways.	Unlikely	Minor	Very I risk.	low	Unlikely	Minor	Very low risk.	Unlikely	Minor	Very risk.	low
		Future on-site services and structures.	Direct contact of contaminants in soil and/ or groundwater with buried services.					Unlikely	Minor	Very low risk.	Unlikely	Minor	Very risk.	low
			Migration of contaminated groundwater, ground gas and/ or vapours along strata and preferential pathways.	Receptor not present.				Unlikely	Minor	Very low risk.	Unlikely	Minor	Very risk.	low
		Crops / livestock (on-site).	Migration of contaminated waters/ dust/ fibres and		Minor	Very I risk.		Receptor not present.			Receptor not present.			
		Crops / livestock (off-site).	subsequent uptake by crops or ingestion/ inhalation/ dermal contact by livestock.		Minor	Very I risk.	low	Unlikely	Minor	Very low risk.	Unlikely	Minor	Very risk.	low
Off-site: Made Ground associated with the construction of the roads	Human health: On-site.		Dermal contact with and ingestion of contaminants in soil- derived dust and water. Inhalation of contaminants in soil- derived dust, fibres and gas/	Unlikely	Minor	Very I risk.		Receptor not present.			Receptor not present.			
including A14, Felixstowe Road and local roads adjacent to the site, as well as activities	Users of	vapours.	Unlikely	Minor	Very I risk.	low	Unlikely	Minor	Very low risk.	Unlikely	Minor	Very risk.	low	
associated with their operation.		Construction / maintenance workers.		Receptor not present.				Unlikely	Minor	Very low risk.	Unlikely	Minor	Very risk.	low



Source	Receptor		Contaminant Exposure/ Migration Pathway.	Baseline			Operation Mitigation proposed undertaken)	$\sim$			vith Primary, T litigation.	ertiary and
				Probability	Consequence	Risk Category.	Probability	Consequence	Risk Category.	Probability	Consequence	Risk Category.
Made Ground associated with the construction of the Felixstowe Branch line and		Users of the new freight management facility.		Receptor not present.			Unlikely	Minor	Very low risk.	Unlikely	Minor	Very low risk.
activities associated with its operation. Former gravel pits Located 150m	Controlled Waters.	Secondary A Superficial aquifer and Principal Bedrock aquifer.	Leaching/ migration of contaminants in soil to groundwater in underlying aquifers.	Unlikely	Medium	Low risk.	Unlikely	Medium	Low risk.	Unlikely	Medium	Low risk.
west, 200m north and 400m north-east likely to be infilled. Unregistered refuse tip (Skouldings Pit) located 200m north.			Migration of contaminated water through preferential pathways such as underground services, pipes and granular material to groundwater in underlying aquifers.	Unlikely	Medium	Low Risk.	Unlikely	Medium	Low risk.	Unlikely	Medium	Low risk.
Farmland within 500m of the site.	Property / services.	Existing on-site services and structures.	Migration of contaminated groundwater, ground gas and/ or vapours along strata and preferential pathways.	Unlikely	Minor	Very low risk.	Unlikely	Minor	Very low risk.	Unlikely	Minor	Very low risk.
including hydrocarbons, oils, PCBs, PAHs, solvents and creosote; metal, herbicides, pesticides, silage, effluent, asbestos, etc. Potential for vapour		Future on-site services and structures.	Migration of contaminated groundwater, ground gas and/ or vapours along strata and preferential pathways.	Receptor not present.			Unlikely	Minor	Very low risk.	Unlikely	Minor	Very low risk.
and / or ground gas generation.		Crops / livestock (on-site).	Migration of contaminated waters/ dust/ fibres and subsequent uptake by crops or ingestion/ inhalation/ dermal contact by livestock.	Unlikely	Minor	Very low risk.	Receptor not present.			Receptor not present.		



# Table 1.3: Removal and reinstatement phase conceptual site model.

Source	Receptor		Contaminant Exposure/ Migration Pathway.	Baseline				Removal and and Tertiary	d Reinstatement Mitigation.	with Pri	imary	Secondary Mitigation Measures.		and Reinstate Tertiary and		with ondary
				Probability	Consequence	Risk Category		Probability	Consequence	Risk Catego	ory.		Probability	Consequence	Risk Categ	ory.
On-site: Made Ground	Human health: On-site.	Farmers and workers on agricultural land.	Dermal contact with and ingestion of contaminants in soil,	Unlikely	Minor	Very l risk.		Low likelihood.	Minor	Very risk.	low	Intrusive ground investigation undertaken post	Unlikely	Minor	Very risk.	low
associated with the construction of Felixstowe Road as well		Users of Felixstowe Road.	soil-derived dust and water. Inhalation of	Unlikely	Minor	Very le risk.		Low likelihood.	Minor	Very risk.	low	operation including soil and groundwater	Unlikely	Minor	Very risk.	low
as activities associated with their operation:		Construction / maintenance workers.	contaminants in soil, soil-derived dust, fibres and gas/ vapours.	Receptor not present.				Low likelihood.	Minor	Very risk.	low	sampling and monitoring.	Unlikely	Minor	Very risk.	low
A range of inorganic and organic contaminants including the potential for		Users of the new freight management facility.		Receptor not present.				Receptor not present.				Remediation of soil and groundwater contamination prior to construction (e.g.	Receptor not present.			
asbestos. Fuels and oils attributed to spills from vehicles on the roads included within the site boundary, plus exhaust particulates.	Off-site.	Residents in adjacent properties and users of neighbouring commercial properties.	Dermal contact with and ingestion of contaminants in soil, soil-derived dust and water which may have migrated off-site. Inhalation of	Unlikely	Minor	Very li risk.		Low likelihood.	Minor	Very risk.	low	source removal, treatment or capping) if deemed necessary.	Unlikely	Minor	Very risk.	low
Farmland within site boundary. Potential for unmapped farmers tips: Contamination risk from		Pedestrians accessing surrounding roads and footpaths.	contaminants in soil- derived dust, fibres and gas/ vapours which may	Unlikely	Minor	Very l risk.		Low likelihood.	Minor	Very risk.	low		Unlikely	Minor	Very risk.	low
herbicides, pesticides, silage, effluent, and fuel oils. Risk of inorganic		Farmers and workers on agricultural land.		Unlikely	Minor	Very l risk.		Low likelihood.	Minor	Very risk.	low		Unlikely	Minor	Very risk.	low
and organic contamination including metals and hydrocarbons, PCBs,	Waters.	Secondary A Superficial aquifer and	Leaching/ migration of contaminants in soil to groundwater in underlying aquifers.		Medium	Low risk.		Low likelihood.	Medium	Modera low Ris			Unlikely	Mild	Very risk.	low
asbestos, etc.		Principal Bedrock aquifer.	Migration of contaminated water through preferential pathways such as underground services, pipes and granular material to groundwater in underlying aquifers.		Medium	Low risk.	I	Low likelihood.	Medium	Moder: low Ris	sk.		Unlikely	Mild	Very risk.	low
		Ponds within 500m of the site.	Lateral migration of contaminated groundwater with discharge to surface watercourses as base flow.		Minor	Very li risk.		Low likelihood.	Minor	Very risk.	low		Unlikely	Mild	Very risk.	low
			Discharge of	Unlikely	Minor	Very l	low I	Low	Minor	Very	low		Unlikely	Minor	Very	low



Source	Receptor		Contaminant Exposure/ Migration Pathway.	Baseline			Removal an and Tertiary	nd Reinstatement / Mitigation.	with Primary	Secondary Mitigation Measures.		and Reinstate Tertiary and	ement with Secondary
				Probability	Consequence	Risk Category.	Probability	Consequence	Risk Category.		Probability	Consequence	Risk Category.
			contaminants entrained in surface water run-off followed by overland flow and discharge.			risk.	likelihood.		risk.				risk.
	Property / services		Direct contact of contaminants in soil and/ or groundwater with buried service.	Unlikely	Mild	Very lov risk.	w Low likelihood.	Mild	Low risk.		Unlikely	Minor	Very low risk.
				Unlikely	Mild	Very lov risk.	W Low likelihood.	Mild	Low risk.		Unlikely	Minor	Very low risk.
				Unlikely	Minor	Very lov risk.	W Low likelihood.	Minor	Very low risk.		Unlikely	Minor	Very low risk.
		Future on-site services and structures.	Direct contact of	Receptor not present.			Receptor not present.				Receptor not present.		
			Migration of contaminated groundwater, ground gas and/ or vapours along strata and preferential pathways.	Receptor not present.			Receptor not present.				Receptor not present.		
		Crops / livestock (on-site).	Migration of contaminated waters/	Unlikely	Minor	Very lov risk.	w Receptor not present.			-	Receptor not present.		
		Crops / livestock (off-site).	dust/ fibres and subsequent uptake by crops or ingestion/ inhalation/ dermal contact by livestock.		Minor	Very lov risk.	w Low likelihood.	Minor	Very low risk.		Unlikely	Minor	Very low risk.
Off-site: Made Ground	Human health: On-site.	Farmers / workers on agricultural land.	Dermal contact with and ingestion of contaminants in soil-	Unlikely	Minor	Very lov risk.	w Low likelihood.	Minor	Very low risk.		Unlikely	Minor	Very low risk.
associated with the construction of the roads including A14,			derived dust and water. Inhalation of contaminants in soil-	Unlikely	Minor	Very lov risk.	w Low likelihood.	Minor	Very low risk.		Unlikely	Minor	Very low risk.
Felixstowe Road and local roads adjacent to the site, as well as		Construction / maintenance workers.	derived dust, fibres and gas/ vapours.	Receptor not present.			Low likelihood.	Minor	Very low risk.		Unlikely	Minor	Very low risk.
activities associated		Users of the new		Receptor			Receptor				Receptor		



Source	Receptor		Contaminant Exposure/ Migration Pathway.	Baseline			Removal an and Tertiary	d Reinstatement Mitigation.	with Primary	Secondary Mitigation Measures.		and Reinstate Tertiary and	ement with Secondary
				Probability	Consequence	Risk Category.	Probability	Consequence	Risk Category.		Probability	Consequence	Risk Category.
with their operation. Made Ground		freight management facility.		not present.			not present.				not present.		
associated with the construction of the Felixstowe Branch line and activities	Controlled Waters.	Secondary A Superficial aquifer and Principal	Leaching/ migration of contaminants in soil to groundwater in underlying aquifers.	Unlikely	Medium	Low risk.	Low likelihood.	Medium	Moderate/ low Risk.	•	Unlikely	Medium	Low risk.
associated with its operation. Former gravel pits Located 150m west, 200m north and 400m north-east likely to be infilled.		Bedrock aquifer.	Migration of contaminated water through preferential pathways such as underground services, pipes and granular material to groundwater in underlying aquifers.	Unlikely	Medium	Low risk.	Low likelihood.	Medium	Moderate/ low risk.		Unlikely	Mild	Very low risk.
Unregistered refuse tip (Skouldings Pit) located 200m north Farmland within 500m	Property/ services.	Existing on-site services and structures.		Unlikely	Minor	Very low risk.	Low likelihood.	Minor	Very low risk.		Unlikely	Minor	Very low risk.
of the site A range of organic contaminants including hydrocarbons, oils, PCBs, PAHs, solvents and creosote; metal,		Future on-site services and structures.		Receptor not present.			Receptor not present.				Receptor not present.		
herbicides, pesticides, silage, effluent, asbestos, etc. Potential for vapour and/ or ground gas generation.		Crops/ livestock (on-site).		Unlikely	Minor	Very low risk.	Receptor not present.				Receptor not present.		



# VOLUME 8, CHAPTER 11, APPENDIX 11C: IMPACT ASSESSMENT TABLES

edfenergy.com

NOT PROTECTIVELY MARKED

Volume 8 Appendix 11C Impact Assessment Tables |



# Contents

1.	Impact Assessment Tables	1
----	--------------------------	---

# **Tables**

Table 1.1: Construction phase impact assessment	1
Table 1.2: Operational phase impact assessment	4
Table 1.3: Removal and reinstatement phase impact assessment	7

# **Plates**

None provided.

# **Figures**

None provided.



# 1. Impact Assessment Tables

# Table 1.1: Construction phase impact assessment.

Source	Receptor Human health: Farmers and D		Contaminant Exposure/ Migration Pathway.	Baseline (Curre Risk Assessme		Construction Phase Risk Assessment (with Primary and Tertiary Mitigation Measures).	Classification of Effect.	Secondary Mitigation Measures.	Construction Phase Risk Assessment (with Primary, Tertiary and Secondary Mitigation Measures).	Residual Effects.
<b>On-site</b> : Made Ground associated with the construction of Felixstowe Road as	Human health: On-site.	Farmers and workers on agricultural land.	Dermal contact with and ingestion of contaminants in soil, soil-derived dust and	Very low risk.		Receptor not present.	Negligible <sup>1</sup>	Intrusive ground investigation undertaken post	Receptor not present.	Negligible <sup>1</sup>
well as activities associated with their operation:		Users of Felixstowe Road.	water. Inhalation of contaminants in soil, soil-derived dust, fibres	Very low risk.		Receptor not present.	Negligible <sup>1</sup>	planning to inform the detailed design and confirm the ground	Receptor not present.	Negligible <sup>1</sup>
ticulates. mland within site boundary. ential for unmapped farmers	Construction/ maintenance workers.	and gas/vapours.	Receptor present.	not	Very low risk.	Negligible <sup>2</sup>	conditions and contamination status of the site including	Very low risk.	Negligible	
	Users of the new freight management facility.Human health:Residentsin			Receptor present.	not	Receptor not present.	Negligible	<ul> <li>soil and groundwater</li> <li>sampling and</li> <li>monitoring.</li> <li>Remediation of soil</li> </ul>	Receptor not present.	Negligible
articulates. armland within site boundary. otential for unmapped farmers ps: contamination risk from herbicides, esticides, silage, effluent, and fuel ils. Risk of inorganic and organic ontamination including metals and		Residents in adjacent properties and users of neighbouring commercial properties.	Dermal contact with and ingestion of contaminants in soil, soil-derived dust and water which may have migrated off-site. Inhalation of contaminants in	Very low risk.		Very low risk.	Negligible	and groundwater contamination prior to construction (e.g. source removal, treatment or capping) if deemed necessary.	Very low risk.	Negligible
hydrocarbons, Polychlorinated Biphenyls (PCBs), asbestos, etc.		Pedestrians accessing surrounding roads and footpaths.	Inhalation of contaminants in soil-derived dust, fibres and gas/vapours which may have	Very low risk.		Very low risk.	Negligible		Very low risk.	Negligible
		Farmers and workers on agricultural land.		Very low risk.		Very low risk.	Negligible		Very low risk.	Negligible
	Controlled Waters.	Secondary A superficial aquifer and Principal Bedrock aquifer.	Leaching/migration of contaminants in soil to groundwater in underlying aquifers.	Low Risk.		Moderate/low Risk.	Minor adverse.		Very low risk.	Minor beneficial.
			Migration of contaminated water through preferential pathways such as underground services, pipes and granular material to groundwater in underlying aquifers.	Low risk.		Moderate/low Risk.	Minor adverse.		Very low risk.	Minor beneficial.

<sup>1</sup> Removal of this receptor at construction automatically triggers a minor beneficial effect. However, professional judgement has been exercised and this effect has been reduced to negligible.

<sup>2</sup> Introduction of this receptor at operation automatically triggers a minor adverse effect. However, professional judgement has been exercised and this effect has been reduced to negligible.



Source	Re	eceptor	Contaminant Exposure/ Migration Pathway.	Baseline (Current) Risk Assessment.	Construction Phase Risk Assessment (with Primary and Tertiary Mitigation Measures).	Classification of Effect.	Secondary Mitigation Measures.	Construction Phase Risk Assessment (with Primary, Tertiary and Secondary Mitigation Measures).	Residual Effects.
		Ponds within study area.	Lateral migration of contaminated groundwater with discharge to surface watercourses as base flow.	Very low risk.	Very low risk.	Negligible		Very low risk.	Negligible
			Discharge of contaminants entrained in surface water run- off followed by overland flow and discharge.	Very low risk.	Very low risk.	Negligible		Very low risk.	Negligible
	Property/ services.	Existing on-site services and structures.	Direct contact of contaminants in soil and/or groundwater with buried services.	Very low risk.	Low risk.	Minor adverse		Very low risk.	Negligible
			Migration of contaminated groundwater, ground gas and/or vapours along strata and preferential pathways such as service routes or differentially permeable strata.	Very low risk.	Low risk.	Minor adverse		Very low risk.	Negligible
		Existing off-site services and structures (including burial mounds).	Migration of contaminated groundwater, ground gas and/or vapours along strata and preferential pathways.	Very low risk.	Very low risk.	Negligible		Very low risk.	Negligible
		Futureon-siteservicesandstructures.	Direct contact of contaminants in soil and/or groundwater with buried services.	Receptor not present.	Receptor not present.	Negligible		Receptor not present.	Negligible
			Migration of contaminated groundwater, ground gas and/or vapours along strata and preferential pathways.	Receptor not present.	Receptor not present.	Negligible		Receptor not present.	Negligible
		Crops/Livestock (on-site).	Migration of contaminated waters/dust/fibres and subsequent uptake by crops or ingestion/inhalation/dermal contact by livestock.	Very low risk.	Receptor not present.	Negligible <sup>1</sup>		Receptor not present.	Negligible <sup>1</sup>
		Crops/Livestock (off-site).	Migration of contaminated waters/dust/fibres and subsequent uptake by crops or ingestion/inhalation/dermal contact by livestock.	Very low risk.	Very low risk.	Negligible		Very low risk.	Negligible
f-site: ade Ground associated with the nstruction of the roads including		Farmers and workers on agricultural land.	soil, soil-derived dust and	Very low risk.	Receptor not present.	Negligible <sup>1</sup>		Receptor not present.	Negligible <sup>1</sup>
4, Felixstowe Road and local ads adjacent to the site, as well as		Users of Felixstowe Road.	water.	Very low risk.	Receptor not present.	Negligible <sup>1</sup>		Receptor not present.	Negligible <sup>1</sup>



Source	Rec	ceptor	Contaminant Exposure/ Migration Pathway.	Baseline (Curren Risk Assessmen	ť.	Construction Phase Risk Assessment (with Primary and Tertiary Mitigation Measures).	Classification of Effect.	Secondary Mitigation Measures.	Construction Phase Risk Assessment (with Primary, Tertiary and Secondary Mitigation Measures).	Residual Effects.
activities associated with their operation.		Construction/mainte nance workers.	Inhalation of contaminants in soil, soil-derived dust and	Receptor n present.	ot V	/ery low risk.	Negligible <sup>3</sup>		Very low risk.	Neutral <sup>3</sup>
Former gravel pits Located 150m west, 200m north and 400m north- east likely to be infilled. Unregistered refuse tip (Skouldings Pit) located 200m north. Farmland within 500m of the site. A range of organic contaminants including hydrocarbons, oils, PCBs, Polycyclic Aromatic Hydrocarbons (PAHs), solvents and creosote; metal, herbicides, pesticides, P		Users of the new freight management facility.		Receptor n present.	not R	Receptor not present.	Negligible		Receptor not present.	Negligible
	Controlled Secondary Waters. Superficial aquife	superficial aquifer and Principal	Leaching/migration of contaminants in soil to groundwater in underlying aquifers.	Low risk.	M	/loderate/low Risk.	Minor adverse.	_	Low risk.	Negligible
			Migration of contaminated water through preferential pathways such as underground services, pipes and granular material to groundwater in underlying aquifers.	Low risk.	M	/loderate/low Risk.	Minor adverse.		Low risk.	Negligible
	Property/ services.	Existing on-site services and structures.	Migration of contaminated groundwater, ground gas and/or vapours along strata and preferential pathways.	Very low risk.	V	/ery low risk.	Negligible		Very low risk.	Negligible
		services and	Migration of contaminated groundwater, ground gas and/or vapours along strata and preferential pathways.	Receptor n present.	iot R	Receptor not present.	Negligible	-	Receptor not present.	Negligible
		Crops/Livestock (on-site).	Migration of contaminated waters/dust/fibres and subsequent uptake by crops or ingestion/inhalation/dermal contact by livestock.	Very low risk.	R	Receptor not present.	Negligible <sup>4</sup>		Receptor not present.	Neutral⁵

<sup>&</sup>lt;sup>3</sup> Introduction of this receptor at operation automatically triggers a minor adverse effect. However, professional judgement has been exercised and this effect has been reduced to negligible.

<sup>&</sup>lt;sup>4</sup> Removal of this receptor at operation automatically triggers a minor beneficial effect. However, professional judgement has been exercised and this effect has been reduced to negligible.



### Table 1.2: Operational phase impact assessment.

Source	Receptor		Contaminant Exposure/ Migration Pathway.	Baseline (Current) Risk Assessment.	Operation Phase Risk Assessment (with Primary and Tertiary Mitigation Measures Assuming All Mitigation Proposed During Construction is Undertaken).	Classification of Effect.	Operational Phase Risk Assessment (with Primary, Tertiary and Secondary Mitigation Measures).	Residual Effects.
On-site: Made Ground associated with the construction of Felixstowe Road as well as activities associated with their operation: A range of inorganic and organic contaminants including the potential for asbestos. Fuels and oils attributed to spills from vehicles on the roads included within the site boundary, plus exhaust particulates. Farmland within site boundary. Potential for unmapped farmers tips: Contamination risk from herbicides, pesticides, silage, effluent, and fuel oils. Risk of inorganic and organic contamination including metals and	Human health: On-site.	Farmers and workers on agricultural land.	rkerson ricultural land.ingestion of contaminants in soil, soil-derived dust and water. Inhalation of contaminants in soil, soil-derived dust, fibres and gas/vapours.Ners of the new ight management clity.Dermal contact with and ingestion of contaminants in soil, soil-derived dust, fibres and gas/vapours.Nsidentsin gacent properties d users of ighbouring mmercialDermal contact with and water which may have migrated off-site.N	Very low risk.	Receptor not present.	Negligible⁵	Receptor not present.	Neutral <sup>6</sup>
	Human health: Off-site.	Users of Felixstowe Road.		Very low risk.	Very low risk.	Negligible	Very low risk.	Negligible
		Construction/mainte nance workers.		Receptor not present.	Very low risk.	Negligible <sup>6</sup>	Very low risk.	Neutral <sup>8</sup>
		Users of the new freight management facility.		Receptor not present.	Very low risk.	Negligible	Very low risk.	Neutral <sup>8</sup>
		adjacent properties		Very low risk.	Very low risk.	Negligible	Very low risk.	Negligible
hydrocarbons, PCBs, asbestos, etc.		Pedestrians accessing surrounding roads and footpaths.	soil-derived dust, fibres and gas/vapours which may have migrated off-site.	Very low risk.	Very low risk.	Negligible	Very low risk.	Negligible
		Farmers and workers on agricultural land.		Very low risk.	Very low risk.	Negligible	Very low risk.	Negligible
	Waters. s	,	Leaching/migration of contaminants in soil to groundwater in underlying aquifers.	Low Risk.	Very low risk.	Minor beneficial.	Very low risk.	Minor beneficial.
			Migration of contaminated water through preferential pathways such as underground services, pipes and granular material to groundwater in underlying aquifers.		Very low risk.	Minor beneficial.	Very low risk.	Minor beneficial.

<sup>&</sup>lt;sup>5</sup> Removal of this receptor at operation automatically triggers a minor beneficial effect. However, professional judgement has been exercised and this effect has been reduced to negligible.

<sup>&</sup>lt;sup>6</sup> Introduction of this receptor at operation automatically triggers a minor adverse effect. However, professional judgement has been exercised and this effect has been reduced to negligible.



Source	Receptor		Migration Pathway. Risk Assessment. (with Mitiga All Mi Const		Operation Phase Risk Assessment (with Primary and Tertiary Mitigation Measures Assuming All Mitigation Proposed During Construction is Undertaken).	Classification of Effect.	Operational Phase Risk Assessment (with Primary, Tertiary and Secondary Mitigation Measures).	Residual Effects.
		Ponds within 500m of the site.	Lateral migration of contaminated groundwater with discharge to surface watercourses as base flow.	Very low risk.	Very low risk.	Negligible	Very low risk.	Negligible
			Discharge of contaminants entrained in groundwater and/or surface water run-off followed by overland flow and discharge.	Very low risk.	Very low risk.	Negligible	Very low risk.	Negligible
	Property/ services.	Existing on-site services and structures.		Very low risk.	Very low risk.	Negligible	Very low risk.	Negligible
			Migration of contaminated groundwater, ground gas and/or vapours along strata and preferential pathways.	Very low risk.	Very low risk.	Negligible	Very low risk.	Negligible
		Existing off-site services and structures (including burial mounds).	groundwater, ground gas	Very low risk.	Very low risk.	Negligible	Very low risk.	Negligible
		Future on-site services and structures.		Receptor not present.	Very low risk.	Negligible <sup>7</sup>	Very low risk.	Neutral <sup>11</sup>
			Migration of contaminated groundwater, ground gas and/or vapours along strata and preferential pathways.	Receptor not present.	Very low risk.	Neutral <sup>11</sup>	Very low risk.	Neutral <sup>11</sup>
		Crops/Livestock (on-site).	Migration of contaminated waters/dust/fibres and subsequent uptake by crops or ingestion/inhalation/dermal contact by livestock.	Very low risk.	Receptor not present.	Negligible <sup>8</sup>	Receptor not present.	Neutral <sup>12</sup>

<sup>&</sup>lt;sup>7</sup> Introduction of this receptor at operation automatically triggers a minor adverse effect. However, professional judgement has been exercised and this effect has been reduced to negligible.

<sup>&</sup>lt;sup>8</sup> Removal of this receptor at operation automatically triggers a minor beneficial effect. However, professional judgement has been exercised and this effect has been reduced to negligible.



Source	Receptor	_	Contaminant Exposure/ Migration Pathway.	Baseline (Current) Risk Assessment.	Operation Phase Risk Assessment (with Primary and Tertiary Mitigation Measures Assuming All Mitigation Proposed During Construction is Undertaken).	Classification of Effect.
		Crops/Livestock (off-site).	Migration of contaminated waters/dust/fibres and subsequent uptake by crops or ingestion/inhalation/dermal contact by livestock.	Very low risk.	Very low risk.	Negligible
Off-site: Made Ground associated with the construction of the roads including A14, Felixstowe Road and local roads adjacent to the site, as well as activities associated with their operation. Made Ground associated with the construction of the Felixstowe Branch line and activities associated with its	Human health: On-site.	Farmers and workers on agricultural land.	Dermal contact with and ingestion of contaminants in soil, soil-derived dust and water. Inhalation of contaminants in soil-derived dust, fibres and gas/vapours.	Very low risk.	Receptor not present.	Neutral <sup>12</sup>
		Users of Felixstowe Road.		Very low risk.	Very low risk.	Negligible
		Construction/mainte nance workers.		Receptor not present.	Very low risk.	Neutral <sup>11</sup>
		Users of the new freight management facility.		Receptor not present.	Very low risk.	Neutral <sup>11</sup>
operation. Former gravel pits Located 150m west, 200m north and 400m north- east likely to be infilled.		Secondary A superficial aquifer and Principal Bedrock aquifer.	Leaching/migration of contaminants in soil to groundwater in underlying aquifers.	Low risk.	Low risk.	Negligible
Unregistered refuse tip (Skouldings Pit) located 200m north. Farmland within 500m of the site. A range of organic contaminants including hydrocarbons, oils, PCBs, PAHs, solvents and creosote; metal, herbicides, pesticides, silage,			Migration of contaminated water through preferential pathways such as underground services, pipes and granular material to groundwater in underlying aquifers.	Low risk.	Low risk.	Negligible
effluent, asbestos, etc. Potential for vapour and/or ground gas generation.	Property/ services.	Existing on-site services and structures.	Migration of contaminated groundwater, ground gas and/or vapours along strata and preferential pathways.	Very low risk.	Very low risk.	Negligible
		Future on-site services and structures.	Migration of contaminated groundwater, ground gas and/or vapours along strata and preferential pathways.	Receptor not present.	Very low risk.	Neutral <sup>11</sup>
		Crops/Livestock (on-site).	Migration of contaminated waters/dust/fibres and subsequent uptake by crops or ingestion/inhalation/dermal contact by livestock.	Very low risk.	Receptor not present.	Neutral <sup>12</sup>

f	Operational Phase Risk Assessment (with Primary, Tertiary and Secondary Mitigation Measures).	Residual Effects.
	Very low risk.	Negligible
	Receptor not present.	Neutral <sup>12</sup>
	Very low risk.	Negligible
	Very low risk.	Neutral <sup>11</sup>
	Very low risk.	Neutral <sup>11</sup>
	Low risk.	Negligible
	Low risk.	Negligible
	Very low risk.	Negligible
	Very low risk.	Neutral <sup>11</sup>
	Receptor not present.	Neutral <sup>12</sup>



# Table 1.3: Removal and reinstatement phase impact assessment.

Source	Re	ceptor	Contaminant Exposure/ Migration Pathway.	Baseline (Current) Risk Assessment.	Removal and Reinstatement Phase Risk Assessment (with Primary and Tertiary Mitigation Measures).	Classification of Effect.	Secondary Mitigation.	Removal and Reinstatement Phase Risk Assessment (with Primary, Tertiary and Secondary Mitigation Measures).	Residual Effects.
<b>On-site:</b> Made Ground associated with the construction of Felixstowe		Dermal contact with and ingestion of contaminants in soil, soil-derived dust and		Very low risk.	Negligible	Intrusive ground investigation undertaken post	Very low risk.	Negligible	
Road as well as activities associated with their operation:		Users of Felixstowe Road.	water. Inhalation of contaminants in	Very low risk.	Very low risk.	Negligible	operation including soil and groundwater sampling and monitoring. Remediation of soil and groundwater contamination prior to construction (e.g. source removal	Very low risk.	Negligible
particulates.		Construction/mainte nance workers.	soil, soil-derived dust, fibres and gas/vapours.	Receptor not present.	Very low risk.	Neutral <sup>11</sup>		Very low risk.	Neutral <sup>11</sup>
		Users of the new freight management facility.		Receptor not present.	Receptor not present.	Negligible		contamination prior to	Receptor not present.
	Off-site. adjacent properties	adjacent properties and users of neighbouring commercial	ingestion of contaminants in soil-derived dust and water which may have migrated off-site.		Very low risk.		Very low risk.	Negligible	
herbicides, pesticides, silage, effluent, and fuel oils. Risk of norganic and organic contamination including metals and hydrocarbons, PCBs,		soil-derived dust, fibres and gas/vapours which may have migrated off-site.	Very low risk.	Very low risk.	Negligible		Very low risk.	Negligible	
asbestos, etc.		Farmers and workers on agricultural land.		Very low risk.	Very low risk.	Negligible		Very low risk.	Negligible
Controlled Waters.		rolled Secondary A Leach superficial aquifer contar and Principal ground	Leaching/migration of contaminants in soil to groundwater in underlying aquifers.	Low risk.	Moderate/low risk.	Minor adverse.		Very low risk.	Minor beneficial.
			Migration of contaminated water through preferential pathways such as underground services, pipes and granular material to groundwater in underlying aquifers.		Moderate/low risk.	Minor adverse.		Very low risk.	Minor beneficial.
		Ponds within 500m of the site.	Lateral migration of contaminated groundwater with discharge to surface watercourses as base flow.	Very low risk.	Very low risk.	Negligible		Very low risk.	Negligible



Source	R	eceptor	Contaminant Exposure/ Migration Pathway.	Baseline (Current) Risk Assessment.	Removal and Reinstatement Phase Risk Assessment (with Primary and Tertiary Mitigation Measures).	Classification of Effect.	Secondary Mitigation.	Removal and Reinstatement Phase Risk Assessment (with Primary, Tertiary and Secondary Mitigation Measures).	Residual Effects.
			Discharge of contaminants entrained in groundwater and/or surface water run-off followed by overland flow and discharge.	Very low risk.	Very low risk.	Negligible		Very low risk.	Negligible
	Property/ services.	Existing on-site services and structures.	Direct contact of contaminants in soil and/or groundwater with buried services.	Very low risk.	Low risk.	Minor adverse.		Very low risk.	Negligible
			Migration of contaminated groundwater, ground gas and/or vapours along strata and preferential pathways.	Very low risk.	Low risk.	Minor adverse.		Very low risk.	Negligible
		Existing off-site services and structures (including burial mounds).	Migration of contaminated groundwater, ground gas and/or vapours along strata and preferential pathways.	Very low risk.	Very low risk.	Negligible		Very low risk.	Negligible
		Future on-site services and structures.	Direct contact of contaminants in soil and/or groundwater with buried services.	Receptor not present.	Receptor not present.	Negligible		Receptor not present.	Negligible
			Migration of contaminated groundwater, ground gas and/or vapours along strata and preferential pathways.	Receptor not present.	Receptor not present.	Negligible		Receptor not present.	Negligible
		Crops/Livestock (on- site).	Migration of contaminated waters/dust/fibres and subsequent uptake by crops or ingestion/inhalation/dermal contact by livestock.	Very low risk.	Receptor not present.	Negligible <sup>9</sup>		Receptor not present.	Neutral <sup>13</sup>
		Crops/Livestock (off- site).	Migration of contaminated waters/dust/fibres and subsequent uptake by crops or ingestion/inhalation/dermal contact by livestock.	Very low risk.	Very low risk.	Negligible		Very low risk.	Negligible

<sup>&</sup>lt;sup>9</sup> Removal of this receptor at operation automatically triggers a minor beneficial effect. However, professional judgement has been exercised and this effect has been reduced to negligible.



Source	Re	ceptor	Contaminant Exposure/ Migration Pathway.	Baseline (Current) Risk Assessment.	Removal and Reinstatement Phase Risk Assessment (with Primary and Tertiary Mitigation Measures).	Classification of Effect.	Secondary Mitigation.	Removal and Reinstatement Phase Risk Assessment (with Primary, Tertiary and Secondary Mitigation Measures).	Residual Effects.
Off-site: Made Ground associated with the construction of the roads	Human health <b>:</b> On-site.		n-site. workers on ingestion of contaminants in	Very low risk.	Very low risk.	Negligible		Very low risk.	Negligible
including A14, Felixstowe Road and local roads adjacent to the		Users of Felixstowe Road.	water. Inhalation of contaminants in soil-derived dust, fibres and	Very low risk.	Very low risk.	Negligible		Very low risk.	Negligible
site, as well as activities associated with their operation. Made Ground associated with the construction of the Felixstowe Branch line and activities associated with its operation. Former gravel pits Located 150m west, 200m north and 400m north-east likely to be infilled. Unregistered refuse tip (Skouldings Pit) located 200m north. Farmland within 500m of the site. A range of organic contaminants including hydrocarbons, oils, PCBs, PAHs, solvents and creosote; metal, herbicides, pesticides, silage, effluent, asbestos, etc. Potential for vapour and/or ground gas generation.	Construction/mainte nance workers.	gas/vapours.	Receptor not present.	Very low risk.	Negligible <sup>10</sup>		Very low risk.	Neutral <sup>14</sup>	
	Users of the new freight management facility.	_	Receptor not present.	Receptor not present.	Negligible	_	Receptor not present.	Negligible	
	Waters. superficial aquif	superficial aquifer and Principal	Leaching/migration of contaminants in soil to groundwater in underlying aquifers.	Low risk.	Moderate/low Risk.	Minor adverse.		Low risk.	Negligible
		200m f the ganic		Migration of contaminated water through preferential pathways such as underground services, pipes and granular material to groundwater in underlying aquifers.	Low risk.	Moderate/low Risk.	Minor adverse.		Low risk.
	Property/ services	Existing on-site services and structures.	Migration of contaminated groundwater, ground gas and/or vapours along strata and preferential pathways.	Very low risk.	Very low risk	Negligible		Very low risk.	Negligible
		Future on-site services and structures.	Migration of contaminated groundwater, ground gas and/or vapours along strata and preferential pathways.	Receptor not present	Receptor not present.	Negligible		Receptor not present.	Negligible
		Crops/Livestock (on- site).	Migration of contaminated waters/dust/fibres and subsequent uptake by crops or ingestion/inhalation/dermal contact by livestock.	Very low risk	Receptor not present.	Negligible <sup>11</sup>		Receptor not present.	Neutral <sup>15</sup>

<sup>&</sup>lt;sup>10</sup> Introduction of this receptor at operation automatically triggers a minor adverse effect. However, professional judgement has been exercised and this effect has been reduced to negligible.

<sup>&</sup>lt;sup>11</sup> Removal of this receptor at operation automatically triggers a minor beneficial effect. However, professional judgement has been exercised and this effect has been reduced to negligible.